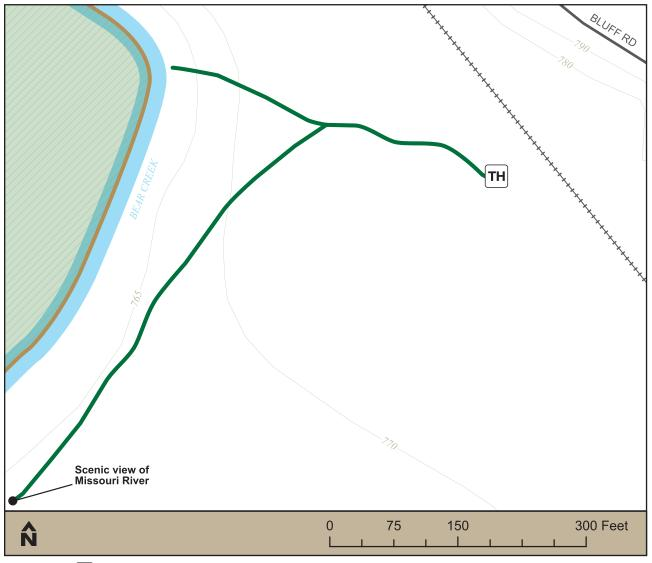
Weston Bend State Park

Bear Creek Trail .20 Mile



Uses: Hiking Blazes: Green
Type: One way

Trailhead: At the Weston Bluffs picnic area just across the railroad tracks; 39.39593636, -94.89009096


Estimated Hiking Time: 10 minutes, one way



Missouri State Parks' Trails Legend

Trail Blaze Colors

The maps in this book indicate the blaze colors for each trail. If more than one trail shares tread, that portion of the trail is identified by more than one color. Yellow trails are shown with a navy stripe on the maps in this book; trails blazed in yellow do not have a navy stripe.



You May Experience

The following conditions are all things you may encounter while on a Missouri state parks trail. Conditions for each trail are listed on the introductory page for each state park and

YOU MAY EXPERIENCE: 1 Slippery conditions and/or downed vegetation 2 Natural surface: dirt, mud, gravel, shifting rocks, slippery surface, etc. 3 Rocks, roots and/or downed vegetation on trail 4 Low-hanging vegetation 5 Physically challenging obstacles 6 Wood or stone steps 7 Steep grades and inclines over 10% 8 Bluffs or drop-offs next to trail 9 Bridges and/or 11 Occasional water over trail 2 Road/Highway crossing 3 Emergency response signs 4 Narrow passages 5 Raised or

Trail Type: Loop, One way or System

A loop trail is one that will return you to the trailhead. A one-way trail takes you from the trailhead to the farthest point on the trail and you will have to retrace your steps to return to the trailhead. If you plan to return to your starting point on a one-way trail, you will have to double the distance to calculate your estimated mileage and/or hiking time. A trail system is a series of interconnected trails that allow you to chose your own route.

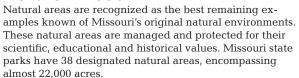
Estimated Hiking Time

The estimated hiking time was determined by considering the average user's speed and the conditions that might be experienced on a specific trail. Your speed may be slower or faster than the time listed.

GPS Coordinates

There are several methods of communicating GPS coordinates. This book uses the decimal degree method. Most GPS units will convert from one coordinate system to another. If you require a different coordinate system for your unit, visit dnr.mo.gov/gisutils/ to convert the coordinates listed in this book to another version.

Natural Areas



The smallest designated natural area is the seven acres that encompass the pink granite formations at Elephant

Rocks State Park. The largest natural area is 7,028-acre St. Francois Mountains Natural Area with the majority of it in Taum Sauk Mountain and Johnson's Shut-Ins state parks.

On the maps, natural areas are identified in pink.

Wild

Areas

The Missouri Wild Area System is made up of large tracts of land set



Overlapping Wild and

Natural areas)

Missouri has nearly 23,000 acres of wild areas in nine state parks: Cuivre River, St. Francois, Johnson's Shut-Ins, Rock Bridge Memorial, Trail of Tears, Sam A. Baker, Lake of the Ozarks, Roaring River and Hawn state parks.

On the maps, wild areas are identified in brown.

environmental education and scientific study.



Trail Legend

The following symbols will help you identify key features and landmarks on the trail maps. Also, these symbols are used on signage in the park.

99	Interstate highway
(67)	U.S. highway (2-lane)

N 21 State route

Railroad tracksRoad lines

Land contour

Natural area

Not state park property

Stream or creek

Water

Wild area

Park boundary

Non-park property

Main entrance

TH Trailhead

🔥 Hiking trail

🕅 Backpacking trail

Equestrian trail

🖒 Bicycling trail

Accessible

褚 ATV/ORV trail

Overlook

Parking

P Equestrian parking

Amphitheater

Boat dock/marina

■ Boat ramp

Cabins

▲ Camping

Castle

Cave Cave

Cemetery

TI Dining

Hatchery

Interpretive pavilion

Lodging

Mill Mill

Monument
 Monument

Motorcycle riding

m Museum

Natural bridge

Nature center

occ Organized group camp

Park office

Park store

Picnicking

Picnic shelter





^{*} This symbol is used to indicate either flush restrooms and/or vault toilets. Also, please note that flush restrooms are available during the on-season, usually April 1 through Oct. 31.