1. No.	4. Present Name(s)		a second
<u>35</u> 2. County	Allendale Community Hall		
Worth	5. Other Name(s)	an a	13
3. Location of Negatives			Callson
Carneal's Office			
6. Specific Location On the SW cor of the park in	16. Themalic Calegory	28. No. of Stories 2	
Allendale	Architecture/Society 17. Date(s) or Period	29. Basement? Yas (/ No M	
	1877	30. Foundation Material	日本
7. City or Town If Rural, Township &		Limestone	P
Allendale, MO 64420	Greek Revival	31. Wall Construction	CONT. IN
8. Sile Plan with North Arrow	19. Architect or Engineer	Frame	E de
CITY PARK	Unknown 20. Contractor or Builder	32. Rool Type & Material Gable/asbestos	1
ALLENDALE	Unknown	33. No. of Bays	5 1
	21. Original Use, il apparent	Front O Side 5	尼:
	Lodge	34. Wall Treatment	ende
	22. Present Use	Weatherboard	
	Community Hall 23. Ownership Public &	35. Plan Shape Rectangle 36. Changes Addition ()	P
	23. Ownership Public ∰ N Privats I 1	(Explain Altered M	101 1
	24. Owner's Name & Address,	in #42) Moved # (·
	if known	37. Condition	P.
9. Coordinates UTM	Board of Aldermen, City of	Interior	
Lel. SEL Sec 28 Long. T 66N R 30W	Allendale, Allendale, MO 64420 25. Open to Yes M	Exterior good	F
	ture I/ Public? No 11	Underway? No 1 /	E -
	aject 11 26. Local Contact Person or Organization	39. Endangered? Yes II	1
11. On National Yes 17 12. Is It	Yes 1/ Thomas W. Carneal	By What? No 🕼	
Register? No K Eligible?	No 11 27. Other Surveys in Which Included		
13. Part of Estab. Yes [1] 14. District Hiat. Dist.? No 14 Potent'l?	Yes ()	40. Visible Irom Yes M Public Road? No FV	
15. Name of Established District		41. Distance from and	
10. Hand of Latebraica District		Frontage on Road	
		15' D	
42. Further Description of Important Featu			
	north facade which have been closed.		
There is a wide fascia board	•	~ TRUEN	
		Martin Contraction	unan Lete
		and the second se	
43. History and Significance			ā.
			R B
community hall.	odge, but after consolidation it was con	verted to a	
	•		l
44. Description of Environment and Outbu	ildings		
	-		
The structure is located in a	a small rural community.		
-			
45. Sources of Information		46. Prepared by	
See appendix		T. Carpeal 47. Organization	
	· ·	NWMSU Hist. Survey	and the
		48. Date 49. Revision Date(s)	Cultar D

ALL MARCHINE AND

7/76/86

WOAS 001-001

Abstract


History of Gentry and Worth Counties. St. Joseph: National Historical Co., 1882.

<u>Illustrated Historical Atlas of Worth County, MO.</u> Philadelphia, PA: Edwards Brothers, 1877.

On site observation.

Plat Book of Worth County, MO. Rockford, IL:W.W. Hixson & Co., 1925.

Standard Atlas of Worth County MO. Chicago, IL: George A. Ogle & Co., 1902.





HISTORIC INVENTORY WO ASOOI-OOZ

2. County New Hope Baptist Church 9 Worth 5. Other Name(s) 6. Other Name(s) 3. Location of Negatives Carneal's Office 16. Thematic Category 28. No. of Stories 1 4 mi S of Allendale on Rt C 16. Thematic Category 29. Basemani? Yes M 1 mi E and ½ mi S on gravel rd. 17. Date(s) or Period 12 No 17 1. City or Town 14 Rural, Townoh: B Vicinity Allen TWP 18. Style or Design Limestone 1. Sille Plan with North Arrow 19. Architect or Engineer Unknown 31. Wall Construction 20. Contractor or Builder 20. Contractor or Builder Gable/asbestos	I. No.	4. Pres	ent Name(s)	au an managena kanan sa kanan sa kanan sa kanan sa kanan sa kata kanan sa kanan sa kanan sa kanan sa kanan sa k	-1
Worth Control Negatives Control Negatives Corner N 12 OFFIce 6. Thermanic Category 20. No. of Shotas 1 A m S of Allendale on Rt C 1. Thermaic Predict Priod 20. Basement? Yes F/ J. Diff of read 1. Diff of Priod 20. Sement? 20. Basement? J. Diff of read 1. Style of Dendon 1. Style of Dendon 1. Style of Dendon J. Diff of read 1. Style of Dendon 1. Style of Dendon 1. Style of Dendon J. Diff of the with Nonh Annow 10. Achieter tengineser 1. Style of Dendon 1. Style of Dendon J. Original Use, if apparent 2. Post Network 2. Root Network 2. Root Network J. Original Use, if apparent 2. Post Network 2. Root Network 2. Root Network J. Original Use, if apparent 2. Post Network 2. Root Network 2. Root Network J. Original Use, if apparent 2. Post Network 2. Root Network 2. Root Network J. Original Use, if apparent 2. Post Network 2. Root Network 2. Root Network J. Original Use, if apparent 2. Post Network 2. Root Network 2. Root Network J. Ori	38 2. County	New	Hope Baptist Church		El 2010 101
Carneel's OFCice 16. Themsic Gaisgory 28. No. of Stoting 1 1 A mi S of Allendale on Rt C 17. Gitty of Year 21 rd. 17. Dist(s) for Princip 18. Specific Location 18. Specific L	Worth				38
					1200
1 mi S of Allendale on Rt C 1 Architecture/Society 2 Bassman? Yes ff 1 Diskip for form if Rural Yownich's & Vicinity 10 Bisse of Design 10 Side of Design 10 <		lanunsas	16 Thempsie Chicago	H 39 No of Stories	N
7. Gity or Town If Runt, Township & Vicinity 18. Style an Design 13. Wall Construction 9. Different with North Anow 13. Achilect or Engineer 13. Wall Construction 13. Wall Construction 9. Achilect or Guider 13. Achilect or Guider 13. Wall Construction 13. Wall Construction 19. Achilect or Guider 13. Wall Construction 13. Wall Construction 13. Wall Construction 10. Orginal Use, if apparent 13. Wall Construction 13. Wall Construction 13. Wall Construction 10. Orginal Use, if apparent 13. Wall Construction 13. Wall Construction 13. Wall Construction 11. Orginal Use, if apparent 13. Wall Construction 13. Wall Construction 13. Wall Construction 12. Orginal Use, if apparent 13. Wall Construction 13. Wall Construction 13. Wall Construction 12. Orginal Use, if apparent 13. Wall Construction 13. Wall Construction 13. Wall Construction 13. Orginal Use, if apparent 14. Orginal Use, if apparent 14. Orginal Use, if apparent 14. Orginal Use, if apparent 14. Orginal Use, if apparent 14. Orginal Use, if apparent 14. Orginal Use, if apparent 14. Orginal Use, if apparent 14. Orginal Use, if apparent 14. Orginal Use, if apparent <td></td> <td></td> <td></td> <td>Construction of the second second</td> <td>545 ····</td>				Construction of the second	545 ····
7. Gity or Town If Runt, Township & Vicinity 18. Style an Design 13. Wall Construction 9. Different with North Anow 13. Achilect or Engineer 13. Wall Construction 13. Wall Construction 9. Achilect or Guider 13. Achilect or Guider 13. Wall Construction 13. Wall Construction 19. Achilect or Guider 13. Wall Construction 13. Wall Construction 13. Wall Construction 10. Orginal Use, if apparent 13. Wall Construction 13. Wall Construction 13. Wall Construction 10. Orginal Use, if apparent 13. Wall Construction 13. Wall Construction 13. Wall Construction 11. Orginal Use, if apparent 13. Wall Construction 13. Wall Construction 13. Wall Construction 12. Orginal Use, if apparent 13. Wall Construction 13. Wall Construction 13. Wall Construction 12. Orginal Use, if apparent 13. Wall Construction 13. Wall Construction 13. Wall Construction 13. Orginal Use, if apparent 14. Orginal Use, if apparent 14. Orginal Use, if apparent 14. Orginal Use, if apparent 14. Orginal Use, if apparent 14. Orginal Use, if apparent 14. Orginal Use, if apparent 14. Orginal Use, if apparent 14. Orginal Use, if apparent 14. Orginal Use, if apparent <td></td> <td>rd.</td> <td></td> <td></td> <td>OT</td>		rd.			OT
The result of the second se	2 m2 2 child 2 m2 5 on Brayer .	L u I	1858-1878	30. Foundation Material	th
Bits Pits with North Acrow 19. Architet of England Trans 19. Architet of England 19. Architet of England Trans 19. Architet of England 22. Root Type & Material Child Pits Child Pits 19. Architet of England 20. Contractor of Guidor Child Pits 10. Or Guidor 20. Contractor of Guidor Child Pits 10. Or Guidor 20. Contractor of Guidor Child Pits 20. Contractor of Guidor 20. Ownership Public 20. Continues UTM Church Church 20. Ownership Public Church Condition 20. Ownership Public Church Condition 10. Or Stated M Strecture II Church Condition 20. Ownership Public No M Condition 10. Or Nation Vest I 12. Bits Vest I Thome M. Cornenal Condition 10. Nation Vest I 12. Bits Vest I Thome M. Cornell No M 20. Port of England No M Church No M States Vest II 10. On Nation Vest I 12. Bits Vest II Thome M. Cornell No M States Vest II	7. City or Town If Rural, Township &	Vicinity		An address of the second state of the second s	
Unknown Unknown 32. Root Type & Messenel Cable/Asheetos 1 Orginisation of Builder Unknown 20. Gontactor or Builder Unknown 33. Roo of Baye 20. Gontactor or Builder Unknown 20. Gontactor or Builder Unknown 33. Roo of Baye 20. Gontactor or Builder Unknown 20. Gontactor or Builder Unknown 33. Roo of Baye 20. Gontactor or Builder Unknown 20. Gontactor of Builder Private W 33. Roo of Baye 20. Gontactor Unknown 20. Gontactor 30. Roo of Baye 20. Gontactor Unknown 20. Gontactor 30. Gradina Attended Building M 40. State 1 20. Gontactor New Hope Baytist Church Deutling M 39. Frestmain Accel 11 30. Frestmain Accel 11 30. Frestmain Accel 11 10. On Nitional Yes 11 Polici 11 Delici 12 Thomas M. Carneal Thomas M. Carneal Thomas M. Carneal Tomas M. Carneal Tother Builder Contact Preversor The Stabilished District 30. Fransmain Hender Contactor Preversor The Stabilished District 40. Mistibe Irom Polici 17 Not 12 20. Further Descherbon of Important Fectures There is a small bay on the vest facade and a bell tower on the peak of the roof on the cast. The first church was erected by missionary Baytists. 40. Histor and State Prove of Externeal To Carneal State of thoromeni and Outbuildings	Allen TWP	-			
20 Contractor or Builder Contractor or Builder Contractor or Builder 21 Dinginal Use, if apparent Church Side h Side h 21 Church Church Side h Side h Side h 22 Ferson Uses Side h Side h Side h Side h 22 Church Church Side h Side h <t< td=""><td>6. Sile Plen with North Arrow</td><td></td><td></td><td>Constitutioners are protoned and an ender of the Protoners Brief Andrew Sciences and Andrew Street and</td><td></td></t<>	6. Sile Plen with North Arrow			Constitutioners are protoned and an ender of the Protoners Brief Andrew Sciences and Andrew Street and	
Unknown 1 Unknown 33. No. of Usys 33. No. of Usys 1					
24. Owner's Name & Address. In #423 Moved II etc. 9. Ccordinates UTM Board of Elders 37. Condition 10. Sile it Structure II Board of Elders 37. Condition 10. Sile it Structure II Denver, MO. 6Huhl Yes II 10. Sile it it Structure II Denver, MO. 6Huhl Yes II 10. On National Yes II 12 Is II Yes II Promas W. Carneal 38. Preservation Yes II 13. Part of Established District Point'I Yes II Promas W. Carneal 39. Endangered? Yes II 13. Part of Established District Point'I? No II Point'I? No II Point'I? No II Point'I? No II 14. History and Significance There is a small bay on the west facade and a bell tower on the peak of the roof. on the east. The first church was built in 1858, and a portion used in reconstruction in 1878. First Church was erected by missionary Baptists. 44. Hescription of Environment and Outbuildings The Church is located in a rural area of the county. There is a cemetery on the south side of the building. 45. Sources of Information Serversal of the source of th			Unknown	33. No. of Bays	A.
24. Owner's Name & Address. In #423 Moved II etc. 9. Ccordinates UTM Board of Elders 37. Condition 10. Sile it Structure II Board of Elders 37. Condition 10. Sile it Structure II Denver, MO. 6Huhl Yes II 10. Sile it it Structure II Denver, MO. 6Huhl Yes II 10. On National Yes II 12 Is II Yes II Promas W. Carneal 38. Preservation Yes II 13. Part of Established District Point'I Yes II Promas W. Carneal 39. Endangered? Yes II 13. Part of Established District Point'I? No II Point'I? No II Point'I? No II Point'I? No II 14. History and Significance There is a small bay on the west facade and a bell tower on the peak of the roof. on the east. The first church was built in 1858, and a portion used in reconstruction in 1878. First Church was erected by missionary Baptists. 44. Hescription of Environment and Outbuildings The Church is located in a rural area of the county. There is a cemetery on the south side of the building. 45. Sources of Information Serversal of the source of th	0			0 4	Ven
24. Owner's Name & Address. In #423 Moved II etc. 9. Ccordinates UTM Board of Elders 37. Condition 10. Sile it Structure II Board of Elders 37. Condition 10. Sile it Structure II Denver, MO. 6Huhl Yes II 10. Sile it it Structure II Denver, MO. 6Huhl Yes II 10. On National Yes II 12 Is II Yes II Promas W. Carneal 38. Preservation Yes II 13. Part of Established District Point'I Yes II Promas W. Carneal 39. Endangered? Yes II 13. Part of Established District Point'I? No II Point'I? No II Point'I? No II Point'I? No II 14. History and Significance There is a small bay on the west facade and a bell tower on the peak of the roof. on the east. The first church was built in 1858, and a portion used in reconstruction in 1878. First Church was erected by missionary Baptists. 44. Hescription of Environment and Outbuildings The Church is located in a rural area of the county. There is a cemetery on the south side of the building. 45. Sources of Information Serversal of the source of th	· · · /	k			7 H
24. Owner's Name & Address. In #423 Moved II etc. 9. Ccordinates UTM Board of Elders 37. Condition 10. Sile it Structure II Board of Elders 37. Condition 10. Sile it Structure II Denver, MO. 6Huhl Yes II 10. Sile it it Structure II Denver, MO. 6Huhl Yes II 10. On National Yes II 12 Is II Yes II Promas W. Carneal 38. Preservation Yes II 13. Part of Established District Point'I Yes II Promas W. Carneal 39. Endangered? Yes II 13. Part of Established District Point'I? No II Point'I? No II Point'I? No II Point'I? No II 14. History and Significance There is a small bay on the west facade and a bell tower on the peak of the roof. on the east. The first church was built in 1858, and a portion used in reconstruction in 1878. First Church was erected by missionary Baptists. 44. Hescription of Environment and Outbuildings The Church is located in a rural area of the county. There is a cemetery on the south side of the building. 45. Sources of Information Serversal of the source of th	<u>v</u>	1.			ope
24. Owner's Name & Address. In #423 Moved II etc. 9. Ccordinates UTM Board of Elders 37. Condition 10. Sile it Structure II Board of Elders 37. Condition 10. Sile it Structure II Denver, MO. 6Huhl Yes II 10. Sile it it Structure II Denver, MO. 6Huhl Yes II 10. On National Yes II 12 Is II Yes II Promas W. Carneal 38. Preservation Yes II 13. Part of Established District Point'I Yes II Promas W. Carneal 39. Endangered? Yes II 13. Part of Established District Point'I? No II Point'I? No II Point'I? No II Point'I? No II 14. History and Significance There is a small bay on the west facade and a bell tower on the peak of the roof. on the east. The first church was built in 1858, and a portion used in reconstruction in 1878. First Church was erected by missionary Baptists. 44. Hescription of Environment and Outbuildings The Church is located in a rural area of the county. There is a cemetery on the south side of the building. 45. Sources of Information Serversal of the source of th		IN			e H
4 ctractery + 1 if move Board of Elders 37. Condition 16. Condition 9. Coordinates UTM Board of Elders New Hope Baptist Church 38. Preservation 17. State / 20. Open to 10. Sile it Structure // Object // Object // Yes // 38. Preservation Yes // 39. Endangend? Yes // Yes // 39. Endangend? Yes // 39. Endangend? Yes // Yes // 39. Endangend? Yes // Yes // 39. Endangend? Yes // Ye				(Explain Altered 6)	ap)
9. Coordinates UTM Let. Site Sc Sc 21 Long. Site is 10. Site is Site is Structure if 20. Open to Yes if					1 <u>1</u> 11
9. Coordinates UTM Let. Site Sc Sc 21 Long. Site is 10. Site is Site is Structure if 20. Open to Yes if	and the second sec		Board of Elders		or ch
Building M Subtrivity State in a rural area of the county. There is a cemetery on the south side of the building. 43. History and Significance This case of the county. There is a cemetery on the south side of the building. State in a rural area of the county. There is a cemetery on the south side of the building. State in a rural area of the county. There is a cemetery on the south side of the building. State in a rural area of the county. There is a cemetery on the south side of the building. State in a rural area of the county. There is a cemetery on the south side of the building. State in a rural area of the county. There is a cemetery on the south side of the building. State in a rural area of the county. There is a cemetery on the south side of the building. State in a rural area of the county. There is a cemetery on the south side of the building. State in a rural area of the county. There is a cemetery on the south side of the building. State in a rural area of the county. There is a cemetery on the south side of the building. State in a rural area of the county. There is a cemetery on the south side of the building. State in a rural area of the county. State is a rural in a rural area of the county. State is a rural in a rural in a rural area of the county. State is a rural in a rura in a rura in a rural in a rural in a rural in a rural in	11		New Hope Baptist Church		Ch
Building M Subtrivity State in a rural area of the county. There is a cemetery on the south side of the building. 43. History and Significance This case of the county. There is a cemetery on the south side of the building. State in a rural area of the county. There is a cemetery on the south side of the building. State in a rural area of the county. There is a cemetery on the south side of the building. State in a rural area of the county. There is a cemetery on the south side of the building. State in a rural area of the county. There is a cemetery on the south side of the building. State in a rural area of the county. There is a cemetery on the south side of the building. State in a rural area of the county. There is a cemetery on the south side of the building. State in a rural area of the county. There is a cemetery on the south side of the building. State in a rural area of the county. There is a cemetery on the south side of the building. State in a rural area of the county. There is a cemetery on the south side of the building. State in a rural area of the county. There is a cemetery on the south side of the building. State in a rural area of the county. State is a rural in a rural area of the county. State is a rural in a rural in a rural area of the county. State is a rural in a rura in a rura in a rural in a rural in a rural in a rural in	Long, SEA Sec 21				ur
i1. On National Yes 1/ Register? No M 12 is ii Eligible? No 1/ Polenti? No 1/ Polent? No 1/ Polent? No 1/ Polent? Polent? No 1/ Polent? No	10. Sile Is Struc	ture 11			do
11. Of Wathous 12. 15 m / Eligible? No.11 Thomas. M. Carneal neglect 13. Part of Estab. Yes 11 14. District Yes 17 Point? No.12 Thomas. M. Carneal neglect 13. Part of Estab. Yes 11 14. District Yes 17 Point?? No.12 Thomas. M. Carneal neglect 10. Visible from Yes 17 Public Road? No.12 15. Name of Established District Potent'17 No.17 Potent'17 No.17 No.14 Public Road? No.14 42. Further Description of Important Features There is a small bay on the west facade and a bell tower on the peak of the roof. on the east. The first church was built in 1858, and a portion used in reconstruction in 1878. Image: Point	Building 🕍 Ob	ject I I	26. Local Contact Person or Organization		a de la competencia de la comp
13. Pair of Estab. Yes 11 Net. District Yes 11 Net. District Yes 11 Net. District Yes 11 Potent'17 No 11 Potent		Contraction of the second	Thomas W. Carneal		6
Nist. Dist. 7 No M Potent/17 No M Potent/17 No M 15. Name of Established District 14. Distance from and Frontage on Road 32 mil 14. Distance from and Frontage on Road 32 mil 42. Further Description of Important Features There is a small bay on the west facade and a bell tower on the peak of the roof on the east. The first church was built in 1858, and a portion used in reconstruction in 1878. Image: Construction in 1878. Image: Construction in 1878. 43. History and Significance This was the first Church organized in Allen Township in 1843. The first Church was erected by missionary Baptists. Image: Construction is a cemetery on the south side of the building. 44. Description of Environment and Outbuildings The Church is located in a rural area of the county. There is a cemetery on the south side of the building. Image: Construction NWSU Hist. Survey (8. Out of 19. Revision Date(3) 45. Sources of Information Image: Construction NWSU Hist. Survey (8. Out of 19. Revision Date(3)	Constant of Constant and Constant		27. Other Surveys in Which Included	the second s	the second s
 42. Further Description of Important Feetures There is a small bay on the west facade and a bell tower on the peak of the roof. on the east. The first church was built in 1858, and a portion used in reconstruction in 1878. 43. History and Significence This was the first Church organized in Allen Township in 1843. The first Church was erected by missionary Baptists. 44. Description of Environment and Outbuildings The Church is located in a rural area of the county. There is a cemetery on the south side of the building. 45. Sources of Information See Appendix 45. Sources of Information See Appendix 45. Particular (45. Prepared by T. Carneal 47. Organization NWMSU Hist. Survey 48. Description Date(5) 		Noll		Public Road? No 🖌	a market
42. Further Description of Important Features There is a small bay on the west facade and a bell tower on the peak of the roof on the east. The first church was built in 1858, and a portion used in reconstruction in 1878. Image: Construction in 1878. 43. History and Significance This was the first Church organized in Allen Township in 1843. The first Church was erected by missionary Baptists. 44. Description of Environment and Outbuildings The Church is located in a rural area of the county. There is a cemetery on the south side of the building. 45. Sources of information See Appendix 45. Prepared by T. Carmenl 47. Organization NVMMSU Hist. Survey 48. Date [49. Revision Date(5)]	15. Name of Established District				1 allows
 42. Further Description of Important Features There is a small bay on the west facade and a bell tower on the peak of the roof on the east. The first church was built in 1858, and a portion used in reconstruction in 1878. 43. History and Significance This was the first Church organized in Allen Township in 1843. The first Church was erected by missionary Baptists. 44. Description of Environment and Outbuildings The Church is located in a rural area of the county. There is a cemetery on the south side of the building. 45. Sources of Information See Appendix 				l ¹ ₂ mi	
of the roof. on the east. The first church was built in 1858, and a portion used in reconstruction in 1878. 43. History and Significance This was the first Church organized in Allen Township in 1843. The first Church was erected by missionary Baptists. 44. Description of Environment and Outbuildings The Church is located in a rural area of the county. There is a cemetery on the south side of the building. 45. Sources of Information See Appendix 46. Prepared by The Church is located in a rural area of the county. There is a cemetery on the south side of the building. 45. Description of Information See Appendix					97
43. History and Significance This was the first Church organized in Allen Township in 1843. The first Church was erected by missionary Baptists. 44. Description of Environment and Outbuildings The Church is located in a rural area of the county. There is a cemetery on the south side of the building. 45. Sources of Information See Appendix 46. Prepared by T. Carneal 47. Organization WMSU Hist. Survey 48. Date [49. Revision Date(5)]					2
43. History and Significance This was the first Church organized in Allen Township in 1843. The first Church was erected by missionary Baptists. 44. Description of Environment and Outbuildings The Church is located in a rural area of the county. There is a cemetery on the south side of the building. 45. Sources of Information See Appendix 46. Prepared by T. Carneal 47. Organization NMMSU Hist. Survey 48. Date [49. Revision Date(s)]				Alter and	ų ų
43. History and Significance This was the first Church organized in Allen Township in 1843. The first Church was erected by missionary Baptists. 44. Description of Environment and Outbuildings The Church is located in a rural area of the county. There is a cemetery on the south side of the building. 45. Sources of Information See Appendix 46. Prepared by T. Carneal 47. Organization NMMSU Hist. Survey 48. Date [49. Revision Date(s)]	portion used in reconstruction	n in l	.878.	and a series of the series of	Nan
43. History and Significance This was the first Church organized in Allen Township in 1843. The first Church was erected by missionary Baptists. 44. Description of Environment and Outbuildings The Church is located in a rural area of the county. There is a cemetery on the south side of the building. 45. Sources of Information See Appendix 46. Prepared by T. Carneal 47. Organization NMMSU Hist. Survey 48. Date [49. Revision Date(s)]					ne(a
This was the first Church organized in Allen Township in 1843. The first Church was erected by missionary Baptists. 44. Description of Environment and Outbuildings The Church is located in a rural area of the county. There is a cemetery on the south side of the building. 45. Sources of Information See Appendix 46. Prepared by T. Carneal 47. Organization NWMSU Hist. Survey 48. Date [49. Revision Date(s)					-
This was the first Church organized in Allen Township in 1843. The first Church was erected by missionary Baptists. 44. Description of Environment and Outbuildings The Church is located in a rural area of the county. There is a cemetery on the south side of the building. 45. Sources of Information See Appendix 46. Prepared by T. Carneal 47. Organization NWMSU Hist. Survey 48. Date [49. Revision Date(s)				/	
by missionary Baptists. 44. Description of Environment and Outbuildings The Church is located in a rural area of the county. There is a cemetery on the south side of the building. 45. Sources of Information See Appendix 46. Prepared by T. Carneal 47. Organization NWMSU Hist. Survey 48. Date [49. Revision Date(5)]					-
 44. Description of Environment and Outbuildings The Church is located in a rural area of the county. There is a cemetery on the south side of the building. 45. Sources of Information See Appendix 46. Prepared by T. Carneal 47. Organization NWMSU Hist. Survey 48. Date [49. Revision Date(5) 		ganize	d in Allen Township in 1843. The	first Church was erected	
The Church is located in a rural area of the county. There is a cemetery on the south side of the building. 45. Sources of Information See Appendix 46. Prepared by T. Carneal 47. Organization NWMSU Hist. Survey 48. Date [49. Revision Date(5)	by missionary Baptists.		10 A.		
The Church is located in a rural area of the county. There is a cemetery on the south side of the building. 45. Sources of Information See Appendix 46. Prepared by T. Carneal 47. Organization NWMSU Hist. Survey 48. Date [49. Revision Date(5)			×.		l .
The Church is located in a rural area of the county. There is a cemetery on the south side of the building. 45. Sources of Information See Appendix 46. Prepared by T. Carneal 47. Organization NWMSU Hist. Survey 48. Date [49. Revision Date(5)		(A. a a ² · · · · · · · · · · · · · · · · · · ·	5. 		
side of the building. 45. Sources of Information See Appendix 46. Prepared by T. Carneal 47. Organization NWMSU Hist. Survey 48. Date [49. Revision Date(s)	44. Description of Environment and Outbui	ldings			
45. Sources of Information See Appendix 47. Organization NWMSU Hist. Survey 48. Date [49. Revision Date(s)		ural a	rea of the county. There is a cem	etery on the south	
See Appendix 47. Organization NWMSU Hist. Survey 48. Date [49. Revision Date(s)	side of the building.				- Contraction of the second
See Appendix 47. Organization NWMSU Hist. Survey 48. Date [49. Revision Date(s)	45. Sources of Information			46. Prepared by	- Contraction of the second seco
47. Organization NWMSU Hist. Survey 48. Date (49. Revision Date(s)					
48. Date 49. Revision Date(s)	and the second		4	47. Organization	
					100

Abstract

11-61 Mar 41

History of Gentry and Worth Counties. St. Joseph: National Historical Co., 1882.

CARACTER AND A CARACTER STORE STORE AND A CARACTER AND A CARACTER AND A CARACTER AND A CARACTER AND A CARACTER

Illustrated Historical Atlas of Worth County, MO. Philadelphia, PA: Edwards Brothers, 1877.


Letter from Mary Ray, 2206 Ridgefield Rd., Columbia, MO 65201. October 16, 1979 and November 30, 1979.

And an Address in the second of the second states

On site observation.

Plat Book of Worth County, MO. Rockford, IL:W.W. Hixson & Co., 1925.

Standard Atlas of Worth County MO. Chicago, IL: George A. Ogle & Co., 1902.





HISTORIC IN	VENTORY	JOA5001-003	4
	esent Name(s)		42360 FBB
2. County	unt House		No.
and the second se	ther Name(s)	an ann an Martin ann ann ann ann ann ann an Ann an Ann an Ann ann a	36
3. Location of Negatives			1000
Carneal's Office 6. Specific Location	16. Thematic Category	28. No. of Stories	- 2
2 mi S of Allendale on Rt C	Architecture	29. Basement? Yes ()	2. County Worth
	17. Date(s) or Period	No M	rth
7. City or Town If Rural, Township & Vicinit	Unknown y 18. Style or Design	30. Foundation Material Limestone	~
Allen TWP	Four Square	31. Wall Construction	
8. Sile Plan with North Arrow K	19. Architect or Engineer	Frame	
ROCK CREE	Unknown 20. Contractor or Builder	32. Roof Type & Material	
316	Unknown	Hip/asbestos 33. No. of Bays	A
	21. Original Use, if apparent	Front 2 Side 2	
	Residence 22. Present Use	34. Wall Treatment Weatherboard	unt
N N	Residence	35. Plan Shape Square	Ho
170	23. Ownership Public I I	38. Changes Addition () (Explain Altered 6)	Present Name(s Hunt House
& drive .	24. Owner's Name & Address,	(Explain Altered 6) in #42) Moved / (() s)
	It known R.L. Hunt	37. Condition	
9. Coordinates UTM	R.F.D.	Interior good	
Let. SW4 Sec 4 Long. W (TW D 2011	25. Open to Yes 11	Exterior 38. Preservation Yes of	
10. T 65N R 30W Site 12 Structure f	Public? No 🕊	Underway? No I /	and the second
Building M Object (zo. Local Contact relation of organization	39. Endangered? Yes I I By What? No W	
11. On National Yes // 12. Is It Yes / Register? No 12 Eligible? No /			
13. Part of Estab. Yes I 14. District Yes I Hist. Dist.? No 55 Potent'l? No J		40. Visible from Yes & Public Road? No 17	
15. Name of Established District	-	41. Distance from and	
		Frontage on Road 50' D	
42. Further Description of Important Features			5
There is a wraparound porch on the roof is supported on Tuscan column		the war	Other Name(s)
Tool is supported on Tuscan cord	•	San Jammin	Narr
	2		10(3)
43. History and Significance			
Typical of many small rural hame	s in the county.		
×			
44. Description of Environment and Outbuildings			
and the second s	rea on a farm. There are numerous :	farm huildings on the	
property.		bullation on one	
45. Sources of Information See appendix		46. Prepared by T. Carneal	
· · · · · · · · · · · · · · · · · · ·	· · · · ·	47. Organization	
	÷	NWMSU Hist. Survey	
		48. Date 49. Revision Date(s) 7/16/80	

Abstract

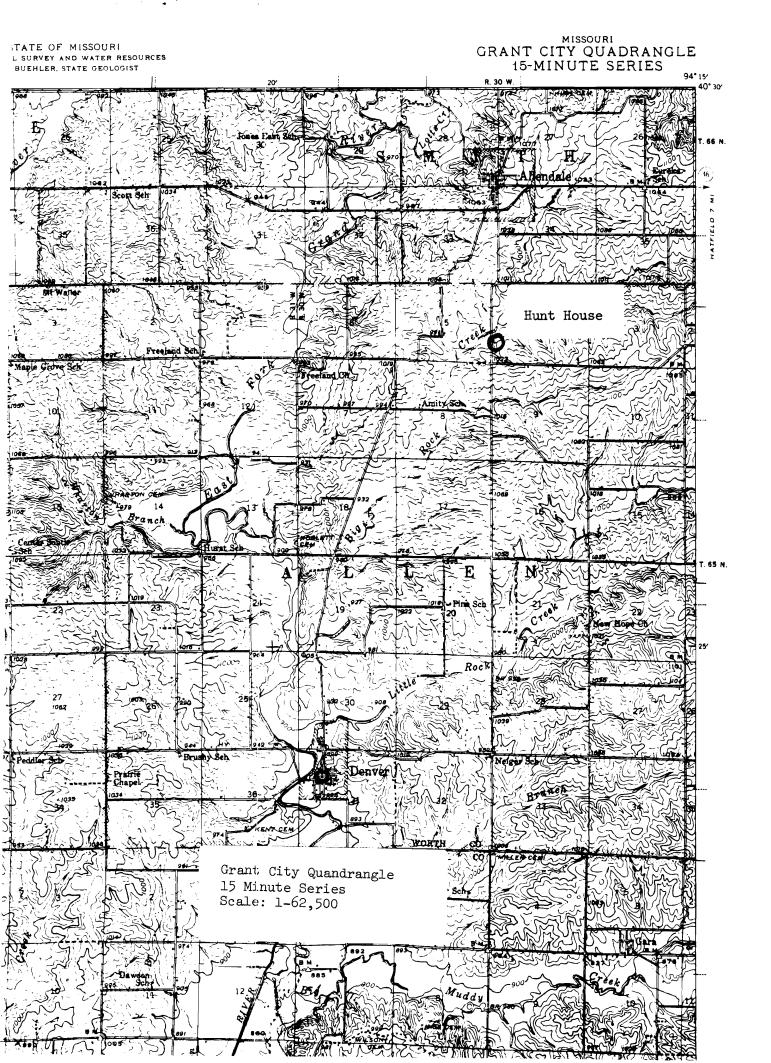
History of Gentry and Worth Counties. St. Joseph: National Historical Co., 1882.

<u>Illustrated Historical Atlas of Worth County, MO.</u> Philadelphia, PA: Edwards Brothers, 1877.

On site observation.

Plat Book of Worth County, MO. Rockford, IL:W.W. Hixson & Co., 1925.

Standard Atlas of Worth County MO. Chicago, IL: George A. Ogle & Co., 1902.





HISTORIC IN	VENTORY	DOASOO1-004	
	aseni Name(s)		1. NO. 37
2. County Ro	ss House		0
	her Name(s)		
3. Location of Negatives Carneal's Office			
6. Specific Location	16. Theinatic Category	28. No. of Stories 2	WO.N
2 mi S of Allendale on Rt C and	Architecture 17. Date(s) or Period	29. Basement? Yes 🕅	Worth
l mi E on a gravel road	circa 1870	30. Foundation Material	1 1
7. City or Town If Rural, Township & Vicinity	and a second	Limestone	Contraction of the local data
Allen TWP 8. Site Plan with North Arrow	Rural Greek Revival	31. Wall Construction Frame	
c. She Plan with North Arrow	Unknown	32. Roof Type & Material	and the second
· · · · · · · · · · · · · · · · · · ·	20. Contractor or Builder	Gable/asbestos	
n L L	21. Original Use, if apparent	33. No. of Bays Front Side	4. 17
N	Residence	34. Wall Treatment	Ross House
	22. Present Use	Asbestos siding 35. Plan Shape Ell	H SOL
	Residence 23. Ownorship Public !!	36. Changes Addition ()	ous
ROUTE AA	Private M	(Explain Aliered ()	e e
	24. Owner's Name & Address, if known	in #42) Moved #1	ant of the
6. Coordinates UTM	Charles D. Ross R.F.D.	Interior	and
Lat. CTIL Cool	Grant City_MO_64456	Exterior	and the second
T 59N R 30V	25. Open to Yes II Public? No M	38. Preservation Yes ₩ Underway? No 1 /	
10. Site It Structure I/ Building M Object I	26. Local Contact Person or Organization	39. Endangered? Yes 11	
11. On National Yes 17 12 Is It Yes 17	Thomas W. Carneal	By What? No 🕼	
Register? No M Eligible? No // 13. Part of Estab. Yes 11 14. District Yes 1		40. Visible from Yes K	
Hist. Dist.? No M Potent'l? No I		Public Road? No I /	
15. Name of Established District		41. Distance from and Frontage on Road	
54		75' D	
42. Further Description of Important Features			U
There is an oval window on the se			Other
The porch roof on this facade is a are small roof returns on the gabl		10-10 MIL	
			Name(a)
			101
43. History and Significance		1	2
	2. Ku		
	35.		-
44. Description of Environment and Outbuildings			
	rural area with numerous farm build	lings on the property.	
		THOU ON THE PROPERTY.	
AF D			
45. Sources of Information See appendix		46. Prepared by T. Carneal	
see appendix		47. Organization	
	8	NWMSU Hist. Survey 48. Date 49. Revision Date(s)	
		7/16/80	
		the interview of the second second second	

Abstract

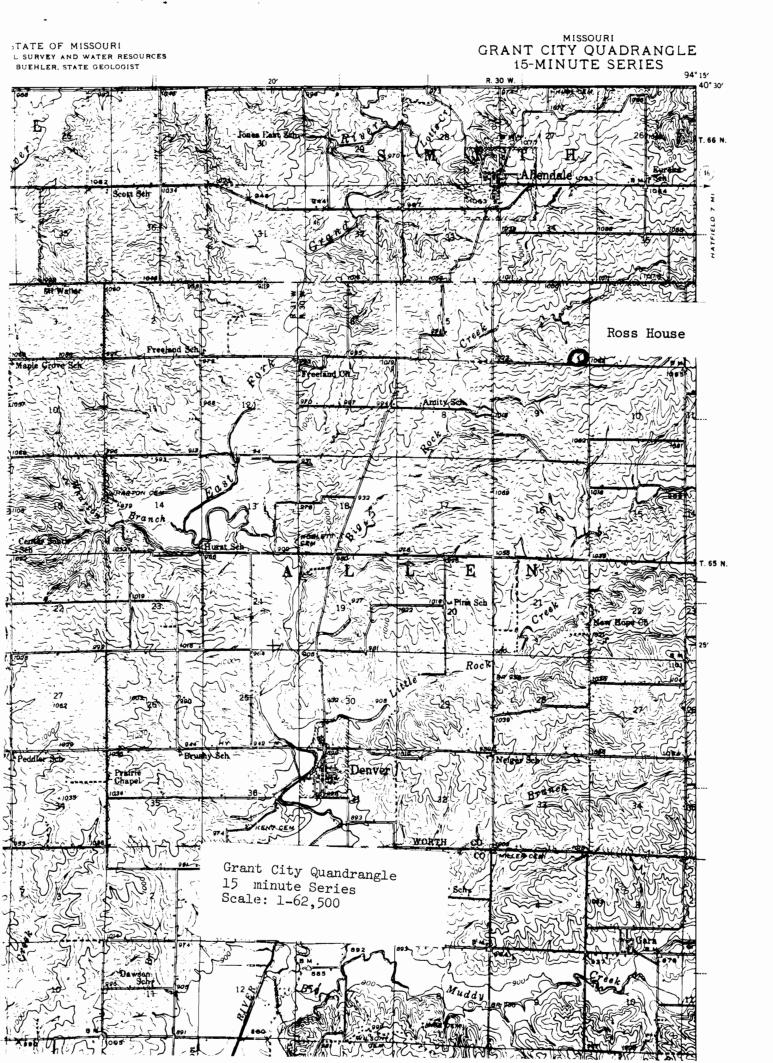
History of Gentry and Worth Counties. St. Joseph: National Historical Co., 1882.

<u>Illustrated Historical Atlas of Worth County, MO.</u> Philadelphia, PA: Edwards Brothers, 1877.

On site observation.

Plat Book of Worth County, MO. Rockford, IL:W.W. Hixson & Co., 1925.

Standard Atlas of Worth County MO. Chicago, IL: George A. Ogle & Co., 1902.





HISTORIC IN	VENTORY wa	AS001-005	
	sent Name(s)		
: 39 2. County F.	C. Grace Warehouse		39 39
and the second sec	ter Name(s)	₩₩₩₩₩₩₩₩₩₩₩₩₩₩₩₩₩₩₩₩₩₩₩₩₩₩₩₩₩₩₩₩₩₩₩₩₩	Ì
	d School		
6. Specific Location	16. Thematic Calegory	28. No. of Stories 2	N.N.
On Rt. M at the east edge of Denver, MO.	Architecture/society 17. Date(s) or Period	29. Basement? Yas 🕸 No 1 /	2. County Worth
	circa 1920	30. Foundation Material	d'h
7. City or Town If Rural, Township & Vicinity Denver, MO 64441	18. Style or Design Vernacular	Cement Block 31. Wall Construction	
8. Site Pian with North Arrow	19. Architect or Engineer	Frame	
	Unknown	32. Roof Type & Material	
ROUTE M	20. Contractor or Builder Unknown	Hip/asbestos 33. No. of Bays	A
	21. Original Usa, if apparent	Front 2 Side 14	4. Present Name(s) F.C. Grace W
	School	34. Wall Treatment Weatherboard	esen
4 1 4 1 11	Warehouse	35. Plan Shape Rectangle	ot Nan Grac
JN .	23. Ownership Public I Private M	36. Changes Addition () (Explain Altered ()	ce
DENVER	24. Owner's Name & Address,	in #42) Moved # (s) Wareho
	it known F.C. Grace	37. Condition Interior poor	eho
9. Coordinates UTM Lot. NW4 Sec 31	Denver, MO 64441	Exterior poor	SUG
T 65N R 30W	25. Open to Yes II Public? No M	38. Preservation Yes //	
10. Site 1k Structure 11 Building M Object 14	Public? No M 26. Local Contact Person or Organization	Underway? No pd 39. Endangered? Yes K	
11. On National Yes I/ 12. Is it Yes I/ Register? No M Eligible? No I/	Thomas W. Carneal	By What? No ((
13. Part of Estab. Yes 11 Nat. Dist.? No bt Potent'l? No 17	27. Other Surveys in Which Included	40. Visible from Yes D Public Road? No FY	
15. Name of Established District		41. Distance from and	時間
		Frontage on Road	
42. Further Description of Important Features			. 9
There are 4/4 pane double hung	sash windows. There is a bell	and the particular	off, 01d
tower on the north facade.		1 IM	SC
			Nime(s) chool
			(a;)]
43. History and Significance			
This was the school in Denver b	efore the recent consolidation and	the movement of students	
into Grant City.	λ.		
			1
44. Description of Environment and Outbuildings			
The structure is located in a s	mall rural community.		
45. Sources of Information		46. Prepared by	
Con annu li		T. Carneal	
See appendix		47. Organization NWMSU Hist, Survey	
		48. Date 49. Revision Date(s) 7/16/80	

Abstract


History of Gentry and Worth Counties. St. Joseph: National Historical Co., 1882.

<u>Illustrated Historical Atlas of Worth County, MO.</u> Philadelphia, PA: Edwards Brothers, 1877.

On site observation.

Plat Book of Worth County, MO. Rockford, IL:W.W. Hixson & Co., 1925.

Standard Atlas of Worth County MO. Chicago, IL: George A. Ogle & Co., 1902.





HISTORIC INVENTORY WO ASOOI - COOL

1. No.	4. Pres	ent Name(s)		CALCULAR .	1
. 40 2. County	F.C	. Grace Building		04	20
Worth	CONTRACTOR OF CONT	er Name(s)	₩₩.₩₩₩₩₩₩₩₩₩₩₩₩₩₩₩₩₩₩₩₩₩₩₩₩₩₩₩₩₩₩₩₩₩₩₩	-	
3. Location of Negatives		m Building			
Carneal's Office				â	
6. Specific Location	and the second se	16. Thematic Calegory	28. No. of Stories 1		3
	ntown Denver, MO	Architecture		5	
		17. Date(s) or Period	No1/	orth.	2
		1912	30. Foundation Material		Nor
7. City or Town If Rura	al, Township & Vicinity	18. Style or Design	Cement Block	di la	
Denver, MO 6441		Vernacular	31. Wall Construction		
8. Sile Plan with North Ar	TOW	19. Architect or Engineer	Cement Block	il la	
		Unknown	32. Roof Type & Material	and a second	
.		20. Contractor or Builder	Flot /tom		
. 11		Unknown	33. No. of Bays n/a Front Side	·= !	6
1	'N HUCD	21. Original Use, if apparent		54.	ø
N	DENVER	Store	34. Wall Treatment	C. Gr	1
	140	22. Present Use	Cement Block		
		Store	35. Plan Shape Rectangle	5.5	21
ROL	UTE M	23. Ownership Public I I	36. Changes Addition ()	ace Bi	3
		Private 🛱	(Explain Allored 6) in #42) Moved #1	PU	-
CITY		24. Owner's Name & Address, it known		Ľ	
PARK		F.C. Grace	37. Condition Interior fair	13.	
지하는 비슷하는 것은 것 같은 것 같은 것 같은 것 같이 없다. 것 같은 것 같	UTM	Denver, MO 64441	C	20	
Long. NW4 Sec 31			Conservation and the second se	Contraction of the local distribution of the	
<u>T 65N R 301</u>		25. Open to Yes 12 Public? No 11	38. Preservation Yes M Underway? No 1/		
10. Site 1k Building M	Structure 1/ Object 1/		and a state of the second		
Construction and a support of the support		26. Local Contact Person or Organization	39. Endangernd? Yes / / By What? No M		
11. On National Yes 17 Register? No M	12. Is It Yes I / Eligible? No I I	Thomas W. Carneal			
13. Part of Estab. Yes 11	14. District Yes I /	27. Other Surveys in Which Included	to Markle Loss	and the second se	
Hiet. Dist.? No M	Polent'l? No I		40. Visible Irom Yas 就 Public Rozd? No 17	10000	
15. Name of Established D	letrict		41. Disiance from and	-	
to mains of Lateonship of	1311161		Frontage on Road		
•			15' D		
42. Further Description of I	Important Features			C)	1
		the south facade.		10 9	į
±	0			Bram	
				8 2	
2.**		× ,		ame(s, Building	
				1.1	
				<u>р</u> .	
				pg.	
43. History and Significanc					
0	example of cemer	t block construction which is ver	y unusual for		
Worth County.					
		5	l.		
44. Description of Environm	nent and Outbuildings	۲۰٬۰۰۰ - ۱۹۹۹ - ۲۰۰۰ - ۲۰۰۰ - ۲۰۰۰ - ۲۰۰۰ - ۲۰۰۰ - ۲۰۰۰ - ۲۰۰۰ - ۲۰۰۰ - ۲۰۰۰ - ۲۰۰۰ - ۲۰۰۰ - ۲۰۰۰ - ۲۰۰۰ - ۲۰۰۰ ۲۰۰۰ - ۲۰۰۰ - ۲۰۰۰ - ۲۰۰۰ - ۲۰۰۰ - ۲۰۰۰ - ۲۰۰۰ - ۲۰۰۰ - ۲۰۰۰ - ۲۰۰۰ - ۲۰۰۰ - ۲۰۰۰ - ۲۰۰۰ - ۲۰۰۰ - ۲۰۰۰ - ۲۰۰۰ -			
The store is lo	cated in the down	town area of a small rural commun	ity.		
45. Sources of Information			46 Brongrad by		
			46. Prepared by		
See appendix		× • • *	T. Carneal 47. Organization		
			NWMSU Hist. Survey		
			48. Date 49. Revision Date(s)		
	*		7/16/80		

Abstract


History of Gentry and Worth Counties. St. Joseph: National Historical Co., 1882.

Illustrated Historical Atlas of Worth County, MO. Philadelphia, PA: Edwards Brothers, 1877.

On site observation.

Plat Book of Worth County, MO. Rockford, IL:W.W. Hixson & Co., 1925.

Standard Atlas of Worth County MO. Chicago, IL: George A. Ogle & Co., 1902.





HISTORIC IN	VENIORY	WOASO01-007	
1. No. 4. Pre:	ent Name(s)		13 -
41		x ⁿ	hJ.
6. (3)	nd Stand er Name(s)		Ļ1.
3. Location of Negatives	er reancier		
Carneal's Office			
6. Specific Location	16. Thematic Category	28. No. of Stories 1	N
On Rt. M in Downtown Denver, MO	Architecture/Society	29. Basement? Yes f	Worth
	17. Date(s) or Period	No M	rth
	circa 1912	30. Foundation Material	- Y
7. City or Town II Rural, Township & Vicinity	18. Style or Design	Cement Block 31. Wall Construction	
Denver. MO 64441 8. Site Plan with North Arrow	19. Architect or Engineer	Cement Block	
	Unknown	32. Roof Type & Material	
	20. Contractor or Builder	Octagonal Hip/wood	
ROUTEM	Unknown	33. No. of Bays n/a Front Side	
CITY PARK	21. Original Use, if apparent	and all the statements and the statement of	. Prese Band
	Band Stand 22. Present Use	34. Wall Treatment	12 14
(X) 1		35. Plan Shape Octagon	St 2
SITE	Band Stand 23. Ownership Public bi	38. Changes Addition ()	
DENVER	Private I I	Explain Aliered ()	а а
	24. Owner's Name & Address,	in #42) Moved # {	
	It known Board of Aldermen	37. Condition	
9. Coordinates UTM	Denver, MO 64441	Exterior fair	
I ANY DEC ST	25. Open to Yes 10	38. Preservation Yes	
10. <u>F 65N R 30W</u> Site 11 Structure M	Public? No 11	Underway? No 1 /	
Building [/ Object ()	26. Local Contact Person or Organization	39. Endangered? Yes ! (
11. On National Yes 1/ 12. Is It Yes 1/	Thomas W. Carneal	By What? No 🕼	
Register? No M Eligible? No r /	27. Other Surveys in Which Included		
13. Part of Estab. Yes 11 14. District Yes 11 Nist. Dist.? No 7 Potent'l? No 11		40. Visible Irom Yea M Public Road? No IV	
15. Name of Established District		41. Distance from and	
1		Frontage on Road 35' D	
		and furnishing the second s	
42. Further Description of Important Features			5
	ll shaped and topped with a flag		Xine
poor.			Y N
		1 日本 1 日本 1 日本	Name(s
			e(3)
10 Materia and Classification			
43. History and Significance			
A typical gathering place for r	iral small towns.		
	8		
			l
44. Description of Environment and Outbuildings			
		1	
The structure is located in a su	nall rural community.		
45. Sources of Information		46. Prepared by	
See appendix		T. Carneal	
	8 n	47. Organization	
		NWMSU Hist. Survey 48. Date 49. Revision Date(s)	
		7/16/80	1
		and the second	AN OWNERS TAKEN

Abstract

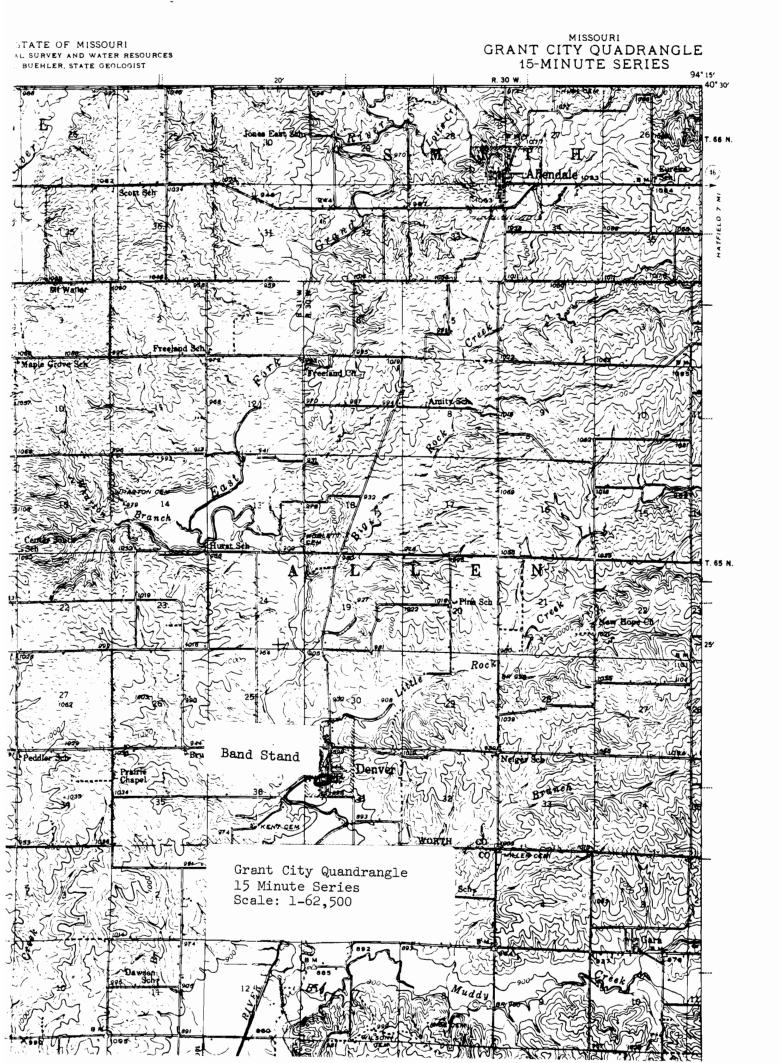
History of Gentry and Worth Counties. St. Joseph: National Historical Co., 1882.

<u>Illustrated Historical Atlas of Worth County, MO.</u> Philadelphia, PA: Edwards Brothers, 1877.

On site observation.

Plat Book of Worth County, MO. Rockford, IL:W.W. Hixson & Co., 1925.

Standard Atlas of Worth County MO. Chicago, IL: George A. Ogle & Co., 1902.





	STORY OF THE NAME	A DESCRIPTION OF A DESC	STREET, TO STREET, SOUTH	And the second	Contractor Contractor States	No. of Concession, Name
1. No.	4. Pres	sent Name(s)		Contract of the Contract of the Contract Areas	nuo the Cabillation (Inc.2017)	
. 42						42
2. County		nes House er Name(s)	anguna na julia ng pagan ting ang pang pang pang pang pang pang pan	nan produktion yang disebut ang	Aven Saw Desidentities Mean of	N.
3. Location of Negatives		er Manno(s)				1
Carneal's Office						
6. Specific Location	and banking birts	16. Thematic Calegory		28. No. of Stories	加加加速度	-
15				Beneral and a second second second	Yee All	Worth
S of Rt. M in Denver MO		Architecture 17. Date(s) or Period		29. Basement?	Yes GL	brt
				30. Foundation Materia	the state of the s	h
		circa 1900	ويوجو ويومن فرام معول الالات ومعرود	Limestone	10	
7. City or Town If Rural, Township & Denver, MO 64441	Vicinity	18. Style or Design		31. Wall Construction		
B. Silo Plan with North Arrow	an and the second second	Vernacular 19. Archilect or Engineer	den van de la den de	Frame		
BOUTE M				32. Roof Type & Mater	riat	
		20. Contractor or Builder	240-0-1-17800 mortal-right from their at 1880	Hip/asbestos	Idi	
CITY ,				33. No. of Bays		
PARK NN		21. Original Use, if apparent		Front 2 Sid	ic 2	2
				34. Wall Treatment	addressed over the stranger	one
		Residence 22. Present Use		Weatherboard		Jones House
		Residence		35. Plan Shape Souar	20	HO
drive.	•	23. Ownership	Public I I	and the second s	ddition 63	Hous
DENVER		20. Ownership	Private M		Altered 66	Se
		24. Owner's Name & Address,		in #42)	Movad / /	
		it known J.C. Jones		37. Condition	elistenie elister als disertances	2
9. Coordinates UTM		Denver, MO 6	4441	Interior goo		
Lat. NW ¹ ₄ Sec 31		Denver, MO O	444L	Exterior	107.0	
Long. T 65N R 30W		25. Open to	Yesli	38. Preservation	Yes M	質問
	ucture 11	Public?	No W	Underway?	Noil	
	Object 11	26. Local Contact Person or Orga	anization	39. Endangered?	Yesli	
11. On National Yes I/ 12. Is It	Yes 11	1		By What?	No QC	
Register? No hi Eligible?		Thomas W. Carneal 27. Other Surveys in Which Inclu	ded		¥2	
13. Part of Estab. Yes 11 14. District	Yesil	a child polyaya in which inclu	000	40. Visible Irom	Yes M	
	? Noli			Public Road?	NOFY	
15. Name of Established District				41. Distance from and		
				Frontage on Road		
bendet to de service de la construcción de la construcción de la construcción de la construcción de la constru				35' D		
42. Further Description of Important Feat	lures				and the second second	U U
There is a large two story	norch	on the yest foode with	alaborata	a brilling		9
balustrades. The wrought	iron n	on the west facade with	eraporace	A Carry	400	ine
additions.	TION D	oren prinars and shutter	sare		3	2
addi Grond.						-
		9				20
						-
				1		
43. History and Significance		na ang ang menganina hang pila tanén mengangan Anna ang kanang anini Ali sang di Kabupatén Kana Japanén di Ang	er als gelen gelegteligtet en den konstal Bresky effekt Ake	a better the state of the second state of the		
					1	
					l.	1
			5. ·			
					T.	1
44. Description of Environment and Outb	uildings					
Man house in least 1 :						
The house is located in a	small 1	rural community.				
45. Sources of Information				46. Prepared by		
and the second sec						
See appendix				47. Organization		
				NWMSU Hist. Su	rver	
		- 25		48. Date 49. Revision	Concerning on the owner of the local division of the local divisio	1
				7/16/80	Colo(5)	
				I ALOACO I	1.	-

WOAS001-008

Abstract

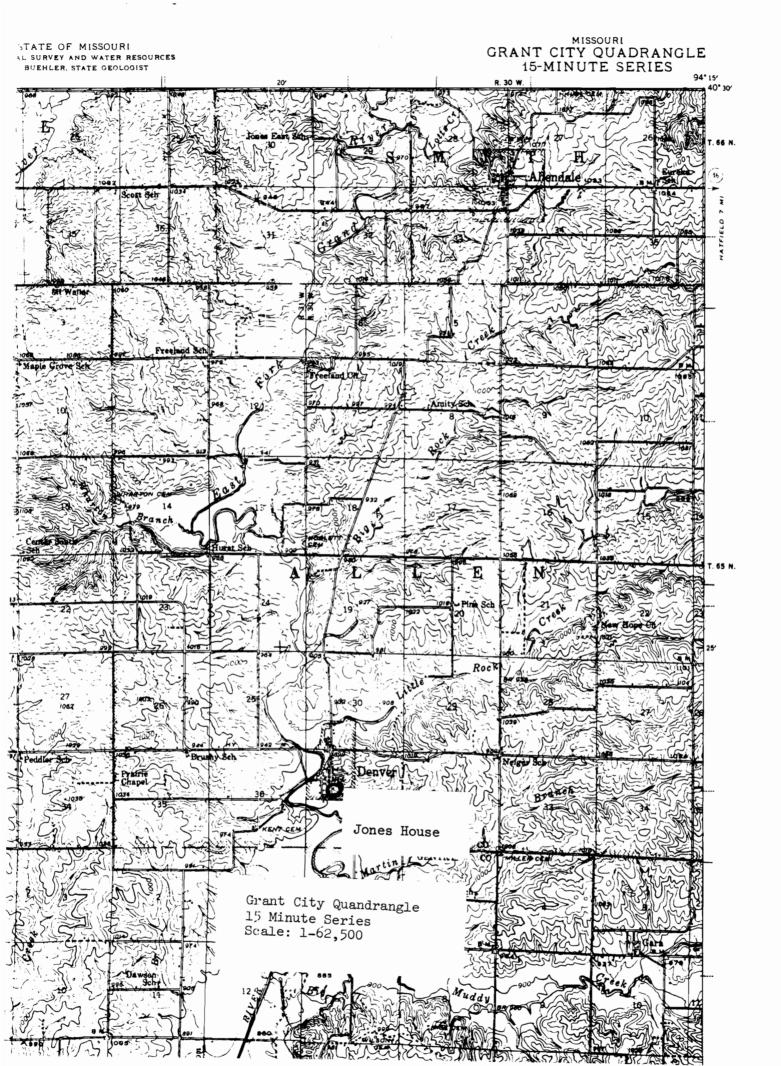
History of Gentry and Worth Counties. St. Joseph: National Historical Co., 1882.

<u>Illustrated Historical Atlas of Worth County, MO.</u> Philadelphia, PA: Edwards Brothers, 1877.

On site observation.

Plat Book of Worth County, MO. Rockford, IL:W.W. Hixson & Co., 1925.

Standard Atlas of Worth County MO. Chicago, IL: George A. Ogle & Co., 1902.





HISTORIC IN	VENTURY		WOASOO 1-009	
	ent Name(s)			
2. County Gof	f House			NO.
E. Obtinity	er Name(s)		and the second of the second secon	11
3. Location of Negatives				
Carneal's Office	16. Thematic Category	etronacionalistic vez	28. No. of Stories	
3 mi W of Hwy 169 on Rt E	Architecture		29. Basement? Yes Q	2 0
on the S side of the Rd.	17. Date(s) or Period		No I	
	circa 1890		30. Foundation Material	th.th
7. City or Town If Rural, Township & Vicinity Fletchall TWP	18. Style or Design Queen Anne		Brick 31. Wall Construction	-
8. Site Plan with North Arrow	19. Architect or Engineer		Frame	
	Unknown		32. Roof Type & Material	
	20. Contractor or Builder Unknown	l	Cross Gable/asbesto 33. No. of Bays	
	21. Original Use, if apparent		Front 2 Side irr.	G.P
ROUTE E	Residence		34. Wall Treatment	Goff House
	22. Present Use		Weatherboard	C H
	Residence 23. Ownership Pul	blic II	35. Plan Shape Asymmetric 38. Changes Addition (ous
N		vate M	(Explain Attered 6	
	24. Owner's Name & Address, It known Hannal Conference		in #42) Moved #	-
9. Coordinates UTM	Hazell Goff/et al Grant City, MO 64	1156	Interior good	Aug
Lut. NEL Sec. 6	Grant City, MO 04	+4,00	Exterior good	
T 66N R 31W	25. Open to Public?	Yas II No M	38. Preservation Yes (Underway? No f	
10. Site It Structure 11 Building M Object 11	26. Local Contact Person or Organizatio		39. Endangered? Yes I	H
11. On National Yes I/ 12. Is It Yes I/	Thomas W. Carneal		By What? No \$	
Register? No 14 Eligible? No 11	27. Other Surveys in Which Included			-
13. Part of Estab. Yes 11 14. District Yes 11 Hist. Dist.? No M Potent'l? No 11			40. Visible from Yes D Public Road? No F	
15. Name of Established District			41. Distance from and	- and
·			Frontage on Road 35' D	
42. Further Description of Important Features		NONETYCOMONIC	and the second se	5
This house has a tower on the nor	theast corner with brackets	at		#15
the cornice, an extended bay on t	he east with brackets at the			other
cornice and carpenter trimmed orn			d Andrea a	Name(s)
and turned columns support the po of the house.	rch rooi on the northeast co	rner	STREET, STREET,	ne(s)
43. History and Significance			/	4
st matory and organicance				
		4 ₁₅		
		•		Lange State
				61 15
44. Description of Environment and Outbuildings				
This is located in a rural area	on a farm.			
There are numerous farm building	s on the property.			11.1
45. Sources of Information	······································		46. Prepared by	
See appendix		×	T. Carneal	
			47. Organization NWMSU Hist. Survey	
			48. Date 49. Revision Date(s)	-
			7/16/80	何

Abstract

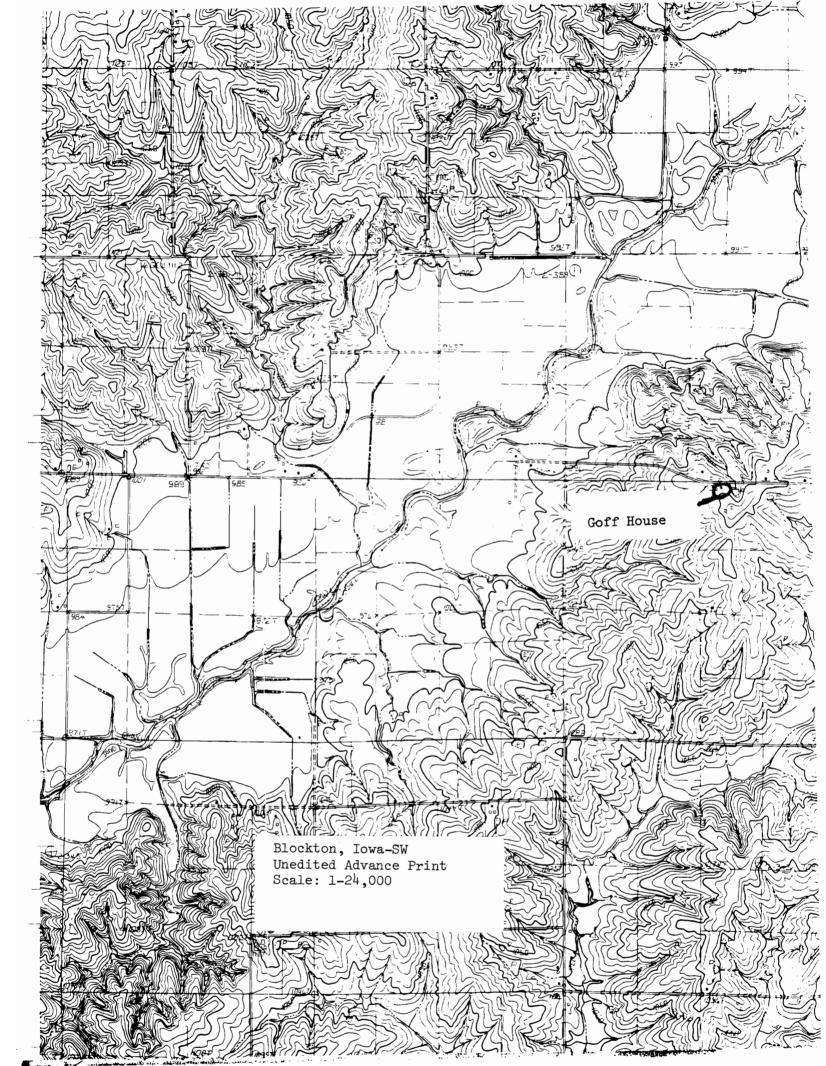
History of Gentry and Worth Counties. St. Joseph: National Historical Co., 1882.

<u>Illustrated Historical Atlas of Worth County, MO.</u> Philadelphia, PA: Edwards Brothers, 1877.

On site observation.

Plat Book of Worth County, MO. Rockford, IL:W.W. Hixson & Co., 1925.

Standard Atlas of Worth County MO. Chicago, IL: George A. Ogle & Co., 1902.





١

HISTORIC IN	VENIORY	00A5001-010	
1. No. 4. Pres	ent Name(s)		(100)000000 2
12	7 XY		120
Dell'Instantion of the	den House ar Name(s)		
3. Location of Negatives			C TRANC
Carneal's Office			ļ
8. Specific Location	16. Thematic Calegory	28. No. of Stories 2	N.N.
3 mi W of Hwy 169 on Rt E on the N side of the road.	Architecture 17. Date(s) or Period	29. Basement? Yes 🕅 No 17	Worth
the M side of the road.	circa 1890	30. Foundation Material	th
7. City or Town If Rural, Township & Vicinity	18. Style or Design	Cement Block	
Fletchall TWP	Eclectic/Italianate/Queen Anne	31. Wall Construction	
6. Site Plan with North Arrow	19. Architect or Engineer	Frame	and other
	Unknown 20. Contractor or Builder	32. Roof Type & Material gable-hip/asbestos	
	Inknown	33. No. of Bays Irr.	-
1.	21. Original Use, if apparent	Front Side	Wa
N	Residence 22. Present Use	34. Wall Treatment	rde
	Residence	Weatherboard 35. Plan Shape Asymmetrical	E N
ROUTE E	23. Ownership Public I !	36. Changes Addition ()	Warden House
RDUTE E	Private 🕅	(Explain Altered 6) in #42) Moved ()	use use
	24. Owner's Name & Address, if known	37. Condition	
9. Coordinates UTM	Fay Warden et al	Interior good	
L et	Grant City, MO 64456	Exterior good	
Long. SE4 / Sec 31 T 66N R 31W	25. Open to Yes I I	38. Preservation Yes M	
10. Site It Structure 1 / Building M Object 1 /	Public? No M	Underway? No 1 /	and the
11. On National Yes 17 12. Is It Yes 17	26. Local Contact Person or Organization	39. Endangered? Yes // By What? No 🖗	and the
Register? No M Eligible? No //	Thomas W. Carneal 27. Other Surveys in Which Included		Contraction of the Index
13. Part of Estab. Yes 11 14. District Yes 17 Hist. Dist.? No b1 Potent'l? No 17		40. Visible from Yes R	Collaboration of the second
15. Name of Established District		Public Road? No I / 41. Distance from and	- Andrews
15. Name of Established District		Frontage on Road	10.102
		35' D	
42. Further Description of Important Features			5.0
10 10 10 10 10 10 10 10 10 10 10 10 10 1	ded windows in the gable ends and	í.	Other
returns at the roof line. There porch on the southeast with balus		DD me	R
poren on one southeast wron barus	trades and ruscan corumns.		Name(s
		A CONTRACTOR OF A CONTRACTOR OFTA CONTRACTOR O	18
			-
43. History and Significance		12	
2.2019 - Streething - Constant - Consta			1
	5		ĺ
			1
44. Description of Environment and Outbuildings			
This is located in a rural area of	n a farm. There are numerous farm	building on the	
property. The barn is on a separ			
45. Sources of Information		46. Prepared by	
See appendix		T. Carneal	
. F. F. Strange	n na star na st Je star na star n	47. Organization	
		NWMSU Hist. Survey 48. Date [49. Revision Date(s)	i -
		7/16/80	

Abstract

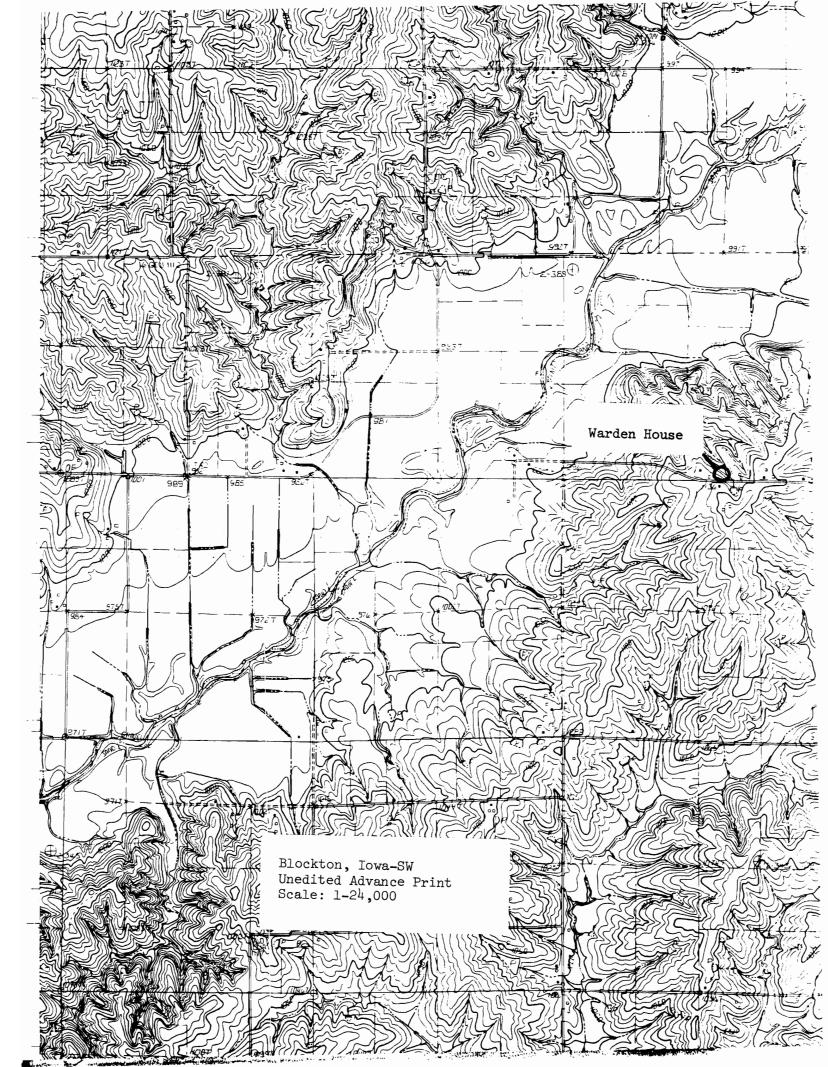
History of Gentry and Worth Counties. St. Joseph: National Historical Co., 1882.

Illustrated Historical Atlas of Worth County, MO. Philadelphia, PA: Edwards Brothers, 1877.

On site observation.

Plat Book of Worth County, MO. Rockford, IL:W.W. Hixson & Co., 1925.

Standard Atlas of Worth County MO. Chicago, IL: George A. Ogle & Co., 1902.





HISTORIC IN	VENTORY	WOA5001-01	Ì.
1. No. . 13	sent Name(s)		1000,000
	arden Barn		13
A CONTRACT OF A DESCRIPTION OF A	ner Name(s)	-	
3. Location of Negatives Carneal's Office			ALC: NO.
6. Specific Location	16. Thematic Category	28. No. of Stories 3	5 N
3 mi W of Hwy 169 on Rt E on	Agriculture	29. Basement? Yes ()	Z. County Worth
the N side of the road.	17. Date(s) or Period	No b2	th
7. City or Town If Rural, Township & Vicinity	circa 1920 18. Style or Design	30. Foundation Material Stone	
Fletchall	Round	31. Wall Construction	
B. Sile Plan with North Arrow	19. Architect or Engineer	Frame	Contractory of the Index
	Unknown 20. Contractor or Builder	32. Roof Type & Material	
	Unknown	Octagonal hip/asbestos 33. No. of Bays n/a Front Side	
\	21. Original Use, il apparent	and the state of t	. Pr
I IN	Barn 22. Present Use	34. Wall Treatment Barn Board	rde
	Barn	35. Plan Shape Octagonal	N N
ROUTE E	23. Ownership Public I I	1 36. Changes Addition ()	Warden Barn
	Private M	(Explain Altered 6) in #42) Moved ()	a.
	24. Owner's Name & Address, It known There Mondon et al	37. Condition	and a second
9. Coordinates UTM	Fay Warden et al Grant City, MO 64450	hoterior good	EVED UN
Long. SE ¹ 210 Sec 31		Exterior good	No.
10. <u>T GEN R 31W</u> 10. Site 12 Structure 17	25. Open to Yes I Public? No M		AND INCOME.
Building M Object I	26. Local Contact Person or Organization	39. Endangered? Yes //	Sac Percenter
11. On National Yes 1/ 12. Is It Yes 1/		By What? No 🕅	la de la compañía de
Register? No 14 Eligible? No 11 13. Part of Estab. Yes L1 14. District Yes (1	27. Other Surveys in Which Included		PLEO MEN
13. Part of Estab. Yes I 1 14. District Yes I / Nist. Dist.? No 14. Potent'l? No 17		40. Visible Irom Yes 🕅 Public Road? No I /	
15. Name of Established District		41. Distance from and	none e
		Frontage on Road 戈 mi.	
42. Further Description of Important Features			
	rindown of the same line and		2
This is an octagonal barn with a gable in the south facade of			Other
	Server and the server		Nerne(a)
	·		ne(a
43. History and Significance			
The barn is used for livestock	feed and for the storage of hay.		1
	a_		
e.			i F
44. Description of Environment and Outbuildings			
Moia atmosture is in a mural an		form buildings procent	
on the property.	ea on a farm. There are numerous	Tarm burrdings present	
45. Sources of Information	na sena na antenenta na sena antenenta entre entre presenta la transmisión a seconda de antenenta de antenenta Antenenta entre e	46. Prepared by	
		T. Carneal	
See appendix	· ·	47. Organization	
		NWMSU Hist. Survey	
		48. Date 49. Revision Date(s)	ſ
a binanan in haar waxaa ku	The second s	and all the highlight the second and the second	ALC: NOTION

Abstract

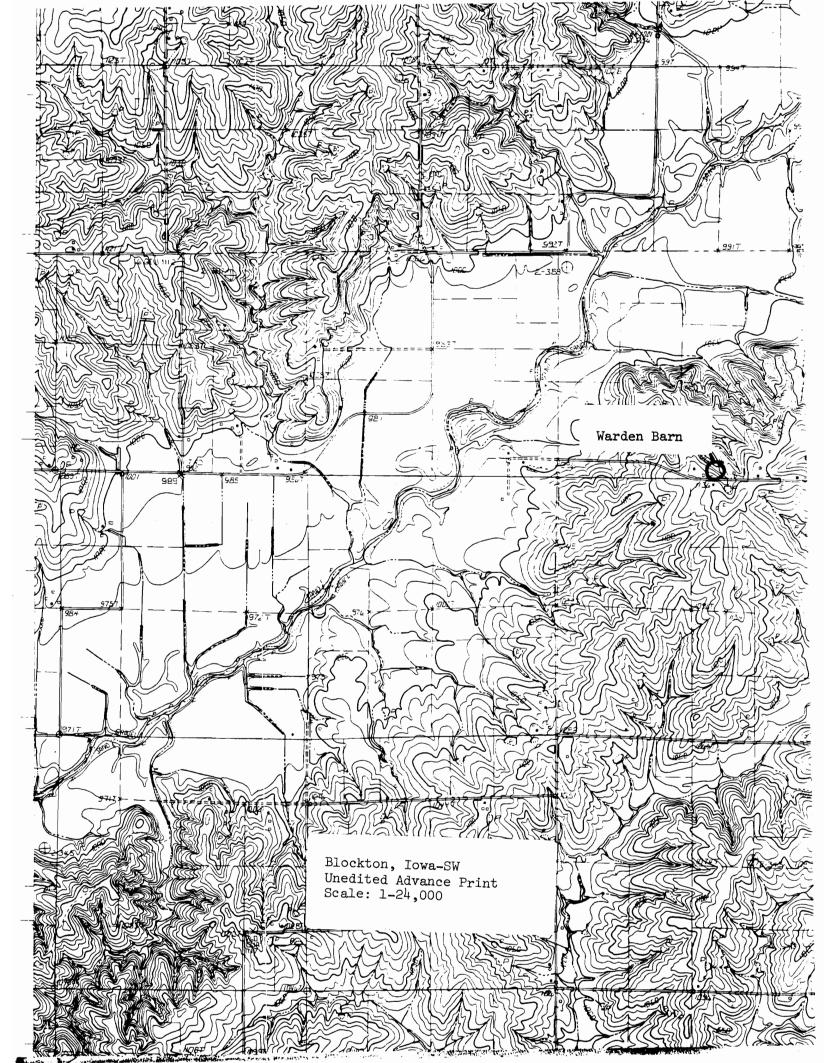
History of Gentry and Worth Counties. St. Joseph: National Historical Co., 1882.

Illustrated Historical Atlas of Worth County, MO. Philadelphia, PA: Edwards Brothers, 1877.

On site observation.

Plat Book of Worth Ccunty, MO. Rockford, IL:W.W. Hixson & Co., 1925.

Standard Atlas of Worth County MO. Chicago, IL: George A. Ogle & Co., 1902.





1. No.	4. Pre	sent Name(s)			er one con
. 14	II	ena School			14 14
2. County	6.00				14
Worth	5. 01	her Name(s)			書
3. Location of Negatives Carneal's Off	rice				
6. Specific Location		16. Thematic Category		28. No. of Stories	N
3/4 mi W of Hwy	169 on Rt E	Education		29. Basement? Yes f	TVS
on N side of roa		17. Date(s) or Period		Nol	
		Unknown		30. Foundation Material	d d
7. City or Town If Rur	al, Township & Vicinity	18. Style or Design		Stone	
	tchall TWP	Greek Revival		31. Wall Construction	
8. Sile Plan with North A	wom	19. Architect or Engineer		Frame	
ſ		Unknown 20. Contractor or Builder	Del a Matternameri que stan el anciente	32. Roof Type & Material Gable/wood shingle	100
		Unknown		33. No. of Bays	
1		21. Original Use, if apparent		Front O Side 8	1
1 _N L		School		34. Wall Treatment	Irena School
IN yn		22. Present Use	denk hij da gip nom begen tijn er en beset e	Weatherboard	ente
		Meeting Place		35, Plan Shape Rectangle	
		23. Ownership	Public 10	36. Changes Addition (Ter
ROUTE	E		Private I I	(Explain Altered 6 in #42) Moved #	100
•	· · ·	24. Owner's Name & Address,			
the state of the s		Irena Willing V	Workers	37. Condition Interior fair	
	UTM	Grant City, MO	64456	A Annual Annual Annual	
Long. SELA Sec 3	3			Construction of the second of	
T 66N R 3	1W	25. Open to Public?	Yes W	38. Preservation Yes (Underway? No f	
10. Site 12 Building M	Structure 1/ Object 1 (26. Local Contact Person or Organ		39. Endangered? Yes (
11. On National Yes 17	12. is it Yes 1/		ization	By What? No 4	
Register? No &	Eligible? No 11	Thomas W. Carneal 27. Other Surveys in Which Include	bd	Neglest	Supp.
13. Part of Estab. Yes 11	14. District Yes / /	2.1. Other periors in tonien melede		<u>Neglect</u> 40. Visible from Yes≯	5
Hist. Dist.? No M	Potent'l? No 17			Public Road? No F	
15. Name of Established D	District	-		41. Distance from and	
				Frontage on Road 50' D	
42. Further Description of	Important Features				0
There are light	ing rods on the '	building.		Concerns of the second s	
n une sur froquere (april - faith e faith - faith and the order (Apr		openiersustemplanis (1997) ob en			q
		1-6		ALL AND AND	Name
				A Real Property of the second s	ne
					3,
43. History and Significant	Ce			1	7
		8 4 8 9.24	5 V.S.W.	1201-120120120 ID-06 120	
	l that has been	converted to a meeting roo	m for the	Willing Workers	
Social club.					-
		*			
14 D					_1
44. Description of Environ	ment and Outbuildings				
This is located	in a rural far	ming area.			
Into ID IOCAVEU	IN C IULAL IAL	mang area.			
			-		
45. Sources of Information				46. Prepared by	101
See appendix	а			T. Carneal	
				47. Organization	
		a		NWMSU Hist. Survey	_
				48. Date 49. Revision Date(s) 7/16/86	
				1 17 107 00	5.0

WOA5001-012

Abstract

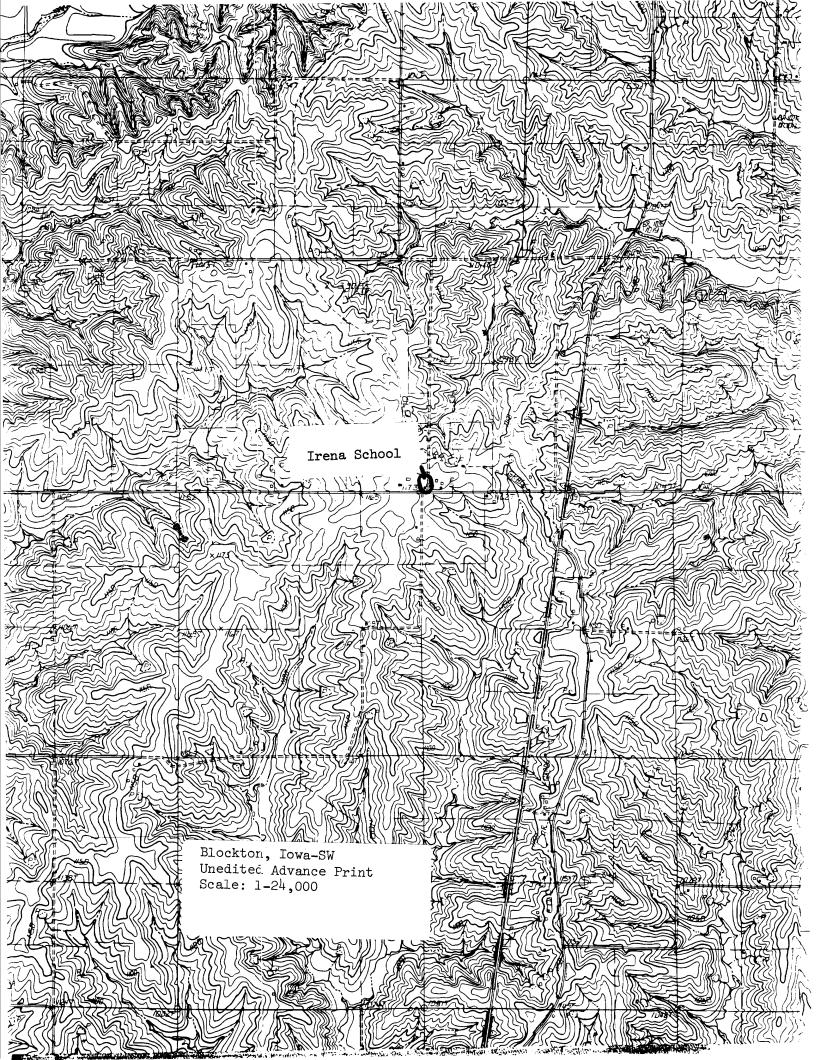
History of Gentry and Worth Counties. St. Joseph: National Historical Co., 1882.

Illustrated Historical Atlas of Worth County, MO. Philadelphia, PA: Edwards Brothers, 1877.

On site observation.

Plat Book of Worth County, MO. Rockford, IL:W.W. Hixson & Co., 1925.

Standard Atlas of Worth County MO. Chicago, IL: George A. Ogle & Co., 1902.





1. No.	4. Pre:	scnt Name(s)		Notice and
29				14
2. County		ullinger House	and an analysis and an and an an an an an and an an and an an	
Worth	5. Oih	er Name(s)		29
3. Location of Negatives	1			
Carneal's Office 6. Specific Location		16. Thematic Calegory	28. No. of Stories	
			Harrison and the statement of the statem	Worth
2 mi E of Grant City	on Hwy 46	Architecture 17. Date(s) or Period	29. Basement? Yes 🕅	01-100
			30. Foundation Material	th
7. City or Town If Rural, Toy	unable 8 Mainik	circa 1890 18. Style of Design	Stone	Contra Co
	which & Vicinity		31. Wall Construction	C.C.C.
E. Sile Plan with North Arrow	all ini	Queen Anne 19. Architect or Engineer	Frame	
b. She Fiar with North Flow		Unknown	32. Roof Type & Material	
		20. Contractor or Builder	Gable/asbestos	100
HIGHWAY	46	Unknown	33. No. of Bays Irreg.	
		21. Original Use, if apparent	Front Side	Trullinger Hous
		Residence	34. Wall Treatment	LL .
	1	22. Present Use	Weatherboard	13
	N	Residence	35. Plan Shape asymmetrical	D ga
(a)	1 IN	23. Ownership Public I !	36. Changes Addition ()	el
		Private M	(Explain Altered 6) in #42) Moved 71	H
3 × .		24. Owner's Name & Address, if known		no
		Tom Trullinger	37. Condition Interior good	SG B
9. Coordinates UTM		RFD 3	A · · · · · · · · · · · · · · · · · · ·	and and a second
Long. NW4 Sec 35		Grant City, MO 64456	Exterior good	6
T 66N R 31W	Contract Contract Contractor	25. Open to Yes I I Public? No M	38. Preservation Yes W Underway? No 1/	
10. Sile Ik Building M	Structure 1/ Object 1/			1.000
		26. Local Contact Person or Organization	39. Endangered? Yes 11 By What? No W	- diverse
11. On National Yes 17 12. Register? No M	Is It Yes I / Eligible? No 1 /	Thomas W. Carneal	-	A COL
(The state of the	District Yes ! /	27. Other Surveys in Which Included	10 Mathle form	1011
Nist. Dist.? No M	Potent'l? No 1 /		40. Visible from Yes M Public Road? No I /	Distant
15. Name of Established District			41. Distance from and	
			Frontage on Road 35' D	
			ם יכב ו	Law
42. Further Description of Import	ant Features			0
There are oval windo	ws with ornar	nents in the gable end. An eye-		00
brow of roof is loca	ted in the ga	able. The second story porch on		Other
the east has patterne	d shingles.		THE	Name(s
			THE REAL PROPERTY AND A DESCRIPTION OF A	ine
			The second s	5
		*		1
43. History and Significance			12	
45. History and Significance				
				1
			5	i
44. Description of Environment a	nd Outbuildings			
Minia home is leasted	in a munal a	was with numerous form buildings	on the property	
This nome is located	in a rurai a	area with numerous farm buildings	on the property.	
45. Sources of Information			46. Prepared by	
Management of the second se				
See appendix		· · · · · · · · · · · · · · · · · · ·	47. Organization	
		5	NWMSU Hist. Survey	
			48. Date 49. Revision Date(s)	
			7/16/80	
CONTRACTOR AND	And the Advances of	WARD DOWNER THIS MEMORY AND A DOWNER WERE REPORTED AND AND A DOWNER AND AND A DOWNER AND	AT 10 THE PART OF A DESCRIPTION OF A DATA OF A DAT	CONTRACTOR AND

WOAS001-013

Abstract

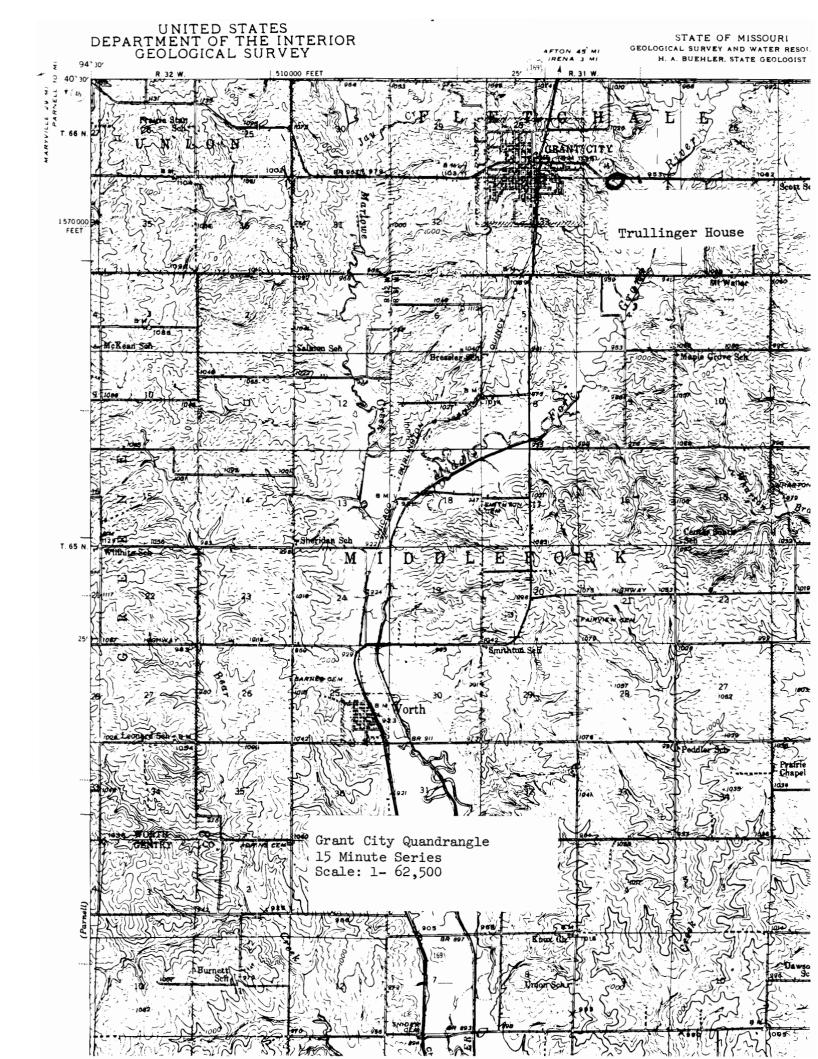
History of Gentry and Worth Counties. St. Joseph: National Historical Co., 1882.

<u>Illustrated Historical Atlas of Worth County, MO.</u> Philadelphia, PA: Edwards Brothers, 1877.

On site observation.

Plat Book of Worth County, MO. Rockford, IL:W.W. Hixson & Co., 1925.

Standard Atlas of Worth County MO. Chicago, IL: George A. Ogle & Co., 1902.





1. No.	4. Pres	ent Name(s)			1
30. 2. County		weeks to be a second		30	Ro
		es House er Name(s)		0	
3. Location of Negatives	1	or realized) () () () () () () () () () (ATTO:	
Carneal's Office	1			1	
6. Specific Location		16. Thematic Calegory	28. No. of Stories	5	2
3 mi E of Grant City on Hwy	16	Architecture	28. No. of Stories 1 29. Basement? Yes L.' No 54	lor	0
l_{2}^{1} mi N on Rt Y	40	17. Date(s) or Period	No D4	th	County
		circa 1920	30. Foundation Material	Ser .	ΥI
7. City or Town If Rural, Township &	Vicinity	18. Style or Design	Cement Block	and and a	
Fletchall	TWP	Four Square	31. Wall Construction	Linea	
Site Plan with North Arrow		19. Architect or Engineer	Frame	aprox.	
		Unknown	32. Rool Type & Material	2000	
· /		20. Contractor or Builder	Hip/asbestos 33. No. of Bays	0	-
N		21. Original Use, if apparent	Front Side	at.	\$
		Residence	34. Wall Treatment	Gates	Present
		22. Present Use	Weatherboard	Но	in an
		Residence	35. Plan Shape Square	L d	2
		23. Ownership Public I !	36. Changes Addition ()	se	amo
ROUTE Y		Private b	(Explain Altered 6)	SETT	223)
		24. Owner's Name & Address,	in #42) Moved F1	No.	
	6	It known Gates Farms Inc.	37. Condition Interior		
9. Coordinates UTM		Grant City, MO 64456			
Long. SE4 Sec 24				No.	
T 66N R 31W		25. Open to Yes I i Public? No M	38. Preservation Yes Underway? No 🕅	目前	
	ture 11		I suggest a second seco	and a	
	Yes 1./	26. Local Contact Person or Organization	39. Endangered? Yes 🕅 By What? No 17	and a	
11. On National Yes I/ 12. Is It Register? No 10 Eligible?	Norl	27. Other Surveys in Which Included	_	暂	
13. Part of Estab. Yes 11 14. District	Yes ()	27. Other purveys in which included	40. Visible from Yes M	the second	
Hist. Dist.? No M Potent'l?			Public Road? No I /	CONC	
15. Name of Established District			41. Distance from and	1 AL	
			Frontage on Road	and a second	
	S STATISTICS		35' D		Ber.
42. Further Description of Important Featu	IOS			in the second se	9
There is a gabled dormer in	the a	outh moof line			
incre is a gabied dormer in	cile a	outh root time.	to a LICENS	R	her
			IN ARX		Nar
			THE P		Name
¥			and a start of the		P.,
43. History and Significance			-1		
51				and a second	
Typical of many rural farm h	nomes	located in Worth County.			
			-		
				NOTE .	
A Development Following Contra	1			6	
44. Description of Environment and Outbut	លេខេទ្ធ				
The home is leasted in		and the numerous form buildings on	the property		
The nome is located in a ru	ral ar	ea with numerous farm buildings on	the property.		
				(Illease)	
45. Sources of Information			46. Prepared by	1	
See appendix		× .	T. Carneal	10.00	
		x v	47. Organization NWMSU Hist. Survey	11.21	
			48. Date 49. Revision Date(s)	and a second	
			7/16/80		
				Concerns.	

WOASOD1-014

Abstract

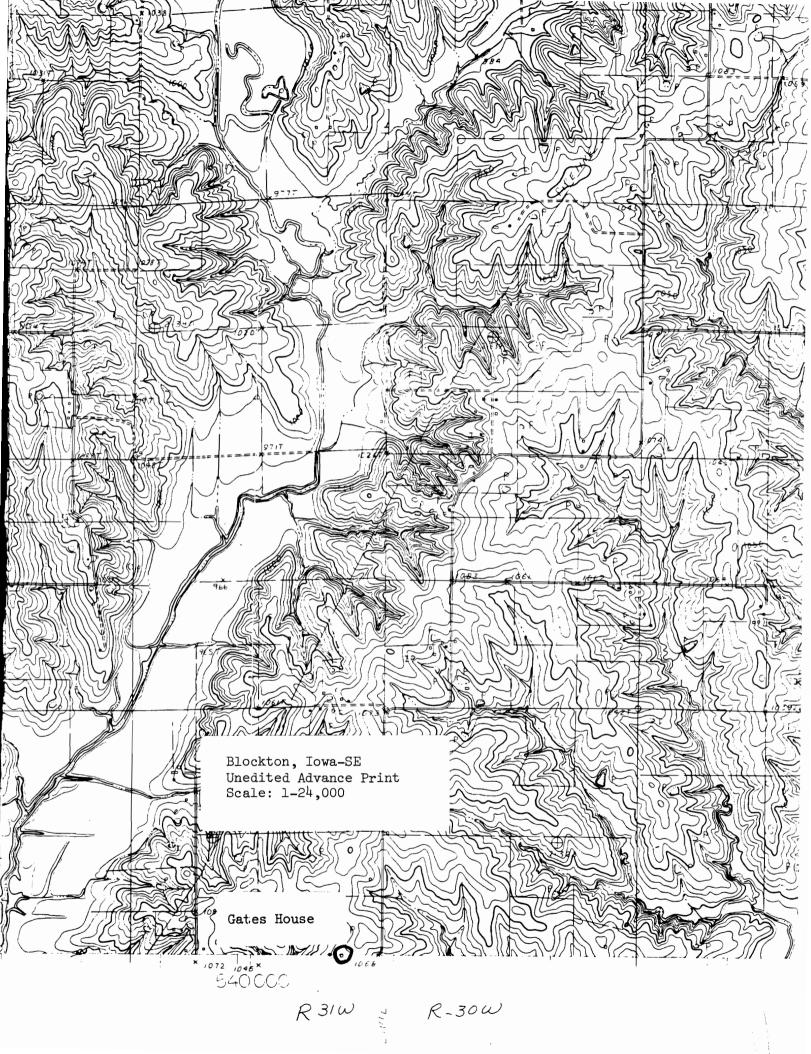
History of Gentry and Worth Counties. St. Joseph: National Historical Co., 1882.

Illustrated Historical Atlas of Worth County, MO. Philadelphia, PA: Edwards Brothers, 1877.

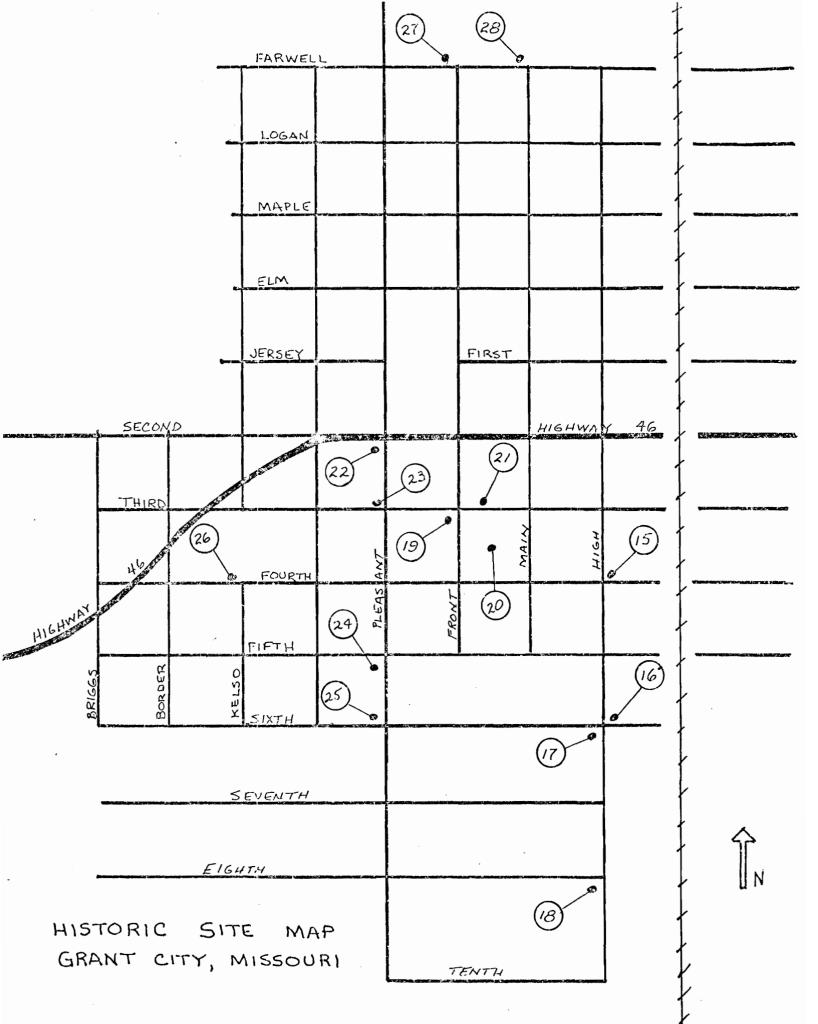
On site observation.

Plat Book of Worth County, MO. Rockford, IL:W.W. Hixson & Co., 1925.

Standard Atlas of Worth County MO. Chicago, IL: George A. Ogle & Co., 1902.







HISI	OHIC IN	VENIORY	WOASO01-015	
I. No.	4. Pres	ent Name(s)		-
. 15 2. County	Ei	ghmy House		₩o.
Worth	5. Oth	er Name(s)	ayah na mana kang akan kanang manang sa sakan dan sa	, Ч
3. Location of Negalives	T		The same of the sa	
Carneal's Offi	ce Je	sse B. Sawson House/Will Hotaling		
6. Specific Location 306 S. High		16. Thematic Category	28. No. of Stories 2 29. Basemoni? Yes Q	N C
		Architecture 17. Date(s) or Period	No 17	County Worth
		unknown	30. Foundation Material	रे च
7. City or Town If Rural,	, Township & Vicinity	18. Style or Design	Stone	lener of the second
Grant City, MO		Eclectic	31. Wall Construction	
8. Site Plan with North Arrow		19. Architect or Engineer	S2. Roof Type & Material	
	GRANT CITY	Unknown 20. Contractor or Builder	Irregular/asbestos	
		Unknown	33. No. of Bays Irreg.	à
		21. Original Use, if apparent	Front Side	臣국
	1.	Residence	34. Wall Treatment	ghi
	IN	22. Present Use	Weatherboard	By 7
	•	Residence 23. Ownership Public !!	35. Plan Shape asymmetrical 36. Changes Addition ()	Ho
FOUR	ТH	Private M	(Explain Altored 6)	Fresent Name(s) Eighmy House
	•	24. Owner's Name & Address,	in #42) Moved #1	e –
		It known Wayne Eighmy	37. Condition	
	тм	Grant City, MO 64456	Exterior excellent	
Lel. NW1 Sec 33		25. Open to Yes II	36. Preservation Yes	前
T 66N R 31W 10. Sile IL	Structure 11	Public? No 🕅	Underway? No 11	
Building M	Object I I	26. Local Contact Person or Organization	39. Endangered? Yes !!	
11. On National Yes I /	12.1s.1t Yes.1/	Thomas W. Carneal	By What? No 🕼	
Register? No 🕅	Eligible? No 11	27. Other Surveys in Which Included	A Weither the	
13. Part of Estab. Yes II Hist. Dist.? No 14	14. District Yes // Potent'l? No //		40. Visible from Yes W Public Road? No I V	Contraction of the local distribution of the
15. Name of Established Dis	strict		41. Distance from and	
			Frontage on Road 501 D	
			and the second	
42. Further Description of In	nportant Features		NAME: NO.	DO
		supported by brackets in the middl		Daws
		has stained glass windows. There		son N
is a porch on the the south.	e south and a do	rmer with ornate windows also on		S
one south.		۰. ب		ne(s; House
43. History and Significance			12	/Hot
		nt City from the Denver, MO area w	to a chaolou in dura	ີເລີ
		iside of the square. His daughter	-	aling
		kton, IA immediately after their n		
		. Jesse Dawson was a brother of J		Hous
44. Description of Environm				lse
	-			
This is located :	in the residenti	al area of a small town.		
				1000
45. Sources of Information			46. Prepared by	
See appendix			T. Carneal 47. Organization	
			are organization	45 C

NWMSU Hist, Survey 48. Date 49. Revision Date(s)

7/16/80

Eighmy House #43 Appendix

and also a native of Casey County, Kenutcky.

Worth County #45 Appendix

Abstract

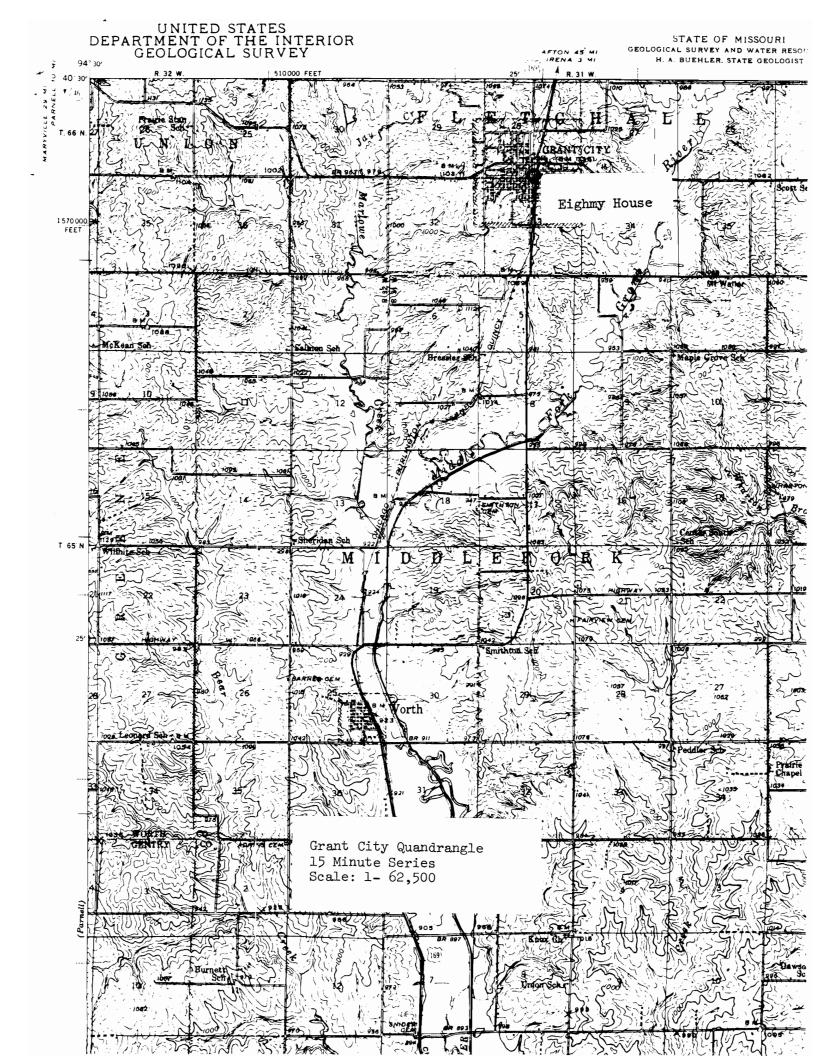
History of Gentry and Worth Counties. St. Joseph: National Historical Co., 1882.

Illustrated Historical Atlas of Worth County, MO. Philadelphia, PA: Edwards Brothers, 1877.

On site observation.

Plat Book of Worth County, MO. Rockford, IL:W.W. Hixson & Co., 1925.

Standard Atlas of Worth County MO. Chicago, IL: George A. Ogle & Co., 1902.





1. No.	4. Present Name(s)		-
. 16	Friedman House		No.
2. County		and the second	16
Worth	5. Other Name(s)		0
3. Location of Negalives Carneal's Office	John C. Dawson House/Alan Robertson He	ouse	
Construction of the second			
6. Specific Location	16. Thematic Calegory	and the second s	2.0
NE cor of 6th and High Stree	t Architecture	29. Basement? Yes 0 No 17	Worth
	1881	30. Foundation Material	47
	and the second s	Brick	
7. City or Town II Rural, Township & V		31. Wall Construction	
Grant City, MO 64456 8. Sile Plan with North Arrow	Eclectic		
	19. Architect or Engineer	32. Roof Type & Material	
GRANT CITY	Unknown 20. Contractor or Builder		á -
		hip-gable/asbestos	
	Unknown 21. Original Use, if apparent	Front Side	
3		34. Wall Treatment	11
STE IN	Residence 22. Present Use	Weatherboard	eo
		35. Plan Shape asymmetrical	1 au
heesend .	23. Ownership Public !!	38. Changes Addition ()	Friedman Hous
SIXTH	Private M	(Explain Allered 6)	Ho
	24. Owner's Name & Address,	in #42) Moved F1	sne
	It known Nathan Friedman	37. Condition	0 O
9. Coordinates UTM		Interior	8
Let. NWI Son 22	Grant City, MO 64456	Exterior good	all the second se
Long. T-66N R 31W	25. Open to Yes I I	38. Preservation Yes &	
	ture 1/ Public? No W	Underway? No I /	
Building M Ob	ject 1 26. Local Contact Person or Organization	39. Endangered? Yes !!	
11. On National Yes I/ 12. Is II	Yes 11 Thomas W. Carneal	By What? No 💖	No.
Register? No 14 Eligible?	No 11 27. Other Surveys in Which Included		N.M.C.
	Yes 11	40. Visible from Yes 🕅	
Hist. Dist.? No M Potent'l?	NoTI	Public Road? No IY	
15. Name of Established District		41. Distance from and Frontage on Road	1
		50' D	
		and the second se	
42. Further Description of Important Featur			Daw
	porch on the west and south which has	A	1SC
	columns on a spindle balustrade.		p a
	with dentil trimmed fascia. The	AT IL TO SHOP	HI
dormers on the south and wes	t have semi-circular, mullioned windows.	E TOWN IN MANY T	ouc
		No. of Concession, and the owner where	Se,
			Rd
43. History and Significance			rson House/Robertson
15 I.S.			ert
	of Casey County, KY and was born July 4,		SO
	nd Millie Dawson. In 1851, the family m		ă
	farm. Beginning in 1858, he was in the		HO
Denver, MO and Allendale, as	a clerk for his elder brothers. (see ap	pendix)	House
44. Description of Environment and Outbui	ldings		e
This is loosted in a manidar	ticl even of a small term		
This is located in a resider	terar area of a Small town.		
45. Sources of Information		46. Prepared by	1
See appendix	8 B	T. Carneal	
	· · ·	47. Organization	

48. Date 7/16/80

49. Revision Date(s)

WOASOOI-DIG

Friedman House #43 Appendix

In 1886, he entered the mercantile business as a partner of Brumfield and Dawson in Denver, MO and the following year moved to Grant City. In 1871, he was elected County Clerk of Worth County and held the position for over 12 years. In 1881, the same year. he built this house, he with William D. Winslow and others organized the Citizen's Bank, which is the single bank now in existence in Grant.City.

Worth County #45 Appendix

Abstract

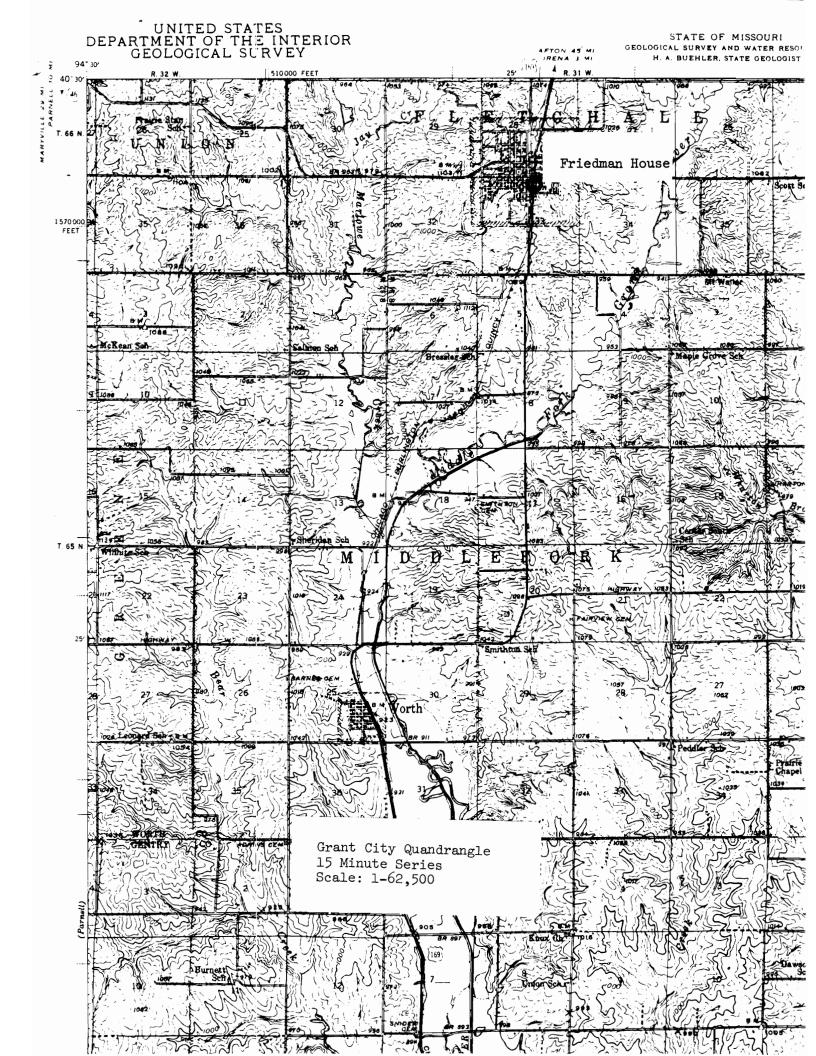
History of Gentry and Worth Counties. St. Joseph: National Historical Co., 1882.

Illustrated Historical Atlas of Worth County, MO. Philadelphia, PA: Edwards Brothers, 1877.

On site observation.

Plat Book of Worth County, MO. Rockford, IL:W.W. Hixson & Co., 1925.

Standard Atlas of Worth County MO. Chicago, IL: George A. Ogle & Co., 1902.





A STATE OF THE REAL PROPERTY AND	A REAL PROPERTY AND A REAL	THE REAL PROPERTY AND AND AND A REAL PROPERTY AND	ALC: NOT THE OWNER
• 17	4. Present Name(s)	a a na kana a na kana kana kana kana ka	
2. County	Holzfaster House		ő.
Worth	5. Other Name(s)		17
3. Location of Negatives	Cyrus Witmer House/C.R. "Mitch" Witmer	r House	
Carneal's Office	Cyrus wither nouse/C.N. Mitch wither	r nouse	1
6. Specific Location	16. Thematic Calegory	26. No. of Stories 2	12
601 S. High	Architecture	29. Basement? Yes 🕅	Worth
	17. Date(s) or Period	No17	rt
	circa 1880	30. Foundation Material	P 4
7. City or Town If Rural, Township &	Vicinity 18. Style or Design	Stone	
Grant City, MO 64456	Rural Gothic	31. Wall Construction	
Site Plan with North Arrow	19. Architect or Engineer	Frame	
	Unknown	32. Rool Type & Material	
	20. Contractor or Builder	Gable/asbestos	8
SIXTH	Unknown	33. No. of Bays Fronto Side L	4. Present Name(s) Holzfaster Hous
	21. Original Use, if apparent	L.	Lz
	Residence	34. Wall Treatment	fa
1N	22. Present Use	Weatherboard	st
	Residence	35. Plan Shape Ell	er
	23. Ownership Public () Private M	36. Changes Addition 04 (Explain Altered 61	H
GRANT CITY E	24. Owner's Name & Address,	in #42) Moved / 1	u ou
. GRANT CTT	it known	37. Condition	Se
	it known John Holzfaster	Interior	í.
9. Coordinates UTM	Grant City, MO 64456	Exterior good	and a
Loon MW2 DEC 33	25. Open to Yes I I	38. Preservation Yes M	
T 66N R 31W 10. Site 12 Struc	ture 1/ Public? No te	Underway? No I /	
	iject 1 26. Local Contact Person or Organization	39. Endangered? Yes II	
11. On National Yes // 12. Is It	Yes 1/ Thomas W. Carneal	By What? No 💜	
Register? No M Eligible?	No 11 27. Other Surveys in Which Included	-1	
3. Part of Estab. Yes II 14. District	Yes ! /	40. Visible from Yes DC	
Hist. Dist.? No M Potent'l?	No 1 /	Public Road? No I /	
5. Neme of Established District		41. Distance from and	
		Frontage on Road	
			house
2. Further Description of Important Feature	res		50
This house has entablature	window headers, corner pilasters and wid		43
	prick lace balustrade has been added to		ne
	there is a flat roofed double garage		C N E
on the south.			log
			1Se
			1
3. History and Significance		12	Other Name(s) itmer House/Witmer
	Samuel Witmer, a native of Lebanon Coun	ty PA. In 1858, Samuel	me
and must all to Queen Qounter 1	IT and in 187) to Worth County MO brin	ging hig family of	9
emigrated to Green county,	he youngest of the family, and he and hi	s brothers were carpente	SO
nine children. Cylus was c.	1, Samuel went into the furniture busine	ess in Grant City with	su
	a nephew of Cyrus and a son of David.		Ø
I. Description of Environment and Outbui	ldings		
	a an an an an 3∎an anasa a	8	
The structure is located in	the residential area of a small town.		
			1
Sources of Information		46. Prepared by	
		T. Carneal	1
See appendix		47. Organization	
	÷	NWMSU Hist. Survey	
	λ.	48. Date 49. Revision Date(s)	
and a second sec		17 10 (10)	

7/16/80

WOAS001-017

Abstract

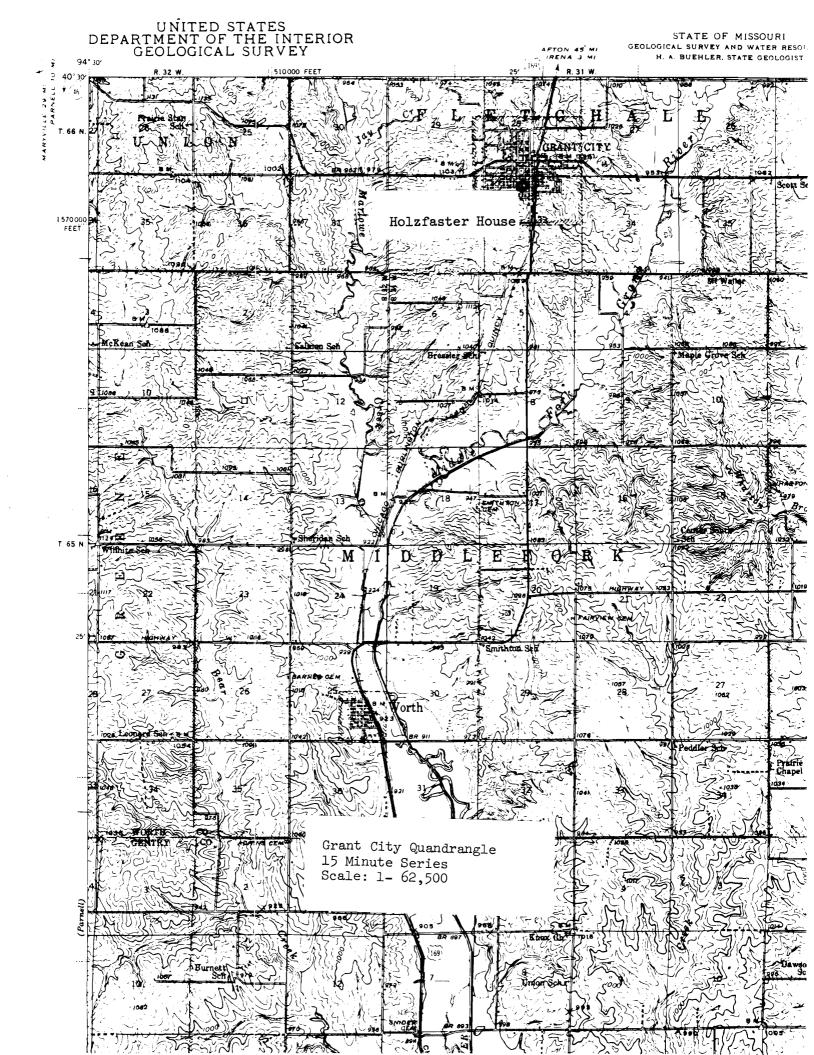
History of Gentry and Worth Counties. St. Joseph: National Historical Co., 1882.

<u>Illustrated Historical Atlas of Worth County, MO.</u> Philadelphia, PA: Edwards Brothers, 1877.

On site observation.

Plat Book of Worth County, MO. Rockford, IL:W.W. Hixson & Co., 1925.

Standard Atlas of Worth County MO. Chicago, IL: George A. Ogle & Co., 1902.





4. Present Name(s) 18 Thompson House 2. County 5. Other Name(s) Worth 3. Location of Negatives Ralph Dawson House/Dr. Clark Wilhite House Carneal's Office 6. Specific Location 28. No. of Stories 16. Thematic Calegory 13 801 S. High 29. Basement? Yes M Architecture Noll 17. Date(s) or Period 30. Foundation Material 1900 Stone 7. City or Town If Rural, Township & Vicinity 18. Style or Design 31. Wall Construction Grant City, MO 64456 Bungalow 8. Site Plan with North Arrow Frame 19. Architect or Engineer 32. Roof Type & Material Unknown 20. Contractor or Builder Gable/asbestos EIGHTH 33. No. of Bays Unknown Side Front 21. Original Use, if apparent 34. Wall Treatment Residence 22. Present Use Weatherboard 35. Plan Shape rectangle Residence 36. Changes 23. Ownership Public I I Addition () Private M (Explain Altered 6] GRANT CITY Moved # 1 in #42) 24. Owner's Name & Address, it known Lynden Thompson 37. Condition Interior 9. Coordinates UTM Grant City, MO 64456 Exterior Long. NW34 excellent Sec 33 25. Open to Yasli 38. Preservation Yes M T 66N R 31W Public? No 50 Underway? NoII Sile It Structure 11 Building Da Object 11 39. Endangered? Yesil 26. Local Contact Person or Organization By What? No X 11. On National Yes 11 12 18 11 Yes 11 Thomas W. Carneal Eligible? Register? No M Norl 27. Other Surveys in Which Included 13. Part of Estab. Yes I I 14. District Yes 11 40 Visible Irom Yes 24 NOIY Hist. Dist.? NO M Potent'l? Noli Public Road? 41. Distance from and 15. Name of Established District Frontage on Road 35' D 42. Further Description of Important Features This house has a shingle dormer on the east. There are palladian windows on the north and south facades. There is a bunglow porch on the east with shingle balustrade.

43. History and Significance

1. No.

10.

This house was built for Ralph Dawson, the son of Jesse, who was in business with his father on the south side of the Courthouse Square. Dawson died of TB about 1906, and his widow lived in the house until she married Dr. Clark Whilhite, a Worth County native who was an ŝ Army Doctor, following World War I, when he retired and moved back to Grant City.

44. Description of Environment and Outbuildings

This house is located in the residential area of a small town.

Sources of Inform	nation		46. Prepar	ed by
ee appendix		с. 1		meal
			47. Organi	zation
			NWMSU	Hist. Survey
			48. Date	49. Revision Date(s)
			7/16/80	

WOA5001-018

180

Worth

Thompson

Present Named ompson Hou

ets)

Dawson House/Wilhite

Hous

0

Other Name(B)

Abstract

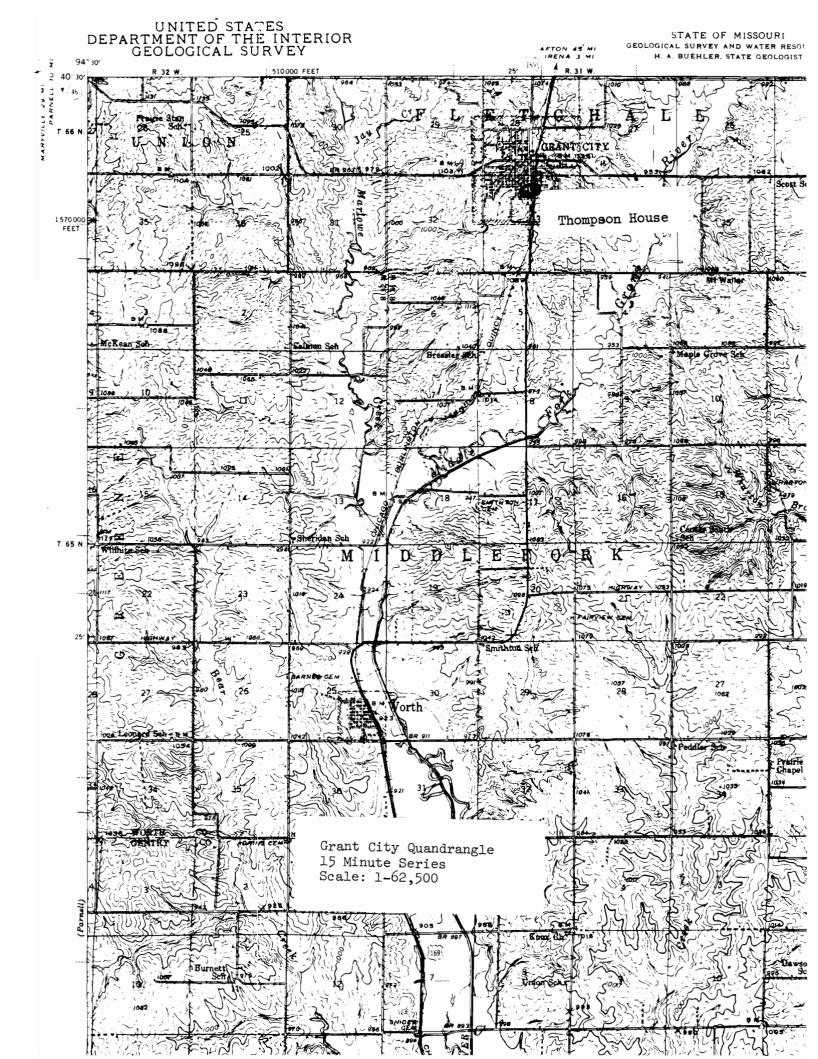
History of Gentry and Worth Counties. St. Joseph: National Historical Co., 1882.

Illustrated Historical Atlas of Worth County, MO. Philadelphia, PA: Edwards Brothers, 1877.

On site observation.

Plat Book of Worth Ccunty, MO. Rockford, IL:W.W. Hixson & Co., 1925.

Standard Atlas of Worth County MO. Chicago, IL: George A. Ogle & Co., 1902.





HISI	ORIC IN	VENIORY	WOA5001-01]
1. No. . 19	4. Pres	ent Name(s)		
2. County	Gra	nt City Cleaners		No.
Worth	Same and a survey of the surve	er Name(s)		61
3. Location of Negatives Carneal's Offi	ce	ery's Clothing Store		
6. Specific Location	ale in all that the annual lease and the	16. Thematic Calegory	28. No. of Stories 2	N.
401-405 S. Front		Architecture 17. Date(s) or Period	29. Basement? Yes A No 17	2. County Worth
		1882	30. Foundation Material	h
7. City or Town II Rura	I, Township & Vicinity	18. Style or Design	Brick	ALC: N
Grant City, MO 64		Italianate	31. Wall Construction Brick & Mortar	CLUB
8. Sile Plan with North Arr		19. Architect or Engineer Unknown	32. Roof Type & Material	
T	HIRD	20. Contractor or Builder	Flat/Tar	
1		Unknown 21. Original Use, if apparent	- 33. No. of Bays Front 7 Side 5	Gr A.
N		Business Block	34. Wali Treatment	rese and
		22. Present Use	Common Bond	6 nt
	- KON	Business Block 23. Ownership Public ! !	35. Plan Shape Rectangle 38. Changes Addition ()	4. Present Name(s) Grant City C
GRANT C	ITY Y	Private A	(Explain Altered 61 in #42) Moved 71	. C.
. One		24. Owner's Name & Address, If known	37. Condition	leaner
9. Coordinates	JTM	Tom Trullinger, Rt. 3	Interior	ner
Let. NW12 Sec 33		John Andrews, Rt. 4 Both of Grant City, MO 64456	Exterior good	0
<u>т ббл в 31</u> 10. Site It	W	25. Open to Yes I I Public? No M	38. Preservation Yes & Underway? No 1/	
Building M	Structure 1 / Object 1 /	25. Local Contact Person or Organization	39. Endangered? Yes !!	
11. On National Yes II	12. Is It Yes 1/	Thomas W. Carneal	By What? No ₩	
Register? No M 13. Part of Estab. Yes I 1	Eligible? No 11 14. District Yes 11	27. Other Surveys in Which Included	40. Visible from Yes DX	
Hist. Dist.? No M	Potent'l? No / /		Public Road? No FY	
15. Name of Established Di	strict		41. Distance from and Frontage on Road	
-			15' D	
42. Further Description of I	mportant Features		An Institute construction of the second second	5
This building has	a bracketed corn	ice and cast iron front.		other Lowe
			Per TOP COLUMN	
				Name(si ry's (
				Q.
				Clot
43. History and Significance	8			hing
		s the location of S.W. Lowery's C	Torurug prote. Tu	20
August, 1881 or 1	.882, the entire	south side of the Courthouse Squar buildings were soon to construct	re was consummed by fire.	Sto
		alf of this building was occupied	by the Peoples Bank.	ore
44. Description of Environm				
The structure is 1	ocated in the do	wntown area of a small town, with	similar huildings	101101
in the vicinity.	iooutou in the ut	white wir area of a brack tewns, wron	Similar barrango	and the second second
45. Sources of Information			45. Prepared by	
See appendix	第 10		T. Carneal	-
		л. — — — — — — — — — — — — — — — — — — —	47. Organization NWMSU Hist. Survey	
		× *	48. Date 49. Revision Date(s)	
			7/16/80	1

Abstract

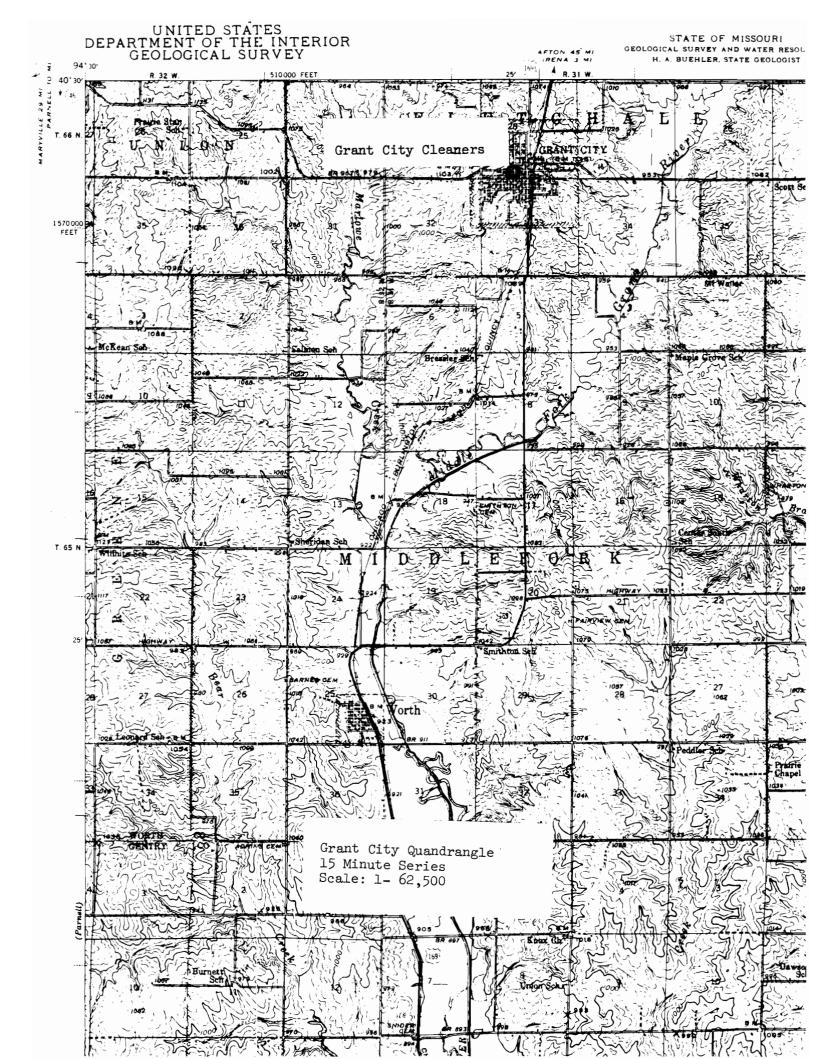
History of Gentry and Worth Counties. St. Joseph: National Historical Co., 1882.

Illustrated Historical Atlas of Worth County, MO. Philadelphia, PA: Edwards Brothers, 1877.

On site observation.

Plat Book of Worth County, MO. Rockford, IL:W.W. Hixson & Co., 1925.

Standard Atlas of Worth County MO. Chicago, IL: George A. Ogle & Co., 1902.





HISTURIU IN	VENIONI	WOAS001-020
	ient Namo(s)	-
20 2. County Wor	th Courthouse	
E-F-Magnetizens dave and	er Name(s)	No.
3. Location of Negatives		a share and the second second second
Carneal's Office 6. Specific Location	16. Thematic Category	28. No. of Stories
In Square Block bounded by 3rd,	Government/Architecture	Remaining the second se
4th and Main and Front.	17. Date(s) or Period	29. Basemeni? Yes M Q No 1 / Ct
	1897	a so. Foundation Material
7. City or Yown If Rural, Yownship & Vicinity Grant City, MO .64456	18. Style or Design Richardson Romanesque	Stone 31. Wall Construction
8. Sile Plan with North Arrow	19. Architect or Engineer	Brick & Mortar
THIRD	Orff and Guilbert	32. Roof Type & Material
	20. Contractor or Builder	Hip/Asbestos
	Edward J. Trochterman 21. Original Use, if apparent	33. No. of Bays Irreg.
	Courthouse	33. Wall Treatment
N XX	22. Present Use	Common Bond
2 AM	Courthouse	35. Plan Shape Square
GRANT CITY	23. Ownership Public & Private I I	36. Changes Addition () B (Explain Altered () C
FOURTH	24. Owner's Name & Address,	in #42) Moved # 1
	it known	37. Condition
9. Coordinates UTM	Worth County Courthouse	Interior
Long. NW24 Sec 33	Grant City, MO 64456 25. Open to Yes X	Exterior good
T 66N R 31W 10. Site 18 Structure 1/	Public? No I I	Underway? No 1 / 20
Building M Object ()	26. Local Contact Person or Organization	39. Endangered? Yes !!
11. Gu National Yes II 12. Is It Yes I/	Thomas W. Carneal	By What? No 🛠
Hegister? No by Eligible? No r/ 13. Part of Estab. Yes 11 14. District Yes 11	27. Other Surveys in Which Included	
13. Part of Estab. Yes 11 14. District Yes 11 Hist. Dist.? No M Potent'l? No 11		40. Visible from Yes CA Public Road? No 17
15. Name of Established District		41. Distance from and
		Frontage on Road
42. Further Description of Important Features		
There are corbelled brick dentils	at the cornice semi-elliptical	
arches over the windows on the se		
shaped gable dormers and a clock t		T In acreal up The
1 5		
		The second s
43. History and Significance		
	as originally at Smithton, some thr	
	as moved to Grant City in 1863 and s first Courthouse burned in 1866,	
was constructed, also a frame. The		when a second courthouse
44. Description of Environment and Outbuildings		
The Courthouse is located in the o	enter of the downtown area of a sm	all town.
45. Sources of Information	n an	46. Prepared by
See appendix		T. Carneal
		47. Organization NWMSU Hist. Survey
		48. Date 49. Revision Date(s)
		7/16/80

Abstract

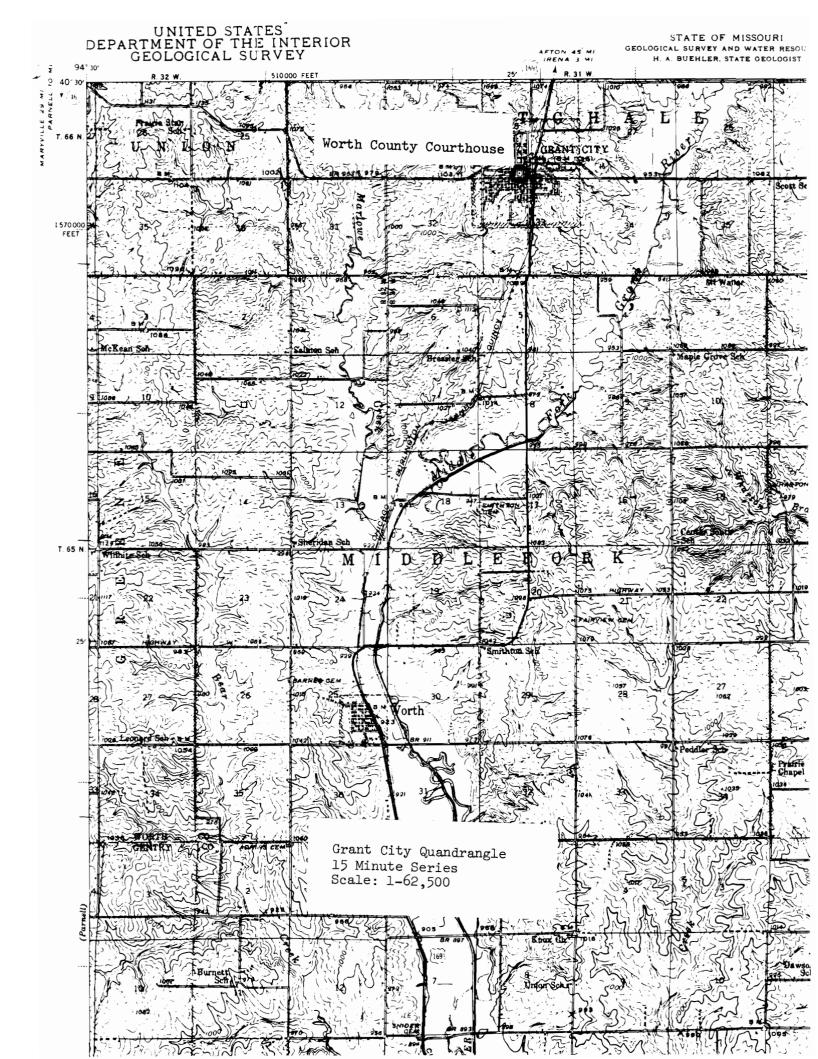
History of Gentry and Worth Counties. St. Joseph: National Historical Co., 1882.

Illustrated Historical Atlas of Worth County, MO. Philadelphia, PA: Edwards Brothers, 1877.

On site observation.

Plat Book of Worth County, MO. Rockford, IL:W.W. Hixson & Co., 1925.

Standard Atlas of Worth County MO. Chicago, IL: George A. Ogle & Co., 1902.





MISTURIC II	VENIURY	WOAS001-02	21		
1. No. 21 4.	Present Name(s)		-		
	Prugh Brothers Hardware		N0.		
	Other Name(s) B. Prugh Tin Shop	denter directi a davan dia fini fini mana kan ini dia 19 meta kana pana pana pana pana dia panta menya menya m	12		
3. Location of Negatives Carneal's Office	b. Hugh Hin bhop				
6. Specific Location	16. Thematic Category	28. No. of Stories 1	N		
17 W. 3rd	Architecture	29. Basement? Yes VI No 1/	Worth		
	17. Date(s) or Period	30. Foundation Material	rth		
7. City or Town If Rural, Township & Vicin	and a second	Brick			
Grant City, MO 64456	Vernacular	31. Wall Construction			
B. Site Plan with North Arrow	19. Architect or Engineer Unknown	Brick & Mortar 32. Roof Type & Material			
· II · · · · · · · · · · · · · · · · ·	20. Contractor or Builder	Flat/Tar	1		
GRANT CITY	Unknown	33. No. of Bays n/a Front Side	<u>ب</u> م.		
N 5	21. Original Use, if apparent Store	34. Wall Treatment	. Presen Prugh		
10	22. Present Use	COMMON DONG	h B		
	Store Building	35. Plan Shape rectangle	Name Brot		
	23. Ownership Public I I Private M	36. Changes Addition () (Explain Altered ()	Present Name(s) rugh Brothe		
THIRD .	24. Owner's Name & Address, If known		rs		
	Bernice Prugh Dunfee	37. Condition Interior good	Ha		
9. Coordinates UTM Lat. SW12 Sec 28	Denver, MO 64441	Exterior good	rdy		
T 66N R 33W	25. Open to Yes I I Public? No M	38. Preservation Yes W Underway? No 1 /	17.61		
10. Site 1t Structure Building M Object		39. Endangered? Yes II			
11. On National Yes // 12. is it Yes	11 Thomas W. Carneal	By What? No 🕅	orine to b		
Register? No 14 Eligible? No 13. Part of Estab. Yes I 14. District Yes	27. Other Surveys in Which Included	-			
13. Part of Estab. Yes II 14. District Yes Hist. Dist.? No M Potent'l? No		40. Visible Irom Yes 🕅 Public Road? No I Y			
15. Name of Established District		41. Distance from and Frontage on Road	eliarent/j.cz		
		15' D	No. of Lot of Lo		
42. Further Description of Important Features			5		
Corbelled brick is used in the	upper front facade to provide for		B. 01		
ornamentation.		in the second	Pru		
			lan		
			ri.		
			р то		
43. History and Significance			hoj		
Benjamin Prugh started this bus	iness in 1868. He was one of the cit	ty officials in the 1870'	,		
serving variously as Board of T	rustees member and chairman and asses The building now occupied was erected	sor. It has apparently			
30 years, the business has been	owned either in partnership or by Ca	armota Hass and her late			
44. Description of Environment and Outbuildin					
vicinity.	area of a small town with similiar b	Julidings in the			
45. Sources of Information		46. Prepared by			
See appendix		T. Carneal 47. Organization			
	•	NWMSU Hist. Survey			
	•	48. Date 49. Revision Date(s) 7/16/80			

Abstract

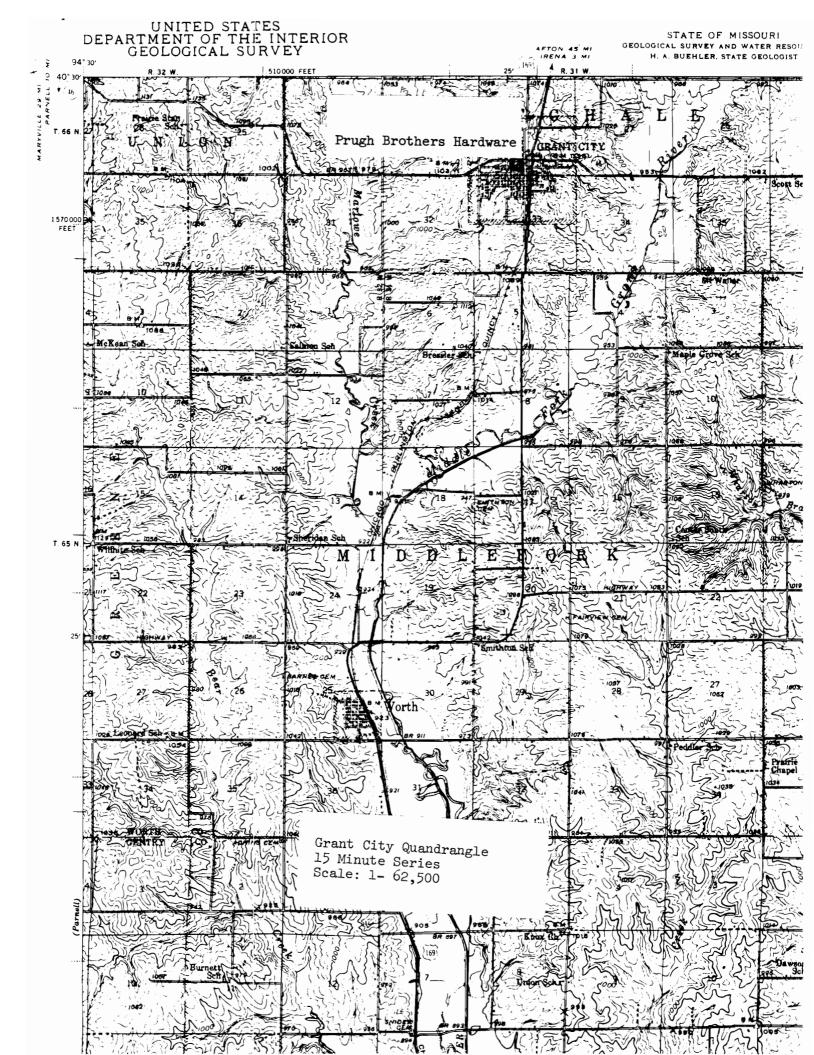
History of Gentry and Worth Counties. St. Joseph: National Historical Co., 1882.

<u>Illustrated Historical Atlas of Worth County, MO.</u> Philadelphia, PA: Edwards Brothers, 1877.

On site observation.

Plat Book of Worth County, MO. Rockford, IL:W.W. Hixson & Co., 1925.

Standard Atlas of Worth County MO. Chicago, IL: George A. Ogle & Co., 1902.





HISTORIC	INV	/ENTORY	WOAS001-022	
1. No.	4. Prese	ent Name(s)		No.
22 2. County Worth 3. Location of Negatives	5. Othe	fee House (Name(s)		22
Carneal's Office	Dr.	William Johnson House/Pitney fami	Ly House	1
6. Specific Location		16. Thematic Calegory	28. No. of Stories 2	2
SW cor of 2nd and Pleasant		Architecture 17. Date(s) or Period	29. Basement? Yes NV No 1 /	Worth
7. City or Yown If Rural, Township & M Grant City, MO 64456 B. Site Plan with North Acrow	Vicinity	circa 1890 18. Style or Design Queen Anne 19. Architect or Engineer Unknown 20. Contractor or Builder	30. Foundation Material Stone/cement Block 31. Wall Construction Frame 32. Roof Type & Material Hip/asbestos	h
· · · · · · · · · · · · · · · · · · ·		Unknown 21. Original Use, if apparent Residence 22. Present Use	33. No. of Bays Irreg. Front Side 34. Wall Treatment Weatherboard	4. Present Dunfee
GRANT CITY	1 N	Apartments 23. Ownership 24. Owner's Name & Address, if known Bill Dunfee	35. Plan Shape Asymmetrical 36. Changes Addition () (Explain Altered () in #42) Moved () 37. Condition	House
9. Coordinates UTM Let. Long. SW ² 2 Sec 28 T 66N R 31W		4 East Ave. Grant City, MO 64456 25. Open to Yes !!	Exterior fair 33. Preservation Yes M	
10. Site 12 Struc	ture I/	Public? No 🕅	Underway? No 17	
A Tradition of the second s	Yes 1/ No 1/	26. Local Contact Person or Organization Thomas W. Carneal 27. Other Surveys in Which Included	39. Endangered? Yes II By What? No 🛠	
Starting the second starting and t	Yes 11	27. Other purveys in which included	40. Visible from Yes D4 Public Road? No Fr	CTCCC240111
15. Name of Established District			41. Distance from and Frontage on Road 501 D	and a strate
is a bracketed cornice. The	ner on first ndow i	the east, with eave returns. The floor has a corner extension at is found in the west slope of the the north facade and shingle	re	5. Other Name(s) Johnson House,
Dr. Harding, who not only was	ame to the l	I lowa, born in 1857. By 1873, he Grant City in 1876, and began th eading doctor in the town, but al ed with Harding until 1877, when	e study of medicine under so the druggist and one	/Pitney Hous
44. Description of Environment and Outbui	A real man			e
This is located in the reside	ntial	area of a small town.		
45. Sources of Information See appendix			 46. Prepared by T. Carneal 47. Organization 	and the state of the state
for the second se		2 0 2	NWMSU Hist. Survey	and and a

ALC: NO

48. Date 49. Revision Date(5) 7/16/80

Dunfee House #43 Appendix

he went East to attend Ohio Medical College and to graduate from Rush Medical School, Chicago. When he returned to Grant City, he became a partner of Dr. Harding's.

Worth County #45 Appendix

Abstract

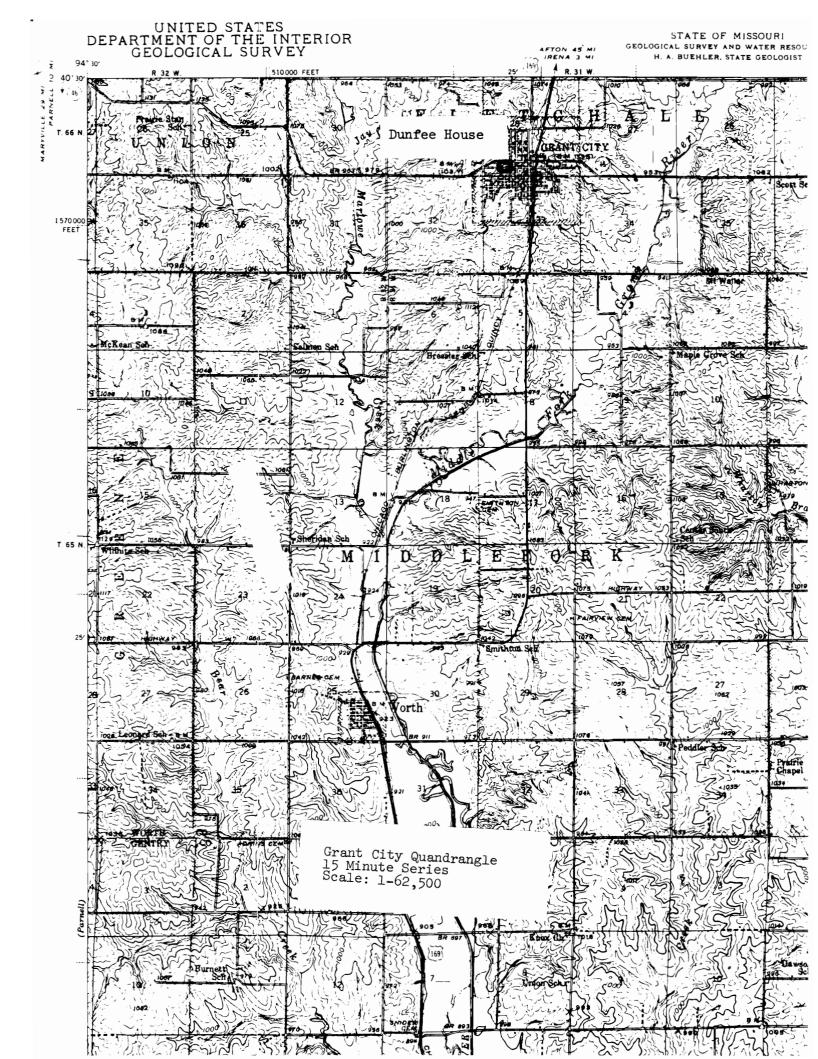
History of Gentry and Worth Counties. St. Joseph: National Historical Co., 1882.

<u>Illustrated Historical Atlas of Worth County, MO.</u> Philadelphia, PA: Edwards Brothers, 1877.

On site observation.

Plat Book of Worth County, MO. Rockford, IL:W.W. Hixson & Co., 1925.

Standard Atlas of Worth County MO. Chicago, IL: George A. Ogle & Co., 1902.





HISI	OHIC IN	VENIOHY	and a set of the set of the set	WOASOOI	- 023	
1. No.	4. Pres	ent Name(s)				esaler -
. 23 2. County	San	ders House				23
Worth	All the party of the second seco	er Name(s)				
3. Location of Negatives		. Mason House/Sanders Fami	lly House			
Carneal's Offic	C. C	16. Thematic Category	Mechanical Internation	28. No. of Stories	2	~~~~~~~~~~~~~~~~~~~~~~~~~~~~~~~~~~~~~~~
201 W. 3rd		Architecture		29. Basement?	Yosly	Wo
		17. Date(s) or Period			No 🕅	2. County Worth
		1906	and descent parts and the state of the state of the	30. Foundation Mat	erial	Y
	1, Township & Vicinity	18. Style or Design Queen Anne	2	31. Wall Construction	00	
8. Site Plan with North Arro		19. Architect or Engineer		Frame		1000
*		Unknown		32. Rool Type & Mi		Solution of the local division of the local
GRANT CI	TY	20. Contractor or Builder		Hip-gable/Asi	bestos	
	51	21. Original Use, if apparent		33. No. of Bays Ir. Front	side.	4. 0. 10
. [N	Residence		34. Wall Treatment		Sanders
	2	22. Present Use		Weatherboard		ler
L	~> 37	Residence 23. Ownership	Public I I	35. Plan Shapeasyj 36. Changes	And the second s	10 10
· i			Private M	(Explain	Addition () Altered () Moved ()	Hou
THI	RD	24. Owner's Name & Address, If known		in #42)	WOARD 11	0
9. Coordinates	<u> </u> лтм	Fern Sanders	(1)=(37. Condition	- Contractor Contractor Contractor	
Let. SWA Sec 2	punation (Grant City, MO	64456	Exterior g	boo	Automa a
T 66N R 3	JW	25. Open to Public?	Yes I i No M	38. Preservation	Yes M	
10. Site 14 Building M	Structure 1/ Object 1/	26. Local Contact Person or Organi.		Underway? 39. Endangered?	No 1 / Yes 1 /	
11. On National Yes I/	12. Is it Yes 1/		zation	By What?	No DC	
Register? No M	Eligible? No 11	Thomas W. Carneal 27. Other Surveys in Which Included	d		-	
13. Part of Estab. Yes I I Hist. Dist.? No 10	14. District Yes I / Potent'l? No I /			40. Visible Irom Public Road?	Yes X	
15. Name of Established Di				41. Distance from a		Lange
				Frontage on Roa		STATUS -
				25' D	NERO CONTRACTOR OF CONTRACTOR	have
42. Further Description of I				10000		Ma
This house has sh	ingle gable ends	on the southeast and west	t. There		14 8	Mason
windows in the ea	ist and west. Wi	h gable end and semi-circundows on the first floor h	ular			8 2
stained glass tra	insoms. There is	an extension on the south		PM-		n House
corner and a corn	er porch with pe	diment roof.				0
						/Saı
43. History and Significance	9					anders
A.O. Mason and Fe	rn Sanders fathe	rs were turn of the centur	ry hardwar	re merchants in	Grant	rs
City, both were h for Sanders' store	lardware store ow	ners. Mason constructed t	this house	e and then trad	ed it	Hous
for banders' store	•				l.	use
44. Description of Environm	nent and Outbuildings					
The house is loca	ted in the resid	ential area of a small tow	vn.			
-						
45. Sources of Information				46. Prepared by T. Carneal		
See appendix				47. Organization		
			* 	NWMSU Hist. St		Allen.
· Shurr				48. Date 49. Revis	ion Date(s)	
A REAL PROPERTY AND ADDRESS OF AD			THIS CONTRACTOR	7/16/80	AND THE AND THE ADDRESS OF	COLOR DESIGN

1

Abstract

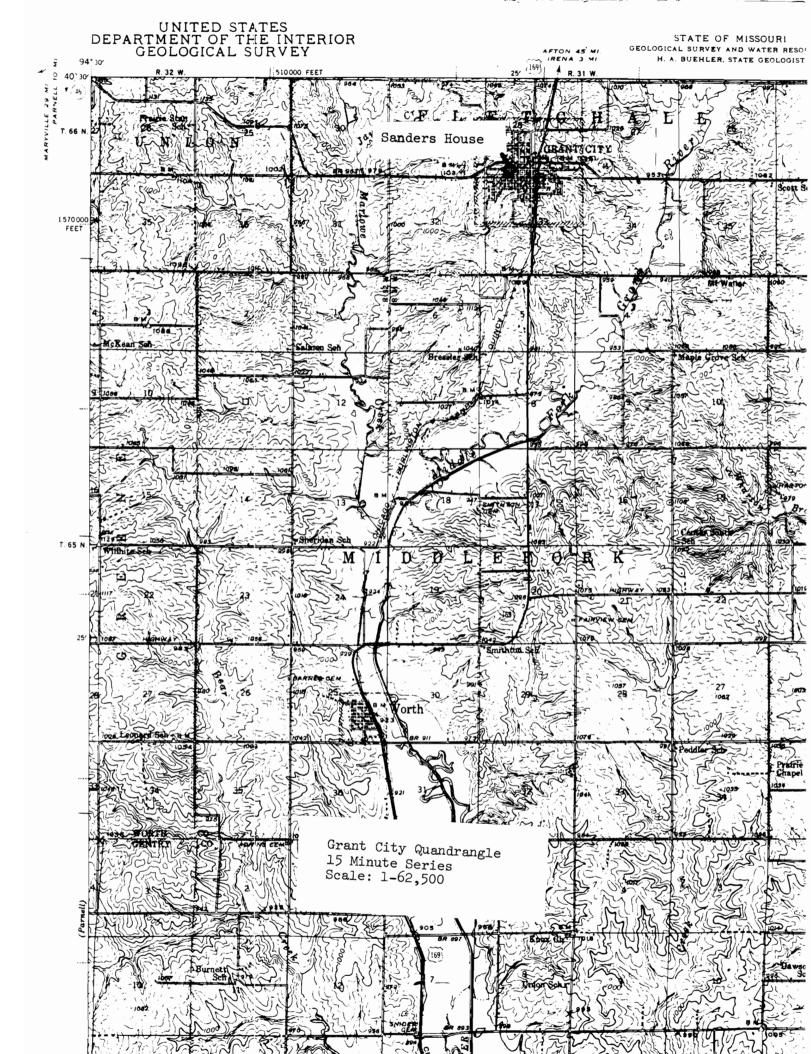
History of Gentry and Worth Counties. St. Joseph: National Historical Co., 1882.

<u>Illustrated Historical Atlas of Worth County, MO.</u> Philadelphia, PA: Edwards Brothers, 1877.

On site observation.

Plat Book of Worth County, MO. Rockford, IL:W.W. Hixson & Co., 1925.

Standard Atlas of Worth County MO. Chicago, IL: George A. Ogle & Co., 1902.





1. No.	A. Pres	ent Name(s)		-
24	Hi1	l House		No.
2. County	-	er Name(s)		124
Worth 3. Location of Negatives	-	er ivame(s)		+
Carneal's Office	J.K	. Phipps Home and Clinic		
6. Specific Location	Réconstation	16. Thematic Calegory	28. No. of Stories 2	N
501 S. Pleasant		Architecture	29. Basement? Yes	20
		17. Date(s) or Period	No1/	Worth
		circa 1906	30. Foundation Material	th
7. City or Town If Rural, Township &	Vicinity	18. Style or Design	Brick	
Grant City, MO 64456		Vernacular	31. Wall Construction	
8. Sile Plan with North Arrow		19. Architect or Engineer	Brick & Mortar	
		Unknown	32. Roof Type & Material	C
· [20. Contractor or Builder	Hip/asbestos	
FIFTH		Unknown	33. No. of Bays Irreg. Front Side	н.
		21. Original Use, if apparent	Excerning of the second design of the second design of the second s	11
	Л	Residence and Clinic	34. Wall Treatment	4. Present Hill Ho
ZA	1.51	22. Present Use	Common Bond	Hous
	N	Residence	35. Plan Shape Asymmetrical	us
V		23. Ownership Public 11 Private M	36. Changes Addition () (Explain Altered ()	Name(s
GRANT CITY		24. Owner's Name & Address,	in #42) Moved #1	
GAART	340	it known	37. Condition	
9. Coordinates UTM		Rex Hill	Interior	
1		Grant City, MO 64456	Exterior good	
Long. NW ¹ 2 Sec 33 T 66N R 31W		25. Open to Yes II	38. Preservation Yes 🕅	device of
	ture 11	Public? No 🕅	Underway? No 17	M. Sha
	bjectil	26. Local Contact Person or Organization	39. Endangered? Yes 11	
11. On National Yes I/ 12. Is II	Yes 11	Thomas W. Carneal	By What? No 🔍	1000
Register? No M Eligible?	Norl	27. Other Surveys in Which Included		No.
13. Part of Estab. Yes 11 14. District Nist. Dist.? No M Potent'l?	Yes 11 No 11	• • •	40. Visible from Yes De Public Road? No I Y	
15. Name of Established District			41. Distance from and	
	-		Frontage on Road	
	Contraction and the second		50'D	
42. Further Description of Important Feature	res			5
This large plain brick buil	ding h	as stone or cement lug sills	the second s	Phi pp
and window lintels. There	ic o d	ouble porch on the east and a wrap-		ther N
around porch on the west.	10 4 0	oubre porch on the east and a wrap-		
For on one webe.				Name(s; s Home
				me
				an
				nd
43. History and Significance				0
Dr. J.K. Phipps, who came to	o Gran	t City in the early 1900's built th	his combination home	Clinic
and "hospital" for his use.	Dr.	Phipps practiced in Grant City unt:	il the 1930's	lic
				5
44. Description of Environment and Outbui	ildings			
		<i>k</i>]		
This is located in the resid	dentia	l area of a small town.		
			1.0.2	
45. Sources of Information			46. Prepared by	
See appendix			T. Carneal	
· · · ·		2 (B)	47. Organization	
			NWMSU Hist. Survey 48. Date 49. Revision Date(s)	
			7/16/80	
A PROPERTY OF A PLATFORME TO THE OWNER WHEN THE TAXES AND	Sector and	DISTRUCTION DEFINITION OF A LANCEST OF A LANCES	17.10/001	

WOAS001-024

Abstract

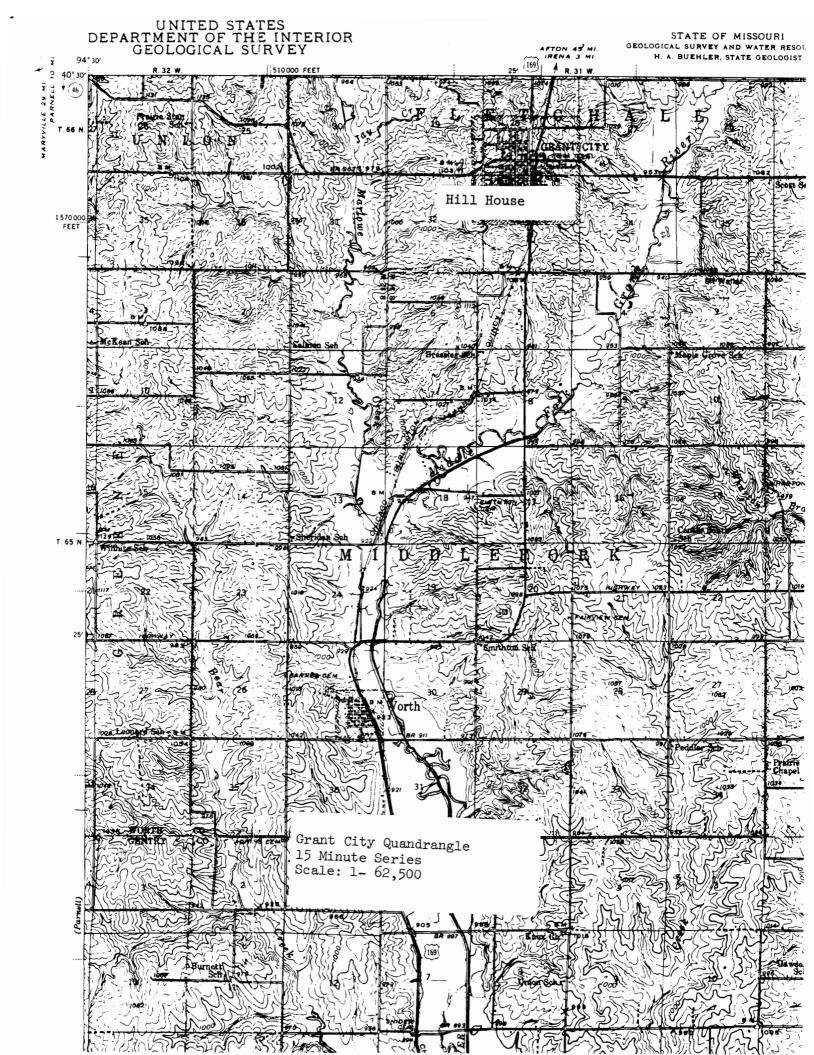
History of Gentry and Worth Counties. St. Joseph: National Historical Co., 1882.

Illustrated Historical Atlas of Worth County, MO. Philadelphia, PA: Edwards Brothers, 1877.

On site observation.

Plat Book of Worth County, MO. Rockford, IL:W.W. Hixson & Co., 1925.

Standard Atlas of Worth County MO. Chicago, IL: George A. Ogle & Co., 1902.





16

2.55 Breasler House 3 2. County Build Dark Names 3 3. Location of Negatives Charmenel's Office 3 3. Control Negatives 6. Themaic Catagory 30. Fourishing Mathemal Yes (f internation Material County Negatives) 3. Social of Negatives 16. Themaic Catagory 30. Fourishing Material County Negatives 30. Fourishing Material County Negatives 3. Social of Negatives 16. Themaic Catagory 30. Fourishing Material County Negatives 30. Fourishing Material County Negatives 3. Sise Field Using Structure II. County Negatives 10. Achiles of Engineer 11. County Negatives 11. County Negatives 3. Continue Structure II. County Negatives 11. County Negatives 11. County Negatives 12. Reserver 4. County Negatives 11. County Negatives 11. County Negatives 13. Negatives 13. Negatives 6. Continues 11. None 13. Negatives 13. Negatives 13. Negatives 6. Continues 11. None 13. Negatives 13. Negatives 13. Negatives 6. Continues 11. None 13. Negatives 13. Negatives 13. Negatives 10. Continues Negatives 14. Orgenes 13. Negatives	1. No.	4. Pres	sent Name(s)		-
Martin 5 Oher Neme(s) Bill Bear Kouse/North Salwon House 28. No. of Storks 1 Specific Location Bill Bear Kouse/North Salwon House 28. No. of Storks 1 7. (a) Specific Location The stork Category 29. Basement? Yes 1/ Yes 1/ Yes 1/ Dates of Period 29. Basement? Yes 1/ Yes	Comment and all the results of a light programmer and the access of the same same program to a result to a result of the	- Bi	ressler House		20.
3. Location of Negatives Carment 1: Soffice Bill Bear House/Worth Salaron House 6. Specific Location Soff S. Fleasant 10. Themasic Category Architecture 28. No. of Stories 1 7. Oly or Town Haway, Township & Vicinity Grant City, MO (4455 10. Stories 1 6. Specific Location 10. Themasic Category Dubnown 28. No. of Stories 1 7. Oly or Town Haway, Township & Vicinity Crant City, MO (4455 10. Architector Englawer Unknown 29. Root Office 6. Specific Location 10. Architector Englawer Unknown 29. Root Natewall 20. No. of Stories 1 6. Star Plan with Nouth Arrow 10. Architector Englawer Unknown 29. Root Natewall 20. Root Natewall 7. Oly of The With Nouth Arrow 10. Architector Englawer Unknown 20. Root Natewall 20. Root Natewall 8. Coordinates UTM 10. Architector Public 1: Protoct Star Natewall 20. Architector Coordinates (Compose Address, 11. Now Res. Hazen Bressler Mark Matewall 20. Condition Natewall 20. Condition Natewall 20. Condition Natewall 8. Coordinates UTM 20. More Name & Address, 11. Now Res. Hazen Bressler Mark Datr. 20. Condition Natewall 20. Condition Natewall 8. Coordinates UTM 20. Mark Natewall 20. Condition Natewallower 20. Condition Natewall <td></td> <td>5. Oth</td> <td>er Name(s)</td> <td></td> <td>23</td>		5. Oth	er Name(s)		23
		-			
507 S. Pleasant Architecture 12 Basement? Yes 17 Yes	Carneal's Office	Bi	11 Bear House/Worth Salmon House		
7. Gity or Town If Rungi, Teenchip & Vicinity 15. Style or Design Consultation 8. Sile Pien with North Arrow 19. Architect of Engineer 13. Wait Construction 13. Wait Construction 6. Sile Pien with North Arrow 19. Architect of Engineer 13. Wait Construction 13. Wait Construction 6. Shart 19. Architect of Engineer 10. Orginal Use, If apparent 20. Contention or Builder 21. Orginal Use, If apparent 7. Orginal Use, Mapping 21. Orginal Use, Mapparent 22. Present Use 23. Wao of Bays Irregs. 8. Coordinates UTM 22. Present Use 23. Construction of Microst 9. Coordinates UTM 24. Ownership Public 11 25. Charges 10. Orginal Use, Mapping Public 11 25. Charges Addition of Irregs 10. Orginal Use, Mapping Public 11 25. Charges Addition of Irregs 10. Orginal Use, Mapping Public 11 26. Charges 38. No. Of Bays Irregs 10. Orginal Use, Mapping Public 11 26. Charges 38. No. Of Bays Irregs 10. Orginal Use, Mapping Public 11 26. Charges 38. No. Of Bays Irregs 10. Orginal Use, Mapping Public 11 26. Charges				28. No. of Stories 1	1
7. Gity or Town If Rungi, Teenchip & Vicinity 15. Style or Design Consultation 8. Sile Pien with North Arrow 19. Architect of Engineer 13. Wait Construction 13. Wait Construction 6. Sile Pien with North Arrow 19. Architect of Engineer 13. Wait Construction 13. Wait Construction 6. Shart 19. Architect of Engineer 10. Orginal Use, If apparent 20. Contention or Builder 21. Orginal Use, If apparent 7. Orginal Use, Mapping 21. Orginal Use, Mapparent 22. Present Use 23. Wao of Bays Irregs. 8. Coordinates UTM 22. Present Use 23. Construction of Microst 9. Coordinates UTM 24. Ownership Public 11 25. Charges 10. Orginal Use, Mapping Public 11 25. Charges Addition of Irregs 10. Orginal Use, Mapping Public 11 25. Charges Addition of Irregs 10. Orginal Use, Mapping Public 11 26. Charges 38. No. Of Bays Irregs 10. Orginal Use, Mapping Public 11 26. Charges 38. No. Of Bays Irregs 10. Orginal Use, Mapping Public 11 26. Charges 38. No. Of Bays Irregs 10. Orginal Use, Mapping Public 11 26. Charges	507 S. Pleasant				IOT
7. Gity or Town If Rungi, Teenchip & Vicinity 15. Style or Design Consultation 8. Sile Pien with North Arrow 19. Architect of Engineer 13. Wait Construction 13. Wait Construction 6. Sile Pien with North Arrow 19. Architect of Engineer 13. Wait Construction 13. Wait Construction 6. Shart 19. Architect of Engineer 10. Orginal Use, If apparent 20. Contention or Builder 21. Orginal Use, If apparent 7. Orginal Use, Mapping 21. Orginal Use, Mapparent 22. Present Use 23. Wao of Bays Irregs. 8. Coordinates UTM 22. Present Use 23. Construction of Microst 9. Coordinates UTM 24. Ownership Public 11 25. Charges 10. Orginal Use, Mapping Public 11 25. Charges Addition of Irregs 10. Orginal Use, Mapping Public 11 25. Charges Addition of Irregs 10. Orginal Use, Mapping Public 11 26. Charges 38. No. Of Bays Irregs 10. Orginal Use, Mapping Public 11 26. Charges 38. No. Of Bays Irregs 10. Orginal Use, Mapping Public 11 26. Charges 38. No. Of Bays Irregs 10. Orginal Use, Mapping Public 11 26. Charges				Concept and the second se	th
Grant City, NO Contractor The contractor U. Sile Plen wills North Arrow 19 Architect of Engineer Dirick & Mortes: U. Sile Plen wills North Arrow 19 Architect of Engineer Dirick & Mortes: G. RANT 11 Architect of Engineer Dirick & Mortes: G. RANT 11 Architect of Engineer Dirick & Mortes: 20. Contractor of Builder 10 Architect of Engineer Dirick & Mortes: 21. Montes: 11 Architect of Engineer Dirick & Mortes: 22. Owners Name & Address. 14 New City, NO 64456 Directo: 23. Owners Name & Address. 11 Architect Of City, NO 64456 Directo: 24. Owners Name & Address. 11 Architect Of City, NO 64456 Directo: 25. Coordinuites: UTM Coordinuite: Directo: New City, NO 64456 25. Coordinuites: UTM Coordinuite: Tomas N. Carmeal Directo: New City, No 64456 26. Coordinuites: UTM Coordinuite: New City, No 64456 Directo: New City, No City, N	Manager Manager and an and the second s				4
U. Sile Plan with North Arrow 19 Architect of Engineer Improve U. Sole Plan with North Arrow 19 Architect of Engineer Improve G. RANIT Improve 20. Genitector of Builder Sole Plan With Residence G. RANIT Improve 20. Genitector of Builder Sole Plan With Residence Sole Maternal G. RANIT Improve 21. Original Use, if apparent Sole Plan With Residence Sole Maternal 20. Condinates Improve Sole Plan With Residence Sole Plan With Residence Sole Plan With Residence 20. Condinates Improve Sole Plan With Residence Sole Plan Residence Sole Plan Residence 20. Conditionates Improve Residence Sole Plan Residence Sole Plan Residence 20. Conditionates Improve Residence Sole Plan Residence Sole Plan Residence 20. Conditionates Improve Sole Plan Residence Sole Plan Residence Sole Plan Residence 20. Conditionates Improve Residence Sole Plan Residence Sole Plan Residence 20. Conditionates Improve Sole Plan Residence Sole Plan Residence Sole Plan Residence 20. Conditiona	7. City or Town If Rural, Township & Grant City MO 60056	Vicinity		A CONTRACTOR OF A CONTRACTOR O	1 may 1
G RANT Ukhnown 12. Gool Type & Material GableSteet or Builder G RANT 11. Original Use, if apparent 32. Gool Type & Material GableSteet or Builder G RANT 11. Original Use, if apparent 32. Gool Type & Material GableSteet or Builder G RANT 11. Original Use, if apparent 32. Wast Treatment G Continue 11. Original Use, if apparent 32. Ownership Public 11 Press Press Ford Press Addition of Grant City, No GildS B. Coordinates UTM Control Public 11 E. Coordinates UTM Press Let, NWS Sec 33 Structure II Contact Person or Organization Public 7 No Gild 10. Blie 14 Other Name A Address, If known Y will 12. End Structure II 13. Beresswitch Yes II 11. On National Yes II Eluptic Yes II Yes II 14. District Yes II 15. End Structure II 16. District Yes II 17. End Structure II 18. End Structure II 19. End Structure II 12. Further Description of Important Features Thormed or Organization 19. End Structure II 19. End Structure II 13. Ford Elstabilished District Thormed or Conschare Structure II 19. End Structur	APRILIMENTAL INCOMENTATION AND ADDRESS OF A DRESS OF A DRESS OF A DRESS OF A DRESS ADDRESS ADDRESS ADDRESS ADDR		1		
G RANT CITY Image: Contractor of Builder Unknown Contractor of Builder Dimown Contractor States Contractor States G RANT CITY Image: Contractor of Builder City No States Contractor States State Image: Contractor of Builder City No States States State Contractor of Builder City Public 11 Private M States States State Contractor of Builder Contractor Public 11 Private M States States State Utwork Public 11 Private M States States States State Utwork States States States States States State Utwork States	0. She Pica with North Arrow			And the second state of th	
G RANT CITY Introven Profile Introven Profile Imported Profile Impo			P	-di	
G RANT Graduation 34. Wail Treatment Common Bond G Changes 22. Present Use 35. Plan Shape T 36. Changes Addition of the Common Bond Sources of Market Structure I Sources of Market Structure I 36. Changes Addition of the Common Bond Sources of Market Structure I Sources of Market Structure I Sources of Market Structure I 37. Changes Addition of the Structure I Building M Object I 25. Open to Yes II Yes II Toold Treatment 10. Stile I 12. Is II Yes II Yes II Yes II Yes II 11. On National Yes II 12. Is II Yes II Yes II Yes II Yes II 13. Fari of Establish Yes II I 12. Is II Yes II Yes II Yes II Yes II 13. Fari of Established District II Dotent Yes II Yes II Yes II Yes II 13. Fari of Established District II Dotent Yes II Yes II Yes II Yes II 14. National Yes II Potenti'I No II Potenti'I No II Yes II Yes II Yes II 15. Fari of Established District II Dotent Yes II		•		33. No. of Bays Trreg.	1
23. Ownership Public 1 Private 4 20. Owner's Name & Address, 11 known, Mrs. Hazen Bressler Grant City, MO 64456 36. Changes Addlinon 61 In #30, Mored 11 9. Coordinates UTM Long, T. 66N, R. 31W 20. Owner's Name & Address, 11 known, Mrs. Hazen Bressler Grant City, MO 64456 37. Condition In #30, Mored 11 10. Still it Long, T. 66N, R. 31W Structure 11 Building M 25. Open to Public? Yas 11 No Mindoway? 38. Preservation West M 11. On National Yes 1/ Register? 12. Still Yes 1/ Public? 25. Open to Public? Yas 1/ No Mindoway? 39. Endangered? Yas 1/ Public? 13. Part of Estab. Yes 1/ Hist. Dist.? 14. District Yes 1/ Potent?? 14. District Yes 1/ Potent?? Thomas N. Corrneal 39. Endangered? Yas 1/ Public Read? 13. Part of Estab. Yes 1/ Hist. Dust.? 14. District Yes 1/ Potent?? 14. District Yes 1/ Potent?? Thomas N. Corrneal 30. Visible from Public Read? Yas 1/ Public Read? 27. Further Description of Importent Features This house has quotis of hand formed cement block. Windows have cement lug sills and lintels. There is a concrete block and brick porch on the east and a bay on the south end of the T crossbar. There has been an enclosed porch added in the northeast corner of the T. The structure is located in the residential area of a small town. 40. History and Significance Sources qt Information See appendix 46. Prepared by T. Carnecal <td></td> <td>٨</td> <td>and all the Number of the State of the state</td> <td>Front Side</td> <td>Br</td>		٨	and all the Number of the State	Front Side	Br
23 Ownership Public 1 Private M 36. Changes Explain Addition of Instance 30. Condition of Instance 31. Changes Explain Addition of Instance 36. Changes Explain Addition of Instance 30. Condition of Instance 31. Condition Instance 37. Condition Instance 37. Condition Instance 31. Condition of Instance 37. Condition Instance 37. Condition Instance 38. Preservation Problem 38. Preservation Instance 38. Preservation Instance 38. Preservation Instance 17. Condition Instance 38. Preservation Instance 38. Preservation Instance 38. Preservation Instance 39. Endangered Instance Yes If Problem 39. Endangered Instance Yes If Instance 39. Endangered Instance Yes If Instance 39. Endan	GRANT	1.,	Residence	34. Wall Treatment	S e
23 Ownership Public 1 Private M 36. Changes Explain Addition of Instance 30. Condition of Instance 31. Changes Explain Addition of Instance 36. Changes Explain Addition of Instance 30. Condition of Instance 31. Condition Instance 37. Condition Instance 37. Condition Instance 31. Condition of Instance 37. Condition Instance 37. Condition Instance 38. Preservation Problem 38. Preservation Instance 38. Preservation Instance 38. Preservation Instance 17. Condition Instance 38. Preservation Instance 38. Preservation Instance 38. Preservation Instance 39. Endangered Instance Yes If Problem 39. Endangered Instance Yes If Instance 39. Endangered Instance Yes If Instance 39. Endan		IN	22. Present Use	E	STO
SINTH 24. Owner's Name & Address. in #42 Mored II B. Coordinates UTM Strong Mrs. Hazen Bressler Grant City, MO 64456 37. Condition Interior Cong T. 66N P. 31W Stroture II Condition Stroture II D. Site it Stroture II Stroture II Stroture II D. On National Yess II Elsipher Andress. By What? Stroture II To On National Yess II 12. IsH Contact Person of Organization Hist. Dist.? Stroture II To On National Yess II 14. Distict Yes II Pointing No II Stroture Yes M To On National Yess II Pointing No II Pointing No II Stroture Yes M To On National Yess II Pointing No II Distict Yes II Stroture Yes M 13. Part of Estab. Yes II Pointing No II Pointing No II Stroture Yes M 13. Part of Estab. Yes II Pointing No II Pointing No II Pointing No II 14. Dist. Pointing No II Pointing No II Pointing No II 15. Name of Estab. Yes II Pointing No II Pointing No II Stroture Yes M 16. History and Significance Esta Pill No II Stroureal of Ammers. Pointing Nor			Residence	- Harrison and the second seco	er
SINTH 24. Owner's Name & Address. in #42 Mored II B. Coordinates UTM Strong Mrs. Hazen Bressler Grant City, MO 64456 37. Condition Interior Cong T. 66N P. 31W Stroture II Condition Stroture II D. Site it Stroture II Stroture II Stroture II D. On National Yess II Elsipher Andress. By What? Stroture II To On National Yess II 12. IsH Contact Person of Organization Hist. Dist.? Stroture II To On National Yess II 14. Distict Yes II Pointing No II Stroture Yes M To On National Yess II Pointing No II Pointing No II Stroture Yes M To On National Yess II Pointing No II Distict Yes II Stroture Yes M 13. Part of Estab. Yes II Pointing No II Pointing No II Stroture Yes M 13. Part of Estab. Yes II Pointing No II Pointing No II Pointing No II 14. Dist. Pointing No II Pointing No II Pointing No II 15. Name of Estab. Yes II Pointing No II Pointing No II Stroture Yes M 16. History and Significance Esta Pill No II Stroureal of Ammers. Pointing Nor				36. Changes Addition of	HC
21 Further 22 Further 22 Further 22 Further 23 Final 24 Owner 25 None 25 Open 25 Open 25 Open 25 Open 25 Open 27 No 26 Lecal 25 Open 27 No 27 No 28 Preservation 200 29 20 2				in #42) Moved F1	she
B. Coordinates UTM Left. NW% Sec 33 Grant City, MO 64456 Long. T 66N R 31W Structure 1/ Building W Structure 1/ Object 1/ Building W Structure 1/ Dollect 10. Stie 11 Boundary VS 1/ Register? No M Structure 1/ Building W Structure 1/ Dollect Structure 1/ Public? No M 33. Freasware Building W Structure 1/ Building W Structure 1/ Dollect Structure 1/ Public? No M 33. Freasware Building W Structure 1/ Building W Structure 1/ Public? Structure 1/ Public? </td <td>SIXIH</td> <td></td> <td>it known</td> <td>1</td> <td>P</td>	SIXIH		it known	1	P
Lend, WW2 Sec 33 Extentor Freeswallon Long, T 66N R 31W Structure 1/ Building M Structure 1/ Object 1/ Register No M 25. Open to Public? Yes 1/ No M 33. Preservation Yes N/ Underway? 10. On National Yes 1/ Register No M 12.1stil Eligible? No 1/ Eligible? No 1/ Eligible? No 1/ Potenti? No 1/ Potent? No M 25. Open to Public? 33. Preservation Wes N/ By What? 33. Endangered? Wes N/ By What? Yes N/ By What? 13. Part of Esteb. Yes 1/ Hist. Dist.? No to Public? 14. District Yes 1/ Potent? No 1/ Potent		· .	Mrs. Hazen Bressler		
Long. The 2 Dec 33 25 Open to Public? Yes 11 Not 11 10. Sile 1 Structure 11 11. On National Yes 11 12 is it Preservation Ves 11 39. Endagored Yes 11 11. On National Yes 11 12 is it Preservation Ves 11 39. Endagored Yes 11 13. Part of Established District Thomas W. Carneal 39. Endagored Yes 11 13. Part of Established District Potentin Yes 11 Potentin Yes 11 13. Name of Established District Potentin Yes 11 Potentin Yes 11 14. District Yes 11 Potentin Yes 11 Potentin Yes 11 15. Name of Established District Potentin Yes 11 Potentin Yes 11 16. Mistop and Significance This house has quoins of hand formed cement block. Windows have cement lug sills and lintels. There is a concrete block and brick porch on the east and a bay on the south end of the T crossbar. There has been an enclosed porch added in the northeast corner of the T. 15. History and Significance Bill Bear, who had been in business with J.C. Powers in the town of Grant City, built this house. It was later owned by retired farmers. 44. Description of Environment and Outbuildings The carneal The structure is located in the residential area of a small town. 46. Prepared by T. Carneal 47. Organization Westion Date(s) 48. So			Grant City, MO 64456	Exterior good	
10 11 0001 Market Structure II Public? No M Underway? No II 11 Observed Object II Zo. Local Contact Person or Organization 39. Endangered? Yes II 13 Part of Estab. Yes II 14. District Yes II Potenti? No II Potent? No M 19. Endangered? Yes II 13. Part of Estab. Yes II 14. District Yes II Potent?? No II Potent?? No II Potent?? No II 13. Part of Estab. Yes II 14. District Yes II Potent?? No II Potent?? No II 13. Name of Estab. Itshed District Potent?? No II Potent?? No II Potent?? No II 14. District Person of Important Feetures This house has quoins of hand formed cement block. Windows have cement lug sills and lintels. There is a concrete block and brick porch on the east and a bay on the south end of the T crossbar. Image: Potent? <	I Dec 33		25. Open to Yes Li	Construction of the second sec	
Building M Object 11 13. On National Yes 11 Register? No M 12. Isili Eligible? No 11 14. District Yes 11 Potent? No 11 15. Part of Eatab. Yes 11 Net. Dist.? No 11 16. Name of Established District 14. District Yes 11 Potent? No 11 Potent? No 11 17. Other Surveys in Which included 14. Visible from yes 11 Potent? No 11 18. Name of Established District 14. District Yes 11 Potent? No 11 Potent? No 11 19. Name of Established District 14. District Yes 11 Potent? No 11 Potent? No 11 Potent? No 11 19. Name of Established District 14. District Yes 11 Potent? No 11 Potent? No 11 19. Distance from and Frontage on Road 25' D 42. Further Description of Important Features This house has quoins of hand formed cement block. Windows have cement lug sills and lintels. There is a concrete block and brick porch on the east and a bay on the south end of the T crossbar. There has been an enclosed porch added in the northeast corner of the T. Image: Concert City, built this house. It was later owned by retired farmers. 43. History and Significance Bill Bear, who had been in business with J.C. Powers in the town of Grant City, built this house. It was later owned by retired farmers. 16. Prepared by T. Carneal 47. Organization NWMSU Hist. Survey 48. Date [49. Revision Date(s)]		cture 1/			
11. On National Yes 1/ Register? 12. is if No 1/ Eligible? Yes 1/ Points Thomas W. Carneel 27. Other Surveys in Which Included 13. Pert of Estab. Yes 1/ Nist. Dist.? 14. District Yes 1/ Potenti? No 1/ Potenti? Thomas W. Carneel 27. Other Surveys in Which Included 40. Visible from Puble Road? No W 42. Further Description of Important Features This house has quoins of hand formed cement block. Windows have cement lug sills and lintels. There is a concrete block and brick porch on the east and a bay on the south end of the T crossbar. There has been an enclosed porch added in the northeast corner of the T. If Wast? No W 43. History and Significance Bill Bear, who had been in business with J.C. Powers in the town of Grant City, built this house. It was later owned by retired farmers. Here and the source of a small town. 44. Description of Environment and Outbuildings The structure is located in the residential area of a small town. 46. Prepared by T. Carneal 47. Organization NWMSU Hist. Survey 48. Date [49. Revision Date(s)]			26. Local Contact Person or Organization	39. Endangered? Yes !!	2.03
Register? No & B Eligible? No / I 13. Part of Estab. Yest I 14. District Yest I Potent'I? No / I 14. District Yest I 13. Name of Established District Potent'I? No / I Potent'I? No / I Potent'I? No / I 14. District Yest I Potent'I? No / I Potent'I? No / I Potent'I? No / I Potent'I? No / I 15. Name of Established District Potent'I? No / I Potent'I? No / I Potent'I? No / I Potent'I? No / I 15. Name of Established District Potent'I? No / I Potent'I? No / I Potent'I? No / I Potent'I? No / I 16. Name of Established District Potent'I? No / I Potent'I? No / I Potent'I? No / I Potent'I? No / I 17. Distance strong and sugnations of hand formed cement block. Windows have cement lug stills and lintels. There is a concrete block and brick porch on the east and a bay on the south end of the T crossbar. There has been an enclosed porch added in the northeast corner of the T. Potent'I = Potent'I	11. On National Yes I/ 12. Is It	Yes 1/		By What? No 🕅	and the second se
Nist. Dist. ? No [4] Potent1? No [7] 15. Name of Established District 41. Distance from and Frontage on Road 25' D 42. Further Description of Important Features 41. Distance from and provide on the section and provide on the east and a bay on the south end of the T crossbar. There has been an enclosed porch added in the northeast corner of the T. Image: Constraint of Constraint Constraint of Constraint	Register? No 01 Eligible?	Nori		-	
15. Name of Established District 41. Distance from and Frontage on Road 25' D 42. Further Description of Important Features 11. Distance from and Frontage on Road 25' D 42. Further Description of Important Features 11. Distance from and Frontage on Road 25' D 43. History and Significance 11. Distance Bill Bear, who had been in business with J.C. Powers in the town of Grant City, built this house. It was later owned by retired farmers. 10. Carneal 44. Description of Environment and Outbuildings 11. Carneal 45. Sources of Information See appendix 46. Prepared by T. Carneal 47. Organization NWMSU Hist. Survey 14. Data (9. Revision Date(5)					
 Frontage on Road 25' D Further Description of Important Features This house has quoins of hand formed cement block. Windows have cement lug sills and lintels. There is a concrete block and brick porch on the east and a bay on the south end of the T crossbar. There has been an enclosed porch added in the northeast corner of the T. History and Significance Bill Bear, who had been in business with J.C. Powers in the town of Grant City, built this house. It was later owned by retired farmers. Description of Environment and Outbuildings The structure is located in the residential area of a small town. 46. Prepared by T. Carneal 47. Organization NMSU Hist. Survey 48. Date [49. Revision Date(5)] 	Manager and the second s	1011			and the second
 42. Further Description of Important Features This house has quoins of hand formed cement block. Windows have cement lug sills and lintels. There is a concrete block and brick porch on the east and a bay on the south end of the T crossbar. There has been an enclosed porch added in the northeast corner of the T. 43. History and Significance Bill Bear, who had been in business with J.C. Powers in the town of Grant City, built this house. It was later owned by retired farmers. 44. Description of Environment and Outbuildings The structure is located in the residential area of a small town. 45. Sources of information See appendix 	15. Name of Established District				
 42. Further Description of important Features This house has quoins of hand formed cement block. Windows have cement lug sills and lintels. There is a concrete block and brick porch on the east and a bay on the south end of the T crossbar. There has been an enclosed porch added in the northeast corner of the T. 43. History and Significance Bill Bear, who had been in business with J.C. Powers in the town of Grant City, built this house. It was later owned by retired farmers. 44. Description of Environment and Outbuildings The structure is located in the residential area of a small town. 45. Sources of Information See appendix 				M	
This house has quoins of hand formed cement block. Windows have cement lug sills and lintels. There is a concrete block and brick porch on the east and a bay on the south end of the T crossbar. There has been an enclosed porch added in the northeast corner of the T. 43. History and Significance Bill Bear, who had been in business with J.C. Powers in the town of Grant City, built this house. It was later owned by retired farmers. 44. Description of Environment and Outbuildings The structure is located in the residential area of a small town. 45. Sources of Information See appendix 46. Prepared by T. Carneal 47. Organization NWMSU Hist. Survey 48. Date 49. Revision Date(s)	42. Further Description of Important Feature				0
 cement lug sills and lintels. There is a concrete block and brick porch on the east and a bay on the south end of the T crossbar. There has been an enclosed porch added in the northeast corner of the T. 43. History and Significance Bill Bear, who had been in business with J.C. Powers in the town of Grant City, built this house. It was later owned by retired farmers. 44. Description of Environment and Outbuildings The structure is located in the residential area of a small town. 45. Sources of Information See appendix 46. Prepared by T. Carneal 47. Organization INWSU Hist. Survey 48. Date 49. Revision Date(5) 			ned cement block Windows have		Be
 porch on the east and a bay on the south end of the T crossbar. There has been an enclosed porch added in the northeast corner of the T. 43. History and Significance Bill Bear, who had been in business with J.C. Powers in the town of Grant City, built this house. It was later owned by retired farmers. 44. Description of Environment and Outbuildings The structure is located in the residential area of a small town. 45. Sources of Information See appendix 46. Prepared by T. Carneal 47. Organization NWMSU Hist. Survey 48. Date 49. Revision Date(5) 					ar ar
43. History and Significance Bill Bear, who had been in business with J.C. Powers in the town of Grant City, built this house. It was later owned by retired farmers. 44. Description of Environment and Outbuildings The structure is located in the residential area of a small town. 45. Sources of Information See appendix 46. Prepared by T. Carneal 47. Organization NVMSU Hist. Survey 48. Date 49. Revision Date(s)					H
43. History and Significance Bill Bear, who had been in business with J.C. Powers in the town of Grant City, built this house. It was later owned by retired farmers. 44. Description of Environment and Outbuildings The structure is located in the residential area of a small town. 45. Sources of Information See appendix 46. Prepared by T. Carneal 47. Organization NVMSU Hist. Survey 48. Date 49. Revision Date(s)					shc
 Bill Bear, who had been in business with J.C. Powers in the town of Grant City, built this house. It was later owned by retired farmers. 44. Description of Environment and Outbuildings The structure is located in the residential area of a small town. 45. Sources of Information See appendix 46. Prepared by T. Carneal 47. Organization NWMSU Hist. Survey 48. Date 49. Revision Date(5) 		e e e e e e	saaca in the hertheast corner of		Se/
 Bill Bear, who had been in business with J.C. Powers in the town of Grant City, built this house. It was later owned by retired farmers. 44. Description of Environment and Outbuildings The structure is located in the residential area of a small town. 45. Sources of Information See appendix 46. Prepared by T. Carneal 47. Organization NWMSU Hist. Survey 48. Date 49. Revision Date(5) 					Sa
Bill Bear, who had been in business with J.C. Powers in the town of Grant City, built this house. It was later owned by retired farmers. 44. Description of Environment and Outbuildings The structure is located in the residential area of a small town. 45. Sources of Information See appendix 46. Prepared by T. Carneal 47. Organization NWMSU Hist. Survey 48. Date 49. Revision Date(s)					ilm.
house. It was later owned by retired farmers. 44. Description of Environment and Outbuildings The structure is located in the residential area of a small town. 45. Sources of Information See appendix 46. Prepared by T. Carneal 47. Organization NWMSU Hist. Survey 48. Date 49. Revision Date(s)					on
 44. Description of Environment and Outbuildings The structure is located in the residential area of a small town. 45. Sources of Information See appendix 46. Prepared by T. Carneal 47. Organization NWMSU Hist. Survey 48. Date [49. Revision Date(s)	Bill Bear, who had been in	busine	ess with J.C. Powers in the town of	f Grant City, built this	H
 44. Description of Environment and Outbuildings The structure is located in the residential area of a small town. 45. Sources of Information See appendix 46. Prepared by T. Carneal 47. Organization NWMSU Hist. Survey 48. Date [49. Revision Date(5)]	house. It was later owned	by ret	ired farmers.		ou
The structure is located in the residential area of a small town. 45. Sources of Information See appendix 46. Prepared by T. Carneal 47. Organization NWMSU Hist. Survey 48. Date 49. Revision Date(5)	2				00
The structure is located in the residential area of a small town. 45. Sources of Information See appendix 46. Prepared by T. Carneal 47. Organization NWMSU Hist. Survey 48. Date 49. Revision Date(5)					/* [[
45. Sources of Information See appendix 46. Prepared by T. Carneal 47. Organization NWMSU Hist. Survey 48. Date 49. Revision Date(s)	44. Description of Environment and Outbo	uildings		(r	
45. Sources of Information See appendix 46. Prepared by T. Carneal 47. Organization NWMSU Hist. Survey 48. Date 49. Revision Date(s)	The structure is located in	the s	and dontiol owner of a small take		
See appendix T. Carneal 47. Organization NWMSU Hist. Survey 48. Date 49. Revision Date(s)	The structure is ideated if	i the i	esidential area of a small town.		Ë.
See appendix T. Carneal 47. Organization NWMSU Hist. Survey 48. Date 49. Revision Date(s)	· .				
See appendix T. Carneal 47. Organization NWMSU Hist. Survey 48. Date 49. Revision Date(5)	45. Sources of Information				i i i
47. Organization NWMSU Hist. Survey 48. Date 49. Revision Date(s)			a and	the last strend property fillers a strend on the strend party data in the strend of the strend of the strend of	8
48. Date 49. Revision Date(s)			×		
		C # 1		and the second	目前
				Commission of mere presentation commission and	8

WOAS001-025

7/16/80

Abstract

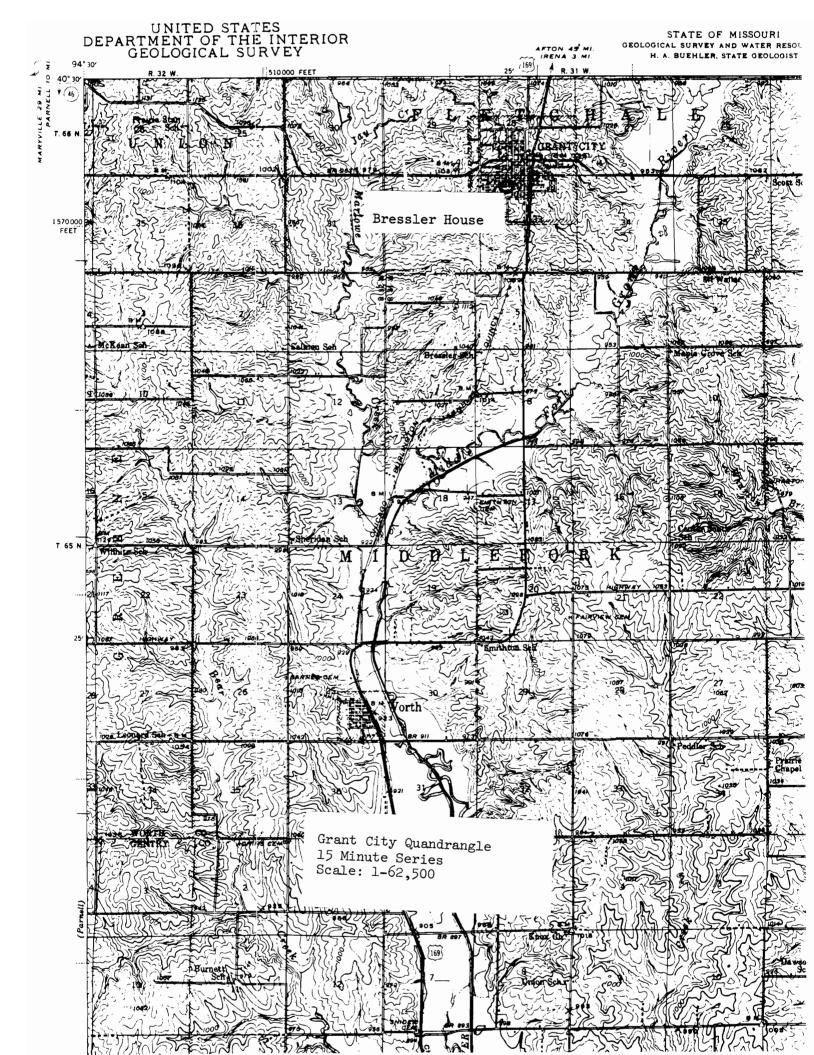
History of Gentry and Worth Counties. St. Joseph: National Historical Co., 1882.

Illustrated Historical Atlas of Worth County, MO. Philadelphia, PA: Edwards Brothers, 1877.

On site observation.

Plat Book of Worth County, MO. Rockford, IL:W.W. Hixson & Co., 1925.

Standard Atlas of Worth County MO. Chicago, IL: George A. Ogle & Co., 1902.





HISTORIC IN	IVENIORY	WOAS001-024	0
1. No. 4. P	resent Name(s)		
. 26			. 26
(Marketer)	immerman House Nher Name(s)		26
3. Location of Negatives	on open in a single a construction of the single sector of the single se		
Carneal's Office D	r. John Andrews House		-
6. Specific Location	16. Thematic Category	28. No. of Stories 2	N
407 W. 4th	Architecture	29. Basement? Yes 🕅	Wo
	17. Date(s) or Period	No 17	Worth
7. City or Town If Rural, Township & Vicini	1914-1915 19 18. Style or Design	30. Foundation Material Brick	
Grant City, MO 64456	Georgian Revival	31. Wall Construction	
8. Sile Plan with North Arrow	19. Architect or Engineer	Frame	
	Unknown	32. Rool Type & Material	
N/	20. Contractor or Builder	Belcast hip/asbestos	
IN IN	21. Original Use, if apparent	Front 2 Side 3	
	Residence	34. Wall Treatment	Present Zimme:
FOURTH	22. Present Use	Weatherboard	mei
	Residence	35. Plan Shape Square	17118.II
GRANT	23. Ownership Public I I Private X	36. Changes Addition () (Explain Altered ()	10 9
CITY	24. Owner's Name & Address,	in #42) Moved / /	Hous
X	It known Mrs. Elsie Zimmerman	37. Condition	ISe
9. Coordinates UTM	Grant City, MO 64456	Interior	
Long. NW4 Sec 33	25 Occupits	Exterior good	
10. Sile It Structure I	25. Open to Yes II Public? No Pa	38. Preservation Yes M Underway? No t /	
Building M Object 6	26. Local Contact Person or Organization	39. Endangered? Yes 11 By What? No M	
11. On National Yes I/ 12. Is It Yes I Register? No M Eligible? No r	· IIIUIIda W. Calleat	- By What's tho he	Contraction of the local division of the loc
13. Part of Estab. Yes 11 14. District Yes 1 Nist. Dist.? No M Potent'l? No 1		40. Visible from Yes 🕅 Public Road? No I /	
15. Name of Established District		41. Distance from and	
o. Neme of Latabilished District		Frontage on Road	
42. Further Description of Important Features		No. Transmission of states of succession and succession	0
Active of white date in the second of the second state of the second sec	ide of center doors on the south	4 14	And
facade. There are dormers on a			Andrews
is a wraparound porch with brid		A DEPARTMENT OF THE OWNER	WS
balustrade.			Hou
		Mark States and States	ncia; Hous
	· ·		0
43. History and Significance			
John Andrews was a medical doct	or in Grant City who was in practice	e later than Dr. Phipps.	
			and and a second
44. Description of Environment and Outbuilding	5		Contraction of the local division of the loc
This home is located in the res	idential area of a small town.		al comp
-			
45. Sources of Information	•	46. Prepared by	and the second se
See appendix		47. Organization	
· · · ·	·	NWMSU Hist. Survey	
		48. Date 49. Revision Date(s)	
		7/16/80	14

Abstract

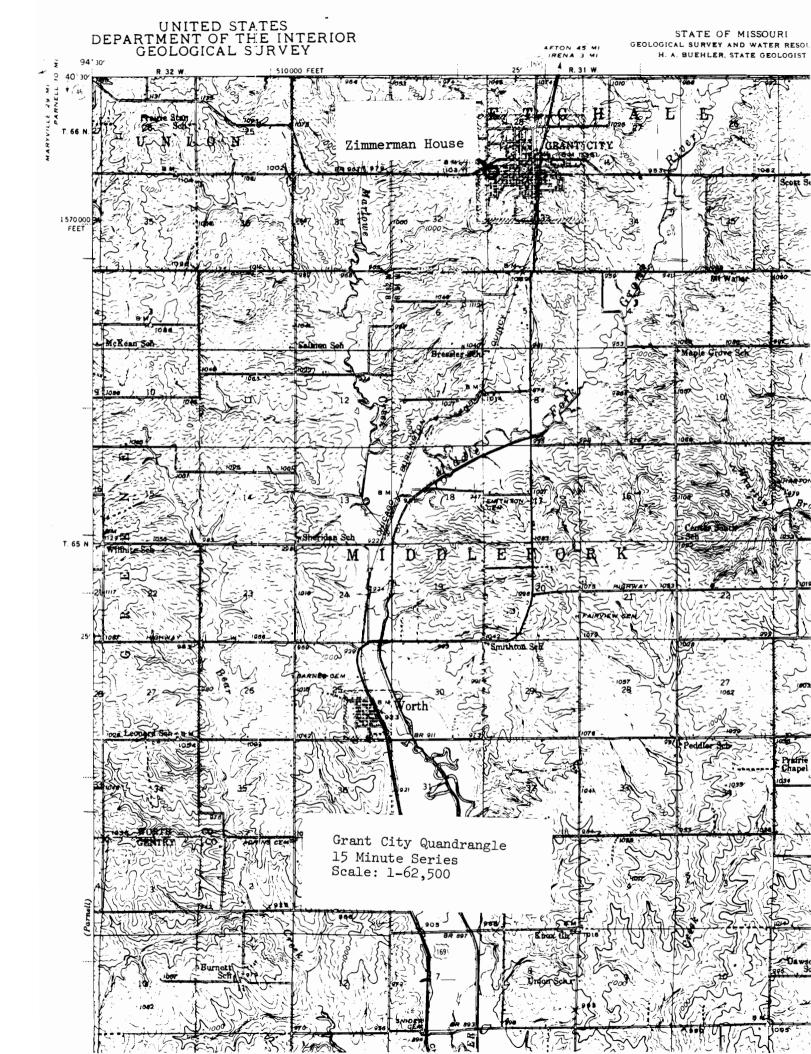
History of Gentry and Worth Counties. St. Joseph: National Historical Co., 1882.

<u>Illustrated Historical Atlas of Worth County, MO.</u> Philadelphia, PA: Edwards Brothers, 1877.

On site observation.

Plat Book of Worth County, MO. Rockford, IL:W.W. Hixson & Co., 1925.

Standard Atlas of Worth County MO. Chicago, IL: George A. Ogle & Co., 1902.





1. No.	4. Pres	eni Name(s)			1.
27 2. County	Kib	be House			. No. 27
Worth	5. Oth	er Name(s)	and the second second second	an a fairt ann a' a fair fairt an ann a' an ffil maraichta a spàideall gur daith a fhair fairt	7
3. Location of Negatives					
Carneal's Office	Bil	1 Stevenson House/Harry Kibbe			
6. Specific Location		16. Thematic Category	1	28. No. of Stories 2	N
109 W. Farwell		Architecture		29. Basement? Yes []	Worth
		17. Date(s) or Period		No 🕅	rt
	maa kantan in farana di sebana ka ta'a ka ana ang misi ang a	1882		30. Foundation Material	h
	Township & Vicinity	18. Style or Design		Stone	
Grant City, MO 61 B. Sile Plan with North Arro		Vernacular		31. Wall Construction Frame	
b. and Fian with North And	VV .	19. Architect or Engineer Unknown		32. Roof Type & Material	経験
		20. Contractor or Builder		Hip/asbestos	
1		Unknown		33. No. of Bays	A
N		21. Original Use, if apparent		Front 2 Side 2	Ki.P
		Residence		34. Wall Treatment	dq
		22. Present Use		Asbestos siding	e
FARWELL	۰ ۲	Residence		35. Plan Shape square	Hous
GRANT	L ·		blic II	36. Changes Addition	. Present Name(s Kibbe House
CITY	X	The surgery supervised and the second operation of the second s	ate M	(Explain Altered 6) in #42) Moved F1	6
	N. S.	24. Owner's Name & Address, if known		37. Condition	19 19
"eligibilities company and a second second	14	J. Harry Kibbe		Interior	
	TM	Grant City, MO 64	456	Exterior good	
Long. SW34 Sec 28		25. Open to	Yesli	38. Preservation Yes &	
T 66N R 33W	Structure #1		NOD	Underway? No 1 /	10.000
Building M	Object 11	26. Local Contact Person or Organizatio	00	39. Endangered? Yes II	
11. On National Yes 17	12. Is It Yes //			By What? No 🖗	
Register? No bi	Eligible? No 11	Thomas W. Carneal 27. Other Surveys in Which Included			
13. Fart of Estab. Yes I I Hist. Dist.? No M	14. District Yes // Potent'l? No //			40. Visible from Yas QC Public Road? No IY	
15. Name of Established Dis	trict			41. Distance from and	
				Frontage on Road 50' D	
42. Further Description of Im			INTEGRATINGEORDARY	Contraction of the second s	5
	÷	ures. A porch with siding			o to
and the second sec	the state of the second s	south and there is a small			
addition at the east				E E IL AND	m vv
	bo or one nouse.	54° 340		ALC: A DECEMBER OF A DECEMBER OF A DECEMBER OF A DECEMBERO	nson]
			1		
					Hoj
					House
43. History and Significance					
Bill Stevenson, a	local banker bu	ilt this house and Harry Kib	be purc	hased it in 1889.	/Kibbe
J. Harry Kibbe was	perennial Proba	te Judge of Worth County unt	il his	retirement about	be
two years ago.					
					Hous
44. Description of Environme	and Outbuildings				Se
	107710 12 1 1 10 W 10 10 10 10 10 10 10 10 10 10 10 10 10				
The nome is located	d in the resider	tial area of a small town.			
					C prost
45. Sources of Information				46. Prepared by	ale in or a
See appendix		a	×	T. Carneal	
pee appendix			ŀ	47. Organization	1000
				NWMSU Hist. Survey	- Contrado
			1	48. Date 49. Revision Date(s)	and the law
			1	7/16/80	9

WOAS001-027

Abstract

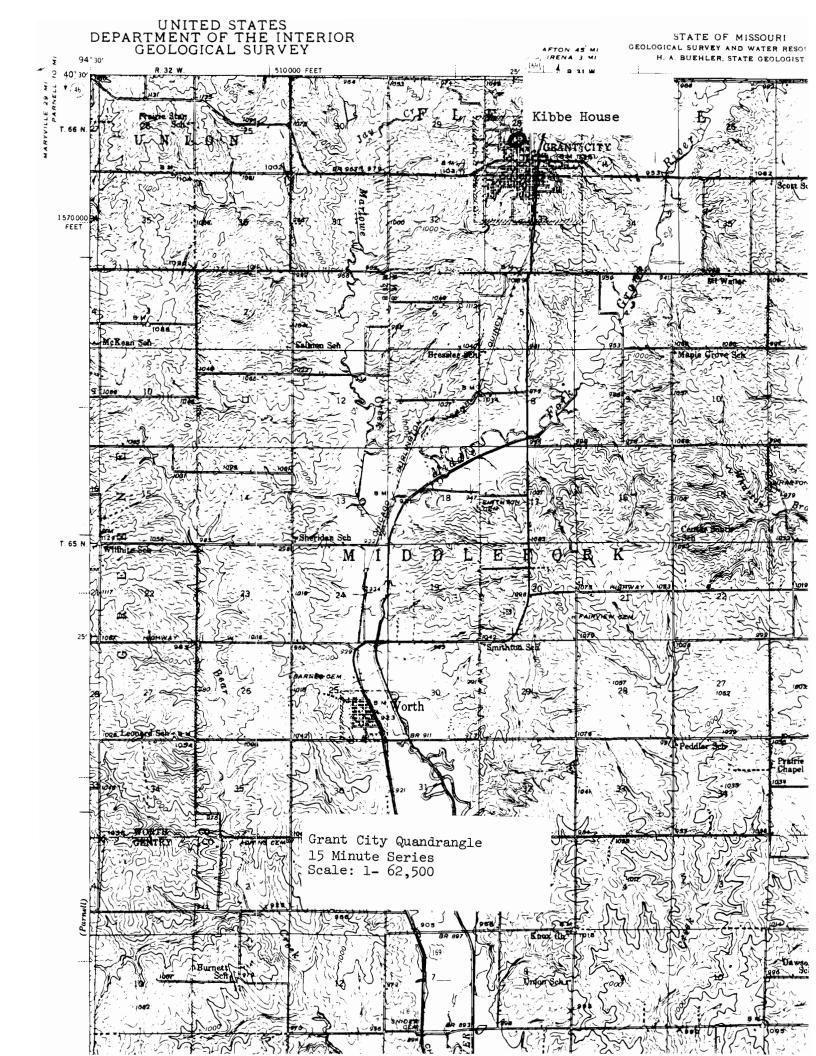
History of Gentry and Worth Counties. St. Joseph: National Historical Co., 1882.

Illustrated Historical Atlas of Worth County, MO. Philadelphia, PA: Edwards Brothers, 1877.

On site observation.

Plat Book of Worth County, MO. Rockford, IL:W.W. Hixson & Co., 1925.

Standard Atlas of Worth County MO. Chicago, IL: George A. Ogle & Co., 1902.





1. No.	4. Pres	ent Name(s)		
28	Cot	trell House		28
2. County		er Name(s)		28
3. Location of Negatives	15. 000	er Manne(S)		
Carneal's Office	Hen	ry & Silas Munn House/Ed Eighmy	House	
6. Specific Location	and the second	16. Thematic Category	28. No. of Stories	
5 W. Farwell	5 5	Architecture	A	2. County Worth
 De controlare strate la controlar de la controlar		17. Date(s) or Period	29. Basement? Yes 17 No 🕫	rt
		circa 1900	30. Foundation Material	h
7. City or Town If Rural, Township & 1	Vicinity	18. Style or Design	Stone	
Grant City, MO 64456		Eclectic	31. Wall Construction	
8. Sile Plan with North Arrow		19. Architect or Engineer	Frame	
	0	Unknown	32. Rool Type & Material	
. 1		20. Contractor or Builder	Gable/Asbestos	
GRAI		Unknown	33. No. of Bays Irreg.	
N CIT	7	21. Original Use, if apparent	Front Side	OF
<u>-</u>		Residence	34. Wall Treatment	tt
Ll		22. Present Use	Weatherboard	Te
FARWELL		Residence	35. Plan Shape asymmetrical	11
FARWELL		23. Ownership Public I Private 0		Cottrell Hous
2 .		24. Owner's Name & Address,	in #42) Moved ()	lou
IV	3	if known	37. Condition	ISe
9. Coordinates UTM		H known Bill Cottrell	Interior	
		Grant City, MO 64456	Exterior good	
Long. SWZ Sec 28 T 66N R 31W		25. Open to Yes I	Andrew and the second of the second s	
	ture 11	Public? No D		
	ject 11	26. Local Contact Person or Organization	39. Endangered? Yes !?	
	Yes 1/	Thomas W. Carneal	By What? No 🛠	
Register? No 10 Eligible?	Noil	27. Other Surveys in Which Included		
	Yes 11		40. Visible Irom Yes 🖗	
Hist. Dist.? No 00 Potent'l?	Noll		Public Road? No FY	
15. Name of Established District			41. Distance from and	
			Frontage on Road 501 D	
Independent of the second s	museum		Marco Construction of the American American	
42. Further Description of Important Featur				M S
		im on the eave end of the south	The second	unn
		ws in the shingle eave ends on		p; •
AND THE PROPERTY OF A DESCRIPTION OF A D		uare bay window on the south ound porch extends on the south	AND ILLING THE REAL PROPERTY OF	House
and east.	wrapar	ound porch extends on the south		lse
all east.			alla.	
				Eie
43. History and Significance				.gluny
Henry Munn, who was a Civil	Engin	eer and spent much of his time	in Washington, D.C., built	3
		one of those who began a coal :		Hous
		31W, which reached a depth of 13		sn
				O
who was a partner in the Gr	ant Ci	t of the house until it was pur ty Monument Co., from 1932- 197	6.	1
44. Description of Environment and Outbui	ldings			
This home is located in the	resid	lential area of a small town.		1
45. Sources of Information			46. Prepared by	
See appendix			T. Carneal	
			47. Organization	
			NWMSU Hist. Survey	
			LAR LIDIO LAU Douision Datalet	4

48. Date 7/16/80 Hevision Date(5)

1	
	WOAS001-028
THE COMPANY AND A REPORT OF THE PARTY AND A REAL PROPERTY AND A RE	Another Andertana state of the new second and the second state of the

Abstract

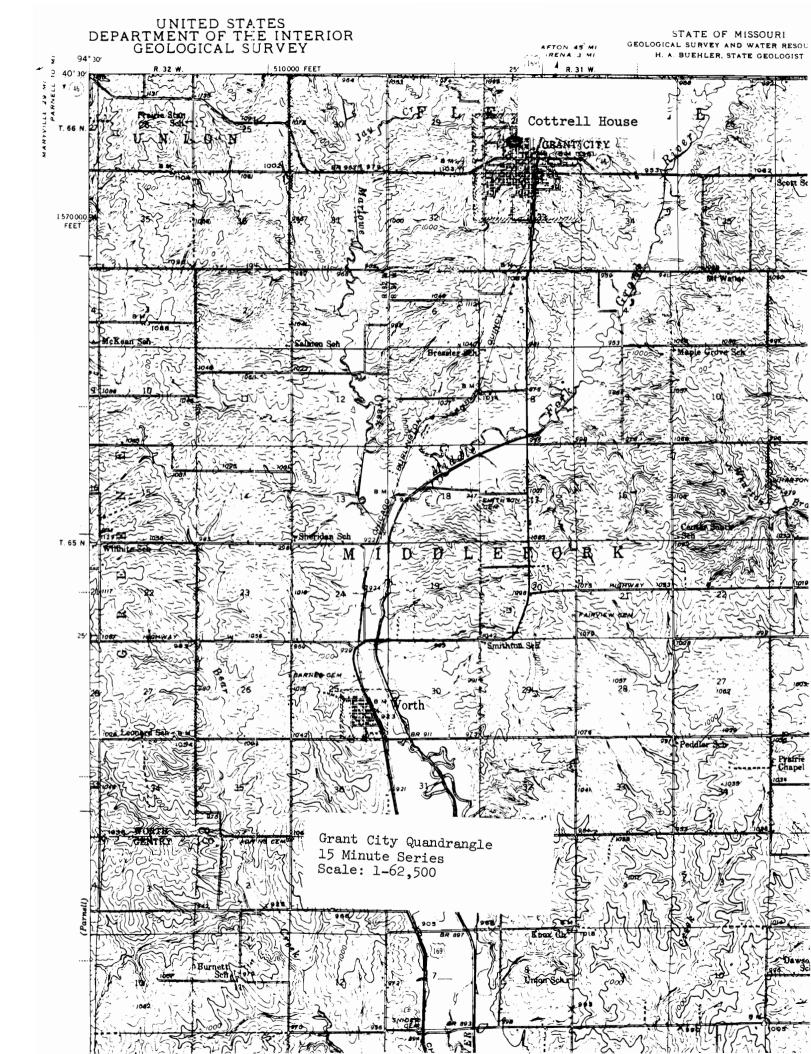
History of Gentry and Worth Counties. St. Joseph: National Historical Co., 1882.

<u>Illustrated Historical Atlas of Worth County, MO.</u> Philadelphia, PA: Edwards Brothers, 1877.

On site observation.

Plat Book of Worth County, MO. Rockford, IL:W.W. Hixson & Co., 1925.

Standard Atlas of Worth County MO. Chicago, IL: George A. Ogle & Co., 1902.





HISTURIC	INVENIORY	WOA5001-033	-
	I. Prosent Namo(s)		
45	Nally House		5ton
2. County Worth	5. Other Name(s)		5
3. Location of Negatives			
Carneal's Office			
6. Specific Location	16. Thematic Calegory	28. No. of Stories 2	N
¹ 4 mi S of the Junction of Rt	Architecture	29. Basement? Yes 📈	Worth
FF and W	17. Date(s) or Period	30. Foundation Material	th
7. City or Town If Rural, Township & Vid	circa 1870	Limestone	
Greene TWP	Rural Gothic	31. Wall Construction	
8. Site Plan with North Arrow	19. Architect or Engineer	Frame	of taken
ROUTE W	Unknown	32. Roof Type & Material	
	20. Contractor or Builder	Gable/asbestos	<u> </u>
	Unknown 21. Original Use, if apparent	Front Side n/a	
LEVIE	Residence	34. Wall Treatment	Val
4 OXFORD	22. Present Use	Weatherboard	Present Nally
	Residence	35. Plan Shape Asymmetrical	
IN .	23. Ownership Public I ! Private M	36. Changes Addition A (Explain Altered &	Hous
	24. Owner's Name & Address,	in #42) Moved []	0 8
	It known Donald Nally	37. Condition	
9. Coordinates UTM	R.F.D.	Interior	
Lat. SEL Sec 19	Oxford, MO	Exterior	
T 65N R ³ 32W 10. Site 14 Structu	25. Open to Yes II Public? No M	38. Preservation Yes // Underway? No M	
Building M Obje	1017 18	39. Endangered? Yes !!	
	No 1/ Thomas W. Carneal	By What? No 🛠	
an and the second se	es ()	40. Visible from Yes K	
Hist. Dist.? No K Potent'l? N		Public Road? No I /	
15. Name of Established District		41. Distance from and	
		Frontage on Road	
42. Further Description of Important Features			U)
			9
	at the cornice and an elaborate he bay on the east might be an addition		otha
and a second floor door has l			20
			Namela
			£.
43. History and Significance			
	8		
	in the second se		
• • • • • • • • • • • • • • • • • • •			
44. Description of Environment and Outbuild	ings		
The house is located in a ru	ral area with numerous farming building	rs on the property.	
	and a second sec	, Proposoj.	
45. Sources of Information		46. Prepared by	
See appendix	12	47. Organization	
		NWMSU Hist. Survey	
		48. Date 49. Revision Date(s)	
I A RECEIPTION COMMENSUS THE INTERNAL STREAMENT COMPAREMENTS AND A RECEIPTION AND A RECEIPTION AND A RECEIPTION		7/16/80	anglasteres

Abstract

History of Gentry and Worth Counties. St. Joseph: National Historical Co., 1882.

.....

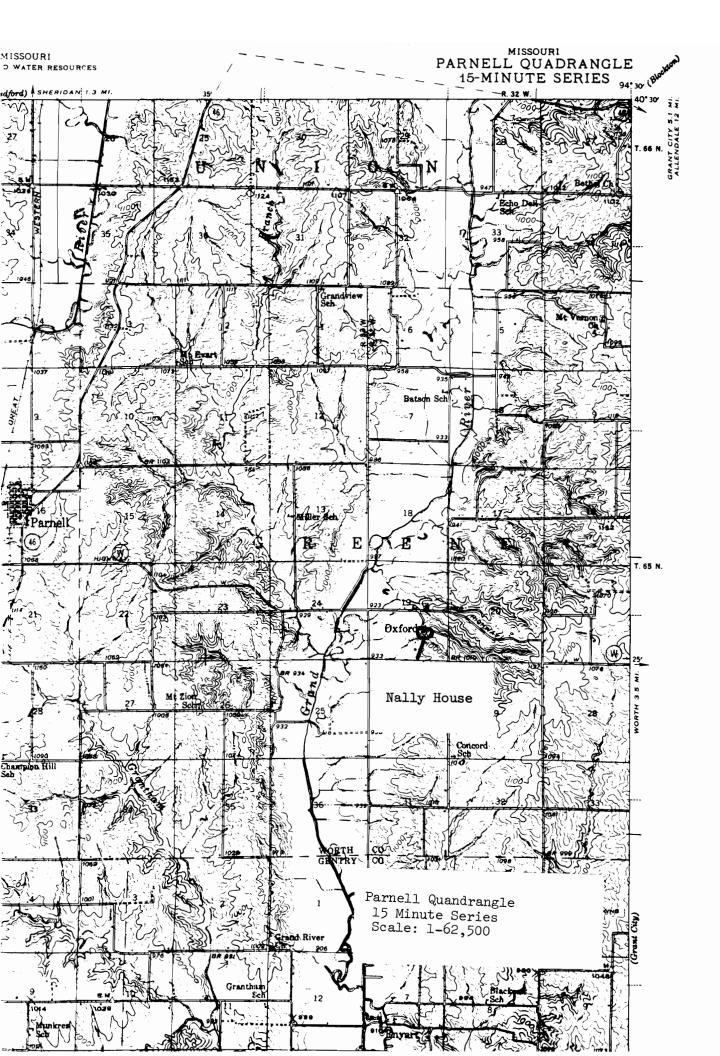
Illustrated Historical Atlas of Worth County, MO. Philadelphia, PA: Edwards Brothers, 1877.

On site observation.

Plat Book of Worth County, MO. Rockford, IL:W.W. Hixson & Co., 1925.

1

Standard Atlas of Worth County MO. Chicago, IL: George A. Ogle & Co., 1902.





HISTORIC INV	VENTORY	WOAS001-029	
CODE INTERNAL	ent Name(s)		-
2. County Isa	dora Church of Christ		No.
WOI UI	er Name(s)		
3. Location of Negatives			1
Carneal's Office 6. Specific Location	16. Thematic Category	2B. No. of Stories 7	-
On Rt A in Isadora	Architecture/Social	29. Basement? Yes (7	20
	17. Date(s) or Period	No 😥	Worth
	Circa 1890/1903	30. Foundation Material	by
7. City or Town If Rural, Township & Vicinity Isadora, MO	18. Style or Design Rural Gothic	Stone 31. Wall Construction	1
8. Site Plan with North Arrow	19. Architect or Engineer	Frame	l .
	Unknown	32. Roof Type & Material	and the second
ISADORA	20. Contractor or Builder	Gable/asbestos shingle	
drive	Unknown 21. Original Use, if apparent	Front n/a Side	4
	Church	34. Wall Treatment	L'sa
N N	22. Present Use	Weatherboard	don.
0076	Church Bublic M	35. Plan Shape Rectangle	Present Name(s) Isadora Church
	23. Ownership Public M Private i I	36. Changes Addition () (Explain Altered ()	Chi
×.	24. Owner's Name & Address,	in #42) Moved M	irc
	it known Board of Elders	37. Condition Interior good	
9. Coordinates UTM	Church of Christ	Exterior good	of
Long. NE% Sec 16 T 66N R 32W	Z5. Open to Yes M	38. Preservation Yes M	Chri
10. Site 14 Structure 11	Public? No i !	Underway? No 17	оц. 1
Building M Object 11	26. Local Contact Person or Organization	39. Endangered? Yes / / By What? No 🖗	4
11. On National Yes 1/ Register? No 4 Eligible? No 11	Thomas W. Carneal 27. Other Surveys in Which Included	-	
13. Part of Estab. Yes 11 14. District Yes 11 Nist. Dist.? No the Potent'l? No 11		40. Visible from Yes M Public Road? No I /	Cut Clauder
15. Name of Established District		41. Distance from and	
		Frontage on Road 35' D	
42. Further Description of Important Features			5.0
This building was moved from Plea Gothic windows, stained glass in			Other
bell tower.	the transom and an incomprete	A HAR	
		IT WATTIN THE REAL	Name(s)
			<u>.</u>
	5		
43. History and Significance			-
The church was a Christian Church	n at Pleasant Ridge but was change	d to Chuvch of Christ	California
when it was moved to Isadora.			1
44. Description of Environment and Outbuildings			1
(i) (i) (iii) (· · · ·		
This structure is located in a sr	nall rural community.		
45. Provenue al la la construction de la constructi			
45. Sources of Information		46. Prepared by T. Carneal	
See appendix	· · · ·	47. Organization	
	*	NWMSU Hist, Survey	
		48. Date 49. Revision Date(s) 7/16/80	

Abstract

History of Gentry and Worth Counties. St. Joseph: National Historical Co., 1882.

And the second second

<u>Illustrated Historical Atlas of Worth County, MO.</u> Philadelphia, PA: Edwards Brothers, 1877.

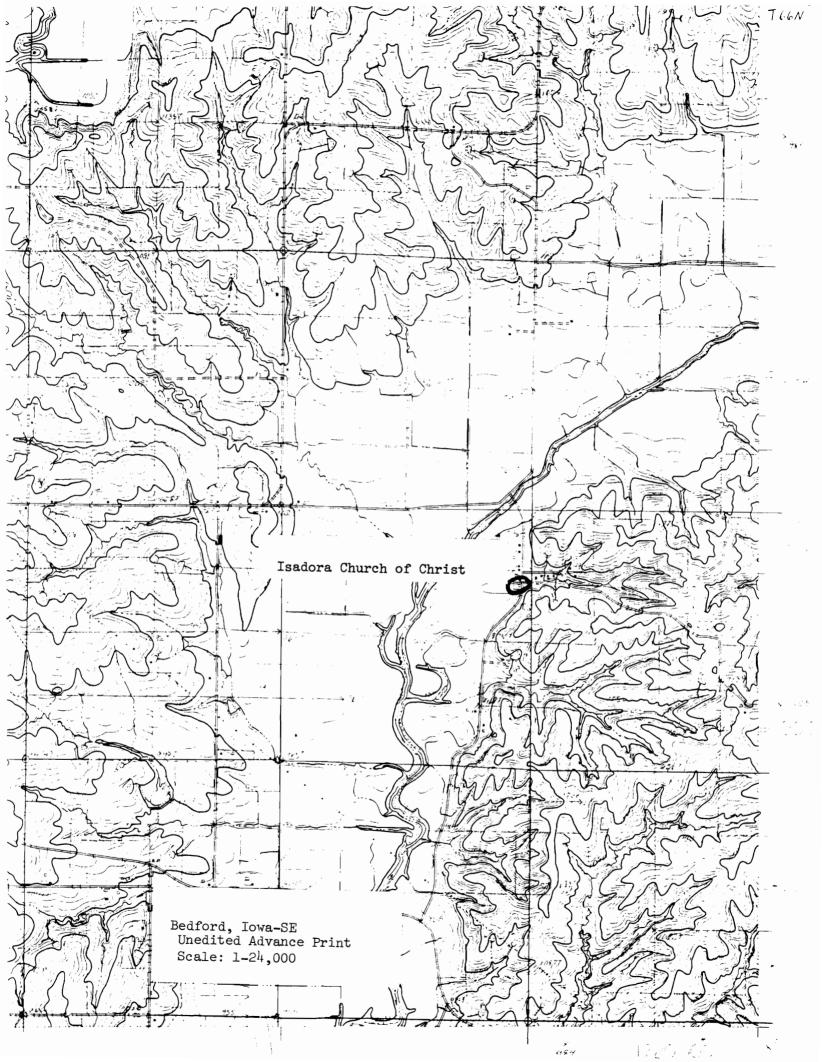
Letter from Mary Ray, 2206 Ridgefield Rd., Columbia, MO 65201. October 16, 1979 and November 30, 1979.

are all been what a state of the first the second second

On site observation.

Plat Book of Worth County, MO. Rockford, IL:W.W. Hixson & Co., 1925.

Standard Atlas of Worth County MO. Chicago, IL: George A. Ogle & Co., 1902.





HISTURIU	INVENIORY	WOAS001-030	
1. No. . 7	4. Present Name(s) Cable's Ford		
2. County			No.
Worth 3. Location of Negatives	5. Other Name(s)		and the second
Carneal's Office	Columbus Ford		
6. Specific Location	16. Thernatic Calegory	28. No. of Stories n/a	N
Near the point where Rt A crosses the W fork of the G	and 17. Date(s) or Period	n/a Noll	County Worth
River.	circa 1850	30. Foundation Material	h v
7. City or Town If Rural, Township & V Isadora, MO	icinity 18. Style or Design	31. Wall Construction	
8. Site Plan with North Arrow	19. Architect or Engineer	n/a	
	n/a	32. Roof Type & Material	
	20. Contractor or Builder	n/a 33. No. of Baysn/a	
Q H	n/a 21. Original Use, if apparent	Front Side	Ca]
ORKRIVER		34. Wali Treatment	ble
ST RAND SITE	22. Present Use	n/a 35. Plan Shape n/a	in in
LEST GRAND RIVER SITE	23. Ownership Public M	36. Changes Addition ()	. Present Name(s) Cable's Ford
	Private I I	(Explain Altered 6) in #42) Moved # (d sh
ISADORA	24. Owner's Name & Address, If known	37. Condition	and the second
9. Coordinates UTM	County Court	Interior	
LM. NFE Sec 16	Worth County Grant City, MO 64456	Exterior	
Long. T 66N R 32W	25. Open to Yes 📈	38. Preservation Yes //	
10. Sile M Struct Building / / Obj	ure 11	Underway? No 🕅 39. Endangered? Yes 🕅	1 4 4 4 1 1 1 1 1 1 1 1 1 1 1 1 1 1 1 1
	eci (26. Local Contact Person or Organization	By What? No (/	
Register? No M Eligible?	No 11 27. Other Surveys in Which Included	Age	-
13. Part of Estab. Yes I 1 14. District ' Hist. Dist.? No M Potent'l?	fest / /	40. Visible Irom Yes M Public Road? No I /	の意思を
15. Name of Established District		41. Distance from and	時間の
		Frontage on Road	10000
12 Further Description of Longeneration		25' D	
42. Further Description of Important Feature	15		5.0
	nerefore no features are described.	y Vala	Other Name Columbus
It is significant for histor:	ic rather than architectural reasons.		
	· · · ·		Namela
		Design the second second	s; For
-		-	ord
43. History and Significance			
road leading through Isadora	the Gentry County Court records of 1848	, was on the	
The Torating outburght Thatola	to the buate fine foat.		
		1	
44. Description of Environment and Outbuil	Gions		
	rea with farm land surrounding it.		
			MURL
45. Sources of Information		46. Prepared by	
See appendix	· · · · · · · · · · · · · · · · · · ·	T, Carneal 47. Organization	
		NWMSU Hist. Survey	
		48. Date 49. Revision Date(s) 7/16/80	

Abstract

History of Gentry and Worth Counties. St. Joseph: National Historical Co., 1882.

Illustrated Historical Atlas of Worth County, MO. Philadelphia, PA: Edwards Brothers, 1877.

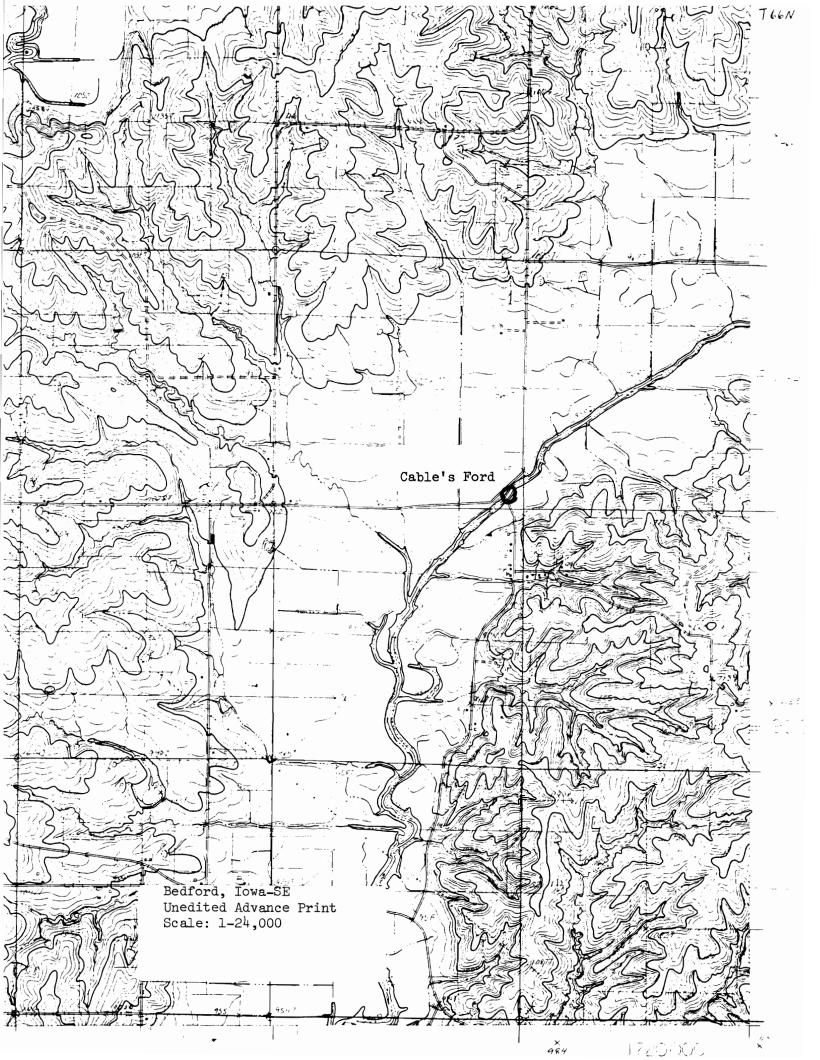
Letter from Mary Ray, 2206 Ridgefield Rd., Columbia, MO 65201. October 16, 1979 and November 30, 1979.

and the heat and the said was and the first of the said of the

On site observation.

Plat Book of Worth County, MO. Rockford, IL:W.W. Hixson & Co., 1925.

Standard Atlas of Worth County MO. Chicago, IL: George A. Ogle & Co., 1902.





HISTORIC	INVENTORY	WOAS001-031	ð. Fra K
1. No.	4. Present Name(s)		-
. 43			No. 43
2. County Worth	First County Seat Site 5. Other Name(s)		Ξ
3. Location of Negatives			
Carneal's Office			
6. Specific Location	16. Thematic Calegory	28. No. of Stories n/a 29. Basement? Yes () n/a No 1 / 30. Foundation Material	NO NO
4 mi S of Grant City and	Society	29. Basement? Yes [/	Coc
l mi W	17. Date(s) or Period	n/a No 17 30. Foundation Material	h
7. City or Town If Rural, Township & V	1857 Acinity 18. Style or Design	n/a	
Middle Fork T		31. Wall Construction	
B. Sile Plan with North Arrow	19. Architect or Engineer	n/a	
	n/a	32. Rool Type & Material	
\bigotimes \parallel .	20. Contractor or Builder	n/a 33. No. of Bays n/a	
\bigotimes	21. Original Use, if apparent	Front Side	. P
SITE	N First County seat	34. Wall Treatment	Present First
	22. Present Use	n7A	
	farmland	35. Plan Shape n/a	Co
	23. Ownership Public I I Private I I	36. Changes Addition () (Explain Altered ()	County
	24. Owner's Name & Address,	in #42) Moved / 1	ty
ROUTE YY	if known Wheaton Max Dawson	37. Condition	S
9. Coordinates UTM	R.F.D.	Interior	eat
Lat. SE4 sec 18 T65N R31W	Grant City, MO 64456	Exterior	S
Long. SW4 Sec 10 105N RSIW	25. Open to Yes II Public? No I I	38. Preservation Yes / / Underway? No / /	i te
	Ject 1 26. Local Contact Person or Organization	39. Endangered? Yes !!	
	Yes 11 Thomas W. Carneal	By What? No { {	
Engeneration of the second	No 11 27. Other Surveys in Which Included		
13. Part of Estab. Yes I 1 14. District Hist. Dist.? No S Potent'l?	Yes () No 1 /	40. Visible from Yes // Public Road? No f Y	
15. Name of Established District		41. Distance from and	2200Ers
		Frontage on Road 국 mi D	
42. Further Description of Important Featur		And the second s	
			9
It is significant for histor	therefore, no features are described. rical rather than architectural reasons.		the
10 15 Significant for histo.	rical rather than architectural reasons.		Other Name(s)
		The second se	me
		MILES	5
43. History and Significance			
Site of the first county sea	at (Smithton). This ghost town had a pos	+	1000
the organization of Worth Co		t office prior to	Patients.
	4		8 9
44. Description of Environment and Outbuil	dings		
This site is located in a ru	inial area of the county		
	and area of one county		(June on the second
45. Sources of Information		46. Prepared by	
		T. Carneal	- mail and a second
See appendix		47. Organization	1
		NWMSU Hist. Survey	
	8	48. Date 49. Revision Date(s) 7/16/80	
		1	ń

Abstract

History of Gentry and Worth Counties. St. Joseph: National Historical Co., 1882.

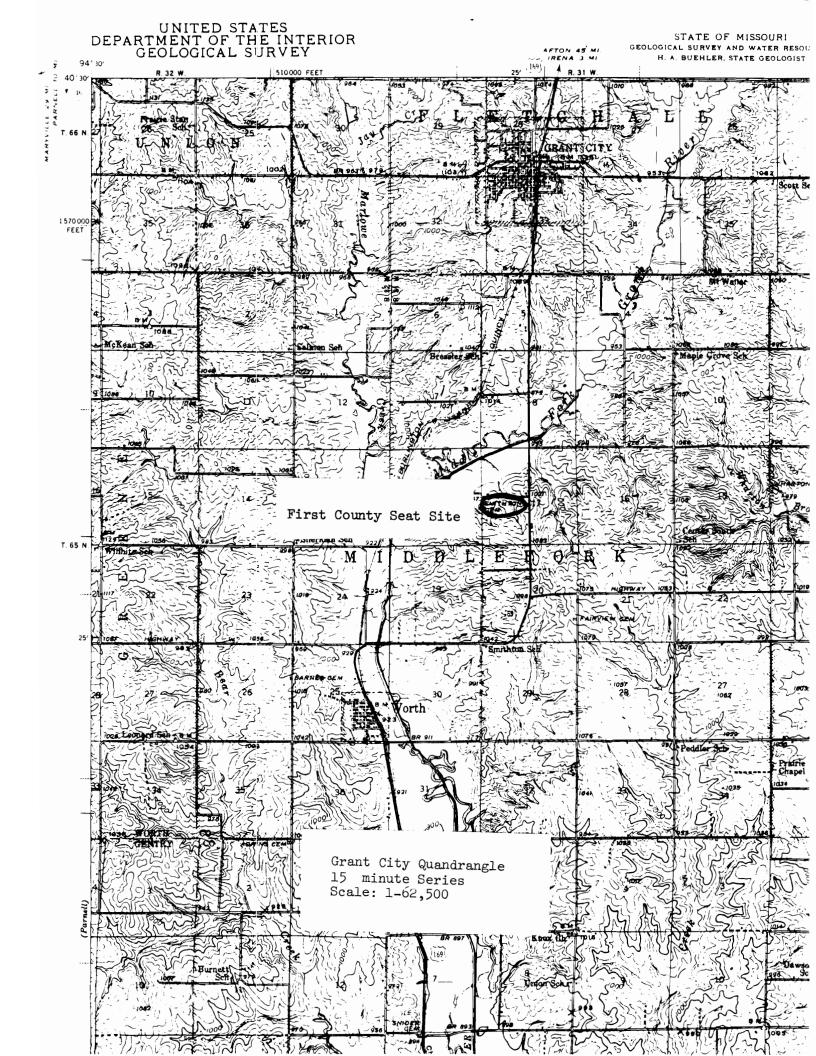
<u>Illustrated Historical Atlas of Worth County, MO.</u> Philadelphia, PA: Edwards Brothers, 1877.

Letter from Mary Ray, 2206 Ridgefield Rd., Columbia, MO 65201. October 16, 1979 and November 30, 1979.

On site observation.

Plat Book of Worth County, MO. Rockford, IL:W.W. Hixson & Co., 1925.

Standard Atlas of Worth County MO. Chicago, IL: George A. Ogle & Co., 1902.





HISTORIC IN	VENIORY	WOAS001-032	
	ent Name(s)		-
2. County Webl	School		HL NO.
Worth 5. Oth	er Name(s)		
3. Location of Negatives Suba Carneal's Office	scription School		10.10
6. Specific Location	16. Thematic Calegory	28. No. of Stories 1	~ ~
At the junction of Rts FF and W	Architecture/society	29. Basement? Yes 17 No 54	Worth
	17. Date(s) or Period 1856	30. Foundation Material	th
7. City or Town If Rural, Township & Vicinity	18. Style or Design	Stone	duran d
Oxford. MO 8. Site Plan with North Arrow	-Vernacular 19. Archilect or Engineer	31. Wall Construction Frame	NAMES OF
	unknown	32. Rool Type & Material	
	20. Contractor or Builder	Gable/asbestos 33. No. of Bays	
Y N	21. Original Use, if apparent	Front O Side 16	A. P
	School	34. Wall Treatment	ebb
-6	22. Present Use School/church	Weatherboard 35. Plan Shape Rectangle	Sc
ROUTE W	23. Ownership Public ! !	36. Changes Addition 🤀	Webb School
P.	Private M 24. Owner's Name & Address,	(Explain Altered 6) in #42) Moved # (μ
14	it known W.R. Penney	37. Condition	
9. Coordinates UTM	Grant City, MO 64456	Interior good	and the second
Long. NW4 Sec 19 T 65N R 32W	25. Open to Yes M	38. Preservation Yes M	
10. Site 14 Structure 11	Public? No Ti	Underway? No 17	
Building & Object 11	26. Local Contact Person or Organization Thomas W. Carneal	39. Endangered? Yes I / By What? No 🛠	
Register? No W Eligible? No 11	27. Other Surveys in Which Included		
13. Part of Estab. Yes 11 14. District Yes 11 Hist. Dist.? No be Potent'l? No 11		40. Visible Irom Yes V Public Road? No I /	
15. Name of Established District		41. Distance from and	Contract of the local division of the local
		Frontage on Road 35' D	and the second
42. Further Description of Important Features			5
The building on the north was an	addition to the original	and the second second	Subscription
subscription school.		States -	SCT
		HIMEN IN COLUMN TO AND	Name(s)
		STREET, BALL ST	ior
			TO
43. History and Significance			chool
This area was on the main water n	oute for early settlers in east	Union Township. The	40
town was first called West Point	•		
			1
44. Description of Environment and Outbuildings			
The structure is located in a run	al part of the county		
	The second second of the		
45. Sources of Information		46. Prepared by	
See appendix		T. Carneal 47. Organization	
	а. И	NWMSU Hist. Survey	
		48. Date 49. Revision Date(s)	
			-

I The second second

Abstract

History of Gentry and Worth Counties. St. Joseph: National Historical Co., 1882.

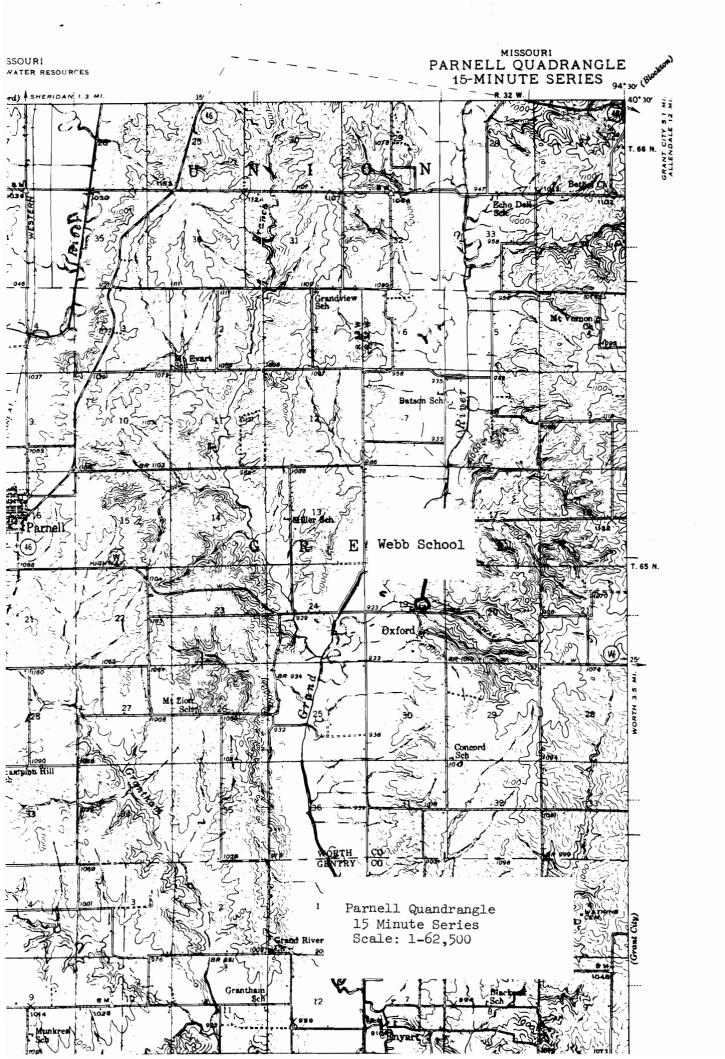
Illustrated Historical Atlas of Worth County, MO. Philadelphia, PA: Edwards Brothers, 1877.

Letter from Mary Ray, 2206 Ridgefield Rd., Columbia, MO 65201. October 16, 1979 and November 30, 1979.

On site observation.

Plat Book of Worth County, MO. Rockford, IL:W.W. Hixson & Co., 1925.

Standard Atlas of Worth County MO. Chicago, IL: George A. Ogle & Co., 1902.





6

HISTORIC IN	VENIORY	WOASO01-034	
	sent Name(s)		-
2 S	heridan School	1	No
	ner Name(s)		N
3. Location of Negatives	a a chime p		
Carneal's Office			
6. Specific Location	16. Thematic Calegory	28. No. of Stories 3 29. Basement? Yes \$4	2.0
¼ mi N of the intersection of Hwy 46 & State Rt H.	Education/architecture 17. Date(s) or Period	No17	Worth
	1917	30. Foundation Material	th
7. City or Town If Rural, Township & Vicinity		Brick 31. Wall Construction	
B. Sile Plan with North Arrow	Greek Rivival/vernacular	Brick & Mortar	
	Unknown	32. Roof Type & Material	Ê.
	20. Contractor or Builder	hip/asbestos_Shingle_	<u> </u>
	Unknown 21. Original Use, if apparent	33. No. of Bays Front Side	0°
. JEL N	School	34. Wall Treatment	her
	22. Present Use	Common Bond	Sheridan
SHERIDAN	Used Furniture	35. Plan Shape Rectangle	t Nameta) lan Sch
	23. Ownership Public M Private i 1	36. Changes Addition () (Explain Altered ()	nefa Scil
HIGHWAY 46	24. Owner's Name & Address,	- in #42) Moved # [(a) chool
	Board of Education	37. Condition	
9. Coordinates UTM Let. SE ½ Sec 15	Sheridan School Dist.	Exterior good	
Long. T 66N R 33W	Sheridan, MO 610486 25. Open to Yes!!	38. Preservation Yes //	
10. Site it Structure // Building M Object (Public? No M	Underway? No be	direlang.
11. On National Yes 1/ 12. Is It Yes 1/	26. Local Contact Person or Organization Thomas W. Carneal	39. Endangered? Yes 12 By What? No 17	No.
Register? No H Eligible? No ra	27. Other Surveys in Which Included	Neglect	litterau.
13. Part of Estab. Yes I J 14. District Yes I / Hist. Dist.? No M Potent'l? No //		40. Visible from Yes M Public Road? No I /	uter and a second
15. Name of Established District	-	41. Distance from and	
		Frontage on Road 50' D	
42. Further Description of Important Features		10 D	former
	on the east and south roof facades		5.0
The ventilator on top is ornamen		2.4	Other Name(sj
a en serve en contra successive de solución de la contra de la 💻 de entre de solución de soluc			Na
4		In III THE INC.	ne
		LAA ADA I II IND	£.
			1
43. History and Significance			1
One of the early schools in the	area which was consolidated.		
	2		
			1
44. Description of Environment and Outbuildings			
This is in a small town and is t	he largest structure in the communi	ty.	
	aaraan ahaa ahaa iyoo ahaa ahaa ahaa ahaa ahaa ahaa ahaa a		
45. Sources of Information		46. Prepared by	
See appendix		T. Carneal	
		47. Organization	
		NWMSU Hist, Survey 48. Date 49. Revision Date(s)	
		7.16/80	

Abstract

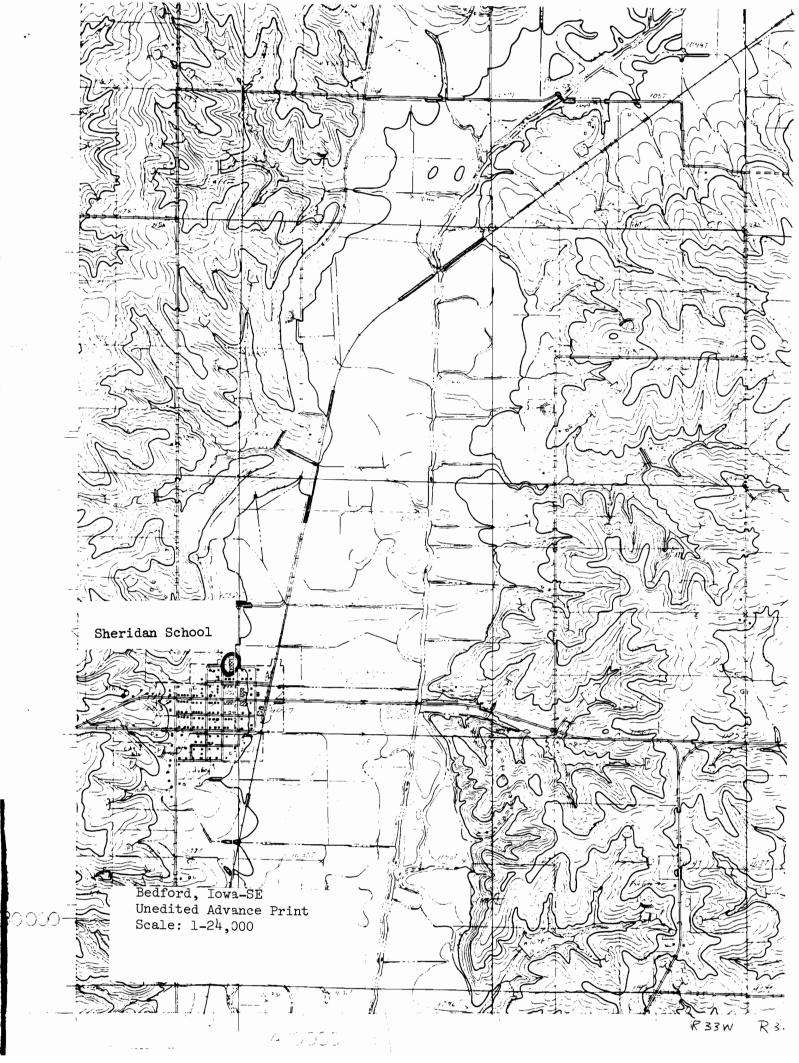
History of Gentry and Worth Counties. St. Joseph: National Historical Co., 1882.

<u>Illustrated Historical Atlas of Worth County, MO.</u> Philadelphia, PA: Edwards Brothers, 1877.

On site observation.

Plat Book of Worth County, MO. Rockford, IL:W.W. Hixson & Co., 1925.

Standard Atlas of Worth County MO. Chicago, IL: George A. Ogle & Co., 1902.



*****-



HISTORIC IN	VENIORY	WOASO01-035)
	ent Name(s)		
2. County And	lerson House		NO
Processor and	er Name(s)		ω
3. Location of Negatives	za onionesuoza voe		
Carneal's Office			
6. Specific Location	16. Thematic Calegory	28. No. of Stories 1	Worth
Enter Sheridan from W on Hwy 46, on NE corner of the first	Architecture 17. Date(s) or Period	29. Basement? Yes 🕅 No 17	or
Intersection.	unknown	30. Foundation Material	th
7. City or Town If Rural, Township & Vicinity	8	Brick	and the second second
Sheridan, MO 64486	Mansard	31. Wall Construction	1000
8. Site Plan with North Arrow	19. Architect or Engineer	Frame	
SHERIDAN	Unknown 20. Contractor or Builder	32. Roof Type & Material	STOCK STOCK
	Unknown	Mansard/Metal	
	21. Original Use, if apparent	Front 3 Side Irr.	
	Residence	34. Wall Treatment	Ind
7	22. Present Use	Weatherboard	er
	Residence	35. Plan Shape Square	SOI
SPUR 46	23. Ownership Public I ! Private 10	36. Changes Addition () (Explain Altered ()	Anderson Hous
·	24. Owner's Name & Address,	in #42) Moved / /	ou
	It known Jack Anderson	37. Condition	se
9. Coordinates UTM	Sheridan, MO 64486	Interior	20020
Long. SET Sec 15	25 0	Exterior fair	Contraction of the local division of the loc
T 66N R 33W 10. Site 18 Structure 1/	25. Open to Yes I I Public? No M	38. Preservation Yes // Underway? No K	
Building M Object 1	26. Local Contact Person or Organization	39. Endangered? Yes K	お読
11. On National Yes I/ 12. Is It Yes I/	Thomas W. Carneal	By What? No { /	
Register? No be Eligible? No r1	27. Other Surveys in Which Included	Neglect	
13. Part of Estab. Yes 11 14. District Yes 11 Hist. Dist.? No 10 Potent'l? No 11		40. Visible from Yes D/ Public Road? No I /	
15. Name of Established District		41. Distance from and	
		Frontage on Road	
		25' D	
42. Further Description of Important Features			0.0
	e of this house. A door is located	F. F. MA	othe
in the second story in the middle a small porch on the south facade		PIT	N N
a small porch on the south facade		The second second	Name(8
			0(8)
43. History and Significance			
A mansard roof style is very unco	mmon for the Worth County once		
A mansaru 1001 styre is very unco	minon for the worth county area.		
			1
44. Description of Environment and Outbuildings			
	· · · · · · · · · · · · · · · · · · ·		
This structure is located in a sr	nall rural community.		
-			
45. Sources of Information		46. Prepared by	
See appendix		T. Carneal	Burren of
		47. Organization NWMSU Hist. Survey	and
		48. Date 49. Revision Date(s)	and a second

7/16/80

Countral of

Abstract

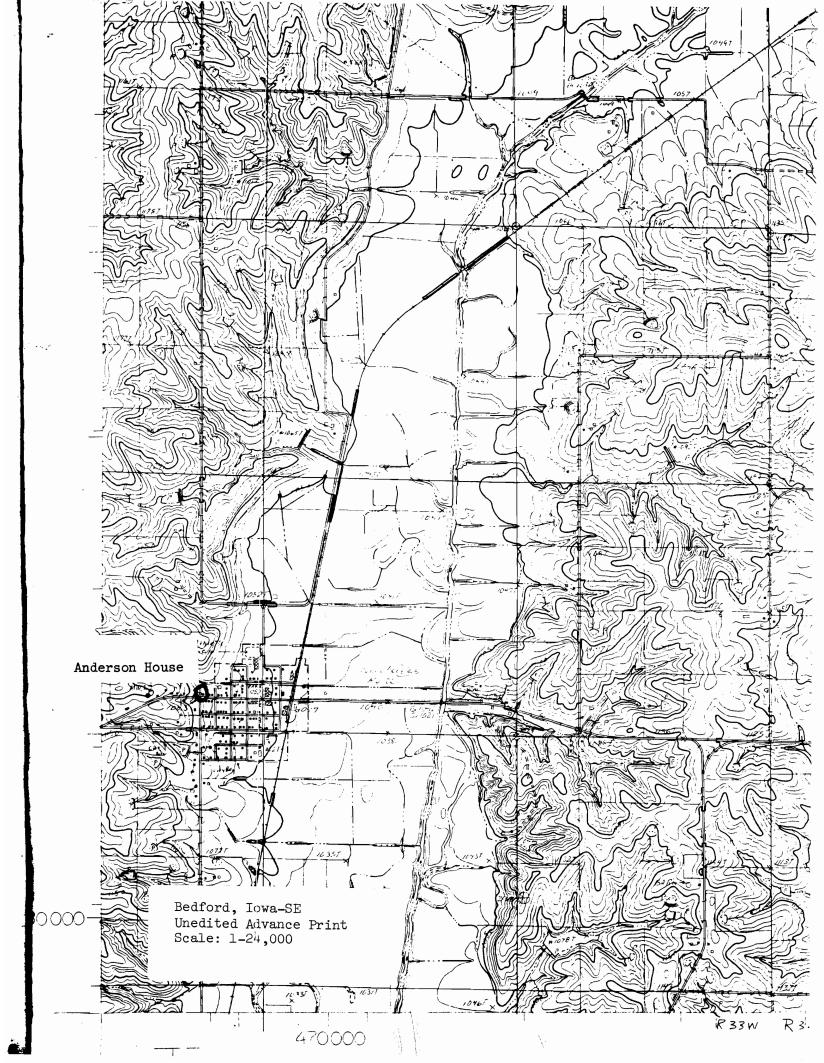
History of Gentry and Worth Counties. St. Joseph: National Historical Co., 1882.

Illustrated Historical Atlas of Worth County, MO. Philadelphia, PA: Edwards Brothers, 1877.

On site observation.

Plat Book of Worth County, MO. Rockford, IL:W.W. Hixson & Co., 1925.

Standard Atlas of Worth County MO. Chicago, IL: George A. Ogle & Co., 1902.





HISTORIC IN	IVENIORY	WOA5001-036	7
1. No. 4	resent Name(s)	enuis fazzantes a considerationes el carto a consecution a	
2. County P	ogue House		No.
	ther Name(s)		
3. Location of Negatives Carneal's Office			
6. Specific Location	16. Thematic Category	28. No. of Stories 2	N
k mi S of Hwy 46 in	Architecture	29. Basemeni? Yes 🕼	Nor
Sheridan	17. Date(s) or Period Unknown	30. Foundation Material	Worth
7. City or Yown If Rural, Township & Vicinii		Brick	
7. City or Town If Rural, Township & Vicinit Sheridan, MO 64486	Italianate	31. Wall Construction	
8. Sile Plan with North Arrow	19. Architect or Engineer	Frame	
SPUR 46	Unknown 20. Contractor or Builder	32. Roof Type & Material	
	Unknown	hip/asbestos Shingle	-
SHERIDAN	21. Original Use, if apparent	Front 3 Side irr.	1,0 19
drive	Residence	34. Wall Treatment	Present
	22. Present Use	Weatherboard	
N	Residence 23. Ownership Public ! !	35. Plan Shape asymmetrical 36. Changes Addition	House
	Private M	Explain Altered	US e
	24. Owner's Name & Address, It known	in #42) Moved # [
	G. Pogue	37. Condition	
9. Coordinates UTM Lat. NE% Sec 22	Sheridan, MO 64486	Exterior good	
T 66N R 33W	25. Open to Yes I I	38. Preservation Yes M	
10. Site 11 Structure 1 Building M Object 1		Underway? No 1 / 39. Endangered? Yes 1 /	
11. On National Yes I 12. Is It Yes I	1 Thomas W. Carneal	By What? No 📽	
Register? No M Eligible? No r			
13. Part of Estab. Yes I 14. District Yes I Hist. Dist.? No 1/1 Potent'l? No 1		40. Visible from Yes N Public Road? No I Y	
15. Name of Established District		41. Distance from and	
		Frontage on Road 50' D	
42. Further Description of Important Features			in
A porch extends across the east	facade. The roof of the porch	A AND A	2
is supported on cement columns.	The entablatures have been painted	1 de minister 1	Other Namelai
of the house is an addition.	The porch on the southwest corner		lam
or the house is an addition.			0(3)
	*		
43. History and Significance			
			1
	х.		
44. Description of Environment and Outbuildings			
This structure is located in a	small rural community.		
45 Sources of Information		46. Prepared by	
See appendix		T. Carneal	
appendix		47. Organization	
		NWMSU Hist. Survey 45. Date 49. Revision Date(s)	
		7/16/80	

Abstract

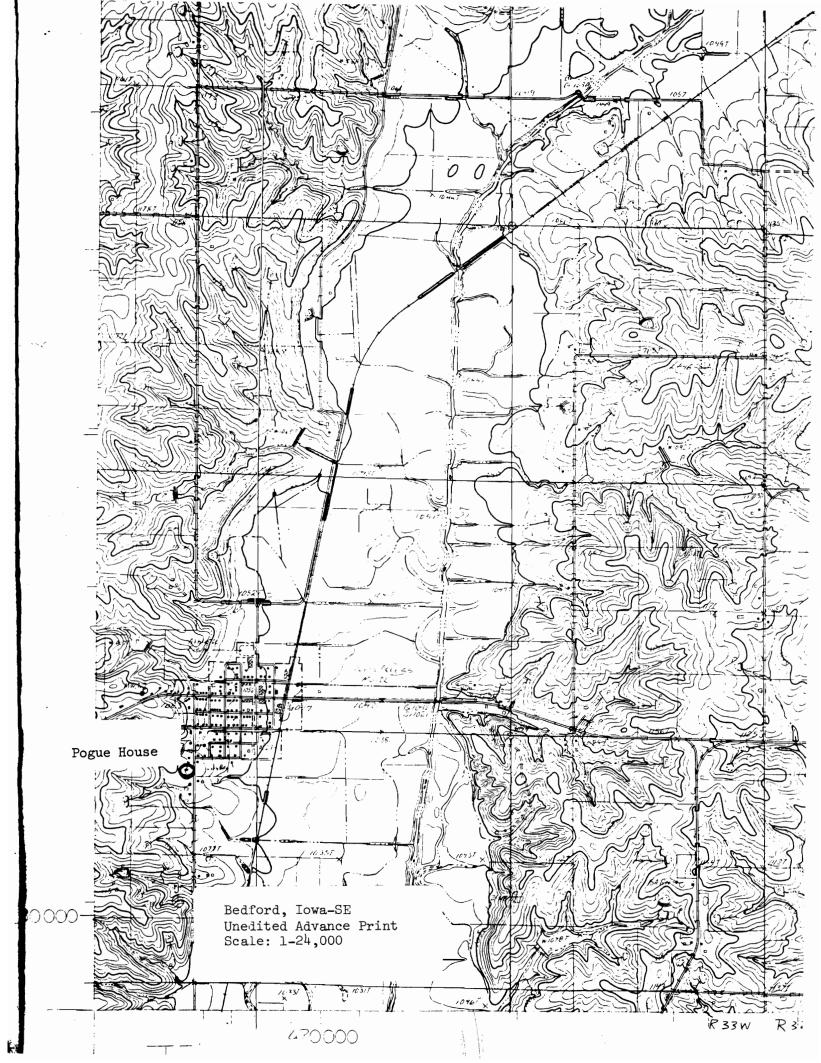
History of Gentry and Worth Counties. St. Joseph: National Historical Co., 1882.

<u>Illustrated Historical Atlas of Worth County, MO.</u> Philadelphia, PA: Edwards Brothers, 1877.

On site observation.

Plat Book of Worth County, MO. Rockford, IL:W.W. Hixson & Co., 1925.

Standard Atlas of Worth County MO. Chicago, IL: George A. Ogle & Co., 1902.





	VENTORY	WOAS001-03	1
I	sent Name(s)		
5 2. County Fl	etchall Barn		No.
Worth 5. On	ner Name(s)		তা
3. Location of Negatives Carneal's Office			
6. Specific Location	16. Thematic Category	28. No. of Stories 2	N
戈 mi S on Hwy 46 in Sheridan	Agriculture/architecture	29. Basement? Yes (/ No bd	County
	unknown	30. Foundation Material	County Worth
7. City or Town If Rural, Township & Vicinity		Brick	
Sheridan, MO 64486 8. Site Plan with North Arrow	Dutch Colonial 19. Architect or Engineer	31. Wall Construction Brick & Mortar	
SPUR 46	- Unknown	32. Rool Type & Material	
	20. Contractor or Builder	Gambriel/ Asbestos	
SHERIDAN	Unknown 21. Original Use, if apparent	33. No. of Bays n/a Front Side	4. P F10
Shering	Barn/storage	34. Wall Treatment	4. Present Na Fletchall
	22. Present Use	Common Bond 35. Plan Shape Ell	hal
	23. Ownership Public I I	36. Changes Addition ()	1 I I I I I I I I I I I I I I I I I I I
N N	Private 34	(Explain Allored of in #42) Moved i j	ne(s) Barn
drive	24. Owner's Name & Address, if known	37. Condition	p
9. Coordinates UTM	D.E. Fletchall Sheridan, MO 64486	Interior	
Lat. NE% Sec 22		Exterior good	2017
10. Site It Structure I/	25. Open to Yas I i Public? No M	38. Preservation Yes M Underway? No 1 /	
Building 🕅 Objeci i i	26. Local Contact Person or Organization	39. Endangered? Yes !!	
11. On National Yes 1/ 12. Is It Yes 1/ Register? No M Eligible? No 1/	Thomas W. Carneal 27. Other Surveys in Which Included	By What? No 🕅	
13. Part of Estab. Yes 11 14. District Yes 11		40. Visible from Yes D	
Hist. Dist.? No 1/ 15. Name of Established District	A Contraction of the second seco	Public Road? No I / 41. Distance from and	
13. Name of Established District		Frontage on Road	
42. Further Description of Important Features		50'D	5
There is a gambriel roof on the	east-west axis of this building	7	0
and a gable roof on the north-sou	th axis. The barn has been con-		other
verted to a garage facility.			Nameta
			0(3)
43. Mistory and Significance			
This is atypical of the livestoc	k holding facilities one finds in l	Northwest Missouri.	
	34		
44. Description of Environment and Outbuildings			
	arm, with numerous building in the	vicinity.	
45. Sources of Information		46. Prepared by	
See appendix		T. Carneal	
	· · · · ·	47. Organization	
	3	NWMSU Hist. Survey 48. Date 49. Revision Date(s)	
		7/16/80	

Abstract

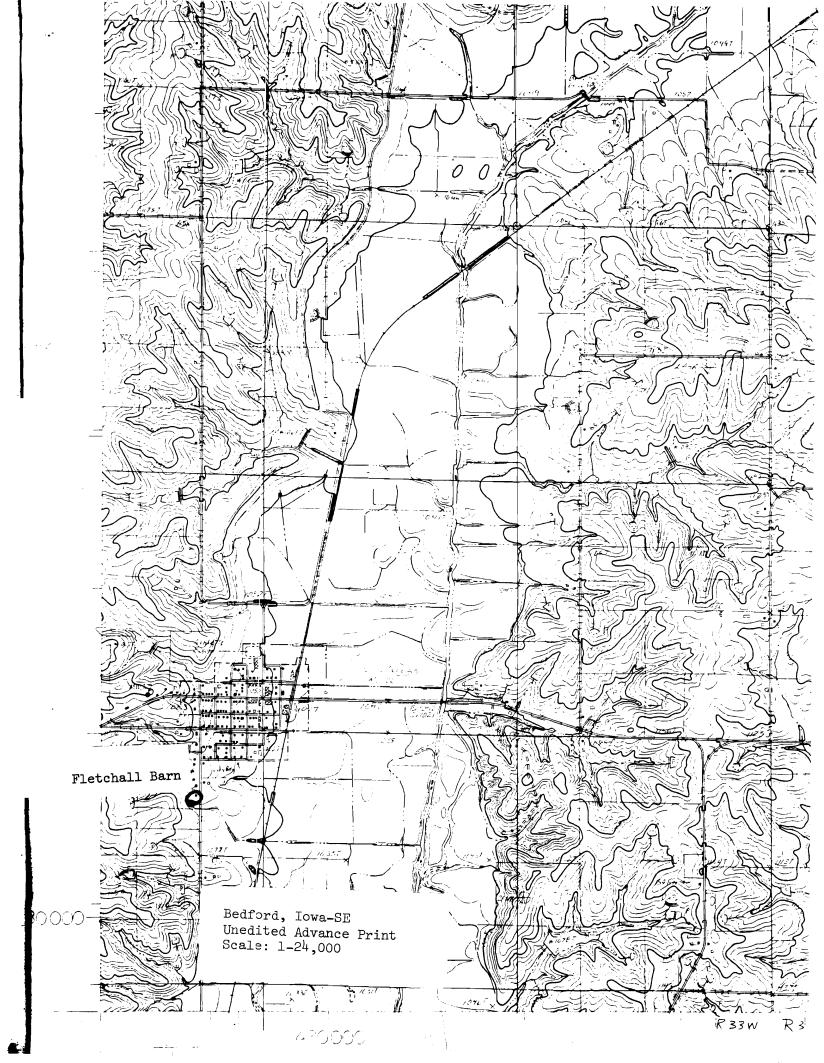
History of Gentry and Worth Counties. St. Joseph: National Historical Co., 1882.

Illustrated Historical Atlas of Worth County, MO. Philadelphia, PA: Edwards Brothers, 1877.

On site observation.

Plat Book of Worth County, MO. Rockford, IL:W.W. Hixson & Co., 1925.

Standard Atlas of Worth County MO. Chicago, IL: George A. Ogle & Co., 1902.





HISTORIC INVENTORY WORSOOL 038

1. No.	4. Pres	ent Name(s)			ALL PRODUCES
. 31 2. County	Win	Wimmer House			31. 31.
2004Z 2004	(Thursday and	er Name(s)	nagi salisi ilin sanaharan b	an na managan kana da mana mana na managan kana da kana manga da kana da kana da kana da kana da kana da kana d	-1
Worth 3. Location of Negatives	Contrast. Agentication of Laboration and Contrastant	er Namola)			CALL IN CONTRACT
Carneal's Offi	ce				
6. Specific Location	- 17	16. Thematic Category		28. No. of Stories 2	N
3 mi E of Grant Ci	-	Architecture	an a	29. Basement? Yes 🕅	
and 3mi N on Rt Y	on E side of L	FG		No 1	15 2
the Road.		circa 1900		30. Foundation Material	Y
	I, Township & Vicinity Smith TWP	18. Style or Design Classic Box		Cement Block	
8. Site Plan with North Arr	Contract the Rest of the Advantage of the second	19. Architect or Engineer		Frame	1
		Unknown		32. Roof Type & Material	
	2	20. Contractor or Builder		Hip high/asbestos	夏
11		Unknown		33. No. of Bays Irreg.	4
	ROUTE	21. Original Use, if apparent		Front Side	WJ. P
		Residence		34. Wall Treatment	Wimmer
N 10		22. Present Use		Weatherboard	lei
N 2		Residence		35. Plan Shape Rectangle	H
00	φ	23. Ownership	Public 11	36. Changes Addition (1 0 3
ě .			Private M	Explain Altered 6	IS OF
		24. Owner's Name & Address,		in #42) Moved /	
drive	t. All a formation	I known Billie Wimmer		37. Condition	
9. Coordinates L	ITM	Grant City, MO	64456	Interior	-
Lat. NW15 Sec 18				Exterior good	
Long. T 66N R 30W	1	25. Open to	Yesli	38. Preservation Yes Ø	
10. Site It	Structure 11	Public?	No 🖌	Underway? No r	
Building M	Object I I	26. Local Contact Person or Organ	ization	39. Endangered? Yas II	
11. On National Yes 17	12. Is II Yes 1/	Thomas W. Carneal		By What? No 🖗	10.000
Register? No 02	Eligible? No 11	27. Other Surveys in Which Include	bd		1
13. Part of Estab. Yes 11 Hist. Dist.? No M	14. District Yes // Potent'l? No //			40. Visible from Yes Public Road? No I	
15. Name of Established Di	atrict			41. Distance from and	
13. Name of Eatablished Di	attiet			Frontage on Road	1000
				50' D	ST2
42. Further Description of in	mportant Features				1 01
		ide fascia board and high	hip	En and the	9
roof. The front p			T		Xher
_				AND I THE ADDRESS	2
		· · · · ·			Name(s)
				The second second second second	20
				Contraction of the second s	
					J.
43. History and Significance	8			and the second	Ť
			24		
					ALC: NO
44. Description of Environm	ient and Outbuildings				
The home is locate	d in a rural are	a with numerous farm buil	dings on	the property.	100
				one property.	
					10.0
45. Sources of Information				46. Prepared by	-
			8	T. Carneal	12
See appendix				47. Organization	
300 0 1				NWMSU_Hist. Survey	H .
(4)				48. Date 49. Revision Date(s)	
				7/16/80	Н

Abstract

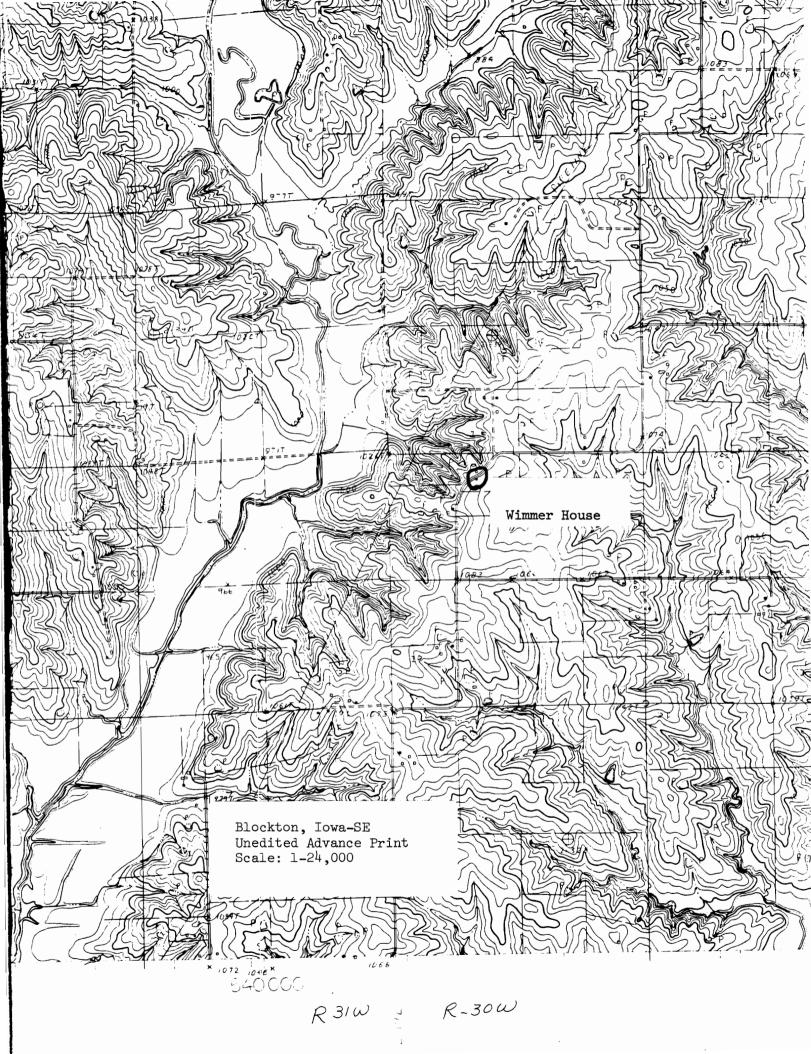
History of Gentry and Worth Counties. St. Joseph: National Historical Co., 1882.

Illustrated Historical Atlas of Worth County, MO. Philadelphia, PA: Edwards Brothers, 1877.

On site observation.

Plat Book of Worth County, MO. Rockford, IL:W.W. Hixson & Co., 1925.

Standard Atlas of Worth County MO. Chicago, IL: George A. Ogle & Co., 1902.





Ľ/

WOASODI-039

1. No.	4. Present Name(s)		
32	Lott's Grove Baptist Church		
2. County	5. Other Name(s)		
Worth 3. Location of Negatives			
Carneal's Office			
6. Specific Location	16. Thematic Calegory	28. No. of Stories 7	N
On Rt HH about 1/2 mi S of the	Architecture	29. Basement? Yes (/	County
Junction with "O"	17. Date(s) or Period	No 🐓)rt
	circa 1877	30. Foundation Material	P 2
7. City or Yown If Rural, Township &	Vicinity 18. Style or Design	Limestone	
Smith TWP	Queen Anne	31. Wall Construction	
8. Site Plan with North Arrow	19. Architect or Engineer	Frame	100
	Unknown	32. Roof Type & Material	
	20. Contractor or Builder	Gable/ 33. No. of Bays	in the second se
CEMETERY Z	21. Original Use, if apparent	Front Side h	
	Church	34. Wall Treatment	Present Lott's
	N 22. Present Use	Weatherboard	4 - B
	Church	35. Plan Shape Rectangle	Z M
	23. Ownership Public 11	36. Changes Addition ()	Wame(s) 3 Grove
drive	Private V	(Explain Altered 6) in #42) Moved #1	0V6
	24. Owner's Name & Address, It known		ω
)	Board of Elders	37. Condition Interior good	ap
9. Coordinates UTM	Lott's Grove Baptist Church	Exterior	ti.
Long. NW ¹ 2 Sec 1	Hatfield, MOYes ¥	Notes and the state of the stat	st ct
T 66N B 30W	ture 1/ Public? No 11	38. Preservation Yes 🔐 Underway? No t /	ß
	oject (26. Local Contact Person or Organization	39. Endangered? Yes I (Chure
11. On National Yes 1/ 12 Is It	Yes 11 Thomas W. Carneal	By What? No 🕅	i.c.
Register? No M Eligible?	No 11 27. Other Surveys in Which Included		
13. Part of Estab. Yes I 14. District Hist. Dist.? No M Potent'l?	Yesil	40. Visible Irom Yes DA Public Road? No I V	Terrow
15. Name of Established District		41. Distance from and Frontage on Road	
		35' D	
42. Further Description of Important Feature	14G	and the second se	Uy
		1000 TH 100	0
tower at the northwest corne	in the gable end and a two story bell	- in A	the
tower du the northwest come	i of the burrding.		Other Namelsi
			2171
		and the second se	e(s)
		Low and the second s	0195019
-			
43. History and Significance			
One of the first settler's i	n this area was Henry Lott. The Baptist	's of Allendale	
organized in 1877 and have h	eld services since that time.		
			l
44. Description of Environment and Outbut	ildings		
The Church is located in a r	ural area. There is a cemetery on the n	orth side of the	
Church	arear of our increases a cometery on the n	orth side of the	
			6
45. Sources of Information		46. Prepared by T. Carneal	
See appendix	· · ·	47. Organization	
	2 · ·	NWMSU Hist. Survey	
		48. Date 49. Revision Date(s)	
		7/16/80	
		No. 1995 States of the second	

Abstract

History of Gentry and Worth Counties. St. Joseph: National Historical Co., 1882.

Illustrated Historical Atlas of Worth County, MO. Philadelphia, PA: Edwards Brothers, 1877.

On site observation.

Plat Book of Worth County, MO. Rockford, IL:W.W. Hixson & Co., 1925.

Standard Atlas of Worth County MO. Chicago, IL: George A. Ogle & Co., 1902.

300 '·5+ State Line Lott's Grove Baptist Church W. U.352 T 67 N T 66 N 0 i-r file ria Mount Ayr, Iowa, SW Unedited Advance Print Scale: 1-24,000 1. . . ?

12.

1



WOASOD1-040 a second 1. No. 4. Present Name(s) 33 33 The Nation School 2. County Worth 5. Other Name(s) 3. Location of Negatives Carneal's Office Adams School 2. Coun Worth 6. Specific Location 16. Thematic Category 28. No. of Stories Architecture 2 mi N of Allendale on Rt C, 1 mi E County 29. Basement? Yes! Y No W 17. Date(s) or Period on "O", ¼ mi S & l mi E. last ¼ mi 30. Foundation Material through fields. 1868 Stone 7. City or Town If Rural, Township & Vicinity 18. Style or Design 31. Wall Construction Smith TWP Vernacular 8. Site Plan with North Arrow Frame 19. Architect or Engineer 32. Roof Type & Material Unknown. 20. Contractor or Builder Gable/asbestos ROUTE 33. No. of Bays Unknown Front Side The 6 21. Original Use, if apparent 0 Present Name 34. Wall Treatment School 22. Present Use Weatherboard 35. Plan Shape Rectangle Museum 36. Changes 23. Ownership Public 14 Addition () Private M (Explain Altered 6 1 50 in #42) Moved M 24. Owner's Name & Address, chool it known 37. Condition Interior good Trusten & Leah Wilkinson Coordinates UTM Lol. SEL Sec 14 Exterior R.F.D. Allendale. MO 64420 Long. T 66N 25. Open to R 30W Yes M 38. Preservation Yes h Public? Noll Underway? Noil 10. Sile IL Structure 1/ Building M Object 11 39. Endangered? 26. Local Contact Person or Organization Yes 11 By What? No ‰ 11. On National Yesli Yes 11 12. Is It Thomas W. Carneal Register? Eligible? Noil NO DE 27. Other Surveys in Which Included 13. Part of Estab. Yes 11 Yesil 14. District 40. Visible Irom Yes M Hist. Dist.? No M Potent'l? Noll Public Road? NoIY 41. Distance from and 15. Name of Established District Frontage on Road l mi D 42. Further Description of Important Features Adams Other Name(s) A typical one room school in a rural area. Schoo 43. History and Significance Lean and Trusten Wilkinson are custodians of the history of the one-room Adams Schoolhouse in Worth County. The school once was the center of activity for the two-square mile distric whose residents were known for their fighting and thievery. The district, Mrs. Wilkinson

The school in located on farming land.

44. Description of Environment and Outbuildings

Sources of Information	46. Prepared by T. Carneal
ee appendix t. Joseph Gazette, February 24, 1978	47. Organization NWMSU Hist. Survey
	48. Date 49. Revision Date(s)

said, really had a bad name. If someone asked for directions to the Nation, (see appendix)

The Nation School #43 Appendix

no one would admit they knew where it was. The district became known as the Nation as the result of the resolution of a 20-year long controversy over the location of the school. When District #20 was formed in 1868, the school was built on one acre of swampland north of Lotts Creek, which flowed diagonally through the district.

According to Mrs. Wilkinson, Lotts Creek was prone to flooding and did not spare the school the first year it opened. That flood began the 20 year debate about moving the school to a bluff on the south side of the creek. When the 16 men residing on the swampland side of the creek met the 50 men from the bluff side for a vote in 1887, a man from the swampland is reported as saying, "everyone in the whole damn nation is here." After that vote, the district was called the Nation and the school was moved to the bluffs.

The thickly wooded bluffs bordering the creek were an excellent hideout for fur and horse thieves. The first white settler, Henry Lott was a horse thief = Lott who was Mrs. Wilkinson's great-great-grandfather, came to the area in the 1840's. Lotts Grove was the site of the last stand of the Musquaque Indians in 1853 before they were pushed onto a reservation.

When the Redding Bank was robbed in the 1930's, law enforcement officials believed the thieves were hiding in the bluffs. They searched the hills and to their surprise flushed out Bonnie and Clyde instead of the Redding gang. Mrs. Wilkinson, who has lived in the family home near the school all her life, said, "I remember that well. They chased them (Bonnie and Clyde) but didn't catch'em." She said ruffians often came up to their house at night to steal chickens, hams or canned goods stored in the cellar. "If we heard the chickens at night we didn't go out to investigate it. We knew it was someone taking a few."

To survive in school, Mrs. Wilkinson said, "You had to know how to swing a dinner pail and run fast." When she won the prettiest Valentines Day box one year, a schoolmate initiated a scrimmage after school. "She wore long braids, I had curls. But we both got hair pulls." "The boys had fights every noon in the hickory grove behind the school. 'My dad's horse can run father than yours' was a reason enough for a fight," she remembers. "We only had one teacher and sometimes they didn't last near the term." Perhaps the instructors left because they had to teach grades one through eight to 60 students or because of the unruliness of the group. "We'd go skating on the river at noon and sometimes we wouldn't come back to school in the afternoon."

From information she has collected from oldtimers, Mrs. Wilkinson learned that during church there was usually a fist fight going on in the hickory grove. And the Saturday night dances usually ended up being drunken brawls. However, by the time she was born in 1911, the dances had been moved to the Allendale, MO dance hall which had a nickelodeon and waxed floors. The Nation School #43 Appendix Cont.

According to notes made in 1966 by A.E. Baker, then 92-years-old, there were 27 log cabins on the bluffs by the turn of the century. The district was selfsustaining with a saw and sorghum mill, broommaker, blacksmith, brick layer, auctioneer, preacher, teacher, horse traders, carpenters and mortician. The women were involved with baking bread, curing meat, making soap, drying fruit spinning wool, weaving cloth and making clothes. Mr. Wilkinson has a hand woven shawl made by his mother. They had everything but a sheriff, but they practiced their own self-government, Mrs. Wilkinson commented.

From other oldtimers such as Flossie Miller, Patsy Long and Elva Roach, she learned about the family trees. They told her who married who, and in some instances why. The couples usually lived with their parents until the baby came. Whole families married other families. One record shows eight in one family married eight in another.

Mrs. Wilkinson began recording these oral histories after the first Nation reunion was held at the school in 1966. "I brainwashed everyone there and began collecting information," she said. From abstracts, an 1878 County Atlas, and a History of the county, she culled other information. But for the history of the past 66 years, she stated, it's up to me. In the 1900's, frame houses were built to replace the log cabins. The sheriff raided stills in the hills during prohibition. Mrs. Wilkinson became a professional seamstress to pay her way through the depression.

In the 1940's, when electrity became available, Mr. Wilkinson said the community signed up the school so they could meet their quota and qualify for a rural electrification line. The government also stepped in and made the district patrons install windows on the west side of the building so the students' desks could be placed facing the east with the light shining in over their shoulders.

But by 1950, Mrs. Wilkinson said that modern civilization had taken its toll. The carpenters and skilled laborers had moved away seeking higher paying jobs. And that year, Worth County schools were consolidated and the Adams school was closed. The desks and everything were auctioned off. They stopped having church there. "It all stopped then, " she said.

Her husband bought the 20 acres of land on which the school sits and converted the building into a house for his hired hand. When his hired hand died he intended to store hay in the school, but Mrs. Wilkinson protested. "I wouldn't let him. I went to school there and all five of our children went there." Although their family used the grounds for Easter egg hunts each year, the building sat empty until 1974, when Mrs. Wilkinson's doll collection outgrew her home. She moved some dolls there, then a wood cook stove like the one she and her husband settled with , then a pie cabinet. Now in the red schoolhouse, they have on display many of the furnishings used by their ancestors who settled the area.

Abstract

History of Gentry and Worth Counties. St. Joseph: National Historical Co., 1882.

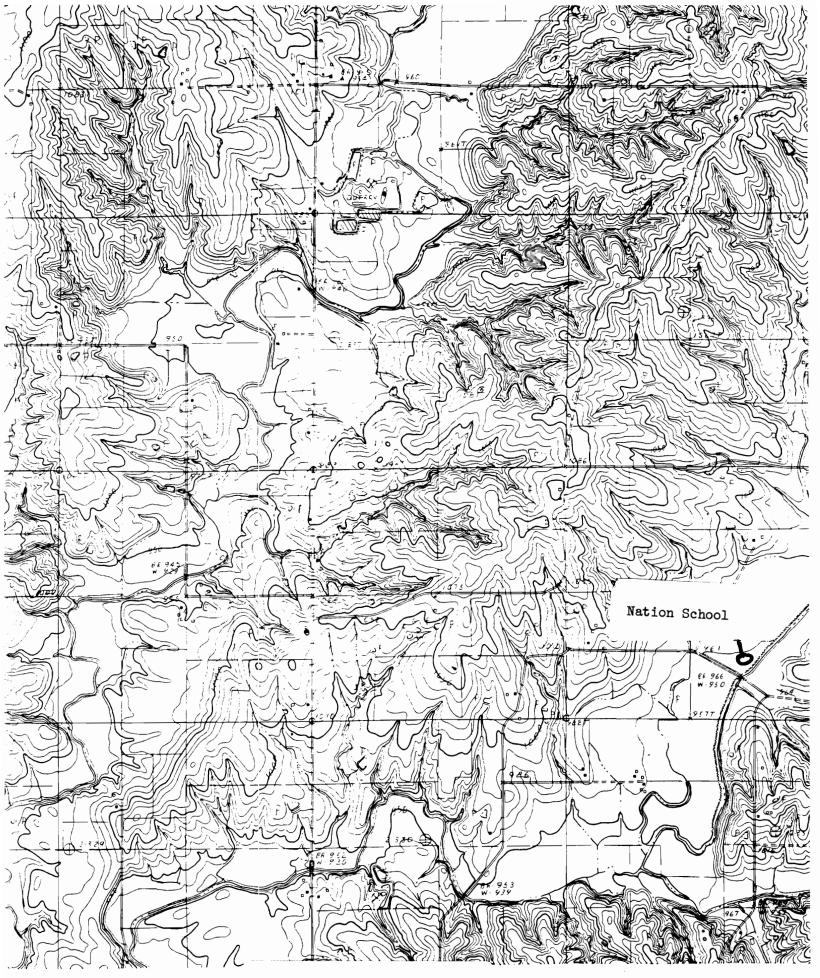
Illustrated Historical Atlas of Worth County, MO. Philadelphia, PA: Edwards Brothers, 1877.

Letter from Mary Ray, 2206 Ridgefield Rd., Columbia, MO 65201. October 16, 1979 and November 30, 1979.

On site observation.

Plat Book of Worth County, MO. Rockford, IL:W.W. Hixson & Co., 1925.

Standard Atlas of Worth County MO. Chicago, IL: George A. Ogle & Co., 1902.



Blockton, Iowa-SE Unedited Advance Print Scale: 1-24,000 1730.000



1. Ho. 4. Present Name(s) 3. Location of Negatives 5. Other Name(s) Korth 5. Other Name(s) 3. Location of Negatives 5. Other Name(s) 2. Gowny 10. Control (Control) 3. Location of Negatives 10. Thermalic Category 3. Social Location 10. Thermalic Category 3. Social Location 10. Thermalic Category 3. Social Location 10. Thermalic Category 10. Sing Pinn with North Area 10. Structure 11 10. Active Stone 10. Active Stone 11. Active Stone 10. Active Stone 12. Active Stone 10. Active Stone 13. Active Stone 10. Active Stone 10. Active Stone 10. Active Stone 11. Active Stone 10. Active Stone 12. Active Stone 10. Active Stone 13. Active Stone 10. Active Stone 14. Doorn 11. Active Stone 15. Other Name & Address, Actives 11. Active Stone 16. Thermal Category 10. Active Stone 17. Other Stone 11. Active Stone 18. Data Stone 12. Active Stone 19. Active Stone 11. Active Stone </th <th>HISTORIC IN</th> <th>VENIORY</th> <th>WOAS001-041</th> <th></th>	HISTORIC IN	VENIORY	WOAS001-041	
	2 P 10/712 (10/712)	sent Name(s)	na mana menangkan menangkan peringkan peringkan peringkan peringkan peringkan peringkan peringkan peringkan per	
Worth 5 Other Name(s) 20. No. of Stories 15 Accelion of Negatives Compact 1s, Office 20. No. of Stories 15 By mi N of Allendale at Rt T 16. Thermatic Category 20. No. of Stories 15 12, mi N of Allendale at Rt T Thornatic Category 20. No. of Stories 16. Thermatic Category 10, To Cated of Period Contraction Material Inclive Stores No. 1/ 10, To Cated of Period Contraction Period 10. Acceled of Engineer 10. Acceled of Engineer 10, To Cated of Period Contraction of Builder 10. Acceled of Engineer 10. Acceled of Engineer 10, To Cated of Period 20. Operation of Builder 10. Acceled of Engineer 10. Acceled of Engineer 10, To Cated of Period 20. Operation of Builder 10. Acceled of Engineer 10. Acceled of Engineer 11, To Cated of Period 21. Original Use, It apperent 70. Store Tame 10. Acceled of Engineer 20. Operation 21. Original Use, It apperent 10. Store Tame 10. Acceled of Engineer 21. Original Use, It apperent 10. Store Tame 10. Store Tame 10. Store Tame 20. Operation 11. Store Engion 10. Store Tame <	A second and a second	ller House		No.
Correction 28. No. of Status 15. 15. 12 mi N of Allendale at Rt T 16. Transite Category 28. No. of Status 15. 12 mi N of Allendale at Rt T 17. Chity of Panda 28. No. of Status 15. 12 mi N of Allendale at Rt T 17. Chity of Panda 28. Basement? Yes M 16. 12. Chity of Varm If Rural, Township & Vienity 18. Sile Plan with North Anow 18. Sile of Design 28. Roo of Status 16. Sile Plan with North Anow 10. This Status Contraction of Education 18. Sile of Design 28. Roo of Status 18. Sile of Design 18. Sile of Design <td>all second s</td> <td></td> <td></td> <td>13</td>	all second s			13
6. Specific Location 19g mi N of Allendale at Rt T 19g mi N of Allendale at Rt T 10. Distantic Category A city of Teen 11. Distantic Category 12. Converte the There 12. Description 13. Sine Plia with North Arrow 14. Sine Plia with North Arrow 15. Thereafter Category 16. Thereafter Category 17. Category 18. Style of Desca 18. Style of Desca 19. Architector Enginese 11. Distance 10. Category 10. String to String to String to String to String to the String to Stri				
12 mi N of Allendale at Rt T Architecture 12. Basement? Ye af Not N atoma 7. City or Town II Rural, Township & Viennity 10. Style or Pariod 20. Foundation Material 7. City or Town II Rural, Township & Viennity 10. Style or Pariod 20. Foundation Material 8. Ster Plan with North Arrow 10. Style or Dougn 11. Walk Construction 10. Style or Dougn 11. Walk Construction 11. Walk Construction 11. Control or Builder 11. Walk Construction 11. Walk Construction 12. Control or Builder 11. Walk Construction 11. Walk Construction 12. Control or Builder 12. Control or Builder 11. Walk Construction 13. Malk Construction or Builder 12. Construction or Builder 11. Walk Construction 14. Style Store 20. Morearis Name & Address, 11. Walk Construction of Builder 15. Main Market 11. Contained and Material 11. Contained and Material 26. Coordinates UTM 12. Conter's Name & Address, 11. Contained and Material 27. Control or With Market 12. Conter's Name & Address, 13. Contained and Material 27. Containe Market 13. Contained and Material 13. Contained and Material 28. Main Market		16. Thematic Calegory	28. No. of Stories	N
7. City or Town If Rural, Townchip & Vicinity Smith TWP Ib. Style of Design Bungelow Design Bungelow Design Bungelow 8. Sile Plan with North Kirow Smith TWP B. Achiel of Engineer Statice Store 10 Statice Store Statice Store Statice Store 20. Gonitation of Bunden B. Cachiel of Engineer Statice Store 21. Original Use, if apparent Residence Statice Store 22. Present Use Residence Statice Store 23. Ownership Public 1 Private M 24. Owner's Name & Address, Hintown State Store 25. Open State Use Residence State Store 26. Condinates Long PGON R 30W 21. Original Use, if apparent Residence State Store 22. Owner's Name & Address, Hintown B. Changese 23. Owner's Name & Address, Hintown B. Changese 24. Owner's Name & Address, Hintown B. Changese 25. Open io Bulkeling M Object Tweetown in Police Police Parson or Organization B. Preservation 70. State I State State Tweetown in Bulkeling M State I State State Parson on Organization B. Changeset Y was if Police Police Parson or Organization 71. State I de Established Datrict Yes M B. Changeset Parsone			Contract and also and the property of some date the state of the date of the state	8
7. City or Town If Rural, Townchig & Vicinity Smith TMP Ib. Style of Design Design District Store 8. Sile Plan with North Airow Smith TMP B. Achieted of Engineer District Store 10 Achieted of Engineer District Store District Store 11 Achieted of Engineer District Store District Store 20 Contricted of Buildee District Store District Store 21 Orginal Use, II apparent District Store District Store 22 Presenting Public II Presenting District Store 23 Owner's Name & Address, III District Store District Store District Store 23 Owner's Name & Address, III District Store District Store District Store 24 Owner's Name & Address, III District Store District Store District Store 10 Building M Obiet District P				unty unity
Smith TWP Bungelow 3. Wall Construction Letts Contractor or Builder Introductor or Builder Letts Contractor or Builder Introductor 10. Achieted or Engineer 20. Contractor or Builder Introductor 11. Achieted or Engineer 20. Contractor or Builder Introductor 12. Contractor or Builder 13. Advisor State Teamont 20. Contractor 20. Contractor or Builder State Teamont 13. Plan Shape TectCangle 3. Flan Shape TectCangle 3. Flan Shape TectCangle 3. Condinates UTM State Teamont State Teamont 20. Ownership Public 1 Public 1 State Teamont 3. Condinates UTM State Teamont State Teamont 21. Owner's Name & Address, H H known Miller Brothers Ranch Inc. State Teamont 13. Part of Elap. Yes II Building M Object II Thomas V. Carneal State Teamont State Teamont 13. Part of Elap. Yes II Building M Object II Thomas V. Carneal State Teamont State Teamont 13. Part of Elap. Yes II Building Yes II Building State Teamont State Teamont	City of Town If Purst Township & Vininity			
10775 Unknown 10.known 12. Rool Type & Maleral 10775 N 20. Contribution of Builder 11. Short Treatment 10. Contractor or Builder 10. Site 1 Site 1 Site 1 10. Site 1 Site 1 Site 1 Site 1 Site 1 11. Short Treatment 20. Ownorship Public 1 Site 1 Site 1 10. Site 1 Site 1 Site 1 Site 1 Site 1 Site 1 11. Once 1 Eacl Orthold Site 1 Yes 1 Public 1 Nove 01 Site 1 11. Once 1 Site 1 Site 1 Yes 1 Nove 01 Site 1 Site 1 Site 1 Yes 1 12. Owner's Name & Address, Hone of Eastables of 1 Nove 01 Site 1 Site 1 Site 1 Yes 1 13. Part of Eastables of 1 It hown Miller Brocher's Name & Address, Hone of Carlot of Particle 00 Site 1	 I state and interaction of the state of the			
10713 Contractor of Builder Inhuman Contractor of Builder Inhuman Contractor of Builder Inhuman 10. Original Usa, if apparent Residence Sources of Information Contractor of Builder Inhuman Contractor of Builder Inhuman Contractor of Builder Inhuman 10. Original Usa, if apparent Residence Sources Inhuman Front 2 Store Condition 4 Store 10. Original Usa, if apparent Residence Sources Inhuman Front 2 Store Sources Inhuman Store 20. Owner's Name & Address, If known If innor Public 1 Potent Private Inhuman Store 20. Owner's Name & Address, If known If innor Condition 1 Inter() Store 20. Owner's Name & Address, If known Store Store Store 10. Stire If Doubling Wes If Register? Store Yes If Public? Yes If Public? Store 20. Conditioner Yes If Register? Store Store Store Store 11. On National Yes If Register? Store Store Store Store 20. Onter Yes If Register? Store Store Store Store 11. To National Yes If No If Forther Store Store Store Store	B. Site Plan with North Arrow			
Inchron Inchro Inchron Inchron	LOTTS CREEK			
A M Residence 34. Wall Treatment Stone 22. Present Use 33. Changes Addition (1) Stone 35. Changes Addition (1) 23. Ownership Public 1 36. Changes Addition (1) 37. Condition 38. Plan Shape Rectalge 3. Configure Wall Treatment Stone 36. Plan Shape Rectalge 36. Plan Shape Addition (1) 4. Stone Wall Treatment Stone 36. Plan Shape Rectalge 36. Plan Shape Addition (1) 4. Owner's Name & Address, II Haoven Miller Brothers Ranch Inc. The Stone Extender Good 10. Stie II Structure II Dick II Condition Moved II Residence 13. Period State Vss II 12. Ist II Yes II Public II Stone State Good 13. Period State Vss II Potent? No II Potent? No II Potent? No II Stone State Good 14. Mait Dist. Yes II Potent? No II Potent? No II Potent? No II Good Good 15. Neme of Established District Potent?? No II Potent?? No II Good Good Good </td <td></td> <td></td> <td>33. No. of Bays</td> <td>11</td>			33. No. of Bays	11
Residence 33. Plan Shape Rectangle 7. Additor (1) B. Coordinates UTM 23. Ownership Private M Lat. SHAP Stee 22 Changes Additor (1) D. Bite It Structure II Structure II Structure II Beliding M Changes France # Additor (1) D. Bite It Structure II Structure II Structure II Beliding M Changes Conduct Person or Organization Beliding M Thomas V. Carnenl Thomas W. Carnenl Beliding M Structure II 10. Building M Changes Thomas W. Carnenl Belighter Not 11. On National Yes II 12. Is IN Yes II Thomas W. Carnenl Belighter Not 13. Part of Eatablished District Yes II PotentY Not II Thomas W. Carnenl Belighter Not 13. Name of Eatablished District Thomas Super Structure II (1) District Yes II Biter Structure II (1) 15. Name of Eatablished District Pather Description of Important Features Thomas Structure II (1) Biter Structure II (1) 15. Name of Eatablished District The off a very distinctive look. Structure II (1) Structure II (1)			Tatles and the second of the second	Mi.
Residence 33. Plan Shape Rectangle 7. Additor (1) B. Coordinates UTM 23. Ownership Private M Lat. SHAP Stee 22 Changes Additor (1) D. Bite It Structure II Structure II Structure II Beliding M Changes France # Additor (1) D. Bite It Structure II Structure II Structure II Beliding M Changes Conduct Person or Organization Beliding M Thomas V. Carnenl Thomas W. Carnenl Beliding M Structure II 10. Building M Changes Thomas W. Carnenl Belighter Not 11. On National Yes II 12. Is IN Yes II Thomas W. Carnenl Belighter Not 13. Part of Eatablished District Yes II PotentY Not II Thomas W. Carnenl Belighter Not 13. Name of Eatablished District Thomas Super Structure II (1) District Yes II Biter Structure II (1) 15. Name of Eatablished District Pather Description of Important Features Thomas Structure II (1) Biter Structure II (1) 15. Name of Eatablished District The off a very distinctive look. Structure II (1) Structure II (1)	IF L IN	1 The ball of the two ways to be the factor of the two ways and the second state of th		lle
24. Owner's Name & Address. in #42) Moved II 5 8. Coordinates UTM Ut hown It hown 37. Condition 10. Site It Structure II Condition Structure II 10. Site It Structure II Condition Exercise Condition Bood 10. Site It Structure II Condition Public No M 25. Open to Yes II Public No M 38. Endangered? No M 11. On National Yes II 12. Ist If Yes II Promas W. Carneal Promas W. Carneal 39. Endangered? No M 12. Periof Estab. Yes II Potent?? No II Potent?? No II 13. Periof Estab. Yes II Potent?? No II Potence Pose No II 13. Periof Estab. Yes II Potent?? No II Potence Pose No II 14. District Pose Pose No II Potence Pose No II 15. No Mark Pose Pose Pose Pose Pose Pose 15. Pose		Residence	35. Plan Shape Rectangle	
24. Owner's Name & Address. in #42) Moved II 5 8. Coordinates UTM Ut hown It hown 37. Condition 10. Site It Structure II Condition Structure II 10. Site It Structure II Condition Exercise Condition Bood 10. Site It Structure II Condition Public No M 25. Open to Yes II Public No M 38. Endangered? No M 11. On National Yes II 12. Ist If Yes II Promas W. Carneal Promas W. Carneal 39. Endangered? No M 12. Periof Estab. Yes II Potent?? No II Potent?? No II 13. Periof Estab. Yes II Potent?? No II Potence Pose No II 13. Periof Estab. Yes II Potent?? No II Potence Pose No II 14. District Pose Pose No II Potence Pose No II 15. No Mark Pose Pose Pose Pose Pose Pose 15. Pose	15			net
8. Coordinates UTM Lei, SNB, Sec 22 Grant City, MO 64456 Long, T 66N R 30W 25. Open to Yes 1/ 10. Sile 1t Structure 1/ 11. On National Yes 1/ 12 1s 1f. Yes 1/ 12. Only and Structure 1/ District Yes 1/ 13. Paravision Yes 1/ 13. Paravision Yes 1/ 13. Paravision Yes 1/ 13. Paravision Yes 1/ 14. District Yes 1// Polic? 15. Name of Established District Yes 1/ 15. Name of Established District Yes 1/ 15. Name of Established District Features 7. This native ashlar stone and bungelow is very unusal in Northwest No 1/ Missouri, The clipped or jerkin head gables give the roof a very District Yes 1/ 43. History and Significance 44. Description of Environment and Outbuildings This is located in a rural area on a farm with numerous farm buildings on the property. 45. Sources of Information Survey See appendix T. Carneal	& drive			se.
9. Coordinates Dim Grant City, NO 64156 Exterior Exterior </td <td></td> <td></td> <td></td> <td></td>				
Long. T 6GN R 30W 10. Site it 10. Site it 11. Structure if 12. Structure if 13. Person or Organization 14. Distructure if 15. Person or Organization 16. Structure if 17. Person or Organization 18. Person or Organization 19. Person of Established District 11. An intro of Established District 15. Nord 14. District Yes if 15. Nord 15. Nord 16. District Yes if 17. Point if Yes if 18. Endagened? 19. Managened? 10. Visible float 10. Structure if 10. Structure if 11. No if 12. Person of Established District 13. Endagened? 14. District Yes if 15. Person of Established District 16. <td< td=""><td></td><td></td><td></td><td></td></td<>				
10. Site 11 Structure 17 Building M Public? No M Underway? No T 11. On National Yes 11 12. Isti Yes 17 Building M Yes 17 Cb. Local Contact Person or Organization Thomas W. Carneal 39. Endangered? Yes 17 By What? 13. Part of Estab. Yes 11 Hist. Dist.? No M Eligible? Yes 17 Potenti? Thomas W. Carneal By What? No M 13. Part of Estab. Yes 11 Hist. Dist.? No M Its 1000000000000000000000000000000000000	Durg Duce LL	25. Open to Yes I i	38. Preservation Yes M	
11. On National Yes 17 Register? 12. is it Eligible? Yes 17 Yes 17 Yes 17 14. District Yes 17 Potent?? No 17 15. Name of Established District Thomas W. Carneal. Thomas W. Carneal. By Whai? No 64 40. Visible irom Public Road? 27. Other Surveys in Which Included 40. Visible irom Public Road? Yes 06 No 17 15. Name of Established District 42. Further Description of Important Features Missouri. The clipped or jerkin head gables give the roof a very distinctive look. By Whai? No 64 40. Visible irom Public Road? 43. History and Significance 44. Description of Environment and Outbuildings This is located in a rural area on a farm with numerous farm buildings on the property. 45. Sources of Information See appendix 46. Prepared by T. Carneal. 47. Organization IWMSU Hist. Survey 48. Date [49. Revision Date(3)			laware and a second sec	Contraction of the local distance of the loc
Register? No M Eligible? No if 13. Part of Eatab. Yes II Hist. Dist.? 14. District Yes II Potnt1? No If 27. Other Surveys in Which Included 40. Visible from Public Road? Yes 06 Public Road? 15. Name of Established District 27. Other Surveys in Which Included 40. Visible from Public Road? Yes 06 Public Road? 42. Further Description of Important Features 35 1 D 35 1 D 35 1 D 43. History and Significance 43. History and Significance 44. Description of Environment and Outbuildings This is located in a rural area on a farm with numerous farm buildings on the property. 46. Prepared by T. Carneal 47. Organization NWMSU Hist. Survey 48. Date [49. Revision Date[5]	Carded Barrier I was a series of the series of	-8		
Hist. Dist.? No ty Potent'l? No l/ Hist. Dist.? No ty Public Road? No ty 15. Name of Established District 41. Distance from and Frontage on Road 35' D 91 42. Further Description of Important Features This native ashlar stone and bungelow is very unusal in Northwest Missouri. The clipped or jerkin head gables give the roof a very distinctive look. 91 43. History and Significance 44. Description of Environment and Outbuildings 91 This is located in a rural area on a farm with numerous farm buildings on the property. 46. Prepared by T. Carneal 47. Organization NWSU Hist. Survey 48. Date [49. Revision Date(5)				Contract of
15. Name of Established District 41. Distance from and Frontage on Road 35' D 42. Further Description of Important Features 35' D This native ashlar stone and bungelow is very unusal in Northwest Missouri. The clipped or jerkin head gables give the roof a very distinctive look. Image: Comparison of the state of the				1000
 42. Further Description of Important Features This native ashlar stone and bungelow is very unusal in Northwest Missouri. The clipped or jerkin head gables give the roof a very distinctive look. 43. History and Significance 44. Description of Environment and Outbuildings This is located in a rural area on a farm with numerous farm buildings on the property. 45. Sources of Information See appendix 46. Prepared by T. Carmenl WinSt Hist. Survey 48. Date [49. Revision Date(5)] 	Hot and the manufacture of the second of the		41. Distance from and	
 42. Further Description of Important Features This native ashlar stone and bungelow is very unusal in Northwest Missouri. The clipped or jerkin head gables give the roof a very distinctive look. 43. History and Significance 44. Description of Environment and Outbuildings This is located in a rural area on a farm with numerous farm buildings on the property. 45. Sources of Information See appendix 46. Prepared by T. Carneal 47. Organization Survey 48. Date [9, Revision Date(5)] 	inne – Sinin Victor Geber Manazzi Deber Benkumikun –			
This native ashlar stone and bungelow is very unusal in Northwest Missouri. The clipped or jerkin head gables give the roof a very distinctive look. Image: Content of a very distinctive look. 43. History and Significance 44. Description of Environment and Outbuildings This is located in a rural area on a farm with numerous farm buildings on the property. 46. Prepared by T. Carneal 47. Organization NVMSU Hist. Survey 48. Date [49. Revision Date(5]				5
distinctive look. Image: I	The second	elow is very unusal in Northwest		8
 43. Mistory and Significance 44. Description of Environment and Outbuildings This is located in a rural area on a farm with numerous farm buildings on the property. 45. Sources of Information See appendix 46. Prepared by T. Carneal 47. Organization NWMSU Hist. Survey 48. Date [49. Revision Date(s)] 	Missouri. The clipped or jerkin		The second	i q
 43. Mistory and Significance 44. Description of Environment and Outbuildings This is located in a rural area on a farm with numerous farm buildings on the property. 45. Sources of Information See appendix 46. Prepared by T. Carneal 47. Organization NWMSU Hist. Survey 48. Date [49. Revision Date(s)] 	distinctive look.		Contraction of	Nam
44. Description of Environment and Outbuildings This is located in a rural area on a farm with numerous farm buildings on the property. 45. Sources of Information See appendix 46. Prepared by T. Carneal 47. Organization NWMSU Hist. Survey 48. Date 49. Revision Date(s)				c(2)
44. Description of Environment and Outbuildings This is located in a rural area on a farm with numerous farm buildings on the property. 45. Sources of Information See appendix 46. Prepared by T. Carneal 47. Organization NWMSU Hist. Survey 48. Date 49. Revision Date(s)		*		
 44. Description of Environment and Outbuildings This is located in a rural area on a farm with numerous farm buildings on the property. 45. Sources of Information See appendix 46. Prepared by T. Carneal 47. Organization NWMSU Hist. Survey 48. Date [49. Revision Date(5) 	43. History and Significance		12	
This is located in a rural area on a farm with numerous farm buildings on the property. 45. Sources of Information See appendix 46. Prepared by T. Carneal 47. Organization NWMSU Hist. Survey 48. Date [49. Revision Date(s)]				
This is located in a rural area on a farm with numerous farm buildings on the property. 45. Sources of Information See appendix 46. Prepared by T. Carneal 47. Organization NWMSU Hist. Survey 48. Date [49. Revision Date(s)]				
This is located in a rural area on a farm with numerous farm buildings on the property. 45. Sources of Information See appendix 46. Prepared by T. Carneal 47. Organization NWMSU Hist. Survey 48. Date [49. Revision Date(s)]				
This is located in a rural area on a farm with numerous farm buildings on the property. 45. Sources of Information See appendix 46. Prepared by T. Carneal 47. Organization NWMSU Hist. Survey 48. Date [49. Revision Date(s)]	44 Description of Environment and Outbuilding			
45. Sources of Information 46. Prepared by See appendix T. Carneal 47. Organization NWMSU Hist. Survey 48. Date 49. Revision Date(s)				
See appendix 47. Organization NWMSU Hist. Survey 48. Date 49. Revision Date(s)	This is located in a rural area o	n a farm with numerous farm buildin	igs on the property.	
See appendix 47. Organization NWMSU Hist. Survey 48. Date 49. Revision Date(s)				
47. Organization NWMSU Hist. Survey 48. Date 49. Revision Date(s)				
NWMSU Hist. Survey 48. Date 49. Revision Date(s)	see appendix			
			NWMSU Hist. Survey	
		· · · · · · · · · · · · · · · · · · ·		1

Abstract

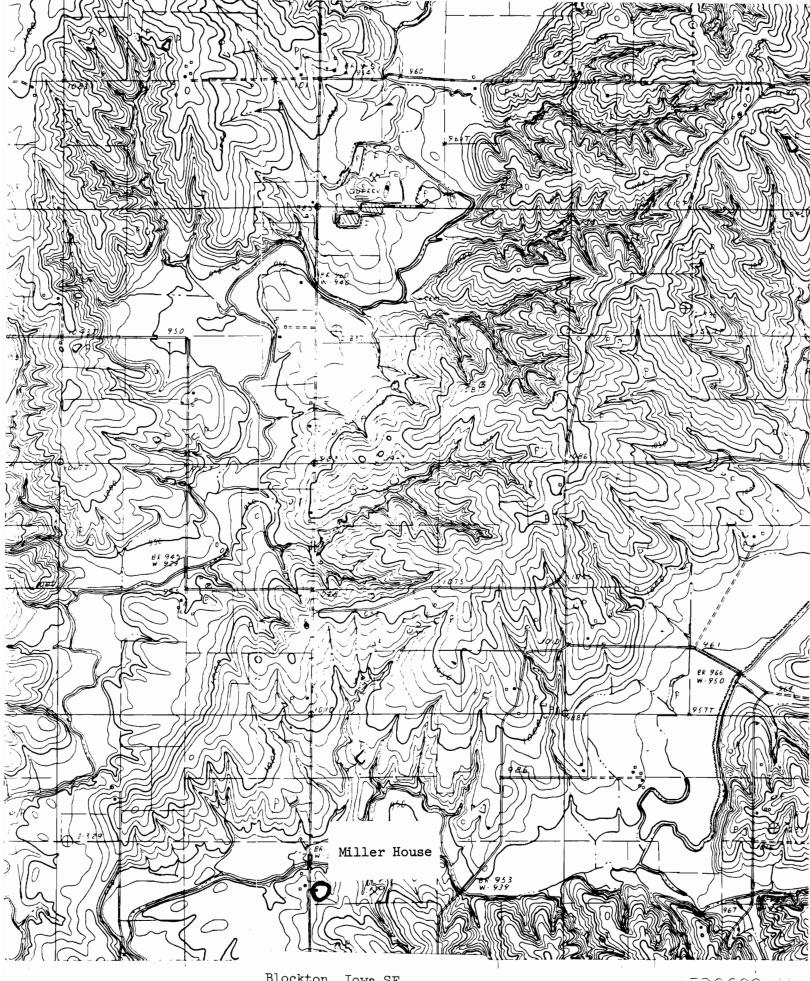
History of Gentry and Worth Counties. St. Joseph: National Historical Co., 1882.

<u>Illustrated Historical Atlas of Worth County, MO.</u> Philadelphia, PA: Edwards Brothers, 1877.

On site observation.

Plat Book of Worth County, MO. Rockford, IL:W.W. Hixson & Co., 1925.

Standard Atlas of Worth County MO. Chicago, IL: George A. Ogle & Co., 1902.



Blockton, Iowa-SE Unedited Advance Print Scale: 1-24,000

- -



0.0000 4. Preseni Name(s) 1. No. 8 2 00.00 2. County Old State Line Road 5. Other Name(s) Worth 3. Location of Negalives Carneal's Office 6. Specific Location 16. Thematic Category 28. No. of Stories n/a N Worth Technology/Exploration-settlement29. Basement? Yes 17 Near the point where Rt. A No 17 17. Date(s) or Period n/a crosses the W fork of the Grand circa 1840 30. Foundation Material River 18. Style or Design 7. City or Town If Rural, Township & Vicinity n/a 31. Wall Construction Union TWP n/a 19. Architect or Engineer 8. Sile Plan with North Arrow n/a beam River n/a 32. Roof Type & Material 20. Contractor or Builder n/a 33. No. of Bays IOWA 4. Present Name(s) Old State Li n/a n/a Side Front STATE 21. Original Use, if apparent VEST FORK ROAD 34. Wall Treatment Transporation route 22. Present Use n/a 35. Plan Shape Transporation route n/a23. Ownership Public M 36. Changes Addition () Line Altered () Private 1 (Explain in #42) Moved / I 24. Owner's Name & Address, if known 37. Condition ISADORA County Court Worth Road k n/a Interior 9. Coordinates UTM Grant City, MO 64456 Exterior L Int. SEL Sec 9 Long. 25. Open to Yes V 38. Preservation Yes 11 T. 66N R 32W Public? No 11 Underway? Noll 10. Sile M Structure 1/ Building [[Object ! ! 39. Endangered? Yesli 26. Local Contact Person or Organization By What? No 11. On National Yes 11 12. Is It Yes 11 Thomas W. Carneal Register? Eligible? No11 No M 27. Other Surveys in Which Included 13. Part of Estab. Yes 11 14. District Yes 11 Visible Irom 40. Yes M Hist. Dist.? No M Potent'l? Noll Public Road? NOIY 41 Distance from and 15. Name of Established District Frontage on Road on the road 42. Further Description of Important Features Other Namela This is a site nomination, therefore no features are described. It is significant for historic rather than architectural reasons. 43. History and Significance The Old State Line Road was the main wagon and mail route from St. Joseph to the Des Moines area in the 1840-1860 period. This is near the location of Columbus (ghost town) where the ferry across the West Fork was 15ϕ for a man and horse.

44. Description of Environment and Outbuildings

This is located in a rural area, with the Grand River on one side and farmland on the other.

45. Sources of Information	46. Prepared by
	T. Carneal
See appendix	47. Organization
	NWMSU Hist. Survey
	48. Date 49. Revision Date(s)
	7/16/80

WOAS001-042

Abstract

History of Gentry and Worth Counties. St. Joseph: National Historical Co., 1882.

and the provided strategy and the second states and the second states and the second states are second

Illustrated Historical Atlas of Worth County, MO. Philadelphia, PA: Edwards Brothers, 1877.

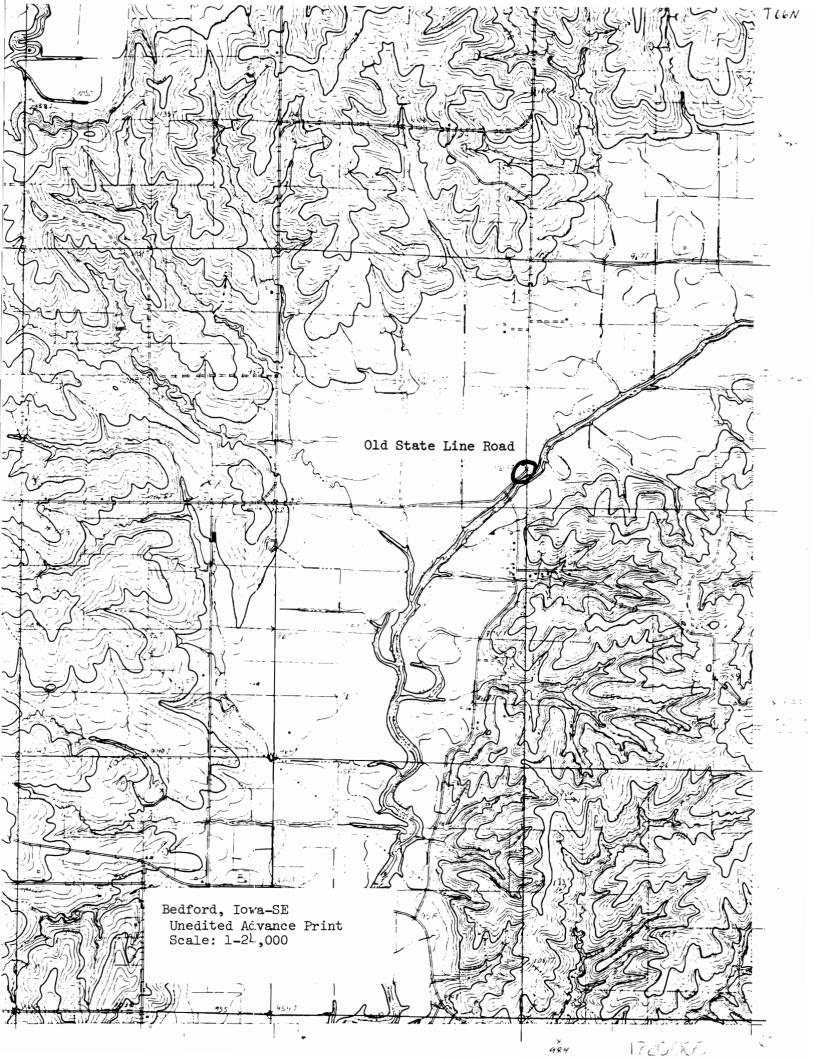
Letter from Mary Ray, 2206 Ridgefield Rd., Columbia, MO 65201. October 16, 1979 and November 30, 1979.

A CONTRACTOR OF THE OWNER OF THE

On site observation.

Plat Book of Worth County, MO. Rockford, IL:W.W. Hixson & Co., 1925.

Standard Atlas of Worth County MO. Chicago, IL: George A. Ogle & Co., 1902.





HISTORIC IN	VENIORY	WOAS001-043	-
0	sent Name(s) lstone from Brown's Mill		1. No
2. County	er Name(s)	ngan galarini viyo ya da Maketa Navakada wili Mangarja ya kata ya da kita ya dan katila di barra	9
Worth 5. Oth 3. Location of Negatives	Br Hame(s)		1
Carneal's Office			1
6. Specific Location	16. Thematic Calegory	28. No. of Stories n/a	2
N of Isadore ½ mi on gravel rd.	Technology	29. Basement? Yes (/ No bd	Wo
	17. Date(s) or Period 1863	30. Foundation Material	County Worth
7. City or Town If Rurat, Township & Vicinity	18. Style or Design	n/a	F
Union TWP	Unknown	31. Wall Construction	
B. Sile Plan with North Arrow	19. Architect or Engineer	n/a	1
WHEEL	unknown 20. Contractor or Builder	32. Roof Type & Material	
	unknown	33. No. of Bays n/a	
N drive.	21. Original Use, if apparent	Front Side	4. Present Mamada) Millstone fr
	Millstone	34. Wall Treatment	11s
& GRAND RIVER	22. Present Use	n/a	sto
OBK	Ornament 23. Ownership Public ! !	35. Plan Shape n/a 36. Changes Addition ()	ne
	Private M	(Explain Altered 6)	fr
ROUTEA	24. Owner's Name & Address,	in #42) Moved 00	ds) from
IT ISADUKA	Raymond A. West Sr.	37. Condition n/a	17
9. Coordinates UTM	Clover Leaf Farms, R.F.D.	Exterior	Brown
Long. NW ² 4 Sec 10 T 66N R 32W	Sheridan, MO 64486 25. Open to Yes II	38. Preservation Yes &	- 1
10. Sile 12 Structure 1/	Public? No I I	Underway? No 17	N N
Building / (Object 🖗	26. Local Contact Person or Organization	39. Endangered? Yes !!	Mi 1 1
11. On National Yes // 12. Is It Yes // Register? No M Eligible? No r /	Thomas W. Carneal	By What? No 🕅	Ч
13. Part of Estab. Yes 11 14. District Yes 11	27. Other Surveys in Which Included	40. Visible from Yes M	
Hist. Dist.? No M Potent'l? No 1/		Public Road? No I /	and a second
15. Name of Established District		41. Distance from and	-
		Frontage on Road 국 mi	
42. Further Description of Important Features		A CONTRACTOR OF THE OWNER	
PONE D R			13
This is an object, therefore, no significant for historic rather the			Other Name(s)
Significant for miscoric radice of	lan architecturear reasons.		Na
			me
			e.
43. History and Significance			
	which was located in Isadora, wer		
	he area. Rinaldo Brown laid out th	e town of Isadora	
and built the first store.			
44. Description of Environment and Outbuildings			
This is located in a rural area of	n a farm.		
45. Sources of Information		46. Prepared by	
Letter from Raymond A West Sa	T. Carneal		
Letter from Raymond A. West Sr., See appendix	оше т, туро.	47. Organization	
		NWMSU Hist. Survey 48. Date 49. Revision Date(s)	
		7/1.6/80	PRI TOTI Y CO

Abstract

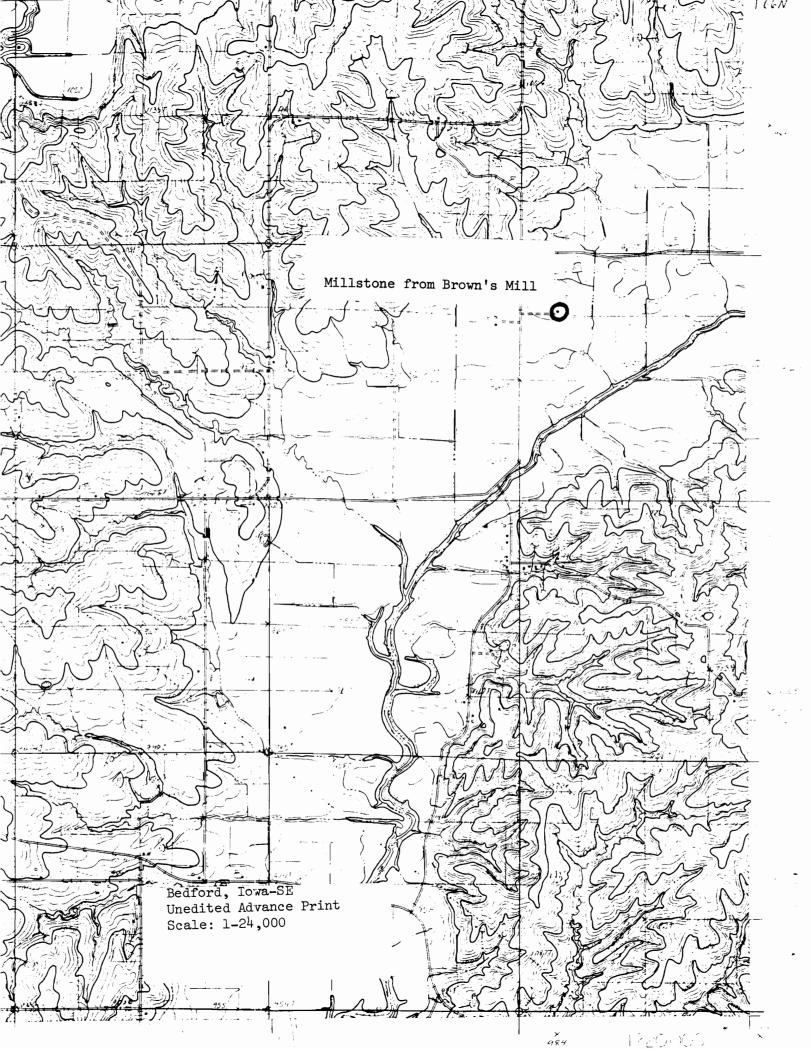
History of Gentry and Worth Counties. St. Joseph: National Historical Co., 1882.

Illustrated Historical Atlas of Worth County, MO. Philadelphia, PA: Edwards Brothers, 1877.

On site observation.

Plat Book of Worth County, MO. Rockford, IL:W.W. Hixson & Co., 1925.

Standard Atlas of Worth County MO. Chicago, IL: George A. Ogle & Co., 1902.





WOA5001-044

1. No. . 10	4. Pres	eni Name(s)		
2. County	You	ung House		10
Worth	Company of the second sec	er Name(s)		1
3. Location of Negatives				Sec. 1
Carneal's Offi	ice			
6. Specific Location		16. Thematic Category	28. No. of Stories 2	2. County Worth
On Rt F N of Sheri	idan.	Architecture	29. Basement? Yes 🕅	log
		17. Date(s) or Period	No17	th
		circa 1890	30. Foundation Material	PX
	I, Township & Vicinity	18. Style or Design	Brick	200
Į	Jnion TWP	Queen Anne	31. Wall Construction	1
8. Sile Plan with North Arro) ₩	19. Archilect or Engineer	Frame	
		Unknown	32. Roof Type & Material	
	1	20. Contractor or Builder	Hip-Gable/Asbestos	1
	N . /	Unknown	33. No. of Bays Front Side 2	Yo A
	11	21. Original Use, il apparent	The second s	4. Present Name(s) Young House
·	11	Residence 22. Present Use	34. Wall Treatment	09 50
	11	And the second sec	Weatherboard	HO
		Residence 23. Ownership Public ! !	35. Plan Shape Asymmetrical 38. Chances Addition ()	us
dr	//	23. Ownership Public 11 Private V	38. Changes Addition () (Explain Altered ()	O
ROUTE	E	24. Owner's Name & Address,	in #42) Moved / 1	5)
		If known	37. Condition	督
9. Coordinates L	JTM	Carey loung	Interior good	督
	7.4 G 14.7 C	R.F.D.	Exterior good	201
Loon NEX Dec 35		25. Open to Sheridan, MO 64486 Yas I i	38. Preservation Yes M	超超
T 67N R 32	Structure 11	Public? No \$4	Underway? No 1 /	C. B. L.
Building M	Object 11	26. Local Contact Person or Organization	39. Endangered? Yes !!	
11. On National Yes II	12. Is It Yes 1/	Thomas W. Carneal	By What? No 🖗	
Register? No 🕅	Eligible? No 11	27. Other Surveys in Which Included	-	1000
13. Part of Estab. Yes I I Hist. Dist.? No M	14. District Yes // Potent'l? No //	, ,	40. Visible from Yes Ø Public Road? No I Y	
15. Name of Established Di	strict		41. Distance from and	
			Frontage on Road	III C
protocol direction of the second s			35' D	
42. Further Description of In	mportant Features			UI
There are notterne	ad chingles in th	ne gable end. The second story	The second s	8
porch has a carper			The ANTA	To a
poren nas a carper	iver or mined vare	ince.		Other Name(a)
		10 M R	THE THE PARTY	arne
43. History and Significance	8			
	*			É.
				Å
				í
				ă.
44. Description of Environm	ent and Outbuildings			
44. Description of Environm	ient and Outbundings			4
This is located in	n a rural area or	a farm. There are numerous farm	buildings	4
				1
on the property.				
45: Sources of Information			46. Prepared by	
See appendix		x x	T. Carneal	1
L.L		÷	47. Organization	
			NWMSU Hist. Survey	
£			45. Date 49. Revision Date(s)	
CONTRACTOR STORNAL STORNAL STORNAL	(NEARMAN AND AND AND AND AND AND AND AND AND A	יידי המשטע איז	17/16/80	1 Decimenter

Abstract

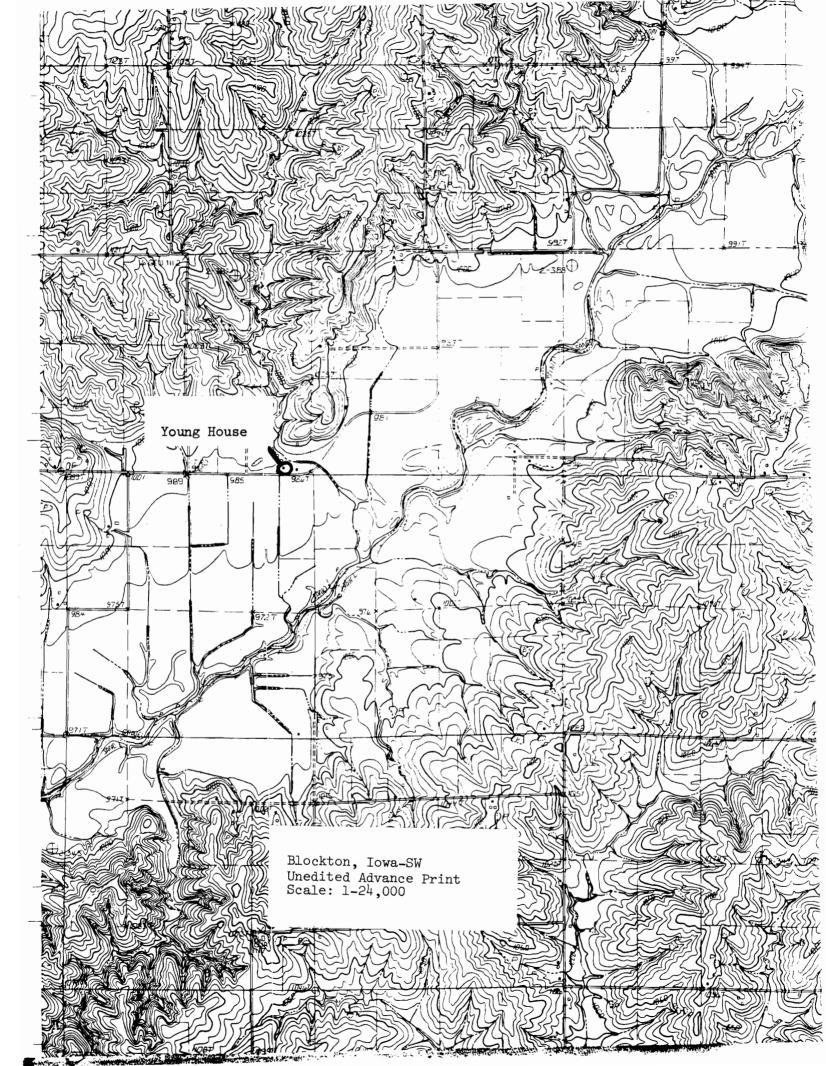
History of Gentry and Worth Counties. St. Joseph: National Historical Co., 1882.

Illustrated Historical Atlas of Worth County, MO. Philadelphia, PA: Edwards Brothers, 1877.

On site observation.

Plat Book of Worth County, MO. Rockford, IL:W.W. Hixson & Co., 1925.

Standard Atlas of Worth County MO. Chicago, IL: George A. Ogle & Co., 1902.





WO-AS-001-045

1. No.	4. Pre	4. Present Name(s)			
1	Io	Iowa/Missouri State Line Boundary Marker			
2. County	5 01	ner Name(s)			
Worth 3. Location of Negatives	and the state of t	"Honey War" Marker			
Carneal's Off		oney war Marker			
6. Specific Location		16. Thematic Category	28. No. of Stories n/a	r.J	
4 mi N of Sherida	n on gravel	Settlement/exploration	29. Basement? Yes i /	NO.	
road.	a on Brater	17. Date(s) or Period	No 17	Worth	
		1851	30. Foundation Material	5h	
	al, Township & Vicinity				
A standard and standard for the standard for the standard standard standard standard standard standard standard	Union TWP	n/a	31. Wall Construction		
8. Site Plan with North Arr	OW IOWA	19. Architect or Engineer	n/a		
, , ,	1	U.S. Gov. Survey Teams	32. Roof Type & Material	100	
4 18		20. Contractor or Builder	<u>1/a</u> 33. No. of Bays		
108	1	21. Original Use, if apparent	Front Side	H	
1. 1.		Boundary Marker	34. Wall Treatment	4. Present Name(s) Iowa/ Missour	
Hi		22. Present Use	n/a	- ent	
12		Boundary Marker	35. Plan Shape n/a	Miz	
G'ac 1		23. Ownership Public 🕅	38. Changes Addition ()	SS	
		Private I I	(Explain Altered 6) in #42) Moved (1)	OU:	
and an other with the second se	Route 246	24. Owner's Name & Address,	N	17.	
<i>ISHERIDAN</i>		- State of Missouri	37. Condition Interior	BC	
	UTM	Jefferson City, MO 65101	Exterior	loun d	
Let. NWE Sec 35	1		A Construction of the second s	lda	
10. T 67N R 33	W Structure 11	25. Open to Yes Pr Public? No I I	38. Preservation Yes // Underway? No / /	lary	
Building [/	Object M	26. Local Contact Person or Organization	39. Endangered? Yes //	12	
11. On National Yes M	12. Is It Yes I/	Thomas W. Carneal	By What? No { /	Marke	
Register? No I I	Eligible? No 11	27. Other Surveys in Which Included	-	kei	
13. Part of Estab. Yes 11	14. District Yes I /		40. Visible from Yes 🕅		
Hist. Dist.? No M	Potent'l? No I /		Public Road? No I /		
15. Name of Established D	istrict		41. Distance from and Frontage on Road	l .	
			on the road	1	
42. Further Description of	CONTRACTOR CONTRACTOR CONTRACTOR OF A DATA		and the second s	- in	
va. i entiter beautiprofi of	Important reatures			0	
		fore, no features are described.	and the second s	other	
It is significant	t for historical	rather than architectural reasons.		2	
50 Å				Name(sj	
			and the sea provide the sea	20	
An					
43. History and Significanc	e		A	1	
The boundary mar	ker was a result	of the "Honey War" between Missour	i and Towa. The		
		was in dispute for some time. Then			
		d that the old Indian boundary woul			
		t ruled that the boundary was to be		i İ	
44. Description of Environm					
The marker is in	the rural area	of the county.			
		×		1	
45. Sources of Information			46. Prepared by	l	
			T. Carneal		
See appendix 47. Organization			Į.		
			NWMSU Hist. Survey	1	
			48. Date 49. Revision Date(s)	į.	
			h2/20/74 7/16/80	1	

Form No. 10-300 (Rev. 10-74)

. UNITED STATES DEPARTMENT OF THE INTERIOR NATIONAL PARK SERVICE

NATIONAL REGISTER OF HISTORIC PLACES INVENTORY -- NOMINATION FORM

FOR NP	COPY
RECEIVED	
DATE ENTERED	

SEE INSTRUCTIONS IN HOW TO COMPLETE NATIONAL REGISTER FORMS TYPE ALL ENTRIES -- COMPLETE APPLICABLE SECTIONS

JUNAME

HISTORIC	loney War" Marker			
AND/OR COMMON	ioney war harker	······································		
IC	WA/MISSOURI State	e Line Boundary	Marker	
IOCATION	1	. *		
STREET & NUMBER				
Rural			NOT FOR PUBLICATION	
CHY TOWN Sheridan		VICINITY OF	congressional distri 6th	
STATE		CODE	COUNTY	CODE
Missouri		029	Worth	227
CLASSIFIC	ATION .			•
CATEGORY	OWNERSHIP	STATUS	PRES	ENTUSE
DISTRICT	X_PUBLIC	-OCCUPIED	AGRICULTURE	MUSEUM
_BUILDING(S)	PRIVATE	-UNOCCUPIED	COMMERCIAL	PARK
STRUCTURE	BOTH	WORK IN PROGRESS	EDUCATIONAL	-PRIVATE RESIDENCE
SITE	PUBLIC ACQUISITION	ACCESSIBLE	ENTERTAINMENT	-RELIGIOUS
X_OBJECT	IN PROCESS	-YES: RESTRICTED	- X-GOVERNMENT	-SCIENTIFIC
•	-BEING CONSIDERED	-XYES. UNRESTRICTED	_INDUSTRIAL	TRANSPORTATION
		NO	MILITARY	OTHER
OWNER OF	FPROPERTY .	•	•	
NAME State of	Missouri			•
STREET & NUMBER			· ·	· · · · · · · · · · · · · · · · · · ·
CITY. TOWN			· STATE	
Jefferson	City	VICINITY OF	Missouri	65101
5 LOCATION	I OF LEGAL DESCR	IPTION	• • •	
COURTHOUSE REGISTRY OF DEEDS	ETC. United States	Supreme Court		
STREET & NUMBER		·····		
CITY, TOWN			STATE	
Washingt	on	Distr	ict of Columbia	20000
	TATION IN EXIST			
TITLE				
	None	•		
DATE .		EEDEDA1	_STATECOUNTY _ LOCAL	
DEPOSITORY FOR	·	FEDERAL	LOCAL	
SURVEY RECORDS			STATE	
			SIAIE	
C	••		· •	

D	ESCR	IPTI	ON
---	------	------	----

DESCRIPTI	ON		SAMPLE	COPY			
CONDITION		CHECK ONE	CHECK ONE				
-EXCELLENT	DETERIORATED	X_UNALTERED	X.ORIGINAL SITE				
XGOOD	RUINS	ALTERED	MOVED DAT	ε			
FAIR	-UNEXPOSED						

DESCRIBE THE PRESENT AND ORIGINAL (IF KNOWN) PHYSICAL APPEARANCE

This object is a cast iron pillar, four feet six inches long and squaring twelve inches at its base, and eight inches at its top. "Missouri" is imprinted in the south side of the marker; "Iowa" on the north side of the marker; and "State Line" is imprinted on the east side of this marker. This marker is the western-most boundary marker between the States of Iowa and Missouri.

SIGNIFICANCE



PERIOD	AF	REAS OF SIGNIFICANCE CH	ECK AND JUSTIFY BELOW	
PREHISTORIC	ARCHEOLOGY-PREHISTORIC	_COMMUNITY PLANNING	LANDSCAPE ARCHITECTURE	RELIGION
1400-1499	ARCHEOLOGY-HISTORIC	CONSERVATION	-LAW	-SCIENCE
_1600-1699	AGRICULTURE	ECONOMICS	LITERATURE	SCULPTURE
	ARCHITECTURE	-EDUCATION	MILITARY	_SOCIAL/HUMANITARIAN
_1700-1799	ART	-ENGINEERING	MUSIC	THEATER
X1800-1699	COMMERCE	XEXPLORATION/SETTLEMENT	PHILOSOPHY	-TRANSPORTATION
- 1900	-COMMUNICATIONS	INDUSTRY	X_POLITICS/GOVERNMENT	_OTHER (SPECIFY)
		_INVENTION		

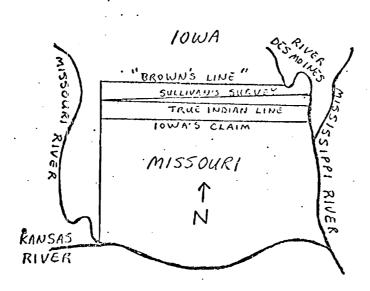
SPECIFIC DATES 1851

BUILDER/ARCHITECTU. S. Government Survey Teams

STATEMENT OF SIGNIFICANCE

The Territory of Iowa was part of the Territory of Michigan from 1834 until 1836 when it was made part of the Territory of Wisconsin. (1) In 1838 the new Territory of Iowa was formed. The United States Government wanted the boundaries of Iowa clearly defined, so Major Albert Miller Lea was sent to survey and map the boundaries. Lea laid out four different lines, any one of which could be considered the southern boundary.(2) This discrepancy led the officials of both Missouri and Iowa to contest the survey. Iowa claimed that the "rapids of the river Des Moines" referred to a rapids in the Mississippi River which was commonly known by that name, rather than a rapids in the Des Moines River itself, as Missouri claimed. They laid out their own boundary which was considerably south of the Indian boundary line.

A rough map might present a more clear picture of what was developing.



UNITED STATES DEPARTMENT OF THE INTERIOR NATIONAL PARK SERVICE	FOR NPS US MUVILLE SUPPLY
JATIONAL REGISTER OF HISTORIC PLACE	RECEIVED DATE ENTERED
	•••
CONTINUATION SHEET	R 8 PAGE 2

The area in dispute spanned some 10 or 15 miles and was sparse-A major issue was the ownership and right to tax the ly settled. numerous honey trees in the area. Trouble began to boil in the late summer of 1839. Governor Lilburn Boggs of Missouri and Governor Robert Lucas of the Territory of Iowa both issued proclamations, warning the officials of the other government not to extend their jurisdiction into this territory which was claimed by both. A Missouri farmer cut down three bee trees in the disputed strip and escaped to the safety of Missouri. He was not caught but an Iowa court ruled a \$1.50 judgement against him. (3) In the meantime, Sheriff Uriah Gregory of Clark County, Missouri, felt obligated to collect taxes in the area. His first attempt met hostile reaction from the settlers in the Farmington (Iowa) area and he retreated. He returned some time later and was promptly arrested .and taken to jail for "usurpation of authority". (4) Sheriff Gregory was quickly released but tempers were already rising and calls for military reaction were heard.

Governor Boggs in Missouri called upon the State Militia. About 600 Missourians went into camp on the Fox River near what is now Waterloo, Iowa. It was extremely cold and the snow was deep. The state had issued no supplies and the only blankets, food, and other provisions which the Militia had were those that had been stolen from a store in LaGrange. The outraged merchant was later partially reimbursed. (5)

Governor Lucas requested that Congress be allowed to draw a line, but this offer was rejected by the enraged Governor Boggs. (6) Lucas mobilized his own militia and war seemed imminent. About 300 Iowa militiamen camped on the other side of the Fox River. This group was headed by Lucas himself and one of his captains was James W. Grimes who later served as a senator from the state of Iowa. (7)

It was proposed that Sheriff Gregory, accompanied by the militia, should again attempt to collect the taxes, thus bringing about a battle. Cooler thinking prevented this drastic action and a peaceful settlement was accomplished. A truce was declared and the militias held the two governments responsible for this near tragedy.

The dispute over the boundary location was not fully settled until the United States Supreme Court ruled on the case in 1849. The opinion of the court in the case of Missouri vs. Iowa and Iowa vs. Missouri, was read by Justice Catron in that year. (8)

UM /	NED STATES DEPARTMENT OF THE NATIONAL PARK SERVICE	RIOR	FOR NPS US ANIVIN THE	COPY
	NAL REGISTER OF HISTOR MENTORY NOMINATION		DATE ENTERED	
соит	INUATION SHEET	ITEM NUMBER	8 3 PAGE	· .
	A very simple and fair comp ary between Missouri and Ic boundary line. The court r plaint of this as they had ary until the "Brown line" no complaints because this southern boundary since bef the United States. (9) Th in the first place. The co surveyed and clearly marked is a remnant of the "Honey.	wa was drawn ruled that Mis considered the was drawn in same line has fore the terrs here should no burt ordered d. Therefore	along the old Indian ssouri should have no his to be their legal 1839. Iowa should ha d been considered thei itory had been governe ot have been any dispu that the new line woul	con- bound- ive r ed by ite d be
	The survey of Missouri's hi of sites as they relate to outlined in "Missouri's Sta Iowa/Missouri State Line Bo to the National Register of themes of exploration/settl	theme studie ate Historic : oundary Marke f Historic Pla	s in Missouri's histor Preservation Plan". r therefore, is being aces as an example of	ry as The nominated
	Footnotes: (1) Duane Meyer, <u>The Her</u> (St Louis: State Pu			• .
	(2) Ibid., p. 183	. *	· · ·	
	(3) Walter B. Stevens, <u>C</u> Vol. I (S.J. Clarke			0-1920
·	(4) Ibid.	•	· · · · · · · · · · · · · · · · · · ·	
•	(5) Meyer, p. 183			

- (6) Ibid:
- (7): Stevens, p. 64
- (8) United States Supreme Court Reports. Book XII, Vol. 7 (The Lawyers Cooperative Publishing Co., 1883), p.661

(9) Ibid., p. 673

MAJOR BIBLIOGRAPHICAL REFERENCES

Meyer,	Duane,	The	Her	itage	of	Mis	souri	-	A	History,	St.	Louis:	State
	ublishin						•						

Shoemaker, Floyd C., <u>A History of Missouri and Missourians</u>. Walter Ridgeway Publishing Co., 1922.

MGEOGRAPHICAL DATA ACREAGE OF NOMINATED PROFERTY Less than one acre. 40° 34' 16 North Latitude. **UTM REFERENCES** 940 35' 57" West Longitude B ZONE D C VERBAL BOUNDARY DESCRIPTION This marker sits on the Iowa/Missouri state line in the northwest quarter of Section thirty-five (35); Township sixty-seven (67); Range thirtythree (33) West. LIST ALL STATES AND COUNTIES FOR PROPERTIES OVERLAPPING STATE OR COUNTY BOUNDARIES

STATE Iowa	CODE	COUNTY Taylor	•	CODI
STATE	CODE	COUNTY		CODE
`		· ·		,

FORM PREPARED BY

NAME / TITLE		•	•				
Thomas	W. Carneal	- Assistant	Professor	of His	story	December	20, 1979
ORGANIZATIO	И	•			DATE	•	
Northwe	st Missouri	State Unive	ersity		Dece	mber 20.	1.979
STREET & NUM	IBER				TELEPH	ONE	
303 Col	den Hall	•			816/582-	-7141. Ext	. 1289
CITY OR TOWN					STATE		

Maryville

Missouri 64468

SAMPLE COPY

12 STATE HISTORIC PRESERVATION OFFICER CERTIFICATION

THE EVALUATED SIGNIFICANCE OF THIS PROPERTY WITHIN THE STATE IS:

NATIONAL _____

STATE _____

As the designated State Historic Preservation Officer for the National Historic Preservation Act of 1966 (Public Law 89-665), I hereby nominate this property for inclusion in the National Register and certify that it has been evaluated according to the criteria and procedures set forth by the National Park Service.

FEDERAL REPRESENTATIVE SIGNATURE

TITLE

DATE

LOCAL

FOR NPS USE ONLY		
I HEREBY CERTIFY THAT THIS PROPERTY IS INCLUDED IN THE NATIONAL REGI	STER	
	DATE	
DIRECTOR, OFFICE OF ARCHEOLOGY AND HISTORIC PRESERVATION		
ATTEST:	DATE	

UNITED STATES DEPARTMENT OF THE INTERIOR NATIONAL PARK SERVICE

CONTINUATION SHEET

FOR NPS US ANVILLE GUIL

2

NATIONAL REGISTER OF HISTORIC PLACES INVENTORY -- NOMINATION FORM

ITEM NUMBER 9

PAGE

. . •

DATE ENTERED

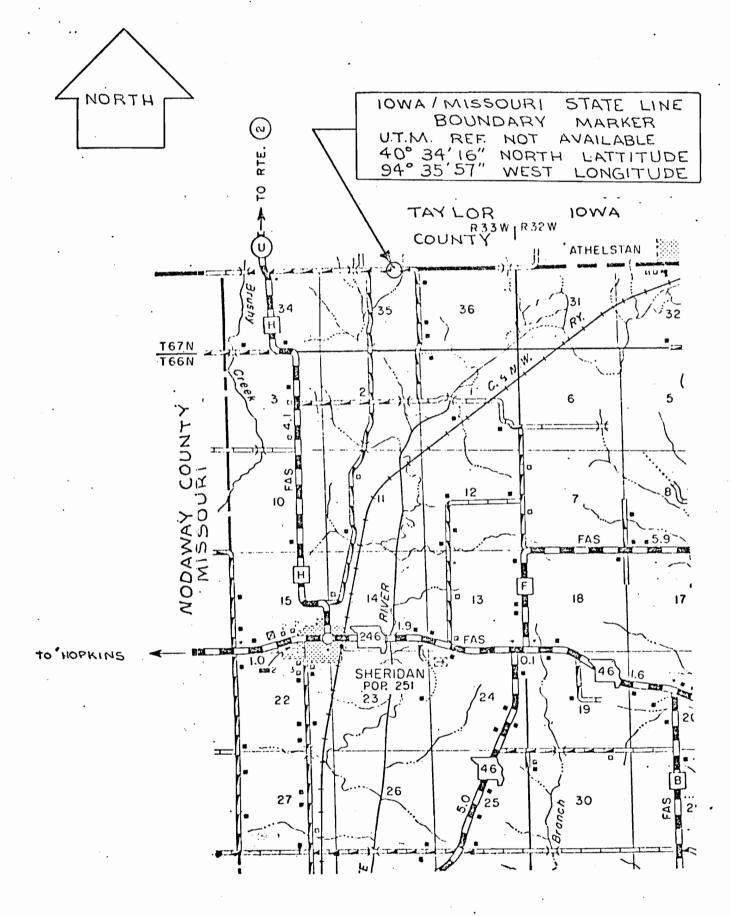
Stevens, Walter B., <u>Centennial History of Missouri 1820-1921</u>. S. J. Clarke Publishing Co., 1921.

United States Supreme Court Reports, Book XII, Vol. 7 Lawyers Cooperative Publishing Co., 1883.

Williams, Walter, The State of Missouri. Press of E.W. Stevens, 1904.

WORTH COUNTY, MISSOURI

SCALE: I INCH - I MILE



-MEC. 1 IN

