	ļ	FILE	COP	1												•	
,				·													
	Form 1 (Dec. 1	-	UNIT			RTMENT ( PARK SE		E INTERIO	R			ę	itate: Mis	ssou	ri.		
			NATION	IAL RE	GISTER	ROFHI	STO	RICPLA	CES			C	OUNTY		7		
			IN	VENTO	RY – N	ΙΟΜΙΝΑ	TION	FORM				┝		<u>ewf oi</u> OR NP	s USE C	DNLY	
			(Type a	all entrie	s — con	nnlete ar	ndica	ble secti	onsi			F	ENTR	Y NUM	BER	DATI	E
	1. NA	ME															
	C	OMMON	Scoti	a Iron	Furna	.ce Sta	lck										
		ND/OR	HISTORIC: Scoti	a Iron	Compa	mar											1
	2. LO					γ											
	CI	ITY OR	TOWN:					burg O		_							
	5	TATE	S <u>ź</u> , N	Ez: No	$SE_{4}^{\perp}$	Secti	lon 1		nshi	<u>p 38</u>	<u> -</u>	Rang	;e_ <b>3</b> W				
			Misso	uri 6	5535			21			awf	ord				05	
	3. CL	ASSIFI	CATION														
N S			CATEGOR (Check One			<u>,</u>	<u>r</u>	ERSHIP	<u>.</u>			s	TATUS		то тн	ESSIBLE	i i
T   0		istrict ite	Stru	ding [] cture 🔏	Public Private Both			lic Acquisi In Process Being Con:				Occupie Unoccu Preserv in p	pied	<u>ن</u> ے		tricted estricted	X D D
υ	PI	RESENT	TUSE (Che	ck One of	More as A	Appropriate	9)								·····		
STRU	C E	gricultu ommerci ducatior ntertain	ial [] nal [] ment []	Govern Industr Militar Museun	ial V		ark rivate eligio cientif		e (			sportat r (Spec			Comme _wit Zzah <u>rest</u>		
Z	the second s	WNERS		فستيرين يتعاصمون فيتع	<u></u> .												
ш	5	TREET	AND NUMB	of Mis			ment	of Co	nser	vati	on	<u></u>				····	
ш						Mile				VAUL	on						
S	ci	TY OR		_						STAT			<i>(</i> - 1 -		ŀ	CODE	Miss
		2005-00 - 100 <u>01. 0</u> 2	J <u>eff</u> e ON OF LE		CRÍPTIC	그는 것이 아파 가지 않는다.				I	Mis	souri	65	101		<u>2h</u>	ssouri
	5,	TREET	Offic AND NUMB	e of Re er:	ecorde	r of I	)eeds	, Craw	ford	Cou	nty	Cour	thous	se			<b>1</b> .
	CI	TYOR	TOWN:	·····				··		STAT	E					CODE	0
			Steel								Mis	souri	65	565		211	Crawf
			IMATE ACF				PERTY	<u>′: 90</u>									Crawford
			F SURVEY:		I ING SU	RVETS					<u>90.00</u>						d
					storic	: Sites		alogue									
			ORY FOR S		ECORDS:		F	ederal	]	State	X	Cour	עזי 🗆	L.	ocal [	]	N Z
	5	TREET	State	Histo ER:	rical	Societ	y of	Misso	uri_							<del></del>	ENTRY NUMBER
		TY OR		r, Hit	t and	Lowry	stre	ets		STAT	<b>F</b> .	0 		•			BER
		IT OR		hio								souri	60	רחפ	╞	21	;
	h		Colum	ora			<u> </u>	<u></u>		L	rus	sour)	<u></u>	EOT	L	<u> </u>	

,-

•

Form 10-300a (Dec. 1968)

#### UNITED STATES DEPARTMENT OF THE INTERIOR NATIONAL PARK SERVICE

# NATIONAL REGISTER OF HISTORIC PLACES

(Continuation Sheet)

INVENTORY - NOMINATION FORM

STATE	
Missouri	
COUNTY	
Crawford	
FOR NPS USE C	NLY
ENTRY NUMBER	DATE

. Ľ

(Number all entries)

## SCOTIA IRON FURNACE STACK

6. Missouri State Historical Survey (state)

1968

.

Missouri State Park Board

P.O. Box 176

1204 Jefferson Building

Jefferson City, Missouri 65101

Code: 24

ł

CONDITION	Excellent 🗍 🕻	Good [7]	Fair 🕅	(Check) Deteriorate		15 🗋 Ü	nexposed [	٦
		(Check One)				(Check		J 
INTEGRITY	Altered [	יט (	naltered 🖸	9	Moved		Original Site	2
It is opera- house (Nr. Nove Prese strue base in the one the the stand Stone Local east Furn east with	Altered L ESENT AND ORIGIN S believed the etion (1870-1 e, a charcoal Robert L. El mber 11, 1968 ently only the ted of native , and approxi- ne base of the base of the base of the base of the stat the food arch", of the ds at the food arch furna- ace is in fait walls are com- in the flood Reservoir.	hat Scot 1880), col 1880), col 1980), col 1980), col 1980), col 1980), col 1980), col 1980), col 1980), col 1980, co	ia Iron cnsiste a cast x 365, ce stac tone bl 0 feet , one o hot bl cnmonly rom the ridge, sently furnac k. tion. . The pool a	Works, d of one ing hous St. Jame k is sta ocks, is high. n the so ast fire called front ( casting north an undeterm e stack. Stone bl base of rea of t	at the he engine h e and a v s, Misson nding. S 35 feet There are uth (from d the fur the "Tuye south) of bed. The d east of ined buil Slag he ocks in the furn	eight of house, a veighing uri. In Stack is wide at e two op nt) side rnace the ere Arch pening, e furnace the sout ace will the sout	its a boiler g house. aterviewe s con- the benings and arough "" "cast- ce stack tructure. ated th and be	ed
west the feet	ore pit, Scot of the furna stack and the wide, and 20 neast side.	ace stac e ore pi	k. Ad t. Ore	ry creek pit is	bed exis 300 feet	sts beta long, 2	reen 200	
	·							
						er He		

-

1

•

.

	Check One or M							_
	Pre-Columbian		16th Centur	у 🗆	18th Centur		20th Century	]
	15th Century		17th Centur	y 🗆	19th Centur	у 🕰		
SPECIE	FIC DATE(S) (If A	pplicable	e and Known)	1870-1	1880			
AREAS	OF SIGNIFICANC	E (Chea	ck One or More as	Appropriat	e)			
	Abor iginal		Education		Political		Urban Planni <b>ng</b>	
	Prehistoric		Engineering		Religion/Phi-		Other (Specify)	
	Historic		Industry	X	losophy		<del></del>	
	Agriculture		Invention		Science			
	Art		Landscape		Sculpture			
	Commerce	X	Architecture		Social/Human-	•		
	Communications		Literature		itarian			
	Conservation		Military		Theater			
			Music		Transportation		···/···	
STATEN	AENT OF SIGNIFI	CANCE	(Include Persona	ges, Dates	, Evonts, Etc.)			
					s important industry in		ing evidence ri.	
	Phelps Cou In its ope of Scotia, were emplo Arts, Octo and theref The furnad supplies r operation, of pig iro	nty. Frativ Miss Oyed b Ober & Ore r Core r Core r Core r Core r Core r Core r Core r Core r Core r	ve years, the souri. Thro by the Scot b, 1874, p. not dependent s located no g possible average c r day. (Ro	he Sco ee hund ia Iron 245.) nt upon ear the a less apacit 11a Her	tia Iron Wo ired of the n Company. The furnation n an abundan e ore, timbe costly and y of the fu rald, Janua	rks was town's ( <u>Mines</u> ce was to wates ant wates er, and more es rnace wa ry 12, 1	, lietals and steam powered r supply. limestone fficient as 20 tons 1871.)	
	miles to 1 the manufa	Leasbu acture In the	rg and the of iron p manufactu	n ship roduct: re of a	otia Furnac oed by rail s. Most of agricultura d Arts, Oct	to St. the Sc l equip:	Louis for otia iron ment and	
			otia Iron W	omico m		-		

ø

SEE INSTRUCT

IONS

9. MAJOR BIBLIOGRAPHICAL REFERENCES					
	Mines	3,	<u>Hissouri</u> . Missou Vol. X, Second Ser ns Printing Co., 1	ies. (Jeffer	rson
	vey ar (Jef	nd [fe	Water Resources, V rson City: Mid-st	ol. XXX,	
I. GEOGRAPHICAL DATA		<u>.</u>			
LATITUDE AND LONGITUDE COORDINATE		lol	LATITUDE AND LON		
DEFINING A RECTANGLE LOCATING THE PROF	PERTY	R	DEFINING THE CENTER OF LESS TH	AN ONE ACRE	
CORNER LATITUDE LONGITUE			LATITUDE	LONGITUD	E
Degrees Minutes Seconds         Degrees Minutes           NW         38°         02'         24'         91°         11'           NE         38°         02'         24''         91°         11'           SE         38°         02'         06''         91°         11'           SW         32°         02''         06''         91°''         11'	55" 38"		Degrees Minutes Seconds 0 , •	Degrees Minutes o ,	Seconds T
LIST ALL STATES AND COUNTIES FOR PROPERTI	ESOVER	RL AF	PPING STATE OR COUNTY B	OUNDARIES	
STATE:	CODE	- C	ουντγ		CODE
STATE:	CODE	- c	OUNTY:		CODE
STATE:	CODE		OUNTY:		CODE
STATE:	CODE	-  <sup>c</sup>	OUNTY:		CODE
1. FORM PREPARED BY	I				.1
NAME AND TITLE: <u>Martha L. Kusiak, Researc</u> Organization Missouri State Park B <u>State Historical Surv</u> Street and NUMBER:	oard <u>ey and</u>	<u>1</u> P	lanning Office	April 16,	1969
P.O. Box 176, 1201 Jeffer	son Bu	1 <b>1</b> ]	ding	······································	CODE
CITY OR TOWN:			Missouri 651.01		24
Jafferson City 12. STATE LIAISON OFFICER CERTIFICATION			NATIONAL REGIST		the construction of the co
As the designated State Liaison Officer for the tional Historic Preservation Act of 1966 (Publ 89-665), I hereby nominate this property for in- in the National Register and certify that it has evaluated according to the criteria and proced forth by the National Park Service. The recom level of significance of this nomination is: National	lic Law clusion s been ures set nmended	11	I hereby certify that this p National Register.  Chiel, Office of Archeolog		
Name			Date		
Joseph Jaeger, Jr.		-	ATTEST:	eri G	
Title _ <u>Director</u> , <u>Missouri State</u>	Park		<i></i>		
Board, and Missouri State Liais Offic	on		Keeper of The	National Register	
Date			Date	·	

.

.

•

L

Form 10-300a (Dec. 1968)

t

.

### UNITED STATES DEPARTMENT OF THE INTERIOR NATIONAL PARK SERVICE

## NATIONAL REGISTER OF HISTORIC PLACES

**INVENTORY - NOMINATION FORM** 

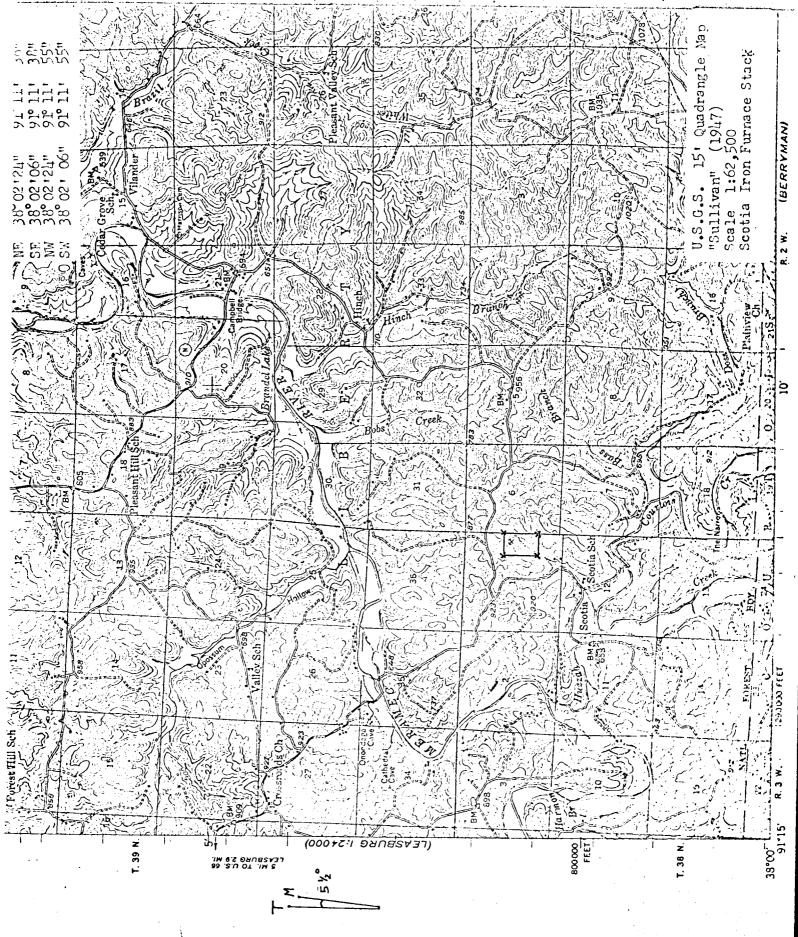
STATE	
Missouri	
OUNTY	
Crawford	
FOR NPS USE C	DNLY
ENTRY NUMBER	DATE

1

	(Continuation Sheet)		
(Number all entries)		<u>. t</u>	
	COMPLA TOON PUPPLACE OF A		
	SCOTIA IRON FURNACE STACK		
9.			
3	3. "Iron Works Outside of St. Louis." Min and Arts, a weekly journal devoted Metallurgy, Manufactures, Technics Chemistry, Fine Arts, and Markets, No. 5. (St. Louis, October 8, 187	to Mine, , Engineering, Vol. II,	
L	. "Scotia Iron Company." Rolla Herald (w 1871.	). January 12,	
Ļ	5. Mr. Robert L. Elgin, Box 365, St. James Former Curator of the James Founda currently partner in R. L. Elgin a Engineers and Surveyors. Intervie Martha L. Kusiak, Missouri State H Survey staff member, on November J	ation, and and Associates, wed by Historical	
•			
	·		
1			

•

14



 $\bigcirc$ 

. . .

CODE DATE 055 FOR NPS USE ONLY Crawford ENTRY NUMBER Missouri S<sup>1</sup>/<sub>4</sub>, NE<sup>1</sup>/<sub>4</sub>; N<sup>1</sup>/<sub>2</sub>, SE<sup>1</sup>/<sub>4</sub>, Section 1 - Township 38N - Range 3W COUNTY STATE 6.3 miles southeast of Leasburg on County Highway H Crawford NATIONAL REGISTER OF HISTORIC PLACES (Type all entries - attach to or enclose with map) UNITED STATES DEPARTMENT OF THE INTERIOR NATIONAL PARK SERVICE U.S.G.S. 15' quadrangle Sullivan 24 Scotia Iron Furnace Stack PROPERTY MAP FORM Scotia Iron Company 1. Property broundaries where required. Latitude and longitude reference. 65535 TO BE INCLUDED ON ALL MAPS A MAP REFERENCE 1:62,500 STREET AND NUM BER: 1947 2. North arrow. AND/OR HISTORIC: 4. REQUIREMENTS CITY OR TOWN: LOCATION COMMON: SOURCE: <sup>|</sup>Form 10-301 (Dec. 1968) STATE: SCALE: ы. С DATE: . NAME ΞS S Ν 0 1 T С N Я T S Э Ν - 1

Form 10-300a (Dec. 1968)

(Number all entries)

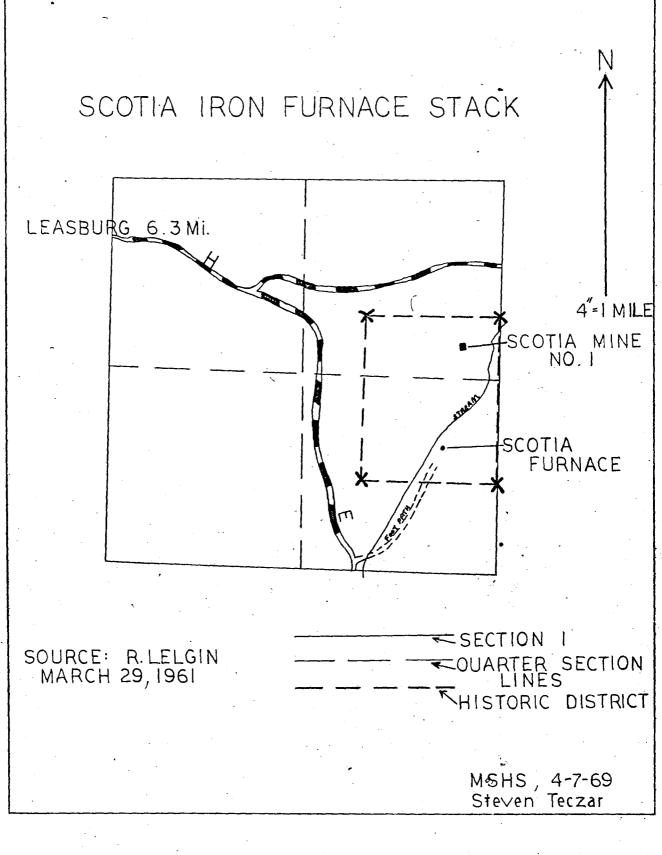
UNITED STATES DEPARTMENT OF THE INTERIOR NATIONAL PARK SERVICE

NATIONAL REGISTER OF HISTORIC PLACES

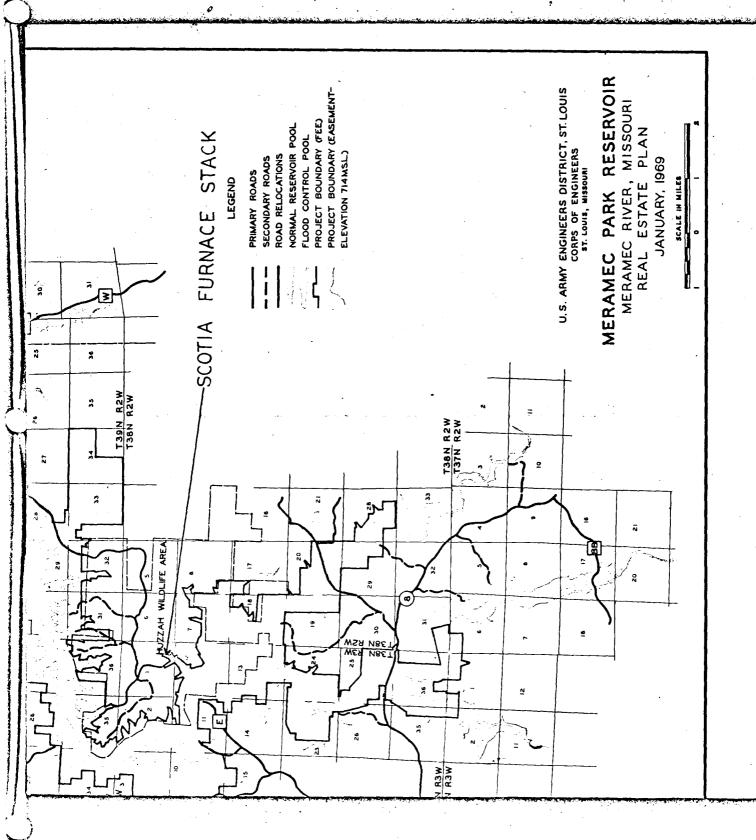
INVENTORY - NOMINATION FORM

(Continuation Sheet)

STATE	
Missouri	
COUNTY	
Crawford	
FOR NPS USE C	DNLY
ENTRY NUMBER	DATE



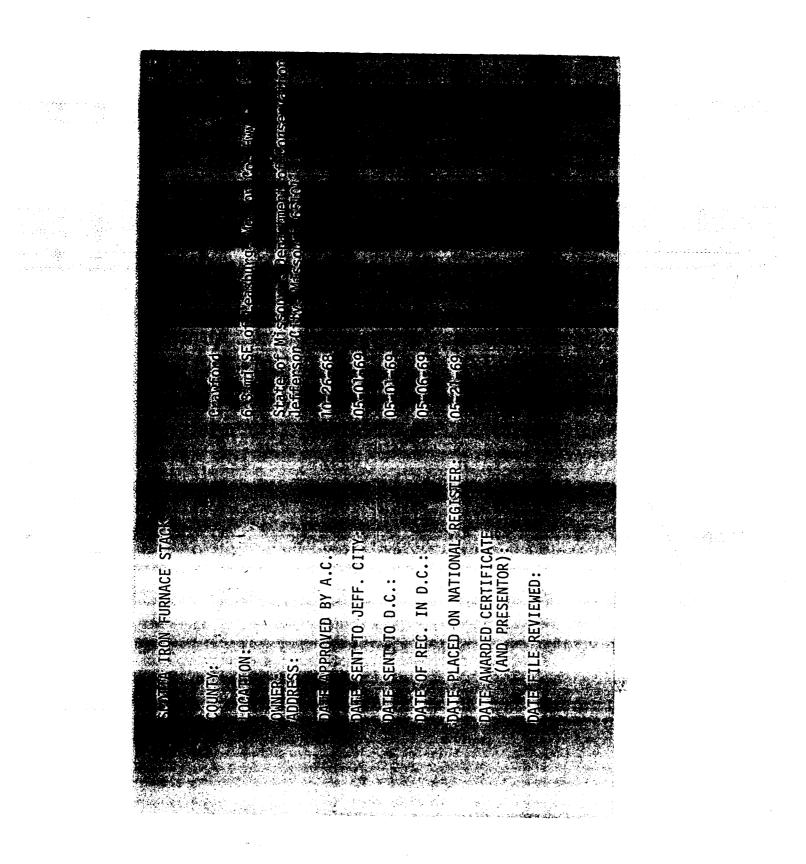
		N S T R U C	T I O N S T I O N S T I O N S T I O N MAKE COMMAC
<ul> <li>TO BE INCLUDED ON ALL MAPS</li> <li>1. Property broundaries where required.</li> <li>2. North arrow.</li> <li>3. Latitude and longitude reference.</li> </ul>	Based on scale drawing by Robert L. Elgin, Lu:1 mile March 29, 1961 Ments	STREET AND NUMBER: STREET AND NUMBER: STATE: MAP REFERENCE STATE: STATE: STATE: STATE: STATE: MAP REFERENCE STATE:	UNITED STATES DEPARTMENT OF THE INTERIOR NATIONAL REGISTER OF HISTORIC PLACES PROPERTY MAP FORM (Type all entries - attach to or enclose with map) (Type all entries - attach to or enclose with map) N: Scotia Iron Furnace Stack R HISTORIC: Scotia Iron Company ION
	Box 365, St. James, Mo. 65559	<u>зе 3</u> г Н соре 055	STATE MISSOUTI COUNTY Crawford FOR NPS USE ONLY ENTRY NUMBER DATE

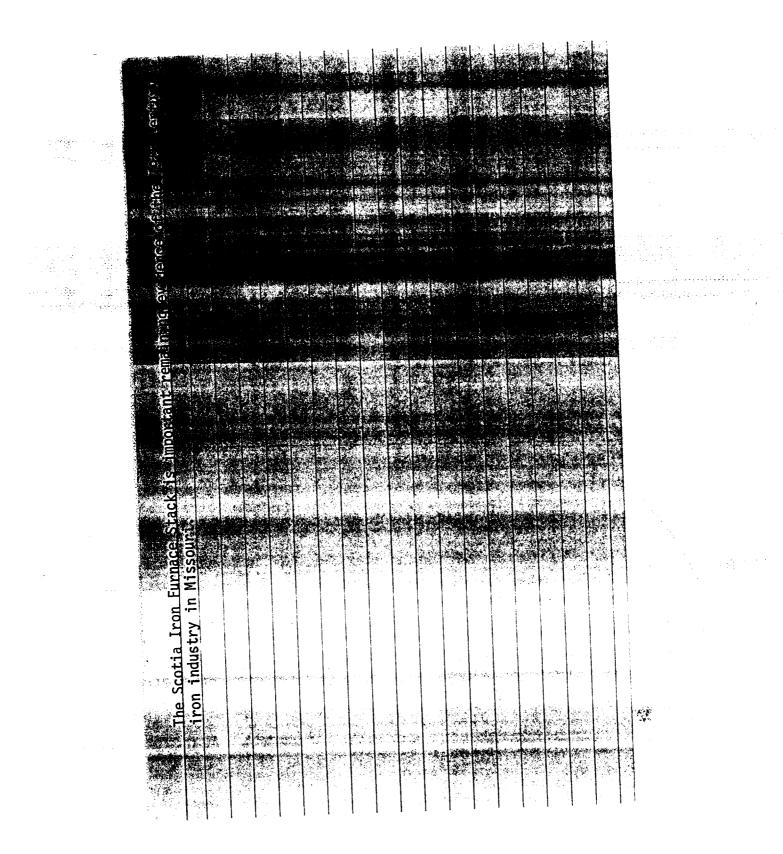


 $\hat{\mathbf{Q}}$ 


From 10-301       UNITED STATES DEFARTMENT OF THE INTERIOR       STATE         NATIONAL PARK SERVICE       NATIONAL PARK SERVICE       MATIONAL PARK SERVICE         NATIONAL REGISTER OF HISTORIC FLACES       Country         RATIONAL PROFERENCE       Sectial Tron Furnace Stack         AND/OR HISTORIC:       Scotial Tron Furnace Stack         AND/OR HISTORIC:       Scotial Tron Company         Street AND NUMBER       Si Miles Southeast of Leasburg on Country Highway H         CITY OR NUMBER       Crawford         Street       MAR         Street       MAR         Street       South of Control         Street       Country         MAR       Crawford         OGS       Sunce         MAR       Street         Street       Country         Street       Country         Street       Country         Street       Country         Street       Country         Street       Street         Str			
NATIONAL REGISTER OF HISTORIC PLACES       County         ROPERTY MAP FORM       FROPERTY MAP FORM         Type all entries - attach to or enclose with map)       Evrary nuveer         (Type all entries - attach to or enclose with map)       Evrary nuveer         (Type all entries - attach to or enclose with map)       Evrary nuveer         (Type all entries - attach to or enclose with map)       Evrary nuveer         (Type all entries - attach to or enclose with map)       Evrary nuveer         (Type all entries - attach to or enclose with map)       Evrary nuveer         (Type all entries - attach to or enclose with map)       Evrary nuveer         (Type all entries - attach to or enclose with map)       Evrary nuveer         (Type all entries - attach to or enclose with map)       Evrary nuveer         (Type all entries - attach to or enclose with map)       Evrary nuveer         (Type all entries - attach to or enclose with map)       Evrary nuveer         (Type all entries - attach to or enclose with map)       Evrary nuveer         (Type all entries - attach to or enclose with map)       Evrary nuveer         (Type all entries - attach to or enclose with map)       Evrary output         (Type all entries - attach to or enclose with map)       Evrary output         (Type all entries - attach to or enclose with map)       Evrary output         (Type all entri	<sup>1</sup> Form 10-301 (Dec. 1968)		state Mioromi
ROPERTY MAP FORM       Crawford         Froperty Map Form       Crawford         Froperty Map Form       (Type all entries - attach to or enclose with map)         I. MAHE       ENTRY NUMBER         I. MAHE       ENTRY NUMBER         Common:       Scotia Iron Furnace Stack         ANP/OR HISTORIC:       Scotia Iron Company         Scotia Iron Furnace Stack       ENTRY NUMBER         ANP/OR HISTORIC:       Scotia Iron Company         Scotia Iron Company       Entres         ANP/OR HISTORIC:       Scotia Iron Company         Construction       Scotia Iron Company         ANP/OR HISTORIC:       Scotia Iron Company         FIT       Scotia Iron Company         Control       Scotia Iron Company         Control       Scotia Iron Company         Control       Scotia Iron Company         Cirv on rown:       Scotia Iron Company         State:       Signatic Scotia Iron Company         State:       MAP REFERENCE         Sounce:       MAP REFERENCE		ATIONAL REGISTER OF HISTORIC PLACES	T.TNOS CTLI
PROPERTY MAP FORM       FOR NPS USE ONL         (Type all entries - attach to or enclose with map)       ENTRY NUMBER         (Type all entries - attach to or enclose with map)       ENTRY NUMBER         (Type all entries - attach to or enclose with map)       ENTRY NUMBER         (Type all entries - attach to or enclose with map)       ENTRY NUMBER         (Type all entries - attach to or enclose with map)       ENTRY NUMBER         (Type all entries - attach to or enclose with map)       ENTRY NUMBER         (Type all entries - social Tron Company       ENTRY NUMBER         (Type all entries - Scotia Tron Company       ENTRY NUMBER         (Type all entries - Scotia Tron Company       ENTRY NUMBER         (Type and the section I       - Township 38N - Range 3M         (Type and the section I       - Township 38N - Range 3M         (Type and the section I       - Township 38N - Range 3M         (Type and the section I       - Township 38N - Range 3M         (Type and the section I       - Township 38N - Range 3M         (Type and the section I       - Township 38N - Range 3M         (Type and the section I       - Township 38N - Range 3M         (Type and the section I       - Township 38N - Range 3M         (Type and the section I       - Township 38N - Range 3M         (Type and the and longitude relevence.       - C			Crawford
(Type all entries - attach to or enclose with map)       ENTER NUMBER         1. NAME       Scotia Iron Furnace Stack         Ecomoni:       Scotia Iron Furnace Stack         AND/OR HISTORIC:       Scotia Iron Furnace Stack         AND/OR HISTORIC:       Scotia Iron Furnace Stack         AND/OR HISTORIC:       Scotia Iron Company         2. LOCATION       Scotia Iron Company         AND/OR HISTORIC:       Scotia Iron Company         AND/OR HISTORIC:       Scotia Iron Company         AND/OR HISTORIC:       Scotia Iron Company         2. LOCATION       Scotia Iron Company         AND/OR TOWN:       Scotia Iron Company         AND/OR TOWN:       Scotia Iron Company         AND REFERENCE       Strate         MAP REFERENCE       Source:         Source:       Missouri 65535         Source:       Janary 1969         Soure:       Janary 1969 <th></th> <th>PROPERTY MAP FORM</th> <th>FOR NPS USE ONLY</th>		PROPERTY MAP FORM	FOR NPS USE ONLY
1. NAME       Scotia Iron Furnace Stack         common:       Scotia Iron Furnace Stack         common:       Scotia Iron Company         ivery on Historic:       Scotia Iron Company         street avp number:       Scotia Iron Company         street avp number:       Sp. NEJ: NJ. SEJ. Section 1 - Township 30N - Range 3W         street avp number:       SJ. NEJ: NJ. Section 1 - Township 30N - Range 3W         city on rown:       SJ. Map Reference         state:       Missouri 65535       SJ.         Map Reference       Sull count i 6535       SJ.         State:       Missouri 65535       SL.         State:       Missouri 7069       State Pla         Scate:       January 1969       State Pla         State:       January 1969       State Pla	s	(Type all entries - attach to or enclose with map)	
conmon:       Scotia Iron Furnace Stack         AND/OR HISTORIC:       Scotia Iron Company         2. LOCATION       Street and number:         STREET AND NUMBER:       S_3, NE4, N3, SE4, Section 1 - Township 38N - Range 3W         cirr on rown:       S_3, NE4, N2, SE4, Section 1 - Township 38N - Range 3W         cirr on rown:       S_3, NE4, N2, SE4, Section 1 - Township 38N - Range 3W         cirr on rown:       S_1 miles southeast of leasburg on County Highway H         starte:       Missouri 6535         21, Crawford       Crawford         Sounce:       Missouri 6535         Sounce:       January 1969         scale:       January 1969         A. REQUIREMENTS       North arow.         1. Property brounderies where required.       2. North arow.         3. Latitude and longitude reference.       2. North arow.	Z T. NAME		-
AND/OR HISTORIC:       Scotia Iron Company         2. LOCATION       STREET AND NUM BER:         STREET AND NUM BER:       SJ, NE4, SE4, Section 1 - Township 38N - Range 3W         cirry on rown:       SJ, MLA SOUTHERS SOUTHEAST OF COUNTY:         Missouri       6/5735         STATE:       County Highway H         STATE:       Crawford         Missouri       6/5735         SOURCE:       Zli         SOURCE:       January 1969         State:       January 1969         At REFERENTS       To BE INCLUED ON ALL MAPS         To BE INCLUED ON ALL MAPS       I. Property broundaries where required.         2. North arrow.       3. Luitude ond longitude reference.	C COMMON:	Scotia Iron Furnace Stack	
<ul> <li>2. LOCATION</li> <li>2. LOCATION</li> <li>STREET AND NUM BER:</li> <li>S.<sup>3</sup>, ME<sup>1</sup>/<sub>4</sub>; M<sup>3</sup>/<sub>2</sub>, SE<sup>1</sup>/<sub>4</sub>, Section 1 - Township 38N - Range 3W</li> <li>cirv or rown:</li> <li>cirv or rown:</li> <li>6, 3 miles southeast of Leasburg on County Highway H</li> <li>cirv or rown:</li> <li>6, 3 miles southeast of Leasburg on County Highway H</li> <li>state:</li> <li>Missouri 6535</li> <li>2<sup>10</sup></li> <li>3<sup>10</sup></li> <li>2<sup>10</sup></li> <li></li></ul>	AND/OR HIS	ORIC	
STREET AND NUM BER: STREET AND NUM BER: STATE: STATE: MAP REFERENCE SOURCE: Meramec Park Reservoir, Meramec River, Missouri Real Estate Pla source: Meramec Park Reservoir, Meramec River, Missouri Real Estate Pla source: Meramec Park Reservoir, Meramec River, Missouri Real Estate Pla scale: Juil mile bare: January 1969 4. REQUIREMENTS To BE INCLUDED ON ALL MAPS 1. Property broundaries where required. 2. North arrow. 3. Latitude and longitude reference.	H 2. LOCATION		
S <sup>±</sup> , NE <sup>±</sup> ; M <sup>±</sup> , SE <sup>±</sup> , Section 1 - Township 38N - Range 3W         CITY OR TOWN:         6, 3 miles southeast of Leasburg on County Highway H         state:       Missouri 65535         AP REFERENCE         SOURCE:         Meramec Park Reservoir, Meramec River, Missouri Real Fatate Pla         source:         Meramec Park Reservoir, Meramec River, Missouri Real Fatate Pla         scale:       January 1969         A. REQUIREMENTS         To be INCLUDED ON ALL MAPS         1. Property brounderies where required.         2. North arrow.         3. Latitude and longitude reference.		ΨΩ ΣΩ	
cirv or rown: 6.3 miles southeast of Leasburg on County Highway H state: Missouri 65535 <u>County</u> MAP REFERENCE Source: Meramec Park Reservoir, Meramec River, Missouri Real Estate Pla scale: January 1969 4. REQUIREMENTS To BE INCLUDED ON ALL MAP 1. Property broundaries where required. 3. Latitude and longitude reference.			nge 3W
6-3 miles southeast of leasburg on County Highway H         STATE:         Nissouri 65535         Source:         MAP REFERENCE         SOURCE:       21       Crawford         MAP REFERENCE       Come county:       Crawford         SOURCE:       21       21       Crawford         SOURCE:       21       21       Crawford         SCALE:       21       10       Crawford         SCALE:       21       11       Crawford         SCALE:       21       11       Crawford         SCALE:       21       11       Crawford         SCALE:       21       11       10         SCALE:       3       January 1969       19         A. REQUIREMENTS       I       Property broundaries where required.         2. North arrow.       3. Latitude and longitude reference.       3. Latitude and longitude reference.			
STATE:       Missouri 65535       Code county:         3. MAP REFERENCE       Source:       Map REFERENCE         Source:       Meramec Park Reservoir, Meramec River, Missouri Real Estate Plase Cale:       January 1969         Scale:       January 1969       A. REQUIREMENTS         I. Property brounderies where required.       2. North arrow.         3. Latitude and longitude reference.       3. Latitude and longitude reference.	В		ay H
Missouri       65535       24       Crawford         3. MAP REFERENCE       Source:       Meramec Fark Reservoir, Meramec River, Missouri Real Estate Plastate         Scale:       January 1969         In Property 1969       In Property broundaries where required.         In Property broundaries where required.       In Property broundaries where required.         J. North arrow.       January 1969	L STATE:	CODE	CO
3. MAP REFERE source: oate: date: date: date: date: 1. Prope 2. North 3. Latitu	S	65535 21	<u>S</u>
SCALE: DATE: DATE: TO BE INCLU 1. Prope 2. North 3. Latitu	Z 3. MAP REFEI	ENCE	
SCALE: DATE: DATE: 4. REQUIREMEN TO BE INCLU 1. Prope 2. North 3. Latitu			
SCALE: DATE: DATE: TO BE INCLU 1. Prope 2. North 3. Latit		Meramec Park Reservoir, Meramec River, Missouri	Real Estate Plan
DATE: 4. REQUIREMEN TO BE INCLU 1. Prope 2. North 3. Latit	L SCALE:	ell:1 mile	
A. REQUIREMENT TO BE INCLU 1. Prope 2. North 3. Latit		January 1969	
<ol> <li>Property broundaries where required.</li> <li>North arrow.</li> <li>Latitude and longitude reference.</li> </ol>			
<ol> <li>North arrow.</li> <li>Latitude and longitude reference.</li> </ol>	1. Pro	erty broundaries where required.	
3. Latitude and longitude reference.	2. Nor	1 grrow.	
	3. Lat	ude and longitude reference.	

SUPPLIES 15ú 8,8





Name of Site: <u>Scotia TRON</u> FURIDCE Stack Site Number <u>24-0555-530</u>. K3W-51-1H Pletographer: <u>2010-161</u> Date of Photo: <u>3/15/61</u> View of Photo: <u>Looking</u> North EAST .. t. Size



Name of Site: Scotia IRON FURNACE STACK Site Number 24-055-738n-R3W-SI-IH Pholographer: ROBERT ElGIN Date of Photo: CA. 1959 View of Photo: LOOKING EAST - SIDE VIEW Neg. Size 3x5- STEVE BLOCH REPRIMI

