

Survey No.:	e-rs106-00	3	Survey Name(s	s):	Registr	y Squ	are 106					
County:	Jackson	City:	Kansas City	□ V	icinity		Zip Co	de 6	4110			
Address:	1112	E	44th			St	,	O	wnership:	Pri	vate	Public
Historic Na	me:				Prese	ent Na	me:					
UTM: Z	ione: 15 E:		N:	Tov	vnship/	/Rang	e/Sectio	ction: Twn: 49 Rng: 33 Sec: 28				
Historic Use	e (if known):	single f	amily dwelling	ly dwelling Current Use: si					ngle family	dwelling		
Legal Descr	ip: West 29.25 F	eet of Lot 12	2 & 13 Block 1, W	ightman	& Hende	erson's	Γroost Αν	enue Ado	dition			
ARCHITE	ECTURAL I	NFORN	MATION (Further	r descri	iption	of featur	res and	l resoruces o	n contin	ıatioı	n page)
Property Ca	ategory: Build	ing	Chimne	y Place	ment:				Outbuildi	ngs (list	, des	cribe on
	and/or Vernac		north gal	ole end					continuat	ion shee	t:)	
bungalow		J.	Structur	al: fr	ame							
Plan shape:	rectangular		Exterior		ling:							
No. of Storie			vinyl sid									
No. of Bays	(1st story): 2		Foundat						Changes			
Roof Type:	Basemer			known	Į.			s Date(s)				
end gable	Front Po	-	-					on Date(s):				
Roof Mater	full widt					Moved Date(s): Other Date(s):						
composition			Acreage (rural): Visible from Public Rd									
Composition	Simgle	Visible f	rom P	ublic R	kd ✓			Endange	ered By:			
HISTORI	CAL DATA	(See ac	dditional histor	y and s	ources	of inf	ormation	on co	ntinuation pa	age)		
Constructio	n Date: 1908		Architec	t:			Oı	n Kans	sas City Reg	siter:		
Signifcant I	Oate/Period:											
Areas of Sig	nificance:		Builder:	Builder:					Date: Contributing?			
			G.H. She	rman				Date: Contributing?:				
Original or	Significant Ow	ners:	Develop	er:			O	On National Register?:				
National Re	gister eligible?	: Previo	ous Surveys:				T Da	ıte:		Contrib	outing	g?:
Individually	Eligible						<u> </u>		Multiple Pro			2
District Pote	ential						1 a	ii t Oi i	viuiupie i io	perty		
OTHER:							<u>. </u>					,
Owner Nam	e			Form	ı prep	ared	by (nam	e and	organizatio	n):	Surve	ey Date:
Owner Addr		Bradl	ley Wo	lf, KC	HPO		_	3	3/22/2	2010		
FOR SHPO	USE:									<u> </u>		
Date entered in i	nventory:		Level of Surv	vey				Addition	nal Research Ne	eded?		
			reconna	issance	in	ntensive	;	Yes	☐ No			
National Registe			Other:									
	n listed district											
Name: pending listir	ng eligible	(individuall	y)									
eligible (distr												
not determine												



ADDITIONAL INFORMATION:

D	escription	of Envi	ronment	and	Outbuildings	:
_	Cocription		- OIIIIICIIC	ullu	O acountaine	•

Further Description of important architectural features:

The siding, windows and front porch railing have been altered.

Historic Integrity: Poor

History and Significance:

This is a vernacular bungalow that has had numerous changes and would not be eligible for listing. 1917 Directory: Arthur Cowles

Eligibility Not eligible

Sources of Information:

1917 City Directory

Water Permit(s) #: 37986


Survey No.:	e-rs106-00	4 S	Survey Name(s	s):	Registr	y Squ	are 106					
County:	Jackson	City:	Kansas City	□ V	icinity		Zip Co	de 64	1110			
Address:	1116	E	44th			St		Ov	vnership:	Pri	vate	Public
Historic Na	me:				Prese	nt Na	me:	•				
UTM: Z	Zone: 15 E:		N:	Tov	vnship/	Rang	e/Sectio	n: ′	Twn: 49	Rng: 33	3	Sec:28
Historic Use	e (if known):	single f	amily dwelling			Curi	ent Use	: si	ngle family	dwelling	<u>, </u>	
Legal Descr	ip: East 29.25 Fe	et of West 5	58.5 Feet Lot 12 &	13 Block	k 1, Wigh	tman &	Henderso	on's Troo	st Avenue Add	ition		
ARCHITE	ECTURAL I	NFORN	MATION (Further	r descri	ption	of featur	res and	resoruces o	n contin	uatio	n page)
Property Ca	ategory: Build	ing	Chimney	Place	ment:				Outbuildi	ngs (list	t, des	cribe on
	and/or Vernac		e: north gab	ole end					continuat	ion shee	et:)	
bungalow		J.	Structur	al: fr	ame							
Plan shape:	rectangular		Exterior						1			
No. of Stori			vinyl lap						1			
No. of Bays	(1st story): 2		Foundat						Changes			
Roof Type:	•	Basemen			nown				s Date(s)			
end gable		Front Po	-	ype:					on Date(s)	:		
Roof Mater	ial·	gable end					Moved Date(s): Other Date(s):					
composition			Acreage (rural): Visible from Public Rd ✓						. ,			
composition	Simigic	Visible fi	rom Pi	ublic K	d ✓			Endange	erea By:			
HISTORI	CAL DATA:	(See ac	ditional histor	y and s	ources	of inf	ormation	on co	ntinuation p	age)		
Construction	on Date: 1908		Architec	t:			Oı	n Kans	as City Reg	siter:		
Signifcant I	Date/Period:											
Areas of Sig	gnificance:		Builder:						Data: Contributing?			
			G.H. She	rman				Date: Contributing?:				
Original or	Significant Ov	ners:	Develope	er:				On National Register?:				
National Re	egister eligible?	: Previo	us Surveys:				D:	ite:		Contrib	outin	σ? :
Individually	Eligible		-				<u></u>		Iultiple Pro		, , , , , , ,	5
District Pote	ential						Га	irt or iv	Tulupie Fro	perty		
OTHER:							ı					
Owner Nam	e			Form	ı prepa	ared l	y (nam	e and	organizatio	n):	Surv	ey Date:
Owner Addı	ress		Bradl	ley Wol	f, KC	HPO			,	3/22/	2010	
FOR SHPO	USE:			<u> </u>								
Date entered in i	inventory:		Level of Surv	ey				Addition	al Research Ne	eded?		
			reconna	issance	in	tensive		Yes	☐ No			
National Registe			Other:									
	n listed district											
Name: pending listing	ng eligible	(individually	y)									
eligible (distr												
not determine	ed											



ADDITIONAL INFORMATION:

Water Permit(s) #: 37987	Building Permit(s) #: 23139
Sources of Information: 1917 City Directory	
Eligibility Not eligible	
This is a vernacular bungalow that would not be eligible	for listing. 1917 Directory: Salvatore Randazzo
History and Significance:	for listing 1017 Directory Scienters Bondages
Historic Integrity: Fair	
Further Description of important architectural featur	res:
Description of Environment and Outbuildings:	

	TECTORE.				· · · · · · · · · · · · · · · · · · ·	<u> </u>							
Survey No	o.: e-rs106-00	5	Survey Na	me(s	s): Reg	gistry Squ	iare 1	06					
County:	Jackson	City:	Kansas C	ity	☐ Vicin	nity	Zip	Code	641	10			
Address:	1120	E	44th			S	t		Owr	nership:	P	Private	Public
Historic N	Name:				P	resent Na	ame:						
UTM:	Zone: 15 E:		N:		Towns	hip/Ran	ge/Se	ction: Twn: 49 Rng: 33 Sec: 28					
Historic U	Jse (if known):	single	family dwe	ling	•	Cur	rent	Use:	e: single family dwelling				
Legal Des	scrip: West 29 Feet	of East 88	Feet of Lot 12	& 13	Block 1, W	ightman &	Hende	rson's Tr	roost A	venue Addi	tion		
ARCHIT	TECTURAL I	NFOR	MATION	(Further de	escription	of fe	atures	and re	esoruces	on conti	inuatio	on page)
Property	Category: Build	ing	Chir	nney	Placeme	ent:						-	scribe on
	le and/or Vernac		pe: north	north end gable						continua	tion sh	eet:)	
bungalow				Structural: frame									
Plan shap	e: rectangular			Exterior Cladding:									
No. of Sto	ories: 1				shingles, s								
No. of Ba	ys (1st story): 2				ion Mate			e		Changes			
Roof Typ	e:				t Type:		1			_	ons Date		
end gable				rch Type				Alteration Date(s):Moved Date(s):					
Roof Mat	erial·		full width, enclosed, stone posts Acreage (rural):							Date(s):			
composition			_	(rurai): rom Publ	:- D.1 🗔	1				gered By:	-		
					-					•			
	RICAL DATA:	(See a	additional hi			ces of inf	forma	1					
Construct	tion Date: 1908		Arch	itec	t:			On K	Lansas	s City Re	egsiter:		
Signifcan	t Date/Period:												
Areas of S	Significance:		Buile					Date: Contributing?:				₇ 9.	
				-	rman			On National Register?:					
Original o	or Significant Ow	ners:	Deve	elope	er:			On Pational Register :					
	Register eligible?	: Previ	ous Survey	Surveys:					:		Contr	ibutiı	ng?:
	ally Eligible							Part	of Mı	ıltiple Pr	operty		
District P	otential										0 0 0 0 0 0 0 0 0 0 0		
OTHER	•												
Owner Na	me				Form p	repared	by (n	name a	nd or	ganizati	on):	Surv	vey Date:
Owner Ad	dress			Bradley	Wolf, KO	CHPC)				3/22	/2010	
FOR SHP	O USE:												
Date entered i	in inventory:		Level of		-					Research N			
				onna	issance [intensive	e	<u> </u>	Yes	□ N	0		
National Regi	ster Status in listed district		Other:										
Name:	in fisieu district												
name: pending li	sting eligible	(individua	lly)										
eligible (d	_												
not determ													



ADDITIONAL INFORMATION:

Descript	ion of E	nvironmen	t and	Outbuildi	ngs:

Further Description of important architectural features:

The front porch has been infilled and the siding has been altered.

Historic Integrity: Poor

History and Significance:

This is a vernacular bungalow that has had numerous changes and would not be eligible for listing. 1917 Directory: William Friedberg and Frank E. Morse

Eligibility Not eligible

Sources of Information:

1917 City Directory

Water Permit(s) #: 37988

Survey No.:	e-rs106-00	6 S	Survey Name(s) :]	Registr	y Squ	are 106					
County:	Jackson	City:	Kansas City	\Box \mathbf{V}	icinity		Zip Co	ode	64110			
Address:	1124	E	44th			S	t		Ownership:	Private Public		
Historic Na	me:				Prese	ent Na	ame:					
UTM: Z	Zone: 15 E:		N:	Tov	vnship	/Ran	ge/Sectio	n:	Twn: 49 Rng	:33 Sec: 28		
Historic Use	e (if known):	single fa	amily dwelling			Cur	rent Use	e:	single family dwell	ing		
Legal Descr	rip: West 29 Feet	of East 59 F	Feet of Lot 12 & 13	Block 1	, Wightn	nan & l	Henderson	's Tro	oost Avenue Addition			
ARCHITE	ECTURAL II	NFORM	ATION (Further	r descri	iption	of featu	res a	and resoruces on con	tinuation page)		
Property Ca	ategory: Build	ing	Chimney	Place	ment:				Outbuildings (list, describe on		
	and/or Vernac		e: north end	gable					continuation sl	neet:)		
bungalow		JF	Structur	al: fr	ame							
Plan shape:	rectangular		Exterior	Cladd	ing:							
No. of Stori			asbestos									
No. of Bays	(1st story): 2		Foundati	ion Ma	aterial	: lim	estone		Changes			
Roof Type:			Basemen			knowi	n		Additions Date			
end gable	Front Po	•	-				Alteration Date	` '				
	full width			stone	posts		Moved Date(s):					
Roof Mater		Acreage (rural):					Other Date(s):					
composition	shingle		Visible f	rom Pu	ublic R	kd ✓]		Endangered By	γ :		
HISTORI	CAL DATA:	(See ad	lditional history	and so	ources	of inf	formatio	n on	continuation page)			
Constructio	n Date: 1908		Architec	t:			O	n Ka	ansas City Regsiter:	;		
Signifcant I	Date/Period:											
Areas of Sig	gnificance:		Builder:									
			G.H. She	rman				ate:		ibuting?:		
Original or	Significant Ow	ners:	Develope	er:			O 1	On National Register?:				
National Re	gister eligible?	: Previo	us Surveys:					ate:	Cont	ributing?:		
Individually			·				-					
District Pote	ential						Pa	art o	of Multiple Property	7		
OTHER:												
Owner Nam	e			Form	ı prep	ared	by (nam	ie ar	nd organization):	Survey Date:		
Owner Addı	ress			Bradl	ey Wo	lf, KO	CHPO		_	3/22/2010		
FOR SHPO	USE:											
Date entered in i	inventory:		Level of Surv	ey				Addi	tional Research Needed?			
			reconnai	issance	ir	ntensiv	e [Y	es No			
National Registe			Other:									
	n listed district											
Name: pending listing	ag aligikla	(individually	w)									
eligible (distr	_		y)									
not determine												



ADDITIONAL INFORMATION:

Description of	Environment a	and Outbuildings:
----------------	---------------	-------------------

Further Description of important architectural features:

The windows, front door, and siding has been altered.

Historic Integrity: Fair

History and Significance:

This is a vernacular bungalow that has had numerous changes and would not be eligible for listing. 1917 Directory: Peri Bragio

Eligibility Not eligible

Sources of Information:

1917 City Directory

Water Permit(s) #: 37989

Survey No.:	e-rs106-00	7 8	Survey Name(s	s):	Registry	Squa	re 106					
County:	Jackson	City:	Kansas City	□ V	icinity		Zip Code	e 64110				
Address:	1128	E	44th			St		Ownership: P	rivate Public			
Historic Na	me:				Presen	t Naı	me:					
UTM: Z	ione: 15 E:		N:	Tov	vnship/F	Range	e/Section:	ction: Twn: 49 Rng: 33 Sec: 28				
Historic Use	e (if known):	single f	amily dwelling			Curr	ent Use:	single family dwellin	ig			
Legal Descr	ip: East 30 Feet of	of Lots 12 &	t 13 Block 1, Wigh	tman & l	Henderson	's Troc	st Avenue A	Addition				
ARCHITE	ECTURAL I	NFORN	MATION (Further	r descrip	tion o	of features	and resoruces on conti	nuation page)			
Property Ca	ategory: Build	ing	Chimney	Place	ment:			Outbuildings (lis	st, describe on			
	and/or Vernac		north gal	ole end				continuation she	eet:)			
bungalow			Structur	al: fr	ame							
Plan shape:	rectangular		Exterior									
No. of Stori			wood lap	siding	, shingle	es in g	gable ends					
	(1st story): 2		Foundat	ion Ma	aterial:	limes	stone	Changes				
Roof Type:	•	Basemer			own		Additions Date(s					
end gable		Front Po	-	-			Alteration Date(s):					
Roof Mater	 ial·	full widtl			one p	osts	Moved Date(s): Other Date(s):					
composition		Acreage										
_	-	Visible f	rom Pi	ublic Ka	l 📙		Endangered By:					
HISTORI	CAL DATA:	(See ac	dditional histor	y and s	ources o	f info	rmation o	n continuation page)				
Constructio	n Date: 1908		Architec	t:			On I	Kansas City Regsiter:				
Signifcant I	Oate/Period:											
Areas of Sig	nificance:		Builder:					Date: Contributing?:				
			G.H. She	rman				8				
Original or	Significant Ov	ners:	Develope	er:			On I	On National Register?:				
National Re	gister eligible?	: Previo	ous Surveys:				— Date	e Contri	ibuting?:			
☐ Individually	Eligible						+	of Multiple Property	- Sumg.			
District Pote	ential						Part	of Multiple Property				
OTHER:												
Owner Nam	e			Form	prepa	red b	y (name a	and organization):	Survey Date:			
Owner Addr	ess		Bradl	ey Wolf	, KCI	HPO		3/22/2010				
FOR SHPO	USE:											
Date entered in i	nventory:		Level of Surv	/ey			Ad	ditional Research Needed?				
			reconna	issance	inte	ensive		Yes No				
National Registe	r Status n listed district		Other:									
listed in in Name:	ii iisteu uistrict											
pending listir	ng eligible	(individuall	y)									
eligible (distr	rict) not eligi											
not determine	ed											



ADDITIONAL INFORMATION:

Sources of Information: 1917 City Directory

Water Permit(s) #: 37990

Description of Environment and Outbuildings:
Further Description of important architectural features:
Historic Integrity: Good
History and Significance:
This is a vernacular bungalow that is a good example of the property type, but would not be eligible for individual listing. 1917 Directory: Cora B. Krug
Eligibility Not eligible

Building Permit(s) #:

23139

	I DOT CITE		J I O	1110 11	1 7 221	120		1 0141	_				
Survey No.	: e-rs106-00	8	Surve	y Name(s	s):	Regist	ry Squ	are 106					
County:	Jackson	City:	Kan	sas City	□ V	icinity	y	Zip Co	de 64	4110			
Address:	1200	E	44t	h			St	t	Ownership:				
Historic Na	me:					Pres	ent Na	ame:	I				
UTM: 2	Zone: 15 E:		N:		Toy	l vnship	/Rang	ge/Sectio	n:	Twn: 49	Rng: 3	33	Sec:28
		-i1-			101	1101111							
	e (if known):			dwelling	. 0			rent Use		ngle family	aweiiin	ıg	
Legal Desc	rip: West 71 Feet	of Lots 10	0 & 11 B	lock 2, Wigh	ntman &	Hender	son's Tr	oost Aven	ie Addit	ion			
ARCHITI	ECTURAL I	NFOR	RMAT	CION (Furthe	r descr	ription	of featu	res and	resoruces o	on conti	nuatio	on page)
Property C	ategory: Build	ing		Chimney	Place	ment:	:						scribe on
Arch. Style	and/or Vernac	ular Ty	pe:	center rid						continua	tion she	eet:)	
bungalow				Structur						_			
	: rectangular			Exterior wood shi		ling:							
No. of Stor				Foundat		aterial	l• lime	estone		Changes			
<u> </u>	s (1st story): 2			Basemen						_ ~	ns Date(s	s):	
Roof Type:		Front Po						Alterati	on Date(s	s):			
end gable		full width	-	-			Moved Date(s):						
Roof Mater		Acreage (rural):						Other D	Pate(s):				
composition shingle Visible from Public Rd Endangered By:													
HISTORI	CAL DATA	(See	additio	nal history	y and s	ources	of inf	ormation	on co	ntinuation p	age)		
Construction	on Date: 1903			Architec	t:			Oı	1 Kans	sas City Re	gsiter:		
Signifcant 1	Date/Period:												
Areas of Si	gnificance:			Builder:				D.	ıte:		Contrib	uitina	.9.
										onal Registe		utilig	<u>;••</u>
Original or 	Significant Ow	mers:		Develope						2108-50			
				Surety Ti	ust Co).							
	egister eligible?	: Prev	ious St	ırveys:				Da	ite:		Contri	ibutir	ıg?:
Individually	_							Pa	rt of N	Aultiple Pr	operty		
District Pot	ential												
OTHER:													
Owner Nam								•	e and	organizatio	n):		vey Date:
Owner Add	ress				Bradl	ley Wo	olf, KC	CHPO				3/22	/2010
FOR SHPO													
Date entered in	inventory:		L	Level of Surv	-	□ i	ntensive		Addition Yes	al Research No			
National Regist	er Status		(Other:									
	in listed district												
Name:													
pending listi eligible (dist	_	(individua	ally)										
not determin													



ADDITIONAL INFORMATION:

Descrip	tion of	Environ	ment and	Outbui	ldings:
- CDCIIP	CIOII OI		michie wiiw	O a co a i	

Further Description of important architectural features:

The front porch has been enclosed and the widow openings on the west elevation have been covered or reduced in size.

Historic Integrity: Fair

History and Significance:

This is a vernacular bungalow that has had numerous changes and would not be eligible for listing. 1917 Directory: Henry D. Miner


Eligibility Not eligible

Sources of Information:

1917 City Directory

Water Permit(s) #: 23741

Survey No.:	e-rs106-00	9 S 1	urvey Name(s	s):	Registr	y Squ	are 106					
County:	Jackson	City:	Kansas City	□ V	icinity		Zip Coo	de 64	110			
Address:	1204	E	44th			St		Ow	nership:	P	rivate	Public
Historic Na	me:				Prese	nt Na	me:					
UTM: Z	Zone: 15 E:		N:	Tov	vnship/	Rang	e/Section	n: T	Twn: 49	Rng: 3	33	Sec:28
Historic Use	e (if known):	single fa	mily dwelling			Curi	rent Use:	sir	gle family	dwellin	ıg	
Legal Descr	rip: West 35 Feet	of East 80.5	Feet of Lot 10 & 1	l 1 Block	2, Wight	tman &	Henderson	ı's Troos	t Avenue Ado	lition		
ARCHITE	ECTURAL I	NFORM	IATION (Further	r descri	ption	of feature	es and	resoruces (on conti	nuatio	n page)
Property Ca	ategory: Build	ing	Chimney	Place	ment:				Outbuild			scribe on
	and/or Vernac		center rid	lge					continua	tion she	eet:)	
bungalow		J F -	Structur	al: fr	ame							
Plan shape:	rectangular		Exterior	Cladd	ling:				1			
No. of Stori			stucco									
	(1st story): 2		Foundat	ion Ma	aterial:	lime	estone		Changes			
Roof Type:			Basemen			ement	•		_	ns Date(s		
end gable			Front Po	-	-			Alteration Date(s): Moved Date(s):				
Roof Mater	ial·		full width, gable roof, stucco posts					Other Date(s):				
composition	Acreage			1 0				. ,				
_	Visible f	rom Pi	ublic K	a 🗸			Engang	ered By:				
HISTORI	CAL DATA:	(See add	ditional history	y and s	ources	of inf	ormation	on cor	tinuation p	age)		
Constructio	n Date: 1904		Architec	Architect:				Kansa	as City Re	gsiter:		
Signifcant I	Date/Period:											
Areas of Sig	gnificance:		Builder:				Des	to.		Cantrib	utina	9.
				│				Date: Contributing?: On National Register?:				
Original or	Significant Ow	ners:	_	Developer:				On National Register:				
			Surety Tr	Surety Trust Co.								
National Re	gister eligible?	: Previou	ıs Surveys:				Dat	te:		Contri	ibutin	ıg?:
☐ Individually	Eligible						Par	rt of M	lultiple Pr			<u>U</u>
District Pote	ential						1 41	01 101	turupie I I	ореге		
OTHER:												
Owner Nam	e			Form	prepa	ared l	by (name	and o	rganizatio	n):	Surv	ey Date:
Owner Addı	ress			Bradl	ey Wol	f, KC	HPO				3/22/	2010
FOR SHPO	USE:											
Date entered in i	inventory:		Level of Surv	-			_	_	l Research No			
			reconna	issance	in	tensive		Yes	□ No)		
National Registe	r Status n listed district		Other:									
	ii iistea aistrict											
Name: pending listing	ng eligible	individually)									
eligible (distr		•										
not determine												



ADDITIONAL INFORMATION:

Descrip	tion of	Environ	ment and	Outbui	ldings:
- CDCIIP	CIOII OI		michie wiiw	O a co a i	

Further Description of important architectural features:

This bungalow has an usual porch with stucco columns on brick bases. The original windows have been replaced with 1/1 double hung vinyl windows.

Historic Integrity: Excellent

History and Significance:

This is a vernacular bungalow that is a good example of the property type, but would not be eligible for individual listing.1917 Directory: William Till

Eligibility Not eligible

Sources of Information:

1917 City Directory

Water Permit(s) #: 24265

	12010Iui				, ,	110		- 01							
Survey No	.: e-rs106-02	1	Surve	y Name(s	s):	Regist	ry Squ	uare 10)6						
County:	Jackson	City:	Kan	sas City	□ V	icinity	7	Zip	Code	6411	0				
Address:	1116	E	45t	th			S	t		Owne	ership:	✓ P	rivate	Publi	ic
Historic N	ame:					Prese	ent Na	ame:							
UTM:	Zone: 15 E:		N:		Tov	unship	/Ran	ge/Sec	tion:	Tw	n: 49	Rng: 3	33	Sec: 28	
Historic U	se (if known):	single	e family	dwelling			Cur	rent U	Jse:	singl	e family	dwellin	ıσ		
	erip: East 37 Feet				Block 1,	Llewelly					•		· B		
.,	-														
ARCHIT	ECTURAL I	NFOE	<u>KMA'I</u>	`				of fea	tures			on conti			
	Category: Build			Chimney Placement:					Outbuildings (list, describe on continuation sheet:)						
•	e and/or Vernac	ular T	ype:	center rid	_					continuation sneet:)					
American I	•			Structural: frame											
	e: rectangular			Exterior Cladding: asbestos shingle											
No. of Stor				Foundati			• lim	estone			Changes	2			
No. of Bay	s (1st story): 2										0	ons Date(s):		1915
Roof Type	:				asement Type: unknown ront Porch Type:						_ Alterat	tion Date(s):		1915
hipped				two story, full width, gable roof					Moved Date(s):						
Roof Material:				Acreage							Other 1	Date(s):			
composition shingle				Visible fi			Rd ✓]			Endan	gered By:			
HISTOR	ICAL DATA	(See	additio	nal history	v and s	sources	of inf	format	ion or	ı contii	nuation	nage)			
Constructi	ion Date: 1903, (1	Architec							City Re				
Signifcant	Date/Period:	-													
	ignificance:			Builder:										_	
									Date:			Contrib	uting	<u>;?:</u>	
Original or	r Significant Ov	vners:		Developer:					On National Register?:						
				Lucius N	. Brow	vn									
National R	Register eligible?	: Prev	vious Su	ırvevs:					Date:			Contr	ihutir	na?•	
Individual	-			·				t			I D		ibutii	ıg	
District Po	tential								Part (of Mul	tiple Pı	roperty			
OTHER:								1							
Owner Nan	ne				Forn	n pren	ared	by (na	ame a	nd org	anizati	on):	Surv	ey Date:	
Owner Add						ley Wo		•			,	011)1		/2010	
							,								
FOR SHPC) USE:														
Date entered in			I	Level of Surv	ey				Add	litional R	esearch N	Veeded?			
				reconna	-	i	ntensiv	e	<u> </u>	Yes	■ N	o			
National Regis	ter Status		C	Other:											
listed	in listed district														
Name:															
pending list	_	(individu ible	ally)												
not determi		-10													



ADDITIONAL INFORMATION:

Descript	ion of E	nvironmen	t and	Outbuildi	ngs:

Further Description of important architectural features:

The builder, Lucius Brown, built four 1 1/2 story houses from 1114 to 1118 E. 45th in 1903. This one was remodeled in 1915 to add a second story.

Historic Integrity: Poor

History and Significance:

This is a vernacular house that has had numerous changes and would not be eligible for listing. 1917 Directory: Austin C. Andrews and Katherine c. Robinson; [BP: February 11, 1915: Remodel 1 story frame into 2 stories; Owner: R.S. Haislip]

Eligibility Not eligible

Sources of Information:

1917 City Directory

Water Permit(s) #: 22893 Building Permit(s) #: 57881

ARCHITECTURA	L/HIST	ORIC INV	VENTO	RY F	ORM	Su	rvey No	o.: e-rs	106-022	
Survey No.: e-rs106-02	2 S ı	urvey Name(s):	Regis	try Squar	e 106					
County: Jackson	City:	Kansas City	Vicinit	y Z	Zip Code	64110				
Address: 1118	E	45th		St		Ownersh	ip:	Private	Public	c
Historic Name:			Pres	sent Nam	ie:					
UTM: Zone: 15 E:		N:	Townshi	p/Range/	Section:	Twn:	19 R	ng: 33	Sec:28	
Historic Use (if known):	single fa	mily dwelling		Curre	nt Use:	duplex				
Legal Descrip: West 36 Feet	of East 72.5	Feet of Lots 14 & 15	5 Block 1, Llo	ewellyn Pla	ce Amended	Plat				
ARCHITECTURAL II	NFORM	IATION (Fu	ırther desc	ription of	features a	and resoru	ces on c	continuation	on page)	
Property Category: Build	ing	Chimney I	Placement	:				gs (list, de	scribe on	
Arch. Style and/or Vernac		center ridge	center ridge					n sheet:)		
Prairie	• •	Structural	: frame							
Plan shape: rectangular		Exterior C								
No. of Stories: 2		asbestos sh								
No. of Bays (1st story): 2		Foundation			one	Cha	_			
Roof Type:		Basement		ıknown			lditions 1			1923
hipped		Front Porc				l –	teration l			1923
Roof Material:		2-story, ful		pped roof	t, wood po		oved Dat her Date	` '		
composition shingle	Acreage (r		D.1. 🗆			ner Date dangere				
		Visible fro	m Public	Ka 🗀		E	luangere	u by.		
HISTORICAL DATA:	(See add	ditional history a	and source	s of infor	mation on	continuat	ion pag	e)		
Construction Date: 1903, (alt 1923)	Architect:			On K	ansas Cit	Regsit	ter:		
Signifcant Date/Period: 19	23									
Areas of Significance:		Builder:			Date:		Cor	. tuibtin a	-9.	
								ntributing	<u>; • • </u>	
Original or Significant Ow	ners:	Developer	•		Oli Na	ational Re	gister	•		
		Lucius N. I	Brown							
National Register eligible?	: Previou	ıs Surveys:			Date:		C	ontributir	1g?:	
Individually Eligible						of Multipl			-8	
District Potential					Tare	n Mulupi	стторс	ii ty		
OTHER:										
Owner Name		I	Form pre	pared by	(name a	nd organi	zation):	Surv	ey Date:	
Owner Address		I	Bradley W	olf, KCH	PO			3/22	/2010	
FOR SHPO USE:								I I		
Date entered in inventory:		Level of Survey	_		Addi	itional Resea	rch Neede	ed?		
		reconnaiss	ance	intensive	_ Y	les [No			
National Register Status listed in listed district		Other:								
Name: pending listing eligible	(individually))								
eligible (district) not eligi	-									
not determined										



ADDITIONAL INFORMATION:

Descrip	tion of	Environ	ment and	Outbui	ldings:
- CDCIIP	CIOII OI		michie wiiw	O a co a i	

Further Description of important architectural features:

The builder, Lucius Brown, built four 1 1/2 story houses from 1114 to 1118 E. 45th in 1903. This one was remodeled in 1923 to a two story Prairie duplex. The front doors, windows and siding on the house have been altered from the original stucco on the second story and wood lap on the 1st story to asbestos shingle siding.

Historic Integrity: Poor

History and Significance:

This is a prairie style duplex that has had numerous changes and would not be eligible for listing. 1917 Directory: William E. Smith

Eligibility Not eligible

Sources of Information:

1917 City Directory

Water Permit(s) #: 22890

	I DOT CIWI				. ,	120								
Survey No.	.: e-rs106-02	3	Surve	y Name(s	s):	Registi	ry Squ	are 10	06					
County:	Jackson	City:	Kan	sas City	\square V	icinity	,	Zip	Code	641	10			
Address:	1120	E	45t	h			St	t		Own	ership:	✓ I	Private	Public
Historic Na	ame:					Prese	ent Na	ame:						
UTM:	Zone: 15 E:		N:		Tov	wnship	/Rang	ge/Sec	tion:	Tv	vn: 49	Rng:	33	Sec:28
Historic Us	se (if known):	single	e family	dwelling			Cur	rent U	Jse:	sing	le famil	y dwelli	ng	
Legal Desc	erip: East 36.5 Fee	t Lots 14	& 15 Blo	ock 1, Llewel	llyn Plac	ce Ameno	ded Pla	t						
ARCHIT	ECTURAL I	NFOF	RMAT	ION (Further	r descr	iption	of fea	atures	and re	esoruces	on cont	inuatio	on page)
Property C	Category: Build	ing		Chimney	Place	ement:								scribe on
	e and/or Vernac		ype:	center ridge						'	continu	ation sh	eet:)	
cottage			•	Structural: frame										
Plan shape	: rectangular			Exterior Cladding:										
No. of Stor				asbestos										
No. of Bay	s (1st story): 2						l: limestone Changes							
Roof Type				Basemen			knowr	n		[_	ons Date		
gable and					rch Ty		_					tion Date	(s):	
Roof Material:				full width, hipped roof, stone posts				Moved Date(s): Other Date(s):						
composition shingle				Acreage						[
composition sningle				Visible fi	rom P	ublic F	₹d 🔽				Endan	gered By	:	
HISTOR	ICAL DATA:	(See	additio	nal history	and s	ources	of inf	format	tion or	n cont	inuation	page)		
Constructi	on Date: 1903			Architec	t:				On K	ansas	City R	egsiter:		
Signifcant	Date/Period:													
Areas of Si	ignificance:			Builder:					Date:			Contri	hutina	·9·
									Date: Contributing?: On National Register?:					
Original or	r Significant Ow	ners:		Developer:					On National Register::					
				Lucius N. Brown										
National R	egister eligible?	: Prev	ious Su	ırveys:					Date:			Conti	ributir	1g?:
	ly Eligible							t			ıltinle D			-8**
District Po	tential								Part (or Mru	nupie P	roperty		
OTHER:														
Owner Nan	ne				Form	n prep	ared	by (na	ame a	nd or	ganizati	ion):	Surv	vey Date:
Owner Add	lress				Bradl	ley Wo	olf, KC	СНРО					3/22	/2010
FOR SHPC	USE:													
Date entered in	inventory:		I	Level of Surv	rey				Add	litional	Research l	Needed?		
				reconnai	issance	iı	ntensive	е	_ Y	Yes	□ N	No .		
National Regist			C	Other:										
	in listed district													
Name:	ing Staikt	(individ-	ally)											
pending list eligible (dis	_	(individu ble	arry)											
not determined														



ADDITIONAL INFORMATION:

Further Description of important architectural features:

The original wood lap siding has been covered The builder, Lucius Brown, built four 1 1/2 story houses from 1114 to 1118 E. 45th in 1903. This is the only one that remains in its original 1 1/2 story configuration.

Historic Integrity: Good

History and Significance:

This is a vernacular bungalow that is a good example of the property type, but would not be eligible for individual listing. 1917 Directory: William R. Hunt

Eligibility Not eligible

Sources of Information:

1917 City Directory

Water Permit(s) #: 22891

Survey No.:	e-rs106-02	4 S	urvey Name(s	s):	Registry	Squa	are 106					
County:	Jackson	City:	Kansas City	□ V	icinity		Zip Co	de 64	110			
Address:	1209	E	45th			St		Ow	nership:	✓ Pı	rivate	Public
Historic Na	me:				Presen	ıt Na	me:					
UTM: Z	Zone: 15 E:		N:	Tov	vnship/I	Rang	e/Section	n: T	Twn: 49	Rng: 3	3	Sec:28
Historic Use	e (if known):	single fa	mily dwelling			Curr	ent Use:	sir	gle family	dwellin	g	
Legal Descr	rip: East 30 Feet I	ots 1 & 2 B	lock 2, Llewellyn	Annex	•							
ARCHITE	ECTURAL I	NFORM	IATION (Further	r descrip	otion	of feature	es and	resoruces o	n conti	nuatio	n page)
Property Ca	ategory: Build	ing	Chimney						Outbuild			
	and/or Vernac		n/a						continuat	tion she	et:)	
vernacular g		- JP	Structur	al: fr	ame				1			
Plan shape:			Exterior	Cladd	ling:				1			
No. of Stori			asbestos	shingle	e							
	(1st story): 2		Foundat	ion Ma	aterial:	lime	stone		Changes			
Roof Type:	(-2121-3)1		Basemen			nown			1	ns Date(s		
gable end			Front Po	rch Ty	ype:					on Date(s	s):	
Roof Mater	stoop						Moved Date(s): Other Date(s):					
composition	Acreage											
composition	Visible f	rom Pı	ublic Ro	i 🗸			Endang	ered By:				
HISTORI	CAL DATA:	(See ad	ditional history	y and s	ources o	of info	ormation	on cor	itinuation p	age)		
Constructio	on Date: 1908		Architec	t:			On	Kansa	as City Re	gsiter:		
Signifcant I	Date/Period:											
Areas of Sig	gnificance:		Builder:							~		9
			Wilford I	Wilford B. Stiers				Date: Contributing?:				
Original or	Significant Ow	ners:	Develope	Developer:				On National Register?:				
National Re	gister eligible?	: Previou	us Surveys:				Dat	te:		Contri	butin	g?:
Individually	Eligible								lultiple Pro			8**
District Pote	ential						1 al	t OI W	iuiupie i i	oper ty		
OTHER:							•					
Owner Nam	e			Form	n prepa	red t	y (name	and o	rganizatio	n):	Surv	ey Date:
Owner Addı		Bradl	ey Wolf	f, KC	HPO				3/22/	2010		
FOR SHPO	USE:										<u>I</u>	
Date entered in i	inventory:		Level of Surv	ey	_		_	dditiona	l Research Ne			
			reconna	issance	inte	ensive		Yes	☐ No			
National Registe			Other:									
	n listed district											
Name: pending listing	ng eligible	(individually)									
eligible (distr		•										
not determined												



ADDITIONAL INFORMATION:

Sources of Information:

Water Permit(s) #: 38137

Description of Environment and Outbuildings:
Further Description of important architectural features:
The siding, doors and windows have been replaced on this house.
Historic Integrity: Poor
History and Significance:
This is a vernacular house has had numerous changes and would not be eligible for listing. 1 of 4 houses on permit; 1917 Directory: Milton Keever
Eligibility Not eligible

Building Permit(s) #:

23032

Survey No.:	e-rs106-02	5	Survey Name(s	s):	Registry S	quare	e 106				
County:	Jackson	City:	Kansas City	□ V	icinity	7	Zip Code	64110			
Address:	1317	E	45th			St		Ownership: 🗸	Private Public		
Historic Nar	ne:				Present	Nam	e:				
UTM: Z	one: 15 E:		N:	Tov	vnship/Ra	nge/	Section:	Twn: 49 Rng:	33 Sec: 28		
Historic Use	(if known):	multifa	mily dwelling	•	С	urrei	nt Use:	multifamily dwellin	g		
Legal Descri	ip: East 1/2 Lot 2	4 Block 3,	Llewellyn Annex								
ARCHITE	CTURAL I	NFORM	MATION (Furthe	r descripti	on of	features	and resoruces on cont	tinuation page)		
Property Ca	tegory: Build	ing	Chimne					Outbuildings (l	list, describe on		
	and/or Vernac		unknown	ı				continuation sh	ieet:)		
colonnaded a		, ,	Structur	al: fr	ame						
Plan shape:			Exterior								
No. of Storie					skim coa						
	(1st story): 4		Foundat	ion Ma	aterial: 1	mest	one	Changes			
Roof Type:	(e: unkno	wn		Additions Date	e(s):		
flat				orch T	ype:			Alteration Date			
	two story	, brick	posts, bri	ck ba	lustrade	Moved Date(s):					
Roof Materi	Acreage	Acreage (rural):				Other Date(s):					
tar & gravel	Visible f	rom P	ublic Rd	✓		Endangered By	**				
HISTORIC	CAL DATA:	(See ac	dditional histor	y and s	ources of	inforı	mation on	continuation page)			
Construction	n Date: 1911		Architec	:t:			On K	ansas City Regsiter:			
Signifcant D	ate/Period:		Edgar P.	Edgar P. Madorie							
Areas of Sig	nificance:		Builder:					Data: Contributing?			
			Lee Swee	Lee Sweet & Co.				Date: Contributing?:			
Original or	Significant Ow	ners:	Develope	Developer:				On National Register?:			
W.D. Sweet											
National Re	gister eligible?	: Previo	ous Surveys:	urveys: Dat				Date: Contributing?:			
✓ Individually	Eligible	Phase	II Colonnaded	Apts of	f KC 2003		Part (of Multiple Property			
District Poter	ntial			•				c Colonnaded Apartments of			
OTHER:											
Owner Name	2			Forn	ı prepare	d by	(name a	nd organization):	Survey Date:		
Owner Addr	ess			Bradl	ley Wolf,	KCH	PO		3/22/2010		
FOR SHPO	USE:										
Date entered in in	nventory:		Level of Surv	-	inten	sive	Addi	itional Research Needed? Yes No			
National Register	Status		Other:								
listed in	listed district										
Name:											
pending listin		y)									
eligible (distri											



ADDITIONAL INFORMATION:

Description of	Environment and	Outbuildings:
----------------	-----------------	----------------------

Further Description of important architectural features:

The original siding on the upper floor has been covered with asbestos shingles.

Historic Integrity: Fair

History and Significance:

Eligible as part of the Historic Colonnaded Apartments of KC, MPS. 1917 Directory: Homer R. Patterson

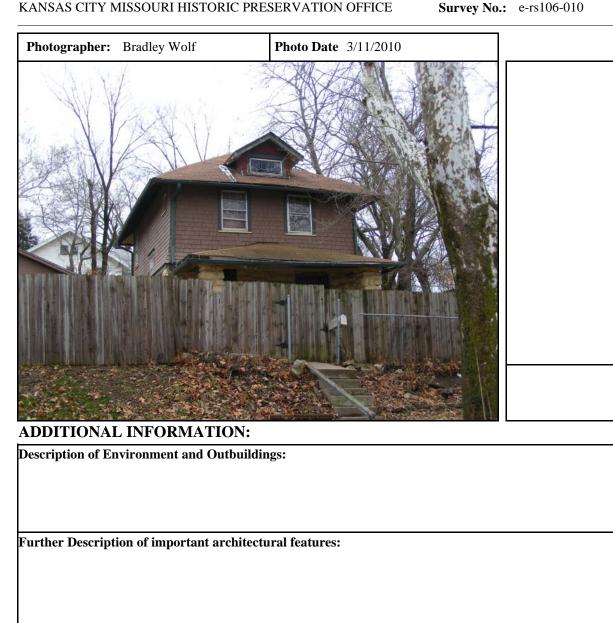
Eligibility Eligible as part of MPS

Sources of Information:

1917 City Directory

Water Permit(s) #: 45718 Building Permit(s) #: 10195

Survey No.: e-rs10	06-010	Surve	y Name(s):	Registı	ry Squ	are 10	06					
County: Jackson	City:	Kan	sas City	□ V	icinity	,	Zip	ip Code 64110					
Address: 440	3	For	rest			A	ve		Own	ership:	✓ P	rivate	Public
Historic Name:					Prese	ent Na	ame:						
UTM: Zone: 15	E:	N:		Tov	vnship	/Rang	ge/Sec	tion:	Tw	n: 49	Rng:	33	Sec:28
Historic Use (if know	n): single	e family	dwelling Current Use:				Jse:	se: single family dwelling					
Legal Descrip: West 13	20' of Lot 1 & 1	North 10'	of West 120'	of Lot 2	Block 2	2, Llew	ellyn Pl	lace Am	ended P	lat			
ARCHITECTURA	L INFOR	RMAT	ION (Further	r descr	iption	of fea	atures	and re	soruces	on conti	inuatio	on page)
Property Category: 1	Chimney	Place	ment:							-	scribe on		
Arch. Style and/or Ve		vpe:	south roo	f slope	;				C	ontinua	tion sh	eet:)	
Kansas City Shirtwaist			Structura	al: fr	ame								
Plan shape: rectangula			Exterior	Cladd	ing:								
No. of Stories: 2	·		wood shii	ngle, li	mestor	ne							
No. of Bays (1st story): 2		Foundati	ion Ma	aterial	: lime	estone)	(Changes	}		
Roof Type:	, -		Basemen			knowr	1			_	ons Date		
hipped			Front Porch Type:						Alteration Date(s): Moved Date(s):				
Roof Material:	full width, hipped roof, stone posts Acreage (rural):				S	Other Date(s):							
composition shingle					1		_	_	. ,				
composition simigic			Visible fr	om Pu	ublic K	ka 🗸	<u> </u>			Endanş	gered By:		
HISTORICAL DA	TA: (See	additio	nal history	and s	ources	of inf	ormat	tion on	conti	nuation	page)		
Construction Date: 19	007		Architect:				On Kansas City Regsiter:						
Signifcant Date/Perio	d:		Frank R. Graves										
Areas of Significance:			Builder:					Data: Contaibuting?					
			Frank R. Graves				+	Date: Contributing?:					
Original or Significan	t Owners:		Developer:					On National Register?:					
			<u>-</u>										
National Register elig	ible?: Prev	ious Su	L urvevs:					Date: Contributing?:					
☐ Individually Eligible			•				t						
District Potential								Part of Multiple Property					
OTHER:	<u> </u>												
Owner Name				Form	prep	ared	by (na	ame a	nd org	anizatio	on):	Surv	ey Date:
Owner Address					ey Wo		-					3/22	/2010
FOR SHPO USE:													
Date entered in inventory: Level				ey				Add	itional F	esearch N	leeded?		
			reconnai	issance	iı 🗌	ntensive	е	_ Y	Yes	□ N	0		
National Register Status		C	Other:	ther:									
□ listed □ in listed district													
Name: pending listing el	igible (individu	ally)											
	igible (ilidividu ot eligible	urry)											
not determined													



Historic Integrity: Excellent History and Significance:

This is a common Kansas City Shirtwaist that is a good example of the property type, but would not be eligible for individual listing. 1917 Directory: Alex S. Cark and May Patterson

Eligibility Not eligible

Sources of Information:

1917 City Directory

Water Permit(s) #: 34447

	TIBOT CIUI	2/11101	71110 11	, , ,	1202		- 0141					
Survey N	o.: e-rs106-01	1 Sur	vey Name(s	s): R	Registry	/ Squ	are 106					
County:	Jackson	City: K	ansas City	□ Vi	cinity		Zip Co	Code 64110				
Address:	4406	F	orest			A	ve	Ownership:				
Historic N	Name:				Presen	nt Na	ame:					
UTM:	Zone: 15 E:	N	ī:	Township/Range/Sec				n:	Twn: 49 Rng	:33 Sec: 28		
Historic U	Use (if known):	single fami	ly dwelling	dwelling Current Use:				: si	ingle family dwell	ing		
Legal Des	scrip: South 25 Fee	Lot 25 Block 1	, Llewellyn Pla	ice Amen	ded Plat							
ARCHI	FECTURAL I	NFORMA	TION (Further	descrir	otion	of featur	es and	l resoruces on con	tinuation page)		
	Category: Build	Chimney					Outbuildings (list, describe on					
	le and/or Vernac		south roo	f slope					continuation sl	heet:)		
_	r gable front	J P 0 v	Structur	al: fra	ame				7			
	e: rectangular		Exterior	Claddi	ing:				7			
No. of Sto			wood shi	ngle, wo	ood lap	sidi	ng					
	ys (1st story): 2		Foundat	ion Ma	terial:	lime	estone		Changes			
Roof Typ	• •		Basemen	t Type:	: unkr	nown	1		Additions Dat			
end gable	· ·			Front Porch Type:					Alteration Date(s):			
		full width, gable roof, steel posts					Moved Date(s):					
Roof Mat	Acreage						Other Date(s):					
compositi	Visible f	Visible from Public Rd ✓					Endangered B	y:				
HISTOR	RICAL DATA	(See addit	ional histor	y and so	ources o	of inf	formation	on co	ontinuation page)			
Construc	tion Date: 1905		Architec	Architect:			Oı	On Kansas City Regsiter:				
Signifcan	t Date/Period:											
Areas of	Significance:		Builder:	Builder:			D.	Date: Contributing?:				
			Noah E.	Booe								
Original	or Significant Ov	ners:	Develope	er:				On National Register?:				
National	Register eligible?	: Previous	Surveys:	urveys:			Da	Date: Contributing?:				
Individua	ally Eligible						Po	Part of Multiple Property				
District F	Potential						1 4	Part of Multiple Property				
OTHER	:											
Owner Na	ime			Form	prepa	red	by (nam	e and	organization):	Survey Date:		
Owner Ad	ldress			Bradle	ey Wolf	f, KC	СНРО			3/22/2010		
FOR SHP	O USE:									I		
Date entered	in inventory:		Level of Surv	rey				Addition	nal Research Needed?			
			reconna	issance	inte	ensive	e [Yes	☐ No			
National Reg	_		Other:									
	in listed district											
Name:	eting aliail-1	(individually)										
pending li eligible (d	_	(individually) ble										
not detern		-										



ADDITIONAL INFORMATION:

Descrir	otion of	Environmen	t and	Outbuildin	ıgs:
	,,,,,,,,,,,,,,,,,,,,,,,,,,,,,,,,,,,,,,,	MILL VIII CITILITY	t will	O acountain	

Further Description of important architectural features:

The front porch posts and railings are not original. The front door is missing. The front windows opening were reduced in size from the 1940 Tax Assessor Photographs and non-original siding has been installed.

Historic Integrity: Poor

History and Significance:

This is a common vernacular house that is a good example of the property type, but would not be eligible for individual listing. 1917 Directory: Thomas M. Sprinkle

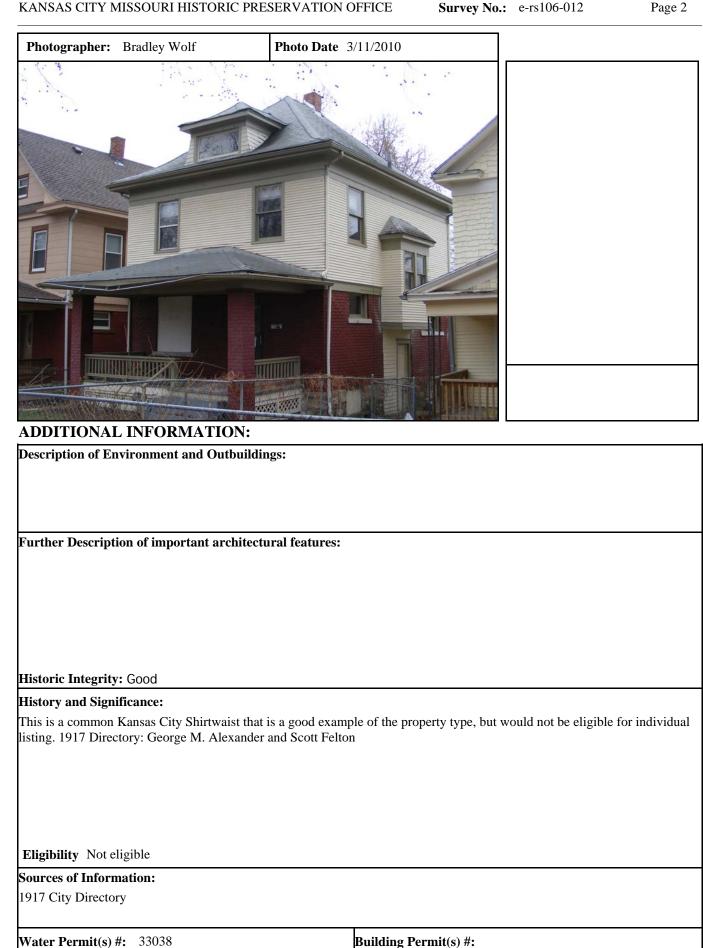
Eligibility Not eligible

Sources of Information:

1917 City Directory

Water Permit(s) #: 2370

Survey No.:	e-rs106-01	2 Surv	vey Name(s	s):]	Regist	ry Squ	are 10	6					
County:	Jackson	City: Ka	nsas City	□ V	icinity	7	Zip	Zip Code 64110					
Address:	4408	Fo	orest Ave			ve		Owne	ership:	✓ P	Private	Public	
Historic Nar	ne:				Prese	ent Na	ame:		•				
UTM: Zo	one: 15 E:	N	:	Tov	vnship	/Rang	ge/Sect	tion:	Tw	n: 49	Rng:	33	Sec:28
Historic Use	(if known):	single fami	ly dwelling			Cur	rent U	se:	singl	e family	dwellii	ng	
Legal Descri	ip: North 33 1/3	Feet Lot 24 Bloc	k 1, Llewellyn	Place A	mended	l Plat							
ARCHITE	CTURAL I	NFORMA	TION (Further	r descr	iption	of fea	tures	and res	soruces	on conti	inuatio	n page)
Property Ca	tegory: Build	ing	Chimney	Place	ment:				(Outbuild	lings (li	ist, des	scribe on
	and/or Vernac		center rid	lge					c	ontinua	tion sh	eet:)	
Kansas City		J1	Structur	al: fr	ame								
Plan shape:			Exterior										
No. of Storie			wood lap										
No. of Bays	(1st story): 2		Foundati							Changes			
Roof Type:	•		Basemen			knowr	n		[_	ns Date		
hipped			Front Po	•	_				Alteration Date(s):				
Roof Materi	al•		full width, hipped roof, brick posts					Moved Date(s): Other Date(s):					
composition	Acreage				1			_					
composition	Simigic		Visible fi	Visible from Public Rd ✓						Endanş	gered By:	-	
HISTORIC	CAL DATA:	(See additi	onal history	y and so	ources	of inf	formati	on on	ontii	nuation _J	page)		
Construction	Date: 1907		Architec	Architect:			•	On Kansas City Regsiter:					
Signifcant D	ate/Period:												
Areas of Sig	nificance:		Builder:	Builder:				Date: Contributing?					
			Upton Pe	rrine			-	Date: Contributing?:					
Original or S	Significant Ow	ners:	Develope	er:			[On National Register?:					
National Re	gister eligible?	: Previous S	Surveys:	l urveys:				Date: Contributing?:					
Individually	Eligible						T ₁	Part of Multiple Property				<u> </u>	
District Poter	ntial						ľ	· ur · ·	or ividi	upic I I	operty		
OTHER:		•					•						
Owner Name	<u>;</u>			Form	prep	ared	by (na	me a	nd org	anizatio	on):	Surv	ey Date:
Owner Addr	ess			Bradl	ey Wo	olf, KC	СНРО					3/22/	2010
FOR SHPO	USE:												
Date entered in ir	iventory:		Level of Surv	rey				Addi	itional R	esearch N	eeded?		
			reconnai	issance	i	ntensive	e		Yes	□ No)		
National Register			Other:										
	listed district												
Name: pending listin	g eligible	(individually)											
eligible (distri		•											
not determine	d												



	TECTORE.	5 /11101	01110 11	1 1 22 1	1011						
Survey No	e-rs106-01	3 Sur	vey Name(s	s): R	Registry S	Square	106				
County:	Jackson	City: K	Kansas City	sas City Vicinity Zip Code 64110							
Address:	4409	F	Forest	orest Ave Own			Ownership:	Private Public			
Historic N	lame:				Present	Name) :	•			
UTM:	Zone: 15 E:]	N:	Town	nship/Ra	nge/S	ection:	Twn: 49 Rng	g: 33 Sec: 28		
Historic U	Jse (if known):	single fam	nily dwelling	dwelling Current Use: sin				single family dwel	ling		
								Block 2, Llewellyn Place A			
ADCHIT	TECTURAL I	NEODMA	TION	C41	4	C	C4	1	-titi		
			Chimney			on or i	reatures	and resoruces on cor	(list, describe on		
	Category: Build		center rid		iiciit.			continuation s			
-	le and/or Vernac	ular Type:	Structur		me						
	ty Shirtwaist		Exterior								
•	e: rectangular		wood lap								
No. of Sto			Foundat			imesto	ne	Changes			
No. of Bay	ys (1st story): 2			Basement Type: unknown				Additions Date	te(s):		
Roof Type	e:		Front Po					Alteration Date	te(s):		
end gable	full width		-	. brick	Moved Date(s):						
Roof Mate	-	Acreage (rural):				Other Date(s):	:				
compositio	Visible f					Endangered B					
HISTOR	ICAL DATA:	(Canaddi					notion or				
	ion Date: 1907	(See add)	Architec		urces or	11110111		n continuation page) Kansas City Regsiter	••		
				Frank R. Graves					•		
	Date/Period:										
Areas of S	Significance:			Builder:			Date: Contributing?:				
	~		Frank R.				On National Register?:				
Original o	or Significant Ow	ners:	Develope	Developer:							
National I	Register eligible?	: Previous	Surveys:	ırveys:			Date:	Date: Contributing?:			
Individua	lly Eligible						Part	of Multiple Propert			
District Po	otential							or writingic respect	.y		
OTHER:	1										
Owner Na	me			Form	prepare	ed by ((name a	nd organization):	Survey Date:		
Owner Ad	dress				y Wolf,	-		,	3/22/2010		
FOR SHP	O USE:										
Date entered in			Level of Surv	vev			Add	litional Research Needed?			
								Yes No			
National Regis	ster Status		Other:								
listed	in listed district										
Name:											
pending lis	-	(individually)									
eligible (di		ble									
not determ		- 									



Sources of Information: 1917 City Directory

Water Permit(s) #: 32378

ADDITIONAL INFORMATION:
Description of Environment and Outbuildings:
Further Description of important architectural features:
Historic Integrity: Good
History and Significance:
This is a common Kansas City Shirtwaist that is a good example of the property type, but would not be eligible for individual isting. 1917 Directory: Edward F. Dunn
Eligibility Not eligible

Survey N	o.: e-rs106-01	4 Surv	vey Name(s	s): Re	egistry Sc	quare 10	5				
County:	Jackson	City: Ka	ansas City	☐ Vic	inity	Zip (Code 6	4110			
Address:	4410	F	orest		A	Ave	O	wnership:	Private Public		
Historic N	Name:			Present Name:							
UTM:	Zone: 15 E:	N	ī:	Town	ship/Raı	nge/Sect	ion:	Twn: 49 Rng	g: 33 Sec: 28		
Historic U	Use (if known):	single fami	ly dwelling	y dwelling Current Use:				single family dwelling			
Legal Des	scrip: North 16 2/3	Feet Lot 23 Sout	th 16 2/3 Feet I	Lot 24 Bloo	ck 1, Llewe	llyn Place	Amended	Plat			
ARCHI	TECTURAL I	NFORMA	TION (Further c	lescriptio	n of feat	ures and	l resoruces on cor	ntinuation page)		
Property	Category: Build	ing	Chimney					Outbuildings	(list, describe on		
	le and/or Vernac		center rid	lge			continuation sheet:)				
_	ty Shirtwaist	.	Structur	al: fran	ne						
	e: rectangular		Exterior								
	ories: 2 1/2		asbestos								
No. of Ba	ys (1st story): 2		Foundat					Changes			
Roof Typ	e:		Basemen			vn		Additions Date of the Date of			
end gable	Front Po			hui ala/ata	no nosts	Alteration Date(s): Moved Date(s):					
Roof Mat	full width Acreage		ble rooi,	DITCK/StO	ne posts	Other Date(s)					
composition	Visible fi		die Dd .	<u> </u>		Endangered B					
	RICAL DATA	· (G 111)	<u> </u>			_			3•		
	tion Date: 1907	(See additi	1		irces of it			ontinuation page) sas City Regsiter	••		
			Arcintec	Architect:			,	out 010, 110 g 51001	•		
	t Date/Period:		D 21	D 413							
Areas of S	Significance:			Builder: Upton Perrine			Date: Contributing?:				
Original	or Significant Ov	TO ONCE					On National Register?:				
Original	or Significant Ow	ners:	Develope	Developer:							
		1									
	Register eligible? ally Eligible	: Previous S	Surveys:			I	Date: Contributing?:				
District F						F	Part of Multiple Property				
OTHER				L		11 /		• 4• \	g 5.		
Owner Na						•	ne and	organization):	Survey Date:		
Owner Ad		Bradley	y Wolf, K	СНРО			3/22/2010				
FOR SHP											
Date entered	in inventory:		Level of Surv	-	intensi	ve	Addition Yes	nal Research Needed?			
National Regi	ister Status		Other:								
	in listed district										
Name:											
pending li	-	(individually)									
eligible (d		ble									



ADDITIONAL INFORMATION:

Description of	f Environment	and	Outbuildings:
----------------	---------------	-----	----------------------

Further Description of important architectural features:

The front door and windows have been replaced on this house.

Historic Integrity: Fair

History and Significance:

This is a common Kansas City Shirtwaist that is a good example of the property type, but would not be eligible for individual listing. 1917 Directory: George E. Holland

Eligibility Not eligible

Sources of Information:

1917 City Directory

Water Permit(s) #: 33039

	12010141			7 232 1	10111						
Survey No.	: e-rs106-01	5 S	urvey Name(s): Re	egistry So	quare 1	06				
County:	Jackson	City:	Kansas City	☐ Vic	cinity	Zip	Code	64110			
Address:	4439		Forest		1	Ave	Ownership: Private Public				
Historic Na	nme:			Present Name:							
UTM: 2	Zone: 15 E:		N:	Town	nship/Rai	nge/Se	ction:	Twn: 49 Rng:	33 Sec: 28		
Historic Us	e (if known):	single fa	mily dwelling	y dwelling Current				single family dwelli	ng		
	rip: South 20 Fee			ce Amend							
	<u>-</u>										
	ECTURAL I			Chimney Placement:				Outbuildings (list, describe or			
	ategory: Build		— ,		ient:			continuation sh	•		
•	and/or Vernac	ular Type	Structur		ma				,		
Foursquare			Exterior								
	: rectangular		wood lap		ng:						
No. of Stor			Foundati		erial· lit	neston	<u> </u>	Changes			
No. of Bays	(1st story): 2		Basemen					Additions Date	(s):		
Roof Type:			Front Po			· · · ·		Alteration Date			
hipped			full width			od nos					
Roof Mater		Acreage (rural):				Other Date(s):					
composition	Visible fi					Endangered By	:				
		P (C 1					··				
HISTORICAL DATA: (See additional Construction Date: 1907			<u> </u>	nal history and sources of inform Architect:			On Kansas City Regsiter:				
			Arcintec	Arcmitect:							
	Date/Period:		Destidon	D 411							
Areas of Si	giiiicance:		bullder:	Builder:			Date: Contributing?:				
Original or	Significant Ov	more.	Develope	120			On National Register?:				
P.H. Duley	Significant Ov	ileis.	Develope	.1.							
1 .11. Duicy		_									
	egister eligible?	: Previou	us Surveys:				Date: Contributing?:				
Individuall	· -						Part o	of Multiple Property			
District Pot	ential										
OTHER:											
Owner Nan	ne			Form	prepare	d by (n	ame a	nd organization):	Survey Date:		
Owner Address				Bradley	y Wolf, K	CHPC)		3/22/2010		
FOR SHPO	USE:								I		
Date entered in	Level of Surv	ey			Addi	itional Research Needed?					
			reconna	issance	intensi	ve	_ Y	Yes No			
National Regist			Other:								
	in listed district										
Name:	ng Sieiki-	(individual)	0								
pending listi	_	(individually ble									
not determined											



ADDITIONAL INFORMATION:

Water Permit(s) #: 32446

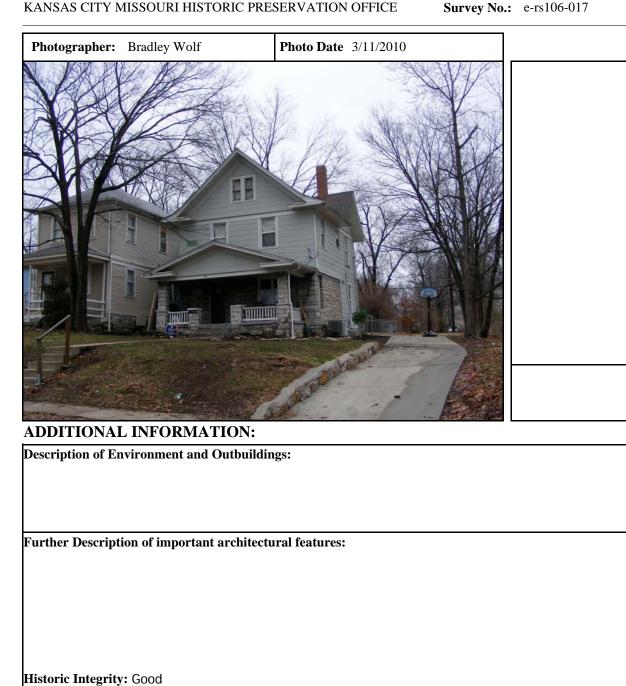
Description of Environment and Outbuildings:
Further Description of important architectural features:
Historic Integrity: Good
History and Significance:
This is a common vernacular house, but would not be eligible for individual listing. 1917 Directory: Clarence E. Armstrong
Eligibility Not eligible
Sources of Information:
1917 City Directory

		· · — ·								
Survey No.: e-rs106-016	Survey Name(s	s): R	egistry S	quare 1	06					
County: Jackson City:	Kansas City	☐ Vio	cinity	Zip	Code	64110				
Address: 4440	Forest			Ave		Ownership:	✓ Private ☐ Public			
Historic Name:			Present 1	Name:	Ba	all's Daycare				
UTM: Zone: 15 E:	N:		nship/Ra			•	Rng: 33 Sec: 28			
			- -							
, , ,	e family dwelling			irrent l	Use:	single family o	dwelling			
Legal Descrip: South 23 Feet Lot 16	Block 1, Llewellyn Pla	ace Amend	led Plat							
ARCHITECTURAL INFO	RMATION (Further	description	on of fea	atures a	and resoruces or	n continuation page)			
Property Category: Building	Chimney	y Placen	nent:			Outbuildings (list, describe on				
Arch. Style and/or Vernacular T	ype: center ga	ble				continuati	ion sheet:)			
cottage	Structur	al: fra	me							
Plan shape: rectangular	ľ	Exterior Cladding:								
No. of Stories: 1 1/2	vinyl lap									
No. of Bays (1st story): 2 Foundation Material: lime						Changes	D 4 ()			
Roof Type: Basement Type: unknown Front Porch Type:							s Date(s):			
gable end					Alteration Date(s): Moved Date(s):					
Roof Material:	enclosed	• • •				Other Da				
Roof Material: composition shingle Acreage (rural): Visible from Public Rd						Endange				
	l									
	additional histor		urces of i	nformat						
Construction Date: 1907	Architec	Architect:				On Kansas City Regsiter:				
Signifcant Date/Period:										
Areas of Significance:	Builder:				Date: Contributing?:					
					On National Register?:					
Original or Significant Owners: F.E. Chamberlain	Develope	er:				ð				
F.E. Chamberiain										
National Register eligible?: Pre	vious Surveys:				Date:	1	Contributing?:			
☐ Individually Eligible				Ĩ	Part o	of Multiple Pro	perty			
District Potential										
OTHER:										
Owner Name		Form	prepare	d by (na	ame aı	nd organizatior	n): Survey Date:			
Owner Address		Bradle	y Wolf, I	CHPO			3/22/2010			
FOR SHPO USE:										
Date entered in inventory:	Level of Surv		intens	ivo	Addi	itional Research Nee	eded?			
N-4:1 D:-4 C4-4	ional Register Status Other:					Yes No				
National Register Status listed in listed district	Oulet.									
Name:										
pending listing eligible (individual)	ially)									
eligible (district) not eligible										



ADDITIONAL INFORMATION:	
Description of Environment and Outbuildings:	
Further Description of important architectural featu	ires:
The house has vinyl siding installed, replacement windo	ows, and the front porch infilled.
Historic Integrity: Poor	
History and Significance:	
This is a vernacular bungalow that has had numerous ch	nanges and would not be eligible for listing.
Eligibility Not eligible	
Sources of Information:	
Water Permit(s) #• 32991	Ruilding Permit(s) #•

Survey No.:	e-rs106-01	7 Surv	ey Name(s	s):	Registi	ry Squ	are 10	06					
County:	Jackson	City: Ka	ansas City	□ V	icinity	,	Zip	Code	6411	0			
Address:	4441	Fo	orest			A	ve		Own	ership:	✓ P	rivate	Public
Historic Na	me:				Prese	ent Na	ame:		•				
UTM: Z	Zone: 15 E:	N	·:	Tov	vnship	/Rang	ge/Sec	ction:	Tw	n: 49	Rng:	33	Sec:28
Historic Use	e (if known):	single fami	ly dwelling	1		Cur	rent U	Use:	singl	e family	dwellii	ng	
Legal Descr	rip: Lot 11 Block	2, Llewellyn Pla	ce Amended F	Plat									
ARCHITE	ECTURAL I	NFORMA	TION (Further	r descr	iption	of fea	atures	and re	soruces	on conti	inuatio	on page)
Property Ca	ategory: Build	ing	Chimney	Place	ment:	-		Outbuildings (list, describe on					
Arch. Style	south dor	mer					C	ontinua	tion sh	eet:)			
Kansas City		• •	Structur	al: fr	ame								
Plan shape:			F .	Exterior Cladding:									
No. of Stori			-	asbestos shingle									
No. of Bays	Foundat			: lim	estone	2		Changes					
Roof Type:	Basemen							_	ns Date				
end gable						6					ion Date((s):	
Roof Mater		full width, gable end roof, stone posts						Moved Date(s): Other Date(s):					
composition		Acreage (rural): Visible from Public Rd ✓											
composition	Simigic	Visible fi	rom Pu	ublic K	ka 🗸				Enganş	gered By:			
HISTORI	CAL DATA:	(See additi	onal history	y and s	ources	of inf	format	tion or	n conti	nuation _]	page)		
Constructio	n Date: 1907		Architec	Architect:					ansas	City Re	gsiter:		
Signifcant I	Date/Period:												
Areas of Sig	gnificance:		Builder:	Builder:					Date: Contributing?:				
								8					
Original or	Significant Ow	ners:	Develope	er:				On National Register?:					
Mrs. Keller													
	gister eligible?	: Previous S	Surveys:					Date:	:		Contr	ibutin	ıg?:
Individually	C						Ī	Part o	of Mul	tiple Pr	operty		
District Pote	ential									•			
OTHER:													
Owner Nam	e			Form	ı prep	ared	by (na	ame a	nd org	ganizatio	on):	Surv	ey Date:
Owner Addı	ess			Bradl	ley Wo	lf, KC	CHPO					3/22/	2010
FOR SHPO	USE:											<u> </u>	
Date entered in i	Level of Surv	-						Research N					
					nnaissance intensive				Yes	□ N)		
National Registe	r Status n listed district		Other:										
Name:	ii iistea aistilet												
pending listing	ng eligible	(individually)											
eligible (distr		ble											
not determined													



History and Significance:

This is a common Kansas City Shirtwaist that is a good example of the property type, but would not be eligible for individual listing.

Eligibility Not eligible

Sources of Information:

Water Permit(s) #: 33464

11110111	TECT CITE	B /11101 C	71110 11	1 7 22 1	10111	1 0.						
Survey No	o.: e-rs106-01	8 Surv	vey Name(s	s): R	egistry S	quare 1	06					
County:	Jackson	City: Ka	ansas City	☐ Vic	inity	Zip	Code	64110				
Address:	4501	F	orest	•	,	Ave		Ownership	: 🗆	Private Public		
Historic N	ame:				Present 1	Name:						
UTM:	Zone: 15 E:	N	[:	Town	ıship/Ra	nge/Sec	ction:	Twn: 49	Rng	:33 Sec: 28		
Historia I	se (if known):	single fami	ly dwelling									
	crip: North 33 1/3		• •				use:	single fami	iy uwen	ing		
Legal Des	crip: Notin 33 1/3	rect of west for	Teet Lot 1 Bi	ock 2, Lie	wenyn Am	ICA						
ARCHIT	ECTURAL I	NFORMA	TION (` 1								
Property (C ategory: Build	ing	Chimney				Outbuildings (list, describe on continuation sheet:)					
Arch. Styl	e and/or Vernac	centered					contin	iation si	neet:)			
Craftsman	Bungalow		Structur									
Plan shap	e: rectangular		ſ	Exterior Cladding: asbestos shingle								
No. of Sto	ries: 1				omiol. li	moston	0	Chang	200			
No. of Bay	No. of Bays (1st story): 2 Foundation Material: limestory Basement Type: unknown								es tions Dat	e(s):		
Roof Type	:		Front Po			W 11			ation Dat			
end gable			full width			estone r	\ \frac{1}{2}					
Roof Mate	erial:		Acreage			estone p	90515		r Date(s):			
compositio	on shingle	Visible from Public Rd ✓						Enda	ngered B	y:		
HISTOR	ICAL DATA:	(See additi	ional history	v and sou	urces of i	nforma	tion on	continuation	n page)			
Construct	ion Date: 1908	(12.12.11.11.11.11.11.11.11.11.11.11.11.1	1	Architect:				On Kansas City Regsiter:				
Signifcant	Date/Period:		1									
Areas of S	Significance:		Builder:									
			Wilford I	B. Stiers			Date: Contributing?:					
Original o	r Significant Ow	ners:	Develope	er:			On National Register?:					
National I	Register eligible?	: Previous S	Surveys:				Date: Contributing?:					
	lly Eligible						Part o	of Multiple	Property	v		
District Po	otential									,		
OTHER:	:											
Owner Nai	me			Form	prepare	d by (n	ame aı	nd organiza	tion):	Survey Date:		
Owner Ad	dress			Bradle	y Wolf, I	KCHPO)			3/22/2010		
FOR SHPO	O USE:			•								
Date entered in	n inventory:	Level of Surv					itional Research					
					nnaissance intensive Y				No			
National Regis	ster Status in listed district		Other:									
Name:	m nace district											
pending lis	sting eligible	(individually)										
eligible (di		ble										
not determined												



Sources of Information:

Water Permit(s) #: 37429

ADDITIONAL INFORMATION:
Description of Environment and Outbuildings:
Further Description of important architectural features:
The front door, windows and doors
Historic Integrity: Good
History and Significance:
This is a vernacular bungalow that has had some changes and is a fair example of the property type, but would not be eligible for individual listing.
Eligibility Not eligible

Building Permit(s) #:

23032

	112010141	D / 111 0 1	01110 11	, ,	1202		I OIU	_					
Survey N	o.: e-rs106-01	9 Su	rvey Name(s	s): F	Registr	y Squ	are 106						
County:	Jackson	City: I	Kansas City	U Vi	icinity		Zip Cod	le 64	110				
Address:	4505	I	Forest			A	ve	Ow	vnership:	P	rivate	Public	
Historic N	Name:				Prese	nt Na	ame:					-	
UTM:	Zone: 15 E:		N:	Tow	nship/	Rang	ge/Section	: 7	Γ wn: 49	Rng: 3	33	Sec:28	
Historic U	Use (if known):	single fan	nily dwelling			Cur	rent Use:	sir	ngle family	dwellin	ıg		
	scrip: South 16 2/3		•		/3 Feet of						8		
ADCHI	TECTURAL I	NEODM	TION (F		4:	- f f t						
			Chimney			puon	of feature	Outbuildings (list, describe on					
	Category: Build		centered					continuation sheet:)					
_	le and/or Vernac		Structural: frame										
	Bungalow		Exterior Cladding:										
	e: rectangular		II .	vinyl drop lap siding									
No. of Sto	Foundati			lime	estone		Changes						
No. of Ba	Basemen	t Type	: unk	nown	1			ns Date(s	s):				
Roof Type: Front Porch Type:									Alterati	ion Date(s	s):		
end gable full width, gable roof; limesto						tone posts	posts Moved Date(s):						
Roof Mat	erial:	-	Acreage (rural):						Date(s):				
l				Visible from Public Rd ✓					Endang	gered By:			
HISTOR	RICAL DATA:	(See addi					•	on cor	tinuation t	nage)			
Construction Date: 1908			1	nal history and sources of informa Architect:					On Kansas City Regsiter:				
	t Date/Period:									0			
	Significance:		Builder:										
Areas of	Significance:		Wilford I	2 Stion	20		Dat	Date: Contributing?:					
Original	or Significant Ov	mond.	Develope		3		On	On National Register?:					
Original	or Significant Ov	mers.	Develope	er.									
	Register eligible?	: Previous	Surveys:				Dat	e:		Contri	ibutin	ıg?:	
	ally Eligible						Par	t of M	Iultiple Pr	operty			
District F	Potential								-				
OTHER	:												
Owner Na	me			Form	prepa	ared	by (name	and o	organizatio	on):	Surv	vey Date:	
Owner Ad	ldress			Bradle	ey Wol	lf, KC	CHPO				3/22/	/2010	
FOR SHP	O USE:												
Date entered	in inventory:	Level of Surv	vey			A	dditiona	al Research N	eeded?				
	reconna	reconnaissance intensive Yes					Yes No						
National Reg	_		Other:										
	in listed district												
Name:	eting aliaiki	(individually)											
pending li eligible (d		(individually) ble											
not detern													



ADDITIONAL INFORMATION:

Descrip	tion of	Environ	ment and	Outbui	ldings:
- CDCIIP	CIOII OI		michie wiiw	O a co a i	

Further Description of important architectural features:

The front end gable window has been enclosed, the vinyl siding has been installed, and some window openings have been covered over.

Historic Integrity: Fair

History and Significance:

This is a vernacular bungalow that has had numerous changes and would not be eligible for listing. 1 of 4 houses on permit; 1917 Directory: George W. Dohring and Clement J. McCormick

Eligibility Not eligible

Sources of Information:

Water Permit(s) #: 373430 Building Permit(s) #: 23032

Survey No.:	e-rs106-020	Surv	vey Name(s	s):	Registı	ry Squ	are 10	06					
County:	Jackson	City: Ka	ansas City	□ V	icinity	,	Zip	Code	6411	.0			
Address:	4509	F	orest			A	ve		Own	ership:		Private	Public
Historic Nan	ne:				Prese	ent Na	ame:		•				
UTM: Zo	one: 15 E:	N	·:	Tov	vnship	/Rang	ge/Sec	tion:	Tw	n: 49	Rng:	33	Sec:28
Historic Use	(if known):	single fami	ly dwelling	<u> </u>		Cur	rent U	Jse:	singl	e family	dwelli	ng	
Legal Descri	p: North 33 Feet	Lot 3 Block 2, l	Llewellyn Ann	iex									
ARCHITE	CTURAL II	NFORMA	TION (Further	r descr	iption	of fea	atures	and re	soruces	on cont	inuatio	on page)
Property Cat	tegory: Buildi	ng	Chimney	Place	ment:					Outbuild	dings (l	ist, des	scribe on
	nd/or Vernaci		center rid	lge					C	ontinua	tion sh	eet:)	
American For		-JF	Structur	al: fr	ame								
Plan shape:			Exterior	Exterior Cladding:									
No. of Stories			vinyl lap	siding									
	1st story): 2		Foundat	ion Ma	aterial	: lim	estone	e	(Changes	3		
Roof Type:					e: unk	knowr	n			_	ons Date		
hinned Front Porch Type:						_					ion Date		
Tull Width					width, hipped roof, wood posts						Moved Date(s):		
	Acreage								Date(s):				
composition s	Visible f	rom Pu	ublic R	Rd ✓]			Endan	gered By	:			
HISTORIC	CAL DATA:	(See additi	onal history	y and s	ources	of inf	format	ion or	n conti	nuation	page)		
Construction	Date: 1904		Architec	Architect:					ansas	City Re	egsiter:		
Signifcant Da	ate/Period:												
Areas of Sign	nificance:		Builder:										
			Noah E.	Booe			+	Date: Contributing?:					
Original or S	Significant Ow	ners:	Develope	er:				On National Register?:					
National Reg	gister eligible?	Previous S	Surveys:					Date:			Conti	ributin	ng?:
Individually I	Eligible						t			Hinla Dr			
District Poten	tial							Part (oi Miu	ltiple Pr	operty		
OTHER:													
Owner Name				Form	ı prep	ared	by (na	ame a	nd org	ganizati	on):	Surv	ey Date:
Owner Addre	ess			Bradl	ey Wo	lf, KC	СНРО					3/22/	/2010
FOR SHPO U	JSE:												_
Date entered in in	Level of Surv	ey				Add	itional F	Research N					
reconn				nnaissance intensive Yes					Yes No				
National Register			Other:										
	listed district												
Name: pending listing	eligible (individually)											
eligible (distric		•											
not determined													



ADDITIONAL INFORMATION:

Further Description of important architectural features:

The windows and front door have been replaced. The house has vinyl siding and replacement posts on the porch.

Historic Integrity: Fair

History and Significance:

This is an American foursquare that has had numerous changes and would not be eligible for listing. 1905 City Directory: Noah E. Booe was a contractor that built this house and resided here.

Eligibility Not eligible

Sources of Information:

1905 City Directory

Water Permit(s) #: 25332

IIICIIIIE	C 141 112/11			1 7 221	110		1 011					
Survey No.: e-rs	s106-026	Surve	ey Name(s	s):]	Registi	ry Squ	uare 106	,				
County: Jacks	on City	: Kar	nsas City	□ V	icinity	7	Zip Code 64110					
Address: 4	444	Tr	асу			A	ve	0)wnershij	p: [Private	Public
Historic Name:					Preso	ent Na	ame:					
UTM: Zone: 15	E:	N:		Tov	 vnshin	/Ranc	ge/Secti	on.	Twn: 49) Rn	g: 33	Sec:28
			_									
Historic Use (if kno		•	dwelling				rent Us	se:	single fam	ily dwe	lling	
Legal Descrip: Nor	th 25 Feet Lot 1:	5 Block 2, I	Llewellyn Pla	ice Amei	nded Pla	ıt						
ARCHITECTUI	RAL INFO	RMAT	TION (Further	r descr	iption	of feat	ıres an	d resoruce	es on co	ntinuati	on page)
Property Category	Building		Chimney Placement:							_		escribe on
Arch. Style and/or	Vernacular	Туре:							contin	uation	sheet:)	
Cottage	Structur											
Plan shape: rectangular Exterior Cladding: vinyl lap siding/brick												
No. of Stories: 2			Foundat			• 1im	estone		Chang	TOC		
No. of Bays (1st sto	ry): 2								`	itions Da	ate(s):	
Roof Type:	Front Porch Type:									ration Da		
end gable			full width, gable roof, brick pos					Moved Date(s):				
Roof Material:	Acreage (rural):						Oth	er Date(s)):			
composition shingle Visible					ublic F	Rd ✓			End	angered l	By:	
HISTORICAL I	DATA: (Se	ee additio	nal history	y and s	ources	of inf	formatio	on on c	ontinuatio	n page))	
Construction Date: 1908			Architect:					n Kar	nsas City	Regsite	er:	
Signifcant Date/Per	riod:											
Areas of Significan	ce:		Builder:				r	Date: Contributing?:				
			Noah E.				-	Date: Contributing?: On National Register?:				
Original or Signific	ant Owners	:	Develope	er:				n mai	ionai Reg	,15101		
National Register e	ligible?: Pr	evious Si	urveys:				D	ate:		Cor	ntributi	ng?:
Individually Eligible							P	art of	Multiple	Proper	ty	
District Potential												
OTHER:												
Owner Name							•	ne and	l organiza	tion):		vey Date:
Owner Address				Bradl	ey Wo	olf, KC	CHPO				3/22	2/2010
FOR SHPO USE:												
Date entered in inventory:			Level of Surv	-	i i	ntensive	e	Additional Yes	onal Researc	h Needed' No	?	
National Register Status Other:				15541100					,			
listed in listed di	strict											
Name:	1											
pending listing eligible (district)	eligible (indivi not eligible	dually)										
not determined												

22904



ADDITIONAL INFORMATION:

Description of	Environment and	Outbuildings:
----------------	-----------------	----------------------

Further Description of important architectural features:

The house retains its original windows and doors, though vinyl siding has been installed on the second story.

Historic Integrity: Good

History and Significance:

This is a vernacular house that has had some alterations but is a common style that would not be individually eligible for listing. 1905 City Directory: Noah E. Booe was a contractor that resided at 4509 Forest.; 1917 Directory: Marion Jones

Eligibility Not eligible

Sources of Information:

1905 City Directory

Water Permit(s) #: 7929 Building Permit(s) #:

Survey No.:	e-rs106-027	Surv	ey Name(s):]	Registi	ry Squ	are 1	06					
County: Jac	ckson	City: Ka	nsas City	\square V	icinity	7	Zip	Code	6411	0			
Address:	4446	T	racy		Ave					rship:	✓ P	Private	Public
Historic Name:					Prese	ent Na	ame:						
UTM: Zone:	15 E:	N	:	Tov	vnship	/Rang	ge/Se	ction: Twn: 49 Rng: 33 Sec: 28				Sec:28	
Historic Use (if l	known):	single fami	y dwelling			Cur	rent	Use:	single	e family	dwellii	ng	
Legal Descrip:	South 25 Feet	Lot 15 Block 2,	Llewellyn Pla	ce Amer	nded Pla	ıt							
ARCHITECT	URAL IN	NFORMA	ΓΙΟΝ (Further description of featu					atures	tures and resoruces on continuation page)				
Property Catego	ry: Buildi	ng	Chimney	Place	ment:	-							scribe on
Arch. Style and/	or Vernacı	ılar Type:							C	ontinua	tion sh	eet:)	
cottage			Structur	al: fr	ame								
Plan shape: rect	Exterior												
No. of Stories:	vinyl dro												
No. of Bays (1st	Foundat					e		hanges	ons Date	(-)-			
Roof Type:	Basemen			Knowi	1		_	,	ion Date				
end gable	Front Po	•	_	wood	nosts	,		-	Date(s):	(3)•			
Roof Material:	full width, gable roof, wood posts Acreage (rural):					•		_	Date(s):				
composition shin	Visible from Public Rd 🗸						J	gered By:					
HISTORICAI		(See additi		nal history and sources of informati				tion or	n contir				
Construction Da		(See additi	Architect:						City Re				
Significant Date/			Arcintect.										
Areas of Signific			Builder:				1						
			Noah E.	Booe				Date: Contributing?:					
Original or Sign	ificant Ow	ners:	Develope	er:				On National Register?:					
National Registe	r eligible?:	Previous S	l Survevs:					Date: Contributing?:				.a2.	
☐ Individually Eligib	_						1	Date:				TDUUII	ig::
District Potential								Part (of Mul	tiple Pr	operty		
OTHER:													
Owner Name				Form	prep	ared	by (n	ame a	nd org	anizatio	on):	Surv	ey Date:
Owner Address				Bradl	ey Wo	lf, KC	CHPO)				3/22/	/2010
FOR SHPO USE	:												
Date entered in invento	ory:		Level of Surv	-						esearch N			
				issance	iı iı	ntensive	e		Yes	□ No	0		
National Register Statulisted in listed	Other:												
Name:	a district												
pending listing													
eligible (district)													
not determined													

22904



ADDITIONAL INFORMATION:

Description of	f Environment and	Outbuildings:
----------------	-------------------	----------------------

Further Description of important architectural features:

The house retains its windows and doors replaced along with vinyl siding installation on the second story.

Historic Integrity: Fair

History and Significance:

This is a vernacular house that has had some alterations but is a common style that would not be individually eligible for listing. 1905 City Directory: Noah E. Booe was a contractor that resided at 4509 Forest.; 1917 Directory: Edward F. Linebach

Eligibility Not eligible

Sources of Information:

1905 City Directory

Water Permit(s) #: 7930 Building Permit(s) #:

11110111	TECTOR		om on	, ,,	1010		014111					
Survey N	o.: e-rs106-02	8 Su	rvey Name(s	s): R	Registry S	Squar	re 106					
County:	Jackson	City: I	Kansas City	☐ Vie	cinity	7	Zip Code	64110				
Address:	4450	r	Ггасу			Ave	e	Ownership:	Private Public			
Historic N	Name:				Present	Nan	ne:					
UTM:	Zone: 15 E:		N:	Town	nship/R	ange	Section:	ection: Twn: 49 Rng: 33 Sec: 28				
Historic U	Use (if known):	single fan	nily dwelling	ly dwelling Current				Use: single family dwelling				
Legal Des	scrip: East 80 Feet 1	Lot 14 Block 2	, Llewellyn Plac	e Amende	ed Plat							
ARCHI	TECTURAL I	NFORM	ATION (Further	descript	ion o	f features	eatures and resoruces on continuation page)				
Property	Category: Build	ing	Chimney	Placen	nent:			0 1	list, describe on			
	le and/or Vernac		2, center	ridge				continuation sh	neet:)			
cottage		• •	Structur	al: fra	me							
Plan shap	e: rectangular		Exterior									
No. of Sto	ories: 1 1/2		brick, wo									
No. of Ba	ys (1st story): 2		Foundat				tone	Changes				
Roof Typ	e:	Basemen			own		Additions Date					
cross gabl			Front Po		-			Alteration Date				
Roof Mat		full width			700d j	posts	Moved Date(s): Other Date(s):					
composition			Acreage (rural): Visible from Public Rd ✓				Endangered By	7.				
									·•			
	RICAL DATA	(277 1122)			urces of	infor		n continuation page)				
	tion Date: 1909 (1	noved)	Architec	t:			On K	Kansas City Regsiter:				
	t Date/Period:											
Areas of S	Significance:		Builder:				Dates	Date: Contributing?:				
0	G: :# 4.0						On N	On National Register?:				
W.J. Men	or Significant Ov	ners:	Develope	er:								
w.J. Meno	eiee											
	Register eligible?	: Previous	Surveys:				Date	: Cont	ributing?:			
	ally Eligible						Part	of Multiple Property	7			
District F	Potential											
OTHER	:											
Owner Na	me			Form	prepar	ed by	(name a	and organization):	Survey Date:			
Owner Ad	ldress			Bradle	y Wolf,	KCH	IPO		3/22/2010			
FOR SHP	O USE:											
Date entered	in inventory:		Level of Surv					ditional Research Needed?				
NI (' ID '	· · · · · ·	Othor:	issance	inter	isive		Yes No					
National Regi	ister Status in listed district		Other:									
Name:	motes district											
pending li	sting eligible	(individually)										
eligible (d	-	ble										
not detern	nined											



ADDITIONAL INFORMATION:

Description o	f Environment	and	Outbuildings:
---------------	---------------	-----	----------------------

Further Description of important architectural features:

This house retains its original 1/1 double hung windows and doors. The porch railing in non-original and the porch floor and steps are in deteriorated condition.

Historic Integrity: Good

History and Significance:


This is a vernacular house that has had some minor alterations but is a common style that would not be individually eligible for listing. Moved from 17th & West Prospect Place; 1917 Directory: John T. O'Connor

Eligibility Not eligible

Sources of Information:

Water Permit(s) #: 24093 Building Permit(s) #: 45763

Survey No.:	e-rs106-02	9 Surv	ey Name(s	s):	Registi	ry Sqı	are 10	06					
County:	Jackson	City: Ka	nsas City	□ V	icinity	7	Zip	ip Code 64110					
Address:	4451	T	racy			A	ve		Own	ership:	✓ I	Private	Public
Historic Nan	ne:				Prese	ent Na	ame:						
UTM: Zo	one: 15 E:	N	:	Tov	vnship	/Ran	ge/Sec	ction: Twn: 49 Rng: 33 Sec: 28					
Historic Use	(if known):	multifamily	dwelling Current Us					Jse:	mult	ifamily	dwelling	g	
Legal Descri	p: Lot 13 Block	3, Llewellyn Pla	ce Amended F	Plat									
ARCHITE	CTURAL II	NFORMA	TION (Further description of fea					atures	and re	soruces	on cont	inuatio	n page)
Property Ca	tegory: Build	ng	Chimney	Place	ment:					Outbuil	dings (li	ist, des	cribe on
	nd/or Vernac		center rid	lge					•	continua	ation sh	eet:)	
Prairie		J P	Structur	al: ui	nknow	n							
Plan shape:	rectangular	Exterior		ling:									
No. of Storie		brick/stuc											
No. of Bays (Foundat					<u> </u>	(Change					
Roof Type:	Basemen			knowi	n			_	ons Date				
hipped	Front Po	-	-	2 1	14			_	tion Date				
Roof Materia	full width			, bric	k post	Moved Date(s): Other Date(s):							
composition s		Acreage (rural): Visible from Public Rd ✓						gered By:					
			V ISIDIE II	rom Pi	udne k	ka 🗸]			Elitali	gereu by	•	
HISTORIC	CAL DATA:	(See additi	onal history	y and s	ources	of in	format	ion or	n conti	nuation	page)		
Construction	Date: 1925		Architect:					On K	ansas	City Ro	egsiter:		
Signifcant D	ate/Period:												
Areas of Sign	nificance:		Builder:					Date: Contributing?:					
			Biggs &	Biggs			+	Date: Contributing?: On National Register?:					
Original or S	Significant Ow	ners:	Develope					On National Register?:					
Steve Smith			Stephens	Buildi	ng Co.								
-	gister eligible?	: Previous S	Surveys:					Date:			Contr	ributin	g?:
✓ Individually l								Part (of Mu	ltiple P	roperty		
	101												
OTHER:													
Owner Name							•		nd or	ganizati	on):		ey Date:
Owner Addre	ess			Bradl	ey Wo	olf, KO	CHPO					3/22/	2010
FOR SHPO U													
Date entered in in	ventory:		Level of Surv	-						Research N			
M. 1. 1. 1. 1. 1. 1. 1. 1. 1. 1. 1. 1. 1.	G		reconna	issance	iı	ntensiv	e	<u> </u>	Yes	□ N	0		
National Register listed in	Other:												
Name:													
pending listing		(individually)											
eligible (district) not eligible													
not determined	1												



ADDITIONAL INFORMATION:

Western Contractor, August 19, 1925, p.36

Water Permit(s) #: 81899

Description of Environment and Outbuildings:
Further Description of important architectural features:
Historic Integrity: Good
History and Significance:
Eligible as part of Working Class Apartments of KC, MPS
Eligibility Eligible as part of MPS
Sources of Information:

Survey No.:	e-rs106-030	Surv	ey Name(s	s):	Registi	ry Squ	are 10	06					
County:	Jackson	City: Ka	nsas City	□ V	icinity	,	Zip	Code	6411	.0			
Address:	4505	Tı	racy			A	ve		Own	ership:	✓ I	Private	Public
Historic Nan	ne:				Prese	ent Na	ame:						
UTM: Zo	one: 15 E:	N	:	Tov	vnship	/Rang	ge/Sec	ection: Twn: 49 Rng: 33 Sec: 28					
Historic Use	(if known):	single famil	y dwelling Current U				Use: single family dwelling						
Legal Descri	p: North 31.25 F	eet Lot 2 Block	3, Llewellyn A	Annex									
ARCHITE	CTURAL II	NFORMA'	TION (Further description of feat					atures	and re	soruces	on conti	inuatio	n page)
Property Car	tegory: Buildi	ng	Chimney							Outbuild	dings (li	ist, des	scribe on
	nd/or Vernaci		rear gable	e slope					•	continua	tion sh	eet:)	
bungalow		• •	Structur	al: fr	ame								
Plan shape:	rectangular	Exterior		ling:									
No. of Storie		vinyl lap											
No. of Bays (1st story): 2		Foundat					2	(Changes			
Roof Type:	Basemen			knowr	n			_	ons Date				
side gable	Front Po		_					_	ion Date	(s):			
Roof Materia	al•		full width		_			Moved Date(s): Other Date(s):					
composition s		Acreage (rural): Visible from Public Rd						_					
composition s	Simigic		Visible fi	rom Pı	ublic R	kd ✓				Engang	gered By:		
HISTORIC	CAL DATA:	(See additi	onal history	y and s	ources	of inf	format	tion or	n conti	nuation j	page)		
Construction	Date: 1906		Architect:				On K	ansas	City Re	egsiter:			
Signifcant Da	ate/Period:												
Areas of Sign	nificance:		Builder:					Doto	eate: Contributing?:				
							+	On National Register?:					
Original or S	Significant Ow	ners:	Develope	er:				On National Register:					
			William 1	H. Whi	itlock								
National Reg	gister eligible?	Previous S	Surveys:					Date:			Contr	ibutin	ւց?:
Individually I	Eligible						t			ltiple Pr			8
District Poten	tial							1 alt	or wru	iupie i i	operty		
OTHER:							•						
Owner Name				Form	ı prep	ared	by (na	ame a	nd org	ganizatio	on):	Surv	ey Date:
Owner Addre	ess			Bradl	ey Wo	lf, KC	CHPO					3/22/	2010
FOR SHPO U	JSE:			<u> </u>									
Date entered in in	ventory:		Level of Surv	/ey				Add	itional F	Research N			
			reconna	issance	ir	ntensive	e		Yes	□ N	0		
National Register			Other:										
	listed district												
Name: pending listing	eligible (individually)											
eligible (district) not eligible													
not determined													



ADDITIONAL INFORMATION:

Description of	Environment and	Outbuildings:
----------------	-----------------	----------------------

Further Description of important architectural features:

This house retains its original 1/1 double hung windows. It has vinyl lap siding over the original shingle and lap siding. The front porch has non-original wood posts and wood lattice.

Historic Integrity: Good

History and Significance:

This is a vernacular bungalow that has had some alterations but is a common style that would not be individually eligible for listing. 1917 Directory: Albia Farr

Eligibility Not eligible

Sources of Information:

1917 City Directory

Water Permit(s) #: 30450

1111011	IIDOICIUI	B/11101 0		1 1 121 1	10111	1 010					
Survey N	o.: e-rs106-03	1 Surv	ey Name(s	s): Re	egistry Sc	quare 106					
County:	Jackson	City: Ka	nsas City	☐ Vic	inity	Zip C	ode 6	4110			
Address:	4507	Tı	racy		A	4ve	O	wnership:	Private Public		
Historic N	Name:			I	Present N	Name:	<u> </u>				
UTM:	Zone: 15 E:	N	:	Town	ship/Rar	nge/Secti	ection: Twn: 49 Rng: 33 Sec: 28				
Historic U	Use (if known):	single famil	ly dwelling Current				Use: single family dwelling				
Legal Des	scrip: South 18.75 I			3 Block 3,	Llewellyn A	Annex					
ARCHI	FECTURAL I	NFORMA'	TION (Further d	lescriptio	n of featu	eatures and resoruces on continuation page)				
Property	Category: Build	ing	Chimney					1	list, describe on		
	le and/or Vernac		rear gable	e slope				continuation sl	neet:)		
bungalow		71	Structur	al: fran	ne						
	e: rectangular		Exterior		ıg:			7			
	ories: 1 1/2		vinyl lap								
	ys (1st story): 2	Foundat					Changes				
Roof Typ	• • • • • • • • • • • • • • • • • • • •	Basemen			vn		Additions Date				
side gable		Front Po			_		Alteration Date				
Roof Mat		full width		ble roof,	wood po						
			Acreage					Other Date(s):			
compositi	on shingle		Visible f	rom Pub	lic Rd			Endangered By	7:		
HISTOR	RICAL DATA:	(See additi	onal history	and sou	irces of ir	nformatio	n on co	ontinuation page)			
Construc	tion Date: 1906		Architec	t:		0	n Kan	sas City Regsiter:			
Signifcan	t Date/Period:										
Areas of	Significance:		Builder:				Date: Contributing?:				
Original	or Significant Ov	ners:	Develope	er:		ľ	On National Register?:				
			William l	H. Whitle	ock						
National	Register eligible?	: Previous S	Surveys:			D	ate:	Cont	ributing?:		
Individua	ally Eligible					<u> </u>		Multiple Property			
District F	Potential					1	art or 1	Multiple Froperty	,		
OTHER	:	ı									
Owner Na	ime			Form	prepared	l by (nan	ne and	organization):	Survey Date:		
Owner Ad	ldress			Bradley	v Wolf, K	СНРО			3/22/2010		
FOR SHP	O USE:										
Date entered			Level of Surv	rey			Additio	nal Research Needed?			
			reconna	issance	intensi	ve	Yes	■ No			
National Register Status Other:											
	in listed district										
Name:	otino = 1:-:1.1	Godini do -11-A									
pending li		(individually) ble									
eligible (district) not eligible not determined											



ADDITIONAL INFORMATION:

Description of Environment and Outbuildings:

Further Description of important architectural features:

This house retains its original 1/1 double hung windows. It has vinyl lap siding over the original shingle and lap siding. The front porch has non-original wood posts and wood lattice.

Historic Integrity: Fair

History and Significance:

This is a vernacular bungalow that has had some alterations but is a common style that would not be individually eligible for listing. 1917 Directory: Claude A. Groom

Eligibility Not eligible

Sources of Information:

1917 City Directory

Water Permit(s) #: 30451

	12010141		, - 0 -	110 11	,	120							
Survey No	e-rs106-03	2	Survey	y Name(s):	Regist	ry Sqı	uare 106					
County:	Jackson	City:	Kans	sas City	□ V	icinity	7	Zip C	ode	64110			
Address:	4508		Tra	ıcy			A	ve	(Ownership: 🔽	Private Public		
Historic N	ame:					Prese	ent N	ame:					
UTM:	Zone: 15 E:		N:		Tov	unship	/Ran	ge/Secti	Section: Twn: 49 Rng: 33 Sec: 28				
Historic U	se (if known):	single	family	y dwelling Current U					e:	single family dwelli	ing		
	crip: North 30 Fee				ock 2, L	lewellyr				g,	8		
	-												
	ECTURAL I		-	`			-	of featu	ires an	outhwildings (
	Category: Build			Chimney unknown		ement:				continuation sh	list, describe on neet:)		
•	e and/or Vernac	ular Typ	pe.	Structura		omo					,		
bungalow				Exterior									
	e: rectangular	T.	exterior asbestos s		• •								
No. of Sto		Foundati			: lim	nestone		Changes					
No. of Bays (1st story): 2						e: unl				Additions Date	e(s):		
Roof Type	Front Po						Alteration Date						
gable on hi		full width	-	-				Moved Date(s):					
Roof Mate		Acreage (rural):						Other Date(s):					
compositio		Visible from Public Rd ✓				•		Endangered By	7:				
HISTOR	ICAL DATA	(Saa a							n on a				
——	ion Date: 1905	(See a	1	nal history and sources of information of						nsas City Regsiter:			
			•	Architect:						v			
	Date/Period:			Builder:					-				
Areas of S	ignificance:			Dunder:				D	Date: Contributing?:				
Original	r Significant Ov	mona		Develope				0	On National Register?:				
	i Significant Ov	mers.		William I		itlaak							
				w iiiiaiii i	.1. VV III	HIOCK							
	Register eligible?	: Previ	ous Su	rveys:				D	ate:	Cont	ributing?:		
	lly Eligible							P	art of	Multiple Property	7		
District Po	otential												
OTHER:													
Owner Nai	me				Form	n prep	ared	by (nan	ne and	d organization):	Survey Date:		
Owner Ado	dress				Bradl	ley Wo	olf, KO	CHPO			3/22/2010		
FOR SHPO	O USE:										_		
Date entered in	n inventory:		Le	evel of Surv	ey				Additio	onal Research Needed?			
				reconnai	issance	i	ntensiv	ve .	Ye	s No			
National Regis	ther:												
	in listed district												
Name: pending lis	ting Daligible	(individual	11 _v)										
eligible (di	_		iiy)										
not determined													



ADDITIONAL INFORMATION:

Description of	Environment and	Outbuildings:
----------------	-----------------	----------------------

Further Description of important architectural features:

The house retains its original 1/1 double hung wood windows. The house has asbestos siding covering the original wood shingle and wood lap siding. The front porch as been enclosed.

Historic Integrity: Fair

History and Significance:

This is a vernacular bungalow that has had some alterations but is a common style that would not be individually eligible for listing. 1917 Directory: Frank L. Funchess

Eligibility Not eligible

Sources of Information:

1917 City Directory

Water Permit(s) #: 28880

	20101412	3/111010		, ,	120		1 0141					
Survey No.:	e-rs106-033	Surv	ey Name(s	s):	Registi	ry Sqı	uare 106					
County:	Jackson	City: Ka	nsas City	\square V	icinity	,	Zip Co	de 6	4110			
Address:	4509	Tı	acy			A	ve	O	wnership:	Private Public		
Historic Na	me: Noah E.	Booe Reside	nce		Prese	ent Na	ame:	<u> </u>				
UTM: Z	Zone: 15 E:	N		Tov	vnship	/Ran	ge/Sectio	ction: Twn: 49 Rng: 33 Sec: 28				
Historic Use	e (if known):	single famil	y dwelling			Cur	rent Use	Use: single family dwelling				
Legal Descr	rip: North 31.25 Fe	eet of South 37.5	Feet Lot 3 B	lock 3, I	Llewelly	n Anne	×X					
ARCHITE	ECTURAL IN	NFORMA'	ΓΙΟΝ (Further	r descr	iption	of featur	es and	l resoruces on co	ontinuation page)		
Property Ca	ategory: Buildi	ng	Chimney	Place	ment:				_	(list, describe on		
	and/or Vernacı		rear gable	e slope	:				continuation	sheet:)		
bungalow		• •	Structural: frame									
Plan shape: rectangular Exterior Cladding:												
No. of Stori	es: 1 1/2	vinyl lap										
No. of Bays	(1st story): 2		Foundati						Changes			
Roof Type:	-		Basemen			knowi	n		Additions Da			
side gable	Front Po	-	-				Alteration Da	` ´				
Roof Mater	ial·		full width			turne	d posts					
composition		Acreage (rural): Visible from Public Rd ✓				1						
			Visible fi	<u></u>					Endangered	ву:		
HISTORI	CAL DATA:	(See addition	onal history	y and s	ources	of inf	formation	on co	ontinuation page))		
Constructio	on Date: 1906		Architect:				Or	Kans	sas City Regsite	er:		
Signifcant I	Date/Period:											
Areas of Sig	gnificance:		Builder:				Do	Date: Contributing?:				
			Noah E. l	Booe				On National Register?:				
Original or	Significant Own	ners:	Develope					On National Register:				
			William l	H. Whi	itlock							
National Re	egister eligible?:	Previous S	urveys:				Da	te:	Cor	ntributing?:		
Individually	Eligible						Pa	rt of N	Multiple Proper	tv		
District Pote	ential						- "		-14101p10 1 1 0 p01			
OTHER:												
Owner Nam	e			Form	ı prep	ared	by (nam	e and	organization):	Survey Date:		
Owner Addı	ress			Bradl	ley Wo	lf, KO	CHPO			3/22/2010		
FOR SHPO	USE:											
Date entered in i	inventory:		Level of Surv	rey			1	Addition	nal Research Needed	?		
			reconnai	issance	iı	ntensiv	e	Yes	■ No			
National Registe			Other:									
	n listed district											
Name: pending listing	ng aligible (individually)										
eligible (distr	_	-										
not determined												



ADDITIONAL INFORMATION:

Descript	tion of	Environment	and	Outbuilding	s:

Further Description of important architectural features:

This house has vinyl replacement windows and vinyl lap siding over the original shingle and lap siding. The front porch has non-original wood posts.

Historic Integrity: Fair

History and Significance:

This is a vernacular bungalow that has had some alterations but is a common style that would not be individually eligible for listing. 1917 Directory: Benjamin F. Bybee

Eligibility Not eligible

Sources of Information:

1917 City Directory

Water Permit(s) #: 30452

			11 011	1 1 0.						
Survey No.: e-rs106-001	Survey Nam	e(s): F	Registry S	Square 1	06					
County: Jackson City	: Kansas Cit	nsas City			p Code 64110					
Address: 4337	Troost		Ave			Ownership:	✓ Priva	te Public		
Historic Name:		Present Name:								
UTM: Zone: 15 E:	N:	Township/Range/Section: Twn: 49 Rng: 33								
		10%					Kiig. 33	Sec: 28		
	nmercial			Current		commercial				
Legal Descrip: South 26 Feet Lot 1) Block 1, Wightman	& Henderso	on's Troost	Avenue A	ddition					
ARCHITECTURAL INFO	RMATION	(Further	descript	ion of fe	atures an	nd resoruces o	n continua	tion page)		
Property Category: Building	Chimi	ney Placei						describe on		
Arch. Style and/or Vernacular	Type:					continuat	ion sheet:)		
two-part commercial block		ural: ma	asonry							
Plan shape: rectangular	III	or Claddi	ing:							
No. of Stories: 2	brick									
No. of Bays (1st story): 2		ation Ma				Changes	D 4 ()			
Roof Type:		ent Type		own			ns Date(s):			
flat		Porch Ty ory, full w	-	roof br	iak nasts	☐ Alteration Date(s): ☐ Moved Date(s):				
Roof Material:		ge (rural)		1001, 01	ick posts	Other Date(s):				
tar & gravel		Visible from Public Rd ✓					ered By:			
HISTORICAL DATA: (SA	l				tion on a	continuation n	.aga)			
Construction Date: 1909		and history and sources of information Architect:				On Kansas City Regsiter:				
		Arcintect.								
Significant Date/Period: Areas of Significance:	utl A our									
Areas of Significance:		Builder: John A. Shilling				Date: Contributing?:				
Original or Significant Owners					On National Register?:					
Original of Significant Owners	Beven	per.								
					4					
National Register eligible?: Pr	evious Surveys:			Date: Contributing?:						
District Potential					Part of	rt of Multiple Property				
OTHER:										
Owner Name		Form prepared by (name an Bradley Wolf, KCHPO								
Owner Address		Bradle	ey Wolf,	KCHPC	O 3/22/2010					
FOR SHPO USE:	1 1 60				A 11'0'	1D 1M	1 10			
Date entered in inventory:		_ ' _ _				Additional Research Needed? Yes No				
National Register Status	Other:									
listed in listed district										
Name:										
pending listing eligible (indivi	dually)									
eligible (district) not eligible										



1917 City Directory

Water Permit(s) #: 40913

ADDITIONAL INFORMATION:
Description of Environment and Outbuildings:
Further Description of important architectural features:
Historic Integrity: Poor
History and Significance:
This is a vernacular two-part commercial block that has had the storefront altered and the windows infilled, and would not be eligible for listing. 1917 Directory: A.F. Roth, Cleaner
Eligibility Not eligible
Sources of Information:

Building Permit(s) #:

9423

11110111	TECTORIE.	D , 111 0 1 0	7112 0 11	, ,	120		- 0111	_				
Survey No	o.: e-rs106-00	2 Surv	ey Name(s	s):]	Registı	ry Squ	are 106					
County:	Jackson	City: Ka	nsas City	☐ Vicinity Zi		Zip Co	Code 64110					
Address:	4401-05	Tı	roost			Ave			vnership:	✓ Pı	rivate	_ Public
Historic N		Present Name:										
UTM:	:	Township/Range/Sect					Twn: 49	Rng: 3	3	Sec:28		
Historic U				Curi	rent Use	cc	mmercial					
Legal Des	lyn Place Ame	yn Place Amended Plat										
ARCHI	TECTURAL II	NFORMA'	TION (Further	r descr	iption	of featur	es and	resoruces (on conti	nuatio	on page)
	Category: Build		`	Chimney Placement:					1			scribe on
	le and/or Vernac								continuation sheet:)			
_	ommercial block	J F	Structur	al: m	asonry	,			1			
	e: rectangular		Exterior	Cladd	ing:				1			
No. of Sto			concrete	block								
	ys (1st story): 1		Foundat	ion Ma	aterial	: con	crete		Changes			
Roof Typ	•		Basemen			known	1		_	ns Date(s		
flat	-		Front Po	rch Ty	ype:				Alteration Date(s): Moved Date(s):			
Roof Material:			n/a Acreage (rural):					Other Date(s):				
tar & gravel			Visible from Public Rd ✓					Endangered By:				
	RICAL DATA:	(See additi	1		ources	of inf			ntinuation pas City Re			
Construction Date: 1961			Architect:				114113	as city Ke	gsitei.			
Signifcant Date/Period:			D 41									
Areas of S	Significance:		Builder:			Da	Date: Contributing?:					
Original (or Significant Au	marc•	Develope	Developer:			On	On National Register?:				
_	Original or Significant Owners: Reuben Brenner			Developer:								
		1					_					
	ational Register eligible?: Previous Surveys: Individually Eligible Date: Contributing?:							ng?:				
District P					Pa	Part of Multiple Property						
OTHER											T	
Owner Na		Form prepared by (nam			•					•		
Owner Address				Bradl	ey Wo	lf, KC	CHPO	O 3/22/20			/2010	
FOR SHP	O USE:											
Date entered in inventory:				Level of Survey			_	Additional Research Needed?				
National Regi	cter Status		other:									
	in listed district		outer.									
Name:												
pending li	sting eligible	(individually)										
eligible (d	-	ble										
not determ	nined											



ADDITIONAL INFORMATION:

Description of Environment and Outbuildings:					
Further Description of important architectu	ral features:				
W. 4 . 1 . 4 . Co. 1					
Historic Integrity: Good					
History and Significance:					
This simple commercial block is less than 50 years.	ears old and not eligible for listing.				
Eligibility Not eligible					
Sources of Information:					
Water Permit(s) #: 10062	Building Permit(s) #: 19319				

11110111	TEOTORIA.	3/111010		, ,	1202		0 2 42 11					
Survey No	o.: e-rs106-03	Surve	ey Name(s	s): F	Registry	y Squ	are 106					
County:	Jackson	City: Kar	nsas City	☐ Vicinity Zip		Zip Coo	Code 64110					
Address:	4448-50	Vi	rginia	Ave			Ov	Ownership: Private Public			Public	
Historic Name:				Present Name:								
UTM:	Zone: 15 E:	N:		Tow	Township/Range/Section:			n: 7	Twn: 49 Rng: 33 Sec: 28			
Historic Use (if known): multifamily dw						Curi	rent Use:	m	ultifamily dwelling			
Legal Des	crip: Lot 14 Block	3, Llewellyn Plac	e Amended P	lat								
ARCHIT	TECTURAL II	NFORMAT	TION (TON (Further description of features and						n contin	uation	page)
Property	Category: Buildi	ng	Chimney	Placer	ment:				Outbuildi			ibe on
	le and/or Vernac		center rid	lge					continuation sheet:)			
Prairie		• •	Structura	Structural: unknown								
Plan shap	e: rectangular		Exterior		ing:							
No. of Sto	ories: 2		brick/stuc									
No. of Ba	ys (1st story): 2		Foundati						Changes			
Roof Typ	e:		Basemen			nown	<u> </u>		Addition			
hipped			Front Po full width	•	-	brial	r n osts	☐ Alteration Date(s): ☐ Moved Date(s):				
Roof Mat	erial:		-			DITCK	L posts	Other Date(s):				
clay spanish tile			Acreage (rural): Visible from Public Rd						Endangered By:			
, ,	ı	al history and sources of information on continuation page)										
	CICAL DATA:	(See adding	Architec		ources ()1 1H1			as City Reg			
Significant Date/Period:			m cmeet.						,			
			Builder:									
Aleas of S	8			Biggs & Biggs				Date: Contributing?:				
Original (or Significant Ow	nerc•	Developer:				On	On National Register?:				
Steve Smi	_	ners.	_		Building Co.							
National l	Register eligible?	Previous S	IIrvevs•				— D-/					
✓ Individua		Trevious	ui veys.				<u> </u>	Date: Contributing?:				· · · · · · · · · · · · · · · · · · ·
District P	P					Part of Multiple Property						
OTHER	•						<u> </u>					
Owner Na	me			Form	prepa	red l	by (name	and o	organization	n):	Survey	Date:
Owner Address			Bradley Wolf, KCHPO)10
FOR SHP	O USE:											
			_ ' _				Additional Research Needed?					
			reconnaissance intensive Yes No									
National Regi	_		Other:									
	in listed district											
Name: pending li	sting eligible (individually)										
eligible (d		-										
not determ	nined											



ADDITIONAL INFORMATION:

Water Permit(s) #: 20153

ADDITIONAL IN ORMATION.
Description of Environment and Outbuildings:
Further Description of important architectural features:
rurtner Description of important arcintectural features:
Historic Integrity: Excellent
History and Significance:
Eligible as part of Working Class Apartments of KC, MPS
Eligibility Eligible as part of MPS
Sources of Information:
Western Contractor, August 19, 1925, p.36