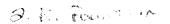


MISSOURI HISTORIC PROPERTY INVENTORY FORM

REFERENCE NUMBER		A. HIST	ORIC NAME						
					- April	· 1/4		1 Marine	
B. COUNTY		C. OTHE	R NAME (S)						
031 Cape Girard	deau								
D. ADDRESS				E. CITY F. VICINI			ΙΤΥ	G. RESTRICTED	H. ACREAGE
2 N. Fountain Street				Cape Girardeau					
I. SECTION	J. TOWNSHIP	K. RANGE	L. SPANISH LAND	GRANT	M. QUARTER SECTI	ONS	N. C	OWNERSHIP	
5	30	14						PRIVATE LOCAL :	STATE FEDERAL
O. AGENCY(S)									
1.					2.				- CAST - 1-0195*FTC
P. UTM ZONE	EASTING	NC	RTHING	١	SGS QUADRANGLE	Q	AREA(S) OF SIGNIFICANCE/CON	TEXT(S)
1.			1 1 1 1 1			1	030 A	Architecture	
2.						2.		1	
3.	1 1 1 1 1		1 1 1 1 1			3.			
	1 1 1 1 1	/	1 1 1 1			4	•		
R. SIGNIFICANT PERSON(S)				T. SIGNIFICA	NCE	L			
1.			1					ti family building,cor	
2.	4.00			window un	ts on the corners. I	A single on	e over d	ver one double hung one double hung win	dow is centered
3.				concrete pa	nel above the third	d floor wind	low The	al of the first floor ex e central bay has a do above the doorway	oor in the center
S. SIGNIFICANT EVENT DATE(S)			and third fl	oors. The brickwork	k in the cer	iter sec	tion steps back appr	oximately one
1.								outside courses. The epped back façade. 1	
				same type	of windows directly	above the	se wind	lows on the second a	and thrid floors.
				The south bay is a mirror image of the north bay The roof is flat and there are stone cornice cap along the entire cornice.					
2.				☐ See Co	ntinuation Sheet				



MO 780-1257 (5-92) MISSOURI DEPARTMENT OF NATURAL RESOURCES HISTORIC PRESERVATION DEPARTMENT

2. A. ARCHITECT/BUILDER/DESIGNER/ENG 1.	GINEER	2.			3	3.		
2.b. ARCHITECTURAL STYLE	-		2.0	C. VE	RNACULAR TYPE			
73 Art Deco								
	. ALTERATION DATE			*****				
(CIRCA) 1940 1.	0000	2. 0000	3.	000	00	4. 0000 5.	0000	
	. DATE MOVED	2.H. DESTRUCTION DAT				DRESS (IF DIFFERENT)		
(CIRCA)		Brenda & Kenneth Ruth, 751 Woodbine, Cpe Girardeau						
2.J. HISTORIC FUNCTION								
1. 01 DOMESTIC	2.		3.			4.	5.	
2.K. HISTORIC SUBFUNCTION 1. 01B	2.	3.			4.		5.	
2.L. NO. OF ANCILLARY STRUCTURES	2.M. RESOURC	E TYPE		2.	N. STORIES			
11		SITE STRUCT	URE OBJECT	1.		2.	3. 0	
2.O. STRUCTURAL SYSTEMS	2.P. EXTERI	OR WALL MATERIALS		2.Q.	OTHER MATERIALS			
1. UD Undetermined	1. 30 Brick			1.		3.		
2.	2.			2.		4.		
2.R. ROOF SHAPES	2.S. ROOF MA	ATERIALS		2.T.	ROOF FEATURES			
1. FT Flat	1. 99 Othe	er		1.		4.		
2.						2.U. FOUNDATION MATERIALS		
	2.			2.		1. 65 Concrete		
3.	3.			3.		2.		
2.V. PORCHES 1.	2.		3.			2.W. PLAN RC Rectangle		
2.X. FURTHER DESCRIPTION			2.Y. DESCRIPTIO		ENVIRONMENT AND garage in the re	<u> </u>		
2.Z. SOURCES OF INFORMATION	PREPARED BY				ORGANIZATION		DATE	
	Kim Leazenb	y & Pam Watson			Southeast Missou	uri State University	August 9, 2004	



MISSOURI HISTOR	IC PROPERTY I	NVENTO	RY FORM					Clark	45.007.002
REFERENCE NUMBER		A. HIS	TORIC NAME						
B. COUNTY	·	с. отн	ER NAME (S)						
031 Cape Gira	rdeau								
D. ADDRESS				E. CIT	Y	F. VICINITY	′	G. RESTRICTED	H. ACREAGE
14 N. Fountain Street				Саре	Girardeau				
I. SECTION	J. TOWNSHIP	K. RANGE	L. SPANISH LAND GRAN	Т	M. QUARTER SECTI	ONS	N. OW	NERSHIP	
5	30	14					⊠ PRI	VATE LOCAL . S	STATE FEDERAL
O. AGENCY(S)									
1.					2.				
P. UTM ZONE	EASTING	N	ORTHING	L	SGS QUADRANGLE	Q. <i>A</i>	AREA(S) O	F SIGNIFICANCE/CON	TEXT(S)
1.	1 1 1 1 1		1 1 1 1 1			1.	030 Arc	hitecture	
2.	1 1 1 1 1		1 1 1 1 1			2.			
3.	1 1 1 1 1		1 1 1 1 1			3.			
4.	/ / / / /		1 1 1 1			4.			
R. SIGNIFICANT PERSON(S)			T. S	IGNIFICA	VCE				
1.					story side gabled				
2.	which	ch is su	first floor has a ful oported by four na in the north and ce	rrow wooden	column	s. The first floor h	as three bays		
3.				th bay.	The second floor h The steeply pitch	as one, one o	over one	double hung win	dow in the
S. SIGNIFICANT EVENT DATE(S)				the main section, there is a two story addition with a cross gabled roof. To the rear of this addition is a one story addition with a shed roof.					
1. 2.				See Cor	ntinuation Sheet				
			i						

MO 780-1257 (5-92) MISSOURI DEPARTMENT OF NATURAL RESOURCES HISTORIC PRESERVATION DEPARTMENT

14 N. Fountain

2. A. ARCHITECT/BUILDER/DESIGNER/ENGIN	NEER						
1.		2.			3.		
2.b. ARCHITECTURAL STYLE				2.C. VERNACULAR	TYPE		
50 Colonial Revival							
2.D. CONSTRUCTION DATE 2.E. /	ALTERATION DATE						
1910	0000	2. 0000		3. 0000	4. 0000	5. 0000	
2.F. RECONSTRUCTION DATE 2.G. (CIRCA)	DATE MOVED	2.H. DESTRUCTION DAT	TE	2.I. OWNER'S NA	ME & ADDRESS (IF DIFFERENT)		
(CIRCA)				Erma Seabaug	gh 311 Spring Cape Girardeau M	10	
2.J. HISTORIC FUNCTION				-			
1. 01 DOMESTIC	2.		3.		4.	5.	
2.K. HISTORIC SUBFUNCTION							
1. 01B	2.	3.			4.	5.	
2.L. NO. OF ANCILLARY STRUCTURES	2.M. RESOURCE	E TYPE		2.N. STORIE	S		
	BUILDING	SITE STRUCT	URE OBJECT	1.	2. 0	3.	· · · · · · · · · · · · · · · · · · ·
2.O. STRUCTURAL SYSTEMS	2.P. EXTERI	OR WALL MATERIALS		2.Q. OTHER MA			*
1. WU Wood undertermined	1. 21 woode	en clapboards		1.	3.		
2.	2.			2.	4.		
2.R. ROOF SHAPES	2.S. ROOF MA	TERIALS		2.T. ROOF FEAT	TURES		
1. GB Gable	1. 63 Asph	nalt		1.	4.		
2					2.U. FOUNDATION MATERIA	ALS	
2.	2.			2.	1. 65 concrete		
3.	3.			3.	2.		
2.V. PORCHES 1. FU Full	2.		3.	<u></u>	2.W. PLAN RC Rectangle		
2.X. FURTHER DESCRIPTION				ION OF ENVIRONM	ENT AND OUTBUILDINGS		
2.Z. SOURCES OF INFORMATION	PREPARED BY			ORGANIZA	TION	DATE	
	Kim Leazenby	y & Pam Watson		Southeas	t Missouri State University	April 25,	2004



MISSOURI HISTORI	C PROPERTY I	NVENT	ORY FORM	CG-	· A.C.	-007-003				
REFERENCE NUMBER		A. H	ISTORIC NAME				-			
B. COUNTY		C. O	THER NAME (S)							
031 Cape Girard	deau									
D. ADDRESS				E.	CITY		F. VICINITY	′ ′	G. RESTRICTED	H. ACREAGE
16 N. Fountain Street		·			Cape Girardeau					
I. SECTION	J. TOWNSHIP	K. RANGE	L. SPANISH LAND	GRANT		M. QUARTER SECTION	ONS	N. OWN	ERSHIP	
5	30	14						⊠ PRIV □ MIX	ATE LOCAL SED	TATE FEDERAL
O. AGENCY(S)										
1.						2.				
P. UTM ZONE	EASTING		NORTHING		US	GS QUADRANGLE	Q. A	AREA(S) OF	SIGNIFICANCE/CONT	EXT(S)
1.			1 1 1 1 1	.			1.	030 Arcl	hitecture	
2.	1 1 1 1 1		1 1 1 1 1				2.	280 Soc	ial history	
3.	1 1 1 1 1		1 1 1 1 1				3.			
4.	1 1 1 1 1		1 1 1 1 1				4.			
R. SIGNIFICANT PERSON(S)				T. SIGNII	FICAN	Œ				
1.				The hip	ped p	story, brick Itania porch roof is held u north end of the f	up by five co	lumns ar	nd is covered with	asphalt
3.		·		building nine ove	g. The er nir	ere is a large wind ne windows with a	ow on the fir n eight unit 1	st floor o	of this section with and arched windo	n sided by side ws. There are
S. SIGNIFICANT EVENT DATE(S)		· · · · · · · · · · · · · · · · · · ·				er one double hung underneith the pe				
1.				with louvers underneith the peak of the roof. There are decorative brackets under the eaves of the moderately pitched hipped roof. The second story southern section is so back from the front northern section by about ten feet. The first floor has a door with a transom The second floor has an off centered typical arched window. There is a						
				rear gal	DIEG	addition with a tw	o story porc	n.		
2.				☐ See	Cont	inuation Sheet				

HISTORIC PRESERVATION DEPARTMENT (6) House as A JEFFERSON CITY, MO 65102 2. A. ARCHITECT/BUILDER/DESIGNER/ENGINEER 1. 2. 3. 2.b. ARCHITECTURAL STYLE 2.C. VERNACULAR TYPE 42 Italianate 2.D. CONSTRUCTION DATE 2.E. ALTERATION DATE (CIRCA) 1895 1. 0000 0000 3. 0000 0000 5. 2.H. DESTRUCTION DATE 2.I. OWNER'S NAME & ADDRESS (IF DIFFERENT) 2.F. RECONSTRUCTION DATE 2.G. DATE MOVED (CIRCA) Wm. & Evelyn Stover, P.O. Box 97 Cape Girardeau 2.J. HISTORIC FUNCTION 1. 01 DOMESTIC 2. 3. 4. 5. 2.K. HISTORIC SUBFUNCTION 2. 5. 01A

2.L. NO. OF ANCILLARY STRUCTURES	2.M. RESOURCE TYPE	2.N. STORIES		
	☑ BUILDING ☐ SITE ☐ STRUCTURE ☐ OB:	ECT 1.	2. 0	3.
2.O. STRUCTURAL SYSTEMS	2.P. EXTERIOR WALL MATERIALS	2.Q. OTHER MATERIALS	5	
1. UD Undetermined	1. 30 brick	1.	3.	
2.	2.	2.	4.	
2.R. ROOF SHAPES	2.S. ROOF MATERIALS	2.T. ROOF FEATURES		
1. GB Gable	1. 63 Asphalt Shingles	1.	4.	
2.	2.	2.	2.U. FOUNDATION MATERIALS 1. 40 Stone	
3.	3.	3.	2.	
2.V. PORCHES 1. TQ Three-Quarter	2. 3		2.W. PLAN LS L-shape	
2.X. FURTHER DESCRIPTION	2.Y. DESC	RIPTION OF ENVIRONMENT AN	D OUTBUILDINGS	

One unit detatched garage in rear of building



MISSOURI HISTOR	IC PROPERTY I	NVENT	ORY FORM	$\subset \mathfrak{G}$	A5-6	007-004				
REFERENCE NUMBER		A. F	HISTORIC NAME							
B. COUNTY		c. o	THER NAME (S)							
031 Cape Gira	rdeau									
D. ADDRESS				E. C	ΠY		F. VICI	NITY	G. RESTRICTED	H. ACREAGE
28 N. Fountain Street				Cap	e Gira					
I. SECTION	J. TOWNSHIP	K. RANGE	L. SPANISH LAND	GRANT	М	QUARTER SECTI	IONS	N. C	OWNERSHIP	
5	30	14							PRIVATE LOCAL S	TATE FEDERAL
O. AGENCY(S)										
1.					2.					
P. UTM ZONE	EASTING		NORTHING		USGS	QUADRANGLE		Q. AREA(S	S) OF SIGNIFICANCE/CONT	EXT(S)
1.	1 1 1 1 1		1111					1. 030	Architecture	
2.	1 1 1 1 1		1 1 1 1 1					2.		
3.	1 1 1 1 1		1 1 1 1 1	,				3.		
4.	/ / / / /		1 1 1 1 1					4.		
R. SIGNIFICANT PERSON(S)				T. SIGNIFIC	CANCE					
1.									There is a full width fi	
2.									er sits above the fron brackets in the entry	
				rafter tails	s unde	r the eaves. T	he house	is compr	ised of two bays, wit	th two side by
3.							double hung window ouble hung windows			
S. SIGNIFICANT EVENT DATE(S		bay. Ther	e is a	shed roof that	extends of	out from	the front façade with	n decorative		
1.				brackets as well as exposed rafter tails under the eaves. The porch roof and shed roof are tiled. The main roof is flat.						
2.		☐ See C	ontinu	ation Sheet						

28 H. Promon

2. A. ARCHITECT/BUILDER/DESIGNER/E	NGINEER							
1.		2.			3.			
2.b. ARCHITECTURAL STYLE			2.	C. VERNACULAR TYPE				
			65	Craftsman				
2.D. CONSTRUCTION DATE	2.E. ALTERATION DATE							
(CIRCA)								
1920	1. 0000	2. 0000	3.	. 0000	4.	0000	5. 00	000
2.F. RECONSTRUCTION DATE (CIRCA)	2.G. DATE MOVED	2.H. DESTRUCTION DATE	E 2	2.I. OWNER'S NAME & AL	DDRESS (IF D	IFFERENT)		
(CIRCA)				Calvin & Germaine L	ynch, 1820) Marietta Cpe	Gir.	
2.J. HISTORIC FUNCTION								
1. 01 DOMESTIC	2.		3.		4.			5.
2.K. HISTORIC SUBPUNCTION								
1. 01B	2.	3.		4.			5.	
2.L. NO. OF ANCILLARY STRUCTURES	2.M. RESOURCE	TYPE		2.N. STORIES				
	☑ BUILDING	SITE STRUCTU	IRE OBJECT	1.		2. 0		3.
2.O. STRUCTURAL SYSTEMS	2.P. EXTERI	OR WALL MATERIALS		2.Q. OTHER MATERIAL	S	2. 0		<u> </u>
1. WU Wood undertermined	1. 30 Brick			1.		3.		
2.	2.			2.		4.		
2.R. ROOF SHAPES	2.S. ROOF MA	TERIALS		2.T. ROOF FEATURES				
1. FT Flat	1. 70 Tile			1.	4.			
2	2. 99 Oth	~~		2	2.U. FOU	NDATION MATERIA	ALS	
2.	2. 99 Oth	ei 		2.	1. 65 C	oncrete		
3.	3.			3.	2.			
2.V. PORCHES 1. FU Full	2.		3.		2.W. PLA RO	N C Rectangle		
2.X. FURTHER DESCRIPTION			2.Y. DESCRIPTION	ON OF ENVIRONMENT AN	ID OUTBUILD	INGS		
2.Z. SOURCES OF INFORMATION	PREPARED BY			ORGANIZATION				DATE
	Kim Leazenby	& Pam Watson		Southeast Misso	ouri State I	University		April 25, 2004



MISSOURI HISTORI	ISSOURI HISTORIC PROPERTY INVENTORY FORM						\subset	G-195-00	7-005		
REFERENCE NUMBER		A. HIS	TORIC NAME								
		u									
B. COUNTY		с. отн	ER NAME (S)								
031 Cape Girar	deau										
D. ADDRESS				E. CITY	,	F. VICINITY	<u> </u>	RESTRICTED	H. ACREAGE		
				E. CI11			G. F	RESTRICTED	H. ACREAGE		
34 N. Fountain Street				Cape Girardeau							
I. SECTION	J. TOWNSHIP	K. RANGE	L. SPANISH LAND GRAN	Γ	M. QUARTER SECT	TONS	N. OWNERS	SHIP			
								LOCAL S	TATE FEDERAL		
5	30	14					☐ MIXED				
O. AGENCY(S)											
1.					2.						
P. UTM ZONE	EASTING	N	ORTHING	U:	SGS QUADRANGLE	Q. A	AREA(S) OF SIG	GNIFICANCE/CONT	EXT(S)		
	/ / / / /		/ / / / /								
1.			, , , , , ,			1.	030 Archite	ecture			
2.	/ / / / /		/ / / / /			2.					
3.	1 1 1 1 1		1 1 1 1 1			3.					
	1 1 1 1 1		/ / / / /			4.					
4.			T = 0.								
R. SIGNIFICANT PERSON(S)			T. SI	GNIFICAN	ICE						
1.					s a two story asy						
2.					n wooded clapboa						
Z.					osts supporting the costs supporting the costs are costs and costs are costs are costs and costs are costs						
3.				the cut-away bay.							
	sout	h sectio	n as well with typ	oical windows.	There is pe	edimented trim	over all of the				
S. SIGNIFICANT EVENT DATE(S)					ere are decorative						
1.	1.				over the north bay section. The complex roof is covered with asphalt shingles.						
2.			tn:	See Con	tinuation Sheet						
			-								

MO 780-1257 (5-92) MISSOURI DEPARTMENT OF NATURAL RESOURCES HISTORIC PRESERVATION DEPARTMENT

P.O. BOX 176 JEFFERSON CITY, MO 65102

C.G -AS-007-005

34 N. Fourtain

2. A. ARCHITECT/BUILDER/DESIGNER/E	NGINEER						
1.		2.			3 .		
2.b. ARCHITECTURAL STYLE			2.C.	VERNACULAR TYPE			
45 Queen Anne							
2.D. CONSTRUCTION DATE 2 (CIRCA)	.E. ALTERATION DATE		****				
	0000	2. 0000	3.	0000	4. 0000	5. 00	000
2.F. RECONSTRUCTION DATE 2 (CIRCA)	.G. DATE MOVED	2.H. DESTRUCTION DAT	E 2.1	. OWNER'S NAME & AD	DRESS (IF DIFFERENT)		
(Cind y			Sa	arah Riley, Alan Nas	slund		
2.J. HISTORIC FUNCTION							
1. 01 DOMESTIC	2.		3.		4.		5.
2.K. HISTORIC SUBFUNCTION							
1. 01A	2.	3.		4.		5.	
2.L. NO. OF ANCILLARY STRUCTURES	2.M. RESOURCE	TYPE		2.N. STORIES			
	BUILDING	SITE STRUCTU	JRE OBJECT	1.	2.	0	3.
2.O. STRUCTURAL SYSTEMS	2.P. EXTERIO	OR WALL MATERIALS	2	2.Q. OTHER MATERIALS			
1. BF Balloon Frame	1. 21 Woode	n Clapboards		L	3.	w	WV7421
2.	2.			2.	4.		
2.R. ROOF SHAPES	2.S. ROOF MA	TERIALS	1	2.T. ROOF FEATURES			
1. CM Complex	1. 63 Asph	alt Shingles	1	L. DR Dormer	4.		
2.	2.			2.	2.U. FOUNDATION M	MATERIALS	
2.	2.				1. 40 Stone		
3.	3.		3	3.	2.		
2.V. PORCHES 1. OH One-Half	2.		3.		2.W. PLAN IR Irregula	ar	
2.X. FURTHER DESCRIPTION				OF ENVIRONMENT AND	OUTBUILDINGS		
2.Z. SOURCES OF INFORMATION	PREPARED BY			ORGANIZATION			DATE
	Kim Leazenby	& Pam Watson		Southeast Misso	uri State University	/	April 25, 2004



MISSOURI HISTORI	RY FORM		CG.AS.	007-00	م)				
REFERENCE NUMBER		A. HIS	STORIC NAME						
B. COUNTY		C. OTI	HER NAME (S)						
031 Cape Girar	deau	Christ	t Episcopal Church Off	ice					
D. ADDRESS				E. CITY		F. VICINIT	Y	G. RESTRICTED	H. ACREAGE
38 Fountain Street				Cape	Girardeau				
I. SECTION	J. TOWNSHIP	K. RANGE	L. SPANISH LAND GR	ANT	M. QUARTER SEC	TIONS	N. OW	NERSHIP	
5	30	14					_	IVATE LOCAL S	TATE FEDERAL
O. AGENCY(S)									
1.					2.				
P. UTM ZONE	EASTING	ŗ	NORTHING	U:	GS QUADRANGLE	Q. /	AREA(S) (OF SIGNIFICANCE/CONT	EXT(S)
1.	1 1 1 1 1		1 1 1 1 1			1.			
2.	1 1 1 1 1		1 1 1 1 1			2.			
3.	/ / / / /		1 1 1 1 1			3.			
4.	1 1 1 1 1		1 1 1 1 1			4.			
R. SIGNIFICANT PERSON(S)			T.	SIGNIFICAN	CE				
1.								e. It is comprised o here is a central do	
2.	oi	ver one do	uble hung windo	w in the cente	r of the	two outsaide bays, noderately pitched	There is a four		
3.				ith a shed	dormer. The she	ed dormer in th	ne front	has five evenly spa decorative bracket	ced windows All
S. SIGNIFICANT EVENT DATE(S)			er					ers are covered wit	
1.	1.								
2.] See Con	tinuation Sheet				

MO 780-1257 (5-92) MISSOURI DEPARTMENT OF NATURAL RESOURCES HISTORIC PRESERVATION DEPARTMENT

38 Fountain Si

2. A. ARCHITECT/BUILDER/DESIGNER,	/ENGINEER						
1.		2.			3.		
2.b. ARCHITECTURAL STYLE			2.C.	VERNACULAR TYPE			
65 Craftsman Bungalow							
2.D. CONSTRUCTION DATE	2.E. ALTERATION DATE						
(CIRCA) 1920	1.	2.	3.		4.	5.	
2.F. RECONSTRUCTION DATE (CIRCA)	2.G. DATE MOVED	2.H. DESTRUCTION DATE	E 2.I	. OWNER'S NAME & AI	DDRESS (IF DIFFERENT)		
(CIRCA)			Ch	nrist Episcopal Chu	rch		
2.J. HISTORIC FUNCTION							
1. 06 RELIGION	2.		3.		4.		5.
2.K. HISTORIC SUBFUNCTION							
1.	2.	3.		4.		5.	
2.L. NO. OF ANCILLARY STRUCTURES	2.M. RESOURCE	TYPE		2.N. STORIES			
	BUILDING	SITE STRUCTU	IRE OBJECT	1. X	2.		3.
2.O. STRUCTURAL SYSTEMS	2.P. EXTERI	OR WALL MATERIALS	2	Q. OTHER MATERIAL	The second of th		
1. WU Wood undertermined	1. 61 Stucco		1		3.	· · · · · · · · · · · · · · · · · · ·	
2.	2. 21 Woode	en Clapboards	2	2.	4.		
2.R. ROOF SHAPES	2.S. ROOF MA	TERIALS	2	P.T. ROOF FEATURES			
1. GB Gable	1. 63 Asph	nalt	1	. DR Dormer	4.		
2.				2.	2.U. FOUNDATION MATE	RIALS	
<u>د.</u>	2.			· ·	1. 40 Stone		
3.	3.		3	3.	2.		
2.V. PORCHES 1. FU Full	2		3		2.W. PLAN		
2.X. FURTHER DESCRIPTION	2.		3. 2.Y. DESCRIPTION	OF ENVIRONMENT AN	ID OUTBUILDINGS		
2.Z. SOURCES OF INFORMATION	PREPARED BY			ORGANIZATION			DATE
	Kim Leazenby	& Pam Watson		Southeast Misso	ouri State University		April 25, 2004



MISSOURI HISTORIC PROPERTY INVENTORY FORM

CG-AS-007-007

REFERENCE NUMBER	STORIC NAME s Auto Repair								
B. COUNTY		C. OT	HER NAME (S)						
031 Cape Girard	leau	L							
D. ADDRESS				E. CITY	,	F. VICINITY	G. RESTRICTED	H. ACREAGE	
101 South Frederick St.			_	Cape	Girardeau				
I. SECTION	J. TOWNSHIP	K. RANGE	L. SPANISH LAND	GRANT	M. QUARTER SECTI	IONS N	. OWNERSHIP		
5	30	14					PRIVATE LOCAL MIXED	STATE FEDERAL	
O. AGENCY(S)									
1.					2.				
P. UTM ZONE	EASTING		NORTHING	U	GGS QUADRANGLE	Q. ARE	A(S) OF SIGNIFICANCE/CON	TEXT(S)	
1.	1 1 1 1 1		1 1 1 1 1			1.			
2.	1 1 1 1 1		1 1 1 1 1			2.			
3.	1 1 1 1 1		1 1 1 1 1			3.			
4.	/ / / / /		1 1 1 1 1			4.			
R. SIGNIFICANT PERSON(S)				T. SIGNIFICAL	NCE				
1.							nercial vernacular build		
2.				dominant features are the three garage doors in the front of the building. The doorway is located in the northeast corner and there are no windows on the front east façade. There are small square windows with sills on the north and south side					
3.				facades.	There are small s	square windows	with sills on the north	anu south side	
S. SIGNIFICANT EVENT DATE(S)									
1.						· · · · · · · · · · · · · · · · · · ·			
2.					tinuation Sheet				

MO 780-1257 (5-92) MISSOURI DEPARTMENT OF NATURAL RESOURCES HISTORIC PRESERVATION DEPARTMENT

101 S. Frederick A

2. A. ARCHITECT/BUILDER/DESIGNER/ENGINEER										
1.		2.		3.						
2.b. ARCHITECTURAL STYLE			2.C.	2.C. VERNACULAR TYPE						
			69							
2.D. CONSTRUCTION DATE	2.E. ALTERATION DATE									
(CIRCA) 1970	1.		_							
		2.	3.		4.	5.				
2.F. RECONSTRUCTION DATE (CIRCA)	2.G. DATE MOVED	2.H. DESTRUCTION DATE	E 2.I.	OWNER'S NAME & AD	DRESS (IF DIFFERENT)					
	ļ 1									
2.J. HISTORIC FUNCTION				<u> </u>						
1. 02 COMMERCE/TRADE	2.		3.		4.		5.			
2.K. HISTORIC SUBFUNCTION										
1. 02E	2.	3.		4.		5.				
2.L. NO. OF ANCILLARY STRUCTURES 2.M. RESOURCE TYPE				2.N. STORIES						
	⋈ BUILDING	SITE STRUCTU	JRE 🗌 OBJECT				2			
2.O. STRUCTURAL SYSTEMS	2.P. EXTERI	OR WALL MATERIALS		1. 1 Q. OTHER MATERIALS	2.		3.			
1. BF Balloon Frame	1. 30			50	3.					
2.	2.		2.		4.					
2.R. ROOF SHAPES	2.S. ROOF MA	TERIALS	2.	2.T. ROOF FEATURES						
1. FT Flat	1. 63		1.		4.					
2					2.U. FOUNDATION MATER	IALS				
2.	2.		2.	•	1. 65					
3.	3.		3.		2.					
2.V. PORCHES 1.	2.		3.		2.W. PLAN RC Rectangle					
2.X. FURTHER DESCRIPTION				OF ENVIRONMENT AN	<u> </u>					
2.Z. SOURCES OF INFORMATION	PREPARED BY			ORGANIZATION			DATE			
	Lisa Graham a	and Doug Gasek		Southeast Missouri State University May 4, 2						



MISSOURI HISTORIC PROPERTY INVENTORY FORM

REFERENCE NUMBER	STORIC NAME e, Wilson A., reside	ential							
B. COUNTY		C. OT	HER NAME (S)						
031 Cape Girard	leau	L							
D. ADDRESS				E. CIT	1	F. VICINITY	G. RESTRICTED	H. ACREAGE	
119 South Frederick Stree				Cape	Girardeau				
I. SECTION	J. TOWNSHIP	K. RANGE	L. SPANISH LAND	GRANT	M. QUARTER SECTI	IONS	N. OWNERSHIP		
5	30	14					⊠ PRIVATE □ LOCAL □ ☑ MIXED	STATE FEDERAL	
O. AGENCY(S)									
1.					2.				
P. UTM ZONE	EASTING		NORTHING	Į (SGS QUADRANGLE	Q. A	REA(S) OF SIGNIFICANCE/CO	NTEXT(S)	
1.	/ / / / /		/ / / / /	/		1.			
2.	/ / / / /		/ / / / /	'		2.			
3.	1 1 1 1 1		/ / / / /	1		3.			
4	1 1 1 1 1		/ / / / /			4.			
R. SIGNIFICANT PERSON(S)				T. SIGNIFICA	NCE	l			
1. 2. 3. S. SIGNIFICANT EVENT DATE(S) 1.				The building at 119 South Frederick Street is a one and half-story T-shape form with a steep roof and a one-story corner porch that is confined within the L formed by a gable and wing. The gabled section extends outward west to form a T shape. Spindlework with gated railing supports the porch roof and concrete stairs led to the porch. A small chimney extends from the wing section of the building's roof. The first story of the building is elevated off the ground by an exposed basement. There is a one-story shed roof addition attached to the southeast corner of the building. The lower section of the outer walls is covered with a composite shingle and the higher section with painted wood siding.					
2.			, , , , , , , , , , , , , , , , , , ,	⊠ See Coi	ntinuation Sheet				

1. 3. 2. 2.b. ARCHITECTURAL STYLE 2.C. VERNACULAR TYPE 17 2.D. CONSTRUCTION DATE 2.E. ALTERATION DATE (CIRCA) 1910 1. 2. 3. 5. 2.I. OWNER'S NAME & ADDRESS (IF DIFFERENT) 2.F. RECONSTRUCTION DATE 2.G. DATE MOVED 2.H. DESTRUCTION DATE (CIRCA) 2.J. HISTORIC FUNCTION 1. 01 DOMESTIC 2. 3. 5. 2.K. HISTORIC SUBFUNCTION 1. 01A 2.L. NO. OF ANCILLARY STRUCTURES 2.M. RESOURCE TYPE 2.N. STORIES BUILDING ☐ SITE ☐ STRUCTURE ☐ OBJECT 1 1/2 2.P. EXTERIOR WALL MATERIALS 2.Q. OTHER MATERIALS 2.O. STRUCTURAL SYSTEMS 1. BF Balloon Frame 1. 20 1. 64 3. 2. 2. 2. 2.R. ROOF SHAPES 2.S. ROOF MATERIALS 2.T. ROOF FEATURES 1. IG Intersecting gable 1. 63 1. 2.U. FOUNDATION MATERIALS 2. 2. 2. 1. 65 3. 3. 3. 2. 2.V. PORCHES 2.W. PLAN TS T-shape 2.X. FURTHER DESCRIPTION 2.Y. DESCRIPTION OF ENVIRONMENT AND OUTBUILDINGS 2.Z. SOURCES OF INFORMATION PREPARED BY DATE ORGANIZATION Southeast Missouri State University May 4, 2004 Lisa Graham and Doug Gasek



MISSOURI HIS	ORY FORM					(G-A5.0	\$7.0 4			
REFERENCE NUMBER		1	HISTORIC NAME os, Jerry, governmer	ntal						
B. COUNTY		C. C	THER NAME (S)							
031 Cape	Girardeau	L								
D. ADDRESS				E. CIT	Υ	F. VICINI	TY	G. RESTRICTED	H. ACREAGE	
120-130 South Fred	erick			Cape	Girardeau					
I. SECTION	J. TOWNSHIP	K. RANGE	L. SPANISH LAN	D GRANT	M. QUARTER SEC	TIONS	N. OW	NERSHIP		
5	30	14					☐ PR	IVATE LOCAL S	STATE FEDERAL	
O. AGENCY(S)										
1.					2.					
P. UTM ZONE	EASTING		NORTHING	-	JSGS QUADRANGLE	Q.	AREA(S)	OF SIGNIFICANCE/CONT	TEXT(S)	
1.	/ / / /					1.	250			
2.	1 1 1 1	/	1 1 1 1	/		2.				
3.	1 1 1 1	/	1 1 1 1	/		3.				
4.	1 1 1 1	,	/ / / / /			4.				
R. SIGNIFICANT PERSON	N(S)			T. SIGNIFICA	ANCE					
2.				five distinc	t structures. All the a square two-sto	ne structures ry commercia	are brick al building	a composite building with flat roofs. The gwith patterned wi	e initial indow	
3.				openings, t	hree on each stor	y. Each oper	ning has	de there are six wir metal awning and s ck varies in color ar	square stone	
S. SIGNIFICANT EVENT DATE(S)				design. The building has a stone cornice. The brick varies in color and the roof is flat. The eastern façade has a stone cornice. The brick varies in color and the roof is						
1.				flat. The eastern façade is connected o the second structure. The second structure is one-story with one door and small window. It is a connecting structure, joining both two-story structures. The third structure is a two-story warehouse made of brick and						
2.										

MISSOURI HISTORIC PROPERTY INVENTORY FORM

120-130 S. Frederick	£				,		
2. A. ARCHITECT/BUILDER/DESIGN	ER/ENGINEER						
1.		2.			3.		
2.b. ARCHITECTURAL STYLE			2.0	. VERNACULAR TYP	E		
90			69				
2.D. CONSTRUCTION DATE (CIRCA)	2.E. ALTERATION DATE	E					
1959	1. 1960	2. 1971	3.	1978	4.	5.	
2.F. RECONSTRUCTION DATE (CIRCA)	2.G. DATE MOVED	2.H. DESTRUCTION DATE	2.	I. OWNER'S NAME 8	ADDRESS (IF DIFFERENT)		
2.J. HISTORIC FUNCTION							
1. 04 GOVERNMENT	2.		3.		4.	5.	
2.K. HISTORIC SUBFUNCTION							
1. 04E	2.	3.		4.		5.	
2.L. NO. OF ANCILLARY STRUCTUR	ES 2.M. RESOURC	E TYPE		2.N. STORIES			
	BUILDING	SITE STRUCTU	RE OBJECT	1. 2	2. 1	3.	
2.0. STRUCTURAL SYSTEMS	2.P. EXTER	IOR WALL MATERIALS		2.Q. OTHER MATER			
1. BF Balloon Frame	1. 30			1. 65	3.		
2.	2.			2.	4.		
2.R. ROOF SHAPES	2.S. ROOF M	ATERIALS		2.T. ROOF FEATURE			
1. FT Flat	1. 63			1.	4.		
2.	2.			<u> </u>	2.U. FOUNDATION MATERIA	LS	
2.	۷.			2.	1. 65		
3.	3.			3.	2.		
2.V. PORCHES				*	2.W. PLAN		
Substitution 2.X. Further description	2.	<u> </u>	3. 2.Y. DESCRIPTIO	N OF ENVIRONMENT	IR Irregular AND OUTBUILDINGS		
2.Z. SOURCES OF INFORMATION	PREPARED BY			ORGANIZATION		DATE	
	Lisa Graham	and Doug Gasek		Southeast Mi	ssouri State University	May 4, 20	004

120-130 S. Frederick St

MISSOURI HISTORIC BUILDING INVENTORY FORM - CONTINUATION SHEET

PAGE NO.

REFERENCE NUMBER	A. HISTORIC NAME	B. COUNTY	C. ADDRESS
		031 Cape Girardeau	

concrete block. There is quoining at the corners where the concrete block and brick meet. It has six windows arranged in groups of three, also with the decorative metal awnings. The fourth structure is one-story and has two doors and six windows. The tow end windows and the doorways have the metal awnings. The doors are recessed and the doors are doubled and glass. The fifth structure is more of an addition with three windows, two under the metal awnings. The brick is darker in this structure. Overall the building creates an L shape framing the parking lot.



MISSOURI HISTOR	RY FORM					CGAAS	010-100.			
REFERENCE NUMBER			ORIC NAME , Pansie, residential							
B. COUNTY		C. OTHE	R NAME (S)							
031 Cape Giraı										
D. ADDRESS				E. CITY			′ G. I	RESTRICTED	H. ACREAGE	
146 South Frederick St.				Cape (Girardeau					
I. SECTION	J. TOWNSHIP	K. RANGE	L. SPANISH LAND GRAN	Т	M. QUARTER SECT	IONS	N. OWNER	SHIP		
5	30	14					☐ PRIVAT	E LOCAL S	STATE FEDERAL	
O. AGENCY(S)										
1.					2.					
P. UTM ZONE	EASTING	NO	PRTHING	U	GGS QUADRANGLE	Q. A	REA(S) OF SI	IGNIFICANCE/CONT	TEXT(S)	
1.	1 1 1 1 1		1 1 1 1 1			1.				
2.	1 1 1 1 1		/ / / / /			2.				
3.	/ / / / /		1 1 1 1 1			3.				
4.	1 1 1 1 1	/	1 1 1 1			4.				
R. SIGNIFICANT PERSON(S)		<u> </u>	T. S	IGNIFICAN	ICE					
1.					at 146 South Fre					
2.				blature	around the front p	orch. The bu	uilding has	two porches, a	full wide front	
3.				porch and a small corner porch in the southeast corner. It has a wide gable dormer on the north façade and a small chimney. Fish-scale shingles cover the front gable and concrete stairs with a hand rail led up to the porch.						
S. SIGNIFICANT EVENT DATE(S)			and	23110100	o occino mich a nai	a ran ica ap i	e the pole	•••		
1.										
2.				☐ See Continuation Sheet						

MO 780-1257 (5-92) MISSOURI DEPARTMENT OF NATURAL RESOURCES HISTORIC PRESERVATION DEPARTMENT

146 3. Frederick 2. A. ARCHITECT/BUILDER/DESIGNER/ENGINEER 1. 2. 3. 2.b. ARCHITECTURAL STYLE 2.C. VERNACULAR TYPE 59 2.D. CONSTRUCTION DATE 2.E. ALTERATION DATE (CIRCA) 1. 1900 2. 5. 2.I. OWNER'S NAME & ADDRESS (IF DIFFERENT) 2.F. RECONSTRUCTION DATE 2.G. DATE MOVED 2.H. DESTRUCTION DATE (CIRCA) 2.J. HISTORIC FUNCTION 1. 01 DOMESTIC 5. 2. 3. 4. 2.K. HISTORIC SUBFUNCTION 1. 01B 2.L. NO. OF ANCILLARY STRUCTURES 2.M. RESOURCE TYPE 2.N. STORIES


 □
 □
 □
 □
 □
 □
 □
 □
 □
 □
 □
 □
 □
 □
 □
 □
 □
 □
 □
 □
 □
 □
 □
 □
 □
 □
 □
 □
 □
 □
 □
 □
 □
 □
 □
 □
 □
 □
 □
 □
 □
 □
 □
 □
 □
 □
 □
 □
 □
 □
 □
 □
 □
 □
 □
 □
 □
 □
 □
 □
 □
 □
 □
 □
 □
 □
 □
 □
 □
 □
 □
 □
 □
 □
 □
 □
 □
 □
 □
 □
 □
 □
 □
 □
 □
 □
 □
 □
 □
 □
 □
 □
 □
 □
 □
 □
 □
 □
 □
 □
 □
 □
 □
 □
 □
 □
 □
 □
 □
 □
 □
 □
 □
 □
 □
 □
 □
 □
 □
 □
 □
 □
 □
 □
 □
 □
 □
 □
 □
 □
 □
 □
 □
 □
 □
 □
 □
 □
 □
 □
 □
 □
 □
 □
 □
 □
 □
 □
 □
 □
 □
 □
 □
 □
 □
 □
 □
 □
 □
 □
 □
 □
 □
 □
 □
 □
 □
 □
 □
 □
 □
 □
 □
 □
 □
 □
 □
 □
 □
 □
 □
 □
 □
 □
 □
 □
 □
 □
 □
 □
 □
 □
 □
 □
 □
 □
 □
 □
 □
 □
 □
 □
 □
 □
 □
 □
 □
 □
 □
 □
 □
 □
 □
 □
 □
 □
 □
 □
 □
 □
 □
 □
 □
 □
 □
 □
 □
 □
 □
 □
 □
 □
 □
 □
 □
 □
 □
 □
 □
 □
 □
 □
 □
 □
 □
 □
 □
 □
 □
 □
 □
 □
 □
 □
 □
 □
 □
 □
 □
 □
 □
 □
 □
 □
 □
 □
 □
 □
 □
 □
 □
 □
 □
 □
 □
 □
 □
 □
 □
 □
 □
 □
 □
 □
 □
 □
 □
 □
 □
 □
 □
 □
 □
 □
 □
 □
 □
 □
 □
 □
 □
 □
 □
 □
 □
 □
 □
 □
 □
 □
 □
 □
 □
 □
 □
 □
 □
 □
 □
 □
 □
 □
 □
 □
 □
 □
 □
 □
 □
 □
 □
 □
 □
 □
 □
 □
 □
 □
 □
 □
 □
 □
 □
 □
 □
 □
 □
 1. 1 1/2 2.Q. OTHER MATERIALS 2.O. STRUCTURAL SYSTEMS 2.P. EXTERIOR WALL MATERIALS 1. BF Balloon Frame 1. 30 1. 22 2. 2. 2. 2.R. ROOF SHAPES 2.S. ROOF MATERIALS 2.T. ROOF FEATURES 1. GB Gable 1. 63 2.U. FOUNDATION MATERIALS 2. 2. 2. 1. 65 3. 3. 3. 2. 2.V. PORCHES 2.W. PLAN RC Rectangle 2.X. FURTHER DESCRIPTION 2.Y. DESCRIPTION OF ENVIRONMENT AND OUTBUILDINGS 2.Z. SOURCES OF INFORMATION PREPARED BY ORGANIZATION DATE Lisa Graham and Doug Gasek Southeast Missouri State University May 4, 2004



MISSOURI HISTORI	C PROPERTY I	NVENT	ORY FORM						CG . A	45-007-011
REFERENCE NUMBER		A. H	HISTORIC NAME							
B. COUNTY		C. C	OTHER NAME (S)							
031 Cape Girar	deau									
D. ADDRESS				E	. CITY		F. VICINI	TY	G. RESTRICTED	H. ACREAGE
306 Independence Street					Cape C	Girardeau				
I. SECTION	J. TOWNSHIP	K. RANGE	E L. SPANISH LAND	GRANT		M. QUARTER SECTION	ONS	N. O	WNERSHIP	
5	30	14							RIVATE LOCAL S MIXED	TATE FEDERAL
O. AGENCY(S)										
1.						2.				
P. UTM ZONE	EASTING		NORTHING		US	GS QUADRANGLE	Q.	AREA(S)	OF SIGNIFICANCE/CONT	EXT(S)
1.	/ / / / /		11111				1.			
2.	/ / / / /		1 1 1 1 1				2.			
3.	1 1 1 1 1		1 1 1 1 1				3.			
4.	1 1 1 1 1		1 1 1 1 1				4.			
R. SIGNIFICANT PERSON(S)				T. SIGN	IFICAN	CE				
1.				bay or	n the fi	rst floor consists o	of a door su	ırround	vo bays with a brick t with a wooden door	with a single
2.									doorway is under a g ng window which is t	
3.				window	ws on	the front facade. T	The second	floor w	est bay has a typical molding under the ea	window as does
S. SIGNIFICANT EVENT DATE(S)				gabled	l roof i	s covered with asp	ohalt shing	les and	has three pedimente	ed dormers.
1.				round	bay or		h curved, s	ix over	side of the roof. The one double hung wir	
2.				☐ Se	e Cont	inuation Sheet				

306 Independence

2. A. ARCHITECT/BUILDER/DESIGNER/ENGINEER										
1.		2.		• ;	3.					
2.b. ARCHITECTURAL STYLE			2.C.	VERNACULAR TYPE						
51 Georgian Colonial Reviva	al									
2.D. CONSTRUCTION DATE (CIRCA)	2.E. ALTERATION DATE									
	1.	2.	3.		4.	5.				
2.F. RECONSTRUCTION DATE (CIRCA)	2.G. DATE MOVED	2.H. DESTRUCTION DAT	E 2.I	. OWNER'S NAME & AD	DRESS (IF DIFFERENT)					
(Circo)			Ct	narles and Jeanette	Juden					
2.J. HISTORIC FUNCTION										
1. 01 DOMESTIC	2.		3.		4.		5.			
2.K. HISTORIC SUBFUNCTION										
1.	2.	3.		4.		5.				
2.L. NO. OF ANCILLARY STRUCTURES	2.M. RESOURCE	TYPE		2.N. STORIES						
2	☑ BUILDING	SITE STRUCTU	JRE OBJECT	1.	2. X		3.			
2.O. STRUCTURAL SYSTEMS	2.P. EXTERIO	OR WALL MATERIALS	2	2.Q. OTHER MATERIALS						
LB Load bearing brick	1. 30 Brick		1	L	3.					
2.	2. 21 Wooder	n clapboards on gables	2	2.	4.					
2.R. ROOF SHAPES	2.S. ROOF MA	TERIALS	2	2.T. ROOF FEATURES						
1. GB Gable	1. 63 Asph	alt	1	L. DR Dormer	4.					
2.	2.				2.U. FOUNDATION MATERIAL	S				
4.	2.			2.	1. 40 Stone					
3.	3.		3	3.	2.					
2.V. PORCHES			2		2.W. PLAN RC Rectangle					
PURTHER DESCRIPTION	2.			OF ENVIRONMENT AND	OUTBUILDINGS					
			there is an atta		ell as a detatched garage t	to the rear				
2.Z. SOURCES OF INFORMATION	PREPARED BY			ORGANIZATION			DATE			
	Kim Leazenby	& Pamela Watson		Southeast Misso	ouri State University		April 25, 2004			



MISSOURI HISTORIC PROPERTY INVENTORY FORM C.G-AS-007-012 REFERENCE NUMBER A. HISTORIC NAME B. COUNTY C. OTHER NAME (S) Cape Girardeau 031 D. ADDRESS E. CITY F. VICINITY G. RESTRICTED H. ACREAGE 312 Independence Street Cape Girardeau M. OUARTER SECTIONS N. OWNERSHIP I. SECTION J. TOWNSHIP K. RANGE L. SPANISH LAND GRANT ☑ PRIVATE ☐ LOCAL ☐ STATE ☐ FEDERAL 5 30 14 ☐ MIXED O. AGENCY(S) 2. P. UTM ZONE FASTING NORTHING **USGS QUADRANGLE** Q. AREA(S) OF SIGNIFICANCE/CONTEXT(S) 1 1 1 1 1 1 1 1 1 1 1. / / / / / 2. 1 1 1 1 1 / / / / / 3. 1 1 1 1 1 1 1 1 1 1 4. R. SIGNIFICANT PERSON(S) T. SIGNIFICANCE This is a two story Colonial Revival with a four bay brick façade The first floor consists 1. of from west to east an eight over one double hung window, (which are typical of the 2. windows on the front façade) Above the first floor windows on the first floor are centered keystones. The entry door with transom and window to the east are under a 3. half round portico, with pilasters against the front wall and two columns in the front that are offset by about three feet from the center of the porch. Another eight over S. SIGNIFICANT EVENT DATE(S) one double hung window is in the east bay. The second floor consists of four bays with four eight over one double hung windows. There is an entablature directly over 1. the windows and under the eave. The truncated hipped roof has two pedimented dormers directly over the center two bays with six over one double hung windows. The roof is made of asphalt shingles, and there are two chimneys on the west and east ends of the building.

312 Independence St ☐ See Continuation Sheet MO 780-1257 (5-92) MISSOURI DEPARTMENT OF NATURAL RESOURCES P.O. BOX 176 HISTORIC PRESERVATION DEPARTMENT JEFFERSON CITY, MO 65102 2. A. ARCHITECT/BUILDER/DESIGNER/ENGINEER 2. 3. 2.b. ARCHITECTURAL STYLE 2.C. VERNACULAR TYPE 51 Georgian Colonial Revival 2.D. CONSTRUCTION DATE 2.E. ALTERATION DATE (CIRCA) 1. 1900 3. 2. 5. 2.F. RECONSTRUCTION DATE 2.G. DATE MOVED 2.H. DESTRUCTION DATE 2.I. OWNER'S NAME & ADDRESS (IF DIFFERENT) (CIRCA) 2.J. HISTORIC FUNCTION 2. 1. 3. 5. 2.K. HISTORIC SUBFUNCTION 2.L. NO. OF ANCILLARY STRUCTURES 2.M. RESOURCE TYPE 2.N. STORIES BUILDING ☐ SITE ☐ STRUCTURE ☐ OBJECT 2.O. STRUCTURAL SYSTEMS 2.Q. OTHER MATERIALS 2.P. EXTERIOR WALL MATERIALS LB Load bearing brick 1. 20 wooden 1. 30 Brick 3. entablature 2.R. ROOF SHAPES 2.S. ROOF MATERIALS 2.T. ROOF FEATURES HP Hipped 63 Asphalt 1. DR Dormer 2.U. FOUNDATION MATERIALS 2. 2. 2. 1. 40 Stone 3. 3. 3. 2. 2.V. PORCHES 2.W. PLAN 1. PO Portico RC Rectangle



MISSOURI HISTOR	IC PROPERTY I	INVENT	DRY FORM					C.G-A	5-007-013
REFERENCE NUMBER		A. H:	STORIC NAME						
B. COUNTY		c. 01	HER NAME (S)						
031 Cape Gira	rdeau								
D. ADDRESS				E. CITY		F. VICINIT	Y	G. RESTRICTED	H. ACREAGE
316 Independence St.				Cape (Girardeau				
I. SECTION	J. TOWNSHIP	K. RANGE	L. SPANISH LAND GR	RANT	M. QUARTER SECTION	ONS	N. OW	/NERSHIP	
5	30	14						IVATE LOCAL S	TATE FEDERAL
O. AGENCY(S)									
1.					2.				
P. UTM ZONE	EASTING		NORTHING	US	GS QUADRANGLE	Q.	AREA(S)	OF SIGNIFICANCE/CONT	EXT(S)
1.	1 1 1 1 1		1 1 1 1 1			1.	030 Ar	chitecture	
	/ / / / /		/ / / / /						
2.						2.			
3.	1 1 1 1 1		1 1 1 1 1			3.			
4.	1 1 1 1 1		1 1 1 1 1			4.			
R. SIGNIFICANT PERSON(S)			T	. SIGNIFICAN	CE				
1.								vith a brick veneer o	
2.			0	of a double s	sliding window in t	the first bay,	two do	oors in the second bandow in the fourth.	ay, a Chicago
3.			fi	rom west to	east, Chicago wir	ndow in first	Bay, tw	vo doors in second l Third floorfrom wes	bay, Chicago
S. SIGNIFICANT EVENT DATE(S	5)		C	Chicago wind	dow, then two doc	ors, Chicago	window	and a slider. There	e is a hipped roof
1.								l bay. There is a tall the various floors ha	
				ailings.					
2.				See Cont	inuation Sheet				

316 Indevendence 2. A. ARCHITECT/BUILDER/DESIGNER/ENGINEER 1. 2. 3. 2.b. ARCHITECTURAL STYLE 2.C. VERNACULAR TYPE 90 Mixed, possibly originally an American four square 2.D. CONSTRUCTION DATE 2.E. ALTERATION DATE (CIRCA) 1920 0000 0000 3. 0000 0000 5. 0000 2.F. RECONSTRUCTION DATE 2.G. DATE MOVED 2.H. DESTRUCTION DATE 2.I. OWNER'S NAME & ADDRESS (IF DIFFERENT) (CIRCA) Otto, Vera Windisch 311 Spring Cpe Girardeau 2.J. HISTORIC FUNCTION 1. 01 DOMESTIC 2. 3. 5. 2.K. HISTORIC SUBFUNCTION 01B 2.L. NO. OF ANCILLARY STRUCTURES 2.M. RESOURCE TYPE 2.N. STORIES BUILDING SITE STRUCTURE OBJECT 2.O. OTHER MATERIALS 2.O. STRUCTURAL SYSTEMS 2.P. EXTERIOR WALL MATERIALS 1. 1. 30 Brick 3. 2. 21 Wallboard 2. 2.R. ROOF SHAPES 2.S. ROOF MATERIALS 2.T. ROOF FEATURES HP Hipped 1. 63 Asphalt 1. DR Dormer 2.U. FOUNDATION MATERIALS 2. 2. 2. 1. 40 Stone 2. 3. 3. 3. 2.V. PORCHES 2.W. PLAN 1. MS Multi-Story SQ Square 2.X. FURTHER DESCRIPTION 2.Y. DESCRIPTION OF ENVIRONMENT AND OUTBUILDINGS 2.Z. SOURCES OF INFORMATION PREPARED BY ORGANIZATION DATE

Kim Leazenby & Pamela Watson

Southeast Missouri State University

April 25, 2004



MISSOURI HISTO	RIC PROPERTY	INVENT	ORY FORM					CG-AS-007.	-014
REFERENCE NUMBER		A. Hi circu	ISTORIC NAME llar						
B. COUNTY		С. ОТ	THER NAME (S)				 	here in a company of the company of	
031 Cape Gir	ardeau	Cape	e Girardeau City Hall						
D. ADDRESS				E. CITY	,	F. VICINIT	Y	G. RESTRICTED	H. ACREAGE
401 Indepencence Stree	et			Cape	Girardeau				
I. SECTION	J. TOWNSHIP	K. RANGE	L. SPANISH LAND GRAF	VT	M. QUARTER SEC	TIONS	N. O	WNERSHIP	
5	30	14						RIVATE 🛛 LOCAL 🗌 S	STATE FEDERAL
O. AGENCY(S)									
1.					2.				
P. UTM ZONE	EASTING		NORTHING	U	GS QUADRANGLE	Q.	AREA(S)	OF SIGNIFICANCE/CONT	TEXT(S)
1.	1 1 1 1 1		11111			1.	030 A	rchitecture	
2.	1 1 1 1 1		1 1 1 1 1			2.	100 E	ducation	
3.	11111		1 1 1 1 1			3.	250 P	Politics/Govt.	
4.	1 1 1 1 1		1 1 1 1 1			4.	280	Social History	
R. SIGNIFICANT PERSON(S)			Т. 5	SIGNIFICAN	ICE				
1.		_						of three sections. The the corners, and ext	
2.			the	center n	nain section by al	bout eight fee	t The	first floor is compri- ble hung window, T	sed of three
3.			cor	nprised e	ntirely of a chimi	ney, the west	bay ha	s a twelve over twe puble hung windows	lve double hung
S. SIGNIFICANT EVENT DATE	E(S)		firs	t floor w		nney occupies	the ce	enter bay. There are	
1.						•			
2.				see Con	tinuation Sheet				

MO 780-1257 (5-92) MISSOURI DEPARTMENT OF NATURAL RESOURCES HISTORIC PRESERVATION DEPARTMENT

P.O. BOX 176 JEFFERSON CITY, MO 65102 401 Independence

2. A. ARCHITECT/BUILDER/DESIGNER/	ENGINEER							
1.		2.		3	3.			
2.b. ARCHITECTURAL STYLE			2.C. \	VERNACULAR TYPE				
Colonial Revival								
2.D. CONSTRUCTION DATE (CIRCA)	2.E. ALTERATION DATE							
1937	1. 0000	2. 0000	3. 0	0000	4.	0000	5. 00	000
2.F. RECONSTRUCTION DATE (CIRCA)	2.G. DATE MOVED 2.	H. DESTRUCTION DATE	2.I.	OWNER'S NAME & ADI	DRESS (IF DI	FFERENT)		
(Carety			City	of Cape Girardea	u			
2.J. HISTORIC FUNCTION								
1. 05 EDUCATION	2.		3.		4.			5.
2.K. HISTORIC SUBFUNCTION								
1. 04B Government	2.	3.		4.			5.	
2.L. NO. OF ANCILLARY STRUCTURES	2.M. RESOURCE TY	PE		2.N. STORIES				
	BUILDING	SITE STRUCTU		1.		2. 0		3.
2.O. STRUCTURAL SYSTEMS	2.P. EXTERIOR V	VALL MATERIALS	2.0	Q. OTHER MATERIALS				
1. LB Load bearing brick	1. 30 Brick		1.			3.		
2.	2. 20 Wood		2.			4.		
2.R. ROOF SHAPES	2.S. ROOF MATER	IALS	2.1	T. ROOF FEATURES				
1. GB Gable	1. 63 Asphalt		1.		4.			
2.	2.		2.		2.U. FOUN	DATION MATERIALS		
2.	2.		2.		1. 99 Un	known, brick to	grade	
3.	3.		3.		2.			
2.V. PORCHES	2		2		2.W. PLAN	H-shape		
1. 2.X. FURTHER DESCRIPTION	2.		3. 2.Y. DESCRIPTION O	OF ENVIRONMENT AND				
2.Z. SOURCES OF INFORMATION	PREPARED BY			ORGANIZATION				DATE
	Kim Leazenby &	Pam Watson		Southeast Missouri State University Apr				April 25, 2004

MISSOURI HISTORIC BUILDING INVENTORY FORM - CONTINUATION SHEET

PAGE NO.

REFERENCE NUMBER	A. HISTORIC NAME	B. COUNTY	C. ADDRESS
	Old Lorimer School	031 Cape Girardeau	401 Independence Street.
	Old Zerillier Barros.		102 21100001100 0010001

The central main-section is side gabled and comprised of six bays, The bay's, going east to west: The east bay has a front doorway with sidelites, transom, and decorative pilasters. The next bay has a six over six double hung window. The next three bays have three part windows consisting of a twelve over twelve double hung window in the center with a nine over nine double hung window on either side. The sixth bay in the most western part of the central section is comprised of a doorway similar to the doorway in the first bay. The second floor has two nine over nine double hung side by side windows directly over both the east and west doorway. The windows have decorative stone casing that are similar in design to the stone pilasters around the first floor doorways. There are arched transoms above these windows that have been covered over with wooden panels The remaining bays on the second floor are all similar to the windows that are below them on the first floor. The third, west, section is two story's tall with brick quoining on the corners and has a front gable. The section extends forward of the center section by about fourteen feet. In the center of the first floor is an octagonal (five sides showing) bay section with a doorway consisting of double doors and a large rose petal segmented arched transom window above the doorway. The east and west sections of the bay have narrow two over two double hung windows. This bay extends forward of the front of the main part of the west section by about four feet. The copper belicast roof of the bay section is hipped. There is a small segmented, circular window centered in the second floor. It should be noted that except for the western section all of the windows have transoms that have been boarded over with wood panels.



MISSOURI HIS	STORIC PROPERTY	ORY FORM						
REFERENCE NUMBER		A. F	HISTORIC NAME					
B. COUNTY		C. C	OTHER NAME (S)					
031 Cap	e Girardeau							
D. ADDRESS				E. CIT	Υ	F. VICINITY	G. RESTRICTED	H. ACREAGE
29 N. Lorimer Stre	et.			Cape	Girardeau			
I. SECTION	J. TOWNSHIP	K. RANGE	L. SPANISH LAND	GRANT	M. QUARTER SEC	CTIONS N.	OWNERSHIP	
5	30	14					PRIVATE LOCAL S	STATE FEDERAL
O. AGENCY(S)								
1.					2.			
P. UTM ZONE	EASTING		NORTHING		USGS QUADRANGLE	Q. AREA	(S) OF SIGNIFICANCE/CON	TEXT(S)
1.	/ / / /	/	1 1 1 1 1		and the second s	1. 030	Architecture	
2.	1 1 1 1	,	1 1 1 1 1			2.		
3.	1 1 1 1 1		11111			3.		
4.	1 1 1 1 1		1 1 1 1 1			4.		
R. SIGNIFICANT PERSO	N(S)			T. SIGNIFICA	INCE			
1.							n the German vernacul an arched one over o	
2.				window ce	ntered about eigh	nt feet from the end	ds, and a recessed arc If floor has typical wind	hed doorway
3.				over the fi	st floor windows	and a two foot dias	meter round window on spaces under the gal	over each of the
S. SIGNIFICANT EVENT	DATE(S)			The front	dormers have an	arched, one over o	ne double hung wind	ow centered in
1.						ler hipped dormers runicated hipped ro	on the south and nor of.	th ends of the
2.				☐ See Co	ntinuation Sheet			

29 N. Lorine									
2. A. ARCHITECT/BUILDER/DESIGNER	VENGINEER								
1.		2.			3	3.			
2.b. ARCHITECTURAL STYLE				2.C. \	VERNACULAR TYPE				
90 Mixed				90 Ge	erman				
2.D. CONSTRUCTION DATE	2.E. ALTERATION DATE								
(CIRCA) 1900	1. 0000	2. 0000)	3. 0	0000	4.	0000	5. 00	000
2.F. RECONSTRUCTION DATE (CIRCA)	2.G. DATE MOVED	2.H. DESTRUCTION DA	TE	2.I.	OWNER'S NAME & ADE	ORESS (IF D	DIFFERENT)		
(Circ)				Johi	n D. Perry				
2.J. HISTORIC FUNCTION				•					
1. 01 DOMESTIC	2.		3.			4.			5.
2.K. HISTORIC SUBFUNCTION									
1. 01B	2.	3.			4.			5.	
2.L. NO. OF ANCILLARY STRUCTURES	2.M. RESOURCE	TYPE			2.N. STORIES				
	☑ BUILDING	SITE STRUCT	TURE OBJEC	т	1.		2. 0		3.
2.O. STRUCTURAL SYSTEMS	2.P. EXTERIO	OR WALL MATERIALS		2.0	Q. OTHER MATERIALS				
1. LB Load bearing brick	1. 30 Brick			1.			3.		
2.	2.			2.			4.		
2.R. ROOF SHAPES	2.S. ROOF MA	TERIALS		2.T	. ROOF FEATURES				
1. HP Hipped	1. 63 Asph	alt	· · · · · · · · · · · · · · · · · · ·	1.	DR Dormer	4.			
2.	2.			2.		2.U. FOU	INDATION MATERIALS		
						1. 40 S	tone		
3.	3.			3.		2.			
2.V. PORCHES						2.W. PLA			
1. 2.X. FURTHER DESCRIPTION	2.		3.	TTON C	OF ENVIRONMENT AND		C Rectangle		
Z.A. FORTHER DESCRIPTION			Z.I. DESCRIP	TON	N FINATIONALIEM I WAR	COLBUILL	(11433)		
2.Z. SOURCES OF INFORMATION	PREPARED BY				ORGANIZATION				DATE
	Kim Leazenby	& Pam Watson			Southeast Missou	uri State	University		April 25, 2004



MISSOURI HISTO	RY FORM				CC.	AS-007-016				
REFERENCE NUMBER			TORIC NAME gement's by Joyce	<u> </u>						
B. COUNTY		C. OTH	IER NAME (S)							
031 Cape G	irardeau									
D. ADDRESS		L		E. (CITY	F. VICINITY	G. RESTRICTED	H. ACREAGE		
100 - 106 South Sprig	g St			Ca	pe Girardeau					
I. SECTION	J. TOWNSHIP	K. RANGE	L. SPANISH LAND	GRANT	M. QUARTER SEC	CTIONS	N. OWNERSHIP			
5	30	14					☑ PRIVATE ☐ LOCAL ☐ MIXED	STATE FEDERAL		
O. AGENCY(S)		-								
1.					2.					
P. UTM ZONE	EASTING	N	ORTHING		USGS QUADRANGLE	Q. A	AREA(S) OF SIGNIFICANCE/O	CONTEXT(S)		
1.	1 1 1 1	<i>'</i>	1 1 1 1 1			1.		·· - 1951/1955		
2.	1 1 1 1 1	,	1 1 1 1 1			2.				
3.	/ / / / /		/ / / / /	,		3.				
4.	1 1 1 1 1		/ / / / /			4.				
R. SIGNIFICANT PERSON(S	5)			T. SIGNIF	ICANCE					
1.							commercial building w			
2.				metal av	ning hangs over the	e doors and wir	vindows and four reces ndows. The doors and ors flanked by the disp	windows are		
3.					the two component	ts a brick pillar	is used as a divider. T	he northernmost		
S. SIGNIFICANT EVENT DA	ITE(S)			store has a "FLOWERS" sign hung above the awning. The north side of the building shows a terraced effect on the roof line with three steps. There is a metal door located on the rear of this side.						
2.	***************************************			☐ See (Continuation Sheet					

MO 780-1257 (5-92) MISSOURI DEPARTMENT OF NATURAL RESOURCES HISTORIC PRESERVATION DEPARTMENT

MISSOURI HISTORIC PROPERTY INVENTORY FORM

P.O. BOX 176 JEFFERSON CITY, MO 65102

2. A. ARCHITECT/BUILDER/DESIGNER/ENGINEER 1. 2. 3. 2.b. ARCHITECTURAL STYLE 2.C. VERNACULAR TYPE 67 Multiple Entry with Display Windows 2.D. CONSTRUCTION DATE 2.E. ALTERATION DATE (CIRCA) 1. 1920's 3. 5. 2. 2.F. RECONSTRUCTION DATE 2.G. DATE MOVED 2.H. DESTRUCTION DATE 2.I. OWNER'S NAME & ADDRESS (IF DIFFERENT) (CIRCA) Jones John C Trust Etal 2.J. HISTORIC FUNCTION 1. 02 COMMERCE/TRADE 5. 2. 3. 2.K. HISTORIC SUBFUNCTION 1. 02E Specialty Store 2.L. NO. OF ANCILLARY STRUCTURES 2.M. RESOURCE TYPE 2.N. STORIES

 ■ BUILDING
 □ SITE
 □ STRUCTURE
 □ OBJECT
 □ OBJ 1. 1 2.O. OTHER MATERIALS 2.O. STRUCTURAL SYSTEMS 2.P. EXTERIOR WALL MATERIALS 1. LB Load bearing brick 1. 30 Brick 1. 71 Glass 2.S. ROOF MATERIALS 2.T. ROOF FEATURES 2.R. ROOF SHAPES 1. FT Flat 1. 63 Asphalt 1. 2.U. FOUNDATION MATERIALS 2. 2. 2. 1. 65 Concrete 3. 3. 3. 2. 2.V. PORCHES 2.W. PLAN RC Rectangle 1. 2.X. FURTHER DESCRIPTION 2.Y. DESCRIPTION OF ENVIRONMENT AND OUTBUILDINGS 2.Z. SOURCES OF INFORMATION PREPARED BY **ORGANIZATION** DATE Doug Gasek / Lisa Graham May 4, 2004 Southeast Missouri State University



MISSOURI HIST	TORIC PROPERTY I	NVENTO	RY FORM				CG · A:	-007-017
REFERENCE NUMBER			STORIC NAME s Creation					
B. COUNTY		C. OT	HER NAME (S)					
031 Cape	Girardeau	Cinde	erella					
D. ADDRESS		L		E. CIT	Υ	F. VICINITY	G. RESTRICTED	H. ACREAGE
108 - 110 South Spr	igg			Cape	Girardeau			
I. SECTION	J. TOWNSHIP	K. RANGE	L. SPANISH LAND GR	ANT	M. QUARTER SEC	TIONS	N. OWNERSHIP	
5	30	14					☑ PRIVATE ☐ LOCAL ☐ MIXED	STATE FEDERAL
O. AGENCY(S)						-		
1.					2.			
P. UTM ZONE	EASTING		NORTHING	[ISGS QUADRANGLE	Q. Al	REA(S) OF SIGNIFICANCE/CO	NTEXT(S)
1.	1 1 1 1 1		1 1 1 1 1			1.		
2.	1 1 1 1 1		1 1 1 1 1			2.		
3.	1 1 1 1 1		1 1 1 1 1			3.		
4.	1 1 1 1 1		:			4.		
R. SIGNIFICANT PERSON	N(S)		Т.	SIGNIFICA	NCE			
1.							two story brick commeri	
2.			b	uilding. T	here is quoining b	rick work on th	It from the brick on the second t	ere are two
3.			m	etal awni	ngs covering a ma	ajority of the wi	ouilding symetrically place ndows. The first floor collocated. It is flanked by	ontains a wood
S. SIGNIFICANT EVENT	DATE(S)		(f	or store e	ntrance). The no	rth door contair	ns nine lights and has tw	vo paired windows
1.				n each sid aired wind		or is metal with	a full length window and	d also has two
2.	_		Σ	See Co	ntinuation Sheet	A-100 - 100		

1. 2. 3. 2.b. ARCHITECTURAL STYLE 2.C. VERNACULAR TYPE 67 Multiple Entry with Display Windows 2.D. CONSTRUCTION DATE 2.E. ALTERATION DATE (CIRCA) 1920's 2. 3. 5. 2.F. RECONSTRUCTION DATE 2.I. OWNER'S NAME & ADDRESS (IF DIFFERENT) 2.G. DATE MOVED 2.H. DESTRUCTION DATE (CIRCA) Edgar Seabaugh 2.J. HISTORIC FUNCTION 1. 02 COMMERCE/TRADE 5. 2. 01 DOMESTIC 3. 2.K. HISTORIC SUBFUNCTION 1. 02E Speciality Store 2. 01B Multiple Dwelling 3. 2.L. NO. OF ANCILLARY STRUCTURES 2.M. RESOURCE TYPE 2.N. STORIES
 ☒ BUILDING
 ☐ SITE
 ☐ STRUCTURE
 ☐ OBJECT
 2 0 2.O. STRUCTURAL SYSTEMS 2.O. OTHER MATERIALS 2.P. EXTERIOR WALL MATERIALS 1. BF Balloon Frame 1. 30 Brick 1. 71 Glass 3. 2. 24 Plywood 2.R. ROOF SHAPES 2.S. ROOF MATERIALS 2.T. ROOF FEATURES 1. FT Flat 1. 63 Asphalt 1. 2.U. FOUNDATION MATERIALS 2. 2. 2. 1. 65 Concrete 3. 3. 3. 2. 2.V. PORCHES 2.W. PLAN 1. AW Awning RC Rectangle 2. BA Balcony 2.X. FURTHER DESCRIPTION 2.Y. DESCRIPTION OF ENVIRONMENT AND OUTBUILDINGS 2.Z. SOURCES OF INFORMATION PREPARED BY ORGANIZATION DATE Southeast Missouri State University May 4, 2004 Doug Gasek / Lisa Graham

PAGE NO. 1

-

length of the façade. There are porches in the second story rear of the building.



MISSOURI HISTORIC PROPERTY INVENTORY FORM								CG-45-00	7-018
REFERENCE NUMBER		1	ORIC NAME Sons Funeral Home						
B. COUNTY		C. OTHE	ER NAME (S)						
031 Cape Gira	rdeau								
D. ADDRESS				E. CITY	***************************************	F. VICINITY	/ (G. RESTRICTED	H. ACREAGE
118 South Sprigg Street				Cape (Girardeau				
I. SECTION	J. TOWNSHIP	K. RANGE	L. SPANISH LAND GRAN	Т	M. QUARTER SECT	TONS	N. OWN	NERSHIP	
5	30	14					⊠ PRIV	/ATE LOCAL S	STATE FEDERAL
O. AGENCY(S)	•								
1.					2.				
P. UTM ZONE	EASTING	NC	DRTHING	U	GGS QUADRANGLE	Q. <i>I</i>	AREA(S) O	F SIGNIFICANCE/CON	TEXT(S)
1.	1 1 1 1 1		1 1 1 1			1.			
2.	1 1 1 1 1		1 1 1 1 1			2.			
3.	1 1 1 1 1		/ / / / /			3.			
4.	1 1 1 1 1	/	' / / / /			4.			
R. SIGNIFICANT PERSON(S)			T. SI	GNIFICAN	NCE		 		
1.								e sections for des	
2.			sect	ion in th	e front elevation.	There is a w	indow in	with an small prot the apex of the p oport beams from	rotrusion with
3.		_	roof	line to t	he ground anchor	ed in concrete	pillars.	There is stucco in section that is pla	n the gable end
S. SIGNIFICANT EVENT DATE	(S)		mide	dle and	towers above the	rest as a two	story co	mponent. It is ga is the welcome ar	bled with a
1.				See Con	tinuation Sheet				
									

//S S S S A S 2. A. ARCHITECT/BUILDER/DESIGNER/ENGINEER 1. 2. 3. 2.b. ARCHITECTURAL STYLE 2.C. VERNACULAR TYPE 71 Moderne 2.D. CONSTRUCTION DATE 2.E. ALTERATION DATE (CIRCA) 1. 1945 1920's 2. 1965 3. 1970 5. 4. 2.F. RECONSTRUCTION DATE 2.G. DATE MOVED 2.H. DESTRUCTION DATE 2.I. OWNER'S NAME & ADDRESS (IF DIFFERENT) (CIRCA) 2.J. HISTORIC FUNCTION 1. 07 FUNERARY 5. 2. 01 DOMESTIC 3. 4.

. U/ FUNERARY	2. 01 DOMESTIC	3.		4.	5.
C. HISTORIC SUBFUNCTION					
	2. 3.		4.		5.
NO. OF ANCILLARY STRUCTURES	2.M. RESOURCE TYPE		2.N. STORIES		
0	BUILDING SITE STRU	JCTURE OBJECT	1. 1	2. 2	3.
D. STRUCTURAL SYSTEMS	2.P. EXTERIOR WALL MATERIALS		2.Q. OTHER MATERIAL	S	
BF Balloon Frame	1. Stucco		1. 71 glass	3.	
2. LB Load bearing brick	2. 30 Brick		2.	4.	
R. ROOF SHAPES	2.S. ROOF MATERIALS		2.T. ROOF FEATURES		
CM Complex	1. 63 Asphalt		1. DR Dormer	4.	
	2.		2.	2.U. FOUNDATION MATERIALS	
				1. 65 Concrete	
	3.		3.	2.	
V. PORCHES	2.	3.		2.W. PLAN IR Irregular	
X. FURTHER DESCRIPTION		2.Y. DESCRIPTION	ON OF ENVIRONMENT A	ND OUTBUILDINGS	
Z. SOURCES OF INFORMATION	PREPARED BY		ORGANIZATION		DATE
	Doug Gasek / Lisa Graham		Southeast Misso	ouri State University	May 4, 2004

MISSOURI HISTORIC BUILDING INVENTORY FORM - CONTINUATION SHEET

PAGE NO. 1

REFERENCE NUMBER	A. HISTORIC NAME	B. COUNTY	C. ADDRESS
	Ford & Sons Funeral Home	031 Cape Girardeau	118 South Sprigg Street

home. The north extreme of this portion is stucco under a sawtooth roof with three points. South of this section is a side gabled portion with structural brick and one window. Moving south is a front gabeld entry way with an inset gable that mirrors the A-frame portion of the building. This section is also brick with large wooden double doors. There is stucco above the doors in the apex of the gabled entryway.



MISSOURI HISTORI	C PROPERTY I	NVENTO	DRY FORM				CC-AS-0	507-019			
REFERENCE NUMBER			ISTORIC NAME by's Stone Center								
B. COUNTY		с. от	THER NAME (S)								
031 Cape Girard	South Sprigg Street										
D. ADDRESS		· · · · · · · · · · · · · · · · · · ·		E.	CITY	F. VICINITY	G. RESTRICTED	H. ACREAGE			
132 South Sprigg Street				Cā	ape Girardeau						
I. SECTION	J. TOWNSHIP	K. RANGE	L. SPANISH LAND	GRANT	M. QUARTER SECT	IONS N.	OWNERSHIP				
5	30	14					PRIVATE LOCAL S	STATE FEDERAL			
O. AGENCY(S)											
1.					2.						
P. UTM ZONE	EASTING		NORTHING		USGS QUADRANGLE	Q. AREA(s) of significance/con	TEXT(S)			
1.	1 1 1 1 1		1 1 1 1 1			1.					
2.	1 1 1 1 1		1 1 1 1 1								
						2.					
3.						3.					
4.	1 1 1 1 1		1 1 1 1 1			4.					
R. SIGNIFICANT PERSON(S)				T. SIGNI	FICANCE	· · · · · · · · · · · · · · · · · · ·					
1.					lding is composed of t						
2.					(warehouse). Both components have flat roofs and are one story, but the front is taller than the rear. The façade contains cut stone with a concrete horizontal string						
3.					course above the tall vertical windows. The façade is assymetrical. Starting from the north there are two windows, door, two windows, brick space, window, door, and another window. All the openings have horizontal transom lights above the single						
S. SIGNIFICANT EVENT DATE(S)				light op	enings. The doors are	glass. The side o	of the store is constru	cted from white			
1.				painted brick. The rear is brick and concrete brick. An unusual feature on the south side of the building is a display of sixteen decorative styles of stone work performed by the store owners.							
2.				☐ See	Continuation Sheet						

2. A. ARCHITECT/BUILDER/DESIGNER/ENGINEER 1. 2. 3. 2.b. ARCHITECTURAL STYLE 2.C. VERNACULAR TYPE 67 Multiple Entry with Display Windows 2.E. ALTERATION DATE 2.D. CONSTRUCTION DATE (CIRCA) 1920's 1. 1980's 2. 3. 5. 2.F. RECONSTRUCTION DATE 2.I. OWNER'S NAME & ADDRESS (IF DIFFERENT) 2.G. DATE MOVED 2.H. DESTRUCTION DATE (CIRCA) Richard Jones 2.J. HISTORIC FUNCTION 1. 02 COMMERCE/TRADE 5. 3. 10 INDUSTRY/PROCESSING/EXTR 2.K. HISTORIC SUBFUNCTION 02E Speciality Store 2. 10A Manufacture local 3. 2.N. STORIES 2.L. NO. OF ANCILLARY STRUCTURES 2.M. RESOURCE TYPE
 ☒ BUILDING
 ☐ SITE
 ☐ STRUCTURE
 ☐ OBJECT
 2.Q. OTHER MATERIALS 2.O. STRUCTURAL SYSTEMS 2.P. EXTERIOR WALL MATERIALS 1. BF Balloon Frame 1. 41 Granite 1. 65 Concrete 3. 2. LB Load bearing brick 2. 30 Brick 2. 71 Glass 2.R. ROOF SHAPES 2.S. ROOF MATERIALS 2.T. ROOF FEATURES 1. FT Flat 1. 63 Asphalt 2.U. FOUNDATION MATERIALS 2. 2. 2. 1. 65 Concrete 3. 3. 3. 2. 2.V. PORCHES 2.W. PLAN IR Irregular 2. 2.X. FURTHER DESCRIPTION 2.Y. DESCRIPTION OF ENVIRONMENT AND OUTBUILDINGS



MISSOURI HISTORIC PROPERTY INVENTORY FORM								CG-AS-CO	07-020	
REFERENCE NUMBER		I	A. HISTORIC NAME Car-Mart							
B. COUNTY		с. отні	ER NAME (S)			·				
031 Cape Gir	s Recipe									
D. ADDRESS		E. CITY		F. VICINIT	Y	G. RESTRICTED	H. ACREAGE			
134 South Sprigg				Cape G	Girardeau					
I. SECTION	J. TOWNSHIP	K. RANGE	L. SPANISH LAND GRAN	Т	M. QUARTER SECT	ΠONS	N. OW	NERSHIP		
5	30	14						VATE LOCAL S	TATE FEDERAL	
O. AGENCY(S)										
1.					2.					
P. UTM ZONE	EASTING	NO	ORTHING	US	GS QUADRANGLE	Q.	area(s) o	F SIGNIFICANCE/CONT	EXT(S)	
1.	1 1 1 1 1		1 1 1 1			1.				
2.	1 1 1 1 1		1 1 1 1 1			2.				
3.	/ / / / /		1 1 1 1			3.				
4.	1 1 1 1 1	·	1 1 1 1			4.				
R. SIGNIFICANT PERSON(S)			T. SI	IGNIFICAN	CE					
1.				Car-Mart is one story commercial building with a flat roof. It has metal dual pitched eaves with large white lettering on the eaves for identification (CAR-MART). The roof has a large overhang that encompasses three sides of the building. The front and side elevations are nearly all glass with brick corners. The glass door is centrally						
2.										
3.				ted on th	ne front elevation	. The north	elevation	contains a small s	emi-octagonal	
S. SIGNIFICANT EVENT DATE(S)				protrusion, possible remnants of the restaurant past. In the rear, there is a small building section that extends from the center of the main building.						
1.										
2.				☐ See Continuation Sheet						

MO 780-1257 (5-92) MISSOURI DEPARTMENT OF NATURAL RESOURCES HISTORIC PRESERVATION DEPARTMENT

P.O. BOX 176 JEFFERSON CITY, MO 65102

134 S. Spriga 2. A. ARCHITECT/BUILDER/DESIGNER/ENGINEER 1. 2. 3. 2.b. ARCHITECTURAL STYLE 2.C. VERNACULAR TYPE 65 Single Entry with Display Windows 2.D. CONSTRUCTION DATE 2.E. ALTERATION DATE (CIRCA) 1970's 1. 2. 3. 5. 2.F. RECONSTRUCTION DATE 2.G. DATE MOVED 2.H. DESTRUCTION DATE 2.I. OWNER'S NAME & ADDRESS (IF DIFFERENT) (CIRCA) **Billy Newell** 2.J. HISTORIC FUNCTION 1. 02 COMMERCE/TRADE 2. 02 COMMERCE/TRADE 5. 3. 2.K. HISTORIC SUBFUNCTION 02E Speciality Store 2. 02G Restaurant 2.L. NO. OF ANCILLARY STRUCTURES 2.M. RESOURCE TYPE 2.N. STORIES

 ■ BUILDING
 □ SITE
 □ STRUCTURE
 □ OBJECT

 0 2.O. OTHER MATERIALS 2.O. STRUCTURAL SYSTEMS 2.P. EXTERIOR WALL MATERIALS 1. ST Steel 1. 71 Glass 2. 30 Brick 2.R. ROOF SHAPES 2.S. ROOF MATERIALS 2.T. ROOF FEATURES 1. FT Flat 1. 63 Asphalt 2.U. FOUNDATION MATERIALS 2. 2. 2. 1. 65 Concrete 3. 3. 3. 2. 2.V. PORCHES 2.W. PLAN IR Irregular 1. 2.X. FURTHER DESCRIPTION 2.Y. DESCRIPTION OF ENVIRONMENT AND OUTBUILDINGS 2.Z. SOURCES OF INFORMATION DATE PREPARED BY ORGANIZATION Southeast Missouri State University May 4, 2004 Doug Gasek / Lisa Graham



MISSOURI HIST	TORIC PROPERTY I	INVENTO	ORY FORM				CG-45-0	007-091			
REFERENCE NUMBER			A. HISTORIC NAME Newell's Automotive & Muffler								
B. COUNTY		C. OT	C. OTHER NAME (S)								
031 Cape Girardeau			Mobil Station								
D. ADDRESS				E. CITY F. VICINI			G. RESTRICTED	H. ACREAGE			
144 South Sprigg Street			•	Cap	e Girardeau						
I. SECTION	J. TOWNSHIP	K. RANGE	L. SPANISH LAND	GRANT	M. QUARTER SE	CTIONS	N. OWNERSHIP				
5	30	14					☑ PRIVATE ☐ LOCAL ☐ MIXED	STATE FEDERAL			
O. AGENCY(S)											
1.					2.						
P. UTM ZONE	EASTING		NORTHING		USGS QUADRANGLE	Q. AF	REA(S) OF SIGNIFICANCE/CO	NTEXT(S)			
1.	1 1 1 1	′				1.					
2.	1 1 1 1 1	,	1 1 1 1 1			2.					
3.	1 1 1 1		/ / / / /			3.		_			
4.	1 1 1 1 1		1 1 1 1 1			4.					
R. SIGNIFICANT PERSON	N(S)			T. SIGNIFI	CANCE						
1.				Newell's is a commercial building with four overhead garage doors on the front							
2.				façade. They are paired and not evenly spaced due to the continued modification of the building. South of the garage doors is a metal door with the street number above							
3.				it. Further south is a single pane window. The roof is flat and underneath the roof line is decorative painting, two red lines, on the brick which encompass the building. Centrally located on the façade above the decorative work is the name of the							
S. SIGNIFICANT EVENT DATE(S)				business,	"Newell's utomova	ative & Muffler".	Above each garage do	or are advertising			
1.				of the type of repair, "MUFFLERS", "TAIL PIPES", "BRAKES", and "TUNE-UPS." Above the front window is another sign with removable letters.							
2.				☐ See Continuation Sheet							

144 S. Spring 2. A. ARCHITECT/BUILDER/DESIGNER/ENGINEER 1. 3. 2. 2.b. ARCHITECTURAL STYLE 2.C. VERNACULAR TYPE 69 Other vernacular commercial buildings 2.D. CONSTRUCTION DATE 2.E. ALTERATION DATE (CIRCA) 1945 1. 1960 1994 2.I. OWNER'S NAME & ADDRESS (IF DIFFERENT) 2.F. RECONSTRUCTION DATE 2.G. DATE MOVED 2.H. DESTRUCTION DATE (CIRCA) **Richard Stephens** 2.J. HISTORIC FUNCTION 1. 02 COMMERCE/TRADE 5. 2. 3. 4. 2.K. HISTORIC SUBFUNCTION 1. 02E Specialty Store 2.L. NO. OF ANCILLARY STRUCTURES 2.M. RESOURCE TYPE 2.N. STORIES

 □ BUILDING □ SITE □ STRUCTURE □ OBJECT

 1. 1 2.Q. OTHER MATERIALS 2.O. STRUCTURAL SYSTEMS 2.P. EXTERIOR WALL MATERIALS 1. BF Balloon Frame 1. 65 Concrete 3. 2. 30 Brick 2.R. ROOF SHAPES 2.T. ROOF FEATURES 2.S. ROOF MATERIALS 1. FT Flat 1. 63 Asphalt 1. 2.U. FOUNDATION MATERIALS 2. 2. 2. 1. 65 Concrete 2. 3. 3. 3. 2.V. PORCHES 2.W. PLAN LS L-shape 1. 2.X. FURTHER DESCRIPTION 2.Y. DESCRIPTION OF ENVIRONMENT AND OUTBUILDINGS 2.Z. SOURCES OF INFORMATION PREPARED BY **ORGANIZATION** DATE Douglas Gasek/Lisa Graham Southeast Missouri State University May 4, 2004





MISSOURI HISTORIC PROPERTY INVENTORY FORM

112000011211201011	C I KOI EKI I A									
REFERENCE NUMBER		A. HI	A. HISTORIC NAME							
B. COUNTY		C. OT	C. OTHER NAME (S)							
			, i_i (e)							
031 Cape Girar										
D. ADDRESS				E. CITY			F. VICIN	ITY	G. RESTRICTED	H. ACREAGE
301-303 Themis				(Cape C	Girardeau]		
I. SECTION	J. TOWNSHIP	K. RANGE	L. SPANISH LAND	D GRANT		M. QUARTER SECTION	ONS	N. O	WNERSHIP	
								⊠p	RIVATE LOCAL S	TATE FEDERAL
5	30	14							MIXED	
O. AGENCY(S)										
1.						2.				
P. UTM ZONE	EASTING		NORTHING		US	GS QUADRANGLE	٦	. AREA(S)	OF SIGNIFICANCE/CONT	EXT(S)
	1 1 1 1 1		///////	/						
1.								. 030 A	Architecture	
	/ / / / /		/ / / / /	,						
2.	, , , , , ,		, , , , ,	′			2			
				,						
3.	/ / / / /	1	/ / / / /	/			3	•		
4.	/ / / / /		/ / / / /				4	•		
R. SIGNIFICANT PERSON(S)		<u></u>		T. SIGN	IFICAN	CE				
1,				This h	ممناطنات	is a two stony brid	rk dunlay	huilt in t	he German vernacul	ar style Fach
1,				This building is a two story brick duplex built in the German vernacular style. Each section of the duplex consists of two bays with an arched one over one double hung						
2.				window centered about eight feet from the ends, and a recessed arched doorway with a transom close to the center covered with a gabled roof. The second floor has						
2										
3.					typical windows set directly over the first floor windows and a two foot diameter round window over each of the doors. There is a broken entablature with open the					
S. SIGNIFICANT EVENT DATE(S)					being	under the gabled	dormers.	The from	nt dormers have an a	arched, one over
				one do	ouble h	nung window cente	ered in the	dormer	. There are smaller I	nipped dormers
1.								shalt roof is a trunical section with a flat ro		
				roof. There is an addition to the rear of the main section with a flat roof, and another addition to the rear of that one with a shed roof.						
2.				☐ See Continuation Sheet						

2. A. ARCHITECT/BUILDER/DESIGNER/ENGINEER											
1.		2.		3.							
2.b. ARCHITECTURAL STYLE				2.C. VERNACULAR TYPE							
90 Mixed			!	90 German							
2.D. CONSTRUCTION DATE (CIRCA)	2.E. ALTERATION DATE										
1900	1. 1984	2. 0000		3. 0000	4. 0000	5. 0000					
2.F. RECONSTRUCTION DATE (CIRCA)	2.G. DATE MOVED	2.H. DESTRUCTION DATE	E	2.I. OWNER'S NAME & AD	DORESS (IF DIFFEREN	T)					
(unco)				Buss & Dorothy Parr							
2.J. HISTORIC FUNCTION											
1. 01 DOMESTIC	2.		3.		4.	5.					
2.K. HISTORIC SUBFUNCTION											
1. 01B	2.	3.		4.		5.					
2.L. NO. OF ANCILLARY STRUCTURES	2.M. RESOURCE	TYPE		2.N. STORIES							
	■ BUILDING	SITE STRUCTU	IRE OBJECT	1.	2	. 0 3.					
2.O. STRUCTURAL SYSTEMS	2.P. EXTERIO	OR WALL MATERIALS		2.Q. OTHER MATERIALS							
1. LB Load bearing brick	1. 30 Brick			1. 3.							
2.	2.			2. 4.							
2.R. ROOF SHAPES	2.S. ROOF MA	TERIALS		2.T. ROOF FEATURES							
1. HP Hipped	1. 63 Asph	alt		1. DR Dormer	4.						
2.	2.			2.	2.U. FOUNDATION	MATERIALS					
					1. 40 Stone						
3.	3.			3.	2.						
2.V. PORCHES				<u> </u>	2.W. PLAN						
1. CB Central Bay	2.		3.		RC Recta	angle					
2.X. FURTHER DESCRIPTION			2.Y. DESCRIPT	TION OF ENVIRONMENT AND	OUTBUILDINGS						



CG-AS-007-033

MISSOURI HISTORIC PROPERTY INVENTORY FORM

1415566K1 111516K	TO I WOLF IVI I										
REFERENCE NUMBER		A. HI	STORIC NAME								
B. COUNTY		COT	HER NAME (S)								
DI 0001111		G. 011	FIER WAITE (5)								
031 Cape Gira	ırdeau										
D. ADDRESS				E. CIT	Y	F. VICINIT	Y	G. RESTRICTED	H. ACREAGE		
313 Themis Street				Cape	Girardeau						
I. SECTION	J. TOWNSHIP	K. RANGE	L. SPANISH LAND	GRANT	M. QUARTER SECTION	ONS	N. OV	WNERSHIP			
								RIVATE LOCAL S	TATE T FEDERAL		
5	30	14						IXED	TATE TOUR		
O. AGENCY(S)											
1.					2.						
P. UTM ZONE	EASTING		NORTHING	ı	JSGS QUADRANGLE	Q.	AREA(S)	OF SIGNIFICANCE/CONT	EXT(S)		
	11111		/ / / / /	,							
1.					· · · · · · · · · · · · · · · · · · ·	1.	030 Aı	rchitecture			
			/ / / / /	,							
2.	7 7 7 7		, , , , ,			2.					
3.	/ / / / /		/ / / / /			3.					
4.	/ / / / /		/ / / / /			4.					
R. SIGNIFICANT PERSON(S)				T. SIGNIFICA	NCE						
1.								one story, colonadeo			
2. on top				porch on the north and east side with paired columns and decorative spindle work.							
2. On top				The corner of the porch has about a twelve foot diameter with a balustrade. The doorway is on the east side of the front façadeIt and consists of door, large sidelites							
3.					and a transom. There is a three unit bay window on the west end. The second floor						
				has a three unit fifteen over one bay window over the front doorway Above the window is a ballustrade with dentil molding and large brackets under a gabled							
S. SIGNIFICANT EVENT DATE(S)											
1.				dormer. The dormer is covered with diamond cut wood shingles and has a lunette window centered in the dormer. There is a large chimney in the center of the front							
			façade To the west of the chimney is a double casement window. Above the								
				balustrade on the steeply pitched asphalt roof is a pedimented dormer.							
2.				See Continuation Sheet							
				300 00	radio i voico						



CG.45-007-024

MISSOURI HISTORIC PROPERTY INVENTORY FORM

REFERENCE NUMBER			ISTORIC NAME Th Ann Crow House							
		Jaan	ar / an i Crow i loase							
B. COUNTY		C. 01	THER NAME (S)							
031 Cape Girard	deau	Broc	k-Crow House							
D. ADDRESS				E. C	CITY	F. VICINITY	G. RESTRICTED	H. ACREAGE		
323 Themis Street				Cap	oe Girardeau					
I. SECTION	J. TOWNSHIP	K. RANGE	L. SPANISH LAND	GRANT	M. QUARTER SECTIO	ONS	N. OWNERSHIP			
							☑ PRIVATE ☐ LOCAL ☐	STATE T FEDERAL		
5	30	14					MIXED			
O. AGENCY(S)										
1.					2.					
P. UTM ZONE	EASTING		NORTHING		USGS QUADRANGLE	Q. AR	EA(S) OF SIGNIFICANCE/CON	TEXT(S)		
	/ / / / /		/ / / / /							
1.						1. 0	30 Architecture			
	/ / / / /		/ / / / /							
2.						2. 2	80 Social History			
3.	/ / / / /		/ / / / /			3.				
5.			, , , , , ,			J.,				
4.	/ / / / /		/ / / / /			4.				
R. SIGNIFICANT PERSON(S)				T. SIGNIFIC	CANCE					
1.				This is a	one story brick Germa	an vernacular l	house with three bays. ⁻	There is an		
2.				arched tw	vo over two double hu	ung window in	the east and center bay	y. The west bay		
2.							leading to the transome			
3.							a centrally placed peding roof There is a one sto			
C CICALIEICAAIT DIEAT DATE(C)					covered with clapboard siding on the asphalt roof There is a one story, rear gabled, clapboard covered addition on the back of ther building.					
S. SIGNIFICANT EVENT DATE(S)							-			
1.										
2.				☐ See C	Continuation Sheet					

MO 780-1257 (5-92) MISSOURI DEPARTMENT OF NATURAL RESOURCES
HISTORIC PRESERVATION DEPARTMENT

P.O. BOX 176 JEFFERSON CITY, MO 65102

323 Themis St. 2. A. ARCHITECT/BUILDER/DESIGNER/ENGINEER 1. 2. 3. 2.b. ARCHITECTURAL STYLE 2.C. VERNACULAR TYPE 50 Late 19th and 20th Century Revival 90 German 2.D. CONSTRUCTION DATE 2.E. ALTERATION DATE (CIRCA) 1. 1965 1821 3. 0000 0000 0000 5. 0000 2.F. RECONSTRUCTION DATE 2.H. DESTRUCTION DATE 2.I. OWNER'S NAME & ADDRESS (IF DIFFERENT) 2.G. DATE MOVED (CIRCA) Sharon K Sander 2.J. HISTORIC FUNCTION 1. 01 DOMESTIC 2. 5. 3. 4. 2.K. HISTORIC SUBFUNCTION 1. 01A 2.L. NO. OF ANCILLARY STRUCTURES 2.M. RESOURCE TYPE 2.N. STORIES

 ■ BUILDING
 □ SITE
 □ STRUCTURE
 □ OBJECT
 □ OBJ 1. X 2.O. OTHER MATERIALS 2.O. STRUCTURAL SYSTEMS 2.P. EXTERIOR WALL MATERIALS 1. LB Load bearing brick 1. 30 Brick 1. 20 Wood 3. 2. 2. 2.T. ROOF FEATURES 2.R. ROOF SHAPES 2.S. ROOF MATERIALS 1. GB Gable 63Asphalt 1. DR Dormer 2.U. FOUNDATION MATERIALS 2. 2. 2. 1. 40 Stone 3. 3. 3. 2. 2.V. PORCHES 2.W. PLAN 1. OB Other Bay RC Rectangle 2.Y. DESCRIPTION OF ENVIRONMENT AND OUTBUILDINGS 2.X. FURTHER DESCRIPTION

ORGANIZATION

Southeast Missouri State University

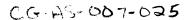
DATE

April 25, 2004

2.Z. SOURCES OF INFORMATION

PREPARED BY





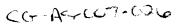
REFERENCE NUMBER	HISTORIC NAME P. Kelly Construction				· · · · · · · · · · · · · · · · · · ·					
B. COUNTY	184,00	C. (OTHER NAME (S)							
031 Cape Girard	leau	410) William Street							
D. ADDRESS		E. CITY F. VICINITY			G. RESTRICTED	H. ACREAGE				
410 William Street		Cape	Girardeau							
I. SECTION	J. TOWNSHIP	K. RANG	E L. SPANISH LAND	GRANT	M. QUARTER SECTI	ONS N.	OWNERSHIP			
5	30	14					PRIVATE LOCAL S	TATE FEDERAL		
O. AGENCY(S)	-									
1.					2.					
P. UTM ZONE	EASTING		NORTHING	U	SGS QUADRANGLE	Q. AREA(S) OF SIGNIFICANCE/CONT	EXT(S)		
1.	1 1 1 1 1		/ / / /	/	•	1				
2.	1 1 1 1 1		1 1 1 1 1	′		2.				
3.	1 1 1 1 1		1 1 1 1	/		3.				
4.	1 1 1 1 1		1 1 1 1			4.				
R. SIGNIFICANT PERSON(S)			<u> </u>	T. SIGNIFICA	NCE					
1.							f and an irregular sha nney near the wester			
2.							metrical with a centr			
3.		above the door and windows. West of the main section is a small recessed area with two boarded window openings, one facing south and the other facing west. The								
S. SIGNIFICANT EVENT DATE(S)		western window has a green awning. At one point there was a residence and three other associated buildings with this property that have since been removed.								
2.				☐ See Continuation Sheet						
- -				335 601						

410 William St. 2. A. ARCHITECT/BUILDER/DESIGNER/ENGINEER 1. 2. 3. 2.b. ARCHITECTURAL STYLE 2.C. VERNACULAR TYPE 65 Broad Front 2.D. CONSTRUCTION DATE 2.E. ALTERATION DATE (CIRCA) 1950's 2. 5. 2.F. RECONSTRUCTION DATE 2.I. OWNER'S NAME & ADDRESS (IF DIFFERENT) 2.G. DATE MOVED 2.H. DESTRUCTION DATE (CIRCA) Claude and Wanda Kelly 2.J. HISTORIC FUNCTION 1. 02 COMMERCE/TRADE 2. 3. 5. 2.K. HISTORIC SUBFUNCTION 1. 02A Business 2.L. NO. OF ANCILLARY STRUCTURES 2.M. RESOURCE TYPE 2.N. STORIES

 □
 □
 □
 □
 □
 □
 □
 □
 □
 □
 □
 □
 □
 □
 □
 □
 □
 □
 □
 □
 □
 □
 □
 □
 □
 □
 □
 □
 □
 □
 □
 □
 □
 □
 □
 □
 □
 □
 □
 □
 □
 □
 □
 □
 □
 □
 □
 □
 □
 □
 □
 □
 □
 □
 □
 □
 □
 □
 □
 □
 □
 □
 □
 □
 □
 □
 □
 □
 □
 □
 □
 □
 □
 □
 □
 □
 □
 □
 □
 □
 □
 □
 □
 □
 □
 □
 □
 □
 □
 □
 □
 □
 □
 □
 □
 □
 □
 □
 □
 □
 □
 □
 □
 □
 □
 □
 □
 □
 □
 □
 □
 □
 □
 □
 □
 □
 □
 □
 □
 □
 □
 □
 □
 □
 □
 □
 □
 □
 □
 □
 □
 □
 □
 □
 □
 □
 □
 □
 □
 □
 □
 □
 □
 □
 □
 □
 □
 □
 □
 □
 □
 □
 □
 □
 □
 □
 □
 □
 □
 □
 □
 □
 □
 □
 □
 □
 □
 □
 □
 □
 □
 □
 □
 □
 □
 □
 □
 □
 □
 □
 □
 □
 □
 □
 □
 □
 □
 □
 □
 □
 □
 □
 □
 □
 □
 □
 □
 □
 □
 □
 □
 □
 □
 □
 □
 □
 □
 □
 □
 □
 □
 □
 □
 □
 □
 □
 □
 □
 □
 □
 □
 □
 □
 □
 □
 □
 □
 □
 □
 □
 □
 □
 □
 □
 □
 □
 □
 □
 □
 □
 □
 □
 □
 □
 □
 □
 □
 □
 □
 □
 □
 □
 □
 □
 □
 □
 □
 □
 □
 □
 □
 □
 □
 □
 □
 □
 □
 □
 □
 □
 □
 □
 □
 □
 □
 □
 □
 □
 □
 □
 □
 □
 □
 □
 □
 □
 □
 □
 □
 □
 □
 □
 □
 □
 □
 □
 □
 □
 □
 □
 □
 □
 □
 □
 □
 □
 □
 □
 □
 □
 □
 □
 □
 □
 □
 □
 □
 □
 □
 □
 □
 □
 □
 □
 □
 □
 □
 □
 □
 □
 □
 □
 □
 □
 □
 □
 □
 □
 □
 □
 □
 □
 □
 □
 □
 □
 □
 0 2.O. STRUCTURAL SYSTEMS 2.P. EXTERIOR WALL MATERIALS 2.Q. OTHER MATERIALS 1. LB Load bearing brick 1. 30 Brick 3. 2.R. ROOF SHAPES 2.S. ROOF MATERIALS 2.T. ROOF FEATURES 1. FT Flat 1. 63 Asphalt 1. 2.U. FOUNDATION MATERIALS 2. 2. 2. 1. 65 Concrete 3. 3. 3. 2. 2.V. PORCHES 2.W. PLAN 1. AW Awning IR Irregular

2.X. FURTHER DESCRIPTION 2.Y. DESCRIPTION OF ENVIRONMENT AND OUTBUILDINGS 2.Z. SOURCES OF INFORMATION PREPARED BY ORGANIZATION DATE Southeast Missouri State University Doug Gasek / Lisa Graham May 4, 2004





REFERENCE NUMBER	HISTORIC NAME De Boat & Motor Sales								
B. COUNTY	***************************************	C. C	OTHER NAME (S)						
031 Cape Girard	leau								
D. ADDRESS				E. CITY F. VICINITY G.			G. RE	STRICTED	H. ACREAGE
430 William Street				Cape	Girardeau				
I. SECTION	J. TOWNSHIP	K. RANGI	E L. SPANISH LAND	GRANT	M. QUARTER SECTION	ONS	N. OWNERSH	HIP	
5	30	14		****				LOCAL S	TATE FEDERAL
O. AGENCY(S)									
1.			·		2.				
P. UTM ZONE	EASTING		NORTHING	U	SGS QUADRANGLE	Q. A	REA(S) OF SIG	INIFICANCE/CONT	TEXT(S)
1.	/ / / / /		1 1 1 1 1			1.			· · ·
2.	/ / / / /		/ / / / /			2.			
3.	/ / / / /		1 1 1 1 1			3.			
4.	/ / / / /		1 1 1 1 1			4.			
R. SIGNIFICANT PERSON(S)				T. SIGNIFICA	NCE	***************************************			
1. 2.				rear has a s	g is a one story from hed roof. There are nontains an overhead	re horizontal l	boards in the	e gable of the	front façade.
3.	Further eas	urth vertical door s is storm door with arage doors on the	n a metal awr	ning. The w	estern elevation	on contains three			
S. SIGNIFICANT EVENT DATE(S) 1.	windows in the third and fourth verticals. The rear door, in the shed addition is smaller vertically and horizonatally. Also in the shed section is a wood door north of the overhead garage door.								
2.		<u>,,,</u>		the overnead garage door. See Continuation Sheet					

450 William

2. A. ARCHITECT/BUILDER/DESIGNER/	ENGINEER							
1.	2.			3	3.			
2.b. ARCHITECTURAL STYLE			2.C. VERNACULAR TYPE					
69 Other			69 Other vernacular commercial buildings					
2.D. CONSTRUCTION DATE (CIRCA)	2.E. ALTERATION DATE							
	1. 1960's	2.	3.					
2.F. RECONSTRUCTION DATE (CIRCA)	2.G. DATE MOVED 2.H. DI	ESTRUCTION DATE	2.I.	OWNER'S NAME & ADI	DRESS (IF DIFFERENT)			
(CINCA)			Clyd	de Wallis				
2.J. HISTORIC FUNCTION								
1. 02 COMMERCE/TRADE	2.	3.			4.	5.		
2.K. HISTORIC SUBFUNCTION								
1. 02E Speciality Store	2.	3.		4.		5.		
2.L. NO. OF ANCILLARY STRUCTURES	2.M. RESOURCE TYPE			2.N. STORIES				
0	⊠ BUILDING □ SIT	E STRUCTURE OB	DECT	1. 1	2. 1	3.		
2.O. STRUCTURAL SYSTEMS	2.P. EXTERIOR WALL	MATERIALS	2.Q. OTHER MATERIALS					
1. CB Concrete block	1. 65 Concrete		1. 20 Wood 3.					
2.	2.		2. 71 Glass 4.					
2.R. ROOF SHAPES	2.S. ROOF MATERIALS		2.T. ROOF FEATURES					
1. GB Gable	1. 63 Asphalt		1.		4.			
2. SD Shed	2. 63 Asphalt		2.		 2.U. FOUNDATION MATERIALS 65 Concrete 			
3.	3.		3.		2.			
2.V. PORCHES 1. AW Awning	2.	3.			2.W. PLAN RC Rectangle			
2.X. FURTHER DESCRIPTION				OF ENVIRONMENT AND				
2.Z. SOURCES OF INFORMATION	PREPARED BY			ORGANIZATION		DATE		
	Doug Gasek / Lisa Gr	aham	Southeast Missouri State University May 4, 200					

MISSOURI HISTORIC BUILDING INVENTORY FORM - CONTINUATION SHEET

PAGE NO. 1

REFERENCE NUMBER	A. HISTORIC NAME	B. COUNTY	C. ADDRESS
	1	1	
	1	1	
	Cape Boat & Motor Sales	031 Cape Girardeau	430 William Street
South of these openin	gs is a metal door flanked by two t	welve light windows.	. The door is not symetrically centered between the
windows. There is a s	sign directely above the door and ur	nder the roof line. "C	'APE ROAT & MOTOR SALES."
William 111010 15 a 5	agir directory above the door and an	1001 010 1001 111.0,	7 1 E DOM W 1 10 1 0 1 0 1 0 1 1 2 1 1 2 1 2 1 1 2 1 2



CG-A5-007-027

REFERENCE NUMBER	HISTORIC NAME acord Publishing			***	and the second s			
B. COUNTY 031 Cape Girard	eau	C. 0	OTHER NAME (S)				***************************************	
D. ADDRESS			man vitaline Marrian di India Marrian	E. CIT	′	F. VICINITY	G. RESTRICTED	H. ACREAGE
500 William Street		Cape Girardeau				1.1		
I. SECTION	J. TOWNSHIP	K. RANGE	L. SPANISH LAND	GRANT	M. QUARTER SECTION	ONS	N. OWNERSHIP	
5	30	14					⊠ PRIVATE □ LOCAL □ □ MIXED	STATE FEDERAL
O. AGENCY(S)								
1.					2.			
P. UTM ZONE	EASTING		NORTHING	U	SGS QUADRANGLE	Q. AR	REA(S) OF SIGNIFICANCE/COM	NTEXT(S)
1.	1 1 1 1 1		11111			1.		
2.	1 1 1 1 1		1 1 1 1 1			2.		
3.	1 1 1 1 1		1 1 1 1			3.		
4.	/ / / / /		1 1 1 1 1			4.		
R. SIGNIFICANT PERSON(S)				T. SIGNIFICA	NCE			
1. 2.				factory. Bo	th sections have fla	at roofs. The f	vo distinct areas, the ware factory is the western are a concrete foundation.	nd original portion
3.	feature on t side of the	this building section factory section. Th	n is the dual lo e eastern sect	ading dock near the fro ion is the warehouse, co	nt on the eastern onstructed of			
S. SIGNIFICANT EVENT DATE(S)		sheet metal and contains a single metal door on the front façade. The sheet metal is painted blue on the two front corners, roughly ten feet in each direction. There are						
1.	concrete stairs with a yellow metal railing leading to the door and continuing to the loading dock. These stairs begin in the western portion of the warehouse section.							
2.				☐ See Cor	tinuation Sheet	ANN STATE OF THE S		

500 William St

2. A. ARCHITECT/BUILDER/DESIGNE	A. ARCHITECT/BUILDER/DESIGNER/ENGINEER									
1.		2.			3.					
2.b. ARCHITECTURAL STYLE				2.C. VERNACULAR TYPE						
				69 Other vernacular commerical building						
2.D. CONSTRUCTION DATE (CIRCA)	2.E. ALTERATION DATE									
1960's	1. 1987	2. 1998		3. 2002	4.	5.				
2.F. RECONSTRUCTION DATE (CIRCA)	2.G. DATE MOVED	2.H. DESTRUCTION DAT	E	2.I. OWNER'S NAME & A	ADDRESS (IF DIFFERENT)					
(canon)				Concord Publishing	House, Inc., 430 Broad	way, Cape				
2.J. HISTORIC FUNCTION										
1. 10 INDUSTRY/PROCESSING/EX		COMMERCE/TRADE	3.		4.	5.				
2.K. HISTORIC SUBFUNCTION										
1. 10G Industrial Storage 2. 3. 4. 5.										
2.L. NO. OF ANCILLARY STRUCTURES	2.M. RESOURCE	TYPE		2.N. STORIES						
1	BUILDING	SITE STRUCT	URE OBJEC	1. 1	2.	3.				
2.O. STRUCTURAL SYSTEMS	2.P. EXTERI	OR WALL MATERIALS		2.Q. OTHER MATERIALS						
1. BF Balloon Frame	1. 50 Metal			1. 92 Vinyl 3.						
2.	2. 30 Brick			2.	4.					
2.R. ROOF SHAPES	2.S. ROOF MA	TERIALS		2.T. ROOF FEATURES						
1. FT Flat	1. 63 Asph	alt		1.	4.					
2.	2.			2.	2.U. FOUNDATION MAT	ERIALS				
					1. 65 Concrete					
3.	3.			3.	2.					
2.V. PORCHES 2.W. PLAN 1. 2. 3. IR Irregular										
Substitution Substitution Substitution	2.		3. 2.Y. DESCRIP	TION OF ENVIRONMENT A						





1112220117 117210171	<u> </u>	144	<u> </u>	1 0121-1								
REFERENCE NUMBER			ніѕтокі hrle, Pa	C NAME Insie, residentia	al							
B. COUNTY	<u>-</u>	C. (OTHER N	AME (S)	*************							
031 Cape Girard	eau	L										
D. ADDRESS		E. C.	ΙΤΥ		F. \	VICINITY	,	G. RESTRICTED	H. ACREAGE			
524 William St.					Сар	e Girard	leau					
I. SECTION	J. TOWNSHIP	K. RANG	GE L	SPANISH LAND	GRANT	M. (QUARTER SECTI	IONS		N. OV	VNERSHIP	
5	30	14									RIVATE LOCAL S	TATE FEDERAL
O. AGENCY(S)												
1.						2.						
P. UTM ZONE	EASTING		NORTH	HING		USGS QU	JADRANGLE		Q. A	REA(S)	OF SIGNIFICANCE/CON	TEXT(S)
1.	1 1 1 1 1		/	/ / / /					1.			
2.	1 1 1 1 1		/	1 1 1 1					2.			
3.	1 1 1 1 1		/	/ / / /					3.			
4.	/ / / / /		/	/ / / /					4.			
R. SIGNIFICANT PERSON(S)					T. SIGNIFI	CANCE						
1.					The build	ing at 52	24 William St	treet is	a multi	iple fa	mily dwelling with a	two-story wide
2.			_								rhanging eaves and	
											There are four doo indows on each floo	
3.		floor. Also there is a banned grouping of three windows on each floor on the front south façade. The doorways have storm doors. The first story is elevated and the										
S. SIGNIFICANT EVENT DATE(S)					exposed basement has small windows. On both the east and the west facades are small stain glass windows.							
					Since State							
2.					See Continuation Sheet							
- ,					_ 555 6							

524 William St 2. A. ARCHITECT/BUILDER/DESIGNER/ENGINEER 1. 2. 3. 2.b. ARCHITECTURAL STYLE 2.C. VERNACULAR TYPE 59 2.D. CONSTRUCTION DATE 2.E. ALTERATION DATE (CIRCA) 1920 2. 3. 5. 2.F. RECONSTRUCTION DATE 2.G. DATE MOVED 2.H. DESTRUCTION DATE 2.I. OWNER'S NAME & ADDRESS (IF DIFFERENT) (CIRCA) 2.J. HISTORIC FUNCTION 1. 01 DOMESTIC 2. 5. 3. 2.K. HISTORIC SUBFUNCTION 1. 01B 2.L. NO. OF ANCILLARY STRUCTURES 2.M. RESOURCE TYPE 2.N. STORIES BUILDING ☐ SITE ☐ STRUCTURE ☐ OBJECT 2 2.Q. OTHER MATERIALS 2.O. STRUCTURAL SYSTEMS 2.P. EXTERIOR WALL MATERIALS BF Balloon Frame 1. 30 3. 2. 2. 2.R. ROOF SHAPES 2.S. ROOF MATERIALS 2.T. ROOF FEATURES 1. HP Hipped 1. 63 1. 2.U. FOUNDATION MATERIALS 2. 2. 2. 1. 65 3. 3. 3. 2. 2.V. PORCHES 2.W. PLAN RC Rectangle 2.X. FURTHER DESCRIPTION 2.Y. DESCRIPTION OF ENVIRONMENT AND OUTBUILDINGS

2.Z. SOURCES OF INFORMATION PREPARED BY ORGANIZATION DATE Lisa Graham and Doug Gasek Southeast Missouri State University May 4, 2004

MISSOURI HISTORIC BUILDING INVENTORY FORM - CONTINUATION SHEET

PAGE NO.

REFERENCE NUMBER	A. HISTORIC NAME	B. COUNTY	C. ADDRESS
İ	1	024 6 6	
		031 Cape Girardeau	
1			
1			
1			



CG-AS-007-629

	<u> </u>			<u> </u>							
REFERENCE NUMBER	REFERENCE NUMBER A. HISTORIC NAME Wonsewitz, Raymon										
B. COUNTY		C. (OTHER NAI	ME (S)	-			 			
031 Cape Girard											
D. ADDRESS					E. C	TY	F. VICINITY	1	G. RESTRICTED	H. ACREAGE	
600 William St.			_		Сар	e Girardeau					
I. SECTION	J. TOWNSHIP	K. RANG	E L.	SPANISH LAND	GRANT	M. QUARTER SECT	IONS	N. OV	VNERSHIP		
5	30	14							RIVATE LOCAL S	TATE FEDERAL	
O. AGENCY(S)											
1.						2.					
P. UTM ZONE	EASTING		NORTHI	NG		USGS QUADRANGLE	Q. /	AREA(S)	OF SIGNIFICANCE/CONT	EXT(S)	
1.	/ / / / / / ·		,	/ / / /			1.				
2.	1 1 1 1 1		/ /	' / / /			2.				
3.	1 1 1 1 1		/ /	/			3.				
4.	1 1 1 1		/ /	/ / /			4.				
R. SIGNIFICANT PERSON(S)					T. SIGNIFIC	CANCE	•				
1.					The buildi	ng at 600 William St	reet is a Rand	ch style	e brick residential ho	use. It has an	
2.						ical one-story shape					
۷,						sed soffit overhang. he southeastern corn					
3.					of the ribb	oon wiņdows is a sm	all brick flowe	er bed.			
S. SIGNIFICANT EVENT DATE(S)											
2.					☐ See Continuation Sheet						
- -					_ 565 6	on onec					

Colo William

2. A. ARCHITECT/BUILDER/DESIGNER	R/ENGINEER							
1.	2.			3.				
2.b. ARCHITECTURAL STYLE		2	2.C. VERNACULAR TYPE					
		49	49					
2.D. CONSTRUCTION DATE (CIRCA)	2.E. ALTERATION DATE	.						
1962	1.	·. 3	3.	4.	5.			
2.F. RECONSTRUCTION DATE				ADDRESS (IF DIFFERENT)				
(CIRCA)	·							
2.J. HISTORIC FUNCTION								
1. 01 DOMESTIC	2.	3.		4.	5.			
2.K. HISTORIC SUBFUNCTION								
1. 01A	2.	3.	4.		5.			
2.L. NO. OF ANCILLARY STRUCTURES	2.M. RESOURCE TYPE		2.N. STORIES					
	BUILDING ☐ SITE [STRUCTURE OBJECT	- 1. 1	2.	3.			
2.O. STRUCTURAL SYSTEMS	2.P. EXTERIOR WALL MAT	TERIALS	2.Q. OTHER MATERIA					
1. BF Balloon Frame	1. 20		1. 3.					
2.	2.		2. 4.					
2.R. ROOF SHAPES	2.S. ROOF MATERIALS		2.T. ROOF FEATURES					
1. HP Hipped	1. 63		1.	4.				
2	2			2.U. FOUNDATION MATER	RIALS			
2.	2.		2.	1. 65				
3.	3.		3.	2.				
2.V. PORCHES				2.W. PLAN				
Substitution Substitution	2.	3.	ION OF ENVIRONMENT A	RC Rectangle				
Z.A. FUNTHER DESCRIPTION		Z.Y. DESCRIPTI	ION OF ENVIRONMENT A	AND OUTBUILDINGS				
2.Z. SOURCES OF INFORMATION	PREPARED BY		ORGANIZATION		DATE			
	Lisa Graham and Doug G	Sasek	Southeast Miss	May 4, 2004				

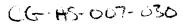


MISSOURI HISTORIC BUILDING INVENTORY FORM - CONTINUATION SHEET

PAGE NO.

REFERENCE NUMBER	A. HISTORIC NAME	B. COUNTY	C. ADDRESS
		031 Cape Girardeau	





REFERENCE NUMBER			A. HISTORIC NAME									
			Yallaly, Imogene, residential									
B. COUNTY C. OTHER NAME (S)												
031 Cape Girardeau L												
D. ADDRESS				E. CITY			F. VICINI	ΓΥ	G. RESTRICTED	H. ACREAGE		
610 William St.				Cape Girardeau								
I. SECTION	J. TOWNSHIP	K. RANGE	E L. SPANISH LAND	GRANT	RANT M. QUARTER SECTIONS			N. O	WNERSHIP			
5	30	14							RIVATE LOCAL S	TATE FEDERAL		
O. AGENCY(S)								<u> </u>				
1.						2.						
P. UTM ZONE	EASTING		NORTHING		USGS QUADRANGLE Q. AREA(S) OF SIGN				OF SIGNIFICANCE/CONT	EXT(S)		
					,							
1.							1.					
2.			1 1 1 1 1							•		
							1					
2.					-		2.					
3.			1 1 1 1 1	/			3.					
	/ / / / /											
4.	1 1 1 1 1						4.					
R. SIGNIFICANT PERSON(S)				T. SIGN	IIFICAN	CE						
					The brief building at 610 William Street is a simple asymmetrical Bungley with a							
1.					The brick building at 610 William Street is a simple asymmetrical Bunglow with a gable front. The partial width porch is supported by square columns and ahs a							
2.					separate extended gable roof. The porch also has one-half pier and concrete steps							
				leading	g up.	White painted woo	od siding co	vers the	e sides of the dorme	r and the front		
3.									ole dormer is located	on the west		
S. SIGNIFICANT EVENT DATE(S)			eave si	ide of	the building. The	window pa	ırs have	e sills and mullins.				
3. SIGNII ICANT EVENT DATE(S)												
1.												
2.				☐ See Continuation Sheet								

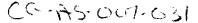
Lelo William 2. A. ARCHITECT/BUILDER/DESIGNER/ENGINEER 1. 2. 3. 2.b. ARCHITECTURAL STYLE 2.C. VERNACULAR TYPE 45 2.D. CONSTRUCTION DATE 2.E. ALTERATION DATE (CIRCA) 1900 1. 3. 5. 2. 2.F. RECONSTRUCTION DATE 2.G. DATE MOVED 2.H. DESTRUCTION DATE 2.I. OWNER'S NAME & ADDRESS (IF DIFFERENT) (CIRCA) 2.J. HISTORIC FUNCTION 1. 01 DOMESTIC 2. 3. 4. 5. 2.K. HISTORIC SUBFUNCTION 1. 01A 2.L. NO. OF ANCILLARY STRUCTURES 2.M. RESOURCE TYPE 2.N. STORIES

 □ BUILDING □ SITE □ STRUCTURE □ OBJECT

 1 1. 1 1/2 2.O. STRUCTURAL SYSTEMS 2.P. EXTERIOR WALL MATERIALS 2.Q. OTHER MATERIALS 1. BF Balloon Frame 1. 30 1. 20 2.R. ROOF SHAPES 2.S. ROOF MATERIALS 2.T. ROOF FEATURES GB Gable 1 63 1 DP Dormer

OD GUDIC	1. 05	1.	1. Dix Dormer 4.					
GB Gable	2. 50	2.	2.U. FOUNDATION MATERIALS 1. 65					
	3.	3.		2.				
v. Porches OH One-Half	2.	3.		2.W. PLAN RC Rectangle				
X. FURTHER DESCRIPTION		2.Y. DESCRIPTION	OF ENVIRONMENT ANI	D OUTBUILDINGS				
Z. SOURCES OF INFORMATION	PREPARED BY	- L	ORGANIZATION		DATE			
		Southeast Misson	uri State University	May 4, 2004				





REFERENCE NUMBER	- : :\\\- : ::\\ : : : :\\ : : : :\		HISTORIC NAME								
REFERENCE NUMBER			Edwards, Oilige, residential								
			, 3,,								
B. COUNTY	C. C	C. OTHER NAME (S)									
031 Cape Girard	deau	L									
D. ADDRESS					E. CIT	(F. VICINITY		G. RESTRICTED	H. ACREAGE	
612 William St.				Cape Girardeau							
I. SECTION	J. TOWNSHIP	K. RANGI	ANGE L. SPANISH LAND GRAN			M. QUARTER SECTIONS			WNERSHIP		
5	30	14							RIVATE LOCAL S	TATE FEDERAL	
O. AGENCY(S)	· L										
1.						2.					
P. UTM ZONE	EASTING		NORTHING		USGS QUADRANGLE			Q. AREA(S) OF SIGNIFICANCE/CONTEXT(S)			
1.				/ / /			1.				
2.	1 1 1 1 1 1 1 1 1 1			1 1	2.						
3.	1 1 1 1 1 1 1			/ /			3.				
4.	1 1 1 1 1 1 1 1			/ /			4.				
R. SIGNIFICANT PERSON(S)				T.	SIGNIFICA	NCE					
1.					The building at 612 William Street is a pyramidal vernacular form with a small central						
					chimney. It has a central front gable and side cross gable dormers. The separate, extended, hipped roof porch is supported by three brick columns. The window and door arrangement on the north front façade is asymmetrical. There are small windows centrally located of the front gable and side gable dormers. Diamond						
2.											
3.											
S. SIGNIFICANT EVENT DATE(S)					shaped asbestos shingles texture the roof. The front windows have decorative shutters.						
3. SIGNIFICANT EVENT DATE(S)					iullers.						
1.				<u> </u>							
2.					☐ See Continuation Sheet						

Cola William

2. A. ARCHITECT/BUILDER/DESIGNER/ENGINEER										
1.		2.		3.						
2.b. ARCHITECTURAL STYLE					2.C. VERNACULAR TYPE					
				49						
2.D. CONSTRUCTION DATE	2.E. ALTERATION DATE									
(CIRCA) 1900	1.	2.		3.		4.	5.			
2.F. RECONSTRUCTION DATE	2.G. DATE MOVED	2.H. DESTRUCTION DAT	TF.		OWNER'S NAME & AD		J.			
(CIRCA)	2.0. DATE MOVED	Z.M. DESTRUCTION DAT		2.I. OWNER'S NAME & ADDRESS (IF DIFFERENT)						
2.J. HISTORIC FUNCTION										
1. 01 DOMESTIC	2.		3.			4.		5.		
2.K. HISTORIC SUBFUNCTION										
1. 01A	2.	3.			4.		5.			
2.L. NO. OF ANCILLARY STRUCTURES	2.M. RESOURC	E TYPE			2.N. STORIES					
1	BUILDING	SITE STRUCT	TURE OBJ	ЕСТ	1. 1 1/2	2.		3.		
2.0. STRUCTURAL SYSTEMS	2.P. EXTERI	OR WALL MATERIALS			Q. OTHER MATERIALS			<u> </u>		
1. BF Balloon Frame	BF Balloon Frame 1. 20				1. 30 3.					
2.	2.				2. 4.					
2.R. ROOF SHAPES	2.S. ROOF MA	TERIALS		2.T. ROOF FEATURES						
1. HP Hipped	1. 63			1. 4.						
2. GB Gable	2 62	2. 63				2.U. FOUNDATION MATERIALS				
2. GB Gable	2. 65					1. 65				
3.	3.			3.		2.				
										
2.V. PORCHES 1.	2.		3.			2.W. PLAN RC Rectangle				
2.X. FURTHER DESCRIPTION				IPTION (OF ENVIRONMENT AN					
2.Z. SOURCES OF INFORMATION	PREPARED BY			ORGANIZATION DATE						
Lisa Graham and Doug Gasek				Southeast Missouri State University May 4, 2004						



CG-AS-007-032

	A. HISTORIC NAME Conway Marjorie, residential										
C.	C. OTHER NAME (S)										
L											
		E. CITY		F. VICINITY		G. RESTRICTED	H. ACREAGE				
			Cape G	iirardeau							
K. RANG	GE L. SPANISH LA	ND GRAN	ANT M. QUARTER SECTIONS			N. OWNERSHIP					
14						_		TATE FEDERAL			
				 							
				2.							
	NORTHING		US	GS QUADRANGLE	Q. Al	REA(S) (OF SIGNIFICANCE/CONT	EXT(S)			
/ /	/ / / /	1			1.						
1 1	1 1 1 1	1			2.						
/ /	/ / / /	/			3.						
/ /	1 1 1 1	/			4.						
	· #::	T. SI	GNIFICAN	CE							
1.					The building at 616 William Street is a simple one and half story Queen Anne. The						
2.					structure and the shed roof dormer dominates the front north façade roofline. Another shed roof dormer is located on the west side of the building. The screened- in porch is confined within the L formed by the gable and wing and has banned						
3.											
S. SIGNIFICANT EVENT DATE(S)				columns. ail led up to the porch.							
1.											
2.				☐ See Continuation Sheet							
	C. L.	Conway Marjorie, residence Conway Marjorie, residence Conway Marjorie, residence Converse Con	Conway Marjorie, residential C. OTHER NAME (S) L K. RANGE L. SPANISH LAND GRAN 14 NORTHING / / / / / / / / / / / / / / / T. SI The build struct Anot in powind column.	CONWAY Marjorie, residential C. OTHER NAME (S) L E. CITY Cape G NORTHING / / / / / / / / / / / / / / / / / / T. SIGNIFICANG The building building's mastructure and Another shed in porch is cowindows. The columns. ail	Conway Marjorie, residential C. OTHER NAME (S) L E. CITY Cape Girardeau P K. RANGE L. SPANISH LAND GRANT M. QUARTER SECTION 2. NORTHING / / / / / / / / / / / / / / / / / / / / / T. SIGNIFICANCE The building at 616 William Str building's major feature is a custructure and the shed roof do Another shed roof dormer is lo in porch is confined within the windows. The over-extended columns. ail led up to the porce	CONWAY Marjorie, residential C. OTHER NAME (S) L E. CITY Cape Girardeau P K. RANGE L. SPANISH LAND GRANT NORTHING 2. NORTHING I. I. I. I. I. I. I. I. I. I	Conway Marjorie, residential C. OTHER NAME (S) L E. CITY Cape Girardeau N. OW PRI 14 NORTHING USGS QUADRANGLE Q. AREA(S) of 1. / / / / / / / / J. SIGNIFICANCE The building at 616 William Street is a simple one building's major feature is a cutaway bay window structure and the shed roof dormer is located on the west s in porch is confined within the L formed by the gal windows. The over-extended shed roof of the por columns, ail led up to the porch.	C. OTHER NAME (S) L E. CITY F. VICINITY G. RESTRICTED Cape Girardeau			

Colle William 2. A. ARCHITECT/BUILDER/DESIGNER/ENGINEER 1. 2. 3. 2.b. ARCHITECTURAL STYLE 2.C. VERNACULAR TYPE 45 2.D. CONSTRUCTION DATE 2.E. ALTERATION DATE (CIRCA) 1910 2. 5. 2.F. RECONSTRUCTION DATE 2.G. DATE MOVED 2.H. DESTRUCTION DATE 2.I. OWNER'S NAME & ADDRESS (IF DIFFERENT) (CIRCA) 2.J. HISTORIC FUNCTION 5. 1. 01 DOMESTIC 2. 3. 4. 2.K. HISTORIC SUBFUNCTION 1. 01B 2.L. NO. OF ANCILLARY STRUCTURES 2.M. RESOURCE TYPE 2.N. STORIES

 □
 BUILDING
 □
 SITE
 □
 STRUCTURE
 □
 OBJECT
 □
 OBJECT
 □
 OBJECT
 □
 □
 □
 □
 □
 □
 □
 □
 □
 □
 □
 □
 □
 □
 □
 □
 □
 □
 □
 □
 □
 □
 □
 □
 □
 □
 □
 □
 □
 □
 □
 □
 □
 □
 □
 □
 □
 □
 □
 □
 □
 □
 □
 □
 □
 □
 □
 □
 □
 □
 □
 □
 □
 □
 □
 □
 □
 □
 □
 □
 □
 □
 □
 □
 □
 □
 □
 □
 □
 □
 □
 □
 □
 □
 □
 □
 □
 □
 □
 □
 □
 □
 □
 □
 □
 □
 □
 □
 □
 □
 □
 □
 □
 □
 □
 □
 □
 □
 □
 □
 □
 □
 □
 □
 □
 □
 □
 □
 □
 □
 □
 □
 □
 □
 □
 □
 □
 □
 □
 □
 □
 □
 □
 □
 □
 □
 □
 □
 □
 □
 □
 □
 □
 □
 □
 □
 □
 □
 □
 □
 □
 □
 □
 □
 □
 □
 □
 □
 □
 □
 □
 □
 □
 □
 □
 □
 □
 □
 □
 □
 □
 □
 □
 □
 □
 □
 □
 □
 □
 □
 □
 □
 □
 □
 □
 □
 □
 □
 □
 □
 □
 □
 □
 □
 □
 □
 □
 □
 □
 □
 □
 □
 □
 □
 □
 □
 □
 □
 □
 □
 □
 □
 □
 □
 □
 □
 □
 □
 □
 □
 □
 □
 □
 □
 □
 □
 □
 □
 □
 □
 □
 □
 □
 □
 □
 □
 □
 □
 □
 □
 □
 □
 □
 □
 □
 □
 □
 □
 □
 □
 □
 □
 □
 □
 □
 □
 □
 □
 □
 □
 □
 □
 □
 □
 □
 □
 □
 □
 □
 □
 □
 □
 □
 □
 □
 □
 □
 □
 □
 □
 □
 □
 □
 □
 □
 □
 □
 □
 □
 □
 □
 □
 □
 □
 □
 □
 □
 □
 □
 □
 □
 □
 □
 □
 □
 □
 □
 □
 □
 □
 □
 □
 □
 □
 □
 □
 □
 □
 □
 □
 □
 □
 □
 □
 □
 □
 □
 □
 □
 □
 □ 1 1/2 2.P. EXTERIOR WALL MATERIALS 2.O. OTHER MATERIALS 2.O. STRUCTURAL SYSTEMS BF Balloon Frame 1. 64 1. 71 3. 2.T. ROOF FEATURES 2.R. ROOF SHAPES 2.S. ROOF MATERIALS 1. IG Intersecting gable 1. 63 1. DR Dormer 4. 2.U. FOUNDATION MATERIALS 2. 2. 2. 1. 65 3. 3. 2. 3. 2.V. PORCHES 2.W. PLAN 1. AW Awning TS T-shape 2. OH One-Half 2.X. FURTHER DESCRIPTION 2.Y. DESCRIPTION OF ENVIRONMENT AND OUTBUILDINGS 2.Z. SOURCES OF INFORMATION PREPARED BY **ORGANIZATION** DATE Lisa Graham and Doug Gasek Southeast Missouri State University May 4, 2004



