Building/Site Address	101 South 1st	Street		Parcel No USGS Loc		11.06.23.00 [Book: 127/	03.020.001 /232; 147/163]	Field	No.	3-20.1
Owner and Add	dress, if differer	nt Jack	arthing, PO	Box 445, Ozark	MO		Construe	ction Dat	te	1863
Historic Name	e or Function	Robertso	n 7 yoachum	; Robertson & S	Sons M	lercantile	Current Func	tion	offices	
Architectural Form/Style			Porches	Bldg Dimens & Lot Siz		Material Foundati				erials: loof
Rectangle plan	ctangle plan gable		none	Bldg: 52' X 2 Lot: 23' X 9		concrete	brick w/st	ucco	asphalt	shingle
Ancillary Structures	Construc Date(s	Contraction of the second	oof(s)	Bldg Dimensions		aterials: undation	Materia Exterior V	STREET, ALCON	Ma	aterials: Roof
NONE										



**Description:** Brick stuccoed, with side gable facing east. Although it is on the public square, gable end faces north and the square. Built as commercial space with meeting space on second level. Extensive remodeling performed in the 1960s by locally renowned architect, Don Russell. Russell seriously altered the buildings appearance by adding the white stucco exterior to the simple wood frame structure. Windows are modern one over one with brick sills. Primary entry is arched with transom and side lights. Modern commercial metal door faces square. Chimney is in center.

Significance: This is the oldest building on the commercial downtown square. It was constructed by A. T. Yoachum, a prominent citizen and politician in early Ozark. The building housed the mercantile business Robertson, Yoachum & Inman in 1863. It eventually became Robertson & Yoachum, and then J. W. Robertson & Sons. It remained a mercantile business from the time of construction until 1882 when Robertson & Sons moved the operation to the north side of the square. The

second story was used for dances and public speaking. The Missouri governor spoke there in 1899. The building was renovated to house Dr. A. H. Gheil dental practice downstairs, the upstairs converted into residence for Dr. Gheil and his family.

#### **Bibliographic Sources:**

Christian County Centennial, Inc.

1959 Christian County: Its First 100 Years. Written and published by Christian County Centennial Committee, Ozark, Missouri.

#### Christian County Tax Assessor

n.a. Christian County Tax Records. Christian County Courthouse, Ozark, Missouri.

#### Collier, William N.

1946 Ozark and Vicinity in the Nineteenth Century. Published by the author, Ozark, Missouri,

#### Doss, Mary (Brown)

1979 Ozark: Now & Then: History 1895-1965. Published by author, Ozark, Missouri.

Sanborn Map

- 1900 Ozark, Christian County, Missouri, July 1900. New York: Sanborn-Perris Map Company.
- 1906 Ozark, Christian County, Missouri, October 1906. New York: Sanborn Map Company.
- 1914 Ozark, Christian County, Missouri, October 1914. New York: Sanborn Map Company.
- 1930 Ozark, Christian County, Missouri, August 1930. New York: Sanborn Map Company.

Vaughan, James R., J.J. Gideon, and W.H. Pollard

1893 A History of Christian County, Missouri. From an old manuscript prepared by James R. Vaughan, J.J. Gideon, and W.H. Pollard and read by the former at a Celebration at Ozark, Missouri, July 4th, 1876. Published by E.E. Patterson, Ozark Missouri.

Williams, John Eutsler



Building/Site Address	106 South 1s	t Street			Parcel No. USGS Loca		11.0623.003. [Book: 109/93		Field N	lo.	3-23.3
Owner and Address, if diff	erent			Garrison Avenue,	Ozark MO			Construe	tion Date	•	1880
Historic Name	or Function	residen	ce			Cu	rent Function	residenc	е		
Architectural Form/Style	Roof	Sto	ries P	orches	Bldg Dimension & Lot Size	ns	Materials: Foundation	Materi Exterior		1	erials: loof
Rectangle plan hall & parlor	side gable	d 1	1	open	Bldg: 26' X 14' Lot: 48' X 120'		stone	frame w/as siding	bestos	aspha shingl	
Ancillary Structures	Constr Date		Roof(s		Bldg imensions		Materials: oundation	Mate Exterio	rials: r Walls		terials: Roof
NONE											



Description: single story facing west, a hall and parlor plan with rear additions. Partial porch is open beneath dropped hipped roof supported by fanciful wood columns set on rock pedestals, with no railing. Center door is modern replacement, as is the large divided window to the right. The one over one double hung window to left of entry likely also existed in right side.

Significance: This dwelling has been altered during a 1940 remodeling, but retains the hall and parlor shape and appearance from the street. It contributes to the historic streetscape based on its massing and style.

Roll 8409/Exp 23

#### **Bibliographic Sources:**

Christian County Tax Assessor

n.a. Christian County Tax Records. Christian County Courthouse, Ozark, Missouri.

#### McAlester, Virginia and Lee McAlester

1996 A Field Guide to American Houses. NY: Alfred A. Knopf, Inc.

### Sanborn Map


- 1900 Ozark, Christian County, Missouri, July 1900. New York: Sanborn-Perris Map Company.
- 1906 Ozark, Christian County, Missouri, October 1906. New York: Sanborn Map Company.
- 1914 Ozark, Christian County, Missouri, October 1914. New York: Sanborn Map Company.
- 1930 Ozark, Christian County, Missouri, August 1930. New York: Sanborn Map Company.

#### Sizemore, Jean 1994

Ozark Vernacular Houses: A Study of Rural Homeplaces in the Arkansas Ozarks, 1830-1930. Fayetteville: University of Arkansas Press.



Building/Site Address	201 North 2r	d Avenue		Parcel I USGS L		11.06.23.003 [Book 139/16		5 Field	No.	3-28.6-
Owner and Ad	dress, if diffe	rent Ken	n Davis PO E	Box 522, Ozark MC	)		Constr	uction Da	ate	c. 1880
Historic Name	or Function	and the second se	(1900), bake ck's Office ('	ry (c.1930), Dr. 1950s)		Current Fu	inction	vacant		
Architectural Form/Style	Roof	Storie	es Porch	es Bidg Dimen & Lot Siz	1000 CC 100 CC 100	Materials: Foundation		erials: or Walls	M	aterials: Roof
commercial	flat	2	1 entry	Bldg: 20' X 6 Lot: 70' X 2		concrete	brick m	asonry	bitum	ul & tar
Ancillary Structures	Constr Date	ruction e(s)	Roof(s)	Bldg Dimensions		terials: ndation	Mater Exterior			Materials: Roof
			Root(s)							2022



Description: Two story commercial building of brick masonry with brick decorative brick cornice. The masonry is of two distinct colors and composition. The facade and full cornice brick is hard, deep red in color while the side elevation brick is a soft sand brick, orange in color. Entry to commercial space and to stairway to residential space on second floor are from single open porch. Entry to commercial space is set on diagonal. Original store front glass has been filled in with modern brick masonry, however, the configuration is still obvious. Porch has original tin ceiling and tile mosaic flooring. Windows are metal replacements but the original wood framework is intact on all. The facade has two second story windows, one over one. The north street side elevation has five on second story, all one over one configuration. The fist level on the north elevation has only a single door entry with transom.

Significance: This is an early brick commercial building on the Courthouse Square, anchoring the northeast corner. It began as a tin shop, and has the original tin ceiling in the first level commercial space. It is better remembered as a bakery in the 1930s and 1940s, and then as Dr. McCormick's medical office during the 1950s and 1960s. Dr. McCormick was highly regarded in his practice and his family continues to resides in Ozark. This building is the only structure on this west block of the square historically intact. Facades from the remaining block of buildings have been removed and replaced with modern glass and brick.

### Bibliographic Sources:

Christian County Tax Assessor n.a. Christian County Tax Records. Christian County Courthouse, Ozark, Missouri.

#### Doss, Mary (Brown)

1979 Ozark: Now & Then: History 1895-1965. Published by author, Ozark, Missouri.


Sanborn Map

- 1900 Ozark, Christian County, Missouri, July 1900. New York: Sanborn-Perris Map Company.
- 1906 Ozark, Christian County, Missouri, October 1906. New York: Sanborn Map Company.
- 1914 Ozark, Christian County, Missouri, October 1914. New York: Sanborn Map Company.
- 1930 Ozark, Christian County, Missouri, August 1930. New York: Sanborn Map Company.

#### Williams, John Eutsler



Building/Site Address	Lan and the		t Church nd Avenue		Parcel No. or USGS Locale		06.23.003.022 ook 166/430; 2		Field	No.	3-22.1
Owner and Address, if diffe	erent		e Baptist ( Box 220, O					Co	nstruction D	ate	1909
Historic Name	or Fun	ction	Presbyter	ian Churcl	1		Current Fun	iction	Grace Bapt	st Churc	ch
Architectural Form/Style	F	Roof	Stories	Porch	es Bldg Dimension & Lot Size	5	Materials: Foundation		Aaterials: enior Walls	10000	erials: loof
square plan	hip	ped	1	none	Bldg: 50' X 50' Lot: 210' X 120'	co	oncrete		crete block	aspha shingle	
Ancillary Struct	ures		truction te(s)	Roof(s)	Bldg Dimensions		aterials: undation		terials: ior Walls		erials: oof
NONE	1										



**Description:** One story massed square plan with basement, hipped roof, exterior eave brick chimney. This is a rock faced concrete block building built upon concrete foundation and each elevation has five narrow arched windows with colored glass in arches and one over one double hung lights beneath. Original tower removed and replaced with unsightly concrete block entrance. It currently serves as Grace Baptist Church.

Significance: Built as Presbyterian church with funds provided by citizen Mary Yoachum. The Yoachum's were one of the early families to settle and build up Ozark in the late 1800s. Its integrity was seriously marred by the removal of tower and construction of entrance room.

### **Bibliographic Sources:**


Christian County Tax Assessor

n.a. Christian County Tax Records. Christian County Courthouse, Ozark, Missouri.

#### Doss, Mary (Brown)

1979 Ozark: Now & Then: History 1895-1965. Published by author, Ozark, Missouri.

### Williams, John Eutsler



Building/Site Address	302 So	uth 2nd Avenu	e		Parcel N USGS L	11.0726.00 [Book 124/1		05 Field	No.	2-1.5
Owner and Address, if diffe		G. O. Pierce & PO Box 3675,		MO 65808			•	Construction D	)ate	c. 1860
Historic Name of	or Funct	tion resident	ce			Current Fu	nction	residence		-
Architectural Form/Style		Roof	Stories	Porches	Bldg Dim & Lot	Materia Foundat		Materials: Exterior Walls	M	aterials: Roof
massed square plan	hip w gable	/ through s	11⁄2	2 open	Bldg: 36' Lot: 110'	stone	v	vood cladding	aspl shin	
Ancillary Struct	ures	Construction Date(s)	Roof(s)	Bldg Dim	nensions	 erials: dation		aterials: rior Walls		terials: Roof
NONE										



**Description:** Facing west, this is a one and one-half story folk vemacular set on stone foundation with windowed gable front entry, and low pitched hipped roof with parallel ridge and cross through gables. Entry porch projects from plane, its roof supported with turned spindles and enclosed railings, and has formed concrete staircase. Front, straight sided bay windows are incorporated into floor plan, flat roofed with simple cornice, and pairs of vertical one over one lights. A second open porch sets back from facade twelve feet, and mimics the entry with turned spindle supports and enclosed railings. Building retains horizontal wood cladding, which has become rare in Ozark.

Significance: Constructed in last half of nineteenth century, this is a rare survivor of the Civil War era of Ozark history. Its age, integrity, and massing contribute to the historic fabric of Ozark.

### **Bibliographic Sources:**

Christian County Tax Assessor n.a. Christian County Tax Records. Christian County Courthouse, Ozark, Missouri.

McAlester, Virginia and Lee McAlester


1996 A Field Guide to American Houses. NY: Alfred A. Knopf, Inc.

#### Sizemore, Jean 1994

Ozark Vernacular Houses: A Study of Rural Homeplaces in the Arkansas Ozarks, 1830-1930. Fayetteville: University of Arkansas Press.



Building/Site Address	303-305 So	uth 2nd	Avenue	_			rcel No. o GS Locale	STORE 1 1 1 1 1 1 1 1 1 1 1 1 1 1 1 1 1 1 1	07.26.002. ok 184/49		Field	d No.	2-24.2		
Owner and Address, if diff	erent		iy and Le			ngfield,	MO 6580	9		Constru	ction D	ate	c. 1940		
Historic Name	or Function	resid	lence					Current I	unction	residenc	e				
Architectural Form/Style	Roof	Roof S				Porc	hes E		mensions ot Size		terials: ndation	Materi Exterior	100000000000000000000000000000000000000		aterials: Roof
Linear plan long facade	side gabl	side gable 1		1 ope			)' X 28' X 130'	conc	rete	wood fran asbestos		aspha	alt shingle		
Ancillary Structures	Constru Date		Roof	(s)	Bide			rials: dation		Materials: terior Walls	5		terials: Roof		
1. garage 2. garage	1948 1948		gable gable		10' X 20' 10' X 20'		concret			rame asbes rame asbes		asphalt asphalt	•		



Roll 8325/Exp 26

**Description:** Linear plan with long facade, facing west, this is a duplex with central entries covered by single porch. Porch has gabled front with scallop frieze, no railing, its extended roof supported by pairs of simple posts, made decorative with small wood pieces that form a zig-zag design between. Entrances are side by side beneath porch. Windows are two to each side and three over one single hung. Single bay garages are on either end and positioned to rear side, they are matching front gabled buildings. Single large flue located in center ridge.

**Significance:** This double house represents a modern housing development that became popular in the middle century. This building has sustained unusual integrity.

### **Bibliographic Sources:**

Christian County Tax Assessor

n.a. Christian County Tax Records. Christian County Courthouse, Ozark, Missouri.

Harris, Cyril M.

1998 American Architecture: An Illustrated Encyclopedia. NY: W. W. Norton & Company.



							 C	NAS	002	C	100
Building/Site Address	308 \$	South 2nd	Avenue	e		Parcel No. or USGS Locale	11.07.26.002.001. [Book 129/67]	007	Field	No.	2-1.7
Owner and Address, if dif	erent		Hedge Box 233	peth , Ozark M	D			Constru	uction D	)ate	c. 1900
Historic Name	or Fu	nction	residen	се			Current Functio	n reside	nce		
Architectural Form/Style		Roof	Stori	es Por	ches	Bldg Dimensi & Lot Size	Materials: Foundation	Materia Exterior			aterials: Roof
L-plan		ble front wing	1½	1 op	en	Bldg: 33' X 46' Lot: 144' X 380	concrete	wood clad	lding	asph shing	
Ancillary Structures		Constru Date		Roof(s)		Bldg Dimensions	Materials: Foundation	Materia Exterior	Sector Sector	ľ	Aaterials: Roof
NONE											



**Description:** Gable front and wing house, facing west, with open porch in ell. Gable broken pediment flares slightly at ends, as does the hip dormer. Porch roof is extended, supported by columns atop limestone masonry pilasters. Historic entry door has large oval window and transom. Windows are metal replacements.

Significance: This land was settled by the Hedgepeth family around 1900, the house built and is still owned by one of the original banking families in Ozark. Frank Hedgepeth established Ozark Bank in 1905-1906, one of three early home town banks operating during the turn of the century. The Ozark Bank is still a successful operation in Ozark and elsewhere in Christian County, and still owned and operated by the Hedgepeth family.

# **Bibliographic Sources:**

Christian County Tax Assessor	
n.a. Christian Cou	nty Tax Records. Christian County Courthouse, Ozark, Missouri.
Doss, Mary (Brown)	
1979 Ozark: Now 8	Then: History 1895-1965 Published by author, Ozark, Missouri.
McAlester, Virginia and Lee Mc	Alester
1996 A Field Guide	to American Houses. NY: Alfred A. Knopf, Inc.
Ozark Plat Map	
1912 Ozark, Count	y Seat of Christian County, as surveyed by City Engineer Hosea Paul.
Sizemore, Jean	
	ular Houses: A Study of Rural Homeplaces in the Arkansas Ozarks, 1830-1930. Fayetteville: Arkansas Press.
Williams, John Eutsler	
1988 By-Gone Day	s: Ozark in the Ozarks of Missouri. Published by author.



								_		CNA	SOOZ	-00	8
Bu	uilding/Site Address	305 N	orth 2nd	Avenue	е		Parcel No. or USGS Locale		3.003.025.001 10/74; 295/427	[8]	Field	No.	3-25.1
0	wner Address	, if dif	ferent	Tomo	thy a	nd Dana I	McCormick			Co	nstruction [	Date	1924
Н	listoric Name	or Fu	nction	reside	ence				Current Fi	unction	residence		
	Architectura Form/Style	M. D. B. B	Storie	es R	oof	Porche	s Bldg. Dime & Lot		Materials: Foundation		laterials: erior Walls		iterials: Roof
sq	uare massed p	olan	11/2	ga	ble	1 open	Bld.: 26' X Lot: 120' X		concrete bloo	k woo	d sheathing	asph shing	
	Ancillary Structures		Constr		R	loof(s)	Bld. Dimensions		Materials: oundation		terials: ior Walls		terials: Roof
1.	garage		1924		ga	ble	18' X 34'	con	crete	wood sl	heathing	aspha	It shingle





Roll 9697/Exp 33

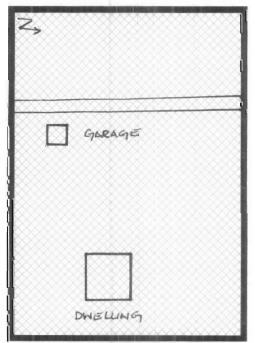
Description: Typical Craftsman features are side gabled roof with wide eave overhang, brackets, front gabled, partial porch with squared wood column supports grouped in threes at primary corners. Recent remodeling to porch includes some classic Craftsman features such as the square columns. Windows are six over one single hung throughout, and a fan shaped window present in porch gable. Enclosed porch on rear with gabled roof. Chimney in front roof slope. Garage is wood shingled sides, gable roof with exposed rafter ends. Gable end windows are square with two-over-two single hung panes. Original garage door has two sets of stationary three-over-three panes. Attached screened porch has earthen floor and outdoor fireplace/cooker.

Significance: Representative of the prolific building boom of the 1920s as seen throughout rural Missouri towns. Craftsman vernacular was very popular during the period between WWI and the Depression, and indicates Ozark's participation in the national trend in prosperity and building styles.

# **Bibliographic Sources:**

Christian County Tax Assessor

n.a. Christian County Tax Records. Christian County Courthouse, Ozark, Missouri.



Site Plan for Multiple Structures Not to Scale

Gordon-Van Tine Co.

1992 117 House Designs of the Twenties. Republication of Gordon-Van Tine Homes, 1923, NY: Dover Publications.

McAlester, Virginia and Lee McAlester

1996 A Field Guide to American Houses. NY: Alfred A. Knopf, Inc.

Sanborn Map

1930 Ozark, Christian County, Missouri, August 1930. New York: Sanborn Map Company.

Sears, Roebuck and Co.

1926 Small Houses of the Twenties: The Sears, Roebuck 1926 House Catelog, An Unabridged Reprint, 1991. NY: Dover Publications, Inc.





							CNAS	007	2-(	209
Building/Site Address	402 North 2nd A	venue		Parcel No. o USGS Loca		11.06.23.003. [Book: none li		Field	No.	3-38.8-1
Owner and Add	ress, if differen	t Micha	el and Edie	Groves			Constru	iction Da	ite	c. 1906
Historic Name o	or Function	esidence			Ci	urrent Functio	n residen	ce		
Architectural Form/Style	Roof	Stories	Porches	Bldg Dimens & Lot Siz		Materials: Foundatio			M	laterials: Roof
compound plan	gable front & wing	1	1 open	Bldg: 51' X 44 Lot: 98' X 89'		stone	wood fra asbestos		asph	alt shingle
Ancillary Structures	Construct Date(s		oof(s)	Bidg Dimensions		aterials: undation	Materia Exterior			Materials: Roof
NONE										



**Description:** Single story gable front and wing, facing west, with rear additions. Porch is grade level concrete slab, no roof cover. Entry is through enclosed box projected from ell, its roof extended and flared. Gable end window is a bay projected from elevation plane, added after construction but prior to 1914. Small utility room addition projects left rear wing gable.

Significance: This building is a contributes to the streetscape of one of the most intact streetscapes in historic Ozark.

### Roll 8408/Exp 34

#### **Bibliographic Sources:**

Christian County Tax Assessor

Christian County Tax Records. Christian County Courthouse, Ozark, Missouri.

### McAlester, Virginia and Lee McAlester

n.a.

1996 A Field Guide to American Houses. NY: Alfred A. Knopf, Inc.

#### Sanborn Map

- 1900 Ozark, Christian County, Missouri, July 1900. New York: Sanborn-Perris Map Company.
- 1906 Ozark, Christian County, Missouri, October 1906. New York: Sanborn Map Company.
- 1914 Ozark, Christian County, Missouri, October 1914. New York: Sanborn Map Company.
- 1930 Ozark, Christian County, Missouri, August 1930. New York: Sanborn Map Company.

#### Sizemore, Jean

1994 Ozark Ven

Ozark Vernacular Houses: A Study of Rural Homeplaces in the Arkansas Ozarks, 1830-1930. Fayetteville: University of Arkansas Press.

#### Williams, John Eutsler



Building/Site Address	403 N	lorth 2nd	l Avenue			arcel No. or ISGS Locale		23.003.039.0 236/727; 304		Field	No.	3-39.9-2
Owner and Add	ress, i	f differe	nt R	obyn Med	learis				Const	ruction	Date	c. 1914
Historic Nam	e or Fu	nction	resid	ence				Current	Function	resider	nce	
Architectural Form/Style	Stories Roof		of	Porches	Bidg Dime & Lot S		Materials: Foundation	Mater Exterio	NOT STATE OF COMPANY		iterials: Roof	
massed box ell plan				ramidal hip 1 op front gable		Bldg: 30' X Lot: 85' 170			woöd sh	eathing	asph shing	
Ancillary Struct	ures		ruction e(s)	Roof(s)	) Bidg	Dimensions		erials: ndation	Materia Exterior V			terials: Roof
1. garage		c. 1930	)	hip	12' X	18'	concrete	e	wood sheat	hing	aspha	It shingle



**Description:** This is a folk massed plan of wood frame with ridge view pyramidal hip roof but front gable and open porch in ell that extends beyond gable plane. It faces east. Porch roof is dropped and supported by round columns. Eyebrow dormer in front hip. Windows are one over one on facade and door has transom. Foundation is of decorative concrete block and stone. Rear utility addition spans width of original structure. Garage is single bay with hipped roof, and original wood doors, set to right rear of dwelling

Significance: This is a typical house style built throughout Ozark in the early twentieth century.



# **Bibliographic Sources:**

Christian County Tax Assessor

n.a. Christian County Tax Records. Christian County Courthouse, Ozark, Missouri.

McAlester, Virginia and Lee McAlester

1996 A Field Guide to American Houses. NY: Alfred A. Knopf, Inc.

Sanborn Map

- 1914 Ozark, Christian County, Missouri, October 1914. New York: Sanborn Map Company.
- 1930 Ozark, Christian County, Missouri, August 1930. New York: Sanborn Map Company.



Building/Site Address	404 No	orth 2nd A	venue			Parcel No. or USGS Locale	11.06.23.003.0 [Book 117/549		Field No	. 3-38.7
Owner and Addre	ess, if	different	Ch	arles & Ju	lie Wa	atson		Constru	ction Date	c. 1900
Historic Name or	Funct	tion re	sidence	)		Function re	sidence			
Architectural Form/Style	F	Roof	Storie	es Porc	hes	Bldg Dimensio & Lot Size	ns Materials Foundatio		terials: ior Walls	Materials: Roof
L-plan Folk Victorian	gabl & wi	e front ng	1½	1 ope	en	Bldg: 33' X 58' Lot: 80' X 240'	stone	wood	sheathing	asphalt shingle
Ancillary Structu	res	Constru Date(		Roof(s)	Bld	g Dimensions	Materials: Foundation	Mater		Materials: Roof





Description: Facing west, a one and one-half story gable front and wing with Folk Victorian features with cut away bay window in front gable and on the north eave end. Porch in ell has dropped roof supported by round wood columns. Two front entrances nearly abut in porch corner. Windows are one over one single hung. Roof has gable end returns. Building was remodeled in 1918 according to tax records, consisting of an addition and a large porch in rear ell.

Significance: Constructed around the turn of the 19th century, this is a typical expression of a southern dwelling built after the arrival of the railroad. Its style likely migrated from the southern geographic regions.

### **Bibliographic Sources:**

Christian County Tax Assessor Christian County Tax Records. Christian County Courthouse, Ozark, Missouri. n.a.

McAlester, Virginia and Lee McAlester

1996 A Field Guide to American Houses. NY: Alfred A. Knopf, Inc.

Sanborn Map

1906 Ozark, Christian County, Missouri, October 1906. New York: Sanborn Map Company.

Sizemore, Jean

1994 Ozark Vernacular Houses: A Study of Rural Homeplaces in the Arkansas Ozarks, 1830-1930. Fayetteville: University of Arkansas Press.



Building/Site Address	408 Nort	n 2nd Av	enue		Parcel No. USGS Loca	11.06.23.003.0 [Book 234/539;	38.005	Field	No.	3-38.5		
Owner and Address, if diff	erent		& Carmer ox 627, O				Constr	uction D	ate	c. 1930		
Historic Nan	ne or Functi	on r	esidence			Current Fund	tion resid	dence				
Architectural Form/Style	Roof	Stori	es Por	ches	Bldg Dimensi & Lot Size	Materials: Foundation	Materials: Exterior Walls					
massed plan bungalow	side gable	11⁄2	1 op	en	Bldg: 32' X 44' Lot: 25' X 240'	concrete block	wood sh	od sheathing		wood sheathing asphaleshingle		
Ancillary Constru Structures Date			Roof(s)	Bld	g Dimensions	 Materials: oundation	Materia Exterior V		Mi	aterials: Roof		
none												



Description: Simple side gabled bungalow, facing west. It has open porch with extended shed roof supported by square wood columns but no railing. Shed roof dormer has set of three windows with three over one lights. Windows in facade are similarly divided four over one, and the paneled door mimics the theme with four divided lights

Significance: The Bungalow, even this simplified, is uncommon in Ozark historic neighborhoods, illustrative of Ozark residents' resistance to modern or radical stylistic changes.

Roll 9553/Exp 10

# **Bibliographic Sources:**

Christian County Tax Assessor

Christian County Tax Records. Christian County Courthouse, Ozark, Missouri. n.a.

Dover Press, Inc.

1992 117 House Designs of the Twenties. Republication of Gordon-Van Tine Homes, 1923.

#### McAlester, Virginia and Lee McAlester


A Field Guide to American Houses. NY: Alfred A. Knopf, Inc. 1996

### Sanborn Map

Ozark, Christian County, Missouri, August 1930. New York: Sanborn Map Company. 1930



Building/Site Address	409 N	orth 2n	orth 2nd Avenue				Parcel No. or         11.06.23.003.039.00           USGS Locale         [Book 261/70; 38/51]						d No. 3-3	
Owner and Address, if diffe	erent	Elizabeth Forrester, et. al 1257 South Plaza, Springfield					MO 65804				Constr	uction I	Date	1899
Historic Name	or Fund	ction	reside	ence					Current Fund	ction	reside	ence		
Architectural Form/Style	R	oof	Stor	ries	Por	rches	Bldg Dimen: & Lot Siz		Materials: Foundation	E	Materials: Exterior Walls			
L-plan	gable and w		1½		1 op	en	Bldg: 23' X 4 Lot: 155' X 1		stone	w	wood cladding		od cladding asphalt shingle	
Ancillary Structures		onstru Date(		Roo	f(s)	Bidg I	Dimensions		aterials: undation		laterials erior Wa			terials: Roof
NONE														



**Description:** One and one-half story, facing east, with simplified Queen Anne features such as hexagonal porch plan (suggesting tower), stain glass border stationary upper pane in primary facade window, which is hooded, a textured gable end, and other filigree. Roof is hipped with cross through gables with returns. The ell porch has dropped shed roof and incorporated tower supported by turned spindle supports with lacy brackets and single board balustrade. Foundation is cut stone, and porch and entry stair are wood. Original paneled door has transom, and windows facing porch are one over one single hung.

Significance: Represents the most popular high style residential building in Ozark. It was built by a historically prominent Ozark family of George T. Breazeale, and his descendants reside in it today. Mr. Breazeale built and owned numerous buildings in Ozark during its early and prominent years, the end of the nineteenth century.

### **Bibliographic Sources:**

Christian County Tax Assessor n.d. Christian County Tax Records. Christian County Courthouse, Ozark, Missouri.

### McAlester, Virginia and Lee McAlester

1996 A Field Guide to American Houses. NY: Alfred A. Knopf, Inc.

#### Sanborn Map

1906	Ozark,	Christian County,	Missouri,	October 190	06. New	York:	Sanborn	Map	Company
------	--------	-------------------	-----------	-------------	---------	-------	---------	-----	---------

- 1914 Ozark, Christian County, Missouri, October 1914. New York: Sanborn Map Company.
- 1930 Ozark, Christian County, Missouri, August 1930. New York: Sanborn Map Company.

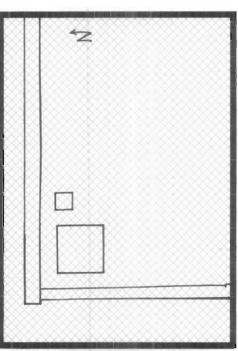
Sizemore, Jean

1994 Ozark Vernacular Houses: A Study of Rural Homeplaces in the Arkansas Ozarks, 1830-1930. Fayetteville: University of Arkansas Press.



								CNAS	5002	- 61
Building/Site Address 41	10 North 2nd Av	/enue		Parcel No. o USGS Local		11.06.23.003. [Book 160/512		Field N	lo.	3-38.4
Owner and Addre	ss, if different	Gary & E	Gary & Elizabeth Long				Construction		te	c. 1914
Historic Name o	r Function	residence				Current Fu	nction	residence		
Architectural Form/Style	Roof	Stories	Porches	Bldg Dimensi & Lot Size		Materials: Foundation		Materials: Exterior Walls		aterials: Roof
compound plan	gable front & wing	11/2	1 open	Bldg: 36' X 40' Lot: 60' X 270'		cut stone	wood	wood sheathing		alt shingle
Ancillary Structures	Construct Date(s			Bldg Dimensions		Materials: oundation	Materials: Exterior Walls		1	Materials: Roof
1. utility	c.1914	flat	shed	22' X 22'	cu	t stone	brick & ceramic tile		ta	r & gravel





Description:

One and one-half story L-plan facing west, with gable front and side, an ell porch with dropped roof, pediment gable at entry. Porch roof is supported by classical columns with no railing. Double entry doors with no transoms. Windows throughout both stories are one over one single hung. Significant additions made to the rear. Utility building is simple square plan of brick. Its original street opening, perhaps for a wagon or even automobile, is covered with shingle.

Site Plan for Multiple Structures Not to Scale

Significance: Typical preferred building style of the more prosperous in Ozark at the turn of the century.

### **Bibliographic Sources:**

Christian County Tax Assessor n.a. Christian County Tax Records. Christian County Courthouse, Ozark, Missouri.

### McAlester, Virginia and Lee McAlester

1996 A Field Guide to American Houses. NY: Alfred A. Knopf, Inc.

### Sanborn Map

1914 Ozark, Christian County, Missouri, October 1914. New York: Sanborn Map Company.

#### Sizemore, Jean 2994

Ozark Vernacular Houses: A Study of Rural Homeplaces in the Arkansas Ozarks, 1830-1930. Fayetteville: University of Arkansas Press.



						(	LNASO	- 50	015	
Building/Site Address 10	01 North 2n	d Street		Parcel No. USGS Loca		1.06.23.003. Book 125/293		Field I	No. 3-15.9	
Owner and Address, if differe	ent		n and Lisa La ny Lane, Oza				Constru	ction Date	e c. 1888	
Historic Name or	Function		n County Bar nd a sanatar	ik, various drug ium	C	urrent Funct	ion comerc	ial and res	idential	
Architectural Form/Style	Roof	Stor	ies Porch	Bldg Dimer & Lot S		Material: Foundation			Materials: Roof	
commercial, rectangular plan	falt	2	1 oper	Bldg: 35' X Lot: 35' X 1		stone	brick ma	sonry	bitumul & tar	
Ancillary Structures	Constr Date		Roof(s)	Bldg Dimensions		aterials: undation	Materia Exterior		Materials Roof	
NONE										



Roll 9543/Exp 11

Description: Two story brick masonry building with yellow brick facade constructed destroyed from fire, located on southwest corner of courthouse square. The facade is tied to the three adjoining buildings to the north. Two buildings are divided on first floor by stair to second floor apartments. Two storefronts are glass and metal casing with modern metal doors with side lights. Transoms on all three present but currently covered with awnings. Storefront windows are hooded with shake shingles. Corner building has corner entry. Windows in second story have cut stone lintels and sill. There are five rankings of one over one windows, the center slightly narrower than the two on either side. As described in the five buildings to the north, the decorative brick cornice is the same. This building retains a herring bone brick sidewalk. First story facade has metal pilasters, and a corner column at entrance. Tile capping present on all five buildings.

Significance: This building contributes to the historic commercial street scape, physically tied to the facades of the three large buildings to the north. It was the second location of the first bank in Christian County, established in 1886. It was the location of other businesses such as H. F. Davis Drug Store, Ozarks Drugs Co., and the Ozark Sanitarium occupied the second floor It is typical of commercial brick buildings of the early twentieth century and is significant in its representation of improving prosperity in Ozark and the southwest Missouri Ozarks regions.

### **Bibliographic Sources:**

Christian Count	y Tax Assessor
n.a.	Christian County Tax Records. Christian County Courthouse, Ozark, Missouri.
Collier, William	N
1946	Ozark and Vicinity in the Nineteenth Century. Published by the author, Ozark, Missouri.
Doss, Mary (Bro	nwn)
1979	Ozark: Now & Then: History 1895-1965. Published by author, Ozark, Missouri.
Sanborn Map	
1900	Ozark, Christian County, Missouri, July 1900. New York: Sanborn-Perris Map Company.
1906	Ozark, Christian County, Missouri, October 1906. New York: Sanborn Map Company.
1914	Ozark, Christian County, Missouri, October 1914. New York: Sanborn Map Company.


1930 Ozark, Christian County, Missouri, August 1930. New York: Sanborn Map Company. Vaughan, James R., J.J. Gideon, and W.H. Pollard

1893 A History of Christian County, Missouri. From an old manuscript prepared by James R. Vaughan, J.J. Gideon, and W.H. Pollard and read by the former at a Celebration at Ozark, Missouri, July 4th, 1876. Published by E.E. Patterson, Ozark Missouri.

Williams, John Eutsler



Building/Site Address			surance 2nd Street			Parcel No. or         11.06.23.003.015.008           USGS Locale         [Book 175/506; 201/666]				6;160/261]		
Owner and Address, if diff	Corey J 820 Bro			on NJ 07013-2	501		Construct	ion Date	1880-1909			
Historic Name	or Fu	nction	comme	rcial an	d reside	ential	Cu	rrent Functio	on commerc	ial and res	sidential	
Architectural Form/Style		Roof	Sto	ries	Porche	s Bldg Dime & Lot S		Materials Foundatio		terials: Material rior Walls Roof		
commercial, rectangle plan	fla	t	2		1 entry	Bldg: 51' X Lot: 70' X 1		stone	brick mase	onry b	itumul & tar	
Ancillary Structures		Construction Date(s)				Bldg Dimensions		iterials: Indation	Material Exterior W	There is	Materials: Roof	
NONE												



**Description:** Two story brick commercial building, rectilinear in plan, located on west side of courthouse square. Storefront is historic with historic door, although stair entry has modern door. Second story accessed by facade entry stair. This stair also serves the adjacent building to the right. Second story has three windows, modern replacements with eight over eight divided lights. Lintels and sill are cut limestone. Brick facade and comice tie this building to the one adjacent on the left and to the next two buildings to the right. This approach was the result of catastrophic fire which destroyed the facades of all four buildings in 1909.

Significance: This building contributes to the commercial storefront street scape of the downtown square. It is typical of commercial brick buildings of the early twentieth century and is significant in its representation of improving prosperity in Ozark and southwest Missouri Ozarks.

### **Bibliographic Sources:**

Christian County Centennial, Inc.

1959 Christian County: Its First 100 Years. Written and published by Christian County Centennial Committee, Ozark, Missouri.

Christian County Tax Assessor

n.a. Christian County Tax Records. Christian County Courthouse, Ozark, Missouri.

Doss, Mary (Brown)

1979 Ozark: Now & Then: History 1895-1965. Published by author, Ozark, Missouri.

Sanborn Map

1900 Ozark, Christian County, Missouri, July 1900. New York: Sanborn-Perris Map Company.

1906 Ozark, Christian County, Missouri, October 1906. New York: Sanborn Map Company.


1914 Ozark, Christian County, Missouri, October 1914. New York: Sanborn Map Company.

1930 Ozark, Christian County, Missouri, August 1930. New York: Sanborn Map Company.

Williams, John Eutsler



Building/Site Address	107 1	North 2n	d Street			1000000	rcel No. or SGS Locale		23.003.015 175/506;20		160/261]	Field	No.	3-15.8
Owner and Address, if diffe	rent				. Schne ad Stre		ifton NJ 0701	13-250	1	C	onstructio	n Date	c. 1	880-1914
Historic Name of				ercial/o	office			Cu	rrent Functi	on	commercia	al/office		
Architectural Form/Style		Roof	Sto	ries	ries Porches I		Bldg Dimens & Lot Siz		Materials Foundatio		Material Exterior W	Contra de la		aterials: Roof
commercial, rectangle plan	ercial, flat		2		2 oper	ו	Bldg: 51' X 74 Lot: 70' X 134		stone		brick maso	nry	bitum	ul & tar
Ancillary Structures		Constru Date		Roo	of(s)	Di	Bldg mensions		terials: indation	E	Materials Exterior Wa	Same and State	1	Materials: Roof
NONE														



**Description:** Yellow brick commercial building, rectilinear plan, located on courthouse square on west side Second story accessed by single stair at left of storefront. Modern commercial door and tinted glass make up current storefront. Second story has suffered from siding which obscures the middle window. A continuous yellow brick facade and cornice ties this building to the two to the left, and the larger building on the right. This approach was the result of catastrophic fire in teens which destroyed the facades of all four buildings.

**Significance:** This building supports the west side commercial street scape, and is typical of early nineteenth century downtown commercial building. It represents the commercial viability of Ozark during this prosperous era in southwest Missouri.

#### **Bibliographic Sources:**

Christian County Tax Assessor n.a. Christian County Tax Records Christian County Courthouse, Ozark, Missouri.

Doss, Mary (Brown)

1979 Ozark: Now & Then: History 1895-1965. Published by author, Ozark, Missouri,

Sanborn Map

Ozark, Christian County, Missouri, July 1900. New York: Sanborn-Perris Map Company.
 Ozark, Christian County, Missouri, October 1906. New York: Sanborn Map Company.
 Ozark, Christian County, Missouri, October 1914. New York: Sanborn Map Company.

1930 Ozark, Christian County, Missouri, August 1930. New York: Sanborn Map Company.



Building/Site Address	Westside 109 North					Parcel No. USGS Loca		11.06.23.003. [Book 160/261		Field	No.	3-15.7
Owner and Address, if diff	erent			an and I .my Lan					Constru	ction Date	e	1880-1910
Historic Name	or Functio	n hard	lware, ha	arness s	hop		C	urrent Functio	n furnitu	ire store	-	
Architectural Form/Style	Roof	St	ories	ries Porches I		Bldg Dimens & Lot Siz		Materials: Foundatio		erials: or Walls	1	Aaterials: Roof
commercial, rectangle plan	ommercial, flat 2			2 ope	n	Bldg: 56' X 74 Lot: 61.5' X 1		concrete	brick m	asonry	bitu	mul & tar
Ancillary Structures		struction ate(s)	n Ro	of(s)	D	Bidg imensions		aterials: undation	Mate Exterio			Materials Roof
NONE												



Roll 9543/Exp 15

## **Bibliographic Sources:**

Christian County Tax Assessor

n.a. Christian County Tax Records. Christian County Courthouse, Ozark, Missouri.

Collier, William N.

1946 Ozark and Vicinity in the Nineteenth Century. Published by the author, Ozark, Missouri.

Doss, Mary (Brown)

1979 Ozark: Now & Then: History 1895-1965. Published by author, Ozark, Missouri.

#### Sanborn Map

1900 Ozark, Christian County, Missouri, July 1900. New York: Sanborn-Perris Map Company.

- 1906 Ozark, Christian County, Missouri, October 1906. New York: Sanborn Map Company.
- 1914 Ozark, Christian County, Missouri, October 1914. New York: Sanborn Map Company.

1930 Ozark, Christian County, Missouri, August 1930. New York: Sanborn Map Company.

#### Williams, John Eutsler

1988 By-Gone Days: Ozark in the Ozarks of Missouri. Published by author.

**Description:** Large, two story yellow brick with original store front of large plate glass panels, and single pane doors in two entrances. Currently, a metal awning covers full length. It is currently fully open upstairs and down, used as furniture store and warehouse. The six seonde story windows are modernreplacements, of identical size and detail with cut limestone lintels and sills. Brick cornice is decorative with dentil stepping. Steel fascia includes decorative florets that are painted contrasting color to distinguish.

Significance: Facade built onto 1880 walls shortly after turn of 20th century, when fire ravaged west side of square of all its wood structures. It served as hardware store and repository in 1914, equipped with large freight elevator, one of only two in Ozark. This is a large scale commercial building typical of early 1900 downtown commercial architecture. It makes a significant contribution to the courthouse square commercial street scape.



Building/Site Address	Fessenden E 115 North 2n	0			Parcel No. USGS Loca		11.06.23.003 [Book 168/12]		Field	No.	3-15.5
Owner and Ad	dress, if differ	ent R	oyce Fesser	nden	116 North 3rd	Street	, Ozark MO	Constru	ction Dat	te	c. 1914
Historic Name	or Function	Central	Hotel (seco	nd loc	ation)	Cu	urrent Functi	on comme	rcial		
Architectura Form/Style			ries Poro	hes	Bldg Dimens & Lot Siz		Materials Foundatio			N	aterials: Roof
commercial			none	Ē	Bldg: 48' X 7 Lot: 48' X 13		stone	brick ma w/metal	-	bitun	nul & tar
Ancillary Structures	Constr Date		Roof(s)	D	Bidg imensions		aterials: undation	Materia Exterior			Materials Roof
NONE											



Two story brick commercial structure located on Description: west block of courthouse square, constructed as two 30-feet wide units with central stair. First story facade and storefront currently concealed beneath siding, along with an inappropriate wood shake awning. The second story has a metal sheathing of faux stone faced concrete block. The original central doorway on first story is intact, but modern fenestration pattern has no historical integrity. Beneath the fibre board sheathing is the original storefront and entrance to stairway to second floor. This stairway entrance is the one used now to gain access to the building from 2nd Street. The first floor is divided by cross walls, but the second story is single room. The entire building is used as computer monitor repair and associated offices. The remodeling on interior consists of an inner shell of wall units, whereby the original second story windows are not visible from the interior but are unchanged from the street. This creates the appearance from the street that second floor is boarded up and abandoned. All inappropriate alterations to first story facade are reversible. according to the owner, for the storefront was not destroyed.

Significance: This structure was constructed between 1900 and 1914, according to Sanborn Maps. It replaced two small wood, single story buildings present in 1900. It served as a harness shop on one side, and saloon on the other until the Central Hotel relocated there by 1930, after that original downtown structure burned. Its massing is typical of early 20th century commercial building, and it contributes a large portion of the commercial street scape of the west side courthouse square.

#### **Bibliographic Sources:**

Christian County Centennial, Inc.

1959 Christian County: Its First 100 Years: Written and ublished by Christian County Centennial Committee, Ozark, Missouri.

Christian County Tax Assessor

n.a. Christian County Tax Records. Christian County Courthouse, Ozark, Missouri.

Doss, Mary (Brown)

1979 Ozark: Now & Then: History 1895-1965. Published by author, Ozark, Missouri.


Sanborn Map

1914 Ozark, Christian County, Missouri, October 1914. New York: Sanborn Map Company.

1930 Ozark, Christian County, Missouri, August 1930. New York: Sanborn Map Company.

#### Williams, John Eutsler

1988 By-Gone Days: Ozark in the Ozarks of Missouri. Published by author.





							Ċ	VASCO	6-0	000
Building/Site Address	Todd Su 117 Nor	veying h 2nd St	reet			Parcel No. or JSGS Locale		003.015.006 e listed]	Field N	<b>lo.</b> 3-15.6
Ownerand Address, if diff	erent		Pearl I 1139 E		versity, Sprin	gfield MO 65	807	Construc	tion Date:	1880-1914
Historic Name	me or Function drugs, retail					с	urrent Functi	on office, n	esidential	
Architectural Form/Style	Ro	of	Stories	Porch		Dimensions Lot Size	Materials Foundatio	-		Materials: Roof
commercial	flat		2	1 oper		23' X 80' 4' X 134'	concrete	brick ma metal	sonry,	bitumul & tar
Ancillary Structures		nstructio Date(s)			Bldg Dimensio		aterials: undation	Materia Exterior		Materials: Roof
NONE										



**Description:** Located on west side of courthouse square, this twostory brick building has the same cornice and dentils as the building to the north, and even has the same metal sheath covering the second story facade. It is 30 feet wide, the same width as each of two units in building to north. Building abuts one adjacent to left (south), there is true dividing wall to the right (north). The original store front is intact and consists of metal windows with transoms--transoms now covered with wood, the original door has single pane glazing. Stairway to second floor is divided on facade by metal column. Second story is used as residence. It has four identical windows across facade, which are modern metal one over one. Entire facade, all materials, is painted a monochromatic tan making it appear flat and somewhat degraded.

1 . .....

Significance: This building is typical of early twentieth century commercial downtown buildings. Its facade is younger than the walls, which were built in 1880, due to a fire. It contributes to the massing and historic detailing of the west side street scape on the courthouse square.

## Bibliographic Sources.

Christian County Tax Assessor n.a. Christian County Tax Records. Christian County Courthouse, Ozark, Missouri.

Doss, Mary (Brown)

1979 Ozark: Now & Then: History 1895-1965. Published by author, Ozark, Missouri.

Sanborn Map

- 1900 Ozark, Christian County, Missouri, July 1900. New York: Sanborn-Perris Map Company,
- 1906 Ozark, Christian County, Missouri, October 1906. New York: Sanborn Map Company.
- 1914 Ozark, Christian County, Missouri, October 1914. New York: Sanborn Map Company.
- 1930 Ozark, Christian County, Missouri, August 1930. New York: Sanborn Map Company.

#### Williams, John Eutsler

1988 By-Gone Days: Ozark in the Ozarks of Missouri. Published by author.



									C	NASO	1- 50	021
Building/Site Address			vers and G nd Street	Gifts			Parcel No. USGS Loc		11.06.23.003 [Book 105/17		Field	No. 3-15.1
Owner and Address, if diff	erent		John and Springfie				200 East Suns	hine, s	Suite 204,	Construc	tion Date	e c. 1959
Historic Name	Historic Name or Functio		Hazel's	Flow	ers			C	urrent Function	on retail		
Architectural Form/Style		Roof	Stories		Porch	nes	Bidg Dimens & Lot Siz		Materials Foundatio	-		Materials: Roof
commercial			1		none		Bldg: 25' X 6 Lot: 25' X 70'		concrete	concrete stucco	block	bitumul & grave
Ancillary Structures			ruction æ(s)	Ro	of(s)	Di	Bldg mensions		aterials: undation	Materia Exterior		Materials: Roof
NONE												



**Description:** Single story commercial structure of concrete block with stucco exterior. Storefront window of metal frame has frosted transom lights, and entrance door is divided glass with transom.

**Significance:** Building is not historic, but its size and appearance are visually compatable to the histroci commercial street scape of the square.

## **Bibliographic Sources:**

Christian County Tax Assessor

n.a. Christian County Tax Records. Christian County Courthouse, Ozark, Missouri.



								C	N	ASO	50	02	2
Building/Site Address 2	09 North 2n	d Street	t			Parcel M USGS L		11.06.23.00 [Record Bo			Field N	lo.	3-16.2
Owner and Addre	ess, if differ	ent	Chlorene	Hedge	peth P	O Box 233,	Ozark N	10		Constru	ction Date		c. 1928
Historic Name or	Function	autom	nobile gai	rage			Cur	rent Functio	n	automot	oile garage	)	
Architectural Form/Style	Roof	SI	tories	Porch	nes	Bldg Dime & Lot S		Material Foundati			erials: or Walls	N	laterials: Roof
commercial, rectangular plan	flat	1		NONE		Bldg: 72' X Lot: 75' X 1:		concrete		brick m	asonry	tar	& gravel
Ancillary Structures	Constr Date		Root	f(s)		Bldg ensions		erials: idation		Materia Exterior V		1	Naterials: Roof
NONE													



Description: One story brick masonry structure, facing east, origiannly with three store fronts, now concealed beneath by solid door panels. Modern garage door replaced original garage doors. Building is a large single story industrial or warehouse design, its facade on 2nd Street, and its rear entrance on 3rd Street. Windows and another display window along north side are filled in with wood panels. Building is massive, serving historically as an auto sales and repair facility. Sales rooms were on the front, auto entrance on the rear. Masonry is decorative with the use of two colors, a brownish red occurring primarily on lower portions, light red on upper levels where the darker brick used in simple line designs. Facade roofline is parapeted.

Significance: This is a common commercial/warehousel style building, typical of the early buildings constructued specifically for automobile sales and service operations that became important druing the 1920s and 1903s. The building is representative of pre-WWII building in Ozark, its massing and brick construction contributing to the extant downtown commercial district street scapes.

## **Bibliographic Sources:**

Christian County Tax Assessor

n.a. Christian County Tax Records. Christian County Courthouse, Ozark, Missouri.

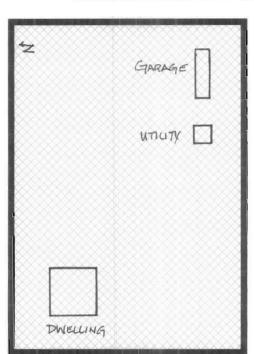
#### Sanborn Map

- 1900 Ozark, Christian County, Missouri, July 1900. New York: Sanborn-Perris Map Company.
- 1906 Ozark, Christian County, Missouri, October 1906. New York: Sanborn Map Company.
- 1914 Ozark, Christian County, Missouri, October 1914. New York: Sanborn Map Company.
- 1930 Ozark, Christian County, Missouri, August 1930. New York: Sanborn Map Company.



Building/Site Address 3	04 North 2	nd Stree	t		Parcel No USGS Lo		11.06.23 [no bool			Fie	ld No.	3-18.1
Owner and Addre	ess, if diff	erent	Bla	anche Berberia	а				Cons	struction	Date	1940
Historic Name o	r Functio	n resid	dence	e			Curr	ent Fu	Inction	residen	ice	
Architectural Form/Style			oof	Porches	Bldg. Dimens & Lot Siz		Materia Foundat			erials: or Walls	1	Materials: Roof
4-unit box plan	and the second s		oss bled	1 closed entry	Bldg.: 30' X 34 Lot: 130' X 64		stone		wood frar	me, stucc		sphalt hingle
Ancillary Structu	cillary Structures Construction Date(s)		on	Roof(s)	Bldg. Dimensions		terials: Indation	E	Material xterior W			iterials: Roof
1. Garage 2. Utility	19- 19-			gable gable	13' X 25' 7' X 12'	stone			d frame, s d frame, s			lt shingle It shingle





**Description:** Facing west, building is a simple massed box with side gable, small front gable on right end, and closed entry with an extended roof. Front gable and closed entry are on same plane. There is little eave overhang. Windows are multi-paned and single hung; pair in the gable end are six over six, single on eave portion of facade is four over four. Door is modern louvered

glazed, and is protected with metal awning. Porch is open concrete platform. Chimney located on ridge. There is full basement. Utility and garage are contemporaneous with house and mimic its exterior stucco treatment. Outdoor fireplace cooker located in back yard along north edge.

Significance: Representative of pre-war, late depression era building in Ozark, utilizing small and simple design withd a minimum of materials.

Bibliographic Sources:

Christian County Tax Assessor n.a. Christian Cour

Christian County Tax Records. Christian County Courthouse, Ozark, Missouri.

McAlester, Virginia and Lee McAlester

1996 A Field Guide to American Houses. NY: Alfred A. Knopf, Inc.


Site Plan for Multiple Structures Not to Scale



Garage

Roll 9544/Exp 15





Building/Site Address	207 South 2r	nd Stree	et		Parcel No. o USGS Loca		11.06.23.003.013 [Book 273/277; 30	STREET, STREET	Field	No.	3-13.2
Owner and Ad	dress, if diffe	ent	Roger E	Bennett a	and Timothy Jean			Construc	tion Dat	te	c. 1940
Historic Name			ence			Cu	urrent Function	residenc	e		
Architectural Form/Style	Roof	St	tories Porches		es Bldg Dimens & Lot Siz		Materials: Foundation	Materi Exterior		M	aterials: Roof
Rectangle plan	side gable	13/	/2	1 entry	Bldg: 40' X 24 Lot: 75' X 80'	,	concrete	frame w/ asbestos	siding	asph	alt shingle
Ancillary Structures	Constr		Ro	of(s)	Bldg Dimensions		Materials: Foundation		rials: r Walls		Materials: Roof
NONE											



**Description:** One and one-half story side gabled rectangle plan, facing east. Tudor elements are seen in the narrow eave overhang, the multiple facade gables present in projection on facade, and the entry porch that has a steep pediment in roof line. To the right of the entrance is a tall chimney with sporadically placed white stones incorporated into brick masonry. Windows are all six over six single hung, with a large fixed window on right with multiple divided lights. Door is wood with six divided lights mimicking windows.

Significance: Typical simplified Tudor style popular in the Ozarks region, as throughout the Midwest, just before the WWII and immediately after its end.



#### **Bibliographic Sources:**

Christian County Tax Assessor

n.a. Christian County Tax Records. Christian County Courthouse, Ozark, Missouri.

Harris, Cyril M.

1998 American Architecture: An Illustrated Encyclopedia. NY: W. W. Norton & Company.

#### McAlester, Virginia and Lee McAlester

1996 A Field Guide to American Houses. NY: Alfred A. Knopf, Inc.

#### Walker, Lester

1997 American Shelter. Woodstock, NY: The Overlook Press.



Building/Site Address	106 South	3rd Avenue	e	Parcel N USGS L		11.06.23.003 [Book 168/60		Field No.	. 3-34.3
Owner and Address, if diffe	erent		ok Land Co. 386, Ozark Mo	D			Construct	ion Date	c. 1948
Historic Name	or Function	resider	nce		Cu	rrent Function	residence		
Architectural Form/Style	Roof	Stor	ries Porch	es Bldg Dimensi & Lot Size		Materials: Foundation	Materia Exterior V	Section of the sectio	Materials: Roof
Rectangle massed plan	side gab	led 1	2 oper	Bldg: 30' X 26 Lot: 730' X 93		concrete block	wood frame w/asbestos		sphalt shingle
Ancillary Structures		truction ate(s)	Roof(s)	Bldg Dimensions		Materials: oundation	Materia Exterior		Materials: Roof
NONE									



Roll 8409/Exp 13

**Bibliographic Sources:** 

Christian County Tax Assessor

Christian County Tax Records. Christian County Courthouse, Ozark, Missouri. n.a.

McAlester, Virginia and Lee McAlester

1996 A Field Guide to American Houses. NY: Alfred A. Knopf, Inc.

Sizemore, Jean 1994

Ozark Vernacular Houses: A Study of Rural Homeplaces in the Arkansas Ozarks, 1830-1930. Fayetteville: University of Arkansas Press.

Description: Single story side gabled, facing west, with prominent gabled porch roof extended from principle roof. This is supported by wood pier posts and a modest modern iron pipe rail. Building is on corner lot, so right elevation side porch is visible from street. It has dropped gabled roof supported by two wood piers, with no railing. Windows are one over one single hung, but the primary window to the left of entrance is a large fixed pane flanked by narrow one over one single hung windows. Door is a modern replacement wood. Chimney in center on rear slope.

Significance: The structure is younger than its neighbors, it contributes to the historic streetscape through its comparable massing and style.



Building/Site Address	205 South	3rd Avenue	е		Parcel No. USGS Loca	20022000	11.06.23.003.03 [Book 194/547; 2		Field	No.	3-31.5
Owner and Address, if diff	ferent	Sharon R PO Box 9		rk MO				Construc	tion Dat	te	c. 1858
Historic Name	or Function	resider	nce			C	urrent Function	residenc	e		
Architectural Form/Style	Roof	Sto	ories	Porches	Bidg Dimensi & Lot Size		Materials: Foundation	Materi Exterior			aterials: Roof
Hall and parlor	side gab	led 1		1 open	Bldg: 38' X 12 Lot: 63' X 110		stone	asbestos	siding	aspha	alt shingle
Ancillary Structures		truction ate(s)	Root		Bldg Dimensions		Materials: Foundation		rials: or Walls	1	Aaterials: Roof
NONE											



Description: Rectangle plan with long facade, or hall and parlor, with side gables and rear additions. Facing east, the porch has dropped shed roof supported by spindle columns, no railing. Windows are one over one metal replacements, as is door. Asbestos siding added in 1950.

Significance: Typical example of hall and parlor plan, common to the southern states in late 19th century.

Roll 8409/Exp 26

#### **Bibliographic Sources:**

Christian County Centennial, Inc.

1959 Christian County: Its First 100 Years. Written and published by Christian County Centennial Committee, Ozark, Missouri.

#### Christian County Tax Assessor

Christian County Tax Records. Christian County Courthouse, Ozark, Missouri. n.a.

#### Collier, William N.

1946 Ozark and Vicinity in the Nineteenth Century. Published by the author, Ozark, Missouri.

#### McAlester, Virginia and Lee McAlester

1996 A Field Guide to American Houses. NY: Alfred A. Knopf, Inc.

Sizemore, Jean

1994

Ozark Vernacular Houses: A Study of Rural Homeplaces in the Arkansas Ozarks, 1830-1930. Fayetteville: University of Arkansas Press.



Building/Site Address	306 N	lorth 3rd	d Street		_		Parcel N USGS L		11.06.23.0 [Book: 219			No.	3-39.7
Owner and Address, if diff	erent		Patrick 4038 Be			ad, Re	ed Springs N	O 65	737	Con	struction Da	ate	c. 1930
Historic Name	listoric Name or Function		comme	rcial				Cu	rrent Function	on com	mercial		
Architectural Form/Style		Roof	Roof Stori		Porch	nes	Bidg Dimens & Lot Siz	all sector s	Materials Foundatio		aterials: rior Walls	M	aterials: Roof
automobile commercial	utomobile flat		1		entry		Bldg: 57' X 2 Lot: 105' X 6		concrete	frame	e w/stucco	bitum	ul & tar
Ancillary Structures		Constr Date		Ro	of(s)	Din	Bidg	0.000	terials: ndation		terials: ior Walls		Materials Roof
NONE													



**Description:** Single story stucco, facing west, with two bay garage at left, storefront office on right. Office has two fixed large storefront windows on either side of entrance. Two door entrance is wood with full glass, transom lights above. These are each at an angle within entry porch, fashioned so that the right door leads to office and the left leads to garage area. A rock and wall with concrete mortar retains embankment behind building. Steps are included that lead from the right of the building to the top of walled embankment.

Significance: This is a typical commercial building of the time period and 3rd Street location. Numerous commercial structures of frame and stucco exterior, constructed in the 1930s-1940s, are located within this four block area.

### **Bibliographic Sources:**

Christian County Tax Assessor

n.a. Christian County Tax Records. Christian County Courthouse, Ozark, Missouri.

Harris, Cyril M.

1998 American Architecture: An Illustrated Encyclopedia. NY: W. W. Norton & Company.

#### Jester, Thomas C., editor


1995 Twentieth-Century Building Materials: History and Conservation. McGraw-Hill Companies.

#### Sanborn Map

1930 Ozark, Christian County, Missouri, August 1930. New York: Sanborn Map Company.



Building/Site Address	401 North	3rd Stree	t		Parcel USGS L	 11.06.23.003 [Book 138/3]		Field	No.	3-3.14
Owner and Address, if diff	erent		Campbell F 5 North Rive	~	d, Ozark MO		Con	struction	Date	c. 1914
Historic Name	or Functio	n resid	dence			Current Fund	tion re	sidence		
	Architectural Stor Form/Style		Roof	Porches	Bldg Dimer & Lot S	Materials: Foundation		erials: or Walls		terials: Roof
Gable front & w	and the second se		gable	1 open	Bldg: 28' X Lot: 135' X	concrete block	wood o	adding	asph shing	
Ancillary Structures		nstruction Date(s)	n Roof(s)	Bidg D	imensions	terials: ndation	Materia Exterior			erials: oof
NONE										



**Description:** Single story gable front and wing plan with porch in ell, its roof dropped, facing east. Two entry doors located in wing and principle box, open porch with spindle supports, no railing or balustrade. Its position along the current business throughway places it in a precarious circumstance, surrounded by modern commercial development. Windows are one over one, single hung with metal storms. Original wood paneled doors with transoms are protected with metal storm doors. Chimney on slope.

Significance: Typical of residential neighborhood development during era of the turn of (nineteenth) century in Ozark. It is located in Snider's Addition, which was laid out and so-named in 1900, but not developed until a decade later.

### **Bibliographic Sources:**

Christian County	Tax Assessor
n.a.	Christian County Tax Records. Christian County Courthouse, Ozark, Missouri.
McAlester, Virgir	nia and Lee McAlester
1996	A Field Guide to American Houses. NY: Alfred A. Knopf, Inc.
Ozark Plat 1900 1911	Plat of Ozark, Christian County, Missouri. Hosea Paul, Surveyor. Plat of Ozark, Christian County, Missouri. Hosea Paul, Surveyor.
Sanborn Map 1914	Ozark, Christian County, Missouri, October 1914. New York: Sanborn Map Company.
Sizemore, Jean	Ozark Vemacular Houses: A Study of Rural Homeplaces in the Arkansas Ozarks, 1830-1930. Fayetteville: University
1994	of Arkansas Press.



Building/Site Address 403	North 3r	d Street			Parcel No. or USGS Locale		11.06.23.003.00 [Book 186/449]			d No. 3-3.1	
Owner and Address, if different		Dalcie R 608 Nor		enue, Oza	irk MO			Construction	Date	c. 1914	
Historic Name or Fu	nction	residenc	e				Current Funct	tion reside	ence		
Architectural Form/Style	Storie	s R	oof	Porches	Bidg Dimens & Lot Siz		Materials: Foundation	Materia Exterior		Materials: Roof	
Gable front & wing	1	gab	led	l open	Bldg: 28' X 36 Lot: 80' X 140		concrete block			asphalt shingle	
		truction ate(s)	Roof(s	) Bidg	Dimensions	Dimensions M Fo		Materials: Exterior Walls		Materials: Roof	
NONE											



**Description:** Single story gable front and wing with porch in ell, its roof dropped, facing east. It is the same plan, with only slight variations, as the building 3-3.14 located immediately south. They were likely built contemporaneously. It has a single entry into gable unit, the porch is simple poured concrete slab, roof supported by wood columns on concrete pilasters. Windows are one over one single hung. Original wood cladding is covered with asbestos siding.

Significance: Typical of residential neighborhood development during era of the turn of the nineteenth century in Ozark. Located within Snider's Addition which was laid out and so-named in 1900, developed after circa 1910.

**Bibliographic Sources:** 

Christian County Tax Assessor

n.a. Christian County Tax Records. Christian County Courthouse, Ozark, Missouri,

#### McAlester, Virginia and Lee McAlester

1996 A Fleld Guide to American Houses. NY: Alfred A. Knopf, Inc.

Sizemore, Jean 1994

Ozark Vernacular Houses: A Study of Rural Homeplaces in the Arkansas Ozarks, 1830-1930. Fayetteville: University of Arkansas Press.



						(	CNAS	5002-	-0:	30	
Building/Site Address 404	North 3rd S	Street			Parcel No. USGS Loca	11.06.23.003. [Book 162/580		CONCRETE AND A REPORT OF A REPORT OF		3-39.6	
Owner and Address, if different			Ann Hanks zark Mo	S			Con	struction [	Date	c.1940s	
Historic Name or Fur	nction C	ommerc	cial			Current Fu	Inction	professio	nal off	ices	
Architectural Form/Style	Roof	Stori	ies Por	ches	Bidg Dimensi & Lot Size	 Materials: Foundation		Exterior Walls wood frame w/ stucco		laterials: Roof	
square plan	flat	1	none	)	Bldg: 30' X 36' Lot: 53' X 79'	concrete				ar & gravel	
Ancillary Structures	Constru Date		Roof(s)	Bidg	Dimensions	laterials: oundation				aterials: Roof	
NONE											



Description: Simple box of frame construction, flat roof, and stucco exterior. Fixed windows on facade have four side lights flanking single center pane. Remodeled with a modern commercial glass door, and metal mansard overhang or awning.

Significance: Contributes to the 3rd Street commercial district in that the simple stucco building was a popular style for commercial buildings in the late 1940s, and it is one of at least six simple stucco structures within a two block strip of 3rd Street.

#### **Bibliographic Sources:**

Christian County Tax Assessor

n.a. Christian County Tax Records. Christian County Courthouse, Ozark, Missouri.

## Jester, Thomas C., editor

1995 Twentieth-Century Building Materials: History and Conservation. McGraw-Hill Companies.



									CNAS	5002-	031
Building/Site Address	411 No	orth 3rd	Street			Parcel No. or USGS Locale	11.06.23 [Book 2	3.003.003. 10/426]	020	Field No.	
Owner and Address, if	differer			nne Vanvig Quail Run		d, Ozark Mo			Constru	action Date	e c.1930
Historic Name	or Funct	tion	residence	9				Curren	t Function	commer	cial/offices
Architectural Form/Style	Ro	of	Storie	s Porch	nes	Bldg Dimensions & Lot Size		terials: ndation	Material Exterior W		Materials: Roof
compound/rect angle plan	hip w/o gable	cross	1	2 oper	n	Bldg: 32' X 62' Lot: 66' X 200'	concr	ete block	wood sheath	ning as	sphalt shingle
Ancillary Struct	Ilary Structures Construction Date(s)		Roof(s)	Bld	lg Dimensions	Mater Found		Materials Exterior Wa		Materials: Roof	
NONE											



Roll 9698/Exp 28

**Description:** Single story, facing east, with folk Queen Anne styling of projecting octagonal unit mimicking or suggesting a tower, asymmetrical facade. The primary roof is hipped with a lowered side gable at rear; brick chimney located in roof ridge, and a porch in ell. Small entry porch located on opposing side of facade. Primary porch has dropped roof and Queen Anne detailings of balustrade, spindle work supports and lacy brackets. Windows are all one over one single hung. There are no fewer than three entries located on primary porch, and another at secondary entry (opposite primary) have modern replacement doors.

Significance: Represents the of continuance of a popular building type from previous decades, indicating the intense conservatism and slowness to change so typical of such rural towns in the Ozarks.

## Bibliographic Sources:

Christian County Tax Assessor

n.a. Christian County Tax Records. Christian County Courthouse, Ozark, Missouri.

#### Gordon-Van Tine Company

1992 117 House Designs of the Twenties. Republication of Gordon-Van Tine Homes, 1923. NY: Dover Press, Inc.

## McAlester, Virginia and Lee McAlester

1996 A Field Guide to American Houses. NY: Alfred A. Knopf, Inc.

## Sanborn Map

1930 Ozark, Christian County, Missouri, August 1930. New York: Sanborn Map Company.

#### Sizemore, Jean

1994 Ozark Vernacular Houses: A Study of Rural Homeplaces in the Arkansas Ozarks, 1830-1930. Fayetteville: University of Arkansas Press.



Building/Site Address		s Home and Stree				Parcel No. or USGS Locale		06.23.003.039 ok 158/153]	9.004	Field N	<b>lo.</b> 3-39.4
Owner and Address, if different Billy J. & Ruth Ann Han po box 163, Ozark MO								C	onstruction Da	te c. 1949	
Historic Name	or Fu	nction	comm	ercial			C	Current Funct	tion	Hanks Wester	n Auto
Architectural Form/Style		Roof	Stori	es	Porche	s Bidg Dimen & Lot Si		Materials: Foundation		Materials: Exterior Walls	Materials: Roof
rectangle plan	va	ulted	1	1	open	Bldg: 100' X Lot: 220' X 1		concrete		ck masonry w/ icco	metal
			ruction te(s)	Roof(	s) Bl	dg Dimensions		terials: Indation		aterials: erior Walls	Materials: Roof
NONE											



Roll 8408/Exp 29

**Description:** Masonry commercial structure with parapet facade and rear elevation, pilasters on side elevations. A metal vaulted roof and the rectangle plan is suggestive of Quonset hut construction, and the construction date would suggest this was the intent of the builders. Side elevations are stuccoed while the facade parapet is exposed masonry, capped with clay capping tiles. A contemporary shake shed roof is supported by wood posts.

Significance: Represents a post WWII trend in downtown Ozark of building commercial stucco buildings, particularly on this street. This is the largest, but only one of six extant post war era stucco commercial buildings with a two-block area on 3rd Street.

## **Bibliographic Sources:**

Christian County Tax Assessor n.a. Christian County Tax Records. Christian County Courthouse, Ozark, Missouri.

Harris, Cyril M.


1998 American Architecture: An Illustrated Encyclopedia. NY: W. W. Norton & Company, Inc.

Walker, Lester

1997 American Shelter. Woodstock, NY: The Overlook Press.



								(	11	VASDO	2-0:	23
Building/Site Address	602 North 3rd	Street	t			Parcel No. or USGS Locale		.06.23.003.001.0 ook 190/707]	006	F	Field No.	3-1.6
Owner and Address, i	fdifferent		y Way Box 3			ville MO 65742				Construct	ion Date	c. 1855
Historic Name	or Function	The V	Veave	er Hou	ise			Current Functio	n	Ozark City F	Parks Depa	artment
Architectural Form/Style	Roof	Stor	ries	Por	ches	Bldg. Dimens & Lot Size		Materials: Foundation	1	Materials: Exterior Walls		terials: Roof
Rectangle plan I-House	side gable	2		entr	у	Bldg: 32' 17' Lot: 100' X 135	5'	stone	1	wood shingle	asbest	os shingle
Ancillary Structures	Constru Date(		Roo	f(s)	Bldg	Dimensions			Materials: Exterior Walls		iterials: Roof	
NONE												



Roll 9698/Exp 20

Description: A two story side gabled hall and parlor I-house, facing west, originally two units wide, one deep, with stone foundation and 12' X 17' basement. Originally a simple, unadomed I-house, in 1960s local architect, Don Russell, renovated the simple building to manufacture the Colonial Revival appearance seen today. Elements resulting from the remodel are wood shingled exterior walls, pedimented entrance with pilaster surrounds, multipane windows; first level are bay windows with fixed multiple panes, while the second story windows are six over one, single hung. Entry doors are multiple pane French doors. Exposed rafter ends visible on all soffits. Chimney on south or right gable end. Historic stone retaining wall defines front yard. Numerous additions include one-half addition with shed roof on rear, plus enclosed porch on the rear elevation.

Significance/Context: This building represents the oldest extant building within the city survey area. The Weavers are known to be one of the earliest Ozark settler families.

#### **Bibliographic Sources:**

Christian County Tax Assessor Christian County Tax Records. Christian County Courthouse, Ozark, Missouri. n.a.

## McAlester, Virginia and Lee McAlester

1996 A Field Guide to American Houses. NY: Alfred A. Knopf, Inc.

## Sizemore, Jean

1994 Ozark Vernacular Houses: A Study of Rural Homeplaces in the Arkansas Ozarks, 1830-1930. Fayetteville: University of Arkansas Press.

#### Williams, John Eutsler

1988 By-Gone Days: Ozark in the Ozarks of Missouri. Published by author.



Building/Site Address	105 Sou	th 3rd S	Street				Parcel No. or         11.06.23.003.00           USGS Locale         [Book 164/468;2]				Field No	<b>3-8.6</b>
Owner and Address, if diffe						Cons				tion Date	c. 1914 (n c. 1930 (s	
Historic Name	e or Func	tion			ngham Pro Produce (:	duce Compar south bldg)	iy (north	bldg)	Curr	ent Function	comme	ercial
Architecto Form/Sty				of Stories Porches					rials: lation	Mater Exterior		Materials: Roof
commercial (nor commercial (sou		flat flat			40' X 104 concret			8" brick w/vinyl sidin 8" brick w/vinyl sidin		tar/gravel tar/gravel		
Ancillary Structures	C	onstru Date		Roof		Bldg mensions		terials: ndation		Materials Exterior Wa		Materials: Roof
NONE												



Roll 9680/Exp 3

Description: These two commercial brick masonry structures buildings are of different ages with abutting walls, the vinyl siding obscures the wall junctures. Three original storefronts were replaced when siding was attached, although the plan is intact. Doors are original, but the windows are multiple paned replacements. Concrete stairways provide pedestrian access to entrances, and a concrete loading dock and on south side serves two pedestrian accesses. Buildings are currently utilized as one structure.

Significance: In spite of its loss of integrity by the severe alterations to exterior fabric, this building contributes to the historic downtown commercial district primarily through its massing, occupying the western boundary. This typical commercial brick building of early 20th Century Ozark could regain its integrity by removal of the siding, but should not be listed on local historic register until that occurs.

## **Bibliographic Sources:**

Christian County Tax Assessor Christian County Tax Records. Christian County Courthouse, Ozark, Missouri. n.a.


#### Sanborn Map

- 1914
  - 1930

Ozark, Christian County, Missouri, October 1914. New York: Sanborn Map Company. Ozark, Christian County, Missouri, August 1930. New York: Sanborn Map Company.



Historic Name							_	nercial	Materials	
Architectural Form/Style	Roof	Stories	Porches	Bldg Dimen & Lot Si	and the second se	Materials: Foundation	Materials Exterior Wa		laterials: Roof	
rectangle plan	gable end	1	none	Bldg: 24' X 7 Lot: 70' X 13		stone	brick mason	ry metal		
Ancillary	Ancillary Construct		of(s)	Bldg Dimensions	Materials:		Materials:		Materials:	



Roll 9680/Exp 2

Description: Linear brick masonry in rectangle plan with pilasters on corners and on eave elevation. Center entry on eave elevation, facing west, is currently filled. Windows are ill fitting replacements. Modern garage door and pedestrian entry door on south elevation. Roof shape may be an alteration, indicated by the metal siding in the upper portion of building. It is located behind the row of commercial buildings of 2nd Street on the courthouse square, facing the 3rd Street thoroughfare

Significance: This building has questionable integrity but through its style and massing, currently contributes to the commercial streetscape of 3rd Street and to the historic commercial boundaries.

### **Bibliographic Sources:**

Christian County Tax Assessor n.a. Christian County Tax Records. Christian County Courthouse, Ozark, Missouri. Sanborn Map

1914 1930 Ozark, Christian County, Missouri, October 1914. New York: Sanborn Map Company. Ozark, Christian County, Missouri, August 1930. New York: Sanborn Map Company.



Building/Site Address	07 South 3	ord Street		Parcel No. or USGS Locale	11.06.23.00 [Book 155/		001 Fie	ld No.	3-8.1
Owner and Addres	s, if differe		e Hedgepeth 233, Ozark M	10			Construction I	Date	c. 1880
Historic Name o Function	Historic Name or Function		in 1900; Coler & Mathews B	man Lumber Co. in 19 <sup>.</sup> Building Materials in 19	14; and 30	Curre	ent Function	comm	ercial
Architectural Form/Style	Roof	Stories	Porches	Bldg Dimensions & Lot Size	Materia Founda		Materials Exterior Wa		Materials: Roof
warehouse, rectangle plan			none	Bldg: 31' X 86' Lot: 150' X 150'	concrete p	iers	wood board a metal		sphalt ningle
Ancillary Structur	Ancillary Structures Con		Roof(s)	Bldg Dimensions	Materials Foundation		Materials: xterior Walls	Materials: Roof	
1. utility, rectangle p	lan c.	1930	gable end	20' X 58'	concrete	m	netal	aspha	t shingle



Roll 9680/Exp 8

### **Bibliographic Sources:**

Christian County Tax Assessor

Christian County Tax Records. Christian County Courthouse, Ozark, Missouri. n.a.

#### Sanborn Map

1900	Ozark,	Christian County,	Missouri,	July 1900. 1	New York	: Sanborn-Per	ris Map Company.
1906	Ozark,	Christian County,	Missouri,	October 190	06. New	York: Sanborn	Map Company.
1914	Ozark,	Christian County,	Missouri,	October 191	4. New	York: Sanborn	Map Company.

- 1930 Ozark, Christian County, Missouri, August 1930. New York: Sanborn Map Company.

Description: Original building, facing east, was used first as feed storage, then served as lumber yard facility until recent years. The primary structure has office space in gable end entrance, and the rest serves as storage facility, currently for landscaping materials. A metal shed addition is on north elevation. The secondary building serves as basic utility and storage. The large lot is utilized as outdoor storage and demonstration of landscaping trees and plants.

Significance: Contributes to the downtown historic commercial district, occupying the west boundary sitting one block west of Ozark Courthouse Square. The building has been utilized by similar commercial uses since its construction, so has not sustained heavy loss of structural integrity.



			1					CA	ASOOT	2	
Building/Site Address	304 S	outh 3	rd Street			Parcel No. or USGS Locale			[0]	No.	2-3.3
Owner and Address, if diffe	erent		ssell & Jea 4 South 4th		eon e ça 💡	MO		Co	onstruction I	Date	c. 1880
Historic Name	or Fun	ction	residence	9		-	Current F	unction	residence		
Architectural Form/Style	F	Roof	Stories         Porches         Bldg Dimensions         Materials:         Material           & Lot Size         Foundation         Exterior W			M	aterials: Roof				
Massed L-plan	gat	ole	11⁄2	1 open		Bldg: 32' X 32' Lot: 130' X 200'	concrete	wood fra	ame w/vinyl	asph	alt shingle
Ancillary Struct	ary Structures Construction Roof(s) Date(s)		Roof(s)	Blo	lg Dimensions	Materials: Foundation		erials: or Walls		terials: Roof	
NONE											



Roll 9698/Exp.31

**Description:** Front gable and wing with porch in ell. Porch has extended roof, bracketed spindle post supports, cut-out frieze, and spindle balustrade. Cutout panels enclose space between porch and ground surface. First floor gable end window is fixed with an upper sash surrounded by smaller tinted panes. Other facade windows are one over one single hung. Basement in side gabled unit.

Significance: Representative of typical rural southem, Progressive era building types in the Ozarks.

# **Bibliographic Sources:**

Christian County Tax Assessor

n.a. Christian County Tax Records. Christian County Courthouse, Ozark, Missouri.

### McAlester, Virginia and Lee McAlester

1996 A Field Guide to American Houses. NY: Alfred A. Knopf, Inc.

### Sizemore, Jean



							CNF	SOOZ	- C	38
Building/Site Address 5	01 South 3rd S	treet			Parcel No USGS Lo	11.07.26.00 [Book 280/3		Field	No.	2-17.3
Owner and Address	s, if different	Mary M	I. Stone				Con	struction Da	ate	c. 1920
Historic Name of	Function	resider	nce			Current F	unction	residence		
Architectural Form/Style	Roof	Storie	es Porc	hes	Bldg Dimen & Lot Si	Materials: Foundation		aterials: rior Walls		Materials: Roof
Massed L-plan	gable front & wing	11⁄2	1 ope	'n	Bldg: 41' X 3 Lot: 85' X 11	concrete	wood	l frame stos	asp	halt shingle
Ancillary Structures	Construct Date(		Roof(s)	Di	Bldg mensions	 iterials: indation		terials: ior Walls		Materials: Roof
NONE.										



**Description:** Gable front and wing, facing east, with double entry, one in each unit. Porch roof is a partial extension, and porch is concrete with only two contemporary decorative metal supports, with no balustrade. Addition of utility extends from gable front. Windows on first story are one over one, the upper story windows are fixed single panes.

Significance: Typical of the rural south building preferences see in historic Ozark. It contributes to this historic street once known as the Highlandville Road.



# **Bibliographic Sources:**

Christian County Tax Assessor

n.a. Christian County Tax Records. Christian County Courthouse, Ozark, Missouri.

Gordon-Van Tine Company

1992 117 House Designs of the Twenties. Republication of Gordon-Van Tine Homes, 1923. NY: Dover Press, Inc.

#### McAlester, Virginia and Lee McAlester

1996 A Field Guide to American Houses. NY: Alfred A. Knopf, Inc.

#### Sears, Roebuck and Co.

1991 Small Houses of the Twenties: The Sears, Roebuck 1926 House Catalog. Unabridged Reprint. NY: Dover Publications, Inc.

### Sizemore, Jean



						CNAS	.500	-07	59
Building/Site Address	507 South 3rd	Street		Parcel No USGS Lo	11.07.26.00 [Book 97/35		Field N	lo.	2-17.4
Owner and Add	ress, if differen	t John I	E. Williams			Constru	ction Date	e	c. 1894
Historic Name	or Function	residence			Current Funct	ion resider	ice		
Architectural Form/Style	Roof	Stories	Porches	Bldg Dimensi & Lot Size	Materials: Foundation	Materia Exterior \			erials: oof
hall & parlor	side gable	1½	1 open	Bldg: 38' X 34' Lot: 170' X 200	stone	wood cladd		asphalf shingle	
Ancillary Structures	Construction Date(s)	on Roof	f(s) Bldg	g Dimensions	 Materials: oundation	Material Exterior W			rials: oof



**Description:** Hall and parlor, facing east, with side gables and hip roofed dormers in eave. Open porch is threequarter width, dropped roof, and spindle roof supports mounted on concrete pilasters. Fancy iron fencing serves as balustrade. Building is simple hall and parlor with single entry and two one over one windows in facade, the same in two dormers. It has two additions along north elevation. Two utility buildings were constructed later, circa 1900.

Significance: Typical of rural south progressive era, or late 19th century, building in the Ozarks.

Roll 9698/Exp 33

### **Bibliographic Sources:**

Christian County Tax Assessor

n.a. Christian County Tax Records. Christian County Courthouse, Ozark, Missouri.

Sizemore, Jean

1994 Ozark Vernacular Houses: A Study of Rural Homeplaces in the Arkansas Ozarks, 1830-1930. Fayetteville: University of Arkansas Press.

### Williams, John Eutsler



Building/Site Address	707 S	outh 3rd S	street			Parcel No. o USGS Local		11.07.26.002.0 [Book 128/529]		Field N	lo.	2-17.8
Owner and Add	ress, if	different	Lil	lie Va	in Horn				Con	struction Da	te	c. 1920
Historic Nam	e or Fu	nction	reside	ence	_		-	Current Fun	ction	residence		
Architectural Form/Style		Roof	Stor	ries	Porches	Bldg Dimensio & Lot Size	ns	Materials: Foundation		aterials: rior Walls	1	laterials: Roof
Hall & Parlor	ga	ble end	1		1 open	Bldg: 38' X 30' Lot: 160' X 200'		concrete	comp	osition	asp	halt shingle
Ancillary Structures		Construc Date(s		Roo	of(s)	Bldg Dimensions		Materials: Foundation		Materials: terior Walls		Materials Roof



Roll 9698/Exp 35

**Description:** Rectangular hall and parlor cottage with gable ends, two door entry on open porch which is covered by principle roof. Roof supported by wood pier columns on concrete pilings, and enclosed with a simple wood railing. Two entry doors are flanked by single hung one over one windows. Landscaping features include street side retaining wall with concrete pedestals defining entrance to sidewalk that leads to concrete steps of porch. Chimney located in off center right.

**Significance:** Typical of a rural south building form, the small hall and parlor is persistent in Ozark from the late 19th century through the 1930s.

### Bibliographic Sources:

Christian County Tax Assessor

n.a. Christian County Tax Records. Christian County Courthouse, Ozark, Missouri.

Gordon-Van Tine Company

1992 117 House Designs of the Twenties. Republication of Gordon-Van Tine Homes, 1923. NY: Dover Press, Inc.

### McAlester, Virginia and Lee McAlester

1996 A Field Guide to American Houses. NY: Alfred A. Knopf, Inc.

# Sizemore, Jean



Building/Site Address	803 South 3rd S	street		Parcel No USGS Lo		11.07.26.002 [Book 189/71		Field 1	No. 2-12.9
Owner and Address, if diff	ferent		ld & Ruth S West Hillto	pargo p Road, Ozark Mo	D		Cons	struction Da	te c. 1930
Historic Nam	e or Function	residenc	e			Current Fu	nction	residence	
Architectural Form/Style	Roof	Stories	e Porche	Bildg Dimen & Lot Siz		Materials: Foundation		aterials: rior Walls	Materials: Roof
Rectangle plan Hall & Parlor	side gabled	1	1 open	Bldg: 28' X 2 Lot: 90' X 95		stone	wood	cladding	asphalt shingle
Ancillary Structures	Construe Date(		Roof(s)	Bldg Dimensions		terials: ndation		erials: ior Walls	Materials: Roof



**Description:** Rectangular hall and parlor plan with rear additions, a long facade. Porch roof is extended and supported by wood pier columns, with no railing. Double door entry flanked by one over one single hung windows.

Significance: Typical of rural south hall and parlor form, a dominant style in Ozark from the beginning of the 19th Century until the post-WWII construction era.

Roll 9698/Exp 36

### **Bibliographic Sources:**

Christian County Tax Assessor

n.a. Christian County Tax Records. Christian County Courthouse, Ozark, Missouri.

Gordon-Van Tine Company

1992 117 House Designs of the Twenties. Republication of Gordon-Van Tine Homes, 1923. NY: Dover Press, Inc.

### McAlester, Virginia and Lee McAlester

1996 A Field Guide to American Houses. NY: Alfred A. Knopf, Inc.

Sizemore, Jean



							_	CN	ASOC	2-20	ONC
Building/Site Address	901 South 3r	d Street			Parcel N USGS L		11.07.26. [Book 138	002.012.007 3/351]	Field	No.	2-12.7
Owner and Address, if diff	erent	and the second		ind Rub t South	y Baird Street, Ozark			Constru	iction Dat	te	c. 1905
Historic Name	or Function	resider	nce			Cu	rrent Funct	ion residen	се		_
Architectural Form/Style	Roof	Sto	ories	Porche	es Bldg Dimens & Lot Siz		Materials Foundatio			М	aterials: Roof
Hall and parlor	gabled side	e 1		1 open	Bldg: 26' X 30 Lot: 80' X 220		stone	frame w/v siding	vinyl	asph	alt shingle
Ancillary Structures	Constr Date		Root	f(s)	Bidg Dimensions		terials: indation	Materi Exterior			Materials: Roof
NONE											



Description: Single story hall and parlor (two rooms wide, one deep), facing west, with side gables and rear additions. Open porch has shed roof supported by modern decorative iron corner supports. Two entrances, one in each pen, and two facade windows to ridge and left of two doors, and they are one over one metal replacements. Exterior is clad in vinyl siding.

Significance: Hall and parlor houses are common early dwellings in the rural Ozarks, and are particularly numerous within this long portion of South 3rd Street.

Bibliographic Sources:

Christian County Tax Assessor

n.a. Christian County Tax Records. Christian County Courthouse, Ozark, Missouri.

Harris, Cyril M.

1998 American Architecture: An Illustrated Encyclopedia. NY: W. W. Norton & Company.

### McAlester, Virginia and Lee McAlester

1996 A Field Guide to American Houses. NY: Alfred A. Knopf, Inc.

Sizemore, Jean 1994



Building/Site Address	903 South 3rd S	treet		Parcel I USGS L		11.07.26.002 [Book 130/48		Field No	o. 2-12.6
Owner and Ad	dress, if differen	t Leona	rd and Mel	ainie Novacinski			Constru	ction Date	c. 1940
Historic Name	or Function	esidence			Cu	rrent Function	residenc	e	
Architectural Form/Style	Roof	Stories	Porche	s Bldg Dimen & Lot Siz		Materials: Foundation	Mate Exterio		Materials: Roof
Hall and parlor			1 open	Bldg: 24' X 1 Lot: 75' X 22		concrete	frame w/asbestos siding		asphalt shingle
Ancillary Structures	Construc Date(s		oof(s)	Bidg Dimensions		terials: indation	Materia Exterior \		Materials Roof
N/A									



Roll 8547/Exp 4

Description: Single story hall and parlor (two rooms wide, one deep), facing east with side gabled roof. Partial porch is concrete slab with dropped hip roof supported by modern corner decorative corner posts. Windows are one over one double hung, one on each side of center door. Additions on rear, and asbestos siding covers original wood cladding. Chimney in center ridge.

Significance: Hall and parlor dwellings are a common building in the rural Ozarks, and are particularly numerous on this portion of South 3rd Street. The 1940 estimated date from tax records is suspicious, for it is likely this building is much older similar in age as its neighbors of the same design (c. 1900).

### **Bibliographic Sources:**

Christian County Centennial, Inc.

1959 Christian County: Its First 100 Years. Written and published by Christian County Centennial Committee, Ozark, Missouri.

Christian County Tax Assessor

Christian County Tax Records. Christian County Courthouse, Ozark, Missouri. n.a.

#### Harris, Cyril M.

1998 American Architecture: An Illustrated Encyclopedia. NY: W. W. Norton & Company.

### McAlester, Virginia and Lee McAlester

1996 A Field Guide to American Houses. NY: Alfred A. Knopf, Inc.

Sizemore, Jean



Building/Site Address	407	North 4th A	venu	ue			Parcel No. USGS Loc		1.06.23.00 look: 185/			Field N 6]	lo. 3-3	88.14
Owner and Address, if	diffe	rent		M. Ruth (M 313 North E					юx		Cons	truction Dat	e 1	935
Historic Name	Historic Name or Function				esidence					Functi	on	residence	ence	
Architectural Roof Form/Style			Stories Po		hes	Bldg Din & Lot				1	laterials: erior Walls		Materials: Roof	
Massed square	Aassed square plan side gable		е	1	1 entry		Bldg: 38' Lot: 76'				woo	od cladding	asphalt s	hingle
Ancillary Structures		Construct Date(s)		Roof(s	)		Bldg ensions	Mate Found			Mater terior	rials: r Walls	Materia	



**Description:** Gable end four unit cottage, facing east, with bracketed pediment entry. Paired three over one windows flank entry. Chimney off center left. Garage placed to rear and south, with drive passing south elevation of house. It is a rectangular gable front and retains original wood doors. Front yard is defined from drive with low concrete retaining wall.

**Significance:** Small cottage is typical Ozark rural building throughout the early twentieth century. The simple and small house is typically rural and humble, but the original garage indicates importance of the automobile in the 1930s.

Roll 9543/Exp 36

### **Bibliographic Sources:**

Christian County Tax Assessor n.a. Christian County Tax Records. Christian County Courthouse, Ozark, Missouri.

McAlester, Virginia and Lee McAlester

1996 A Field Guide to American Houses. NY: Alfred A. Knopf, Inc.


Sanborn Map

1930

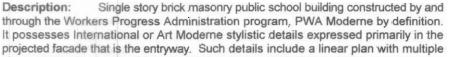
Ozark, Christian County, Missouri, August 1930. New York: Sanborn Map Company.

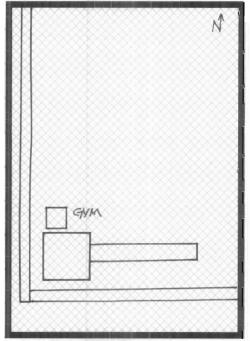


Building/Site Address	Ozark North Ele 404 North 4th A	-	School		Parcel USGS		11.06.23 [Book: r			1 Fie	ld No.	3-37.1	
Owner and Ad	dress, if differen	t Oza	rk Public \$	Schools	5				Cons	struction	Date	1940	
Historic Nam	e or Function	WPA P	ublic Scho	ool			Curren	t Fun	ction	public se	chool a	Idministration	
Architectural Form/Style	Roof	Storie	es Porc	hes	Bldg Dimen & Lot Si		Materia Foundat			Materials: Exterior Walls		Materials: Roof	
PWA Moderne complex plan	flat	1	1 ent	ry	Bldg: 187' X Lot: 686' X 1		concrete		brick	masonry	tar	& gravel	
Ancillary Structures	Construct Date(s		Roof(s)	Dir	Bldg nensions		terials: ndation		Materials: Exterior Walls			Materials: Roof	
1. Classrooms	1940	f	flat	195' 2	X 55'	concr	ete	bric	k maso	nry		tar & gravel	









Site Plan for Multiple Structures Not to Scale

sharp angles in planes of facade, large square panel of glass block over entry set within concrete panel, curved concrete stair abutments with curved metal railing. Corners of primary facade have quoins, but made subtle through the use of the same brick as the masonry walls. Walls are topped with thin concrete caps.

Significance: This is one of two WPA designed buildings in Ozark downtown. It is a classic example of the PWA Moderne public building design constructed through WPA program.

### **Bibliographic Sources:**

Harris, Cyril M.

1998 American Architecture: An Illustrated Encyclopedia. NY: W. W. Norton & Company.

### McAlester, Virginia and Lee McAlester

1996 A Field Guide to American Houses. NY: Alfred A. Knopf, Inc.

Sanborn Map

1930 Ozark, Christian County, Missouri, August 1930. New York: Sanborn Map Company.


Walker, Lester

1997 American Shelter. Woodstock, NY: The Overlook Press.

Williams, John Eutsler



Building/Site Address	Old Ozar 404 North		nue		Parcel USGS I		11.06.23. [Book: NC	003.037.00 DNE]	D1 Field No	<b>a.</b> 3-37.1-2	
Owner and Ad	ifferent	Ozark Pub	ls			Cor	struction Date	1922			
Historic Nam	ion C	zark School			Current	Function	public schoo	lic school administration			
Architectural Form/Style		Roof	Stories	Porche				rials: dation [	Materials: Exterior Walls	Materials Roof	
Federal Style, rectangle fla massed plan		flat	2	1 entry	Bldg: Lot:		concre	crete brick masonry		tar & bitumul	
Ancillary Structures		Construction Date(s)				Bidg Mate			aterials: rior Walls	Materials: Roof	
NONE											



Roll 9699/Exp 36

Description: Rectangular plan brick masonry, Federal style form with symmetrical facade, flat roof, and center projection in facade with shallow arch. Wide concrete stairway leads to elaborate Palladian styled entryway, but which has commercial metal replacement doors. Sets of four ribbon windows of three units appear on each side of central entryway projection. A set of paired windows, flanked by narrower singles set in entry projected facade, above entry way. These are encased in concrete surrounds. Concrete cornice tops the second story windows, with concrete cap at wall top. All windows have concrete sills, first story windows have keystone, and a concrete band separates the largely exposed basement windows from the first floor. These basement windows are also in sets of three ribbons. All windows are single hung with one over one lights.

Significance: This was the structure built to replace the first school building that had been destroyed by fire. School buildings in Ozark are significant especially because of the large role Ozark played in providing an exemplary education to children throughout the rural and rugged region of southwest Missouri.

### Bibliographic Sources:

McAlester, Virginia and Lee McAlester 1996 A Field Guide to American Houses. NY: Alfred A. Knopf, Inc.

### Sanborn Map

1930 Ozark, Christian County, Missouri, August 1930. New York: Sanborn Map Company.

### Williams, John Eutsler



Building/Site Address	405 North 4th	Avenue		Parcel No. of USGS Locale	0.000	11.06.23.003.038.013 [Book: 199/765;300/6118]			Field No.	
Owner and Address, if diff	ferent		Donald and Mary Wilcox Rt 1, Box 236, Nixa MO 65714					struction D	ate	1930
Historic Nam	resider	esidence Current F					unction residence			
Architectural Form/Style	Roof	Stories	Porches	Bldg Dimensions & Lot Size		laterials: oundation	Materials: Exterior Walls		Materials: Roof	
Rectangle plan short facade	gable	1	1 entry	Bldg: 28' X 47 Lot: 75' X 205'	cor	ncrete block	wood fr w/asbe	ame stos siding	asphalt shing	
Ancillary Construct Structures Date(			Roof(s)	Bidg Dimensions		erials: idation	Materials: Exterior Walls			Materials Roof
NONE										



Description: Massed plan, gable end entry facing east. Entry porch is enclosed (likely when remodeled in 1950s) within a projected facade, gable roof, concrete and brick stoop. Windows are metal replacements, six over six divided lights, single hung. Asbestos siding over wood frame as a result of 1950s remodeling. Garage has been fashioned out of 31' X 28' basement, entry is from front, below grade. The house sit on the edge of very steep hill, so this arrangement was unencumbered.

Significance: Typical of the small and simple house plans seen throughout historic Ozark.

Roll 9553/Exp 22

### **Bibliographic Sources:**

Christian C	ounty Tax	x Assessor
n.a		nristian County Tax Records. Christian County Courthouse, Ozark, Missouri.
Gordon-Var	n Tine Co	ompany
19	92 11	7 House Designs of the Twenties. Republication of Gordon-Van Tine Homes, 1923. NY: Dover Press, Inc.
McAlester,	Virginia a	and Lee McAlester
19	96 A	Field Guide to American Houses. NY: Alfred A. Knopf, Inc.
Sanborn Ma	ар	
19	30 Oz	zark, Christian County, Missouri, August 1930. New York: Sanborn Map Company.
Sears, Roe	buck and	Co.
19		nall Houses of the Twenties: The Sears, Roebuck 1926 House Catalog. Unabridged Reprint. NY: Dover ublications, Inc.
Sizemore, J	Jean	
19		zark Vernacular Houses: A Study of Rural Homeplaces in the Arkansas Ozarks, 1830-1930. Fayetteville: niversity of Arkansas Press.



Building/Site Address	406 Nort	h 4th Av	enue	ő		Parcel No. USGS Loc		Field No.	, 3-37.2		
Owner and Ad	dress, if o	lifferent	A	Anita and John Werner					Con	1923	
Historic Name or Function re				esidence C					Current Function residence		
Architectural Form/Style		Roof	Stories Po		Porches		Bldg Dimensions & Lot Size		rials: lation	Materials: Exterior Walls	Materials Roof
Massed plan rectangle, Dutch Colonial		gambro	el 2	1 2 1 ope		Bldg: 26' X 38 Lot: 79' X 192'		stone & concrete		wood cladding	asphalt shingle
Ancillary Structures	-		on	Roof(s	· · · · · · · · · · · · · · · · · · ·	Bidg mensions		erials: dation E		terials: rior Walls	Materials Roof
Structures		Date(s)				mensions Foun		dation Ex		rior Walls	Roof



Description: Gambrel end massed two story, facing west. Roof line is extended out from end of upper surface to create even more interior space. The steep pitched second gambrel surface has flared eaves. Porch on right end is covered with gabled roof supported by pier columns, enclosed by wood railing. Upper story windows are three over one single hung, and one over one single hung on first story.

Significance: The only Dutch colonial style building in historic Ozark. Likely a pattern built structure, as seen in Sears catalogs of this era.



### **Bibliographic Sources:**

Christian County Tax Assessor

Christian County Tax Records. Christian County Courthouse, Ozark, Missouri. n.a.

Gordon-Van Tine Company

1992 117 House Designs of the Twenties. Republication of Gordon-Van Tine Homes, 1923. NY: Dover Press, Inc.

#### McAlester, Virginia and Lee McAlester

1996 A Field Guide to American Houses. NY: Alfred A. Knopf, Inc.

#### Sanborn Map

1930 Ozark, Christian County, Missouri, August 1930. New York: Sanborn Map Company.

#### Sears, Roebuck and Co.

1991 Small Houses of the Twenties: The Sears, Roebuck 1926 House Catalog. Unabridged Reprint. NY: Dover Publications, Inc.





Building/Site Address	408 North 4th	n Avenue			Parcel No. or         11.06.23.003.           USGS Locale         [Book: 162/53]					3-37.3
Owner and Add	dress, if diffe	rent A	llan and Linda	Schilter			Cons	struction Da	ite	c. 1900
Historic Name	e or Function	resid	ence			Current F	unction	residence		
Architectural Form/Style			s Porches	Bldg Dimension & Lot Size		Materials: Foundation	Materials: Exterior Walls		Materials: Roof	
Hall & Parlor	side gable	1	1 open	Bldg: 28' X 36 Lot: 70' X 192'		oncrete &	wood fra w/asbes	ame stos siding		
Ancillary Construct Structures Date(			Roof(s)	Bldg Dimensions		terials: ndation	Materials: Exterior Walls		Materials Roof	
1. 2.										



**Description:** Small hall and parlor facing west with walk-in entry basement and rear additions. Roof is side gabled with little eave overhang. Porch is covered by dropped flat shed roof, supported by plain wood post columns on brick masonry piers. Windows are one over one single hung metal replacements.

Significance: Rural south hall and parlor, typical of a common historic Ozark house type.

Roll 9553/Exp 20

### **Bibliographic Sources:**

Christian County Tax Assessor

n.a. Christian County Tax Records. Christian County Courthouse, Ozark, Missouri.

Gordon-Van Tine Company

1992 117 House Designs of the Twenties. Republication of Gordon-Van Tine Homes, 1923. NY: Dover Press, Inc.

### McAlester, Virginia and Lee McAlester

1996 A Field Guide to American Houses. NY: Alfred A. Knopf, Inc.

# Sanborn Map

- 1900 Ozark, Christian County, Missouri, July 1900. New York: Sanborn-Perris Map Company.
- 1906 Ozark, Christian County, Missouri, October 1906. New York: Sanborn Map Company.
- 1914 Ozark, Christian County, Missouri, October 1914. New York: Sanborn Map Company.
- 1930 Ozark, Christian County, Missouri, August 1930. New York: Sanborn Map Company.

Sizemore, Jean



Building/Site Address	Ozark North		Street		Parcel No. or USGS Locale					Field	No. 3-2.1	
				ss Pro Shops Construction						n Date 1833-19		33-1939
Historic Nam	e or Fu	inctio	n Hoov	er Mill on t	he Finley			Current	Function	vacan	t	
Architectural Form/Style	Stories		Roof	Porch		Bldg. Dimensions & Lot Size		Materials: Foundation		als: Walls	Materials Roof	
industrial rectangle plan			gable	1 open	Bldg: Lot:		concrete pressed n		d metal corrugate metal			
Ancillary			struction Date(s)	Roof(s)	Bldg Dimension		Materials: Foundation		Materials: Exterior Walls		Materials: Roof	



**Description:** This is a three story wood frame water mill with pressed metal sheathing. It was operated by water power with a horizontal wheel. The wheel was fed by water diverted through concrete bay. On building front is a shed roof where product was delivered through chutes to trucks. The roof is gabled on east and west ends, with center gable on both north and south sides. On the north, or river side, is row of windows. A small addition is located on the west end that housed the wheel machinery. A single story addition is on the east end which has side gable metal roof. Two large utility buildings sit in succession to the east. Both are single story wood frame with wood board siding, with side gabled shingle roofs.

Significance: The original Hoover Mill was constructed on

this site in 1833 by John Hoover. At that date, it represents the earliest building site in the town, and site of first business operation in what was the Finley Township, yet to become the city of Ozark. Associated businesses were Jacob Eustler's

blacksmith shop and Mr. Eldridge's store. Original land on which the town of Ozark was laid out was donated by John Hoover, the mill's owner. The village was referred to as Hoover Mill long before the moniker Ozark became well known. Typical of early Ozarks mills, it served as an important gathering location for people from miles around who came to have their corn and wheat ground, and their timber milled. It served as the first polling place in the area in 1839, twenty years before the county had been designated Christian County in 1859.

William Lawing ran the mill from the 1860s until it burned in 1899. It was sold and rebuilt on the same site in 1900 to Jim Tindle who operated it until 1921 when it again burned. The wooden spillway was replace in 1912 with one of concrete. Local lore indicates that a number of wagon and buggy axles were used to reinforce the concrete. This spillway has been a favorite swimming hole for local youth since its construction. When the mill burned in 1921, the brothers Fred and Leonard Hawkins purchased and rebuilt it. It again burned in 1939, but was immediately rebuilt one last time. It has been in continuous operation, albeit as a feed mill after the last fire, until the recent late 1990s.

The mill is typical of water mills of the Ozark Mountain region, significant as earliest rural industrial development. It is symbolic of Ozark political and economic history and development. Its location on the Finley River, at the site of the city park and local swimming hole make it an important architectural landmark in Ozark.

# **Bibliographic Sources:**

Christian County Centennial, Inc.

1959 Christian County: Its First 100 Years. Written and published by Christian County Centennial Committee, Ozark, Missouri.

#### Christian County Tax Assessor

n.a. Christian County Tax Records. Christian County Courthouse, Ozark, Missouri.

#### Collier, William N.

1946 Ozark and Vicinity in the Nineteenth Century. Published by the author, Ozark, Missouri.

### Doss, Mary (Brown)

1979 Ozark: Now & Then: History 1895-1965. Published by author, Ozark, Missouri.

# Jester, Thomas C., editor

1995 Twentieth-Century Building Materials: History and Conservation. McGraw-Hill Companies.

#### Sanborn Map

1900 Ozark, Christian County, Missouri, July 1900. New York: Sanborn-Perris Map Company.

- 1906 Ozark, Christian County, Missouri, October 1906. New York: Sanborn Map Company.
- 1914 Ozark, Christian County, Missouri, October 1914. New York: Sanborn Map Company.
- 1930 Ozark, Christian County, Missouri, August 1930. New York: Sanborn Map Company.

Williams, John Eutsler



							Sponso and Million Stationers	CNF	1500	DZ-C	151
Building/Site Address	803 North 4th S	Street			Parcel USGS L		11.06.23.0 [Book 134	002.003.01 /507]	0 Fie	eld No.	2-3.10
Owner and Add	lress, if differer	nt Patric	a Balmer					Con	struction	Date	c. 1900
Historic Name	or Function	residence				_	Current	Function	residen	ice	
Architectural Form/Style	Roof	Stories	Porch	ies Bl	dg Dimen & Lot Si	Contraction of the second	Materials Foundatio	-	aterials: rior Wall		Materials: Roof
Massed L-plan	gable front & wing	11⁄2	1 oper		dg: 44' X 4 t: 130' X		stone	wood	l cladding	asp	halt shingle
Ancillary Structures	Construc Date(s	CONTRACTOR OF A	oof(s)		ldg nsions		terials: ndation		terials: ior Walls		Materials: Roof
NONE											



Description: Gable front and wing facing east, with second gabled wing at rear facing south. Gable roof is a slightly flared and broken pediment gable end. Wrap porch has extended roof with pediment entry, screened at north end. Wood classical columns are supported by pedestals, with an open wood railing. Remodeled in 1924 with addition of an elegant garage on north elevation. It has a flat roof lined with wood piers and railing.

High style example of the Significance: southern gable front and wing, one of the dominant building styles in Ozark.

Roll 9698/Exp 23

#### **Bibliographic Sources:**

Christian County Tax Assessor Christian County Tax Records. Christian County Courthouse, Ozark, Missouri. n.a.

McAlester, Virginia and Lee McAlester

1996 A Field Guide to American Houses. NY: Alfred A. Knopf, Inc.

### Sanborn Map


- 1900 Ozark, Christian County, Missouri, July 1900. New York: Sanborn-Perris Map Company.
- 1906 Ozark, Christian County, Missouri, October 1906. New York: Sanborn Map Company.
- Ozark, Christian County, Missouri, October 1914. New York: Sanborn Map Company. 1914
- 1930 Ozark, Christian County, Missouri, August 1930. New York: Sanborn Map Company.

#### Sizemore, Jean

1994



							0	NAS	D02-00	053	2
Building/Site Address	108 North 6th A	venue			Parcel No. o USGS Loca	100 and	1.06.23.00 3ook: 103/4	4.010.004 26; 108/42		d No.	4-10.4
Owner and Add	lress, if differen	t Sharoi	n and Du	lane	Hook			Co	nstruction I	Date	1905
Historic Name	or Function	residence					Currer	t Function	residenc	e	
Architectural Form/Style	Roof	Stories	Porci	hes	Bldg Dimen & Lot Si		Materia Founda		/laterials: terior Walls		laterials: Roof
T-plan w/additions	hipped with cross gables	11⁄2	1 ope	n	Bldg: 44' X 4 Lot: 130' X		stone	woo	od cladding	aspł	alt shingle
Ancillary Structures	Construct Date(s	and the second second	oof(s)	D	Bldg imensions	1	terials: Indation		aterials: erior Walls		Materials Roof
1. utility	1905	gal	ble	18' 2	X 24'	stone	e	wood cla	dding	n	netal



**Description:** One and one-half stories hipped with cross gables roof, facing west. Queen Anne features include porch in ell, its dropped roof supported by free classical columns set on brick masonry piers. Other Queen Anne styling features include bracketed bay window, hooded facade window with colored glass surrounding large open pane. Other windows are one over one single hung with decorative crowns. Original doorway has open transom. Two chimneys occur on slopes of hip roof portion. Basement measures 12 X 24 feet.

Significance: These Queen Anne vernaculars were the popular high style trend in Ozark at the turn of the century.

### Bibliographic Sources:

Christian County Tax Assessor n.a. Christian County Tax Records. Christian County Courthouse, Ozark, Missouri.

Gordon-Van Tine Company 1992 117 House Designs of the Twenties. Republication of Gordon-Van Tine Homes, 1923. NY: Dover Press, Inc.

#### McAlester, Virginia and Lee McAlester

1996 A Field Guide to American Houses. NY: Alfred A. Knopf, Inc.

### Sanborn Map

1930 Ozark, Christian County, Missouri, August 1930. New York: Sanborn Map Company.



							CI	VASCO	2 - 0	152	1
Building/Site Address	201 South 6t	h Avenue	Э		Parcel N USGS L		11.06.23.00 [Book 163/3		Field	No.	4-10.7
Owner and Address, if diff	erent			le Bradle zark MO	у			Constru	ction Da	ite	c. 1930
Historic Name	or Function	residen	ice			Cu	rrent Function	residenc	ce		
Architectural Form/Style	Roof	Sto	ries	Porches	Bldg Dimens & Lot Siz		Materials: Foundation	Materi Exterior		N	laterials: Roof
Massed rectangle plan	gabled from & wing	nt 1		1 open	Bldg: 42' X 29 Lot: 60' X 296		concrete	frame w/v siding	vinyl	asph	alt shingle
Ancillary Structures	Constr Date		Roof	f(s)	Bldg Dimensions		terials: Indation	Materia Exterior V			Materials: Roof
NONE											



Description: Single story massed plan, nearly square, with front and side gabled roof with narrow eaves, facing east. Front gable is in left end with center partial porch with and extended gabled roof supported by plain wood posts, no railing. Door has three vertical lights in upper one-third. Windows are divided lights, six over six configuration, single hung. Chimney is in ridge, off center right.

Significance: Typical dwelling style found in this historic neighborhood that was developed during the pre-war years.

Roll 9699/Exp 26

#### Bibliographic Sources:

Christian County Tax Assessor

n.a. Christian County Tax Records. Christian County Courthouse, Ozark, Missouri.

Gordon-Van Tine Company

1992 117 House Designs of the Twenties. Republication of Gordon-Van Tine Homes, 1923. NY: Dover Press, Inc.

- McAlester, Virginia and Lee McAlester
  - 1996 A Field Guide to American Houses. NY: Alfred A. Knopf, Inc.

### Sears, Roebuck and Co.

1991 Small Houses of the Twenties: The Sears, Roebuck 1926 House Catalog. Unabridged Reprint. NY: Dover Publications, Inc.

Sizemore, Jean 1994

4 Ozark Vernacular Houses: A Study of Rural Homeplaces in the Arkansas Ozarks, 1830-1930. Fayetteville: University of Arkansas Press.

## Stevenson, Katherine Cole and H. Ward Jandl

1986 Houses by Mail: A Guide to Houses from Sears, Roebuck and Company. Washington, DC: Preservation Press, The National Trust for Historic Preservation.



					_	C	NASC	02-0	65	
Building/Site Address	202 South 6th	Avenue		Parcel I USGS L		11.06.23.00 [Book: 136/			Field No. ction Date sidence ials: N Walls dding aspt ils:	4-14.6
Owner and Add	dress, if differer	nt Todd a	ind Penny E	Beeler		-	Con	struction D	ate	c. 1910
Historic Name	e or Function	residence				Current Fu	inction	residencē		
Architectural Form/Style	Roof	Stories	Porches	Bldg Dimens & Lot Siz		Materials: Foundation		aterials: rior Walls	M	aterials: Roof
T-plan	gable front & wings	11/2	2 open	Bldg: 28' X 3 Lot: 70' X 2		concrete & stone	wood	l cladding	asph	alt shingle
Ancillary Structures	Construc Date(s		oof(s)	Bldg Dimensions		terials: ndation		terials: ior Walls		Materials: Roof
NONE										

Description:

on north elevation.

rural south.

T-shape plan, facing northwest,

with two porches in ells. Small secondary porch is within southeast ell. Two entryways are one in each gable unit. A dropped hip porch roof is supported by spindle posts with lace-like brackets. Foundation is stone faced concrete block. Gable front window is one over one single hung, the upper pane has colored glass surrounding clear. Upper story windows are six over six single hung. Basement garage is 16 X 24 feet, has earthen floor and is accessible from street

Significance: One of the most popular and typical house types in the Ozarks region, its origins from the



Roll 9699/Exp 27

Bibliographic Sources:

Christian County Tax Assessor

n.a. Christian County Tax Records. Christian County Courthouse, Ozark, Missouri.

McAlester, Virginia and Lee McAlester

1996 A Field Guide to American Houses. NY: Alfred A. Knopf, Inc.


#### Sears, Roebuck and Co.

1990 Sears, Roebuck Home Builder's Catalog: The Complete Illustrated 1910 Edition. NY: Dover Publications, Inc.

Sizemore, Jean



Building/Site Address	204	South 6th	n Avenue			Parcel No. o USGS Loca		11.06.23.004.0 [Book: 191/513		Field	No.	4-14.7
Owner and Address, if diff	erent			Broughton a a's Trail, O		ny Stephens IO			Construc	ction Da	te	1947
Historic Name	or Fu	nction	residen	се			С	urrent Function	residenc	e		
Architectural Form/Style		Roof	Stori	es Porc	hes	Bldg Dimension & Lot Size	ns	Materials: Foundation	Materia Exterior V			terials: Roof
Rectangle massed plan	side	e gabled	1	1 ent	ry	Bldg: 28' X 24' Lot: 70' X 100		concrete	frame w/ast siding	pestos	aspha	alt shingle
Ancillary Structures		Constru Date		Roof(s)		Bldg Dimensions		Materials: Foundation		rials: r Walls	N	Aterials Roof
NONE												



**Description:** Single story small house, facing west, with side gabled roof with short eaves. The facade has extended pediment roof over partial porch and shed roof following roof line to left. Porch roof is supported by iron uprights and railing. Garage attached to left rear elevation with a dropped side gable roof. It has a modern garage door. Large fixed single pane facade replacement window on left side, the original was one over one single hung as is still to right of entry. Door has three narrow, offset vertical lights.

Significance: This is a typical small house of a design built abundantly in post war Ozark. It is the same design as located immediately south, Field No. 4-14.8.

### **Bibliographic Sources:**

Christian County Tax Assessor n.a. Christian County Tax Records. Christian County Courthouse, Ozark, Missouri.

McAlester, Virginia and Lee McAlester 1996 A Field Guide to American Houses. NY: Alfred A. Knopf, Inc.



						_		(	LNAS	500	- OF	57
Building/Site Address	206 South 6t	h Avenue	)			Parcel N USGS Lo		11.06.23.004 [Book: 299/54		Field	No.	4-14.8
Owner and Address, if diff	erent			ary Ann Ozark M0					Construe	ction Da	ite	1947
Historic Name	or Function	residen	се				Cu	rrent Function	residenc	e		
Architectural Form/Style	Roof	Sto	ries	Porche	s Bld	lg Dimens & Lot Size		Materials: Foundation	Materia Exterior		Ma	aterials: Roof
Rectangle massed plan	side gable	d 1		1 open		g: 28' X 24 : 200' X 12		concrete	frame w/v siding	inyl	aspha	alt shingle
Ancillary Structures	Constr Date		Root	f(s)	Ble Dimen	-		Materials: oundation	Mate Exterio	rials: r Walls	1	Naterials: Roof
NONE												



Roll 8408/Exp 2

Description: Single story small house, facing west with side gables with short eaves and extended pediment entry porch roof that is supported by modern iron railing. Shed roof added to left when new porch slab was extended. Small utility or garage attached to left rear of building. It retains original wood vertical double doors. Windows are one over one single hung metal. Flue is off center on rear slope. Exterior now covered in vinyl siding.

Significance: Typical small house of a particular design style built in abundance after the WWII in Ozark. It has a companion house of exact same design immediately to the right, so it contributes well to the historic streetscape.

### **Bibliographic Sources:**

Christian County Centennial, Inc.

1959 Christian County: Its First 100 Years. Written and published by Christian County Centennial Committee, Ozark, Missouri.

Christian County Tax Assessor

n.a. Christian County Tax Records. Christian County Courthouse, Ozark, Missouri.

### McAlester, Virginia and Lee McAlester

1996 A Field Guide to American Houses. NY: Alfred A. Knopf, Inc.

Sizemore, Jean

1994



and the second second second second								CNP	SOOZ	-058
Building/Site Address	302 South 6t	th Avenue	Ð		Parcel No. o USGS Local	5000000	11.07.26.001.004 [Book 190/630; 20		Field No	. 1-4.4
Owner and Address, if diff	ferent		id Lucy x 548, C	Elliott Dzark MO				Constru	ction Date	1944
Historic Name	or Function	residen	nce			Cu	urrent Function	residenc	e	
Architectural Form/Style	Roof	Sto	ories	Porches	Bidg Dimens & Lot Size		Materials: Foundation		terials: ior Walls	Materials: Roof
Massed L-plan	gable front	1		1 open	Bldg: 34' X 30 Lot: 75' X 123		concrete block & stone	wood o	ladding	asphalt shingle
Ancillary Structures	Constr Date	ruction e(s)	Roof		Bidg Dimensions		Materials: Foundation	Mater Exterior		Materials: Roof
NONE										



Roll 8409/Exp 36

**Description:** Single story facing west with low pitched gable front and side, short eave rake, porch in ell, large stone fireplace chimney in exterior right gable. These are features McAlester terms modern minimal traditional. Windows are one over one single hung, one in front gable and a pair in porch elevation. Door is modern. Porch roof is the extended principle roof supported by decorative wood posts with simple railing. Basement in left measuring 15 by 30 feet.

Significance: Typical example of post-war minimalist traditional house style, as described by McAlester (1984).

### **Bibliographic Sources:**

Christian County Tax Assessor

n.a. Christian County Tax Records. Christian County Courthouse, Ozark, Missouri.


### McAlester, Virginia and Lee McAlester

1996 A Field Guide to American Houses. NY: Alfred A. Knopf, Inc.

#### Sizemore, Jean 1994



Building/Site Address	304 South 6	ith Avenu	ie		Parcel No. USGS Loc		11.07.26.001 [Book 173/30		Field	No.	1-4.5
Owner and Address, if diff	erent		l and Tha 4851, Sp		tley MO 65808			Constru	ction Da	te	1939
Historic Name	or Function	reside	nce			C	urrent Functio	n residenc	e		
Architectural Form/Style	Roof	Sto	ries Po	orches	Bldg Dimens & Lot Siz		Materials: Foundation	Materi Exterior		Materials Roof	
Square plan	hipped gable	1	10	entry	Bldg: 27' X 26 Lot: 90' X 123		concrete	wood she	athing	asph	alt shingle
Ancillary Structures	Constru Date		Roof(s		Bldg imensions		aterials: undation	Materia Exterior \			Materials: Roof
NONE											



**Description:** Single story small square plan, facing west, with hipped gable, with hipped gable roof over entry porch supported by brackets at wall and two modern decorative metal posts. Rafter ends exposed on facade eaves, and the porch roof. Door is fully glazed divided light. One over one single hung window appears on right, and on left is large fixed pane flanked by vertical one over one single hung windows. Chimney located in center, on rear slope.

Significance: Contributes to the historic streetscape here, and represents an atypical small house design in historic Ozark.

### **Bibliographic Sources:**

Christian County Tax Assessor

n.a. Christian County Tax Records. Christian County Courthouse, Ozark, Missouri.

#### Gordon-Van Tine Company

1992 117 House Designs of the Twenties. Republication of Gordon-Van Tine Homes, 1923. NY: Dover Press, Inc.

#### McAlester, Virginia and Lee McAlester

1996 A Field Guide to American Houses. NY: Alfred A. Knopf, Inc.

#### Sears, Roebuck and Co.

1991 Small Houses of the Twenties: The Sears, Roebuck 1926 House Catalog. Unabridged Reprint. NY: Dover Publications, Inc.

#### Sizemore, Jean



Building/Site Address	305 South 6t	n Avenue			Parcel No. USGS Loca		11.07.26.001.00 [Book 163/277; 1		Field	No.	1-5.1
Owner and Address, if diff	erent	Elise ( PO Bo	Crain x 455, Oz	ark MO				Constru	ction Da	te	1931
Historic Name	or Function	residen	ce			C	urrent Function	residenc	e		
Architectural Form/Style	Roof	Sto	ries Po	rches	Bldg Dimens & Lot Size		Materials: Foundation	Materi Exterior		M	aterials: Roof
Rectangle plan, Colonial Reviva	side gabled	1 2	1 e	ntry	Bldg: 32' X 25 Lot: 315' X 13		concrete	frame w/v siding	/inyl	wood	shakes
Ancillary Structures	Constru Date		Roof(s)		Bldg Dimensions		Materials: Foundation		rials: or Walls	1	Materials Roof
NONE											



Roll 8402/Exp 23

Description: Two story Colonial Revival, facing west, with side gabled shake roof. Prominent entry has pediment porch roof supported by two columns. Door is oval glazed modern replacement. Straight sidewalk further accentuates the entry. Windows are double hung with multiple panes in both sashes, ranked three on second story, two on either side of entrance on first level. Room size additions on right elevation, and on rear. Chirnneys located in center on rear slope, and on left ridge.

Significance: Typical example of the architectural style, and one of only two colonial revival structures in historic area of Ozark. Prominence was rarely expressed in Ozark with such a large and stylish building.

### **Bibliographic Sources:**

Christian County Tax Assessor

n.a. Christian County Tax Records. Christian County Courthouse, Ozark, Missouri.

#### Harris, Cyril M.

1998 American Architecture: An Illustrated Encyclopedia. NY: W. W. Norton & Company.

### McAlester, Virginia and Lee McAlester

1996 A Field Guide to American Houses. NY: Alfred A. Knopf, Inc.

#### Walker, Lester

1997 American Shelter. Woodstock, NY: The Overlook Press.



					and the second second	- and a		CA	JASC	200	-06
Building/Site Address	308 South 6	th Avenue	e		Parcel No. or USGS Locale		11.07.26.001.004 [Book 174/856; 18		Field	No.	1-4.6
Owner and Address, if diff	erent	Gerald ( 1711 Sc			Ozark MO			Constru	ction Da	te	1912
Historic Name	or Function	resider	nce			Cu	Irrent Function	residenc	e		and the second second
Architectural Form/Style	Roof	Stor	ries	Porches	Bldg Dimensio & Lot Size	ons	Materials: Foundation	Materi Exterior		M	aterials: Roof
Massed box	hipped	1½		1 open	Bldg: 34' X 32' Lot: 170' X 150	)'	concrete	wood clad	dding	asph	alt shingle
Ancillary Structures	Constr Date		Roof		Bldg imensions		Materials: Foundation		rials: or Walls		Materials: Roof
NONE											



Roll 9699/Exp 22

Description: One and one-half story hipped roof bungalow, facing west. Porch is full width integral, its roof supported by tapered columns set on brick pedestals with wood railing. Hipped roof has exposed rafter ends and slight flare at corner eaves. Large two-room addition on rear elevation. Hipped roof dormer has exposed rafter ends, corner boards, and a pair of one over four vertical lights, single hung. First level facade has large fixed window with multiple divided lights. Door is fully glazed and with divided lights. Chimney is on left slope.

Significance: A typical example of bungalow, or Craftsman styling popular in the country beginning in the teens. It is rare that a new style would be expressed in Ozark in concurrence with national trends.

**Bibliographic Sources:** 

Christian County Tax Assessor

Christian County Tax Records. Christian County Courthouse, Ozark, Missouri. n.a.

McAlester, Virginia and Lee McAlester

A Field Guide to American Houses. NY: Alfred A. Knopf, Inc. 1996



Building/Site Address	101 North 6th	n Street			Parcel No USGS Loc	C	11.06.23.003 [Book 142/6	3.010.012	Field		3-10.12
Owner and Address, if diffe	rent		and Sonya E ning, Marsh		0 65706			Constru	ction Da	ite	c. 1930
Historic Name o	r Function	residenc	e			Cu	urrent Functi	on residen	ce		
Architectural Form/Style	Roof	Stor	ies Porc	hes	Bldg Dimen: & Lot Siz		Materials Foundatio	-		M	aterials: Roof
Rectangle plan bungalow	hipped gable	1	1 ope		Bldg: 28' X 4 Lot: 96' X 18		concrete	wood fra w/stucco		asph	alt shingle
Ancillary Structures	Constru Date		Roof(s)	Din	Bldg nensions	1.	aterials: undation	Materia Exterior			Materials Roof
NONE											



### **Bibliographic Sources:**

Christian County Tax Assessor

Christian County Tax Records. Christian County Courthouse, Ozark, Missouri. n.a.

Harris, Cyril M.

1998 American Architecture: An Illustrated Encyclopedia, NY: W. W. Norton & Company.

Jester, Thomas C., editor

1995 Twentieth-Century Building Materials: History and Conservation. McGraw-Hill Companies.

### McAlester, Virginia and Lee McAlester

A Field Guide to American Houses. NY: Alfred A. Knopf, Inc. 1996

Walker, Lester

1997 American Shelter, Woodstock, NY: The Overlook Press.

Description: Single story facing west with bungaloid styling. Roof is hipped gable in facade, porch, and left projected wing. Partial porch is in left half of facade, its roof supported by wood piers set on concrete pedestals, no railing. Primary windows are divided with geometric pattern in upper glazing, over single pane, and are single hung. Chimney in left exterior elevation and a second in center slope. Door is modern replacement. Exterior is stucco. The low linear massing nicely fills this corner lot.

Significance: This is a unique example of bungaloid styling in historic Ozark. It is unique because of the persistent conservative choices of dwelling styles by the citizens here, the Bungalow representing experimentation rarely seen in historic Ozark.



Building/Site Address	103 North 6th	n Street			Parcel I USGS L		11.06.23.0 [Book 113/	03.010.013 142]	Field N	lo.	3-10.13
Owner and Add	ress, if differ	rent R	uth Forg	ley				Constru	ction Date	9	c. 1900
Historic Name	or Function	residen	ice			Cu	rrent Functio	n residenc	e		
Architectural Form/Style	Roof	Sto	ories f	Porches	Bldg Dimens & Lot Siz	9999000000 a	Materials: Foundatio			Materials: Roof	
Hall and parlor	gable side	1	1	open	Bldg: 32' X 1. Lot: 96' X 18		concrete	wood fran asbestos		aspha	alt shingle
Ancillary Structures	Constr		Roof(		Bidg imensions		terials: Indation	Materia Exterior V		1	Materials: Roof
NONE											

**Description:** Single story hall and parlor (two rooms wide, one deep) with rear additions, side gabled, facing east. Open porch is extended shed roof, breaking away from principle roof above roof line, and is supported by simple corner posts. One over one double hung windows are on either side of center door.

Significance: Typical hall and parlor plan, a small and simple dwelling common to the Ozarks and regions

Flue located on ridge, off center right.



Roll 8547/Exp 12

## **Bibliographic Sources:**

Christian County Tax Assessor

n.a. Christian County Tax Records. Christian County Courthouse, Ozark, Missouri.

# McAlester, Virginia and Lee McAlester

1996 A Field Guide to American Houses. NY: Alfred A. Knopf. Inc.

#### Sizemore, Jean

1994

Ozark Vernacular Houses: A Study of Rural Homeplaces in the Arkansas Ozarks, 1830-1930. Fayetteville: University of Arkansas Press.

south.



104 North 6th	n Street						Field I	No. 3-9.1
Owner and Robert E. Wilson PO Box 58, Crane								e 1909
or Function	residence			Cu	urrent Functi	on resider	nce	
Roof	Stories	Porches						Materials: Roof
		1 open	<b>U</b>		concrete block	wood cla	adding	asphalt shingle
		oof(s)	Bldg Dimensions					Materials: Roof
	erent or Function Roof hipped with cross gable Constr	rement     PO Box 58,       or Function     residence       Roof     Stories       hipped with cross gable     1½	Robert E. Wilson PO Box 58, Crane MO       or Function     residence       Roof     Stories     Porches       hipped with cross gable     1½     1 open       Construction     Roof(s)	USGS Loca       Interview     USGS Loca       Robert E. Wilson PO Box 58, Crane MO 65633       or Function     residence       Roof     Stories     Porches     Bldg Dimens & Lot Siz       hipped with cross gable     1½     1 open     Bldg: 44' X 28 Lot: 130' X 31       Construction     Roof(s)     Bldg	Robert E. Wilson PO Box 58, Crane MO 65633       or Function     residence       Roof     Stories     Porches     Bldg Dimensions & Lot Size       hipped with cross gable     1½     1 open     Bldg: 44' X 28' Lot: 130' X 310'       Construction     Roof(s)     Bldg     Mage	USGS Locale       [Book 134/61         Robert E. Wilson PO Box 58, Crane MO 65633         or Function       residence       Current Function         Roof       Stories       Porches       Bldg Dimensions & Lot Size       Materials Foundation         hipped with cross gable       1½       1 open       Bldg: 44' X 28' Lot: 130' X 310'       concrete block         Construction       Roof(s)       Bldg       Materials:	ID4 North 6th Street       USGS Locale       [Book 134/615; 280/897]         Robert E. Wilson PO Box 58, Crane MO 65633       Constru-         residence       Current Function       residence         Roof       Stories       Bldg Dimensions & Lot Size       Materials: Foundation       Materials: Exterior         hipped with cross gable       1½       1 open       Bldg: 44' X 28' Lot: 130' X 310'       concrete block       wood classical         Construction       Roof(s)       Bldg       Materials:       Materials:       Material	ID4 North 6th Street       USGS Locale       [Book 134/615; 280/897]         Robert E. Wilson PO Box 58, Crane MO 65633       Construction Date         residence       Materials: Foundation       Construction Date         Roof       Stories       Porches       Bldg Dimensions & Lot Size       Materials: Foundation       Materials: Exterior Walls         hipped with cross gable       1½       1 open       Bldg       Materials: Lot: 130' X 310'       Concrete block       wood cladding         Construction       Roof(s)       Bldg       Materials:       Materials:       Materials:



**Description:** One and one-half story hipped with gable wing, facing west, additions to rear elevations. Gable has short returns, and porch roof is dropped and a shed supported by classical columns, no railing. Door has transom, and all windows are one over one single hung. One hipped dormer in facade slope. Chimney in rear center slope of hipped wing.

Significance: This is a most typical dwelling design in historic Ozark, contributing well to the historic streetscape.

.....

## Bibliographic Sources:

Christian County Tax Assessor

n.a. Christian County Tax Records. Christian County Courthouse, Ozark, Missouri.

#### McAlester, Virginia and Lee McAlester

1996 A Field Guide to American Houses. NY: Alfred A. Knopf, Inc.

#### Sizemore, Jean



Building/Site Address	108 North 6th	n Street				Parcel No. or 11.06.23.003.00 USGS Locale [Book 229/698;			Field N	d No. 3-	
Owner and Address, if different Johnny Ray Hol					huber	Construc	tion Date	B	c. 1900		
Historic Name	or Function	resider	nce			Cu	urrent Function	n residenc	e		
Architectural Form/Style	Roof	Sto	ories	Porches	Bldg Dimens & Lot Size		Materials: Foundation				terials: Roof
Massed plan	gable	1		3 open	Bldg: 32' X 28 Lot: 60' X 183		stone	wood clad	lding	asphalt shingl	
Ancillary Structures	Constr Date		Root		Bidg imensions	Materials: Foundation		Materials: Exterior Walls		N	laterials: Roof
NONE											



Roll 8278/Exp 17

Description: Single story gabled front and side with open porches on three corners. On left corner is a small corner porch beneath the principle roof, supported by single spindle post, no railing. Primary porch and entry is on right corner which has dropped shed roof supported by three spindle posts, no railing. Entry is on angle. A rear porch is located on street, is covered by dropped shed roof supported by modern wood posts, no railing. This is a very plain small house with few details other than porches. Only three windows visible, one on each primary elevation. These are one over one double hung.

Significance: This building represents the southern rural vernacular in Ozark, with its simplistic design but stress on outside living space with such numerous porches. It contributes to the historic streetscape by virtue of its visibility within a large corner lot.

# **Bibliographic Sources:**

Christian County Tax Assessor

Christian County Tax Records. Christian County Courthouse, Ozark, Missouri. n.a.

McAlester, Virginia and Lee McAlester

1996 A Field Guide to American Houses. NY: Alfred A. Knopf, Inc.

Sizemore, Jean



Building/Site Address	104 North 8th S	4 North 8th Street					Parcei No. or 11.06.23.003 USGS Locale [Book: 177/1			No.	3-10.11
Owner and Address, if different Patrick and Dorcas S					irs	Constructio				Date c. 1	
Historic Name	e or Function	residenc	e				Current Fu	inction	residence		
Architectural Form/Style			Stories Porches		Bldg Dimensions & Lot Size		Materials: Foundation		aterials: rior Walls	Materials: Roof	
U-plan	front gables	11/2	1 ope		dg: 34' X 2 ot: 96' X 18		concrete block		wood frame w/vinyl siding		alt shingle
Ancillary Structures	Construction Date(s)		Roof(s)				terials: indation	Materials: Exterior Walls		Materials	



Roll 9697/Exp 20

U-plan with front gables, center block Description: is hipped, with extended porch roof. Porch in U has three single classical columns with steps and entry on left end, with single light transomed door, and single one over one window. All windows are one over one, a double set on right gable, single on left, smaller singles in attic. All windows shuttered. Gable eaves return. Chimney on right eave end. Remodeled in 1945.

Significance: Atypical house plan for Ozark. The only one of its type in the survey area. It exemplifies an era of prosperity and growth throughout the region, and the unusual plan would call attention to the stylistic concerns of its owners.

### **Bibliographic Sources:**

Christian County Tax Assessor Christian County Tax Records. Christian County Courthouse, Ozark, Missouri. n.a.

McAlester, Virginia and Lee McAlester

1996 A Field Guide to American Houses. NY: Alfred A. Knopf, Inc.



Building/Site Address	105 North 81	h Street			Parcel N USGS L		11.06.23.00 [Book 95/5			Field	No.	3-10.7
Owner and Address, if diff	erent		k John & Ca 731, Ozark		man				Construc	tion Da	te	1912
Historic Name	or Function	residen	се			Cur	rent Functio	n	residenc	e		
Architectural Form/Style			ies Por	ches	Bidg Dimer & Lot Si		Materials: Foundation		Materials: Exterior Walls		Materials: Roof	
L-massed plan	hipped with cross gable		1 scr	eened	Bldg: 28' X 3 Lot: 180' X 9		concrete block & sto	ne	frame w/vinyl siding		asph	alt shingle
Ancillary Structures			Roof(s)	Bldg Dimensions			terials: ndation	Materials: Exterior Walls			Materials: Roof	
NONE												



Description: One and one-half storied hipped roof with cross through gables, facing north. Gabled dormer in hip has one over one metal replacement window. Gable end return, and porch roof is dropped shed with screened framework. Modern remodel resulted in tabular brick ashlar on facade foundation and one over one metal replacements. Chimney in hip on front slope.

Significance: Despite some surface alterations, building retains its original shape and contribution to the historic streetscape.

Roll 8547/Exp 8

### **Bibliographic Sources:**

Christian County Tax Assessor

n.a. Christian County Tax Records. Christian County Courthouse, Ozark, Missouri.

#### McAlester, Virginia and Lee McAlester

1996 A Field Guide to American Houses. NY: Alfred A. Knopf, Inc.

## Sizemore, Jean



Building/Site Address	106 North 8th				cel No. or SS Locale					Field	No.	3-10.10
Owner and Address, if diff	erent		arles and Te Box 597, C	exie Jo Dunn zark MO					Construe	ction Da	ite	c. 1900
Historic Name	or Function	esidence	e			Cu	rrent Func	tion	residenc	e		
Architectural Form/Style	Roof	Storie	es Porci		Dimension Lot Size	ns	Materia Foundat		Materials: Exterior Walls		Material Is Roof	
Rectangle plan short facade	gable front & wing	1	1 ope		22' X 58' 6' X 108'		stone, concrete l	olock	frame w/ vinyl siding		asphalt shingl	
Ancillary Structures	Construc Date(s		Roof(s)	Bldg Dimensi		Materials: Foundation			Materials: Exterior Walls			Materials: Roof
NONE												



Description: Single story linear T-plan, facing west, with gabled front and side wing, plus a gabled porch roof located at right corner. The porch roof is supported by classical columns with no railing. Large addition to rear elevation with dimensions of 31' X 16'. Windows are one over one double hung, in pairs on gabled facade, on long porch elevation, and in side elevations. One single of the same configuration in short porch elevation.

Significance: A typical house style in Ozark, the gable front and wing as one of the most common here and throughout the Ozarks. It contributes to the historic streetscape through its age, integrity, and massing.

Roll 8547/Exp 10

## **Bibliographic Sources:**

Christian County Tax Assessor

n.a. Christian County Tax Records. Christian County Courthouse, Ozark, Missouri.

McAlester, Virginia and Lee McAlester

A Field Guide to American Houses. NY: Alfred A. Knopf, Inc. 1996

#### Sizemore, Jean

1994



Building/Site Address	109 North 8th Street				Parcel No. or         11.06.23.003.010.           USGS Locale         [Book 174/16; 198/]				Field N	0.	3-10.5							
Owner and Add	ress, if differe	nt E	Elizabeth An	derson Dillo	on			Co	onstruction Da	<b>)ate</b> 190								
Historic Name	or Function	resider	nce				Current Fu	nction	residence									
Architectural Form/Style	Roof		Stories	Porches		nensions t Size	Materials: Foundation		Materials: Exterior Walls		laterials: Roof							
Massed plan	hipped w/cros gables	s 1	1/2	1 open	Bldg: 40' Lot: 90' )		concrete		frame w/vinyl siding								asphalt shingle	
Ancillary Constructores Date(			Roof(s)	Bldg Dimensions					Materials: terior Walls		erials: loof							



Description: One and one-half storied massed plan, facing east, and occupying corner lot at West Church and North 8th streets. Roof is hipped with cross through gables, and parallel ridge. Triangle dormer has nonhistoric glazing. Wrap porch is covered by dropped shed roof supported by classical columns on wood floor, no railing. Three entrances access each building unit. Doors are paneled with single glazing and garland decor. Transoms are obscured by modern vinyl siding. Windows are one over one double hung throughout.

Significance: This is a typical house style of the 1900s Ozark. a style repeated throughout the historic areas.

**Bibliographic Sources:** 

Christian County Tax Assessor

Christian County Tax Records. Christian County Courthouse, Ozark, Missouri. n.a.

McAlester, Virginia and Lee McAlester

1996 A Field Guide to American Houses. NY: Alfred A. Knopf, Inc.

Sizemore, Jean



Building/Site Address	205 South 9th St	reet		Parcel I USGS L		11.05.22.004 [Book: 175/7]		Field	No.	4-4.11
Owner and Add	ress, if different	Charle	es and Conni	e Powell			Constru	iction Da	te	1872
Historic Name	or Function re	sidence			Cu	rrent Function	residen	ce	-	
Architectural Form/Style	Roof	Stories	Porches	Bldg Dimen & Lot Siz		Materials: Foundation	Mater Exterio		M	aterials: Roof
L-plan	gable front & wing	1½	1 open	Bldg: 28' X 2 Lot: 140' X 1		concrete	wood cla	adding	asph	alt shingle
Ancillary Structures	Constructi Date(s)	Contraction of the second second	oof(s)	Bldg Dimensions		terials: Indation	Materi Exterior			Materials: Roof
NONE										



**Description:** One and one-half story L-plan, facing north with gable front and wing, and extended gabled porch roof over ell porch, supported by classical columns. Door is multiple pane glazed in upper half and paneled. Building is located on street corner that borders it on the left and rear elevations, so it does not face a street, but the lot adjacent to the north. Large addition appears on right elevation, but because view of house if from the northwest corner, it does not adversely affect the historic quality.

Significance: Typical gable front and wing house, its age, massing, and style making it a contributing building to the terminus of historic West Walnut Street.

**Bibliographic Sources:** 

Christian County Tax Assessor

n.a. Christian County Tax Records. Christian County Courthouse, Ozark, Missouri.

McAlester, Virginia and Lee McAlester

1996 A Field Guide to American Houses. NY: Alfred A. Knopf, Inc.

Sizemore, Jean

1994 Ozark Vernacular Houses: A Study of Rural Homeplaces in the Arkansas Ozarks, 1830-1930. Fayetteville: University of Arkansas Press.





							CA	ASDO	52-1	07	2
Building/Site Address	401 South 10	)th Avenu	ie		Parcel N USGS L		11.07.26.00 [Book 124/6	5.5.53 militaria militaria (h. 1900).	Field	No.	1-8.1
Owner and Address, if diff	erent	Nan Pit PO Box		zark MO				Constru	ction Da	te	c. 1920
Historic Name	or Function	residen	ice			Cu	rrent Function	residenc	ce		
Architectural Form/Style	Roof	Sto	ries	Porches	Bldg Dimens & Lot Siz		Materials: Foundation	Mater Exterior		M	laterials: Roof
T-plan	gable front & wings	11/2		1 open	Bldg: 32' X 4 Lot: 150' X 12		stone	hardboar	d lap	asph	alt shingle
Ancillary Structures	Constr Date	uction e(s)	Roof		Bldg Dimensions		terials: ndation	Materia Exterior	Station		Materials: Roof
NONE											



Description: One and one-half storied gable front and wing house, facing north, . As an asymmetrical T-plan, with rear additions, its open wrap porch curves around right arm of T. It has a dropped hipped roof supported by tapered wood piers with spindle railing., lattice between porch floor and grade. Its windows are all one over one double hung, the entry has multiple paned wood door with transom. Building occupies major street. corner site.

Significance: Represents a typical gable and front plan, so well represented in historic Ozark. The building's position on a busy street corner at the southeast corner of survey deems it a especially contributory to the historic streetscape.

### Bibliographic Sources:

Christian County Tax Assessor

Christian County Tax Records. Christian County Courthouse, Ozark, Missouri. n.a.

McAlester, Virginia and Lee McAlester

1996 A Field Guide to American Houses. NY: Alfred A. Knopf, Inc.

### Sizemore, Jean

1994

Ozark Vernacular Houses: A Study of Rural Homeplaces in the Arkansas Ozarks, 1830-1930. Fayetteville: University of Arkansas Press.



								CNAS	00	2 - (	07.	3
Building/Site Address	101 East Brick	Street				Parcel I USGS L		003.025.00		Field	No.	3-25.2
Owner and Add	ress, if differen	t Sa	arah Fo	orgey				Con	structi	ion Dat	te	c. 1900
Historic Name	or Function	resid	ence				 Current	Function	resid	dence		
Architectural Form/Style	Roof	Sto	ries	Porch	es B	ldg Dimen & Lot Siz	Material Foundati		aterial erior W	838 Content (1996)	N	laterials: Roof
Rectangle plan	side gable	1		1 oper		ldg: 32' X 2 ot: 84' X 1	stone	wood	d cladd	ling	asph	alt shingle
Ancillary Structures	Construc Date(s		Roo	of(s)		Bldg ensions	 terials: ndation	Mate Exterio	erials: or Wall	ls	N	laterials: Roof
NONE												

Description: Rectangle plan facing west, single story with side gables, an extended porch roof supported by classical columns and modern iron railing.

entrances, one on facade and one on right side off porch. Facade windows are two over two single hung, two on either side of primary door, which also has single light transom. Two additions off rear elevation, the north measuring 18 feet wide and 10 feet deep, and the south addition measures 14 feet wide by 12 feet deep. Garage is two bay with pedestrian entrance, gabled roof, set to

Significance: This is a typical simple small house style of turn of the century Ozark. Located ne block north of courthouse square it occupied an important proximity to

rear and north of dwelling, facing south.

political and commercial activities





**Bibliographic Sources:** 

Christian County Tax Assessor Christian County Tax Records. Christian County Courthouse, Ozark, Missouri. n.a.

### McAlester, Virginia and Lee McAlester

1996 A Field Guide to American Houses. NY: Alfred A. Knopf, Inc.

Sanborn Map

1900	Ozark,	Christian	County,	Missouri,	July	1900.	New	York:	Sanborn-F	Perris M	lap Co	ompany	

- Ozark, Christian County, Missouri, October 1906. New York: Sanborn Map Company. 1906
- 1914 Ozark, Christian County, Missouri, October 1914. New York: Sanborn Map Company.
- 1930 Ozark, Christian County, Missouri, August 1930. New York: Sanborn Map Company.

### Sizemore, Jean

1994

Ozark Vernacular Houses: A Study of Rural Homeplaces in the Arkansas Ozarks, 1830-1930. Fayetteville: University of Arkansas Press.

Two



							CNAS	200	-0	74
Building/Site Address	206 East Brick			Parcel No. USGS Loca	00000000000	11.06.23.003.02 [283/103; 301/92		Field I	No.	3-27.3-1
Owner and Add	ress, if different	Teresa	Wilson				Construc	tion Date	e	1940
Historic Name	or Function res	sidence			С	urrent Function	residence	•		
Architectural Form/Style	Roof	Stories	Porches	Bldg Dimens & Lot Size		Materials: Foundation	Materia Exterior V	198 198 (second second s		aterials: Roof
Massed plan, Tudor Style	gable front	1½	1 entry	Bidg: 28' X 36 Lot: 75' X 96'	1	concrete	frame w/vi siding	nyl	aspha	alt shingle
Ancillary Structures	Construction Date(s)	on Ro	oof(s)	Bldg Dimensions		Materials: Foundation	Mater Exterior			Viaterials: Roof
NONE										



Description: One and one-half story with dominant front gable, facing north. Principle roof line is flared at right eave, with very shallow eave overhang. Walled, gable front dormer occurs at right, above sloping eave. Entrance is at right, is arched and door s wood boards with small divided light, no roof or overhang. Windows in facade are eight over eight on first level, and two verticals with multiple panes topped by fan light. Window in dormer is divided.

Significance: This is a typical, simplified Tudor styling, a typical choice of pre-war house design, and a popular one in historic Ozark.

### **Bibliographic Sources:**

Christian County Tax Assessor n.a. Christian County Tax Records. Christian County Courthouse, Ozark, Missouri.

### McAlester, Virginia and Lee McAlester

1996 A Field Guide to American Houses. NY: Alfred A. Knopf, Inc.

### Sanborn Map

- 1906 Ozark, Christian County, Missouri, October 1906. New York: Sanborn Map Company.
- 1914 Ozark, Christian County, Missouri, October 1914. New York: Sanborn Map Company.
- 1930 Ozark, Christian County, Missouri, August 1930. New York: Sanborn Map Company.



Building/Site Address		West Brick	Street			Parcel N USGS L		11.06.23.003 [Book: 174/2		2 Field	l No.	3-18.2
Owner and Address, if d	fferent	t	Jani 305	s K. Riggin East Miller	s & Hali Road, F	na Wilson Republic MC	65738	3	Con	struction Da	ate	c. 1900
Historic Na	ne or F	unction	residen	се				Current Fu	nction	day care fa	acility	
Architectura Form/Style	d	Roof	Storie	s Porci	nes B	ldg Dimens & Lot Siz		Materials: Foundation		terials: rior Walls	N	laterials: Roof
T-plan	g	able	1½	2 ope		ldg: 16' X 3 ot: 128' X		stone	wood	cladding	aspł	nalt shingle
Ancillary		Construc Date(s		Roof(s)		lldg		terials: ndation		terials: ior Walls		Materials: Roof
NONE												



Description: One and one-half stories with gable front and wings, in T-plan, and large, compound additions to rear. Porches in both ells, on east and west elevations. Porch roofs are extended, supported by spindle posts with bracketing and decorative friezes, and spindle railing. Gabel ends have short returns. Windows are one over one double hung throughout, except in primary gabled facade which has a 1/3 size fixed pane over one single hung, and the upper story has small one over one single hung.

Significance: Represents classic gable and wing style, the most popular southern influenced dwelling style in historic Ozark.



### **Bibliographic Sources:**

Christian County Tax Assessor

n.a. Christian County Tax Records. Christian County Courthouse, Ozark, Missouri,

McAlester, Virginia and Lee McAlester

1996 A Field Guide to American Houses. NY: Alfred A. Knopf, Inc.

Sanborn Map

- 1900 Ozark, Christian County, Missouri, July 1900. New York: Sanborn-Perris Map Company.
- 1906 Ozark, Christian County, Missouri, October 1906. New York: Sanborn Map Company.
- 1914 Ozark, Christian County, Missouri, October 1914. New York: Sanborn Map Company.
- 1930 Ozark, Christian County, Missouri, August 1930. New York: Sanborn Map Company.


Sizemore, Jean

1994

Ozark Vernacular Houses: A Study of Rural Homeplaces in the Arkansas Ozarks, 1830-1930. Fayetteville: University of Arkansas Press.



Building/Site Address	305 East Brick			Parcel No USGS Lo		11.06.23.00 [Book: 127/		7 Fie	eld No.	3-26.7
Owner and Add	lress, if differe	nt F	ansy L. Groves	5			Con	struction	Date	1910
Historic Name	or Function	resid	dence			Current F	unction	resident	e	
Architectural Form/Style	Roof	Stori	es Porches	Bldg Dimension & Lot Size	S	Materials: Foundation		erials: or Walls	M	aterials: Roof
L-plan	gable front & wing	1½	1 open	Bldg: 28' X 29 Lot: 64' X 96'		tone faced concrete block		cladding	asphal	t shingle
Ancillary Structures	Constru Date(		Roof(s)	Bldg Dimensions		terials: ndation	Mater Exterio		M	aterials: Roof
NONE										



**Description:** Gable front and wing facing south, with open porch on front facade. Gable has low pitch, returns. Porch roof is dropped hip with low pitch pediment, supported by modern decorative iron upright posts and railing. Windows are one over one metal replacements, except in upper story which is a pair of one over one double hung. Chimney is center set.

Significance: This gable front and wing is representative of the most common dwelling design in historic Ozark.

Bibliographic S	ources:
Christian County	Tax Assessor
n.a.	Christian County Tax Records. Christian County Courthouse, Ozark, Missouri.
Collier, William N	l.
1946	Ozark and Vicinity in the Nineteenth Century. Published by the author, Ozark, Missouri.
McAlester, Virgir	nia and Lee McAlester
1996	A Field Guide to American Houses. NY: Alfred A. Knopf, Inc.
Sanborn Map 1914 1930	Ozark, Christian County, Missouri, October 1914. New York: Sanborn Map Company. Ozark, Christian County, Missouri, August 1930. New York: Sanborn Map Company.
Sears, Roebuck	and Co.
1990	Sears, Roebuck Home Builder's Catalog: The Complete Illustrated 1910 Edition. NY: Dover Publications, Inc.
Sizemore, Jean	Ozark Vernacular Houses: A Study of Rural Homeplaces in the Arkansas Ozarks, 1830-1930. Fayetteville:
1994	University of Arkansas Press.



Building/Site Address	Masonic Bui 101-103 Eas			10.00	Parcel No. or ISGS Locale		.23.003.024. ( 124/390; 46		100 1700	ield No.	3-24.2-4
Owner and Address, if diff	ierent				Ozark (101 Eas 905, Ozark (10			Cons	truction	Date	1897
Historic Name	or Function		f Ozark; Tel House; Mas		e Company; Cl .odge	ark	Current	Function	offices	& reside	ntial
Architectural Form/Style	Roof	Sto	ries Por	ches	Bidg Dimens & Lot Siz		Materials Foundatio		terials: rior Wall		laterials: Roof
commercial	flat	3	1 en	try	Bldg: 40' X 7 Lot: 40' X 90		limestone	brick I	masonry	bitur	mul & tar
Ancillary Structures		ruction te(s)	Roof(s)		Bldg Dimensions		terials: indation		erials: or Walls		Materiais: Roof
NONE											



### **Bibliographic Sources:**

Christian County Centennial, Inc.

- 1959 Christian County: Its First 100 Years. Written and published by Christian County Centennial Committee, Ozark, Missourí.
- Christian County Tax Assessor

n.a. Christian County Tax Records. Christian County Courthouse, Ozark, Missouri.

### Collier, William N.

1946 Ozark and Vicinity in the Nineteenth Century. Published by the author, Ozark, Missouri.

#### Doss, Mary (Brown)


1979 Ozark: Now & Then: History 1895-1965. Published by author, Ozark, Missouri.

**Description:** Three story sand brick masonry building, two building units wide. It occupies a street corner in the center, north side of courthouse square. Decorative brick cornice adorns the facade, and all upper story windows have arched masonry hoods. It is large and symmetrical with a fenestration rhythm on two upper stories of nine by three feet windows with arched brick lintels and limestone sills. These occur on two elevations facing streets, the rear windows mostly filled historically with brick masonry. Store front in comer building is relatively intact with exception of transom light covered with plywood. Store front in east building has been configured with new metal door, pilasters and transom framing is intact, but currently obscured. Entry to upper floors is in facade, its transom also obscured and modern commercial metal door currently in use.

Significance: This was the first three story brick building constructed in Ozark. Its third floor was financed and leased for one hundred years by the Masonic Temple. A Masonic emblem of carved limestone marks the building facade at the third floor level. The second floor housed the first telephone office, and the rear section was the Clark Opera House. The first floor corner building was the Bank of Ozark, the first bank in the village operated by a prominent Ozark native, Jeff Breazeale, the building's builder and original owner. Sanborn Map
1900
1906
Ozark, Christian County, Missouri, July 1900. New York: Sanborn-Perris Map Company.
1906
Ozark, Christian County, Missouri, October 1906. New York: Sanborn Map Company.
1914
Ozark, Christian County, Missouri, October 1914. New York: Sanborn Map Company.
1930
Ozark, Christian County, Missouri, August 1930. New York: Sanborn Map Company.

### Williams, John Eutsler

1988 By-Gone Days: Ozark in the Ozarks of Missouri. Published by author.



						and the second			Cr	VASC	502	-078
Building/Site Address	Turner Buil 105 East C	0	eet			Parcel No. or USGS Locale		1.06.23.003.02 Book 177/175;		Field	I No.	3-24.4
Owner and Address, if diff	ferent			ine Dowo x 905, O		MO			Constru	uction Da	ate	c. 1914
Historic Name	or Function	Turner	r Buildi	ing, com	mer	cial	Cu	urrent Functio	n offices			
Architectural Form/Style	Roof	Stori	ies	Porch	es	Bidg Dimens & Lot Siz		Materials: Foundation	Mate Exterio		M	aterials: Roof
commercial	flat	2		1 entry		Bldg: 20' X 70 Lot: 20' X 96'	)'	stone	brick ma	asonry	tar &	gravel
Ancillary Structures		truction ite(s)	Ro	of(s)	D	Bldg Jimensions		aterials: undation	Materi Exterior			Materials: Roof
NONE												



Description: Two story commercial building of glazed red brick masonry on a stone foundation. It has a decorative brick cornice that steps back to facade plane. Horizontal rows of but and finished limestone are at signboard level, just above the second story window lintels, just above the cornice, and as wall cap (on facade only). Store front is intact, although transom lights currently obscured and painted. Entry is transomed door at left end of facade within recessed porch. Porch retains its original mosaic tile floor. Access to second story is by stairs located in building to the west, then through sliding metal fire door. Windows on second floor are one over one metal replacements, however, the configuration one over one configuration is historically correct. Windows on rear and east elevations vary in size, but are all two over two, historic metal in wood frame, arched wood lintels.

Significance: This is a typical early 20th century commercial building in size and design. It was built as Ozark was in a building era, replacing many of its wood frame commercial structures with brick. This building represents the increased economic success and expansion in the Ozark region in the early 20th century.

### **Bibliographic Sources:**

Christian County Centennial, Inc.

1959 Christian County: Its First 100 Years. Written and published by Christian County Centennial Committee, Ozark, Missouri.

Christian County Tax Assessor

n.a. Christian County Tax Records. Christian County Courthouse, Ozark, Missouri.

#### Doss, Mary (Brown)

1979 Ozark: Now & Then: History 1895-1965. Published by author, Ozark, Missouri.

### Sanborn Map

1914 Ozark, Christian County, Missouri, October 1914. New York: Sanborn Map Company.

1930 Ozark, Christian County, Missouri, August 1930. New York: Sanborn Map Company.



				Parcel I USGS L		11.06.23.003 [Book 139/16		Field No	3-27.3-2
lress, if differe	ent Free	e Will Baptis	st Church	1		_	Construct	ion Date	1919
or Function	Baptist C	hurch			Cu	rrent Function	Free Will	Baptist Ch	urch
Roof	Storie	es Porch	nes Bl			Materials: Foundation			Materials: Roof
gabled	2	1 entr				concrete	brick maso	nry as	sphalt shingle
		Roof(s)		~					Materials: Roof
	201 East Chur Iress, if different or Function Roof gabled Constru	201 East Church Street       Iress, if different     Free       or Function     Baptist C       Roof     Storie	Function     Baptist Church       Roof     Stories     Porch       gabled     2     1 entr       Construction     Roof(s)	201 East Church Street         Free Will Baptist Church         Terms if different         Free Will Baptist Church         Or Function         Baptist Church         Roof       Stories       Porches       Bit Church         gabled       2       1 entry       Bit Church         Construction       Roof(s)       Bit Church	201 East Church Street     USGS L       Iress, if different     Free Will Baptist Church       or Function     Baptist Church       Roof     Stories     Porches     Bldg Dimens       gabled     2     1 entry     Bldg: 53' X 8 Lot: 103' X 1       Construction     Roof(s)     Bldg	201 East Church Street     USGS Locale       Iress, if different     Free Will Baptist Church       or Function     Baptist Church       Roof     Stories     Porches     Bldg Dimensions       gabled     2     1 entry     Bldg: 53' X 84'     Lot: 103' X 140'       Construction     Roof(s)     Bldg     Ma	Integration Deprint Outputs       USGS Locale       [Book 139/16         Integration Deprint Outputs       Integration       Integration         Integration       Integration       Integration       Image: Integration       Integration         Integration       Free Will Baptist Church       Current Function         Or Function       Baptist Church       Current Function         Roof       Stories       Porches       Bldg Dimensions & Lot Size       Materials: Foundation         gabled       2       1 entry       Bldg: 53' X 84' Lot: 103' X 140'       concrete         Construction       Roof(s)       Bldg       Materials:	USGS Locale       [Book 139/167]         USGS Locale       [Book 139/167]         Iress, if different       Free Will Baptist Church       Construction         or Function       Baptist Church       Current Function         Roof       Stories       Porches       Bldg Dimensions & Lot Size       Materials: Foundation       Material Exterior V         gabled       2       1 entry       Bldg: 53' X 84' Lot: 103' X 140'       concrete       brick maso         Construction       Roof(s)       Bldg       Materials:       Materials	Integration Street       USGS Locale       [Book 139/167]         Integration Street       USGS Locale       [Book 139/167]         Integration Street       Construction Date         Integration Street       Construction Date         Integration Street       Free Will Baptist Church       Construction Date         Roof       Stories       Porches       Bldg Dimensions & Lot Size       Materials: Foundation       Materials: Exterior Walls         gabled       2       1 entry       Bldg: 53' X 84' Lot: 103' X 140'       concrete       brick masonry       as         Construction       Roof(s)       Bldg       Materials:       Materials:



Roll 9698/Exp 2

Description: Massive two story religious building of yellow and brown hued brick masonry. Roof is parapeted cross gabled, located on corner so each gable faces a street, but corner entrance faces southwest and courhouse square. Ground level story is utilitarian basement and offices, the sanctuary located on second story. The ground level story is concrete with stucco covering. Entry to sanctuary is on southwest corner, accessed by concrete steps rising to the second story doorway. Doorway is double wide with triangular pediment, and flanked by pilasters. Decorative features include turrets to either side of primary entry, concrete walled stair. Cut stone lines parapet, and wall corners have bracketed cornices. Windows are modern metal single fixed pane. Gothic arched stained glass windows located in the south facing gable end. Here there is one large window flanked on each side by smaller but identical arched windows. Modern addition of glass and steel erected in 1976, attached to the east elevation. This addition is incompatible in material and size, but visually the building is viewed from the Courthouse Square to the southwest, so the addition troubles but does not destroy the original feel of the corner facade.


Significance: This massive building is an important architectural anchor to the courthouse square. It repreents is one of three downtown neighborhood area churches remaining, its construction contemporaneous with the other three extant religious structures, the old Methodist Church (now Christian County Museum) across the street, and the Disciples of Christ Christian Church one block south. A massive religious structure such as this one, with not only its size but its detailing, is indicative of the religious devotion common of rural natives of the Ozarks geographical region. These things also signify the improved economic situation in Ozark in the early 20th century.

### Bibliographic Sources:

Christian County Tax Assessor n.a. Christian County Tax Records. Christian County Courthouse, Ozark, Missouri. Sanborn Map 1930 Ozark, Christian County, Missouri, August 1930. New York. Sanborn Map Company. Williams, John Eutsler 1988 By-Gone Days: Ozark in the Ozarks of Missouri. Published by author.



								l No.	3-28.4
dress, if differe	ent Chi	ristian Count	y Historical Society	/		Con	struction Da	ate	c. 1914
e or Function	Metho	dist Church			Current F	unction	Christian (	County	Museum
Roof	Stories	Porches			Materials: Foundation			N	laterials: Roof
gabled front & wing	1½	1 open			concrete bloc	k brick	masonry	asph	alt shingle
		Roof(s)	Bldg Dimensions						Materials Roof
	202 East Chur dress, if different e or Function Roof gabled front & wing Constru	202 East Church Street         dress, if different       Chr         e or Function       Metho         Roof       Stories         gabled front       1½	e or Function Methodist Church Roof Stories Porches gabled front & wing 1½ 1 open Construction Roof(s)	202 East Church Street     USGS Local       dress, if different     Christian County Historical Society       e or Function     Methodist Church       Roof     Stories     Porches     Bldg Dimens       gabled front & wing     1½     1 open     Bldg: 42' X 84 Lot: 47' X 150       Construction     Roof(s)     Bldg	USGS Locale     [Bot street       USGS Locale     [Bot street       dress, if different     Christian County Historical Society       e or Function     Methodist Church       Roof     Stories     Bldg Dimensions & Lot Size       gabled front & 1½     1 open     Bldg: 42' X 84' Lot: 47' X 150'       Construction     Roof(s)     Bldg     Mate	USGS Locale       [Book 105/346;         dress, if different       Christian County Historical Society         e or Function       Methodist Church       Current Fill         Roof       Stories       Porches       Bldg Dimensions & Lot Size       Materials: Foundation         gabled front & wing       1½       1 open       Bldg: 42' X 84' Lot: 47' X 150'       concrete bloc         Construction       Roof(s)       Bldg       Materials:	USGS Locale       [Book 105/346; 221/190]         dress, if different       Christian County Historical Society       Con         e or Function       Methodist Church       Current Function         Roof       Stories       Porches       Bldg Dimensions       Materials:       M         gabled front & wing       1½       Bldg: 42' X 84' Lot: 47' X 150'       concrete block       brick         Construction       Roof(s)       Bldg       Materials:       Materials:	USGS Locale       [Book 105/346; 221/190]         dress, if different       Christian County Historical Society       Construction Date         dress, if different       Christian County Historical Society       Construction Date         e or Function       Methodist Church       Current Function       Christian County Historical Society         Roof       Stories       Porches       Bldg Dimensions & Lot Size       Materials: Foundation       Materials: Exterior Walls         gabled front & wing       1½       1 open       Bldg: 42' X 84' Lot: 47' X 150'       concrete block       brick masonry         Construction       Roof(s)       Bldg       Materials:       Materials:	USGS Locale       [Book 105/346; 221/190]         dress, if different       Christian County Historical Society       Construction Date         dress, if different       Methodist Church       Current Function       Christian County         e or Function       Methodist Church       Current Function       Christian County         Roof       Stories       Porches       Bldg Dimensions & Lot Size       Materials: Foundation       Materials: Exterior Walls       Materials: Asph (asph (brick masonry)       Materials:         gabled front & wing       1½       1 open       Bldg       Materials:       Materials:       Materials:         Construction       Roof(s)       Bldg       Materials:       Materials:       Materials:



Description: One and one-half story brick masonry, with stone faced concrete block foundation. The roof is gabled front and wing with end returns and wide eaves. Entry is in ell, one door in each box. Entries are sets of double doors with transoms, with small double square lights. The open porch is accessed by concrete steps. Historically, the building had a square tower in the ell. Windows are one over one single hung with four on facade and three on side gable end. Round single windows appear in second half-story in each gable end. A single story porch of brick masonry with a flat roof is on rear. A new addition has been added to that, with a shed roof and stuccoed exterior.

Significance: It is located just off the Courthouse Square, and contributes to the downtown street scape. It now serves as the museum of Christian County.

### **Bibliographic Sources:**

Christian County Tax Assessor

n.a. Christian County Tax Records. Christian County Courthouse, Ozark, Missouri.

Collier, William N.

1946 Ozark and Vicinity in the Nineteenth Century. Published by the author, Ozark, Missouri.

### Doss, Mary (Brown)

1979 O


Ozark: Now & Then: History 1895-1965. Published by author, Ozark, Missouri.

### Sanborn Map

- 1906 Ozark, Christian County, Missouri, October 1906. New York: Sanborn Map Company.
- 1914 Ozark, Christian County, Missouri, October 1914. New York: Sanborn Map Company.
- 1930 Ozark, Christian County, Missouri, August 1930. New York: Sanborn Map Company.



Building/Site Address	203 East Church	Street		Parcel No. or USGS Locale		06.23.003.027. ok 181/559-60	The second second second second second	Field No	. 3-27.4	
Owner and Ad	dress, if different	Marilyr	Shipman			Construc	ction Date	1900		
Historic Name	or Function	sidence			Cu	rrent Functio	n residenc	e		
Architectural Form/Style	Roof	Stories	Porches	Bldg Dimensions & Lot Size		Materials: Foundation	Materi Exterior		Materials: Roof	
T-plan	gable front & wing	1	2 open	Bldg:24' X 32 Lot: 90' X 96'		stone	frame w/as siding	sbestos	asphalt shingl	
Ancillary Construction Structures Date(s)		and the second se	oof(s)	Bldg Dimensions	Materials: Foundation		Materia Exterior V		Materials: Roof	
NONE										



Description: T-plan, single story gable front and wing house with two porches in ells, addition to the rear. Gable front is textured in attic story. Porch roofs are extended, the left porch supported by wood pier columns with no railing, the right has modern iron posts. Gable end fenestration is a pair of one over one single hung metal replacement windows. The same window in single fashion appears in wings. A modern pink and white tabular brick faces the lowest gable end wall.

Significance: This building is a typical southern gable front and wing house, as seen throughout the Ozarks. It contributes to the historic downtown residential landscape.

Roll 9544/Exp 4

### **Bibliographic Sources:**

Christian County Tax Assessor

Christian County Tax Records. Christian County Courthouse, Ozark, Missouri.

McAlester, Virginia and Lee McAlester

n.a.

1996 A Field Guide to American Houses. NY: Alfred A. Knopf, Inc.

Sanborn Map

- 1900 Ozark, Christian County, Missouri, July 1900. New York: Sanborn-Perris Map Company.
- 1906 Ozark, Christian County, Missouri, October 1906. New York: Sanborn Map Company.
- 1914 Ozark, Christian County, Missouri, October 1914. New York: Sanborn Map Company.
- 1930 Ozark, Christian County, Missouri, August 1930. New York: Sanborn Map Company.

Sizemore, Jean 1994

Ozark Vemacular Houses: A Study of Rural Homeplaces in the Arkansas Ozarks, 1830-1930. Fayetteville: University of Arkansas Press.

### Williams, John Eutsler

1988 By-Gone Days: Ozark in the Ozarks of Missouri. Published by author.



205 East Chu	irch Street									3-27.5	
			Street,	Ozark MO	Constr	Construction Da		c. 1900			
or Function	residenc	ce			Cu	urrent Function	n resider	nce			
ectural Roof /Style		Stories Porches		Bldg Dimensions & Lot Size				Materials: Exterior Walls		Materials: Roof	
gable front & wing	1½	1 or	ben			stone		frame w/ as asbestos siding		sphalt shingle	
		Roof(s)	0	Bldg Dimensions			Materials: Exterior Walls		Materials		
	ferent or Function Roof gable front & wing Constr	Marilyn 203 Eas       or Function     residend       Roof     Stor       gable front     1½	or Function     residence       Roof     Stories     Por       gable front & wing     1½     1 or       Construction     Roof(s)	Marilyn Shipman 203 East Church Street,       or Function     residence       Roof     Stories     Porches       gable front & wing     1½     1 open       Construction     Roof(s)	USGS Locale       Marilyn Shipman 203 East Church Street, Ozark MO       residence       Roof     Stories     Porches     Bldg Dimens & Lot Size       gable front & wing     1½     1 open     Bldg: 25' X 50 Lot: 68' X 96'       Construction     Roof(s)     Bldg	USGS Locale     [I]       Marilyn Shipman 203 East Church Street, Ozark MO       residence     Cu       Roof     Stories     Porches     Bldg Dimensions & Lot Size       gable front & wing     1½     1 open     Bldg: 25' X 50' Lot: 68' X 96'     Bldg     Marilyn	USGS Locale       [Book 148/234;         Marilyn Shipman 203 East Church Street, Ozark MO       Current Function         or Function       residence       Current Function         Roof       Stories       Porches       Bldg Dimensions & Materials:       Materials:         gable front & wing       1½       1 open       Bldg: 25' X 50' Lot: 68' X 96'       stone         Construction       Roof(s)       Bldg       Materials:	USGS Locale       [Book 148/234; 159/712]         Marilyn Shipman 203 East Church Street, Ozark MO       Construction         or Function       residence       Current Function       residence         Roof       Stories       Porches       Bldg Dimensions & Lot Size       Materials: Foundation       Materials: Exterior         gable front & wing       1½       1 open       Bldg: 25' X 50' Lot: 68' X 96'       stone       frame w asbesto	USGS Locale       [Book 148/234; 159/712]         Marilyn Shipman 203 East Church Street, Ozark MO       Construction Date         or Function       residence       Current Function       residence         Roof       Stories       Porches       Bldg Dimensions & Lot Size       Materials: Foundation       Materials: Exterior Walls         gable front & wing       1½       1 open       Bldg: 25' X 50' Lot: 68' X 96'       stone       frame w/ asbestos siding         Construction       Roof(s)       Bldg       Materials:       Materials:	USGS Locale       [Book 148/234; 159/712]         Marilyn Shipman 203 East Church Street, Ozark MO       Construction Date         or Function       residence       Materials: Foundation       Materials: Roof       Stories       Porches       Bldg Dimensions & Lot Size       Materials: Foundation       Materials: Exterior Walls       Materials: Foundation         gable front & wing       1½       1 open       Bldg: 25' X 50' Lot: 68' X 96'       stone       frame w/ asbestos siding       asph asbestos siding         Construction       Roof(s)       Bldg       Materials:       Materials:       Materials:	



Description: Gable front and wing house, facing south, with wrap porch, gable end addition to rear. Gable front is 11/2 stories while the wing is single story. Porch roof is extended with replacement iron supports set on concrete pedestals. Chimney is in slope near center. Windows are one over one throughout, with one set of pairs in gable front, first story. Concrete stair and stone faced concrete block retaining wall define yard at sidewalk edge.

Significance: Typical southern gable front and wing house, as seen in historic Ozark and throughout the Ozarks region. Building contributes to the historic streetscape of the downtown neighborhoods.



### **Bibliographic Sources:**

Christian County Tax Assessor

Christian County Tax Records. Christian County Courthouse, Ozark, Missouri. n.a.

### McAlester, Virginia and Lee McAlester

1996 A Field Guide to American Houses. NY: Alfred A. Knopf, Inc.

#### Sanborn Map

- 1900 Ozark, Christian County, Missouri, July 1900. New York: Sanborn-Perris Map Company.
- 1906 Ozark, Christian County, Missouri, October 1906. New York: Sanborn Map Company.
- Ozark, Christian County, Missouri, October 1914. New York: Sanborn Map Company. 1914
- 1930 Ozark, Christian County, Missouri, August 1930. New York: Sanborn Map Company.

#### Sizemore, Jean

1994 Ozark Vernacular Houses: A Study of Rural Homeplaces in the Arkansas Ozarks, 1830-1930. Fayetteville: University of Arkansas Press.

### Williams, John Eutsler

1988 By-Gone Days. Ozark in the Ozarks of Missouri. Published by author.



Building/Site Address	302 E	East Chur	h Stree	ŧ		rcel No. or GS Locale		23.003.028.00 95/176; 295/4	2 854; 298/3604]	298/3604] Field No.		
Owner and Ad	ner and Address, if different			ames D. and Kim S. Hardin					Construct	tion Date	c. 1870	
Historic Name	or Fu	nction	residenc	ce			CL	Irrent Function	on residence	)		
Architectural Form/Style		Roof	Stor	ries P	orches	Bldg Dime & Lot \$		Materials Foundatio			laterials: Roof	
T-plan	tru hip	ncated	1	2	open	Bldg: 51' X Lot: 123' X		stone	wood clade	ding aspl	asphalt shingle	
Ancillary Structures						Bldg Dimensions		aterials: undation	Materials Exterior W		Materials Roof	
NONE												



facing north. The T-plan expressed by two truncated hipped rectangle with projected box with truncated hipped roof, flanked by ell porches with dropped hipped roof supported by classical columns, with no railing. While there are two entries, the primary is indicated by historic sidewalk to the left porch. Windows are one over one double hung, in pairs in primary elevation, single units in each facade. Chimney is off center right. Other landscaping features are a rock faced concrete block retaining wall and stair leading from street to entrance sidewalk.

Description: Single story with truncated hip roof,

Significance: This structure represents the only truncated hip roof in historic Ozark. It possesses an uncommon level of integrity, and contributes to the historic street scape of the downtown Ozark residential neighborhoods, as it is located one half block east of the courthouse square.

### **Bibliographic Sources:**

Christian County Tax Assessor

n.a. Christian County Tax Records. Christian County Courthouse, Ozark, Missouri.

### Harris, Cyril M.

1998 American Architecture: An Illustrated Encyclopedia. NY: W. W. Norton & Company.

### McAlester, Virginia and Lee McAlester

1996 A Field Guide to American Houses. NY: Alfred A. Knopf, Inc.

### Sanborn Map

- 1906 Ozark, Christian County, Missouri, October 1906. New York: Sanborn Map Company.
- 1914 Ozark, Christian County, Missouri, October 1914. New York: Sanborn Map Company.
- 1930 Ozark, Christian County, Missouri, August 1930. New York: Sanborn Map Company.



Building/Site Address	304 East Church	n Street		Parcel N USGS L		11.06.23.00 [Book 190/8	)3.028.001 303;212/682]	Field	Field No.		
Owner and Address, if different			ard and Jeanne Fuller				Construction		Date C.		
Historic Name	or Function	sidence			Cu	rrent Functio	n residenc	e			
Architectural Form/Style	Roof	Stories	Porches	Bldg Dimens & Lot Siz		Materials: Foundation	Materia Exterior	Contraction of the second	Materials: Roof		
Rectangle plan, hall & parlor	side gabled	1½	1 open	Bldg: 22' X 1 Lot: 122' X 1		stone	frame w/v siding	frame w/vinyl siding		asphalt shingle	
Ancillary	Construct Date(s		oof(s)	Bldg Dimensions		terials: indation	Materia Exterior V			Materials Roof	



Roll 9544/Exp 8

Description: One and one-half storied hall and parolor plan with rear additions, facing north. Facade unit is small, with larger boxes on the rear that forms a compound plan. Left rear addition has octagonal composition shingles. While a side gabled building, facade has twin gables over upper story windows. Porch roof is dropped hip supported by spindle posts with no railing. Open side porch visible from facade, has dropped shed roof, currently screened. Chimney is in right end roof ridge. Windows are one over one double hung with two in second story and two on either side of center door. Building appears on 1914 Sanborn, but is likely older.

Significance: Building's age and location, one block eat of courthouse square, dem it a contribution tot he historic neighborhood streetscape of downtown Ozark.

### **Bibliographic Sources:**

Christian County Tax Assessor

n.a. Christian County Tax Records. Christian County Courthouse, Ozark, Missouri.

### McAlester, Virginia and Lee McAlester


1996 A Field Guide to American Houses. NY: Alfred A. Knopf, Inc.

### Sanborn Map

- 1900 Ozark, Christian County, Missouri, July 1900. New York: Sanborn-Perris Map Company.
- 1906 Ozark, Christian County, Missouri, October 1906. New York: Sanborn Map Company.
- 1914 Ozark, Christian County, Missouri, October 1914. New York: Sanborn Map Company.
- 1930 Ozark, Christian County, Missouri, August 1930. New York: Sanborn Map Company.



						_			C	NAS	000	2-08	
Building/Site Address	305 East Ch	urch Street	t		Parcel No. or         11.06.23.003.027.00           USGS Locale         [Book 174/197; 265/					Field			
Owner and Address, if diffe	Owner and         Roger A., David L.,           Address, if different         PO Box 83, Ozark M									tion Da	te	c. 1930	
Historic Name	or Function	residenc	e			Cu	rrent Functio	on	residenc	e			
Architectural Form/Style	Roof	Stori	Stories Porches Bldg Dimensi & Lot Size					Materials: Exterior Walls		Materials: Roof			
Rectangle massed plan	gable	ble 1½		'n	Bldg: 35' X 60 Lot: 64' X 96'	)*	stone			wood frame w/ vinyl siding		asphalt shingle	
Ancillary Structures			D	Bldg imensions	5			Materials: Exterior Walls		Materials Roof			
NONE													



**Description:** One and one-half storied massed plan, facing south. This is a nearly square four-unit plan with full facade porch with extended roof, supported by metal classical columns, with no railing. Shed roof dormer has set of three one over one metal replacement windows, and two modern replacements flank central door. Chimney is off center on slope. Additions have been added to rear.

Significance: Typical of many late twenties and early thirties building style, suggestive of simplified bungalow elements. The building contributes to the streetscape of the historic downtown residential neighborhood, located one block east of the courthouse square.

# Bibliographic Sources:

Christian County Tax Assessor

n.a. Christian County Tax Records. Christian County Courthouse, Ozark, Missouri,

Gordon-Van Tine Company

1992 117 House Designs of the Twenties. Republication of Gordon-Van Tine Homes, 1923. NY: Dover Press, Inc.

McAlester, Virginia and Lee McAlester

1996 A Field Guide to American Houses. NY: Alfred A. Knopf, Inc.

### Sanborn Map

1930 Ozark, Christian County, Missouri, August 1930. New York: Sanborn Map Company.

### Sears, Roebuck and Co.

1991 Small Houses of the Twenties: The Sears, Roebuck 1926 House Catalog. Unabridged Reprint. NY: Dover Publications, Inc.

### Stevenson, Katherine Cole and H. Ward Jandl

1986 Houses by Mail: A Guide to Houses from Sears, Roebuck and Company. Washington, DC: Preservation Press, The National Trust for Historic Preservation.



Building/Site Address	402 East Churc	h Street	Street			lo. or ocale	11.06.23.00 [Book 142/4		Field	No.	3-36.1	
Owner and Address, if diffe		Mary Shubert PO Box 245, Ozark Mo					Constru	Construction Date		c.1930		
Historic Name	or Function	residence				Cu	rrent Functio	n residenc	ce			
Architectural Form/Style	Roof	Stories	Porch	es Bl	dg Dimens & Lot Siz		Materials: Foundation		Materials: Exterior Walls		aterials: Roof	
Square plan	side gabled	11⁄2	1 oper		dg: 34' X 3 ot: 170' X 1		concrete		wood frame w/ asbestos siding		asphalt shingle	
Ancillary Structures	Construc Date(s		oof(s)		ldg nsions		terials: Indation	Materials: Exterior Walls			Materials Roof	
NONE												

Description: Square box plan, one and one-half stories, facing north. Sanborn maps confirm a construction date of no later than 1930. This is a large box with side gables, large gable front dormer containing four six over six, single hung windows. Eaves sport brackets and exposed rafter ends. Open porch roof is dropped shed with exposed rafter ends, and supported by wood piers set on concrete pedestals. Porch floor is concrete and occupies left half of facade only. Primary window in facade is a fixed pane, divided in upper 1/3, positioned right of porch. One over one single hung window set to the left of fully glazed entry door. Chimney is set in right

neighborhood streetscape, and is a typical pre-war

Building contributes to the historic



#### **Bibliographic Sources:**

Christian County Tax Assessor

n.a. Christian County Tax Records. Christian County Courthouse, Ozark, Missouri.

Gordon-Van Tine Company 1992

117 House Designs of the Twenties. Republication of Gordon-Van Tine Homes, 1923. NY: Dover Press, Inc.

gable end.

Significance:

dwelling design.

#### McAlester, Virginia and Lee McAlester

1996 A Field Guide to American Houses. NY: Alfred A. Knopf, Inc.

#### Sanborn Map

- 1906 Ozark, Christian County, Missouri, October 1906. New York: Sanborn Map Company.
- 1914 Ozark, Christian County, Missouri, October 1914. New York: Sanborn Map Company.
- 1930 Ozark, Christian County, Missouri, August 1930. New York: Sanborn Map Company.



Building/Site Address	406 East	Church		Parcel No. or         11.06.23.004.011.001           USGS Locale         [Book 135/496; 243/28]				Field No.	4-11.1		
Owner and Ad	dress, if d	different Patrick and Phyllis Stewart						Constructio	on Date	c. 1911	
Historic Name	or Functi	on reside	nce			Current Functi	on	residence			
Architectural Form/Style	Roof	Stories	Porche	s Bldg Dimensio & Lot Size		Materials: Foundation		Materials: Exterior Walls		Materials: Roof	
T-massed plan	hipped	2 +attic stor	y 1 open	Bldg: 42' X 38' Lot: 115' X 140	)'	concrete		brick masonry on wood frame		asphalt shingle	
Ancillary Structures		nstruction Date(s)	Roof(s)	Bldg Dimensions		Materials: oundation	Materials: Exterior Walls		5	Materials: Roof	
1. utility	c. 19	911	hipped	20' X 22'	co	concrete		brick on wood frame		asphalt shingle	



Description: Hipped two story with attic story, full basement, side walled and gabled dormers in front and sides, and exposed rafter ends. Facing north, it is a two ranked four square with corner wrap porch, rear boxes project to sides creating the T-plan. Porch has shed roof with low pitch gable front with stick detailing. Porch roof supported by squat classical columns, grouped in threes and set on rock faced concrete block pedestals, heavy spindle railing. Side entrance to porch is gained from covered carport. Primary entrance to porch is from sidewalk and an amply wide concrete stair framed by concrete retaining wall that continues around corner yard, punctuated by occasional concrete pedestals. Facade entrance is flanked by side lights. Windows are one over one metal replacements, with limestone lintels and sills. Facade has second story small arched window with keystones at top of arch and to either side.

Utility

Significance: This is a unique example of architectural high style in Ozark, conspicuous in its massing, design, and landscape features. Nothing like it exists elsewhere in historic Ozark. It was originally owned by a Doctor Young, who had a hospital on the Courthouse Square, and was known for his health retreat at nearby Lindenlure on the upper Finley River.

### Bibliographic Sources:

Christian County Tax Assessor

n.a. Christian County Tax Records. Christian County Courthouse, Ozark, Missouri.

#### McAlester, Virginia and Lee McAlester

1996 A Field Guide to American Houses. NY: Alfred A. Knopf, Inc.

#### Sanborn Map

- 1914 Ozark, Christian County, Missouri, October 1914. New York: Sanborn Map Company.
- 1930 Ozark, Christian County, Missouri, August 1930. New York: Sanborn Map Company.

Walker, Lester

1997 American Shelter, Woodstock, NY: The Overlook Press,



Roll 8409/Exp 5





Building/Site Address		County Co		Parcel No. or USGS Locale		3.029.001	Field No.	3-29.1	
Owner and Add			-	nty government	T.D.O.K	Construc	Construction Date		
Historic Name	or Functi	on Chri	stian County	Courthouse	Current Function		ernment build ourts and jail	ling,	
Architectural Form/Style	Roof	Stories	Porches	Bldg. Dimensions & Lot Size	ereg. entrettere interestere		Materials: Materixterior Walls Roo		
Federal Square plan	flat	flat	4 entry	Bldg: 92' X 92' Lot: 275' X 275'			pre-stress bitumul &	ed concrete gravel	
Ancillary Structures	Constr		Roof	Overall Dimensions	Materials Foundation	Materia Exterior V		Materials Roof	
NONE									



Description: Three story brick masonry set on concrete with full basement, currently used as public storm shelter. Square in plan, with flat roof and a concrete cornice, entrances on all four sides with entry porches. First floor of red brick masonry with concrete guoins. Second and third stories of orange brick masonry. Each facade is identical with concrete pilasters at entry, column pilasters spanning 2nd and 3rd stories. Fenestration consists of paired one over one single hung windows, three sets on either side and one set in center. The second floor windows also have a transom light. Within the projected center elevation, small windows flank central set of windows, or doors in the case of the first floor. The openings are progressively smaller from the first floor to the third. The first floor is a narrow one over one single hung. The second floor has three panels, the upper a tilt, the lower one over one double hung. The third floor is a decorative concrete molded oval of garland with eagles with spread wings perched above. The wall top of the projected facade on four sides is a concrete balustrade. Construction began in 1914, but its completion was delayed by the advent of World War I until 1920.

Significance: There were two previous courthouses in Christian Count y since Ozark became the county seat. One was burned by arsonists in the 1860s and the second razed. The architect was Henry H. Hoenschild. Hoenschild designed three other Missouri courthouses in Barry (1913), Scott (1911), and Pemiscot (1924).

### **Bibliographic Sources:**

1959

Christian County Centennial, Inc.

Christian County: Its First 100 Years. Written and published by Christian County Centennial Committee, Ozark, Missouri.

#### Ohman, Marian M.

Encyclopedia of Missouri Courthouses. Columbia: University of Missouri Extension Division.

### Williams, John Eutsler

1988 By-Gone Days: Ozark in the Ozarks of Missouri. Published by author.



Building/Site Address	H&R Block 101 West Cl	nurch			Parcel No. o USGS Local	2000 C				Field No.		3-19.5
Owner and Add	dress, if diffe	rent	Ozark Busines	s Ser	vices				Constru	uction Dat	e	1882
Historic Name	or Function	Robe	rtson Brothers	Store		Cu	rrent Functio	on	offices a	and resider	ntial	
Architectural Form/Style	Roof	Stori	es Porche	95	Bldg Dimen & Lot Si		Material Foundat		Materials: Exterior Walls		Material Roof	
commercial	flat	2	2 entry		Bldg: 27' X 8 Lot: 27' X 92'		limestone		brick n	hasonry	tar & bitumu	
Ancillary Structures	Constru Date		Roof(s)	Di	Bidg mensions		erials: ndation	E	Materia Exterior		M	aterials Roof
NONE												



**Description:** Two story brick commercial, facing south, with brick cornice on facade and east elevations. Original storefront is intact with exception of shake awning, soon to be removed. Storefront has rounded iron pilasters marking the recessed entrance. Entrance to second floor is in facade to left, through recessed porch. Second story windows are one over one metal replacements, with arched brick masonry lintel and original framing concealed beneath vinyl flashing. These are three on facade and seven on east elevation. On the east elevation in fist story are are three small blocked window openings.

Significance: This building was constructed to serve the expansion of Robertson Brothers store, the oldest retail store in Ozark. It moved from its original location on the south side of courthouse square. It was built the same year as the Frisco Railroad was constructed through Ozark. The Robertson stores were well known for the family was in the dry goods business on the courthouse square from 1863 through the 1940s.

## Bibliographic Sources:

Christian County Centennial, Inc.

1959 Christian County: Its First 100 Years. Written and published by Christian County Centennial Committee, Ozark, Missouri.

### Christian County Tax Assessor

n.a. Christian County Tax Records. Christian County Courthouse, Ozark, Missouri.

### Collier, William N.

1946 Ozark and Vicinity in the Nineteenth Century. Published by the author, Ozark, Missouri.

## Doss, Mary (Brown)

1979 Ozark: Now & Then: History 1895-1965. Published by author, Ozark, Missouri.

### Sanborn Map

1900	Ozark, Christian County, Missouri, July 1900. New York: Sanborn-Perris Map Company.
1906	Ozark, Christian County, Missouri, October 1906. New York: Sanborn Map Company.
1914	Ozark, Christian County, Missouri, October 1914. New York: Sanborn Map Company.
1930	Ozark, Christian County, Missouri, August 1930. New York: Sanborn Map Company.



Building/Site Address	103 West Ch	nurch Stro	eet		Parcel I USGS L		11.06.23.00 [Book ]	3.019.0	04 Fie	ld No.	3-19.4
Owner and Add	ress, if differ	ent Si	teve an	id Susan M	arler PO Box 7	ler PO Box 715, Ozark MO			nstruction I	Date	1909
Historic Name	or Function	Roberts	son Bro	thers Store	; "The Old Rel	iable"	Current Fun	ction	commerci	al and r	residential
Architectural Form/Style	Roof	Sto	ries	Porches	Bldg Dimen & Lot Siz	1000 CO. 100	Materials: Foundation		Materials: terior Walls		Materials: Roof
commercial	flat	2		none	Bldg: 54' X 8 Lot: 55' X 92		stone	bric	brick masonry		& bitumul
Ancillary Structures	Constr Date		Root		Bldg imensions		terials: ndation		aterials: erior Walls		Materials: Reof
NONE											



Roll 9543/Exp 18

#### **Bibliographic Sources:**

Christian County Centennial, Inc.

1959 Christian County: Its First 100 Years. Written and published by Christian County Centennial Committee, Ozark, Missouri.

Christian County Tax Assessor

n.a. Christian County Tax Records. Christian County Courthouse, Ozark, Missouri.

### Collier, William N.

1946 Ozark and Vicinity in the Nineteenth Century. Published by the author, Ozark, Missouri.

Harris, Cyril M.

1998 American Architecture: An Illustrated Encyclopedia. NY: W. W. Norton & Company.

Sanborn Map

1900	Ozark, Christian County,	Missouri, July 1900.	New York: Sanborn-Perris Map Company.
1906	Ozark, Christian County,	Missouri, October 19	06. New York: Sanborn Map Company.
1914	Ozark, Christian County,	Missouri, October 19	14. New York: Sanborn Map Company.

Ozark, Christian County, Missouri, October 1914. New York: Sanborn Map Company.
 Ozark, Christian County, Missouri, August 1930. New York: Sanborn Map Company.

**Description:** Large two story commercial building three units wide, yellow brick with cornice, facing south. Storefronts have been replaced with modern full front glass and metal. Left building facade was altered with infill when passenger elevator installed in 1950s. Windows in second story of the primary building are replacements and represent a change in height. Presently, there are two pairs of three with the configuration of two one-over-one flanking single fixed pane, a decorative wood inlay fills upper space of the original transom lights.

Significance: This building was constructed by the proprietors of Robertson Brothers Store. This building was built as a larger replacement for the smaller commercial building to the east side. It replaced a single story brick commercial building on this site. This building was used by the Robertson until the 1940s when it became the A.D. Roper Company store. It has been a structural landmark on the courthouse square for more than eighty years, representing Ozark's growth and economic prosperity after the turn of the century era.



Building/Site Address	109 West Cl	nurch St	reet		Parcel No. or USGS Locale		11.06.23.003.0 Book 183/572;		Field	ld No. 3-	
Owner and Add	ress, if differ	ent E	3laine a	ind Laura C	ash			Constru	Construction Date		
Historic Name of	or Function	Ozark	Drug C	ompany		Cu	rrent Function	comme	rcial and	resider	ntial
Architectural Form/Style	Roof	Ste	ories	Porches	Bldg Dimensi & Lot Size		Materials: Foundation	Mater Exterior			aterials: Roof
commercial	flat	3		2 entry	Bldg: 40' X 90' Lot: 40' X 92'		stone	brick ma	sóriry	bitumul & tar	
Ancillary Structures	Constr Date		Roo	of(s)	Bldg Dimensions	10	iterials: Indation			1	Naterials: Roof
NONE											



Description: Three story red brick commercial building, two units wide, anchoring the northeast corner of courthouse square. Tit has two intact store fronts of metal cased glass, but transom lights are obscured with fibre board. Both doors are original wood and large single pane glass. One entry, at the east (right) end is in facade plane. The entry at the west (left) end is a comer entry. This corner of building is supported by brick column. Windows in second floor are one over one single hung with arched lintel. Third story windows are ill fitting replacements, wood filling large gap at top. Upper story windows are emphasized by masonry arch keystone. Cornice steps back to meet the slight inset of the facade. Brick columns frame the building and divide them structurally in half.

**Significance:** Built in 1905, this structure is a physical anchor to the northwest corner of the courthouse square. It represents the expansion efforts of Ozark businesses at a prosperous time in this region. The building was the long time site of a drug store and doctor's facilities.

**Bibliographic Sources:** 

Christian Count	
n.a.	Christian County Tax Records. Christian County Courthouse, Ozark, Missouri,
Collier, William	N.
1946	Ozark and Vicinity in the Nineteenth Century. Published by the author, Ozark, Missouri.
Doss, Mary (Bro	own)
1979	Ozark: Now & Then: History 1895-1965. Published by author, Ozark, Missouri.
Sanborn Map	
1900	Ozark, Christian County, Missouri, July 1900. New York: Sanborn-Perris Map Company.
1906	Ozark, Christian County, Missouri, October 1906. New York: Sanborn Map Company.
1914	Ozark, Christian County, Missouri, October 1914. New York: Sanborn Map Company.
1930	Ozark, Christian County, Missouri, August 1930. New York: Sanborn Map Company.



Building/Site Address	306 West C	hurch S	Street		Parcel No. o USGS Locale		3.003.008.0 73/568, 922	27 27 Constant and a second	Field No.	3-8.3
Owner and Add	dress, if diffe	rent	Steve and S	Shirley Jei	nsen			Constru	ction Date	1920
Historic Name	or Function	resid	lence			Current	Function	residend	æ	
Architectural Form/Style	Roof		Stories	Porches		ensions & Size	Materia Foundat		laterials: erior Walls	Materials Roof
Massed plan	pyramidal hip w/cross gable		1½	1 open	Bldg: 28' ) Lot: 86' 15		concrete block		ne faced crete block	asphalt shingle
Ancillary Structures	-		Roof(s)	) Bldg Dimensions		Mater		Materials: Exterior Walls		Materials: Roof
Structures	Dat	e(s)		Dir	nensions	Found	ation	Exterio	or Walls	Ro



Description: One and one-half stories, facing north, with front pyramidal roof and right front gable wing. Porch in small ell with dropped hipped roof supported by spindle columns and no railing. Building is of rock faced concrete block painted white. Walled dormer on facade has gable roof. Large triangle dormer in left elevation. All windows are one over one single hung. Door has large transom. Chimney on right slope.

Significance: This building is a typical gable front folk vernacular, and its rock faced exterior makes a handsome contribution for this historic streetscape.



## **Bibliographic Sources:**

Christian County Tax Assessor Christian County Tax Records. Christian County Courthouse, Ozark, Missouri. n.a.

Gordon-Van Tine Company

117 House Designs of the Twenties. Republication of Gordon-Van Tine Homes, 1923. NY: Dover Press, Inc. 1992

McAlester, Virginia and Lee McAlester

1996 A Field Guide to American Houses. NY: Alfred A. Knopf, Inc.

Sears, Roebuck and Co.

1991 Small Houses of the Twenties: The Sears, Roebuck 1926 House Catalog. Unabridged Reprint. NY: Dover Publications, Inc.

Sizemore, Jean

1994 Ozark Vernacular Houses: A Study of Rural Homeplaces in the Arkansas Ozarks, 1830-1930. Fayetteville: University of Arkansas Press.

Stevenson, Katherine Cole and H. Ward Jandl

1986 Houses by Mail: A Guide to Houses from Sears, Roebuck and Company. Washington, DC: Preservation Press, The National Trust for Historic Preservation.



Building/Site Address	601 West Chu	rch Stre	et		Parcel No USGS Loc		11.06.23. [Book 169			Field	No.	3-4.12	
Owner and Ad	dress, if differe	nt Mi	ichael E. Wł	neat					Construe	ction Da	te	c. 1920	
Historic Name	or Function	residen	ce			Cu	rrent Funct	ion	residend	e			
Architectural Form/Style	Roof	Stori	es Porch	ies Blo	dg Dimensio & Lot Size	ns	Materials Foundatio	V7 - 10 - 1	Materi Exterior		Materials: Roof		
Irregular plan	gable front & hipped wing	11/2	1 oper		lg: 31' X 32' :: 102' X 192'		concrete blo and concret		wood cla	wood cladding as		asphalt shingle	
Ancillary Structures	Constru Date(		Roof(s)		lidg Insions		iterials: Indation	-	Materials Exterior Wa	Statistics of the second second	M	aterials: Roof	



Roll 8278/Exp 14

Description: Facing south, this is a small hipped (with parallel ridge) single story building with gable front one and one-half attic story, with small basement (15' X 20'). Porch is in tight ell beneath principle hipped roof, supported by single classical column, no railing, but with lacy brackets at corners. Porch has wood floor with formed concrete steps. The corner entrance leads into gabled box. The door is a glazed paneled flanked by similarly glazed side lights. Dormer in gabled box is on diagonal and has flat shed roof with large over hang, and three fixed square windows. Gable end eaves return, framing a single square window. First story windows consist of one over one vertical shaped openings in gable end and on porch, then one over one square in hipped facade. Chimney is on rear slope. Foundation in gabled box is stone faced concrete block, while in the hipped box it is poured concrete. Garage is single bay, gable end with concrete floor and wood cladding.

Significance: This is an unique small house design, illustrative of the vast array of small house design styles in the 1920s. It contributes well to this historic streetscape.

## **Bibliographic Sources:**

Christian County Tax Assessor

n.a. Christian County Tax Records. Christian County Courthouse, Ozark, Missouri.

#### Gordon-Van Tine Company

1992 117 House Designs of the Twenties. Republication of Gordon-Van Tine Homes, 1923. NY: Dover Press, Inc.

#### Sears, Roebuck and Co.

1991 Small Houses of the Twenties: The Sears, Roebuck 1926 House Catalog. Unabridged Reprint. NY: Dover Publications, Inc.

## Stevenson, Katherine Cole and H. Ward Jandl

1986 Houses by Mail: A Guide to Houses from Sears, Roebuck and Company. Washington, DC: Preservation Press. The National Trust for Historic Preservation.



Building/Site Address	602 West Chur	ch Street		Parcel N USGS L		11.06.23.003 [Book 171/5		Field N	<b>Io.</b> 3-10.1	
Owner and Addr	ess, if differer	nt Mary V	Veter				Construe	ction Date	c. 1940	
Historic Name o	r Function	residence			Cu	rrent Function	residenc	e		
Architectural Form/Style	Roof	Stories	Porches	Bldg Dimens & Lot Siz		Materials: Foundation	Materi Exterior		Materials: Roof	
Rectangle plan	gable front & wing	11/2	1 open	Bldg: 30' X 20 Lot: 90' X 192		concrete	wood clad w/vinyl	wood cladding as w/vinyl		
Ancillary Structures	Construc Date(s		oof(s)	Bldg Dimensions		terials: indation	Materia Exterior V		Materials: Roof	
NONE										



Roll 8277/Exp 15

**Description:** One and one-half story gable front and wing, facing east. Gable front is one box wide, two units deep, the gable a steep pitch. The wing is two units long. Porch is box offset from right corner facade, with gable front and right side, with steep pitch and support brackets. Large framed openings on three sides, the facade opening serves as porch entrance. Windows are divided over one, in sets of three on side elevation, and in pairs on facade. Door is glazed paneled.

Significance: This building is a vernacular approach to the gable front and wing, but it contributes to this historic streetscape, occupying a street corner so that two elevations dominate the landscape.

## **Bibliographic Sources:**

Christian County Tax Assessor

n.a. Christian County Tax Records. Christian County Courthouse, Ozark, Missouri.

Gordon-Van Tine Company

1992 117 House Designs of the Twenties. Republication of Gordon-Van Tine Homes, 1923. NY: Dover Press, Inc.

## McAlester, Virginia and Lee McAlester

1996 A Field Guide to American Houses. NY: Alfred A. Knopf, Inc.

### Sears, Roebuck and Co.

1991 Small Houses of the Twenties: The Sears, Roebuck 1926 House Catalog. Unabridged Reprint. NY: Dover Publications, Inc.

Sizemore, Jean



Building/Site Address	604 West Chu	rch Str	reet		Parcel USGS				Field	d No. 3-10.2		
Owner and Add	lress, if differe	nt F	Ruth Hu	uckaby				Constru	ction Da	te	1900	
Historic Name	or Function	reside	nce			Cu	rrent Functio	n residen	ce			
Architectural Form/Style	Roof	St	ories	Porches	Bldg Dimer & Lot S		Materials: Foundation		Materials: Exterior Walls		Materials: Roof	
Massed box plan	hipped	21/2	2	2 open	Bldg: 25' X Lot: 90' X 1		stone		wood frame w/vinyl siding		asphalt shingle	
Ancillary Structures	Constru Date(		Ro	of(s)	Bldg Dimensions		iterials: Indation		Materials: Exterior Walls		Materials: Roof	
NONE												



Description: Two and one-half stories with two tiered porch in ell, with hipped roof, facing north. Hipped dormer on facade and both side elevations. Porches have wood post supports, and concrete block columns in first floor. Spindle railing in second story porch, but there is no railing on first level. Windows are metal replacements, one over one single hung. Concrete retaining walls and stair define yard at sidewalk level.

Significance: Uniquely large plan for historic Ozark, illustrating prosperity at the turn of the century. This structure contributes significantly to the historic streetscape.

## **Bibliographic Sources:**

Christian County Tax Assessor n.a. Christian County Tax Records. Christian County Courthouse, Ozark, Missouri.

### McAlester, Virginia and Lee McAlester

1996 A Field Guide to American Houses. NY: Alfred A. Knopf, Inc.

## Sizemore, Jean

1994



Building/Site Address	605 West Churc	h Street			Parcel No. or         11.06.23.003           USGS Locale         [Book 189/56]			Field N	d No. 3-4.	
Owner and Add	ress, if differen	Donald	Donald and Anita Detherow					ction Date	9	c. 1910
Historic Name	or Function	sidence			Cu	rrent Function	residenc	e		
Architectural Form/Style	Roof	Stories	Porches	Bldg Dimen: & Lot Siz	CONTRACTOR 100	Materials: Foundation	Materi Exterior		Materials: Roof	
L-plan	hipped with front gable	1½	1 open	Bldg: 29' X 4 Lot: 160' X 1		concrete block	wood fran w/vinyl si	566 C	asphalt shingle	
Ancillary Structures	Construct Date(s)		oof(s)	Bidg Dimensions		terials: ndation	Materia Exterior V		M	laterials: Roof
NONE										



Description: One and one-half storied hipped with gabled front wing, porch in ell. Porch is protected by principle hip roof which is supported by classical columns, no railing, but a pediment entry. Two hipped dormers in hipped wing. All windows one over one single hung metal replacements. Foundation is stone faced concrete block. Yard defined by conrete retaining wall.

Significance: Typical small house design with open porch in ell. Contributes tot Contributing to the historic streetscape on West Church Street.



## **Bibliographic Sources:**

Christian County Tax Assessor Christian County Tax Records. Christian County Courthouse, Ozark, Missouri. n.a.

### McAlester, Virginia and Lee McAlester

1996 A Field Guide to American Houses, NY: Alfred A. Knopf, Inc.

## Sears, Roebuck and Co.

1990 Sears, Roebuck Home Builder's Catalog: The Complete Illustrated 1910 Edition. NY: Dover Publications, Inc.

#### Sizemore, Jean



							NAMES OF TAXABLE PARTY.	CNAS	2002	C	100
Building/Site Address	701 West C	hurch Stre	eet		Parcel I USGS L		11.06.23.0 [Book 177/	03.004.009 596]	Field	No.	3-4.9
Owner and Address, if dif	ferent	Dean an PO Box						Constru	ction Da	te	c.1930
Historic Name	or Function	residen	ice			Cu	rrent Functio	n residenc	ce		
Architectural Form/Style	Roof	Sto	ries	Porches	Bldg Dimens & Lot Siz		Materials: Foundation			M	aterials: Roof
lplan	gable front w/hipped wi	ng 1		1 open	Bldg: 30' X 5 Lot: 90' X 19		concrete	wood cla	dding	asph	alt shinglé
Ancillary Structures		ruction e(s)	Roof		Bidg Dimensions	1	terials: Indation	Materia Exterior \			Materials: Roof
NONE											



**Description:** Single story L-plan with rear additions, this building faces south with an ell porch. Porch has shed roof supported by pier set on brick pedestals, no railing present. Remodeling eliminated second pier, evidenced by remaining pedestal. Lacy brackets and decorative frieze finish the porch detailing. Windows are one over one double hung, with decorative shutters. Door is glazed panel with transom light. Gable end has texturing, and returns. Two chimneys located on ridge in each wing.

Significance: Typical southern dwelling plan found throughout historic Ozark and the Ozark Mountain region.

**Bibliographic Sources:** 

Christian County Tax Assessor

n.a. Christian County Tax Records. Christian County Courthouse, Ozark, Missouri.

Gordon-Van Tine Company

1992 117 House Designs of the Twenties. Republication of Gordon-Van Tine Homes, 1923. NY: Dover Press, Inc.

#### McAlester, Virginia and Lee McAlester

1996 A Field Guide to American Houses. NY: Alfred A. Knopf, Inc.

#### Sears, Roebuck and Co. 1991 Small

Small Houses of the Twenties: The Sears, Roebuck 1926 House Catalog. Unabridged Reprint. NY: Dover Publications, Inc.

### Sizemore, Jean



Building/Site Address	702 West Ch	urch Str	reet			Parcel No. or         11.06.23.003           USGS Locale         [Book 180/76]				Field	No.	3-10.3
Owner and Add	lress, if diffe	ent \	Ward an	d Virginia	a Day				Constr	uction Da	ate 192	
Historic Name	or Function	reside	nce				Cur	rent Functio	n resider	ice		
Architectural Form/Style	Roof	s	itories	Porch	es Bld	lg Dimens & Lot Siz		Materials Foundation		Materials: Exterior Walls		aterials: Roof
L-plan	hipped with cross gable			1 open		lg: 32' X 28 : 90' X 192		stone	wood cl	adding	asphalt shing	
Ancillary Structures	Constr Date		Root	f(s)	Bld	Ndg Materials: Ensions Foundation		Mater Exterior		Material Roof		
NONE												



Description: One and one-half story with hipped pyramidal roof with gable wings with eave returns, facing north. Porch in ell has extended roof supported by simple posts with plain board railing. There are two entrances with covered transoms. Windows in are one over one single hung. Chimney on slope near building center. Concrete stair leads from street or sidewalk level.

Significance: The most common southern building plan found in Ozark, it contributes to the streetscape of this historic neighborhood.

Roll 8278/Exp 25

## **Bibliographic Sources:**

Christian County Tax Assessor

n.a. Christian County Tax Records. Christian County Courthouse, Ozark, Missouri.

Gordon-Van Tine Company

1992 117 House Designs of the Twenties. Republication of Gordon-Van Tine Homes, 1923. NY: Dover Press, Inc.

## McAlester, Virginia and Lee McAlester

1996 A Field Guide to American Houses. NY: Alfred A. Knopf, Inc.

#### Sears, Roebuck and Co.

1991 Small Houses of the Twenties: The Sears, Roebuck 1926 House Catalog. Unabridged Reprint. NY: Dover Publications, Inc.

## Sizemore, Jean



									CNI	ASO	52 -	-099
Building/Site Address	704 West Ch	nurch S	Street		Parcel USGS		11.06.23.0 [Book 180/			Field	I No.	3-10.4
Owner and Add	ress, if diffe	rent	Bill Sc	ott					Constru	ction Da	ate	c. 1928
Historic Name	or Function	resid	lence				Current Fu	nction	residen	ce		
Architectural Form/Style	Roof	Sto	ories	Porche		nension t Size	s Materia Founda		Materia Exterior		M	aterials: Roof
Rectangle plan, short facade	gable front	1		1 open	Bldg: 42' Lot: 90' )		concrete		wood frame stucco	e w/	asph	alt shingle
Ancillary Structures	Constr Date		R	oof(s)	Bidg Dimension	าร	Materials: Foundation		Material Exterior W		M	aterials: Roof
NONE												



**Description:** Single story facing north with , linear plan with gable end short facade, very narrow eaves. This is a wood frame with stucco finish. Full porch roof is only slightly dropped from principle roof, is gabled and of only slightly smaller dimensions as principle. It is divided into two portions, one open with historic metal railing, and the left side that is defined by arched stucco openings on three sides. Floor and steps to porch are concrete. All windows are metal divided light replacements. Chimney in center ridge, and second is in right end in eave.

Significance: Building is stylistically uncommon for Ozark historic neighborhoods, but its age and mass deem it is contributing to the historic street scape nonetheless.

## **Bibliographic Sources:**

Christian County Tax Assessor

n.a. Christian County Tax Records. Christian County Courthouse, Ozark, Missouri.

Gordon-Van Tine Company

1992 117 House Designs of the Twenties. Republication of Gordon-Van Tine Homes, 1923. NY: Dover Press, Inc.

#### McAlester, Virginia and Lee McAlester

1996 A Field Guide to American Houses. NY: Alfred A. Knopf, Inc.

### Sears, Roebuck and Co.

1991 Small Houses of the Twenties: The Sears, Roebuck 1926 House Catalog. Unabridged Reprint. NY: Dover Publications, Inc.



Building/Site Address	801 West Churc	h Street		Parcel N USGS Le		11.06.23.003. [Book 108/235			No.	3-4.5
Owner and Add	ress, if differen	t Suzanı	ne L. Blansit	ł			Constru	ction Da	i <b>te</b> 193	
Historic Name o	or Function	esidence			Cu	rrent Function	residenc		_	
Architectural Form/Style	Roof	Stories	Porches	Bldg Dimens & Lot Siz		Materials: Foundation		Materials: Exterior Walls		aterials: Roof
Rectangle plan	gable front	1	1 open	Bldg: 40' X 28 Lot: 90' X 192		concrete	flat stone		asphalt shingle	
Ancillary Structures	Construct Date(s		oof(s)	Bidg Dimensions		Materials: Foundation			1	Materials: Roof
NONE										



Roll 8278/Exp 34

### **Bibliographic Sources:**

- Christian County Tax Assessor
  - Christian County Tax Records. Christian County Courthouse, Ozark, Missouri. n.a.

## McAlester, Virginia and Lee McAlester

1996 A Field Guide to American Houses. NY: Alfred A. Knopf, Inc.

### Sizemore, Jean

1994

Ozark Vernacular Houses: A Study of Rural Homeplaces in the Arkansas Ozarks, 1830-1930. Fayetteville: University of Arkansas Press.

Description: Single story facing south, low pitch gable front with matching gable front dropped porch roof. Roof supported by tapered wood piers set on stone pedestals. Porch is enclosed with stone wall matching the flat stone exterior. Rafter ends are exposed on eaves. Windows are one over one single hung with concrete sills. Stone chimney is a tall exterior on right elevation. Door is paneled with large undivided glazing.

Significance: Typical example of the flat stone vernacular building popular in the 1930s Ozarks. The bungaloid features expresses the attention to current trends of the day.



Building/Site Address	803 West Ch	urch Str	eet				Parcel No. or 11.06.23.003. USGS Locale [Book: 159/48			Field	No.	3-4.4
Owner and Add	tress, if differ	ent C	Gary Ra	ainey					Constr	Construction Da		1913
Historic Name	or Function	resider	nce				Cu	rrent Functi	on resider	nce		
Architectural Form/Style	Roof	Sto	ories	Porche	es B	ldg Dimens & Lot Siz		Materials Foundatio		rials: r Walls	Materials Roof	
L-massed plan	ed plan hipped with cross gable		2	1 open		Bldg: 30' X 62' Lot: 90' X 192'		concrete block	frame w siding	/vinyl	asphalt shing	
Ancillary Structures	Constr		Roo	of(s)		Bidg		iterials: Indation		Materials: Exterior Walls		Materials Roof
NONE												



Description: L-plan with porch in ell, one and one-half stories, gable front with hipped wing. Porch roof is extended, supported by plain posts with spindle railing. Entry is in side of gabled wing. Two dormers in hip are walled and hipped, one on facade and the other in left elevation. Windows are one over one single hung. Modern brick retaining wall frames sidewalk from street.

Significance: This is a typical southern building plan, and the most dominant in historic Ozark. This building contributes to the historic streetscape in this neighborhood.

## **Bibliographic Sources:**

Christian County Tax Assessor

n.a. Christian County Tax Records. Christian County Courthouse, Ozark, Missouri.

### McAlester, Virginia and Lee McAlester

1996 A Field Guide to American Houses. NY: Alfred A. Knopf, Inc.

## Sizemore, Jean



Building/Site Address	804 West Ch	urch St	reet			Parcel No. or         11.06.23.003.010           USGS Locale         [Book 110/488; 3]			Field	No.	3-10.6
Owner and Ad	dress, if diffe	ent	Kelly ar	nd Vicki V	Vallander			Constru	Construction Dat		1932
Historic Name	or Function	reside	ence			Cu	urrent Function	n residenc	e		1
Architectura Form/Style	I Roof	St	ories	Porche	Bldg Dimens & Lot Siz		Materials: Foundation	Materi Exterior		Materials: Roof	
Rectangle shor facade bungalo		id 1		1 open	Bldg: 28' X 4 Lot: 90' X 19		concrete	frame w/r siding	metal	asphalt shing	
Ancillary Structures	Constr Date		Ro	of(s)	Bldg Dimensions		aterials: undation		Materials: Exterior Walls		Materials: Roof
NONE											



Description: Single story rectangle with short facade, gable ends with exposed rafter ends. Raised porch has large dropped gabled roof supported by wood piers set on concrete pedestals, and a railing of wood uprights. Central door has pairs of one over one single hung metal window replacements. These pairs occur in three sets on both side elevations. Chimney in center on ridge.

Significance: Typical simple bungalow style dwelling, its massing and style contributing to the terminus of this historic street.

Roll 8278/Exp 35

## **Bibliographic Sources:**

Christian County Tax Assessor

Christian County Tax Records. Christian County Courthouse, Ozark, Missouri. n.a.

Gordon-Van Tine Company

1992 117 House Designs of the Twenties. Republication of Gordon-Van Tine Homes, 1923. NY: Dover Press, Inc.

Harris, Cyril M.

1998 American Architecture: An Illustrated Encyclopedia. NY: W. W. Norton & Company.

McAlester, Virginia and Lee McAlester

A Field Guide to American Houses. NY: Alfred A. Knopf, Inc. 1996

Sears, Roebuck and Co.

1991 Small Houses of the Twenties: The Sears, Roebuck 1926 House Catalog. Unabridged Reprint. NY: Dover Publications, Inc.

Stevenson, Katherine Cole and H. Ward Jandl

Houses by Mail: A Guide to Houses from Sears, Roebuck and Company. Washington, DC: Preservation Press, 1986 The National Trust for Historic Preservation.



	_				the second second				CN	JHZC	0C	-010?
Building/Site Address	900	West Church				Parcel N USGS L		11.05.22.0 [Book 284/	04.004.012 4572]	Field	No.	4.4.12
Owner and Ad	dress	, if different	Mark an	d Sus	an Bryar	ryant			Constru	ction Da	i <b>te</b> 1910	
Historic Name	or Fu	inction res	idence		Cur			rent Functio	n residenc	residence		
Architectural Form/Style		Roof	Stories	Por	ches	Bldg Dimer & Lot S		Materials Foundatio		Materials: Exterior Walls		aterials: Roof
Massed plan	hipp gabl	ed w/cross es	1½	1 op		Bldg: 38' X : Lot: 125' 13			frame w/r siding	metal	asphalt shir	
Ancillary Structures		Construction Date(s)	on Roo	of(s)		Bldg ensions		aterials: Indation		Materials: Exterior Walls		aterials: Roof
1. smokehouse	e	1940	gabl	е	12' X 1	4'	concre	ete	concrete blo	ck	aspha	alt shingle





Smokenouse Roll 8325/Exp 6

Roll 8325/Exp 4

Description: One and one-half story massed box with gable front and wing through hipped, and wrap porch. Gable ends flare and return. Porch roof is dropped shed with pediments on both sides marking entrances. It is supported by columns set on brick pedestals. Building has three doorways in three elevations. All doors have transoms, windows are one over one

double hung. A bank of five one over one windows fill the west gable end. Chimney on front slope in front of parallel ridge in hip. Building sits on comer lot, so wrap porch offers access to two streets. Yard is defined by rock faced concrete block retaining wall. Smokehouse in rear. It is constructed of rock faced concrete block with gable roof, end entrance, one over one single hung windows in each side elevation. House currently serves as bed and breakfast, and the smokehouse a wedding chapel.

Significance: Fine and elaborate example of gable front and wing house. The siting of the building on the corner lot makes this a large contributing structure to the historic streetscape.

### **Bibliographic Sources:**

Christian County Tax Assessor

n.a. Christian County Tax Records. Christian County Courthouse, Ozark, Missouri.

### McAlester, Virginia and Lee McAlester

1996 A Field Guide to American Houses. NY: Alfred A. Knopf, Inc.

Sizemore, Jean





Building/Site Address	901 West Ch	urch				Parcel No. or         11.05.22.004.           USGS Locale         [Book 186/524]			Field No	o. 4-4.2	
Owner and Add	ress, if differ	ent	Mark and	l Linda Perr	У				on Date	1883	
Historic Name of	or Function	reside	ence			Cur	rent Function	residence			
Architectural Form/Style	Roof		Stories	Porches	hes Bldg Dimens & Lot Siz		Materials: Foundation	Materials: Exterior Walls		Materials: Roof	
Massed L-plan	ed L-plan hipped w/cross gable		1/2	1 open	Bldg: 36' X 2 Lot: 70' X 19			wood frame w/ asbestos siding		asphalt shingle	
Ancillary Structures		Construction Roof(s) Date(s)			Bldg mensions	Materials: Foundation		Materiais: Exterior Walls		Materials: Root	
NONE											



Roll 8325/Exp 3

### **Bibliographic Sources:**

- Christian County Tax Assessor
  - n.a. Christian County Tax Records. Christian County Courthouse, Ozark, Missouri.

## McAlester, Virginia and Lee McAlester

1996 A Field Guide to American Houses. NY: Alfred A. Knopf, Inc.

#### Sizemore, Jean

1994 Ozark Vernacular Houses: A Study of Rural Homeplaces in the Arkansas Ozarks, 1830-1930. Fayetteville: University of Arkansas Press.

**Description:** One and one-half stories facing south, with hipped roof with parallel ridge, cross gable front and large in-eave gable dormer on right elevation suggesting cross gabled roof. Porch in ell has dropped hip roof with comer post supports, no railing. Windows are one over one double hung. Chimney on front center slope. One story addition to rear elevation.

Significance: Typical gable front building found throughout the Ozarks and in historic Ozark, contributing to the historic streetscape.



Building/Site Address	904 West Chu	irch			Parcel No. USGS Loca		11.05.22.004 [Book 161/65	-	Contraction and the	Field	No.	4-4.4
Owner and Add	ress, if differe	ent M	lark and	Susan Br	yant				Constru	ction Da	te	1911
Historic Name	or Function	resider	nce			Cu	urrent Functi	on	residenc	e		
Architectural Form/Style	Roof	Stories Porches		Porches	Bldg Dimens & Lot Siz		Materials Foundatio		Materi Exterior		M	aterials: Roof
compound	npound gable end		1	l open	Bldg: 49' X 49 Lot: 4.2 acres		concrete and stone		vinyl sidir	ng	wood	shake
Ancillary Structures			Sector and the sector sector	Bldg Dimensions		Materials: Foundation		Materia Exterior \			Materials: Roof	
NONE												



Roll 8277/Exp 14

### **Bibliographic Sources:**

Christian County Tax Assessor

n.a. Christian County Tax Records. Christian County Courthouse, Ozark, Missouri.

**Description:** Two story gable end converted barn with added one story addition on left front. Addition shares roof with open porch. Full height chimney added on right exterior, is tabular shaped stone. Foundation and porch roof support column are constructed of same stone. Windows are modern metal, divided lights throughout.

**Significance:** This is a historic milk barn converted to a residencein 1991. Although it obviously lacks physical integrity, it is listed on the Ozark Historic Register.



Building/Site Address	Ozark Commu 101 East Elm	nity Bui	lding		Parcel I USGS L		11.06.23.003 [Book: none		1 Field	I No.	3-23.1
Owner and Ad	dress, if differe	nt C	ity of Ozark					Con	struction Da	ate	1934
Historic Nam	e or Function	Ozar	k Community	/ Buildir	ng		Current Fu	nction	same		
Architectura Form/Style		Stori	ies Porc	hes	Bldg Dimen & Lot Siz		Materials: Foundation		aterials: rior Walls	IV	laterials: Roof
Rectangle plan	flat	1½	1½ 1 ent		Bldg: 112' X Lot: 120' X 1	- CONTEN	concrete	field	stone	tar &	bitumul
Ancillary Structures	Constru Date		Roof(s)	Din	Bldg nensions		terials: ndation		terials: ior Walls		Materials Roof
NONE											



Roll 9544/Exp 31

#### **Bibliographic Sources:**

Christian County Centennial, Inc.

Christian County: Its First 100 Years. Written and published by Christian County Centennial Committee, 1959 Ozark, Missouri.

#### Collier, William N.

1946 Ozark and Vicinity in the Nineteenth Century. Published by the author, Ozark, Missouri.

#### Doss, Mary (Brown)

1979 Ozark: Now & Then: History 1895-1965. Published by author, Ozark, Missouri.

#### Vaughan, James R., J.J. Gideon, and W.H. Pollard

A History of Christian County, Missoun. From an old manuscript prepared by James R. Vaughan, J.J. 1893 Gideon, and W.H. Pollard and read by the former at a Celebration at Ozark, Missouri, July 4th, 1876. Published by E.E. Patterson, Ozark Missouri.

#### Walker, Lester

1997 American Shelter. Woodstock, NY: The Overlook Press.

#### Williams, John Eutsler

1988 By-Gone Days: Ozark in the Ozarks of Missouri. Published by author.

Description: This is a public building, large rectilinear in plan with long facade, stepped parapet ends and a flat roof. The exterior is faced with uncut field stone. Pilasters break the surface on all elevations. Windows in primary facade are metal divided lights. Lintels are stone masonry and sills are stone slabs. The current entry is serviced by concrete steps and open porch, and access ramp running vertical to the facade.

Significance: This is one of two public buildings constructed through Workers Progress Administration funds and local labor. It represents the common struggles of rural America during the Depression Era, and the physical remains of WPA program's relief efforts. It has served the community by providing space for public functions and events. It takes up one-half block on the southeast side of the Courthouse Square and so serves as a physical anchor to the downtown commercial street scape, a visual and historical landmark.



							CNF	15002	C	TOIC
Building/Site Address	301 East Elm S	treet		Parcel N USGS Lo		11.06.23.003.0 [Book 190/21]	028.012	Field N	lo.	3-28.12
Owner and Add	ress, if differen	t Jo An	ne Skaoka				Constru	ction Date		1907
Historic Name	or Function	esidence			Cu	rrent Function	residend	ce		
Architectural Form/Style	Roof	Stories	Porches	Bldg Dimens & Lot Size		Materials: Foundation		erials: or Walls	M	aterials: Roof
massed plan	gable front & wing	1½	1 open	Bldg: 24' X 28 Lot: 89' X 150		rock faced concrete block	wood fi asbest		asp shin	
Ancillary Structures	Construc Date(s		oof(s)	Bldg Dimensions		Materials: oundation		erials: or Walls	N	laterials: Roof



Roll 8547/Exp 1

Description: One and one-half story gable front and wing, facing south, with gable end returns on facade and wing. Wing on left is single story. Porch roof is dropped hip with pediment at entry, is supported by wood posts, no railing. Foundation is rock faced concrete block, currently painted. Second story facade windows are a pair of one over one double hung. The same window appears singularly on ground story, with one on either side of door, and one in left wing. Basement in wing is 12'X 21', the full size of the wing.

Significance: Gable front and wing houses are one of the most common dwelling styles in historic Ozark. This building is located one block east of courthouse square and visible from there, so it contributes to the historic landscape of the downtown area.

#### **Bibliographic Sources:**

Christian County Tax Assessor

Christian County Tax Records. Christian County Courthouse, Ozark, Missouri. n.a.

#### McAlester, Virginia and Lee McAlester

1996 A Field Guide to American Houses. NY: Alfred A. Knopf, Inc.

#### Sanborn Map

- 1914 Ozark, Christian County, Missouri, October 1914. New York: Sanborn Map Company.
- 1930 Ozark, Christian County, Missouri, August 1930. New York: Sanborn Map Company.


### Sizemore, Jean

1994

Ozark Vernacular Houses; A Study of Rural Homeplaces in the Arkansas Ozarks, 1830-1930. Fayetteville: University of Arkansas Press.



Building/Site Address	Disciples of Chr 3rd Avenue & E		n Church	Parcel I USGS L		11.06.23.003 [60/316,616		Field N	<b>o.</b> 3-30.1
Owner and Ad	dress, if differen	t Discipl	es of Christ	Christian Churc	h		Construc	tion Date	1907
Historic Nam	e or Function	Disciples	of Christ Ch	ristian Church	Cur	rent Function	Disciples o	f Christ Ch	nristian Church
Architectural Form/Style	Roof	Stories	Porches	Bldg Dimens & Lot Siz	1000 CO 1000 CO	Materials: Foundation	Materia Exterior		Materials: Roof
Rectangle plan	gabled front & side	11/2	1 open	Bldg:56' X 92 Lot: 63' X 15	10 m	concrete	concrete t masonry	olock a	asphalt shingle
Ancillary Structures	Construc Date(s		oof(s)	Bldg Dimensions		terials: ndation	Material Exterior W		Materials: Roof
NONE									



Description: Large, massed plan of stone faced concrete block masonry. It is a cross gable with a square tower protruding through eave of front gable. Tower has castellations, paired round arched window vents on front and side, and a one over one glazed window on side, below pairs. Windows in main building are arched with stained glass within arch over one over one single hung windows. The arrangement of one large window in gable center with small, linear versions of arched stained glass over one over one. On front gable there are two linear arched windows, but on the side gable there are two on either side of the dominant arched window. Entry is transomed double doorway set in the right corner of the front gable. A large, double wide concrete stainway provides access to entry. Full basement is entered from ground level left of stair. Chimney located in eave of side gable. Small rounded window in second story of each gable. Plain concrete block addition on rear of building built in 1963.

Roll 9699/Exp 5

Significance: This building was constructed in the early part of the 20th century by the Disciples of Christ Christian Church and is

still owned and occupied by this organization. The Disciples of Christ Christian Church was the first organized religious group in Ozark, established in 1840. This building is located just off the Courthouse Square, so it contributes to the downtown street scape and visual characteristics of downtown.

## **Bibliographic Sources:**

Christian County Tax Assessor

n.a. Christian County Tax Records. Christian County Courthouse, Ozark, Missouri.

Collier, William N.

1946 Ozark and Vicinity in the Nineteenth Century. Published by the author, Ozark, Missouri.

Doss, Mary (Brown)

1979 Ozark: Now & Then: History 1895-1965. Published by author, Ozark, Missouri.

Jester, Thomas C., editor

1995 Twentieth-Century Building Materials: History and Conservation. McGraw-Hill Companies.

Sanborn Map

1906 Ozark, Christian County, Missouri, October 1906. New York: Sanborn Map Company.

1914 Ozark, Christian County, Missouri, October 1914. New York: Sanborn Map Company.

1930 Ozark, Christian County, Missouri, August 1930. New York: Sanborn Map Company.

#### Williams, John Eutsler

1988 By-Gone Days: Ozark in the Ozarks of Missouri. Published by author.

GIAO



						-		CNI	ASOC	12-	0107
Building/Site Address	402 East Elm	ı			Parcel N USGS L		11.06.23.00 [Book 178/1		Field	No.	3-35.2
Owner and Address, if diffe	erent			rry Merritt th Street,	Ozark MO			Constru	ction Da	te	1902
Historic Name	or Function	residen	ice			Cu	rrent Function	n residend	e		
Architectural Form/Style	Roof	Sto	ries	Porches	Bldg Dimens & Lot Siz		Materials: Foundation	Materi Exterior		N	laterials: Roof
Rectangle massed plan	pyramidal	1		1 open	Bldg: 30' X 42 Lot: 133' X 10		concrete	stucco fi	nish	asph	alt shingle
Ancillary Structures	Constr Date		Roof	· ·	Bidg Dimensions		terials: ndation	Materia Exterior \	All Street of the second		Materials: Roof
NONE											



Description: Single story massed plan with pyramidal roof, facing north. Open porch in right corner is covered by principle roof, supported by modern metal posts and railing. Porch and structure foundation are concrete, and exterior finish is stucco. House has two doors, two facade windows are one over one single hung. Chimney flue is on rear slope.

Significance: Pyramidal buildings became popular after the arrival of the railroad in the south, and this is a typical folk dwelling of that period.

Roll 9699/Exp 34

## **Bibliographic Sources:**

Christian County Tax Assessor

Christian County Tax Records. Christian County Courthouse, Ozark, Missouri. n.a.

## McAlester, Virginia and Lee McAlester

1996 A Field Guide to American Houses. NY: Alfred A. Knopf, Inc.

### Sizemore, Jean

1994 Ozark Vernacular Houses: A Study of Rural Homeplaces in the Arkansas Ozarks, 1830-1930. Fayetteville; University of Arkansas Press.



Building/Site Address	406 East Elm			Parcel I USGS L			04.012.002 18; 198/322]	Field	No.	4-12.2
Owner and Add	dress, if differe	as and Mart	ha Taylor			Construe	ction Dat	te	c. 1900	
Historic Name	or Function	residence			Cu	rrent Functio	n residenc	e		
Architectural Form/Style	Roof	Stories	Porches	Bldg Dimens & Lot Siz		Materials: Foundation		SC1000000000000000000000000000000000000	M	aterials: Roof
Massed plan folk	side gabled	1½	1 open	Bldg: 23' X 3 Lot: 56' X 11		cut stone	wood frar w/vinyl si		asphalt shingle	
Ancillary Structures	Construe Date(s		pof(s)	Bldg Dimensions		terials: indation	Materia Exterior V			Materials: Roof
NONE										



Description: One and one-half storied massed plan with rear additions, facing north. Side gabled, porch roof is dropped hip supported by modern iron posts and railing. Porch floor is heavy aggregate concrete. Windows are one over metal replacements, one on either side of door. Door is paneled with one-half divided glazing. Chimney is in ridge on right.

Significance: Typical modest post-railroad dwelling as seen throughout the rural Ozarks.

## **Bibliographic Sources:**

Christian County Tax Assessor

n.a. Christian County Tax Records. Christian County Courthouse, Ozark, Missouri,

### McAlester, Virginia and Lee McAlester

1996 A Field Guide to American Houses. NY: Alfred A. Knopf, Inc.

### Sizemore, Jean

1994 Ozark Vernacular Houses: A Study of Rural Homeplaces in the Arkansas Ozarks, 1830-1930 Fayetteville: University of Arkansas Press.



						C	NASC	- 500	0	111
Building/Site Address	407 East Elm			Parcel No. or USGS Locale		23.004.01 165/21; 31		Field N	lo.	4-11.3
Owner and Add	lress, if different	Kevin	and Lori En	nis			Constru	ction Date	9	c. 1930
Historic Name	or Function re	sidence			Current	Function	residen	се		
Architectural Form/Style	Roof	Stories	Porches	Bldg Dimensio & Lot Size		erials: ndation	Mate Exterio		1	/laterials: Roof
Rectangle plan	side gabled	1	1 closed entry	Bldg: 30' X 14' Lot: 77' X 85'	rock		frame w/a siding	sbestos		ohalt ngle
Ancillary Structures	Construct Date(s)		oof(s)	Bldg Dimensions	Materi Founda			erials: or Walls		Materials: Roof
NONE										



Description: Simple, long facade hall and parlor with rear and side additions, and asbestos exterior siding. Tudor styling exemplified in enclosed entry porch with long right eave. Windows are six over six divided lights, and door is fully glazed divided light. Addictions are large room size, the rear dimensions are 32' X 16' and the left rear is 12' X 22'. Chimney located on center ridge.

Significance: Simple styling with Tudor entrance is typical design of pre-war construction. This house design is seen frequently in historic Ozark.



## **Bibliographic Sources:**

- Christian County Tax Assessor
  - Christian County Tax Records. Christian County Courthouse, Ozark, Missouri. n.a.
- Gordon-Van Tine Company
  - 117 House Designs of the Twenties. Republication of Gordon-Van Tine Homes, 1923. NY: Dover Press, Inc. 1992

#### McAlester, Virginia and Lee McAlester

1996 A Field Guide to American Houses. NY: Alfred A. Knopf, Inc.

### Sizemore, Jean

1994 Ozark Vernacular Houses: A Study of Rural Homeplaces in the Arkansas Ozarks, 1830-1930. Fayetteville: University of Arkansas Press.



						_	20	JASOC	C-C	2110	
Building/Site Address	408 East Elm	1			Parcel No. o USGS Local	1000 B	11.06.23.004. [Book 183/145		Field	No.	4-12.1
Owner and Add	ress, if differ	rent V	Vade V	Vasson				Constru	iction Dat	te	c. 1930
Historic Name	or Function	resider	nce			Cı	irrent Functio	n residen	се		
Architectural Form/Style	Roof	Sto	ories	Porch	es Bldg Dimens & Lot Size		Materials Foundatio			M	aterials: Roof
Massed plan	side gabled	d 1		1 open	Bldg: 32' X 21 Lot: 58' X 110		rock	frame w/ siding	metal	aspha	alt shingle
Ancillary Structures	Constru Date		Ro	of(s)	Bldg Dimensions		aterials: undation	Materia Exterior		1	Materials: Roof
NONE											



**Description:** One and one-half story massed plan, facing north, with side gables and rear full width addition with dimensions 32' X 16. Extended porch roof is supported by wood piers set on rock pedestals. Porch is walled between pedestals with same stone material. Porch is approximately three quarters length from left, the entrance gained from right end. Two one over one single hung windows are on either side of center doorway. Additions on rear, and metal siding obscures original wood cladding. Building occupies southwest street corner of Elm and South 6th Avenue.

Significance: This is a typical folk gable side massed plan house, common in Ozark and the region through the late 1930s.

#### Non oconexp

### Bibliographic Sources:

Christian County Tax Assessor

n.a. Christian County Tax Records. Christian County Courthouse, Ozark, Missouri.

### McAlester, Virginia and Lee McAlester

1996 A Field Guide to American Houses. NY: Alfred A. Knopf, Inc.

### Sizemore, Jean

1994

Ozark Vernacular Houses: A Study of Rural Homeplaces in the Arkansas Ozarks, 1830-1930. Fayetteville: University of Arkansas Press.



and the second		/larilyn Fle	tohor							
Patrick and Marilyn Fletche PO Box 314, Ozark MO						Co	nstruction [	Date	c. 1900	
r Function	Upholste	ry shop				Current Fun	ction	office		
I Roof St		Porch	es Blo	lg Dimension & Lot Size	ns	Materials: Foundation	Materials: Exterior Walls		M	aterials: Roof
flat	1	none				concrete			roll composit	
		oof(s)		-						Materials Roof
	Roof flat Constru	Roof Stories	Roof     Stories     Porch       flat     1     none       Construction     Roof(s)	Roof     Stories     Porches     Big       flat     1     none     Big       Construction     Roof(s)     Big	Roof     Stories     Porches     Bidg Dimension & Lot Size       flat     1     none     Bidg: 16' X 42' Lot: 16' X 96'       Construction     Roof(s)     Bidg	Roof     Stories     Porches     Bldg Dimensions & Lot Size       flat     1     none     Bldg: 16' X 42' Lot: 16' X 96'       Construction     Roof(s)     Bldg     Mate	Roof     Stories     Porches     Bldg Dimensions & Lot Size     Materials: Foundation       flat     1     none     Bldg: 16' X 42' Lot: 16' X 96'     concrete       Construction     Roof(s)     Bldg     Materials:	Roof     Stories     Porches     Bldg Dimensions & Lot Size     Materials: Foundation     Materials: Externation       flat     1     none     Bldg: 16' X 42' Lot: 16' X 96'     concrete     wood stucce       Construction     Roof(s)     Bldg     Materials:     Materials:	Roof       Stories       Porches       Bldg Dimensions & Lot Size       Materials: Foundation       Materials: Exterior Walls         flat       1       none       Bldg: 16' X 42' Lot: 16' X 96'       concrete       wood frame w/ stucco finish         Construction       Roof(s)       Bldg       Materials:       Materials:	Roof       Stories       Porches       Bldg Dimensions & Lot Size       Materials: Foundation       Materials: Exterior Walls       Materials: Exterior Walls       Materials: Materials:       Materials: Exterior Walls       Materials:         flat       1       none       Bldg: 16' X 42' Lot: 16' X 96'       concrete       wood frame w/ stucco finish       roll concrete         Construction       Roof(s)       Bldg       Materials:       Materials:       Materials:





Building second from left end of block

Roll 8554/Exp 11

**Description:** Single story, simple rectangular plan commercial building. Wood frame with stucco facade, facing north. Located within western half of south block of courthouse square, it has a picture window and single door entry. No architectural adornments or details, this building was constructed and used as a shop, instead of primarily retail space.

Significance: Although this building lacks architectural interest, its age signifies its contribution to the commercial community of Ozark and the street scape on the square.


### **Bibliographic Sources:**

Christian County Tax Assessor

n.a. Christian County Tax Records. Christian County Courthouse, Ozark, Missouri.

Sanborn Map

- 1900 Ozark, Christian County, Missouri, July 1900. New York: Sanborn-Perris Map Company.
- 1906 Ozark, Christian County, Missouri, October 1906. New York: Sanborn Map Company.
- 1914 Ozark, Christian County, Missouri, October 1914. New York: Sanborn Map Company.
- 1930 Ozark, Christian County, Missouri, August 1930. New York: Sanborn Map Company.





Building/Site Address	Old M.F.A. Buil 109 West Elm				No. or Locale	11.06.23. [Book 95/			Fiel	id No.	3-20.3
Owner and Ad	dress, if differer	nt Gary A	cker					Constru	uction	n Date	1905
Historic Nam	e or Function	Ozark Me	rcantile C	company; M.F.A.	Exchang	e C	urrent	Function	vac	ant	
Architectural Form/Style	Roof	Stories	Porch	es Bldg Dime & Lot S		Material Foundati		Materials Exterior W			rials: oof
commercial	2 stories	flat	1 open	Bldg: 24' X Lot: n/a	90'	stone		brick masor	ıry	bitumul & tar	
Ancillary Structures	Construc Date(s		oof(s)	Bldg Dimensions		aterials: Indation	E	Materials: Exterior Wall	Is		rials: oof
1. commercial	commercial c. 1914			20' X 90'	stone		brick m			bitumul	& tar





View of buildings in street scape

Roll 9544/Exp 26

Description: Two story commercial brick with full basement, facing north. Retail storefront with transoms and recessed doors, originally single door. Second story windows are arched with vertical brick lintel treatment, currently covered on exterior, but are double hung. First story windows along west elevation are smaller, single pane, arched with vertical brick lintel. Historic storefront generally intact with porch entry. The entry has was altered to accommodate two doors set at angles, the historic center entry made into glazed display. Non-historic infill was built between the M.F.A. and the next historic structure to the east. It is a 20' X 90' brick masonry, one story, with flat roof and stucco exterior. It was built and used by M.F.A. for feed storage. The second historic building is a one story brick with stucco, located east of the infill structure. This is a simple building with no adomments, and its display window and door are currently blocked.

Significance: This building represents the commercial vitality of Ozark at the turn of the century. It was constructed to house Hershell Reid's Ozark Mercantile Company. Reid moved this business to the west side of the square when Christian County Farm Club bought it in 1928. It eventually became the Missouri Farmers Exchange and functioned under that name until 1997. As one of the larger commercial structures it serves as a physical and visual anchor of the downtown commercial district, occupying the southwest corner of Ozark square.

### **Bibliographic Sources:**

#### Christian County Centennial, Inc.

1959 Christian County: Its First 100 Years. Written and published by Christian County Centennial Committee, Ozark, Missouri. Christian County Tax Assessor

n.a. Christian County Tax Records. Christian County Courthouse, Ozark, Missouri.

Collier, William N.

1946 Ozark and Vicinity in the Nineteenth Century. Published by the author, Ozark, Missouri.

Doss, Mary (Brown)

1979 Ozark: Now & Then: History 1895-1965. Published by author, Ozark, Missouri.

#### Sanborn Map

- 1900 Ozark, Christian County, Missouri, July 1900. New York: Sanborn-Perris Map Company.
- 1906 Ozark, Christian County, Missouri, October 1906. New York: Sanborn Map Company.
- 1914 Ozark, Christian County, Missouri, October 1914. New York: Sanborn Map Company.
- 1930 Ozark, Christian County, Missouri, August 1930. New York: Sanborn Map Company.

#### Vaughan, James R., J.J. Gideon, and W.H. Pollard

1893 A History of Christian County, Missouri. From an old manuscript prepared by James R. Vaughan, J.J. Gideon, and W.H. Pollard and read by the former at a Celebration at Ozark, Missouri, July 4th, 1876. Published by E.E. Patterson, Ozark Missouri.

Williams, John Eutsler

1988 By-Gone Days: Ozark in the Ozarks of Missouri. Published by author.



204 V	Nest Elm S	Street							2 Field	I No.	3-14.2	
dress,	if differen	t Wilb	ur Wilson	PO Box	244, Ozark	Мо	Constru		struction Da	ate	1920	
e or Fi	unction	comme	rcial and re	esidentia	al		Current F	unction	commercia	al and	residential	
	Roof	Storie	s Porci	nes E						N	laterials: Roof	
ommercial flat		2	none				stone	brick	masonry	bitur	mul & tar	
			Roof(s)		-						Materials Roof	
	dress, e or Fi	dress, if different e or Function Roof flat Construct	e or Function comme Roof Storie flat 2	dress, if different     Wilbur Wilson       e or Function     commercial and restriction       Roof     Stories     Porch       flat     2     none       Construction     Roof(s)	dress, if different     Wilbur Wilson PO Box       e or Function     commercial and residential       Roof     Stories     Porches       flat     2     none     E       Construction     Roof(s)     I	204 West Elm Street     USGS L       dress, if different     Wilbur Wilson PO Box 244, Ozark       e or Function     commercial and residential       Roof     Stories     Porches     Bldg Dimen & Lot Size       flat     2     none     Bldg: 20' X 5 Lot: 22' X 6       Construction     Roof(s)     Bldg	Wilbur Wilson PO Box 244, Ozark Mo       commercial and residential       Roof     Stories     Porches     Bldg Dimensions & Lot Size       flat     2     none     Bldg: 20' X 50 Lot: 22' X 63'       Construction     Roof(s)     Bldg     Material	USGS Locale       [Book: 155/         dress, if different       Wilbur Wilson PO Box 244, Ozark Mo         e or Function       Commercial and residential         Roof       Stories       Porches       Bldg Dimensions & Lot Size       Materials: Foundation         flat       2       none       Bldg: 20' X 50 Lot: 22' X 63'       stone         Construction       Roof(s)       Bldg       Materials:	USGS Locale       [Book: 155/524]         USGS Locale       [Book: 155/524]         dress, if different       Wilbur Wilson PO Box 244, Ozark Mo       Construction         commercial and residential       Current Function         Roof       Stories       Porches       Bldg Dimensions & Lot Size       Materials:       M         flat       2       none       Bldg: 20' X 50 Lot: 22' X 63'       stone       brick         Construction       Roof(s)       Bldg       Materials:       Materials:	204 West Elm Street       USGS Locale       [Book: 155/524]         dress, if different       Wilbur Wilson PO Box 244, Ozark Mo       Construction Date         e or Function       commercial and residential       Current Function       commercial         Roof       Stories       Porches       Bldg Dimensions       Materials: Foundation       Materials: Exterior Walls         flat       2       none       Bldg: 20' X 50 Lot: 22' X 63'       stone       brick masonry         Construction       Roof(s)       Bldg       Materials:       Materials:       Materials:	204 West Elm Street       USGS Locale       [Book: 155/524]         dress, if different       Wilbur Wilson PO Box 244, Ozark Mo       Construction Date         commercial and residential       Current Function       commercial and residential         Roof       Stories       Porches       Bldg Dimensions & Lot Size       Materials: Foundation       Materials: Exterior Walls       Materials: Materials:       Materials: Exterior Walls       Materials:         flat       2       none       Bldg: 20' X 50 Lot: 22' X 63'       stone       brick masonry       biture         Construction       Roof(s)       Bldg       Materials:       Materials:       Materials:	



**Description:** Two story commercial brick facing north. Limestone course located at sill height in second story (2½ ") and wider versions (8") at lintel height in first (sign board) and second stories. Two entrances, one that accesses second story, and commercial access, both have large transom lights and limestone door sills or thresholds. Storefront windows also have large transoms, two over two fixed panes. The commercial door is modern, full glass. Windows in second story are metal replacements, one over one panes. This building was built to abut large, older commercial building to the left, or east. This building survived when the adjoining building was razed after 1930. A contemporary one story brick building replaced the three story original, so this structure occupies and awkward position, seemingly unanchored.

Significance: Although this building awkwardly abuts a modern structure, one that occupies a significant corner of the historic commercial square, it nonetheless contributes to this important street scape. It demonstrates the tenacity of this commercial building style in the Ozarks, with the residence space above the commercial storefront.

**Bibliographic Sources:** 

Christian County	/ Tax Assessor
n.a.	Christian County Tax Records. Christian County Courthouse, Ozark, Missouri.
Doss, Mary (Bro	wn)
1979	Ozark: Now & Then: History 1895-1965. Published by author, Ozark, Missouri.
Harris, Cyril M.	
1998	American Architecture: An Illustrated Encyclopedia. NY: W. W. Norton & Company.
Sanborn Map	
1900	Ozark, Christian County, Missouri, July 1900. New York: Sanborn-Perris Map Company.
1906	Ozark, Christian County, Missouri, October 1906. New York: Sanborn Map Company.
1914	Ozark, Christian County, Missouri, October 1914. New York: Sanborn Map Company.
1930	Ozark, Christian County, Missouri, August 1930. New York: Sanborn Map Company.



Building/Site Address	208 West Elm	Street		Parcel No USGS Loc		11.06.23.003. [Book 113/133	COLUMN TRANSPORT	Field No.		
Owner and Address, if diff	erent		Charlotte and Evan Duncan PO Box 472, Ozark MO					nstruction [	ruction Date	
Historic Name	e or Function	hospital				Current Fu	Inction	unknown		
Architectural Form/Style	Roof	Stories	Porch		Bldg Dimensions & Lot Size			aterials: rior Walls	Materials: Roof	
Rectangle plan	Rectangle plan hipped		1 entry	1 entry Bldg: 54' X : Lot: unkno		concrete block	stuct	o on rete block	asphalt shingle	
Ancillary Construc Structures Date(s		Contraction of the second	oof(s)	Bldg Dimensions		aterials: undation	Materials: Exterior Walls			Materials Roof
NONE										



Description: Rectangle plan with hipped roof, and two stories facing north. Exhibits some French Eclectic form in linear massed box style, steeply pitched hip roof with facade parallel ridge, and stucco exterior. Exposed rafter tails in soffit. Center door entry with pilaster, door modern with multipaned glazing in upper half. Second story windows are five ranked, first story has same symmetry with entry door playing as one, and another facade entry that likely replaced original window. All windows same size, one over one single hung, with decorative shutters. The structure sits on lot at an angle leading away from the street plane on the right end.

**Significance:** This building was built as a hospital in the 1940s. French Eclectic became popular after WW I when American soldiers spent some time in France, and photographic studies appeared in the 1920s which helped popularize the style for some areas during the 1920s and 1930s. It is the only such style building in Ozark.

## Bibliographic Sources:

Christian County Tax Assessor


n.a. Christian County Tax Records. Christian County Courthouse, Ozark, Missouri.

#### McAlester, Virginia and Lee McAlester

1996 A Field Guide to American Houses. NY: Alfred A. Knopf, Inc.

### Williams, John Eutsler

1988 By-Gone Days: Ozark in the Ozarks of Missouri. Published by author:



Building/Site Address	501 West Elr	n Street			Parcel N USGS L		11.06.23.0 [Book 122/	03.009.003 35]	Field	No.	3-9.3	
Owner and Address, if diff	erent	Bilyeu 54, Oz	zark MO				Constru	ction Da	te	c. 1940		
Historic Name	or Function	residen	се			Cu	rrent Functio	n residenc	e			
Architectural Form/Style	Roof	Stories		Porches	Bldg Dimens & Lot Siz	A	Materials: Foundatio		aterials:		Materials: Roof	
Rectangle plan short facade	front gable	d 1		1 open	Bldg: 26' X 32 Lot: 180' X 75	2.2	concrete block	wood fran asbestos		asphalt shing		
Ancillary Structures		ruction Roo			s) Bidg Dimensions		terials: ndation	Materials: Exterior Walls			Materials Roof	
NONE	Date	e(S)			Dimensions	Fou	ndation	Exterior	valis	_	Roo	



Description: Single story linear massed plan with short facade, facing south, with gabled roof. Porch is covered by dropped gabled roof supported by simple posts, no railing. Windows are paired one over one double hung. Door is replacement. Chimney in center ridge. Asbestos siding covers exterior. This building has full basement, and a rear addition of 22' X 14'.

Significance: Typical southern massed plan vernacular building, termed National folk by McAlester.

Roll 8277/Exp 7

### **Bibliographic Sources:**

Christian County Tax Assessor

n.a. Christian County Tax Records. Christian County Courthouse, Ozark, Missouri.

### McAlester, Virginia and Lee McAlester

1996 A Field Guide to American Houses. NY: Alfred A. Knopf, Inc.

### Sizemore, Jean

1994

Ozark Vernacular Houses: A Study of Rural Homeplaces in the Arkansas Ozarks, 1830-1930. Fayetteville: University of Arkansas Press.



Building/Site Address	102 East Fan	mer		Parcel No. or USGS Locale			3 Field No.		
Owner and Add	ress, if differe	nt Ka	thryn Pars	on		Construction Date		c. 1948	
Historic Name	or Function	reside	nce		Current Function	on residence			
Architectural Form/Style	Roof	Stories	Porch	es Bldg Dimension & Lot Size	Materials: Foundation	Materials: Exterior Walls	Materials Roof		
Modern massed plan	and gamment .		1 oper	Bldg: 30' X 24' Lot: 64' X 125'	concrete block	wood frame asbestos		asphalt shingle	
Ancillary Construction Structures Date(s)			Roof(s)	Bldg Dimensions	Materials: Foundation	Materials: Exterior Walls		terials: Roof	



Roll 9553/Exp 16

**Bibliographic Sources:** 

Christian County Tax Assessor

n.a. Christian County Tax Records. Christian County Courthouse, Ozark, Missouri.

McAlester, Virginia and Lee McAlester

1996 A Field Guide to American Houses. NY: Alfred A. Knopf, Inc.

Description: Rectangle plan, side gabled, facing nroth with attached one bay garage. Porch is covered with gabled roof, supported by decorative post and lattice work with an iron railing. Fenestration is assymetrical with a pair of one over one metal windows west of entry, and a large single pane fixed window flanked by vertical one over one single hung metal. Garage set at lower level with two small square windows in an overhead single door.

Significance: Typical modern dwelling, the choice right before the outbreak of WWII, and continued immediately after in 1946.



Building/Site Address	201 Ea	201 East Farmer					rcel No. or GS Locale		.06.23.003.040.0 ook 122/551; 29		Field	No.	3-40.9
Owner and Address, if different Sandra Ingenthron 389 North 21st, Ozark Mi						0				Con	struction [	Date	c. 1948
Historic Name or Function residence							Current Fu			nction	residence		
Architectural Form/Style			Stori	es	Porches		Bldg Dimensions & Lot Size				terials: rior Walls	Materials: Roof	
Square box plan	side	gabled	1	1 1 open 1 side en		Bldg: 28' X 26' Lot: 50' X 130'				od frame w/ /I siding		asphalt shingle	
Ancillary Structures			dg Din			aterials: undation	Materials: Exterior Walls		N	laterials: Roof			
NONE													



Roll 9553/Exp 8

**Description:** Simple cottage, facing south, side gabled with extended gable front porch entry. Porch roof supported by posts, board railing, and scalloped frieze. An east side entry has formed concrete steps and is protected by shed roof. Directly behind, a shed roof also protects a basement entrance. Windows are single panes one over one, and in the facade is a large picture size window.

Significance: The small and simple cottage is a repeated dwelling design in historic Ozark, built after WWII. Particularly, this building type dominates this portion of Farmer Street, built close to the street edge with large lot area stretching behind to the next street north (Jackson Street).

#### **Bibliographic Sources:**

Christian County Tax Assessor

n.a. Christian County Tax Records. Christian County Courthouse, Ozark, Missouri.

Gordon-Van Tine Company

1992 117 House Designs of the Twenties. Republication of Gordon-Van Tine Homes, 1923. NY: Dover Press, Inc.

#### McAlester, Virginia and Lee McAlester

1996 A Field Guide to American Houses. NY: Alfred A. Knopf, Inc.

### Sears, Roebuck and Co.

1991 Small Houses of the Twenties: The Sears, Roebuck 1926 House Catalog. Unabridged Reprint. NY: Dover Publications, Inc.

### Stevenson, Katherine Cole and H. Ward Jandl

1986 Houses by Mail: A Guide to Houses from Sears, Roebuck and Company. Washington, DC: Preservation Press, The National Trust for Historic Preservation.



Building/Site Address	203 Ea	03 East Farmer			Parcel No. or         11.06.23.003.040.008           USGS Locale         [Book 180/18; 270/7]					Field No.	3-40.8
Owner and Address, if diff						MO 65804		Construc	ction Date	e c. 1948	
Historic Name	or Fun	ction	reside	nce				Current Function	n residenc	ce	_
Architectural Form/Style			es I	Porches		mensions ot Size	Materials: Foundation	Materia Exterior		Materials: Roof	
Square plan	front	gabled	1		closed side entry	Bldg: 24 Lot: 60'		concrete	wood fram asbestos	wood frame w/ asphalt asbestos shingle	
Ancillary Structures	Ancillary Construction Roof(s) Structures Date(s)		Bidg (	Bldg Dimensions		laterials: undation	Materials: Exterior Wal		aterials: Roof		
NONE											



Roll 9697/Exp 32

**Description:** Square plan, simple cottage facing south with multiple front gables, one a gabled, but off center screened porch. An east side entrance is accessed by formed concrete steps. Windows are one over one single pane, single hung. Flue chimney is offset left. Building sits close to street with largest portion of lot stretching to next street north (Jackson Street).

Significance: The small, simple cottage is a design often repeated historic Ozark, especially after WWII. It is the dominant design choice on this and the street immediately north.

**Bibliographic Sources:** 

Christian County Tax Assessor

n.a. Christian County Tax Records. Christian County Courthouse, Ozark, Missouri.

Gordon-Van Tine Company

1992 117 House Designs of the Twenties. Republication of Gordon-Van Tine Homes, 1923. NY: Dover Press, Inc.

McAlester, Virginia and Lee McAlester

1996 A Field Guide to American Houses. NY: Alfred A. Knopf, Inc.

Sears, Roebuck and Co.

1991 Small Houses of the Twenties: The Sears, Roebuck 1926 House Catalog. Unabridged Reprint. NY: Dover Publications, Inc.

Sizemore, Jean 1994

Ozark Vernacular Houses: A Study of Rural Homeplaces in the Arkansas Ozarks, 1830-1930. Fayetteville: University of Arkansas Press.



						0	NAS	707 - 1	712	1	
Building/Site Address	205 East Farm	er			cel No. or SS Locale	11.06.23.003.040.007 [Book: 163/763]			d No.	3-40.7	
Owner and Address, if diff	erent		Ray & Maxine Painter Rt. 1, Box 170, Nixa MO 65714					enstruction Date c. 1			
Historic Name	e or Function	resider	nce			Current F	unction	residence			
Architectural Form/Style	Roof	Stori	es Porch		nensions t Size	Materials Foundatio		Materials: Exterior Walls		aterials: Roof	
Massed square plan	side gabled	1	1 open porch		Bldg: 26' X 24' Lot: 50' X 130'		hard	hard board lap		asphalt shingle	
Ancillary Structures	Construct Date(s		Roof(s)	Bldg Dimensions		terials: indation	Materials: Exterior Walls			Materials: Roof	
NONE											



Roll 9553/Exp 5

**Bibliographic Sources:** 

Christian County Tax Assessor

n.a. Christian County Tax Records. Christian County Courthouse, Ozark, Missouri.

McAlester, Virginia and Lee McAlester

1996 A Field Guide to American Houses. NY: Alfred A. Knopf, Inc.

Description: Single story simple cottage facing south with side gable and shallow eaves. Front gable extended porch roof is supported by simple posts and protects an open concrete slab with no railing. Center door is flanked by one over one single hung windows. Flue chimney is center on rear roof slope. Placed close to street with long back yard to next street to north (Jackson Street).

Significance: Simple cottage design, typical in post-WWII dwelling construction. It is among a row of such cottages, all of similar plans, size, and building dates, set along this portion of Farmer Street.



	-								0.00			0.40.0
Building/Site Address	207 E	ast Fa	mer			Parcel No. or USGS Locale		1.06.23.003.040. look 160/245]	006	Field	l No.	3-40.6
Owner and Address, if diffe	erent		Maxine P West Goo		Vixa	MO 65714			C	Construction	Date	c. 1900
Historic Name	or Fun	ction	residence	9				Current Funct	ion	residence	-	
Architectural Form/Style	1	Roof	Stories	Porch	es	Bldg Dimension Lot Size	IS &	Materials: Foundation		Materials: terior Walls	1	laterials: Roof
Rectangle, Hall & Parlor plan	sid ga	le bled	1	1 open		Bldg: 28' X 12' Lot: 78' X 80'		stone	wo	od cladding	asp	halt shingle
Ancillary Struct	ures		truction ate(s)	Roof(s)	Blo	lg Dimensions		laterials: oundation		iterials: rior Walls	N	laterials: Roof
NONE												



Description: Hall and parlor plan, as in two rooms wide, one deep plus rear addition. Side gabled, facing south, with gabled extended porch roof supported by wood posts on concrete slab, with no railing. Vertical two over two windows are double hung, and door is single glazed plain. It appears that the later buildings were larger copies of this facade and lot placement, whereby it sits close to the street with the bulk of the lot stretching to the next street to the north.

Significance: The earliest surviving structure on this street, although its facade is similar in design to its neighboring cottage designs as to be indistinguishable from these much later buildings.

Roll 9553/Exp 3

### **Bibliographic Sources:**


Christian County Tax Assessor

Christian County Tax Records. Christian County Courthouse, Ozark, Missouri. n.a.

McAlester, Virginia and Lee McAlester



Building/Site Address	209 East Far	ner			rcel No. or GS Locale		23.003.040.005 108/550; 266/6		Field No	. 3-40.	
Owner and Ad	dress, if diffe	ent	Scottie & I	<sup>p</sup> amela S	nider		_	Const	truction Dat	c. 1945	
Historic Nam	e or Function	resid	dence			Cur	rent Function	residen	ce		
	Form/Style		orches	Bldg Dimen & Lot Si		Materials: Foundation		erials: or Walls	Materials: Roof		
Square masse plan			i enclos		Bidg: 24' X 2 Lot: 64' X 80'		concrete	wood frame stucco		asphalt shingle	
Ancillary		ruction te(s)	Roof(s)	Bidg	Dimensions		aterials: undation	Materi Exterior		Materials: Roof	
NONE											



**Description:** Simple cottage, square plan as with its contemporaneous neighbors. Building faces south, built close to street with the bulk of its large lot stretching to the next street north (Jackson Street). Its roof is front gabled with shallow eaves, rear exterior chimney. The porch is offset left and enclosed. Door is multi-glazed. Porch facade window is modern.

Significance: Although its texture and porch have been significantly altered, this building contributes to the general building scale of the neighboring, contemporaneous buildings and resultant streetscape.

## **Bibliographic Sources:**

Christian County Tax Assessor n.a. Christian County Tax Records. Christian County Courthouse, Ozark, Missouri.

McAlester, Virginia and Lee McAlester



Building/Site Address	211 E	ast Far	mer		Parcel No. or USGS Locale		3.003.040.003 78/92; 231/354]		Field M	lo.	3-40.3
Owner and Address, if diffe	erent		Daniel G 1711 So		venue, Ozark			С	onstruction D	ate	c. 1940
Historic Name	or Fun	ction	residenc	æ			Current Funct	tion	residence	1.	
Architectural Form/Style	R	oof	Stories	Porch	es Bldg Dimen Lot Si		Materials: Foundation		Materials: terior Walls	Ma	aterials: Roof
Rectangle plan Hall & parlor	side ç	gable	1	enclose entry	ed Bldg: 14' X 2 Lot: 40' X 56		concrete	har	dboard lap	asph shin	
Ancillary Struct	tures		truction te(s)	Roof(s)	Bldg Dimension	States Construction	Materials: oundation		nterials: rior Walls		terials: Roof
NONE											



Roll 9543/Exp 34

Description: Gabled elevation facing street, this is a hall and parlor structure of two units wide and one deep, facing east and perpendicular to street. Enclosed entry porch has has formed concrete steps and street facing outside door.

Significance: Contributes to the streetscape through its small mass and proximity to street. This building may be much older than has been previously estimated based on its size and design.

#### **Bibliographic Sources:**

Christian County Tax Assessor

n.a. Christian County Tax Records. Christian County Courthouse, Ozark, Missouri.

McAlester, Virginia and Lee McAlester



Building/Site Address	212 West Farm	ier			Parcel N USGS L		11.06.23.003 [Book: 166/8		2 Field	No.	3-38.2
Owner and Address, if diff	erent		and Sue x 634, O		þ			Con	struction Da	ite	1930
Historic Nam	e or Function	residence					Current Fur	nction	residence		
Architectural Form/Style			Stories Porches		lldg Dimens & Lot Siz		Materials: Foundation		aterials: rior Walls	N	laterials: Roof
Rectangle massed plan	gable end	1	1 oper 1 side		ldg: 24' X 4 ot: 122' X		concrete	wood	l cladding	asph	alt shingle
Ancillary Structures	Construc Date(s		oof(s)		3ldg ensions	1000 C	terials: ndation	1	terials: ior Walls		Materials: Roof
NONE										1	-



Description: Small gable end rectangle with shallow eaves, dropped gabled porch roof supported by plain wood posts, diagonal supports, and railing. Windows are one over one single hung, and door is paneled with three vertical lights. Building sits high above street level, as street dips down to Garrison Branch valley.

Significance: Dwelling contributes to this street scape in its size and massing, although it sits opposite to the row of small cottages to the west. It is a typical modest pre-war Ozark building.

#### **Bibliographic Sources:**

Christian County Tax Assessor

Christian County Tax Records. Christian County Courthouse, Ozark, Missouri. n.a.

Gordon-Van Tine Company

1992 117 House Designs of the Twenties. Republication of Gordon-Van Tine Homes, 1923. NY: Dover Press, Inc.

McAlester, Virginia and Lee McAlester

1996 A Field Guide to American Houses. NY: Alfred A. Knopf, Inc.

Sears, Roebuck and Co.

1991 Small Houses of the Twenties: The Sears, Roebuck 1926 House Catalog. Unabridged Reprint. NY: Dover Publications, Inc.

Stevenson, Katherine Cole and H. Ward Jandl

1986 Houses by Mail: A Guide to Houses from Sears, Roebuck and Company. Washington, DC: Preservation Press, The National Trust for Historic Preservation.



Building/Site Address	203 East Hall				Parcel No. USGS Loca	.06.23.003 ook: 177/2	3.038.009 53-4 194/6	636]	Field No.	3-38.9
Owner and Add	Iress, if different	Radie an	d Marily	n Bur	าท		Co	nstruc	tion Date	c. 1914
Historic Name	or Function	esidence				Current	Function	res	idence	
Architectural Form/Style	Roof	Stories	Porc	hes	Bldg Dirne & Lot \$	Mater Found			aterials: rior Walls	Materials Roof
L-plan, gable front & wing	gabled, hipped addition	1	1 ope	n	Bldg: 40' X Lot: 75' X 1	concrete		wood w/asb	frame estos siding	asphalt shingle
Ancillary Structures	Constructio Date(s)	n Roof	f(s)		Bldg ensions	rials: dation		ateria erior V		Materials: Roof



**Description:** Originally a T-plan, historic remodeling converted this south facing building into an L-plan gable front and wing with porch in ell. Porch has dropped, low pitched roof supported by plain posts and railing, with lattice in the interstices. Prior to 1930 a second open porch added on east side and fully enclosed to create room addition. Second wing with hipped roof added to left or west side gable prior to 1930. Windows are divided light, one over one single hung, with metal awnings. Door is full divided light.

Significance: Gable front and wing is typical southern plan, a popular design throughout historic Ozark.

Roll 9543/Exp 27

### **Bibliographic Sources:**

Christian County Tax Assessor n.a. Christian County Tax Records. Christian County Courthouse, Ozark, Missouri.

### McAlester, Virginia and Lee McAlester

1996 A Field Guide to American Houses. NY: Alfred A. Knopf, Inc.

#### Sanborn Map

1914 Ozark, Christian County, Missouri, October 1914. New York: Sanborn Map Company.

1930 Ozark, Christian County, Missouri, August 1930. New York: Sanborn Map Company.

## Sizemore, Jean

1994



Building/Site Address	204 East Hall				Parcel I USGS L		11.06.23.003 [Book: 172/93		3 Field	No.	3-26.3
Owner and Address, if diff	erent			e Anderso venue, O				Cons	truction Da	ite	c. 1945
Historic Name	or Function	reside	ence				Current Fur	nction residence			
Architectural Form/Style	Roof	Stories		orches	Bldg Dimens & Lot Siz		Materials: Foundation		iterials: rior Walls	N	laterials: Roof
Rectangle L-pla Modern	n gable from & wing	gable front 1 & wing		open	Bldg: 36' X 32' Lot: 94' X 84'		concrete	asbestos siding		g asphalt shing	
Ancillary Structures	Constru Date		Roof(s		Bldg imensions		terials: ndation		erials: or Walls		Materials Roof
NONE											



**Description:** One story gable front, in a minimal traditional style with attached garage, facing north. Facade porch in ell is open, entry from the garage end and the front sidewalk as well. Extended roof is supported by posts, made decorative by pairing of the upright posts and placement of small wood pieces in between to create a zig-zag pattern. Scalloped fascia completes the decorative detailing on this facade. Windows in gable end facade consist of one fixed picture flanked by single hung one over one vertical. The primary facade window is similar, but with a pair of fixed panes flanked by vertical one over one single hung windows. Garage is attached at left gable end, but has a dropped, side gabled roof with single bay opening.

Significance: Typical of the modern building styles popular in post-war 1940s and 1950s Ozark.

**Bibliographic Sources:** 

Christian County Tax Assessor

n.a. Christian County Tax Records. Christian County Courthouse, Ozark, Missouri.

McAlester, Virginia and Lee McAlester

1996 A Field Guide to American Houses. NY: Alfred A. Knopf, Inc.

### Walker, Lester

1997 American Shelter. Woodstock, NY: The Overlook Press.



205 E	East Hall							10 Field No.	3-38.10
dress,	if different	David and B	etty Jenks, a	and Patric	ia Hughes	5	Cor	struction Date	1945
e or Fu	unction	residence				Current	Function	residence	
	Roof	Stories	Porches					Materials: Exterior Walls	Materials Roof
d plan	side gable	ed 1	1 open			concre			asphalt shingle
	Construction Date(s)	on Roof(s)		~					Materials: Roof
	dress,	ral Roof le side gable Constructio	dress, if different     David and B       e or Function     residence       ral     Roof     Stories       d plan     side gabled     1       Construction     Roof(s)	dress, if different     David and Betty Jenks,       e or Function     residence       ral     Roof     Stories     Porches       d plan     side gabled     1     1 open       Construction     Roof(s)     B	205 East Hall     USGS L       dress, if different     David and Betty Jenks, and Patric       residence       ral     Roof     Stories     Porches     Bldg Din       d plan     side gabled     1     orgon (s)       Construction     Roof(s)     Bldg	205 East Hall     USGS Locale       dress, if different     David and Betty Jenks, and Patricia Hughes       e or Function     residence       ral     Roof     Stories     Porches     Bldg Dimensions       d plan     side gabled     1     1 open     Bldg: 28' X 24'       Construction     Roof(s)     Bldg     Mater	USGS Locale       [Book: 192         dress, if different       David and Betty Jenks, and Patricia Hughes         e or Function       residence       Current I         ral       Roof       Stories       Porches       Bldg Dimensions & Lot Size       Mater         d plan       side gabled       1       1 open       Bldg: 28' X 24' Lot: 50' X 168'       concret         Construction       Roof(s)       Bldg       Materials:	USGS Locale       [Book: 192/108]         USGS Locale       [Book: 192/108]         dress, if different       David and Betty Jenks, and Patricia Hughes       Content Function         residence       Current Function         residence       Current Function         ral       Roof       Stories       Porches       Bldg Dimensions & Lot Size       Materials: Foundation         concrete       Materials:         d plan       side gabled       1       Dot open       Bldg: 28' X 24' Lot: 50' X 168'       Concrete       w         Construction       Roof(s)       Bldg       Materials:	USGS Locale       [Book: 192/108]         dress, if different       David and Betty Jenks, and Patricia Hughes       Construction Date         e or Function       residence       Current Function       residence         ral       Roof       Stories       Porches       Bldg Dimensions & Lot Size       Materials: Foundation       Materials: Exterior Walls         construction       nesidence         gldg Dimensions & Lot Size       Materials: Foundation       Materials: Exterior Walls         d plan       side gabled       1       open       Bldg: 28' X 24' Lot: 50' X 168'       concrete       wood frame w/ metal siding         Construction       Reof(s)       Bldg       Materials:         Construction       Reof(s)       Bldg       Materials:



Description: Small square plan cottage, facing north, side gabled and front extended gable porch roof. Porch roof is supported by modern iron supports with railing on front only. Porch and steps are poured concrete. Modern replacement metal windows are one over one, with one on each side of entry. Entry is odd center left and door is single glazed paneled wood. Brick chimney is in center ridge.

Significance:Typical small cottage plan common in post-war Ozark neighborhoods.

Roll 9543/Exp 30

### **Bibliographic Sources:**

Christian County Tax Assessor

n.a. Christian County Tax Records. Christian County Courthouse, Ozark, Missouri.

### McAlester, Virginia and Lee McAlester

1996 A Field Guide to American Houses. NY: Alfred A. Knopf, Inc.

### Sizemore, Jean



					and a second			CAIAS	-2002	01
Building/Site Address	206 East Hall			Parcel No. USGS Loc		06.23.00 ok: 153/4	3.026.00 444 ]	2 Field	No. 3-	-26.2
Owner and Address, if diff	erent		Lucille Cornog ox 271, Ozark N	MO			Cons	struction Dat	e c. 1	945
Historic Name	e or Function	resid	ence		Cu	irrent Fu	unction	residence		
Architectural Form/Style	Roof	Stori	ies Porches	Bldg Dimension & Lot Size		erials: Idation		aterials: erior Walls	Mater	
Square plan	side gable	1	1 open	Bldg: 20' X 20' Lot: 50' X 96'	concre block	ete	wood w/asb	frame estos siding	asphalt shingle	
Ancillary Structures		Construction Roo Date(s)		Bldg Dimensions	Materi Founda		and the second second	terials: rior Walls	Materials: Roof	
1. garage	c. 1945		front gable	20' X 20'	concrete	block	asbesto	s siding	asphalt s	hingle



Description: Square plan cottage with rear addition, side gables, facing north. Open porch is poured concrete, its roof is an extended flat with wood post supports and railing, composed into simple decorative patterns by attachment of small boards between uprights in diamond pattern. Entrance is from right, or driveway path. Pair of metal one over one windows to right of door, and one similar window to the left of the entrance. Garage is single bay with pedestrian door to left of automobile entrance. It sits to the right and rear of dwelling.

Significance: This is a typically modest Ozark cottage structure built after WWII, small but including automobile garage.

**Bibliographic Sources:** 

Christian County Tax Assessor

Christian County Tax Records. Christian County Courthouse, Ozark, Missouri. n.a.

## McAlester, Virginia and Lee McAlester

1996 A Field Guide to American Houses. NY: Alfred A. Knopf, Inc.

### Sears, Roebuck and Co.

1991 Small Houses of the Twenties: The Sears, Roebuck 1926 House Catalog. Unabridged Reprint. NY: Dover Publications, Inc.

#### Sizemore, Jean 1994



Building/Site Address	207 East Hall				Parcel N USGS L	 11.06.23.0 [Book: 153	03.038.01 3/11]	1 Field No	3-38.11
Owner and Add	dress, if differer	nt Nell	lie Grider				Cons	struction Date	c. 1920
Historic Name	e or Function	residen	nce			Current I	unction	residence	
Architectural Form/Style	Roof	Storie	es Porci	hes Blo	dg Dimens & Lot Siz	Materials Foundation		Materials: terior Walls	Materials: Roof
Rectangle plan short facade	gable end	1	closed		lg: 20' X 30 t: 78' X 100	concrete		d frame sbestos siding	asphalt shingle
Ancillary Structures	Construc Date(s		Roof(s)		dg nsions	 terials: ndation		erials: ior Walls	Materials: Roof
NONE									



Description: Single storied, multiple end gabled, short facade rectangle plan building, facing south. Eave overhang has exposed rafter ends. Facade porch is enclosed, but the large casement windows, one on each side of door, and one panel at each end elevation, help retain the openness a porch might have. Entry is covered with modest, arched roof supported by lattice arbors on either side. Small addition, measuring 6 X 23 feet, was added prior to 1930 appears at rear, west elevation.

Significance: Contributes to this historic street scape through design style, mass, and plan,

#### **Bibliographic Sources:**

Christian County Tax Assessor Christian County Tax Records. Christian County Courthouse, Ozark, Missouri. n.a. Gordon-Van Tine Company

1992 117 House Designs of the Twenties. Republication of Gordon-Van Tine Homes, 1923. NY: Dover Press, Inc.

#### McAlester, Virginia and Lee McAlester

A Field Guide to American Houses. NY: Alfred A. Knopf, Inc. 1996

### Sanborn Map

1930 Ozark, Christian County, Missouri, August 1930. New York: Sanborn Map Company.

#### Sears, Roebuck and Co. 1991

Small Houses of the Twenties: The Sears, Roebuck 1926 House Catalog. Unabridged Reprint. NY: Dover Publications, Inc.

#### Sizemore, Jean



Building/Site Address	208 East H	all			Parcel No. or USGS Locale		23.003.026.00 54; 172/165; 2		Field M	lo.	3-26.1
Owner and Ad	dress, if dif	erent	Sha	d and Miche	lle Gamel			Const	ruction Date		c. 1878
Historic Nam	e or Functio	n re	esiden	се			Current Fur	nction	residence		
Architectural Form/Style	Roof	Sto	ories	Porches	Bldg Dimension & Lot Size		Materials: Foundation	1	terials: rior Walls	M	aterials: Roof
L-plan	gable front & wing	1½		1 open	Bldg: 28' X 28' Lot: 80' X 96'	со	ncrete block	wood	cladding	asph shin	
Ancillary Structures		tructio Ite(s)	n	Roof(s)	Bldg Dimension		Materials: oundation		terials: rior Walls	M	aterials: Roof
NONE											



Description: This gable front and wing faces northeast, occupying the comer of Hall Street and 4th Avenue, its ell porch addressing the street corner occupation of the building. Wings are of equal proportions, and the ell porch has dropped roof with a pediment at the comer entry, supported by classical columns set on brick pedestals, and a wood railing. Two entrance doors with transom lights are positioned in the comer, each awkwardly close to the other. Windows are one over one double hung, one on each level in each gable end. Chimney located on ridge near juncture of two box units. Small open porch added to back has shed roof and spindle columns, concrete floor.

Significance: Built by a Mr. Whitlock of nearby Sparta, Missouri, it was owned in the 1890s by Jacob Hartley, local judge. By 1911 it was owned by William C. Vanderventer, a local attorney. Mr. Vanderventer's father was from Garrison, Missouri and a member of the Christian County Baldknobbers. This is a fine example of the gable front and wing house whose popularity migrates from the rural South. It exemplifies the early Southern influences in Ozark, before more Midwestern building patterns became preferred in the early 20th century.

### **Bibliographic Sources:**

Christian County Tax Assessor n.a. Christian County Tax Records. Christian County Courthouse, Ozark, Missouri.

#### McAlester, Virginia and Lee McAlester

1996 A Field Guide to American Houses. NY: Alfred A. Knopf, Inc.

#### Sanborn Map

- 1906 Ozark, Christian County, Missouri, October 1906. New York: Sanborn Map Company.
- 1914 Ozark, Christian County, Missouri, October 1914. New York: Sanborn Map Company.
- 1930 Ozark, Christian County, Missouri, August 1930. New York: Sanborn Map Company.

#### Sizemore, Jean



Building/Site Address	101 West Ha	II Stree	t			el No. or S Locale	11.06.23 [Book: 2	3.003.039.0 <sup>-</sup> 14/241]	10 Field	d No.	3-39.10
Owner and Add different	lress, if	Ra	amona	K. Richar	ds			Cor	struction D	ate	1940
Historic Name	or Function	reside	ence				Curren	t Function	residence		
Architectural Form/Style	Roof	Stor	Stories Porches E		Bidg Dim & Lot		Materia Foundat		laterials: erior Walls	M	aterials: Roof
Square plan	re plan side gable 1 1		1 entry		Bldg: 28' X 28' Lot: 63' X 90'		woo	d cladding	asphalt shingl		
Ancillary Structures			Bldg Dimensions		iterials: Indation	Mate Exterio			terials: Roof		
NONE											



Roll 9699/Exp 8

Description: Square plan single story, facing south, with addition that wraps around northeast corner, near detached garage. Entry is enclosed, projecting steeply pitched Tudor style with the left eave flared and sweeping below principle roof line. Eaves have minimal overhang. Windows are multiple panes over single glazing, single hung. These are in pair on right side of door, and a single to the left of the door. Casement windows appear in facade of addition to the right. Garage is detached, located to the rear and facing east. It is a single bay, rectangle, gable end wood frame building. Chimney is in center on ridge.

Significance: Typical of prewar Tudor styling, popular throughout the Unites States, and seen in numerous buildings in this historic Ozark neighborhood,

#### **Bibliographic Sources:**

Christian County Tax Assessor

n.a. Christian County Tax Records. Christian County Courthouse, Ozark, Missouri.

McAlester, Virginia and Lee McAlester



Building/Site Address	307 West Ha			Parcei USGS I		[Book: 170/3	-	to attack D	-4-	o 1020
Owner and Address, if diff	ferent		and Donna Wren, Oza				Con	struction Da	ate	c. 1930
Historic Name	or Function	residence	e		_	Current Fu	Inction	residence		
Architectural Form/Style			s Porch	es Bidg Dime & Lot S		Materials: Foundation		aterials: prior Walls		terials: Roof
L-plan	gable front & hipped wing	1	1 open	Bldg: 28' X Lot: 70' X 1		concrete block	wood	d cladding	aspha	lt shingle
Ancillary Structures	Construct Date(s)		oof(s)	Bldg Dimensions		erials: ndation	Mate			terials: Roof



Roll 8408/Exp 17

**Bibliographic Sources:** 

Christian County Tax Assessor

n.a. Christian County Tax Records. Christian County Courthouse, Ozark, Missouri.

McAlester, Virginia and Lee McAlester

1996 A Field Guide to American Houses. NY: Alfred A. Knopf, Inc.

#### Sizemore, Jean 1994

Ozark Vernacular Houses: A Study of Rural Homeplaces in the Arkansas Ozarks, 1830-1930. Fayetteville: University of Arkansas Press.

**Description:** Single story gable front, with returns, and hipped wing, facing south. Porch in ell has dropped roof supported by wood posts in pairs with small wood pieces between to form zig-zag pattern. Primary facade window is fixed single pane flanked by vertical one over one single hung. One over one replacement window in hipped facade. Chimney in center ridge.

Significance: The gable and wing plan with porch in ell is a persistent design, more commonly single story when built this late, as seen here. A common building choice in historic Ozark until onset of the Second World War.



Building/Site Address	308 West Ha				Parcel No. or         11.06.23.00           USGS Locale         [Book: 172/4]					3-5.3		
Owner and Address, if dif	Larry Bl 5272 Tv	ades winwoods Avenue, Memphis TN 38134					Constru	onstruction Date		c. 1920		
Historic Name	or Function	reside	nce			Cu	rrent Functio	n resider	ice			
Architectural Form/Style	Roof	Stori	ies Por	ches I	Bldg Dimen & Lot Siz		Materials: Foundation		Materials: Exterior Walls		Materials: Roof	
Massed L- plan	Gable front & wing	1	1 op		Bldg: 34' X 2 Lot:	8'	stone	wood cl	adding	asphalt shin		
Ancillary Structures	Constru Date(		Roof(s)		Bldg ensions		terials: indation	Materi Exterior			Materials: Roof	
NONE												



Roll 8408/Exp 14

Description: Single story gable front and wing, facing north. Porch in ell has dropped shed roof, supported by modern iron posts and railing. Gable facade windows are a pair of six over one single hung, and a single window on porch is divided six over six and single hung. Door is modern replacement. Two brick chimneys located on rear slope, one in center, and the other off center right. A side gabled addition located on left.

Significance: This typical gable and wing plan is the most prominent style in Ozark through the pre-war period. The building contributes to the historic streetscape in the downtown district.

### **Bibliographic Sources:**

Christian County Tax Assessor

n.a. Christian County Tax Records. Christian County Courthouse, Ozark, Missouri.

#### Gordon-Van Tine Company

1992 117 House Designs of the Twenties. Republication of Gordon-Van Tine Homes, 1923. NY: Dover Press, Inc.

#### McAlester, Virginia and Lee McAlester

1996 A Field Guide to American Houses. NY: Alfred A. Knopf, Inc.

### Sears, Roebuck and Co.

1991 Small Houses of the Twenties: The Sears, Roebuck 1926 House Catalog. Unabridged Reprint. NY: Dover Publications, Inc.

### Sizemore, Jean



Building/Site Address	402 West H				Parcel No. or         11.0623.003.00           USGS Locale         [Book: 170/433]					3-5.4		
Owner and Robert Address, if different PO Bo			conard 2741, Dallas TX 75221					Construction Dat		te c. 1860		
Historic Name	or Function	reside	ence			Cu	rrent Function	residenc	e			
Architectural Form/Style	Roof	Stor	ies F	Porches	Bldg Dimensi & Lot Size	0.000000	Materials: Foundation	Materia Exterior			Materials: Roof	
Massed square plan	gable front & wing	11/2	1	integral	Bldg: 28' X 28' Lot: 96' X 192'		stone	frame w/as siding	bestos	asphalt	phalt shingle	
Ancillary Structures	Construction Date(s)		Roof(		Bldg mensions		Materials: oundation	Materials: Exterior Walls			terials: Roof	
NONE						11010						



Description: One and one-half story massed plan, facing north, gable front and wing with integral porch beneath principle roof. Classical wood columns support roof, but porch has no railing. Gable front spans whole facade. Door is single glazed panel flanked by side lights and transom above. All windows are one over one double hung. Building was remodeled in 1905 to include rear additions.

Significance: A gable and wing type less common in Ozark with its integral porch and broad gabled front. Building contributes to the historic streetscape in its massing, style, and position.

### **Bibliographic Sources:**

Christian County Tax Assessor

n.a. Christian County Tax Records. Christian County Courthouse, Ozark, Missouri.

Doss, Mary (Brown)

1979 Ozark: Now & Then: History 1895-1965. Published by author, Ozark, Missouri.

#### McAlester, Virginia and Lee McAlester

1996 A Field Guide to American Houses. NY: Alfred A. Knopf, Inc.

## Sizemore, Jean



Building/Site Address	604 East Jac	t Jackson					Parcel No. or USGS Locale [Book 189					d No. 4-10.2		
Owner and Address, if diff		and Culah Nixon ast Diane							Construction Da		ate 1938			
Historic Name or Function		residence					Cu	Current Function			residence			
Architectural Form/Style	Roof	Sto	ries	Porci	hes	Bldg Dimen & Lot Si				Materials: Exterior Walls		Materials: Roof		
massed plan	side gable	d 1		1 ope	n	Bldg: 28' X 2 Lot: 7.41 acr		concrete		wood clad	dding	asphal	halt shingle	
Ancillary Structures			Roof(s)		Di	Bldg Dimensions		Materials: Foundation		Materials: Exterior Walls			terials: Roof	
<ol> <li>cabin</li> <li>barn</li> <li>log shed</li> </ol>	1938 1940 unknow	gable gable			12' X 22' 40' X 12' 6' X 6'			concrete w		wood cladding wood cladding log		sheet	t shingle metal mposition	





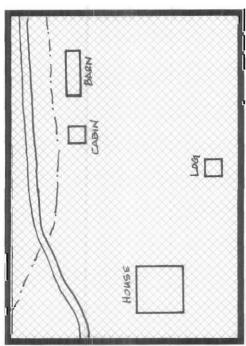




Barre Roll 8278 Log structure Rol. 8278

Description: Single story massed plan, facing north, with low pitch side gables. Modern deck replaced original porch, and this is uncovered, full front and wraps to left side elevation. It is simple wood deck with post and board railing. The symmetrical facade has central doorway and one over one windows on either side. Left elevation is a repeat of this, but the door has a shed roof of metal supported by metal brackets. The cabin is a one room frame structure in rectangle plan, facing south, with simple vertical wood siding. Primary access is on right elevation near facade corner. Viewed from rear, or north, is deteriorated porch with shed roof, shuttered windows on either side of door. Cellar space is accessed here with door through stone foundation. Barn is a rectangle plan with gable end utility access, vertical board siding. It has some add-ons that do not posses integrity. Log structure facing north, is miniature in height, has porch area at front covered by principle roof which is supported at the corners by posts. Windows are on facade, with door on left, and in side elevations. Its original use or origin is unknown.

Significance: Example of simple farm complex located in picturesque creek valley at the eastern edge of historic city development, this site overlooks historic road access to Jackson Port, from where manufactured goods were transported from the navigable terminus of the White River.



Site Plan for Multiple Structures Not to Scale

### Bibliographic Sources:

Christian County Tax Assessor

n.a. Christian County Tax Records. Christian County Courthouse, Ozark, Missouri.

### McAlester, Virginia and Lee McAlester

1996 A Field Guide to American Houses. NY: Alfred A. Knopf, Inc.

Sizemore, Jean 1994

Ozark Vernacular Houses: A Study of Rural Homeplaces in the Arkansas Ozarks, 1830-1930. Fayetteville: University of Arkansas Press.

### Williams, John Eutsler

1988 By-Gone Days: Ozark in the Ozarks of Missouri. Published by author.









Building/Site Address	103 West Jackso	n		Parcel No USGS Lo				d No.	3-1.12	
Owner and Add	lress, if different	Amos a	and Leona S	mith			Construction Date		1920	
Historic Name	or Function re	sidence			Cu	rrent Function	residence			
Architectural Form/Style	Roof	Stories	Porches	Bldg Dimensi & Lot Size		Materials: Foundation	Materials: Exterior Walls		Materials: Roof	
Craftsman	multiple gable	1½	1 open	Bldg: 40' X 35 Lot: 168' X 17		concrete	frame with stucco	aspha	halt shingle	
Ancillary Structures	Constructi Date(s)	on Ro	oof(s)	Bldg Dimensions		Materials: oundation	Materials: Exterior Wall		Aaterials: Roof	
NONE										



**Description:** One and one-half story dwelling facing south. This Craftsman house has multiple, low pitched gables on front and side right elevation, large wrap porch with roof supports of wood piers set on concrete pedestals, and twelve over one single hung windows, occurring usually in pairs. Porch railing is of wide boards raised above porch floor. Exterior is stucco, and it has a basement that measures 30' X 44'.

**Significance:** This Craftsman building is an atypically trendsetting building style for Ozark in the 1920s. Elaborate, contemporary house styles were not typically seen here contemporaneous with national trends.



## Bibliographic Sources:

Christian County Tax Assessor n.a. Christian County Tax Records. Christian County Courthouse, Ozark, Missouri. Gordon-Van Tine Company 117 House Designs of the Twenties. Republication of Gordon-Van Tine Homes, 1923. NY: Dover Press, Inc. 1992 Harris, Cyril M. 1998 American Architecture: An Illustrated Encyclopedia. NY: W. W. Norton & Company. McAlester, Virginia and Lee McAlester A Field Guide to American Houses. NY: Alfred A. Knopf, Inc. 1996 Sizemore, Jean 1994 Ozark Vernacular Houses: A Study of Rural Homeplaces in the Arkansas Ozarks, 1830-1930. Fayetteville: University of Arkansas Press. Stevenson, Katherine Cole and H. Ward Jandl 1986 Houses by Mail: A Guide to Houses from Sears, Roebuck and Company. Washington, DC: Preservation Press, The National Trust for Historic Preservation.

#### Walker, Lester

1997

American Shelter: Woodstock, NY: The Overlook Press.



Building/Site Address	201 West Jac	kson			Parcel No. or USGS Locale		.06.23.003.001 ook 103/196; 22		Field	No. 3-1.8	
Owner and Ad	dress, if differ	ent T	homas &	& Vergie A	bney			Co	onstruction D	ate c. 1930	
Historic Nam	e or Function	resid	lence				Current Fund	tion	residence	-	
Architectural Form/Style	Roof	Stor	ies	Porches	Bldg. Dime & Lot S		Materials: Foundation		Materials: aterior Walls	Materials: Roof	
Massed plan	side gable	1½		closed entry	Bldg.: 34' X Lot: 72' X 16		concrete	wo	od cladding	asphalt shingle	
Ancillary Structures		ruction e(s)	Roof(		Bldg. mensions		aterials: undation		aterials: erior Walls	Materials: Roof	
1. garage	c. 193	0	gable	18' X	26'	concre	ete	wood	cladding	asphalt shingle	





Garage Roll 8333/Exp 25



Description: One and one-half stories with steeply pitched, side gabled roof and shallow overhang. Entry is a through projected gable with steep pitch and the flared eave that sweeps low beneath primary eave. Windows two pairs of six over one, single hung. Garage is two units, or bays, wide with gabled roof. Dwelling adjacent to the right, or east, has similar plan with side gable, short eaves, closed entry with long eave, six over one glazing, and detached garage.

Significance: This building occupies and contributes to the streetscape of perhaps the oldest road in Ozark. Period houses were popular in other parts of the country between the first World War and the Great Depression, and perhaps this house, and it's neighbor, are similar attempts to copy an element of style onto the facade of a simple box plan.

## **Bibliographic Sources:**

Christian County Tax Assessor

n.a. Christian County Tax Records. Christian County Courthouse, Ozark, Missouri.

### McAlester, Virginia and Lee McAlester

1996 A Field Guide to American Houses. NY: Alfred A. Knopf, Inc.





Building/Site Address	203 West Jac	kson Street		10.000	Parcel No. o USGS Local	and the second se		3.001.01 207; 195/2		Field No.	3-1.10
Owner and Add	ress, if differe	nt Frank	& Mitzi L	oren	Z.			Cor	nstruct	tion Date	c. 1930
Historic Name	or Function	residence				Cu	rrent Fu	nction	resid	lence	
Architectural Form/Style	Roof	Stories	Porch	hes	Bldg. Dime & Lot S			erials: Idation	and the second second	aterials: rior Walls	Materials: Roof
Square massed plan	side & from gabled	nt 1½	1 oper	n	Bldg.: 36' X Lot: 168' X		concreblock	ete & stone		d frame nyl siding	asphalt shingle
Ancillary Structures	Constructi Date(s)	on Roof	(s)		Bldg. nensions	Mater Found			terials ior Wa	Colore to be and	Materials: Roof
1. garage	1940	gable		22' X	20'	concrete	e	wood s	hingle	asp	halt shingle





Description: Square plan, facing south, side gabled with multiple facade gables, a primary and an entry. The left eave of the primary facade gable flares, and the left eave of the gabled entry facade extends well below the principle roof line. A flagstone chimney is tucked between the entry elevation and the side gabled unit. The shape of the chimney shoulder mimics the slope of the entry eave. The ground level porch is open with wood lattice railing, and likely a late addition. Windows are six over one single-hung, occurring in double pairs on facade with metal awnings all around. Separate garage is small two bay frame with sawtooth wood shingling exterior walls, and side gables.

Significance: This building occupies the terminus of one of the oldest streets in Ozark. During the early 1930s, architects were copying old style elements onto new buildings, such as the Tudor suggestions on this building,

## Bibliographic Sources:

Christian County Tax Assessor

n.a. Christian County Tax Records. Christian County Courthouse, Ozark, Missouri,

### McAlester, Virginia and Lee McAlester

1996 A Field Guide to American Houses. NY: Alfred A. Knopf, Inc.





Building/Site Address	301 West Ja	ckson Str	reet		Parcel N USGS Lo		11.0623.003.0 [Book: 191/74		ld No.	3-1.14
Owner and Address, if diff	erent			el Armitag / 176 E, C	e hestnutridge M	D 6563	0	Construction I	Date	c.1920
Historic Name	or Function	residen	ice			Cur	rent Function	residence		
Architectural Form/Style	Roof	Sto	ries F	Porches	Bldg Dimen & Lot Siz		Materials: Foundation	Materials: Exterior Walls		laterials: Roof
Rectangle plan Hall & Parlor	side gable	d 1	1	open	Bldg.: 28' X 14 Lot: 60' X 170		stone	frame w/vinyl siding	asph	alt shingle
Ancillary Structures	Constr Date		Roof(		Bldg imensions		aterials: oundation	Materials: Exterior Walls	P	laterials: Roof
NONE								1		



Roll 8333/Exp 29

### **Bibliographic Sources:**

Christian County Tax Assessor

Christian County Tax Records. Christian County Courthouse, Ozark, Missouri. n.a.

Gordon-Van Tine Company

1992 117 House Designs of the Twenties. Republication of Gordon-Van Tine Homes, 1923. NY: Dover Press, Inc.

### McAlester, Virginia and Lee McAlester

1996 A Field Guide to American Houses. NY: Alfred A. Knopf, Inc.

### Sears, Roebuck and Co.

1991 Small Houses of the Twenties: The Sears, Roebuck 1926 House Catalog. Unabridged Reprint. NY: Dover Publications, Inc.

Sizemore, Jean

1994 Ozark Vernacular Houses: A Study of Rural Homeplaces in the Arkansas Ozarks, 1830-1930. Fayetteville: University of Arkansas Press.

#### Williams, John Eutsler

1988 By-Gone Days: Ozark in the Ozarks of Missouri. Published by author.

Description: Single story hall and parlor (two rooms wide, one room deep) facing south, with addition on rear elevation. Windows are one over one double hung with metal storms on exterior. Porch is covered by extended roof supported by simple posts, but no railing. It is full width, and of poured concrete slab, Chimney on center ridge. Dwelling sits near street on a very large lot that drops to Garrison Branch. The expansive back yard is virtually a flood plain for the creek.

Significance: This is a typical hall and parlor plan, popular throughout the southern Ozarks in decades previous. It persistence or popularity in Ozark is evidence of this city's slowness to adopt new building styles. There are numerous hall and parlor dwellings along Jackson Street, perhaps the oldest continuously used road in Ozark, for this is the wagon trail to the White River port at Jackson, Arkansas from where most manufactured goods were distributed in this area before arrival of the railroad.



Building/Site Address	305 West Ja	ckson				Parcel N USGS L		11.06.23.0 [Book: 140		01.018	Field	No.	3-1.18
Owner and Ad	dress, if differ	ent	Orville I	Davidso	n					Construe	ction Da	ite	1923
Historic Name	or Function	reside	ence				Cu	rrent Functio	on	residenc	e		
Architectural Form/Style	Roof	St	tories	Porch	nes I	Bldg Dimens & Lot Siz		Materials Foundatio		Materi Exterior		М	aterials: Roof
Rectangle plan long facade	side gable	d 1		1 entr	/	Bldg: 36' X 14 Lot: 115' X 33		concrete		frame w/r siding	metal	asph	alt shingle
Ancillary Structures	Constr		Ro	of(s)		Bldg ensions		iterials: Indation	1	Materia Exterior V			Materials Roof
NONE													



**Description:** Rectangle plan, single story facing south with side gabled roof. Porch is entry only with extended gable roof supported by two corner posts. Original plan was hall and parlor of 24' X 14', but 12' addition was added to facade, right end at unknown date. Windows are one over one metal replacements, with one on either side of entry, and one in addition right.

Significance: Although its original hall and parlor sizing is altered with addition, its massing has not been so altered as to destroy the reading of the hall and parlor. It continues to contribute to this historic streetscape.

### **Bibliographic Sources:**

Christian County Tax Assessor

n.a. Christian County Tax Records. Christian County Courthouse, Ozark, Missouri.

Gordon-Van Tine Company

1992 117 House Designs of the Twenties. Republication of Gordon-Van Tine Homes, 1923. NY: Dover Press, Inc.

Harris, Cyril M.

1998 American Architecture: An Illustrated Encyclopedia. NY: W. W. Norton & Company.

McAlester, Virginia and Lee McAlester

1996 A Field Guide to American Houses. NY: Alfred A. Knopf, Inc.

Sears, Roebuck and Co.

1991 Small Houses of the Twenties: The Sears, Roebuck 1926 House Catalog. Unabridged Reprint. NY: Dover Publications, Inc.

Sizemore, Jean



Building/Site Address	402 McCra	cken Roa	d			Parcel N USGS L		11.06.23.0 [Book 297			Field	No.	2-4.1
Owner and Address, if diff	erent	Bass Pi 1935 So			ll, Sprin	ngfield, MO 6	5808			Construc	tion Dat	e	1928
Historic Name	or Function	n resid	dence				Cu	rrent Functi	on	residence	9		
Architectural Form/Style	Roof	Sto	ries	Porch	ies E	Bidg Dimen: & Lot Siz		Materials Foundatio		Materia Exterior \	22.00	Materials: Roof	
Craftsman	gabled	1		1 oper		Bldg: 26' X 4 .ot: 170' X 2		concrete		wood clad	ding	asphal	t shingle
Ancillary Structures	Constru Date		Roo	of(s)		Bldg ensions		terials: Indation		Material Exterior W		M	aterials: Roof
NONE													



Description: Single story with bungaloid features such as multiple front gables with triangular knee brackets, multiple low pitched front gables, wrap porch with dripped side gabled roof supported by tapered square wood columns on brick piers. Windows are eight over one single hung. Addition to rear are two story, added in 1950. Structure occupies an elevated corner across from the historic Ozark Mill.

Significance: Typical bungaloid dwelling, occupying a prominent corner at the northwest edge of the historic downtown district.

Roll 9698/Exp 25

## **Bibliographic Sources:**

Christian County Tax Assessor

Christian County Tax Records. Christian County Courthouse, Ozark, Missouri. n.a.

Gordon-Van Tine Company 117 House Designs of the Twenties. Republication of Gordon-Van Tine Homes, 1923. NY: Dover Press, Inc. 1992

## McAlester, Virginia and Lee McAlester

1,996 A Field Guide to American Houses. NY: Alfred A. Knopf, Inc.

## Sanborn Map

1930 Ozark, Christian County, Missouri, August 1930. New York: Sanborn Map Company.

### Sears, Roebuck and Co. 1991

Small Houses of the Twenties: The Sears, Roebuck 1926 House Catalog. Unabridged Reprint, NY: Dover Publications, Inc.

#### Walker, Lester

1997 American Shelter. Woodstock, NY: The Overlook Press.



										C	NAS	2005-	0143
Building/Site Address	and the second second second		at Ozar n Road	kΜ	lill		el No. or 6 Locale	11.06.23. [Book ]	003.002.00	1	F	terials: rior Walls	3-2.1-1
Owner and Address, if diffe	erent		of Ozarl Box 295		zark MO					С	onstruc	tion Date	1914
Historic Name	or Fur	nction	Finley	Ri	ver Bridg	je at Ozark N	Vill		Current	Fun	ction	auto brid	ge
Architectu Form/Sty	and the second se		Stories		Roof	Porches	-	imensions ot Size	Materia Foundat				Materials: Roof
metal through tr bridge	uss		N/A		none	N/A	Bldg.: Lot: N/A		concrete stone pie		metal		none
Ancillary Structures	0	Constr Date	uction e(s)	R	oof(s)	Bldg Dimensi		Material Foundati			terials: ior Wall		laterials: Roof
NONE													

**Description:** This is two-lane steel truss bridge with one concrete pier in center. Abutments are concrete and stone. There are two identical sections with a through truss meeting at center pier. The deck is currently an asphalt bed.

Significance: This is the first Finley River crossing to get a bridge, beginning with a covered wood bridge set on rock piers in 1849. That bridge washed away in the flood of 1909. It was replaced that year with a narrow steel bridge set on same the rock piers. That one-lane bridge was moved to the Riverside Inn crossing in 1914-1915, and replaced with the current, larger steel truss. The all metal truss bridge became the most popular American design during the late 19th and early 20th centuries. The crossing has been integral to Ozark travel then at least since

the building of the first mill in 1833, and is still used heavily by local traffic. When there was talk of closing traffic on this bridge public outcry quickly curtailed such notions. This bridge, like the old swimming hole it spans, is a local landmark, protected by a local historic zoning ordinance. Along with the Ozark Mill and spillway, it contributes significantly to the cultural landscape of the city, and defines the eastern boundary of the City park.



Roll 9697/Exp 7

### **Bibliographic Sources:**

#### Collier, William N.

1946 Ozark and Vicinity in the Nineteenth Century. Published by the author, Ozark, Missouri.

## Doss, Mary (Brown)

1979 Ozark: Now & Then: History 1895-1965. Published by author, Ozark, Missouri.

### Snyder, John W.

N.D. Preserving Historic Bridges. Information Series, National Trust for Historic Preservation, Washington, D.C.

#### Williams, John Eutsler

1988 By-Gone Days: Ozark in the Ozarks of Missouri. Published by author.



Building/Site	401 East Oa	,			Parcel No		11.06.23.003 [Book: 167/2		Field	No.	3-33.3	
Address Owner and Address, if diff		John R.	. Walker /est Bro		USGS Loc		[DOOK. 107/2	Construc	tion Dat	e	c. 1930	
Historic Name	or Function	residen	се			С	urrent Functio	n residenc	e			
Architectural Form/Style	Roof	Sto	ries	Porches	Bidg Dimen: & Lot Siz		Materials: Foundation		Materials: Exterior Walls		Materials: Roof	
Rectangle, long facade	side gable	d 1	-	1 entry	Bldg: 26' X 1 Lot: 99' X 10		concrete	stucco		asph	alt shingle	
Ancillary Structures	Constr Date		Roof		Bldg Jimensions		aterials: undation	Materia Exterior V			Materials: Roof	
NONE												



**Description:** Simple hall and parlor (two rooms wide, one room deep) cottage with rear additions, facing south. Wood frame building with stucco finish, entry porch with gabled roof supported by simple wood posts. Windows are one over one metal replacements, singles on either side of door, in pairs on side elevations., single in additions. Door is full divided light. Gable ends decorated with octagonal composition material.

Significance: Hall and parlor plan typical of simple rural south building in pre-war Ozark.

Roll 9699/Exp 19

### **Bibliographic Sources:**

Christian County Tax Assessor

n.a. Christian County Tax Records. Christian County Courthouse, Ozark, Missouri.

Gordon-Van Tine Company

1992 117 House Designs of the Twenties. Republication of Gordon-Van Tine Homes, 1923. NY: Dover Press, Inc.

### McAlester, Virginia and Lee McAlester

1996 A Field Guide to American Houses. NY: Alfred A. Knopf, Inc.

### Sizemore, Jean 1994

Ozark Vernacular Houses: A Study of Rural Homeplaces in the Arkansas Ozarks, 1830-1930. Fayetteville: University of Arkansas Press.

#### Williams, John Eutsler

1988 By-Gone Days: Ozark in the Ozarks of Missouri. Published by author.

millil





Building/Site Address	Riverside Inn 2629 North F		Road	Parcel No USGS Loc		11.06.14.0 [Book 152			Field	No.	14-0.0.14	
Owner and Ad	dress, if differ	ent	Eric Engle					Constru	tion Da	ate	1923	
Historic Name	or Function	Riversi gamblir	de Inn ng speakeas	,	Cu	urrent Fund	ction	restaura	nt			
Architectural Form/Style	Roof	Storie	es Porche	Bldg Dimens & Lot Siz		Materia Founda		Materi Exterior	Walls		Materials: Roof	
Irregular plan	side gable	1	entry	Bldg: 119' X Lot: 5.2 acres		concrete		masonry w/stucco		asph	alt shingle	
Ancillary Structures	Construc Date(s		Roof(s)	Bldg Dimensions		aterials: undation	E	Materials: xterior Wa			terials: Roof	
<ol> <li>speakeasy</li> <li>residence</li> <li>additions</li> </ol>	1927 1940 1968		gable gable gable & hip	46' X 47' 54' X 36+' see diagram	conc conc	rete	mas	ne masonry sonry w/stuo sonry w/stuo	cco	asphalt	shingle shingle shingle	







General View of All Buildings

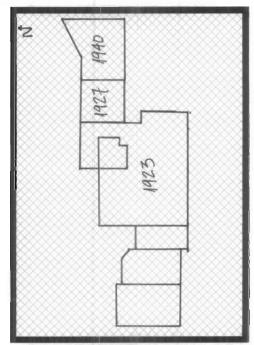
Rear elevation Roll 8547

**Description:** This is a complex of buildings added to the original resulting in a sprawling compound of connected structures to serve as restaurant dining rooms. The original building was the first restaurant in 1923, then the speakeasy was constructed to the right rear of the restaurant. Both buildings are masonry covered in

stucco material. The primary restaurant building has flagstone wainscoting on the facade, and two fixed

windows with colored glass surrounds. Entrance is at the right end of facade. The speakeasy building is rock masonry with stucco finish, with heavy rock buttressing in rear, on the river side. The residence is attached to the speakeasy building to the right, and is constructed of brick masonry covered with stucco finish. The last additions are at the left of primary restaurant building. All buildings connect and are accessible from one end to the other, but the facade and rear elevations are irregular. It is only the continuous stucco finish and monochrome asphalt shingle roof that visually makes it the least coherent.

Significance: While Riverside Inn lacks physical uniformity and integrity, it has been a well known and publicized restaurant since its early days when it was praised for its breakfasts and fried chicken. A local man named Howard Garrison took over the restaurant in 1926-1927 and turned it into the first night club in Christian County. Garrison became infamous for the liquor he sold at the Riverside Inn speakeasy during the Prohibition years, as well as for the gambling he provided his customers in the back room of the original building. Garrison was an avid painter, and his paintings and murals still cover the walls of the restaurant, still enjoyed by patrons today. A prolific painter, Garrison's paintings are collected by many in the area, and several can be viewed at the Christian County Library. The restaurant today continues to be a popular venue for fine dinners and special events, capitalizing on its long colorful history and a menu that has changed little since its heady days of fried chicken and cocktails.



Site Plan for Multiple Structures Not to Scale

## Bibliographic Sources:

Christian County Centennial, Inc.

1959 Christian County: Its First 100 Years. Written and published by Christian County Centennial Committee, Ozark, Missouri.

Christian County Tax Assessor

n.a. Christian County Tax Records. Christian County Courthouse, Ozark, Missouri.

Doss, Mary (Brown)

1979 Ozark: Now & Then: History 1895-1965. Published by author, Ozark, Missouri.

## Rafferty, Milton D.

1980 The Ozarks: Land and Life. Norman: University of Oklahoma Press.

### Sizemore, Jean

1994 Ozark Vernacular Houses: A Study of Rural Homeplaces in the Arkansas Ozarks, 1830-1930. Fayetteville: University of Arkansas Press.

Williams, John Eutsler

1988 By-Gone Days: Ozark in the Ozarks of Missouri. Published by author.







Building/Site Address	202 Ea	ast Rob	ertson	Street		Parcel No. or USGS Locale	11.07.26.002. [Book 259/199		04	Field No	2-25.4
Owner and Add	dress, if	differe	ent l	Barbara & N	larvel N	/lills			Constructio	on Date	c. 1900
Historic Name	or Fund	ction	reside	nce			Current Fund	tion	residence	е	
Architectural Form/Style	Roo	of	Storie	s Porch	es E	Bldg Dimensions & Lot Size	Materials: Foundation	E	Materials: xterior Wal	lls	Materials: Roof
l-house	hippe	d 3	21/2	1 oper	S	Bldg: 40' X 16' .ot: 130' X 110'	stone	frame/vinyl s		~	sphalt ningle
Ancillary Structures	C	Constru Date		Roof(s)	Bldg	Dimensions	Materials: Foundation	E	Materials: xterior Wal		Materials: Roof
NONE											



Roll 9699/Exp 18

Description: Two and one-half story I-house facing north, with rear additions, a pediment dormer in roof, and pediment porch with extended roof line at first story. Porch is 2/3 width supported by classical columns set on brick piers at entry, with spindle balustrade and columns on brick piers at corners. Entry door is oval glazed with single glazed transom, and flanked by narrow oval glazing with mimicking transom glazing. Windows are one over one double hung, in three sets of pairs in second story, a small square fixed window in the dormer. First story facade windows are two sets of three consisting of one over one flanked by narrow fixed.

Significance: Represents a typical house style of the rural south, but not frequently found in post-railroad Ozark. It was built by Jim Kerr, a local inventor who designed the "Kerr Hand Corn Planter."

## Bibliographic Sources:

Christian County Tax Assessor

n.a. Christian County Tax Records. Christian County Courthouse, Ozark, Missouri.

McAlester, Virginia and Lee McAlester


1996 A Field Guide to American Houses. NY: Alfred A. Knopf, Inc.

## Sizemore, Jean

1994 Oza



							(NAS	102-	0148
Building/Site Address	306 East Robe	rtson	a.	Parcel No. o USGS Local		11.07.26.002.026 [Book: 238/235; 2		Field No	<b>2-26-3</b> .1
Owner and Add	lress, if differe	nt Huba a	and Tony Sw	ayne			Constru	ction Date	1940
Historic Name	or Function	residence			Cı	rrent Function	residenc	e	
Architectural Form/Style	Roof	Stories	Porches	Bldg Dimensi & Lot Size		Materials: Foundation	Materi Exterior		Materials: Roof
Square massed plan	side gabled	1½	1 open	Bldg: 24' X 24 Lot: 45.5' X 11		stone	frame w/v siding	vinyl a	sphalt shingle
Ancillary Structures	Construc Date(s		oof(s)	Bldg Dimensions		Materials: Foundation		rials: or Walls	Materials: Roof
NONE									



**Description:** One and one-half storied massed plan with side gables, facing north. Extended shed roof covers porch, supported by simple posts and board railing. Door added to second story left elevation with wood access stair. Two facade windows on either side of central door are one over one single hung metal replacements. Chimney on center ridge.

Significance: Typical style more popular a decade earlier in the south, this dwelling contributes to the streetscape especially due to the large number of buildings of this plan and massing occupying this street.

### Bibliographic Sources:

Christian County Tax Assessor

n.a. Christian County Tax Records. Christian County Courthouse, Ozark, Missouri.

## McAlester, Virginia and Lee McAlester

1996 A Field Guide to American Houses. NY: Alfred A. Knopf, Inc.

#### Sizemore, Jean

1994



							1	CIVIN	2000		
Building/Site Address	314 East Rot	pertson			Parcel I USGS L		11.0726.0 [Book: 183	02.026.002 8/89]	Field	No.	2-26.2
Owner and Address, if diffe	erent			isy Andrus ouri Street	s , Marionville M	0 657	05	Constru	ction Dat	e	c. 1940
Historic Name	or Function	resider	nce			Cu	rrent Function	on residend	ce		
Architectural Form/Style	Roof	Sto	ories	Porches	Bidg Dimen & Lot Siz	0.0000000000000000000000000000000000000	Materials: Foundation				erials: Roof
Massed plan	side gabled	1 1	1	1 entry	Bldg: 28' X 2 Lot: 60' X 16		concrete	frame w/a siding	sbestos	aspha	lt shingle
Ancillary Structures	Constru Date		Roof		Bldg		terials: ndation	Materia Exterior			aterials: Roof
NONE											_



Description: Small massed plan with side gables and simple features, facing north. Entry porch is covered by dropped gabled roof supported by brackets. Concrete entry porch has two steps. Windows on either side of center doorway are three over one single hung. Chimney off center on ridge. Asbestos siding obscures original wood cladding.

Significance: Typical small house design found throughout historic Ozark, and in repetition on this street particularly.

## **Bibliographic Sources:**

Christian County Tax Assessor

Christian County Tax Records. Christian County Courthouse, Ozark, Missouri. n.a.


McAlester, Virginia and Lee McAlester

1996 A Field Guide to American Houses. NY: Alfred A. Knopf, Inc.

Sizemore, Jean



							CN	ASO	02	- DIE
Building/Site Address	502 East Roberts	son		Parcel M USGS L		11.07.26.00 [Book 189/4		Field	No.	1-6.6
Owner and Add	ress, if different	John a	and Jewel R	ogers			Constru	ction Da	ite	1920
Historic Name	or Function re	sidence			Cu	rrent Function	n residenc	e		
Architectural Form/Style	Roof	Stories	Porches	Bldg Dimens & Lot Siz		Materials: Foundation	Materi Exterior		N	laterials: Roof
Massed plan	side gabled	1	1 open	Bldg: 24' X 3 Lot: 100' X 2		concrete	wood cla	dding	asph	alt shingle
Ancillary Structures	Constructi Date(s)		oof(s)	Bldg Dimensions		terials: indation	Materia Exterior \			Materials: Roof
NONE										



Roll9699/Exp 23

**Description:** Single story massed plan with side gables. Full width porch covered by extended roof supported by wood piers set on concrete pedestals, no railing. Chimney in center on ridge. Windows are one over one single hung. Left elevation window altered to accommodate large, fixed pane glazing.

Significance: This is a typical example of post-railroad building with southern origins, what McAlester refers to as National vernacular.

## **Bibliographic Sources:**

Christian County Tax Assessor

n.a. Christian County Tax Records. Christian County Courthouse, Ozark, Missouri.

Gordon-Van Tine Company

1992

117 House Designs of the Twenties. Republication of Gordon-Van Tine Homes, 1923. NY: Dover Press, Inc.

McAlester, Virginia and Lee McAlester

1996 A Field Guide to American Houses. NY: Alfred A. Knopf, Inc.

Sears, Roebuck and Co.

1991 Small Houses of the Twenties: The Sears, Roebuck 1926 House Catalog. Unabridged Reprint. NY: Dover Publications, Inc.

#### Sizemore, Jean 1994



									CNI	ASO	2.	015	
Building/Site Address	604 East Rol	04 East Robertson					or ale	11.07.26.001.00 [Book: 213/614;		Field No.		1-6.4	
Owner and Address, if different		Sharon Rysted PO Box 94, Ozark MO							Construction Date		ite	1948	
Historic Name	or Function	residen	ice				C	urrent Function	residenc	e			
Architectural Form/Style	Roof	Sto	Stories Porches		nes	Bldg Dimensions & Lot Size		Materials: Foundation	Materials: Exterior Walls		M	Materials: Roof	
Massed plan	side gable	d 1		1 ope	n	Bldg: 26' X 24' Lot: 50' X 200'		concrete	frame w/vinyl siding		asphalt shingle		
Ancillary Constru Structures Date			Ro	oof(s) D		Bldg imensions		Materials: Foundation	Materials: Exterior Walls			Materials: Roof	
NONE													



Description: Single story massed plan, facing north, with side gables. Full porch covered by extended shed roof, supported by simple posts, no railing. Windows are one over one single hung, with two on facade on either side of center doorway. Door is wood with divided vertical lights in upper one-third. Chimney is in center ridge.

Significance: Typical massed plan with extended roof, whose popularity was more prominent until the 1930s. Ozark often demonstrates a preference for house styles already out of favor in most areas north and east. This building contributes to the streetscape for there are many such houses on this long block.

## **Bibliographic Sources:**

Christian County Tax Assessor n.a. Christian County Tax Records. Christian County Courthouse, Ozark, Missouri.

McAlester, Virginia and Lee McAlester

1996 A Field Guide to American Houses. NY: Alfred A. Knopf, Inc.

#### Sizemore, Jean

1994



Building/Site Address	606 East Roberts	ion		Parcel M USGS L		11.07.26.001. [Book: 233/10	Contraction of the second s	Field No.	1-6.3	
Owner and Add	ress, if different	Paul ar	Paul and Peggy Bedwell					tion Date	1948	
Historic Name	or Function re	sidence			Cu	rrent Function	residence	Ð		
Architectural Form/Style	Roof	Stories	Porches	Bidg Dimens & Lot Siz		Materials: Foundation	Materia Exterior		Materials: Roof	
Massed plan	side gabled	1	1 entry	Bldg: 26' X 2 Lot: 50' X 10		concrete	frame w/vi siding	inyl as	phalt shingle	
Ancillary Structures	Construction Date(s)	Roo	of(s)	Bldg Dimensions		Materials: oundation	Materia Exterior \		Materials: Roof	
1. garage	1948	front	gable 1	5' X 20'	concrete		wood clad	ding as	asphalt shingle	



Description: Single story massed plan, facing north, with side gables with narrow eave overhang. A dropped gabled roof covers entry porch and is supported by large brackets only. Windows on either side of central door are six over six metal replacements. Door is plain wood replacement. Garage located to left rear retains original vertical double wood doors, with pedestrian entrance on right. Rear multiple room addition on rear.

Significance: Typical small house design in post war period in Ozark, and prominent on this street particularly.

## **Bibliographic Sources:**

Christian County Tax Assessor

Christian County Tax Records. Christian County Courthouse, Ozark, Missouri. n.a.

## McAlester, Virginia and Lee McAlester

1996 A Field Guide to American Houses. NY: Alfred A. Knopf, Inc.

### Sizemore, Jean

1994



Building/Site Address	608 East Robertson					Parcel No. or         11.07.26.001.0           USGS Locale         [Book: 137/40]						
Owner and Address, if diffe	Cecil and Danny Clinton PO Box 655, Ozark MO											
Historic Name	or Function	residence					Cı	Current Function reside		nce		
Architectural Form/Style	Roof	Stories		Porche	rches Bldg Dimensio & Lot Size			Materials: Foundation	Materials: Exterior Walls		Materials: Roof	
Massed plan	side gable	d 1		entry		: 27' X 24' 70' X 200'		concrete	wood clad	lding	asphalt shing	
Ancillary Structures	Construction Date(s)		Roo	Roof(s) D		Bldg imensions		Materials: Foundation	Materials: Exterior Walls		1	Aterials Roof
NONE					·							



**Description:** Single story massed plan with side gables, facing north. Entry porch of 6' X 5' concrete slab covered by roof line pediment supported by brackets only. Windows on facade are on either side of central door, and are one over one single hung. Chimney is off center on ridge.

Significance: A common small house style in Ozark, with simple details and pediment entry.

## **Bibliographic Sources:**

Christian County Tax Assessor

n.a. Christian County Tax Records. Christian County Courthouse, Ozark, Missouri.

### McAlester, Virginia and Lee McAlester

1996 A Field Guide to American Houses. NY: Alfred A. Knopf, Inc.

## Sizemore, Jean



								C	INAS	200	(	2154
Building/Site Address	609 East I	Robertson	Street			Parcel No. o USGS Loca		11.07.26.001.004 [Book: 149/537; 3		Field No. ruction Date e als: Ma Walls dding aspha als: Ma Walls	1-4.8	
Owner and Address, if diff	erent	John and 290 Marth							Constr	Field No. ruction Date als: M Walls dding aspha als: M Walls	Date	1934
Historic Name	or Functio	n reside	nce				C	urrent Function	residenc	e		
Architectural Form/Style	Roo	of St	ories	Porc	hes	Bldg Dimens & Lot Size		Materials: Foundation	Materi Exterior			terials: Roof
Square plan	side gal	bled 1		1 ent	iry	Bldg: 25' X 25 Lot: 60' X 150		concrete	wood clad	dding	aspha	lt shingle
Ancillary Structures		struction )ate(s)	Ro	of(s)	D	Bldg imensions		Materials: Foundation	Materi Exterior			terials: Roof
1. garage	1945		gab	le	15'	X 22'	cond	crete slab	compositi	on	aspha	It shingle



Roll 9699/Exp 25

#### **Bibliographic Sources:**

Christian County Tax Assessor

n.a. Christian County Tax Records. Christian County Courthouse, Ozark, Missouri.

Gordon-Van Tine Company

1992 117 House Designs of the Twenties. Republication of Gordon-Van Tine Homes, 1923. NY: Dover Press, Inc.

#### McAlester, Virginia and Lee McAlester

1996 A Field Guide to American Houses. NY: Alfred A. Knopf, Inc.

#### Sears, Roebuck and Co.

1991 Small Houses of the Twenties: The Sears, Roebuck 1926 House Catalog. Unabridged Reprint. NY: Dover Publications, Inc.

Sizemore, Jean 1994

Ozark Vernacular Houses: A Study of Rural Homeplaces in the Arkansas Ozarks, 1830-1930. Fayetteville: University of Arkansas Press.

#### Stevenson, Katherine Cole and H. Ward Jandl

1986 Houses by Mail: A Guide to Houses from Sears, Roebuck and Company. Washington, DC: Preservation Press, The National Trust for Historic Preservation.

**Description:** Single story, facing south, with side gabled roof and an extended pediment entry porch roof in center facade, supported by modern decorative iron posts. Two windows flanking door are one over one single hung. Door is modern replacement. Room addition to rear has shed roof. Garage to left rear of dwelling is gabled, with double vertical wood board doors with diamond openings.

Significance: Typical small house design, a variation on the hall and parlor in increased size and pediment roof porch, as seen throughout Ozark. This design was popular before the war with large eave overhang, and post war with very narrow overhang.



Building/Site Address	701 East Rol	pertson \$	Street			Parcel No. USGS Loc	100000	11.07.26.001 [Book: 171/4		Field No	. 1-3.5	
Owner and Ad	dress, if diffe	rent F	Pearl B	rumley	and C	Carol Jean Joh	nson		Constru	ction Date	c. 1930	
Historic Name	or Function	reside	nce				Cu	urrent Functio	n residenc	e		
Architectural Form/Style	Roof	Ste	ories	Porch	nes	Bldg Dimens & Lot Siz		Materials: Foundation	Mate Exterio		Materials Roof	
Rectangle plan, short facade	gable end	1		1 opei	n	Bldg: 28' X 4 Lot: 60' X 15		concrete	frame w/vi	nyl siding	asphalt shingle	
Ancillary Structures	Constr		Ro	of(s)	Di	Bidg imensions		aterials: undation	Materia Exterior V		Materials Roof	
NONE												



Description: Single story bungalow, facing south, with multiple facade eaves in the principle roof and the porch roof. Porch roof is supported by three wood piers (an entrance pier is missing) set on brick masonry pedestals. Brackets appear in both gables. Large brick. masonry chimney on left elevation, and another chimney in center roof ridge. Left facade window is large six vertical panes over one single hung, the right window is one over one single hung.

Significance: This simple bungalow is a rather uncommon dwelling style in historic Ozark, illustrating

Roll 8333/Exp 23

### **Bibliographic Sources:**

Christian County Tax Assessor

Christian County Tax Records. Christian County Courthouse, Ozark, Missouri. n.a.

Gordon-Van Tine Company

1992 117 House Designs of the Twenties. Republication of Gordon-Van Tine Homes, 1923. NY: Dover Press, Inc.

McAlester, Virginia and Lee McAlester

A Field Guide to American Houses. NY: Alfred A. Knopf, Inc. 1996

#### Sears, Roebuck and Co.

1991 Small Houses of the Twenties: The Sears, Roebuck 1926 House Catalog. Unabridged Reprint. NY: Dover Publications, Inc.

Stevenson, Katherine Cole and H. Ward Jandl

1986 Houses by Mail: A Guide to Houses from Sears, Roebuck and Company. Washington, DC: Preservation Press, The National Trust for Historic Preservation.



Building/Site Address	702 East Robe	rtson Str	reet		Parcel No. o USGS Local	St. 1999	11.07.26.001.00 [Book: 122/38; 3		Field N	Vo.	1-8.12
Owner and Ad	dress, if differe	nt Ric	hard Wisse	el				Constru	ction Date	e	c. 1930
Historic Name	or Function	residenc	e			CL	urrent Function	residenc	e		
Architectural Form/Style	Roof	Stori	ies Porc	hes	Bldg Dimens & Lot Size		Materials: Foundation	Mater Exterior			aterials: Roof
Rectangle plan, short facade	gable front	1	1 ope	en	Bldg: 28' X 32 Lot: 75' X 200		concrete	frame w/as siding	sbestos as		nalt shingle
Ancillary Structures	Constru Date(		Roof(s)	D	Bldg imensions		Materials: oundation		erials: or Walls		Materials: Roof
1. garage	c. 1930		gable	18'	X 32'	conc	rete	pressed m	etal	m	etal



Roll 8333/Exp 21

### Bibliographic Sources:

Christian County Tax Assessor

n.a. Christian County Tax Records. Christian County Courthouse, Ozark, Missouri.

Gordon-Van Tine Company

1992 117 House Designs of the Twenties. Republication of Gordon-Van Tine Homes, 1923. NY: Dover Press, Inc.

McAlester, Virginia and Lee McAlester

1996 A Field Guide to American Houses. NY: Alfred A. Knopf, Inc.

#### Sears, Roebuck and Co.


1991 Small Houses of the Twenties: The Sears, Roebuck 1926 House Catalog. Unabridged Reprint. NY: Dover Publications, Inc.

**Description:** Single story facing north, with low pitched gable front on a short facade rectangle plan. Partial porch on left has gable roof with mismatched nonhistoric supports, one post one decorative iron. One over one single hung window on right facade, large single fixed pane window beneath porch. Door is paneled with single half pane glazing. Garage is large frame with pressed metal exterior, entrance from secondary street, facing west. Single window on north elevation metal with multiple divided lights.

Significance: Simple dwelling common in prewar building design. It style and massing contribute to the historic streetscape.



Building/Site Address	202 E	ast Walı	nut			Parcel No. o USGS Loca	1000 C	11.06.23.003 179/783-84;		11	Field	d No.	3-31.3	
Owner and Add	lress,	if differ	ent	Thelma	Hall					Const	ruction [	Date	1932	
Historic Nam	e or F	unction	resi	idence			C	Current Fun	ction	residen	се			
Architectural Form/Style	St	tories	Roo	of	Porches	Bldg Dimen & Lot Si		Materia Foundat		Mater Exterior		M	Materials: Roof	
Rectangle, long facade	1		side ga	able	1 open	Bldg: 24' X 2 Lot: 69' X 51		concrete		wood fra vinyl sidi	Contraction of the second s		halt shingle	
Ancillary Structures			ruction e(s)	Roof	• •	Bldg mensions		terials: Indation	E	Materials xterior W		M	aterials: Roof	
NONE														



**Description:** Four unit rectangle with eave entry, side gable roof. Small entry porch has extended roof supported by wood posts, enhanced with lacy brackets and delicate spindle balustrade. Windows are one over one, and transomed doorway is paneled with divided lights. Detached single car garage is wood frame with some stucco and hardboard panel, and a gable roof.

Significance: Cottage house style typical of 1930s building in rural Ozarks, and one of the most common house styles in historic Ozark.

#### **Bibliographic Sources:**

Christian County Tax Assessor

n.a. Christian County Tax Records. Christian County Courthouse, Ozark, Missouri.

#### McAlester, Virginia and Lee McAlester

1996 A Field Guide to American Houses. NY: Alfred A. Knopf, Inc.

#### Sanborn Map

1930 Ozark, Christian County, Missouri, August 1930. New York: Sanborn Map Company.



Building/Site Address	203 East Walnu	t		Parcel ! USGS L		11.06.23.00 [Book 126/2	3.030.005 25;451/695]	Field M	No.	3-30.5	
Owner and Add	ress, if different	Thelma	a Flake				Construc	tion Date	е	c. 1940	
Historic Name of	or Function	sidence			Cu	rrent Functior	residenc	е			
Architectural Form/Style	Roof	Stories	Porches	Bldg Dimens & Lot Siz		Materials: Foundation	Materia Exterior	Walls ne w/ asph		Materials: Roof ohalt shingle	
Massed plan	side gabled	1	1 open	Bldg: 34' X 2 Lot: 63' X 96		stone	wood fran vinyl sidin				
Ancillary Structures	Construct Date(s)		oof(s)	Bldg Dimensions		terials: indation	Materia Exterior V			Materials: Roof	
NONE										-	



**Description:** Simple box plan, single story cottage, facing south, with low pitched side gabled roof with narrow overhang. Porch is concrete slab with dropped shed roof supported by modern metal posts but no railing. Facade windows are one over one single hung, one on either side of door. Chimney is in center on ridge.

Significance: This is a simple cottage design, typical of pre-war building styles in its ultimate simplicity and paucity of materials.

### **Bibliographic Sources:**

Christian County Tax Assessor n.a. Christian Co

Christian County Tax Records. Christian County Courthouse, Ozark, Missouri.

Sanborn Map

1930 Ozark, Christian County, Missouri, August 1930. New York: Sanborn Map Company.

McAlester, Virginia and Lee McAlester

1996 A Field Guide to American Houses. NY: Alfred A. Knopf, Inc.



04 East Walnut			Parcel I USGS L		11.06.23.00 [Book 146/6		Field	NO.	3-31.3	
ess, if different	Opal M	. Allen				Constru	ction Dat	e	c. 1940	
Function re	sidence			Cu	rrent Functior	residenc	ce			
Roof	Stories	Porches			Materials: Foundation				aterials: Roof	
front gable	1	1 open		1.4	concrete				alt shingle	
	on Ro		Bldg Dimensions				Station of the	1	Materials Roof	
	Function readers front gable	Function     residence       Roof     Stories       front gable     1       Construction     Ro	Function     residence       Roof     Stories     Porches       front gable     1     1 open       Construction     Roof(s)	Function     residence       Roof     Stories     Porches     Bldg Dimens & Lot Siz       front gable     1     1 open     Bldg: 26' X 3: Lot: 63' X 96'       Construction     Roof(s)     Bldg	Function     residence     Cu       Roof     Stories     Porches     Bldg Dimensions & Lot Size       front gable     1     1 open     Bldg: 26' X 32' Lot: 63' X 96'       Construction     Roof(s)     Bldg     Matrix	Function     residence     Current Function       Roof     Stories     Porches     Bldg Dimensions & Lot Size     Materials: Foundation       front gable     1     1 open     Bldg: 26' X 32' Lot: 63' X 96'     concrete       Construction     Roof(s)     Bldg     Materials:	Function     residence     Current Function     residence       Roof     Stories     Porches     Bldg Dimensions & Lot Size     Materials: Foundation     Materials: Exterior       front gable     1     1 open     Bldg: 26' X 32' Lot: 63' X 96'     concrete     wood fra w/vinyl si       Construction     Roof(s)     Bldg     Materials:     Materials:	Function     residence     Current Function     residence       Roof     Stories     Porches     Bldg Dimensions & Lot Size     Materials: Foundation     Materials: Exterior Walls       front gable     1     1 open     Bldg: 26' X 32' Lot: 63' X 96'     concrete     wood frame w/vinyl siding       Construction     Roof(s)     Bldg     Materials:     Materials:	Function       residence       Current Function       residence         Roof       Stories       Porches       Bldg Dimensions & Lot Size       Materials: Foundation       Materials: Exterior Walls       Materials: Exterior Walls       Materials: aspha w/vinyl siding         front gable       1       1 open       Bldg: 26' X 32' Lot: 63' X 96'       concrete       wood frame w/vinyl siding       aspha         Construction       Roof(s)       Bldg       Materials:       Materials:       Materials:	





Description: Massed plan rectangle, single story with front gable, narrow eave over hang, facing north. Partial porch has gable front dropped roof supported by simple wood posts with no railing. Porch occupies right half of facade, accessed from left end. Facade window in porch end is multiple-paned, eight over eight single hung. To left of door is a simple one over one single hung. Chimney is in center on right slope.

Significance: Typical dwelling of the pre-war building era with its paucity of materials and narrow roof eaves, this building contributes to the historic street scape of East Walnut.

#### **Bibliographic Sources:**

Christian County Tax Assessor

n.a. Christian County Tax Records. Christian County Courthouse, Ozark, Missouri.

McAlester, Virginia and Lee McAlester

A Field Guide to American Houses. NY: Alfred A. Knopf, Inc. 1996

Sizemore, Jean



Building/Site Address	205 East Wa	Inut			Parcel N USGS L		11.06.23.0 [Book 177/	03.030.006 370]	Field N	lo. 3-30.6
Owner and Address, if diff	erent		and Merle A ate Highway	<u> </u>	hestnut Ric	lge MO	65630	Constru	ction Date	c. 1935
Historic Name	ric Name or Function residence					Cu	rrent Functio	n residend	ce	
Architectural Form/Style	Roof	Stor	ies Porc	hes B	lldg Dimens & Lot Siz		Materials: Foundation			Materials: Roof
Rectangle plan Hall & parlor	side gable	1	2 ope		ldg: 24' X 1: ot: 48' X 63'		concrete	horizonta cladding	I wood	asphalt shingle
Ancillary Structures	Constr		Roof(s)		Bldg ensions		terials:	Materia		Materials



**Description:** Single story hall and parlor plan facing south, two rooms wide and one deep, with rear addition. Exterior is horizontal board. Roof is side gabled, addition has flat roof. Partial facade porch has hipped roof supported by plain wood posts, no railing. Side entry porch on right has shed roof supported by plain posts, no railing. Floors of both are concrete slab. Windows are one over one single hung. Door is paneled with large single pane glazing. Chimney is in center ridge. Utility is simple side gabled with long facade entry to right and single window, one over one single hung.

Significance: A late hall and parlor construction, indicative of the persistence of the rural South building influences in Ozark.

### **Bibliographic Sources:**

Christian County Tax Assessor

n.a. Christian County Tax Records. Christian County Courthouse, Ozark, Missouri.

McAlester, Virginia and Lee McAlester

1996 A Field Guide to American Houses. NY: Alfred A. Knopf, Inc.

#### Sizemore, Jean

1994



Building/Site Address	206 East Wa	Inut			Parcel No. or USGS Locale		1.06.23.003.0 Book 183/156		Field No.	. 3-31.1
Owner and Address, if diff	erent	Loyce Bi 2033 We	ilyeu est Nichols,	Sprin	ngfield MO 658	302		Constru	uction Date	c. 1898
Historic Name	or Function	residenc	e			Cu	urrent Functio	n resider	ice	
Architectural Form/Style	Roof	Stor	ies Porci	hes	Bidg Dimens & Lot Siz		Materials Foundatio		erials: ior Walls	Materials: Roof
Hall & parlor rectangle plan	side gable	1	1 ope	n	Bldg: 38' X 26 Lot: 63' X 96'		stone	exterior panel	hardboard	metal
Ancillary Structures	Constr Date		Roof(s)	D	Bldg limensions		aterials: undation	Materi Exterior		Materials Roof
NONE										



**Description:** Single story long facade rectangle with gable ends, and facing north. This hall and parlor house has dropped shed roof over a partial porch, supported by spindle posts, no railing, but sawtooth fascia. Entry is one left end, flanked by four over four double hung windows. Smaller one over one single hung appears at the right end of porch, and another four over four double hung is at the right end of the original building. A historic room addition is attached to the right elevation. It has an asphalt shingled gabled roof, its roof line dropped. A single two over two double hung window is positioned right of center. Flue is near center on rear slope. Exterior material is the likely result of a 1950 remodel.

Significance: A typical example of the southern building influence in the early Ozark dwellings. Although the 1950s exterior fabric alters the appearance, this building continues to contribute to the historic street scape on East Walnut.

#### **Bibliographic Sources:**

Christian County Tax Assessor

n.a. Christian County Tax Records. Christian County Courthouse, Ozark, Missouri.


McAlester, Virginia and Lee McAlester

1996 A Field Guide to American Houses. NY: Alfred A. Knopf, Inc.

#### Sizemore, Jean



Building/Site						Parcel No.	or	11.06.23.00	3.03		Field N		3-32.2
Address	304 East Wa	Inut				USGS Loc		[Book 127/3			I IGIG I		0.0715
Owner and Address, if diff	ferent	Steve A PO Box		oes Ozark N	NO					Construct	tion Date	Э	c. 1940
Historic Name	or Function	residen	ice				C	urrent Functi	on	residence	,		
Architectural Form/Style	Roof	Sto	ries	Porch	ies	Bidg Dimens & Lot Siz		Materials Foundatio		Materia Exterior V			aterials: Roof
Simple box plar	n gabled from	nt 1		1 oper	n	Bldg.: 26' X 2 Lot: 63' X 110		concrete block		wood fram asbestos	e	asph	alt shingle
Ancillary Structures	Constr Date		Roo	of(s)	Di	Bldg mensions		aterials: undation		Materials Exterior W			Materials Roof
NONE													



**Description:** Single story nearly square plan, with full basement, and facing north. Front gabled with very little eave overhang, and low pitch. Porch is small, partial to left side, gable roof supported by simple wood posts, no railing. Door is off center, and is full divided light. Small windows are one over one single hung, with only two on facade. Chimney is in center ridge.

Significance: Typical house style that became popular in the 1940s just before the war, and continued after the war's end.

#### **Bibliographic Sources:**

Christian County Tax Assessor

n.a, Christian County Tax Records. Christian County Courthouse, Ozark, Missouri.

Jester, Thomas C., editor

1995 Twentieth-Century Building Materials: History and Conservation, McGraw-Hill Companies.

McAlester, Virginia and Lee McAlester

1996 A Field Guide to American Houses. NY: Alfred A. Knopf, Inc.

Sanborn Map

- 1900 Ozark, Christian County, Missouri, July 1900. New York: Sanborn-Perris Map Company.
- 1906 Ozark, Christian County, Missouri, October 1906. New York: Sanborn Map Company.
- 1914 Ozark, Christian County, Missouri, October 1914. New York: Sanborn Map Company.
- 1930 Ozark, Christian County, Missouri, August 1930. New York: Sanborn Map Company.



						 _	CI	VASC	502-	-010
Building/Site Address 402	East Walnut	Street			Parcel N USGS L	11.06.23.00 [Book 88/39		and the second distances of	d No.	3-33.2
Owner and Address, if different	and the second se	Kelly and I st South, C					Cor	struction	Date	c. 1930
Historic Name or Fu	nction resi	dence				Current F	unction	resident	ce	
Architectural Form/Style	Roof	Stories	Po	orches	Bldg Dimens & Lot Siz	Materials: Foundation		erials: or Walls		iterials: Roof
Rectangle hall & parlor	side gable	1	1 0	pen	Bldg: 29' X 28 Lot: 68' X 100	concrete & stone	wood fr w/vinyl		aspha	alt shingle
Ancillary Structures	Construct Date(s)		f(s)	Bldg l	Dimensions	 iterials: Indation	Materi Exterior	California and a second		terials: Roof
NONE										



Roll 9969/Exp 32

**Description:** Single story hall and parlor (two units wide, one deep), facing north, with side gabled roof, and rear additions. Open partial porch has dropped hip roof supported by tapered wood columns sitting on flat stone piers. The porch is walled with same field stone with concrete capping. Central entry has on either side four over four double hung windows. Door is replacement. Chimney in center ridge.

Significance: Typical of rural south simple building style common throughout the southern Ozarks, particularly regional with the Ozarks' giraffe stone masonry porch.

### **Bibliographic Sources:**

Christian County Tax Assessor

n.a. Christian County Tax Records. Christian County Courthouse, Ozark, Missouri.

McAlester, Virginia and Lee McAlester

1996 A Field Guide to American Houses. NY: Alfred A. Knopf, Inc.

### Sizemore, Jean



Building/Site Address	406 East Wa	alnut		Parcel No. USGS Loca		11.06.23.003.0 [Book: 241/180		Field No	o. 3-33.1
Owner and Address, if diff	erent		e and Shelly ( elanie Court,				Construe	ction Date	c. 1920
Historic Name	or Function	residen	ce		C	urrent Function	n residenc	е	
Architectural Form/Style	Roof	Stories	s Porche	Bldg Dimens		Materials: Foundation	Materi Exterior		Materials: Roof
Rectangle plan, long facade	side gabled	1	1 open	Bldg: 34' X 19 Lot: 150' X 10		concrete block	frame w/as siding	sbestos	asphalt shingle
Ancillary Structures		ruction e(s)	Roof(s)	Bldg Dimensions		laterials: oundation	Materia Exterior V		Materials: Roof
NONE									



Roll 9699/Exp 29

**Description:** Single story hall and parlor plan with read addionts, side gabled roof, and full basement, facing north. Partial porch ahas dropped shed roof supported by sindle posts with spindle railing and a concrete floor. Structure foudnation is rock faced concrete block, exterior is covered in asbestos shingle siding. Windows are four over four double hung, two on either wide of door. Door is fully glazed, divdied lights.

**Significance:** Typical hall and parlor building plan seen throughout historic Ozark, a persistent style throught the early decades of the 20th century.

#### **Bibliographic Sources:**

Christian County Tax Assessor

n.a. Christian County Tax Records. Christian County Courthouse, Ozark, Missouri.

#### Gordon-Van Tine Company

1992 117 House Designs of the Twenties. Republication of Gordon-Van Tine Homes, 1923. NY: Dover Press, Inc.

#### McAlester, Virginia and Lee McAlester

1996 A Field Guide to American Houses. NY: Alfred A. Knopf, Inc.

#### Sizemore, Jean



								CNAS	200	- C	165
Building/Site Address	102 West Wa	alnut			Parcel No. o USGS Local		11.06.23.003.02 [Book: 186/579; 3		Field N	lo.	3-21.1
Owner and Address, if diff	erent		and Pame uth 2nd S					Construe	ction Date	e	1920
Historic Name	or Function	residen	ice			С	urrent Function	residenc	e		
Architectural Form/Style	Roof	Sto	ries Po	orches	Bldg Dimens & Lot Size		Materials: Foundation	Mater Exterior		M	aterials: Roof
Rectangle massed plan	gable front & wing	1	10	open	Bldg: 28' X 43 Lot: 125' X 65		concrete	wood fram w/asbestos		aspl shin	
Ancillary Structures	Constr Date	uction e(s)	Roof(s		Bldg Dimensions		Materials: Foundation		rials: or Walls	N	laterials: Roof
NONE											



Roll 8325/Exp 33

Description: Single story facing north and west, set on a corner with two entrances in each unit. Gable front and wing with partially extended porch roof. Porch is set in ell, its roof supported by single corner wood pier set on brick pedestal. Chimney on center ridge, and another on right exterior in gable. Windows are two over one double hung. Concrete steps at sidewalk level lead from the corner of lot. Concrete retaining wall defines yard at sidewalk.

Significance: One block south of courthouse square, and occupying a prominent corner lot, this typical gable front and wing contributes to the historic streetscape of downtown Ozark.

#### **Bibliographic Sources:**

Christian County Tax Assessor

n.a. Christian County Tax Records. Christian County Courthouse, Ozark, Missouri.

#### Gordon-Van Tine Company

1992 117 House Designs of the Twenties. Republication of Gordon-Van Tine Homes, 1923. NY: Dover Press, Inc.

#### McAlester, Virginia and Lee McAlester

A Field Guide to American Houses. NY: Alfred A. Knopf, Inc. 1996

### Sanborn Map

1930 Ozark, Christian County, Missouri, August 1930. New York: Sanborn Map Company.

#### Sears, Roebuck and Co.

Small Houses of the Twenties: The Sears, Roebuck 1926 House Catalog. Unabridged Reprint. NY: Dover 1991 Publications, Inc.

#### Sizemore, Jean



Building/Site Address	303 West Walnut			el No. or S Locale		1.06.23.003.011.011 3ook 118/442;210/705]		Field No	-0166 3-11.1		
Owner and Add	dress, if different	Ernest	and Ruby Ya	ites			Construc	tion Date	e c. 1900		
Historic Name	or Function res	idence				Current	Function	resider	nce		
Architectural Form/Style	Roof	Stories	Porches		nensions It Size	Materials: Foundation	Materi Exterior		Materials: Roof		
L-plan	hipped with cross gables	1½	1 open	Bldg: 38 Lot: 200		stone	wood cladding				asphalt shingle
Ancillary Structures	Constructi Date(s)	on Roof	(s) Bidg [	Dimension		Materials: Foundation		s: /alls	Materials: Roof		
NONE											



**Description:** One and one-half storied building, facing south, with Queen Anne free classic detailing. These details include hipped with cross gable roof, ell porch with lacy brackets, spindle support posts, and post railing. The porches dropped roof has pediment treatment at primary entry. Three entries located in each unit with glazed doors and transoms. Single pane fixed window in gable front, and full span gable returns on front, broken returns on the east gable. Windows are one over one, and gable facade is 1/3 over one. Utility is wall board set on wood piers, gabled with asphalt shingles.

Significance: Typical simple Queen Anne representing high style in Ozark at the turn of the century. Because of the fine, mostly Queen Anne style houses on this street it was referred to as the "5th Avenue of Ozark" (Williams 1988).

#### **Bibliographic Sources:**

Christian County Tax Assessor n.a. Christian County Tax Records. Christian County Courthouse, Ozark, Missouri.

McAlester, Virginia and Lee McAlester

1996 A Field Guide to American Houses. NY: Alfred A. Knopf, Inc.

#### Williams, John Eutsler

1988 By-Gone Days: Ozark in the Ozarks of Missouri. Published by author, Ozark, Missouri.




Ancillary Structures		Constru Date		Roof(		Bldg. imensions		Materials: Materials: oundation Exterior Walls				erials: loof				
L-plan		ed with s gables	1½		1 open	Bldg.: 38' X 3 Lot: 245' X 22		concrete & concrete block	1.000	wood sheathing		wood sheathing		wood sheathing asp shir		
Architectural Form/Style	F	loof	Stor	ies	Porches	Bldg. Dimen & Lot Siz		Materials: Foundation				terials: Roof				
Historic Name	e or Fur	nction	resider	nce	_			Current Fund	ction r	esidence						
Owner and Address, if dif	ferent	201 C	e Farthi ox 445,	0			_		Col	nstruction D	)ate	c. 1890				
Building/Site Address	304 W	est Waln	ut			Parcel No. o USGS Loca		11.06.23.003.01 Book 83/231; 1		Field No.	3-12.3					
									CNA	SOOZ	-0	167				

Description: One and one-half stories, facing north, hipped with cross through gables, porch in ell. Numerous additions on rear developed the compound plan. Extended roof shelters porch, and contains low pediment within roof, supported by one corner wood pier column set on rough aggregate concrete pier. Entry door has transom, wood screen protecting paneled door. Front gable end windows are casement ground and upper story. Bay window occurs on left or east elevation. Concrete steps and sidewalk lead from street to porch.

Significance: Typical plan and roof style of West Walnut Street, considered high style when this street was built up, termed the "5th Avenue of Ozark" (Williams 1988).

Chimney on hip slope.



Roll 9553/Exp 27

Bibliographic Sources:

Christian County Tax Assessor

n.a. Christian County Tax Records. Christian County Courthouse, Ozark, Missouri.

Doss, Mary (Brown)

1979 Ozark: Now & Then: History 1985-1965. Published by author, Ozark, Missouri.

McAlester, Virginia and Lee McAlester

1996 A Field Guide to American Houses. NY: Alfred A. Knopf, Inc.

Williams, John Eutsler

1988 By-Gone Days: Ozark in the Ozarks of Missouri. Published by author, Ozark, MISSOURI.



						(	NASC	X02 .	-01	186														
Building/Site Address	305 West Walnu	ut		Parcel No USGS Lo		11.06.23.003. [Book 124/578	A CONTRACTOR OF STREET, STREET	Field N	3-11.2															
Owner and Address, if diffe		endolyn Sw Box 93, Oz			2		Construe	ction Dat	tion Date															
Historic Name	or Function	esidence			Cu	rrent Function	residenc	е																
Architectural Form/Style	Roof	Stories	Porch	Bldg Dimensi & Lot Size		Materials: Foundation		Materials: Exterior Walls		terials: Roof														
Massed plan	side gabled	1½	1 oper	n Bldg: 40' X 36 Lot: 165' X 11		concrete	wood frame, vinyl siding																aspha	lt shingle
Ancillary Structures	Construct Date(s		oof(s)	Bldg Dimensions		Materials: oundation	Mate Exterio	rials: r Walls	N	laterials: Roof														
NONE																								



Description: One and one-half story massed plan. facing south, with side gables and a pediment gable blind dormer above eave, with end returns. Extended roof over wrap porch is supported by undersized spindle posts, no railing. Windows are three-part with center fixed and flanking windows one over one. Door is a modern replacement. A small room addition appears on rear of right elevation, and large nonhistroic detached garage appears to the left rear of building. Chimney on right exterior elevation.

Significance: Building retains little integrity, but contributes to the streetscape of this upscale historic street. This portion of West Walnut was once termed the "Fifth Avenue of Ozark.

### **Bibliographic Sources:**

Christian County Tax Assessor

Christian County Tax Records. Christian County Courthouse, Ozark, Missouri. n.a.

Doss, Mary (Brown)

1979 Ozark: Now & Then: History 1895-1965. Published by author, Ozark, Missouri.

Harris, Cyril M.

1998 American Architecture: An Illustrated Encyclopedia. NY: W. W. Norton & Company.

#### McAlester, Virginia and Lee McAlester

A Field Guide to American Houses. NY: Alfred A. Knopf, Inc. 1996

#### Williams, John Eutsler



Building/Site Address	306 West Walnu	ıt			Parcel No. or USGS Locale		11.06.23.003.012 Book 166/470; 2				3-12.4				
Owner and Add	dress, if differen	t Camp	obell Fa	amily, I	Ltd Partnership			C	onstruction D	1890					
Historic Name	or Function	esidence					Current Func	tion	residence						
Architectural Form/Style	Roof	Stories	Por	ches	Bldg Dimensi & Lot Size		Materials: Foundation				Materials: Roof				
Massed plan	multiple front gables	1	1 op	en	Bldg: 68' X 60' Lot: 120' X 220		stone & concrete	v	wood cladding		wood cladding				sphalt ningle
Ancillary		Construction Roof Date(s)		Bldg Dimensions			Materials: Foundation		Materials: Exterior Walls		aterials: Roof				



Description: Building has Craftsman features such as multi-level low pitched front gables with widely overhanging eaves and occasional exposed rafters. Facing north, and an ell porch with extended hip roof supported by classical columns and replacement metal railing. Bay window on porch elevation has one over one single hung glazing, and two entries with multiple paned doors and transoms. Gable end facade has hooded projected window with large pane surrounded by smaller, over single fixed pane. Foundation is of stone block masonry, and stone faced concrete block retaining wall and concrete entry stair from sidewalk/street level. A 1975 addition to south end is receded from primary facade. Suggestions of Craftsman details in the hooded window and glazing pattern of the primary facade window, the bay window, and multiple low pitched front gables and occasional exposed rafter ends.

Significance: An atypical house style in Ozark, but built on the so-called "5th Avenue of Ozark" (Williams 1988) it demonstrates the affluence of its builders through such attention to national trends not commonly seen in historic Ozark.

#### **Bibliographic Sources:**

McAlester, Virginia and Lee McAlester 1996 A Field Guide to American Houses. NY: Alfred A. Knopf, Inc.

Walker, Lester

1997 American Shelter. Woodstock, NY: The Overlook Press.

#### Williams, John Eutsler



									CNF	45002	01	70
Building/Site Address	309 V	Vest W	alnut			Parcel No. or USGS Locale		06.23.003.011.00 ok 175/353; 258/	Field N	<b>b.</b> 3-11	1.3	
Owner and Ad	dress,	if diffe	rent K	Karen Kel	tner				Constru	uction Dat	e c. 190	03
Historic Name	e or Fu	nction	reside	ence			C	urrent Function	resider	nce		
Architectural Form/Style	Sto	ories	Ro	of	Porches	Bidg Dimen & Lot Si		Materials: Foundation		erials: ior Walls	Materia Roof	
rectangle massed plan	1½		hip with through		1 open	Bldg: 47' X 5 Lot: 75' X 22		stone & concrete block	wood k	ooard	asphalt shingle	
Ancillary Structures	22.2		truction ate(s)	Roof(s	s) Bidg	Dimensions		Materials: Materials: Foundation Exterior Walls				s:
NONE												



**Description:** One and one-half story facing south, hipped roof with cross through gables. Porch in ell with extended roof supported by six classical columns, no railing. Windows in facade are one over one double hung, and second story has single fixed window.

Significance: Represents the preferred building form, with its hipped and cross gabled roof and ell porch, of West Walnut Street historic neighborhood, the so-called "5th Avenue of Ozark" (Williams 1988).

Roll 9697/ Exp 12

#### **Bibliographic Sources:**

Christian County Tax Assessor

n.a. Christian County Tax Records. Christian County Courthouse, Ozark, Missouri.

Collier, William N.

1946 Ozark and Vicinity in the Nineteenth Century. Published by the author, Ozark, Missouri.

Doss, Mary (Brown)

1979 Ozark: Now & Then: History 1895-1965. Published by author, Ozark, Missouri.

#### Williams, John Eutsler



								0	NAS	2002	-0	[7]
Building/Site Address	501 \	Nest Wa	Inut				Parcel No. o USGS Loca	11.06.23.003.0 [Book 189/774;			d No.	3-11.4
Owner and Address, if diff	erent	Walter 1005 E							Co	nstruction	Date	c.1940
Historic Name	or Fu	nction	resid	ence				Current Fun	ction	residence	•	
Architectural Form/Style		Roof	Sto	ories	Po	rches	Bldg Dimens & Lot Siz	Materials: Foundation		Materials: Exterior Walls		laterials: Roof
Simple plan w/long facade		ide able	1½		1 er	ntry	Bldg: 28' X 24 Lot: 60' X 140	concrete		wood frame w/vinyl siding		phalt ingle
Ancillary Structures	(	Construc Date(s		Root	f(s)	Bidg	Dimensions	aterials: undation	Materials: Exterior Walls			terials: Roof
NONE												



Description: Small one and one-half story cottage, facing south, with suggestions of saltbox styling with short eaves, an integral "lean-to" unit on left or west side that has a flat shed roof. Entry porch is covered with shed roof supported by simple square wood posts.

Significance: The building does not adhere to the stylistic theme apparent in the remaining building types on West Walnut (dubbed historically as the 5th Avenue of Ozark), its age renders it a contributing structure to this historic street.

### **Bibliographic Sources:**

Christian County Tax Assessor

Christian County Tax Records. Christian County Courthouse, Ozark, Missouri. n.a.

### Gordon-Van Tine Company

117 House Designs of the Twenties. Republication of Gordon-Van Tine Homes, 1923. NY: Dover Press, Inc. 1992

#### Williams, John Eutsler



Ancillary Struc	tures	Construction Date(s)	Roof(s)	Bldg Din	nensions	 erials: dation	Materials: Exterior Walls			Materials: Roof
L-plan	hipp gab	oed w/cross les	11/2	1 open	Bldg: 35' Lot: 71' X	stone	w	ood sh	eathing	asphalt shingle
Architectural Form/Style		Roof	Stories	Porches	Bldg Dim & Lot	Material: Foundation			rials: r Walls	Materials Roof
Historic Nam	e or Fu	inction resi	dence		1	Current Fun	ction	reside	ence	
Owner and Add	lress, i	f different	Glen & Bart	ara Shipley			Co	onstruc	tion Date	c. 1877
Building/Site Address	503 V	Vest Walnut			Parcel No USGS Lo	 11.06.23.003 [Book 173/8			Field N	o. 3-11.5



Description: One and one-half story building, facing south, with features indicative of Queen Anne free style include the hipped through gable, facade bay window with decorated hood. The hipped portion of roof is proportionately narrow. It is asymmetrical with side gable extended. Front gable is decorated with wood shingle patterning, and gable spindle style brackets attached to fascia boards. Porch occurs in ell with an extended hip roof, spindle supports with lace-like brackets spindlework frieze, and spindlework railing. Bay window has corner brackets, the primary window is a vertical six over one single hung, the corner windows are one over one single hung. Upper story gable window is a four square lights over one single hung. All other windows are one over one single hung.

Significance: Typical building type favored in this historic neighborhood, obviously considered high style for its time based on the street's description as the "5th Avenue of Ozark" (Williams 1988).

**Bibliographic Sources:** 

Christian County Tax Assessor

Christian County Tax Records. Christian County Courthouse, Ozark, Missouri. n.a.

Collier, William N.

1946 Ozark and Vicinity in the Nineteenth Century. Published by the author, Ozark, Missouri.

Doss, Mary (Brown)

1979 Ozark: Now & Then: History 1895-1965. Published by author, Ozark, Missouri.

### McAlester, Virginia and Lee McAlester

1996 A Field Guide to American Houses. NY: Alfred A. Knopf, Inc.

Sizemore, Jean 1994

Ozark Vernacular Houses: A Study of Rural Homeplaces in the Arkansas Ozarks, 1830-1930. Fayetteville: University of Arkansas Press.

Williams, John Eutsler



									CN	ASCOZ		OF	13
Building/Site Address	504 V	Vest Wa	alnut			Parcel No. o USGS Local		11.06.23.0 [Book 142/			Field	No.	3-12.7
Owner and Addr	ess, il	f differe	ent	Adams	Fun	eral Home				Constru	uction	Date	c. 1924
Historic Name	or Fu	nction	reside	nce and fu	inera	al home	(	Current Fund	ction	residence	e funera	al hom	Э
Architectural Form/Style	R	oof	Stories	Porch	es	Bldg Dimensio & Lot Size	ns	Materia Founda		Materia Exterior		Ma	terials: Roof
Colonial Revival Massed Plan	side	gable	21⁄2	1 open		Bldg: 107' X 60' Lot: 227' X 220'		concrete		wood clad	ding	asph shing	
Ancillary Structu	ires		ruction te(s)	Roof(s)	BI	dg Dimensions	1000	laterials: oundation		Materials: terior Walls			terials: Roof
NONE													



Roll 9553/Exp 29

**Description:** Colonial Revival elements include pedimented first story porch, round unfluted Doric columns clustered in groups of three on pedestals, elaborate door surround with six divided sidelights. Full facade open porch has railing of thick spindle type. First and second story windows are eight over one, the second story has three rankings of identical size, but the center has two smaller six over six on each side; all are single hung. Three gabled dormers are pedimented with six over six single hung windows. One story wing on left end with gable roof is incorporated by the continuation of the full porch. A second story wing is actually a covered sun porch and sits over portico on the right end to the rear of the central block. Chimney on slope on right end of central block. Its sizing is considerably larger than the remaining houses on this street, so commanding amplified attention, especially considering its function as a funeral home.

Significance: Grand house in size and style, contributing to the high style neighborhood of this historic street, historically dubbed the "5th Avenue of Ozark" (Williams 1988).

### **Bibliographic Sources:**

Baker, John Milnes

1994 American House Styles: A Concise Guide, NY: W.W. Norton & Company.

#### McAlester, Virginia and Lee McAlester

1996 A Field Guide to American Houses. NY: Alfred A. Knopf, Inc.

Walker, Lester

1997 American Shelter, Woodstock, NY: The Overlook Press.

### Williams, John Eutsler



Building/Site Address	505 West Walnu	t		arcel No. or SGS Locale	 6.23.003.011.0 ok 170/473; 198		Field N	<b>lo.</b> 3-11.6
Owner and Ad	dress, if different	Beverly Jes	sip			Construc	tion Dat	e c. 1910
Historic Name	e or Function	residence			Current F	unction	reside	nce
Architectural Form/Style	Roof	Stories	Porches	Bldg Dime & Lot	Materials: Foundation	Mater Exterior		Materials: Roof
L-plan	hipped with through gable	1½	1 open	Bldg: 30' > Lot: 99' X	stone	frame w/ siding	metal	asphalt shingle
Ancillary Structures			Bldg Di	mensions	 erials: dation	Materials: Exterior Walls		Materials: Roof
NONE			1					



Rol 9697/Exp 15

**Description:** Massed box, hip roof with lower cross gables with parallel ridge, and flared eaves, it faces south. Open porch roof is dropped with pediment with classical columns set on wood pedestals and spindle railing. These features indicate Queen Anne free classic style, as described by McAlester. Windows are one over one single hung with decorative crown. On facade gable, the window is plain 1/3 size over one, attic fixed single light. Door is paneled with single glazing and transom.

Significance: Simplified Queen Anne style such as this was a typical choice by the more prosperous throughout Ozark, but especially dominant on West Walnut Street.

### **Bibliographic Sources:**

Christian County Tax Assessor

n.a. Christian County Tax Records. Christian County Courthouse, Ozark, Missouri.

#### McAlester, Virginia and Lee McAlester

1996 A Field Guide to American Houses. NY: Alfred A. Knopf, Inc.

#### Sears, Roebuck and Co.

1991 Small Houses of the Twenties: The Sears, Roebuck 1926 House Catalog. Unabridged Reprint. NY: Dover Publications, Inc.

### Williams, John Eutsler



							 C	NF	150		-0	175
Building/Site Address	508 V	Vest Walnut				Parcel No. USGS Loca	1.06.23.003.0 Book 192/489]		9-1	Field No	D.	3-12.9-1
Owner and Ad	dress,	if different	De	eloris He	rdrick		C		Con	nstruction Date		c. 1900
Historic Name	or Fu	nction resi	deno	ce			Functi	on	resid	lence		
Architectural Form/Style		Roof	S	tories	Porches	Bldg Dimer & Lot S	Materials: Foundation	i E		Materials: xterior Walls		aterials: Roof
Massed L-plan		pped with oss gables	13	2	1 open	Bldg: 34' X Lot: 90' X 22	stone	w	ood cl	adding	asphalt shing	
Ancillary Structures		Constructi Date(s)	on	Roof(s	) Bidg D	imensions	 terials: ndation		lateria erior			terials: Roof
NONE												



**Description:** One and one-half story facing north with a hipped with cross gable roof, wrap porch in ell with dropped porch supported by classical columns and simple wood railing, and a pediment entry. Two doorways, and all windows are one over one single hung. Features include a picket fence surrounding the front landscape of large pine and deciduous trees.

**Significance:** This is a typical plan and roof style of the historic West Walnut Street, and the preferred high style house style in Ozark during the end of the 19th and early 20th centuries.

# Bibliographic Sources:

Christian County Tax Assessor

n.a. Christian County Tax Records. Christian County Courthouse, Ozark, Missouri.

### McAlester, Virginia and Lee McAlester

1996 A Field Guide to American Houses. NY: Alfred A. Knopf, Inc.

### Sizemore, Jean

1994 Ozark Vernacular Houses: A Study of Rural Homeplaces in the Arkansas Ozarks, 1830-1930. Fayetteville: University of Arkansas Press.

### Williams, John Eutsler



Building/Site Address	509 V	Vest Wal	nut			Parcel Ne USGS Lo		11.06.23.003 [Book: 177/4		8 Field I	No. 3-	11.8
Owner and Add	lress, i	f differe	nt Joł	nn and Aud	lre Du	nning			Constr	uction Date	c. 1	900
Historic Name	or Fu	nction	reside	nce				Current Fu	nction	residence		
Architectural Form/Style	R	loof	Stori	es Porc	hes	Bldg Dimensio & Lot Size				Mater		
T-plan	front	gable	1½	1 wra	ар	Bldg: 47' X 30' Lot: 96' X 140'		concrete	wood	l cladding	asphalt shingle	
Ancillary Struct	ures	Constr Dat		Roof(s)	Bld	g Dimensions		laterials: oundation	Materials: Exterior Walls		Materi Roc	
NONE												



Roll 9697/Exp 17

#### Bibliographic Sources:

Baker, John Milnes

Doss, Mary (Brown)

1994 American House Styles: A Concise Guide. NY: W.W. Norton & Company.

Christian County Tax Assessor

n.a. Christian County Tax Records. Christian County Courthouse, Ozark, Missouri.

1979 Ozark: Now & Then: History 1895-1965. Published by author, Ozark, Missouri.

McAlester, Virginia and Lee McAlester

1996 A Field Guide to American Houses. NY: Alfred A. Knopf, Inc.

#### Walker, Lester

1997 American Shelter. Woodstock, NY: The Overlook Press.

Williams, John Eutsler

1988 By-Gone Days: Ozark in the Ozarks of Missouri. Published by author.

**Description:** One and one-half stories, facing south with large wrap porch. Some details suggest the Craftsman style such as the front gables in porch roof and second story have half timbering and stucco texturing. Eaves have exposed rafter ends and eave side dormer is shed type, typical of Craftsman. The wrap porch has hip roof supported by classical columns set on porch floor. All windows are one over one, seen in pairs on the second level. Front yard and entrance sidewalk are defined by low stone retaining wall.

Significance: This is an uncommon building style for historic Ozark in its massing and roof style. It contributes, however, to this historic streetscape through its age and demonstration of high style typical of West Walnut Street.



Building/Site Address	511 We	est Walnut				el No. or S Locale	11.06.23 [Book 15	.003.011.009 3/424]		Field No	3-11.9
Owner and Address, if dif	ferent		& Joseph linnahaha,			'14			Constru	iction Date	e c. 1900
Historic Nam	ne or Fur	nction	residence					Current	Function	residenc	e
Architectural Form/Style		Roof	Stories	Po	orches	Bldg Dim & Lot		Materials: Foundation		erials: or Walls	Materials: Roof
Square plan	pyrar	midal hip	11⁄2	1 c	losed	Bldg: 35' Lot: 76½		stone & concrete	wood fi asbest	rame, os siding	asphalt shingle
Ancillary Structures	200 X - 200 X - 200	Construct Date(s)		of(s)	Bidg i	Dimension		aterials: undation	Materia Exterior V		Materials: Roof
NONE											



Roll 9/553/Exp 32

Description: Square plan composed of four units, with rear addition, and pyramidal roof and extended porch roof. Enclosed porch has large casement windows, two on either side of entry, and one on each end. There is single, straight sided eyebrow dormer in roof. Exterior is asbestos siding. All windows have metal awnings. Single care garage is attached to right rear of house also has pyramidal roof. Two radiating sidewalks converge at entry.

Significance: Although contemporaneous with most historic structures on West Walnut, this design is unique from the L-plan with cross gabled hipped roofs that dominates this historic development. It is a simple cottage design compared to most West Walnut houses, and whether intended by the original occupants or not, today it makes a nice stylistic diversion.

### Bibliographic Sources:

Christian County Tax Assessor Christian County Tax Records. Christian County Courthouse, Ozark, Missouri. n. a.

### Harris, Cyril M.

1998 American Architecture: An Illustrated Encyclopedia. NY: W. W. Norton & Company.

### McAlester, Virginia and Lee McAlester

1996 A Field Guide to American Houses. NY: Alfred A. Knopf, Inc.



Building/Site Address	512 West Wa	Inut			Parcel No. o USGS Local		11.06.23.003.01 [Book 182/660;2		Field N	lo.	3-12.10
Owner and Add	dress, if differe	ent	Amy S	wearengin				Construc	ction Date	ate 190	
Historic Name	or Function	resid	lence			Cu	Irrent Function	residenc	е		
Architectural Form/Style	Roof	St	tories	Porches	Bldg Dimension & Lot Size	ıs	Materials: Foundation	Materials: Exterior Walls		Materials: Roof	
T-plan	gable front & wing	1		1 open	Bldg: 30' X 28' Lot: 65' X 125'		concrete block	wood clas	ding	aspha	alt shingle
Ancillary Structures	Constru Date		R	oof(s)	Bldg Dimensions		Materials: Foundation	Mate Exterio	rials: r Walls		Materials: Roof
NONE											



Description: Small single story facing north with gable front and wing with end returns, porch in left ell. Porch roof is a dropped hip supported by classical columns, no railing. Two entrances, one in each wing off porch. Windows are one over one double hung. Carport added to left rear elevation.

Significance: Simple National Folk building, the most common early twentieth century style in Ozark. The building contributes to the historic streetscape of West Walnut, for gable front and wing is common here as well as throughout historic Ozark.

Roll 8325/Exp 9

### **Bibliographic Sources:**

Christian County Tax Assessor

n.a. Christian County Tax Records. Christian County Courthouse, Ozark, Missouri.

#### Doss, Mary (Brown)

1979 Ozark: Now & Then: History 1895-1965. Published by author, Ozark, Missouri.

### McAlester, Virginia and Lee McAlester

1996 A Field Guide to American Houses. NY: Alfred A. Knopf, Inc.


#### Sizemore, Jean

1994 Ozark Vernacular Houses: A Study of Rural Homeplaces in the Arkansas Ozarks, 1830-1930. Fayetteville: University of Arkansas Press.

### Williams, John Eutsler



Building/Site Address	513 West Wal	nut			cel No. or S Locale	 3.003.011.0 20/140]	10	Fie	ld No.	3-11.10
Owner and Ad	dress, if differe	nt Ma	ry Ruth F	Rainey				Constructio	n Date	c. 1900
Historic Nam	e or Function	residen	се				Curre	ent Function	resider	ice
Architectura Form/Style		Sto	ries P	orches	Bidg Dime & Lot \$	Materials Foundatio	- C C C C C C C C C C C C C C C C C C C	Materials: Exterior Walls	Materiais Roof	
Rectangle plan	gambrel	1½	1	open	Bldg: 28' X Lot: 120' X	concrete & stone	`	vood cladding	asph shing	
· · · · · · · · · · · · · · · · · · ·	Ancillary Construct Structures Date(s)			)	Bldg Dimensions			Materials: tterior Walls		terials: Roof



basement, facing east. The gambrel roof has flared eaves and gable end shingling. Open porch and entry occur on eave side, so entry does not face street but driveway leads to entry. Porch is detailed with post railing, pier roof supports are set on brick pedestals. Flat porch roof serves as second story uncovered porch with railing. Shed roof domers contain paired one over one single hung windows. Gable end chimney is full height with windows on either side in both stories. Although garage is much later addition, it is built and detailed with gambrel roof to match house. House was remodeled in 1940.

Description: One and one-half story with full

Significance: Only on West Walnut Street was local prosperity apparent, but also the willingness to stray from the Ozark stylistic norm with such a large variety of house styles.

### Bibliographic Sources:

Christian County Tax Assessor

n.a. Christian County Tax Records. Christian County Courthouse, Ozark, Missouri.

### McAlester, Virginia and Lee McAlester

1996 A Field Guide to American Houses. NY: Alfred A. Knopf, Inc.

### Walker, Lester

1997 American Shelter, Woodstock, NY: The Overlook Press.

### Williams, John Eutsler



Building/Site Address	803 We	est Wal	nut			rcel No. or GS Locale		.003.011.011 7/336; 160/220]		Field No.	3-11.1	
Owner and Address,	if differe	nt	Billy & F 101 Sou		n Hanks Street, Oz	zark MO			Constru	uction Dat	te c. 1930	
Historic Name	or Func	tion	residen	се				Current	Function	residen	ce	
Architectura Form/Style	IF	Roof	Stor	ies F	Porches	Bidg Dim & Lot		Materials: Foundation	Materia Exterior			
Hall & parlor	side	e gable	1	1	open	Bldg: 48' > Lot: 183' >		concrete	wood fran asbestos		asphalt shingle	
Ancillary		Constr Date		Roof(s	s) Bidg	g Dimension	-	aterials: undation	Materials Exterior W	Station and Station	Materials: Roof	
NONE												



Roll 9553/Exp 36

**Description:** Basic single story hall and parlor plan with rear addition. There are two entry doors on facade, an extended porch roof supported by pier columns set on textured cement pedestals, no railing. Center chimney in front slope.

Significance: A late addition to, and a modest design by West Walnut Street standards, this house no less contributes to the historic quality found in historic district. It is actually more typical of the Ozark houses elsewhere in the historic downtown.

### **Bibliographic Sources:**

Christian County Tax Assessor

n.a. Christian County Tax Records. Christian County Courthouse, Ozark, Missouri.

Gordon-Van Tine Company

1992 117 House Designs of the Twenties. Republication of *Gordon-Van Tine Homes, 1923.* NY: Dover Press, Inc. Harris, Cyril M.

1998 American Architecture: An Illustrated Encyclopedia. NY: W. W. Norton & Company.

McAlester, Virginia and Lee McAlester

1996 A Field Guide to American Houses. NY: Alfred A. Knopf, Inc.

Sears, Roebuck and Co. 1991 Small F

Small Houses of the Twenties: The Sears, Roebuck 1926 House Catalog. Unabridged Reprint. NY: Dover Publications, Inc.

### Sizemore, Jean

1994 Ozark Vernacular Houses: A Study of Rural Homeplaces in the Arkansas Ozarks, 1830-1930. Fayetteville: University of Arkansas Press.



Building/Site Address 80	)4 West Walnut			Ircel No. or GS Locale	 .23.003.012.0 200/410]	)13	Field N	lo. 3-12.13
Owner and Addre	ss, if different	Ned Wilk	inson			Cons	struction Dat	e c. 1900
Historic Name or	Function res	idence			Current Fund	tion	residence	
Architectural Form/Style	Roof	Stories	Porches	Bldg Dim & Lot	Materials Foundatio		Materials: terior Walls	Materials Roof
L-plan	gable front & wing	1½	1 open	Bldg: 30' 2 Lot: 82' X	concrete	wo	od cladding	asphalt shingle
Ancillary Structures	Construction Date(s)	on Roof(s	Bldg Di	mensions	rials: dation		erials: or Walls	Materials: Roof
NONE								



**Description:** Front and gable wing, facing north, with gable end returns and a parallel ridge without the actual center hip. The ell porch has a dropped roof with pediment, supported by spindle posts but no railing. The seeming light porch supports suggests that railing once may have been present. Entry door is single glazed panel with transom. Windows are metal replacements within original openings. These are one over one throughout. Limestone retaining wall defines the yard at sidewalk.

Significance: A typical Ozark historic dwelling in its gable and wing L-plan. It contributes well to the West Walnut Street historic neighborhood.

Roll 9553/Exp 34

### **Bibliographic Sources:**

Christian County Tax Assessor

n. a. Christian County Tax Records. Christian County Courthouse, Ozark, Missouri.

Harris, Cyril M.

1998 American Architecture: An Illustrated Encyclopedia. NY: W. W. Norton & Company.

### McAlester, Virginia and Lee McAlester

1996 A Field Guide to American Houses. NY: Alfred A. Knopf, Inc.

### Sizemore, Jean

1994 Ozark Vernacular Houses: A Study of Rural Homeplaces in the Arkansas Ozarks, 1830-1930. Fayetteville: University of Arkansas Press.

### Williams, John Eutsler

