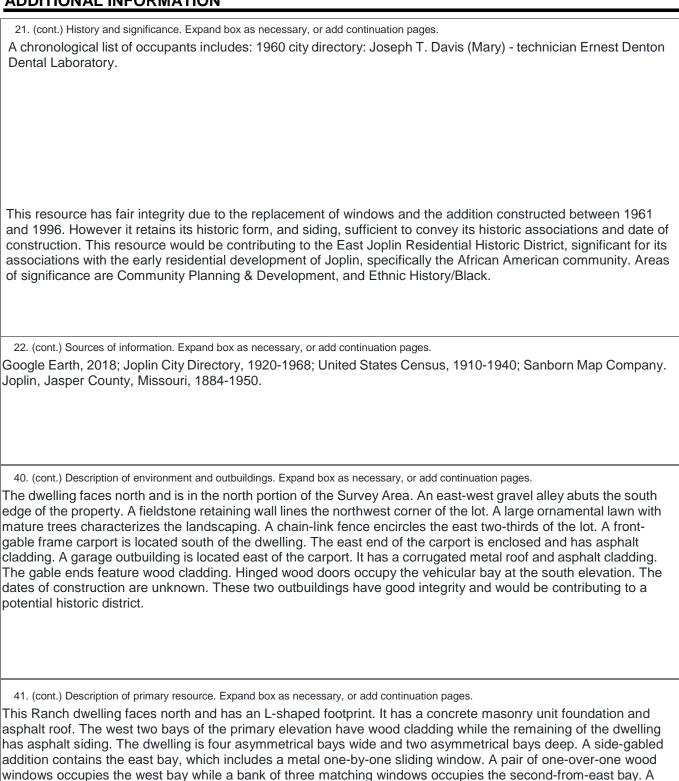
1. Survey number: JP-AS-006-260	2. Survey Name: East	t Town (Original Joplin)	Historic Survey I	Phase 1	
3. County: JASPER	4. Address 1506	Stree	t (name): E. Noi	rth Street	
5. City: Joplin Vicinity			7. Township/Ra T: R:	-	
8. Historic name (if known):		9. Present/other nam	e (if known):		
10. Ownership: ✓ Private □ Public □ HISTORICAL INFORMATION	1a. Historic use (if known): Domestic/Single Dwelling		11b. Current u Domestic/Si	se: ingle Dwelling	
12. Construction date:	15. Architect:		18. Previously	v survovod2	
1960	13. Alchitect.			ime in box 22 cont. (page 3)	
13. Significant date/period	16. Builder/contractor:		19. On National Register?		
1880 - 1970			individual Cite nomination	☐ district on name in box 22 cont. (page 3)	
14. Area(s) of significance:	17. Original or significa	ant owner:		Register eligible?	
Community Planning & Development, and Ethnic History/Black.		-		individually eligible ✓ district potential ✓ C NC not eligible not determined	
21. History and significance on continuation	page.	22. Sources of informa	ation on continua	ation page. 🗸	
ARCHITECTURAL INFORMATION					
23. Category of property: ✓ building ☐ site ☐ structure ☐ obje	30. Roof material: Ct Asphalt		37. Windows: ✓ historic Pane arranger	replacement	
24. Vernacular or property type: Ranch	31. Chimney placemer N/A	nt:	38 Acreage (ru		
25. Style:	32. Structural system: Frame		39. Changes (✓ Addition(s)	(describe in box 41 cont.): Date(s): 1961-1996	
26. Plan shape L-shaped	 Exterior wall claddi Asbestos; 	,		Altered Date(s): c.2000 Moved Date(s): Other Date(s):	
27. No. of stories:	34. Foundation materia CMU	34. Foundation material Endangered by CMU		y:	
28. No. of bays (1st floor):	35. Basement type: Unknown		40. No. of outboont.):	ouildings (describe in box 40	
29. Roof type: Side-gabled	36. Front porch type/pl Veranda, partial-widt			scription of building features and sources on continuation page.	
OTHER					
42. Current owner/address:		43. Form prepared by (name and org.):		44. Survey date:	
	Rosin Preservation, LL 1712 Holmes	.C Rachel Barr	nhart	5/1/2018	
	Kansas City, MO 6410	Kansas City, MO 64108 816-472-4950 rachelb@rosinpreservation.com		45. Photographer: Brad Finch, f-stop Photography	
FOR SHPO USE					
Date entered in inventory:	Level of survey	intensive		earch needed?	
National Register Status:		Other:	· ·		
Name:					
☐ pending listing ☐ eligible (indi☐ eligible (district) ☐ not eligible ☐ not determined	ividually)				



non-historic wood door occupies the remaining bay. An open porch shelters the west two bays. It has a shed roof,

concrete foundation, and non-historic turned wood support posts.













1. Survey number: JP-AS-006-261	2. Survey Name	e: East Town (Ori	ginal Joplin) H	istoric Survey F	Phase 1	
3. County: JASPER	4. Address V42	2 - 1600 block	Street	Street (name): E. North Street		
5. City: Joplin Vicinit	у			7. Township/Ra T: R:	nge/Section: S:	
8. Historic name (if known):		9. Prese	nt/other name	(if known):		
10. Ownership: ☐ Private ✓ Public HISTORICAL INFORMATION	11a. Historic use (if Domestic/Single			11b. Current us Vacant/Not i		
12. Construction date:	15. Architect:			18. Previously	surveyed?	
1980				Cite survey nar	me in box 22 cont. (page 3)	
13. Significant date/period	16. Builder/co	16. Builder/contractor:		19. On National Register?		
1000 - 1970				_	n name in box 22 cont. (page 3)	
14. Area(s) of significance:		or significant owner:		20. National Register eligible? individually eligible		
Community Planning & Development, an Ethnic History/Black.	d			✓ district potential ☐ C ✓ NC ☐ not eligible ☐ not determined		
21. History and significance on continuation	on page.	22. Source	es of informat	ion on continua	tion page. 🗸	
ARCHITECTURAL INFORMATION		,				
23. Category of property: ☐ building ✓ site ☐ structure ☐ ot	30. Roof mat N/A			37. Windows: historic replacement Pane arrangement N/A		
24. Vernacular or property type: Vacant Lot	31. Chimney N/A	placement:		38 Acreage (ru		
25. Style:	32. Structural	system:		39. Changes (c	describe in box 41 cont.): Date(s):	
26. Plan shape N/A	33. Exterior w	33. Exterior wall cladding: N/A		Altered Moved Other	Date(s): Date(s): Date(s):	
27. No. of stories: N/A	34. Foundation	on material		Endangered by		
28. No. of bays (1st floor):	35. Basemen N/A	t type:		40. No. of outb cont.):	uildings (describe in box 40	
29. Roof type: N/A	36. Front por N/A	ch type/placement:			cription of building features and curces on continuation page.	
OTHER			-			
42. Current owner/address:	•	43. Form prepared by (name and org.): Rosin Preservation, LLC Rachel Barr 1712 Holmes Kansas City, MO 64108 816-472-4950 rachelb@rosinpreservation.com			44. Survey date:	
				nart	5/1/2018	
	Kansas City,				45. Photographer: Brad Finch, f-stop Photography	
FOR SHPO USE		· · ·				
Date entered in inventory:	Level of surv		nsive	Additional rese	earch needed? no	
National Register Status:		Other:	1			
Name:						
	ndividually)					
eligible (district) not eligibnot determined	е					

ADDITIONAL INI ORMATION
21. (cont.) History and significance. Expand box as necessary, or add continuation pages. The resources historically constructed on this lot were demolished c.1980. It remains vacant.
This resource has poor integrity due to the demolition of buildings previously constructed on the lot. It is not eligible or would not contribute to a potential historic district. This resource would be non-contributing to the East Joplin Residential Historic District, significant for its associations with the early residential development of Joplin, specifically the African American community. Areas of significance are Community Planning & Development, and Ethnic History/Black.
22. (cont.) Sources of information. Expand box as necessary, or add continuation pages. Google Earth, 2018; Joplin City Directory, 1920-1968; United States Census, 1910-1940; Sanborn Map Company. Joplin, Jasper County, Missouri, 1884-1950.
40. (cont.) Description of environment and outbuildings. Expand box as necessary, or add continuation pages. The property faces north and is in the north portion of the Survey Area. An east-west gravel alley abuts the south edge of the property. A fieldstone retaining wall lines the northwest corner of the lot. A large ornamental lawn with mature trees characterizes the landscaping.
41. (cont.) Description of primary resource. Expand box as necessary, or add continuation pages.
This vacant lot is heavily wooded. A parged retaining wall lines the corner.





1. Survey number: JP-AS-006-262	2. Survey Name: East To	own (Original Joplin	n) Historic Survey F	Phase 1
3. County: JASPER	4. Address _{V43} - 1100 - 16	00 block Str	eet (name): E. Nor	th Street
5. City: Joplin Vicinity		<u> </u>	7. Township/Ra T: R:	=
8. Historic name (if known):		9. Present/other na	ame (if known):	
10. Ownership: ☐ Private ✓ Public ☐ HISTORICAL INFORMATION	1a. Historic use (if known): Domestic/Single Dwelling		11b. Current u Vacant/Not	
12. Construction date:	15. Architect:		18. Previously	surveyed?
1980			,	me in box 22 cont. (page 3)
13. Significant date/period	16. Builder/contractor:		19. On Nationa individual Cite nominatio	al Register? district n name in box 22 cont. (page 3)
14. Area(s) of significance:	17. Original or significant owner: 20. National Registe individually eligib district potential ✓ not eligible		eligible C NC	
21. History and significance on continuation	page. 🗸	2. Sources of infor	mation on continua	ation page. 🗸
ARCHITECTURAL INFORMATION				
23. Category of property: ☐ building ✓ site ☐ structure ☐ obje	30. Roof material: N/A		37. Windows: historic Pane arrangen	replacement
24. Vernacular or property type: Vacant Lot	31. Chimney placement: N/A		38 Acreage (ru	
25. Style:	32. Structural system: N/A		Addition(s)	
26. Plan shape N/A	33. Exterior wall cladding: N/A		Altered Moved Other	Date(s): Date(s): Date(s):
27. No. of stories: N/A	34. Foundation material N/A		Endangered b	y:
28. No. of bays (1st floor):	35. Basement type: N/A		40. No. of outb	ouildings (describe in box 40
29. Roof type: N/A	36. Front porch type/place N/A	ement:		scription of building features and ources on continuation page.
OTHER				
42. Current owner/address:	43. Form prepared by (name and org.): Rosin Preservation, LLC Rachel Barr 1712 Holmes Kansas City, MO 64108			44. Survey date:5/1/201845. Photographer:Brad Finch, f-stop Photography
FOR SHPO USE	816-472-4950 rachelb@r	osinpreservation.co	om	
Date entered in inventory:	Level of survey	intensive	Additional rese	earch needed?
National Register Status: listed in listed district		Other:	,	
Name:				
☐ pending listing ☐ eligible (ind ☐ eligible (district) ☐ not eligible ☐ not determined	ividually)			

21. (cont.) History and significance. Expand box as necessary, or add continuation pages. The resources historically constructed on this lot were demolished c.1980. It remains vacant. As houses were demolished, new houses were not constructed, leaving a stretch of vacant lots, bounded by North street on the south, and the property for the large Tamko manufacturing facility
This resource has poor integrity due to the demolition of buildings previously constructed on the lot. It is not eligible or would not contribute to a potential historic district.
22. (cont.) Sources of information. Expand box as necessary, or add continuation pages. Google Earth, 2018; Joplin City Directory, 1920-1968; United States Census, 1910-1940; Sanborn Map Company.
Joplin, Jasper County, Missouri, 1884-1950.
40. (cont.) Description of environment and outbuildings. Expand box as necessary, or add continuation pages. The property faces south and is in the north portion of the Survey Area. It incorporates many lots that historically had houses on it.
41. (cont.) Description of primary resource. Expand box as necessary, or add continuation pages. This grassy lot is vacant.



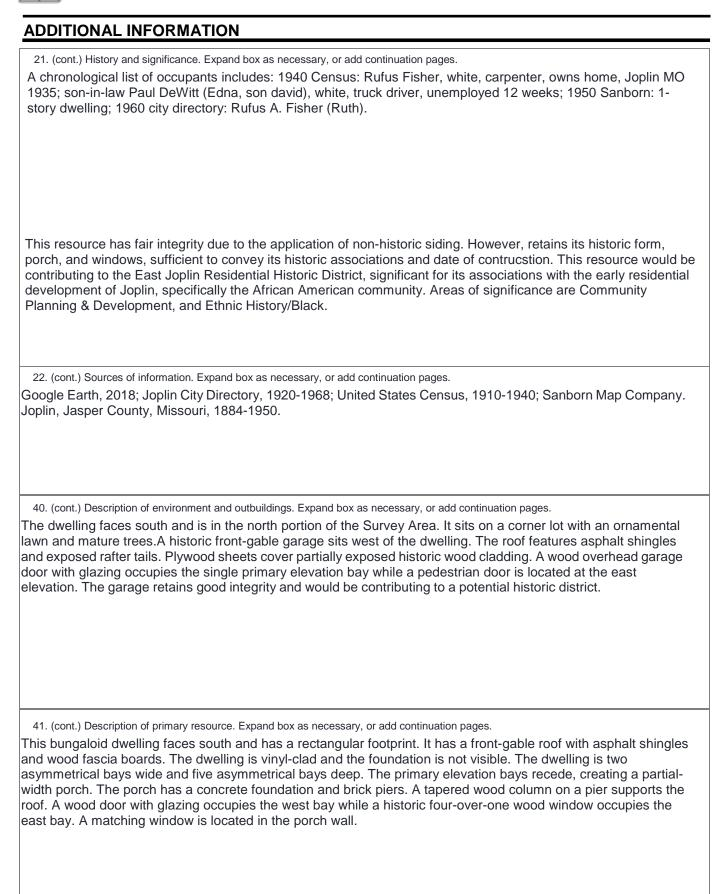








1. Survey number: JP-AS-006-263	2. Survey Name: East	t Town (Original Joplin)	Historic Survey I	Phase 1	
3. County: JASPER	4. Address 1611	Stree	t (name): E. Nor	rth Street	
5. City: Joplin Vicinity		"	7. Township/Ra T: R:	=	
8. Historic name (if known):		9. Present/other nam	e (if known):		
10. Ownership: ✓ Private □ Public □ HISTORICAL INFORMATION	1a. Historic use (if known): Domestic/Single Dwelling	J	11b. Current u Domestic/Si	se: ingle Dwelling	
12. Construction date:	15. Architect:		18. Previously	surveyed?	
1916	13. Aldilledt.			me in box 22 cont. (page 3)	
13. Significant date/period	16. Builder/contractor:		19. On Nationa	al Register?	
1880 - 1970			individual Cite nomination	☐ district on name in box 22 cont. (page 3)	
14. Area(s) of significance:	17. Original or significa	ant owner:		egister eligible?	
Community Planning & Development, and Ethnic History/Black.			individually eligible ✓ district potential ✓ C NC not eligible not determined		
21. History and significance on continuation	page.	22. Sources of informa	ation on continua	ation page. 🗸	
ARCHITECTURAL INFORMATION					
23. Category of property: ✓ building ☐ site ☐ structure ☐ objective.	30. Roof material: ct Asphalt		37. Windows: ✓ historic Pane arranger	replacement	
24. Vernacular or property type: Bungalow/Bungaloid	31. Chimney placemer N/A	nt:	38 Acreage (ru		
25. Style:	32. Structural system: Frame		39. Changes (Addition(s)	describe in box 41 cont.): Date(s):	
26. Plan shape Rectangular	33. Exterior wall claddi Vinyl	,		Altered Date(s): c.2000 Moved Date(s): Other Date(s):	
27. No. of stories:	34. Foundation materia Not Visible	al	Endangered b	y:	
28. No. of bays (1st floor):	35. Basement type: Unknown		40. No. of outboont.):	ouildings (describe in box 40	
29. Roof type: Front-gabled	36. Front porch type/pl Recessed, partial-wid			scription of building features and ources on continuation page.	
OTHER					
42. Current owner/address:	43. Form prepared by	43. Form prepared by (name and org.): Rosin Preservation, LLC Rachel Barr		44. Survey date:	
	•			5/1/2018	
	1712 Holmes Kansas City, MO 64108 816-472-4950 rachelb@rosinpreservation.com			45. Photographer: Brad Finch, f-stop Photography	
FOR SHPO USE					
Date entered in inventory:	Level of survey reconnaissance	intensive		earch needed? no	
National Register Status:		Other:			
Name:					
☐ pending listing ☐ eligible (ind ☐ eligible (district) ☐ not eligible ☐ not determined	ividually)				









1. Survey number: JP-AS-006-26	4	2. Survey Name: East Town (Original Joplin) Historic Survey Phase 1			
3. County: JASPER		4. Address 602	Street (name): E. Persimmon Street		rsimmon Street
5. City: Joplin	Vicinity		·	7. Township/Ra	=
8. Historic name (if known):			9. Present/other nam	ne (if known):	-
10. Ownership: Private Private	ublic 11	a. Historic use (if known): Domestic/Single Dwelling		11b. Current u Domestic/S	ise: ingle Dwelling
HISTORICAL INFORMA	TION			I	
12. Construction date: 1987		15. Architect:		18. Previously Cite survey na	surveyed?
13. Significant date/period		16. Builder/contractor:		19. On Nation individual Cite nomination	
14. Area(s) of significance:		17. Original or significar	nt owner:	20. National R individually district pote not eligible	ential C NC
21. History and significance on cor	ntinuation p	page.	22. Sources of inform	ation on continua	ation page. 🗸
ARCHITECTURAL INFORMATION	١				
23. Category of property: ✓ building ☐ site ☐ structure	Objec	30. Roof material: Asphalt		37. Windows: historic Pane arranger	replacement
24. Vernacular or property type:		31. Chimney placement N/A	t:	38 Acreage (re	
25. Style: Modern Movement	32. Structural system: Masonry		39. Changes (Addition(s)	(describe in box 41 cont.): Date(s):	
		33. Exterior wall cladding: CMU		Altered Moved Other	Date(s): Date(s): Date(s):
27. No. of stories:		34. Foundation material CMU	<u> </u>	Endangered b	y:
28. No. of bays (1st floor):		35. Basement type: Unknown		40. No. of outh cont.):	ouildings (describe in box 40
29. Roof type: Shed		36. Front porch type/pla Veranda, partial-width			scription of building features and sources on continuation page.
OTHER					
42. Current owner/address:		43. Form prepared by (I Rosin Preservation, LLC 1712 Holmes Kansas City, MO 64108 816-472-4950 rachelb@	C Rachel Bar		44. Survey date:5/1/201845. Photographer:Brad Finch, f-stop Photography
FOR SHPO USE					
Date entered in inventory:		Level of survey ☐ reconnaissance ☐ intensive ☐ yes ☐ no			
National Register Status: ☐ listed ☐ in listed district		- 1	Other:		
Name:					
	gible (indiv et eligible	vidually)			

ADDITIONAL IN CRIMATION
21. (cont.) History and significance. Expand box as necessary, or add continuation pages. This resource was constructed in 1987.
This resource is less than fifty years of age and it does not exhibit exception significance necessary to merit individual listing the National Register. It is not eligible.
22. (cont.) Sources of information. Expand box as necessary, or add continuation pages. Google Earth, 2018; Joplin City Directory, 1920-1968; United States Census, 1910-1940; Sanborn Map Company. Joplin, Jasper County, Missouri, 1884-1950.
40. (cont.) Description of environment and outbuildings. Expand box as necessary, or add continuation pages. This dwelling faces east and is located in the northwest portion of the survey area. An ornamental lawn bordered by mature trees and hedges characterizes the landscaping. A north-south gravel alley abuts the east edge of the lot. Metal and wood fencing lines the east perimeter. No outbuildings were observed.
41. (cont.) Description of primary resource. Expand box as necessary, or add continuation pages. This Modern Movement dwelling faces east and has an irregular footprint. It has a concrete masonry unit foundation and walls. The shed roof has asphalt shingles. The dwelling is two bays wide. A shed-roof enclosed porch with wood cladding contains the second bay. The enclosed porch recedes and is slightly shorter than the main dwelling. The south bay contains a window while the north bay contains a recessed entry. Neither the door nor window are visible from the right-of-way. A row of small, square clerestory windows overlooks the enclosed porch. A wood frame carport with a flat roof shelters the south bay and a brick drive. A gable porch projects from the south elevation. It has an asphalt shingle roof and wood frame. Mesh screens enclose the porch.





1. Survey number: JP-AS-006-265	2. Survey Name: East	Town (Original Joplin) I	Historic Survey F	Phase 1
3. County: JASPER	4. Address 603	Stree	t (name): E. Per	rsimmon Street
5. City: Joplin Vicinity		1	7. Township/Ra T: R:	_
8. Historic name (if known):	-	9. Present/other nam	e (if known):	
10. Ownership: Private Public 11 HISTORICAL INFORMATION	a. Historic use (if known): Domestic/Single Dwelling		11b. Current u Domestic/Si	se: ingle Dwelling
12. Construction date:	15. Architect:		18. Previously	surveyed?
1983	To. Alcinicot.		_	me in box 22 cont. (page 3)
13. Significant date/period	16. Builder/contractor:		19. On National individual Cite nomination	al Register? district n name in box 22 cont. (page 3)
14. Area(s) of significance:	17. Original or significant owner: 20. National Register ☐ individually eligible ☐ district potential ✓ not eligible		r eligible C C NC	
21. History and significance on continuation	page. 🗸	22. Sources of informa	ation on continua	ation page. 🗸
ARCHITECTURAL INFORMATION				
23. Category of property: ✓ building ☐ site ☐ structure ☐ object	30. Roof material: Asphalt		37. Windows: ✓ historic Pane arranger	replacement
24. Vernacular or property type: Ranch	31. Chimney placemen N/A	t:	38 Acreage (ru	
25. Style:	32. Structural system: Frame		39. Changes (Addition(s) Altered	
26. Plan shape Rectangular	Vinyl	,		Date(s): Date(s): Date(s):
27. No. of stories:	34. Foundation materia CMU	ll 	Endangered b	y:
28. No. of bays (1st floor):	35. Basement type: Crawl Space		40. No. of outboont.):	ouildings (describe in box 40
29. Roof type: Side-gabled	36. Front porch type/pla Stoop	acement:		scription of building features and ources on continuation page.
OTHER				
42. Current owner/address:	43. Form prepared by (name and org.): Rosin Preservation, LLC Rachel Barr 1712 Holmes Kansas City, MO 64108		nhart	44. Survey date:5/1/201845. Photographer:Brad Finch, f-stop Photography
FOR SHPO USE	816-472-4950 rachelb@	@rosinpreservation.com	l	Drad Fillon, Fotop Filotography
Date entered in inventory:	Level of survey	intensive		earch needed?
National Register Status: Iisted in listed district		Other:	•	
Name:				
☐ pending listing ☐ eligible (indi☐ eligible (district) ☐ not eligible ☐ not determined	vidually)			

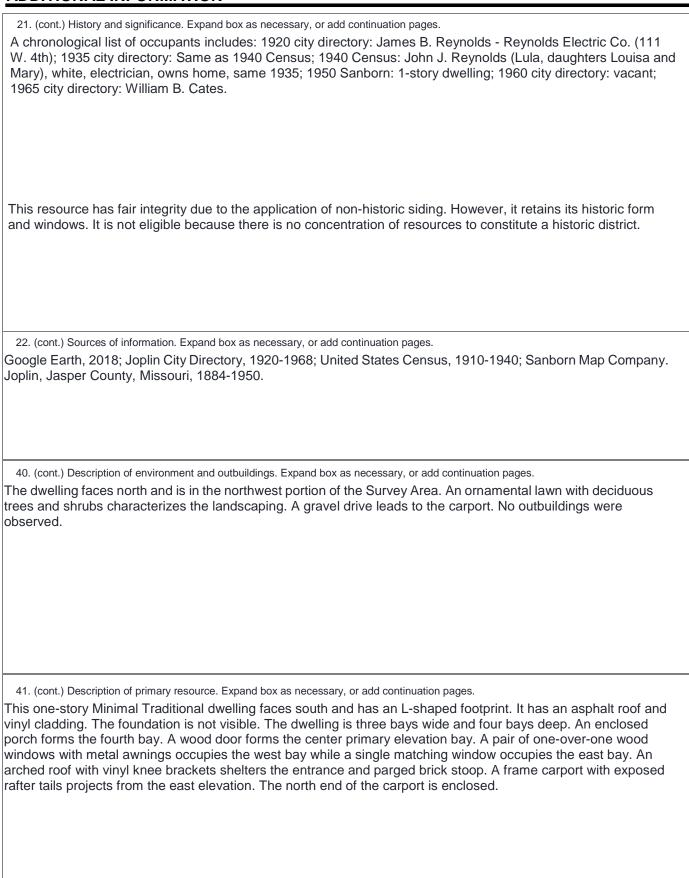
ADDITIONAL IN CRIMATION
21. (cont.) History and significance. Expand box as necessary, or add continuation pages. This resource was constructed in 1983.
This resource is less than fifty years of age and it does not exhibit exception significance necessary to merit individual listing the National Register. It is not eligible.
22. (cont.) Sources of information. Expand box as necessary, or add continuation pages. Google Earth, 2018; Joplin City Directory, 1920-1968; United States Census, 1910-1940; Sanborn Map Company. Joplin, Jasper County, Missouri, 1884-1950.
40. (cont.) Description of environment and outbuildings. Expand box as necessary, or add continuation pages. The dwelling faces south and is in the northwest portion of the Survey Area. It sits on a corner lot with an ornamental lawn and deciduous trees. A concrete walkway and stairs leads to the stoop. A front-gable garage sits north of the dwelling. It has an asphalt roof, concrete masonry unit foundation, and vinyl cladding. A vehicular entrance forms the single primary elevation bay. The door is not visible. This garage is less than fifty years of age and is not eligible.
41. (cont.) Description of primary resource. Expand box as necessary, or add continuation pages. This Ranch dwelling faces south and has a rectangular footprint. It has a concrete masonry unit foundation and vinyl cladding. The side-gabled roof has asphalt shingles and wide eaves. The dwelling is three bays wide and two symmetrical bays deep. A non-historic wood door with glazing occupies the center bay. A single one-over-one vinyl window with false shutters occupies the west bay while a pair of one-over-one vinyl windows occupies the east bay. The dwelling has a concrete stoop porch.







1. Survey number: JP-AS-006-266	2. Survey Name: East	Town (Original Joplin)	Historic Survey F	Phase 1
3. County: JASPER	4. Address 605	Stree	t (name): E. Per	rsimmon Street
5. City: Joplin Vicinity		_	7. Township/Ra T: R:	_
8. Historic name (if known):		9. Present/other nam	e (if known):	
10. Ownership: Private Public 11 HISTORICAL INFORMATION	1a. Historic use (if known): Domestic/Single Dwelling	1	11b. Current u Domestic/Si	se: ingle Dwelling
12. Construction date:	15. Architect:		18. Previously	oursoyed?
1920	15. Architect.		,	me in box 22 cont. (page 3)
13. Significant date/period	16. Builder/contractor:		19. On National individual Cite nomination	al Register? district on name in box 22 cont. (page 3)
14. Area(s) of significance:	17. Original or significant owner: 20. National Registe individually eligib district potential ✓ not eligible		eligible C NC	
21. History and significance on continuation	page.	22. Sources of informa	ation on continua	ation page.
ARCHITECTURAL INFORMATION				
23. Category of property: ✓ building ☐ site ☐ structure ☐ objections.	30. Roof material: Asphalt		37. Windows: ✓ historic Pane arranger	replacement
24. Vernacular or property type: Minimal Traditional	31. Chimney placemen	nt:	38 Acreage (ru	
25. Style: Minimal Traditional	32. Structural system: Frame		39. Changes (Addition(s) Altered	
26. Plan shape L-shaped	33. Exterior wall cladding: Vinyl		Moved Other	Date(s): Unknown Date(s): Date(s):
27. No. of stories:	34. Foundation materia Not Visible	al	Endangered b	y:
28. No. of bays (1st floor): 3	35. Basement type: Unknown		40. No. of outb	ouildings (describe in box 40
29. Roof type: Side-gabled	36. Front porch type/pla Portico	acement:		scription of building features and ources on continuation page.
OTHER				
42. Current owner/address:	43. Form prepared by (Rosin Preservation, LL 1712 Holmes Kansas City, MO 6410816-472-4950 rachelb6	C Rachel Barr		44. Survey date: 5/1/2018 45. Photographer: Brad Finch, f-stop Photography
FOR SHPO USE				
Date entered in inventory:	Level of survey	intensive		earch needed?
National Register Status:	1 2 2 2 2 2 2 2 2 2 2 2 2 2 2 2 2 2 2 2	Other:		
Name:				
☐ pending listing ☐ eligible (indi☐ eligible (district) ☐ not eligible ☐ not determined	vidually)			







1. Survey number: JP-AS-006-267	2. Survey Name: East	Town (Original Joplin)	Historic Survey I	Phase 1	
3. County: JASPER	4. Address 615	Stree	et (name): E. Per	rsimmon Street	
5. City: Joplin Vicinity			7. Township/Ra	=	
8. Historic name (if known): Cox, John C., S	r., House	9. Present/other nam	e (if known):		
10. Ownership: Private Public 1 HISTORICAL INFORMATION	1a. Historic use (if known): Domestic/Single Dwelling	J	11b. Current u Domestic/Si	se: ingle Dwelling	
12. Construction date:	15. Architect:		18. Previously	surveved?	
1867			,	me in box 22 cont. (page 3)	
13. Significant date/period	16. Builder/contractor:		19. On Nation	al Register?	
1867-1890	Cox, John C.		individual Cite nomination	☐ district on name in box 22 cont. (page 3)	
14. Area(s) of significance:	17. Original or significa	ant owner:	20. National R	egister eligible?	
Criterion A - Exploration/Settlement; Criterion B - John C. Cox	Cox, John C.			individually eligible district potential	
21. History and significance on continuation	page.	22. Sources of informa	ation on continua	ation page. 🗸	
ARCHITECTURAL INFORMATION					
23. Category of property: ✓ building ☐ site ☐ structure ☐ objections.	30. Roof material: ct Asphalt		37. Windows: ✓ historic Pane arranger	replacement	
24. Vernacular or property type:	31. Chimney placemer Center, exterior	nt:	38 Acreage (ru		
25. Style: Colonial/Georgian Revival	32. Structural system: Masonry		39. Changes (describe in box 41 cont.): ✓ Addition(s) Date(s): 1961-1996 ✓ Altered Date(s): c.2000		
26. Plan shape Rectangular	Brick; vinyl	. ,		Moved Date(s): Other Date(s):	
27. No. of stories:	34. Foundation materia Stone	al	Endangered b	y:	
28. No. of bays (1st floor): 5	35. Basement type: Unknown		40. No. of outboont.):	ouildings (describe in box 40	
29. Roof type: Side-gabled	36. Front porch type/pl Veranda, partial-width			scription of building features and cources on continuation page.	
OTHER					
42. Current owner/address:		43. Form prepared by (name and org.): Rosin Preservation, LLC Rachel Barr 1712 Holmes Kansas City, MO 64108 816-472-4950 rachelb@rosinpreservation.com		44. Survey date:	
	•			5/1/2018	
	Kansas City, MO 6410			45. Photographer: Brad Finch, f-stop Photography	
FOR SHPO USE					
Date entered in inventory:	Level of survey	intensive		earch needed?	
National Register Status:	1	Other:			
Name:					
pending listing eligible (ind eligible (district) not eligible not determined	ividually)				

21. (cont.) History and significance. Expand box as necessary, or add continuation pages.

This one-story brick dwelling was constructed John C. Cox, Sr. between 1860 and 1865. John C. Cox, born in 1811, moved from North Carolina and Tennessee to the region in 1830. He operated the first general store and served as Justice of the Peace of Center Creek Township by 1840. By 1852, Cox served as the county surveyer. After constructing his home, Cox plotted the first nine blocks of Joplin City in 1871, just south of his home. Cox died in 1890. 1965 city directory: Theodore W. Pyles. The current owners are Minnie and Ronald Apfel; Minnie Apfel is the great-grandaughter of John C. Cox.

This resource has good integrity. The windows have been replaced, but the replacements mimic the historic six-over-six configuration. There are two additions on the east and west sides of the historic house. They are low in scale and differentiated using siding material. They have massing, fenestration patterns, and roof form that are compatible with the historic Dutch Colonial house. The additions do not obscure the historic form and primary elevation of the house. The original occupant would recognize the house in its current form. It is potentially eligible for individual listing in the National Register under Criterion A for Exploration/Settlement for its associations with the initial settlement of East Joplin. It may also be eligible under Criterion B for its associations with John C. Cox.

22. (cont.) Sources of information. Expand box as necessary, or add continuation pages.

Google Earth, 2018; Joplin City Directory, 1920-1968; United States Census, 1910-1940; Sanborn Map Company. Joplin, Jasper County, Missouri, 1884-1950. Derek Spellman, "Storm leaves cemetery chore," The Joplin Globe, May 11, 2009, http://www.joplinglobe.com/news/local_news/storm-leaves-cemetery-chore/article_4e7460a2-e0cc-5b39-b03a-6d694ae2ecaf.html.

40. (cont.) Description of environment and outbuildings. Expand box as necessary, or add continuation pages.

The dwelling faces south and is located in the northwest portion of the Survey Area. It has a deep setback characterized by grassy fields. Mature trees and hedges surround the dwelling. A paved drive leads to the east edge of the dwelling. A picket fence encircles the dwelling. There are five outbuildings located north of the primary resource. They are not visible from the public right-of-way. The outbuilding immediately north of the house has a gable roof and a shed-roof addition. This building was constructed prior to 1961, but it is unclear if it was constructed within the proposed period of significance. The group of four outbuildings north of the first outbuilding have gable or flat roofs. They were constructed between 1961 and 1996. These outbuildings would be non-contributing resources on the property.

41. (cont.) Description of primary resource. Expand box as necessary, or add continuation pages.

This Colonial/Georgian Revival dwelling faces south and has a rectangular footprint. It has a stone foundation, brick cladding, and a side-gable roof with asphalt shingles. Brick dentils line the primary elevation. The dwelling is five bays wide. Lower one-story side-gable additions with wide-profile vinyl cladding contain the first and fifth bays. Paired six-over-six vinyl windows with false shutters occupy each of these bays. A pair each of six-over-six windows with brick lintels occupy the second and fourth bays. A pair of historic wood doors with multi-light glazing occupies the center bay. The entrance features historic multi-light wood sidelights and a historic three-light wood transom. A historic open porch with wood columns shelters the entrance. The porch foundation is not visible. A stepped brick chimney is located between the original dwelling block and the east addition.

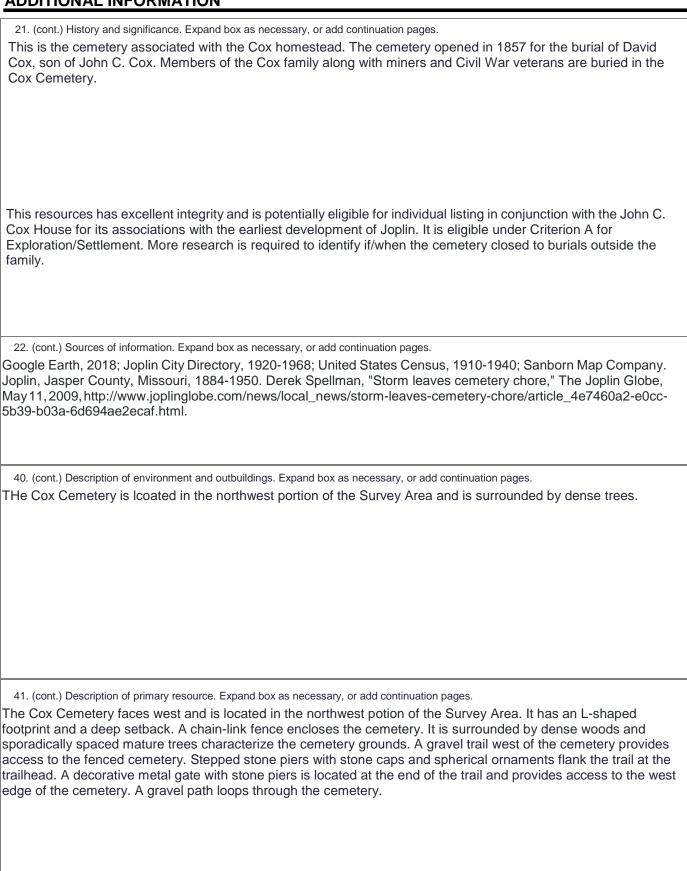








1. Survey number: JP-AS-006-268 2. Survey Name: East Town (Original Joplin			oplin) Historic Survey F	Phase 1		
3. County: JASPER		4. Address 615 B		Street (name): E. Per	simmon Street	
5. City: Joplin	Vicinity			7. Township/Ra T: R:		
8. Historic name (if known):			9. Present/othe	r name (if known):	-	
10. Ownership: ✓ Private	Public 11	a. Historic use (if known): Funerary/Cemetery			11b. Current use: Funerary/Cemetery	
HISTORICAL INFORM	ATION	· · · · · · · · · · · · · · · · · · ·			•	
12. Construction date: 1857		15. Architect:		18. Previously Cite survey nar	surveyed?	
13. Significant date/period 1857-1890		16. Builder/contractor: Cox, John C.			19. On National Register? individual district Cite nomination name in box 22 cont. (page 3)	
14. Area(s) of significance: Criterion A - Exploration/Settlement		17. Original or significant owner: Cox, John C.		✓ individually☐ district pote☐ not eligible	20. National Register eligible? ✓ individually eligible ☐ district potential ☐ C ☐ NC ☐ not eligible ☐ not determined	
21. History and significance on a		page.	22. Sources of ir	nformation on continua	ation page. ✓	
23. Category of property: ☐ building ✓ site ☐ structu	ure	30. Roof material: N/A		37. Windows: historic Pane arrangen	replacement	
24. Vernacular or property type Cemetery	:	31. Chimney placement: N/A	:	38 Acreage (ru Visible from pu	_	
25. Style:		32. Structural system: N/A		39. Changes (Addition(s)	describe in box 41 cont.): Date(s):	
26. Plan shape N/A		33. Exterior wall cladding N/A	g:	Altered Moved Other	Date(s): Date(s): Date(s):	
27. No. of stories: N/A		34. Foundation material N/A		Endangered by	y:	
28. No. of bays (1st floor):		35. Basement type: N/A		40. No. of outb cont.):	40. No. of outbuildings (describe in box 40 cont.):	
29. Roof type: N/A		36. Front porch type/plac N/A	cement:		scription of building features and ources on continuation page.	
OTHER						
42. Current owner/address:		43. Form prepared by (name and org.): Rosin Preservation, LLC Rachel Bar 1712 Holmes Kansas City, MO 64108 816-472-4950 rachelb@rosinpreservation.com			44. Survey date: 5/1/2018 45. Photographer: Brad Finch, f-stop Photography	
FOR SHPO USE						
Date entered in inventory:		Level of survey reconnaissance intensive		Additional rese	Additional research needed?	
National Register Status: listed in listed district Name: pending listing eligible (district)	ct eligible (indiv not eligible		Other:			
not determined						






















1. Survey number: JP-AS-006-269	2. Survey Name: East	t Town (Original Joplin)	Historic Survey F	Phase 1	
3. County: JASPER	4. Address 601	Stree	Street (name): E. Pool Street		
5. City: Joplin Vicinity		"	7. Township/Ra T: R:	=	
8. Historic name (if known):		9. Present/other nam	e (if known):		
10. Ownership: Private Public 1 HISTORICAL INFORMATION	1a. Historic use (if known): Domestic/Single Dwelling)	11b. Current u Domestic/Si	se: ingle Dwelling	
12. Construction date:	15. Architect:		18. Previously	surveyed?	
2009	10. Alonitoot.			me in box 22 cont. (page 3)	
13. Significant date/period	16. Builder/contractor:		19. On National individual Cite nomination	al Register? district n name in box 22 cont. (page 3)	
14. Area(s) of significance:	Area(s) of significance: 17. Original or significant own		20. National Register eligible? ☐ individually eligible ☐ district potential ☐ C ☐ NC ☑ not eligible ☐ not determined		
21. History and significance on continuation	page.	22. Sources of informa	ation on continua	ation page. 🗸	
ARCHITECTURAL INFORMATION					
23. Category of property: ✓ building ☐ site ☐ structure ☐ objections.	30. Roof material: Asphalt		37. Windows: historic Pane arranger	replacement	
24. Vernacular or property type: Bungalow/Bungaloid	31. Chimney placemer N/A	nt:	38 Acreage (ru		
25. Style:	32. Structural system: Frame		39. Changes (describe in box 41 cont.): Addition(s) Date(s): Altered Date(s):		
26. Plan shape Rectangular	Vinyl	,		Date(s): Date(s):	
27. No. of stories:	34. Foundation materia Concrete	al 	Endangered b	y:	
28. No. of bays (1st floor):	35. Basement type: Unknown			ouildings (describe in box 40	
29. Roof type: Front-gabled	36. Front porch type/pl Recessed, full-width	acement:		scription of building features and ources on continuation page.	
OTHER				1	
42. Current owner/address:	Rosin Preservation, LL 1712 Holmes	43. Form prepared by (name and org.): Rosin Preservation, LLC Rachel Barr 1712 Holmes Kansas City, MO 64108		44. Survey date:5/1/201845. Photographer:Brad Finch, f-stop Photography	
FOR SHPO USE	816-472-4950 rachelb	@rosinpreservation.com	1	Drag r mon, r otop r notograph.	
Date entered in inventory:	Level of survey	intensive		earch needed?	
National Register Status:	1	Other:			
Name:					
pending listing eligible (ind eligible (district) not eligible not determined	ividually)				

21. (cont.) History and significance. Expand box as necessary, or add continuation pages. This resource was constructed in 2009.
This resource is less than fifty years of age and it does not exhibit exception significance necessary to merit individual listing the National Register. It is not eligible.
22. (cont.) Sources of information. Expand box as necessary, or add continuation pages. Google Earth, 2018; Joplin City Directory, 1920-1968; United States Census, 1910-1940; Sanborn Map Company. Joplin, Jasper County, Missouri, 1884-1950.
40. (cont.) Description of environment and outbuildings. Expand box as necessary, or add continuation pages. The dwelling faces south and is in the northwest portion of the Survey Area. A concrete sidewalk abuts the south edge of the property and an ornamental lawn characterizes the landscaping. No outbuildings were observed.
44 (cont.) Description of military resources Funded by the second continue time at the
41. (cont.) Description of primary resource. Expand box as necessary, or add continuation pages. This bungaloid dwelling faces south and has a rectangular footprint. It has a concrete foundation, vinyl cladding, and a front-gable roof with asphalt shingles. It is three bays wide and three bays deep. Paired six-over-six vinyl windows occupy the east and west bays while a fiberglass door occupies the center bay. A full-width open porch shelters the bays. A secondary entrance is located in the center bay of the west elevation.
S. S



1. Survey number: JP-AS-006-270 2. Survey Name: E			Town (Original Jo	plin) Historic Survey F	Phase 1	
3. County: JASPER		4. Address 602 Street (name): E. Poo		ol Street		
5. City: Joplin	Vicinity			7. Township/Ra T: R:	inge/Section: S:	
8. Historic name (if known):			9. Present/other	name (if known):	- -	
10. Ownership:	Public 11	i. Historic use (if known): Domestic/Single Dwelling			11b. Current use: Domestic/Single Dwelling	
HISTORICAL INFORM	IATION	•		1	· · · · ·	
12. Construction date: 2007		15. Architect:		18. Previously Cite survey na	surveyed?	
13. Significant date/period		16. Builder/contractor:		individual	19. On National Register? individual district Cite nomination name in box 22 cont. (page 3)	
14. Area(s) of significance:			17. Original or significant owner:		20. National Register eligible? individually eligible idistrict potential idia C NC ✓ not eligible inot determined	
21. History and significance on	·	page.	22. Sources of in	formation on continua	ition page. 🗹	
ARCHITECTURAL INFORMAT	ION					
23. Category of property: ✓ building ☐ site ☐ structure ☐ object		Aspirali		37. Windows: ✓ historic Pane arrangen		
24. Vernacular or property type Bungalow/Bungaloid	ə :	31. Chimney placement: N/A	:	38 Acreage (ru		
25. Style: 32. Structural system: Frame			39. Changes (Addition(s) Altered	describe in box 41 cont.): Date(s):		
26. Plan shape Rectangular		33. Exterior wall cladding Vinyl	,		Date(s): Date(s): Date(s):	
27. No. of stories:		34. Foundation material Concrete			y:	
28. No. of bays (1st floor):		35. Basement type: Unknown		40. No. of outb cont.):	40. No. of outbuildings (describe in box 40 cont.):	
29. Roof type: Front-gabled		36. Front porch type/plac Veranda, full-width	cement:		scription of building features and ources on continuation page.	
OTHER						
42. Current owner/address:		43. Form prepared by (name and org.): Rosin Preservation, LLC Rachel Bar 1712 Holmes Kansas City, MO 64108 816-472-4950 rachelb@rosinpreservation.com			44. Survey date: 5/1/2018 45. Photographer: Brad Finch, f-stop Photography	
FOR SHPO USE						
Date entered in inventory:		Level of survey		Additional rese	Additional research needed?	
National Register Status: listed in listed distriction. Name:	ict	,	Other:	· ·		
pending listing eligible (district) not determined	eligible (indiv	ridually)				

21. (cont.) History and significance. Expand box as necessary, or add continuation pages. This resource was constructed in 2007.
This resource is less than fifty years of age and it does not exhibit exception significance necessary to merit individual listing the National Register. It is not eligible.
22. (cont.) Sources of information. Expand box as necessary, or add continuation pages. Google Earth, 2018; Joplin City Directory, 1920-1968; United States Census, 1910-1940; Sanborn Map Company. Joplin, Jasper County, Missouri, 1884-1950.
40. (cont.) Description of environment and outbuildings. Expand box as necessary, or add continuation pages. The dwelling faces north and is in the northwest portion of the Survey Area. An ornamental lawn with deciduous trees and shrubs characterizes the landscaping. A non-historic gambrel-roof shed with vinyl siding and a carport with a wood frame, metal siding, and a metal roof stand at the rear of the lot. These resources are less than fifty years of age and are not eligible.
41. (cont.) Description of primary resource. Expand box as necessary, or add continuation pages. This bungaloid dwelling faces north and has a rectangular footprint. It has a concrete foundation, vinyl cladding, and a front-gable roof with asphalt shingles. It is three bays wide and three bays deep. Paired multi-over-multi vinyl windows occupy the east and west bays while a wood door with glazing occupies the center bay. A full-width open porch shelters the bays. A secondary entrance is located in the center bay of the west elevation







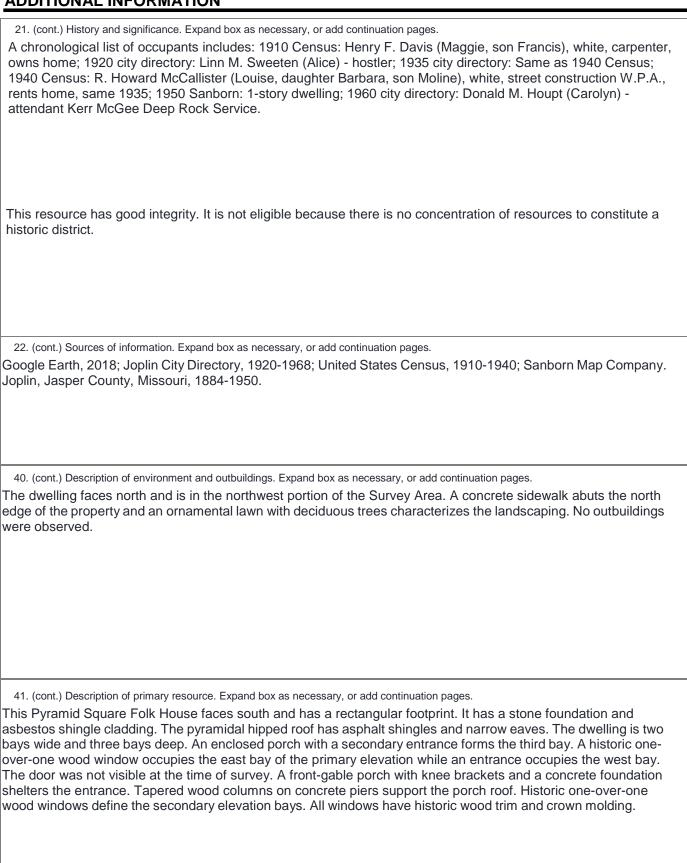
1. Survey number: JP-AS-006-271	2. Survey Name: East	t Town (Original Joplin)	Historic Survey I	Phase 1	
3. County: JASPER	4. Address 605	Stree	Street (name): E. Pool Street		
5. City: Joplin Vicinity		<u> </u>	7. Township/Ra T: R:	-	
8. Historic name (if known):		9. Present/other nam	e (if known):		
10. Ownership: ✓ Private □ Public □ HISTORICAL INFORMATION	1a. Historic use (if known): Domestic/Single Dwelling		11b. Current u Domestic/Si	ise: ingle Dwelling	
12. Construction date:	15. Architect:		18. Previously	surveyed?	
1910	10.740/111001.			me in box 22 cont. (page 3)	
13. Significant date/period	16. Builder/contractor:		19. On National individual Cite nomination	al Register? district n name in box 22 cont. (page 3)	
14. Area(s) of significance:	f significance: 17. Original or significant owner:		20. National Register eligible? individually eligible district potential not eligible not determined		
21. History and significance on continuation	page.	22. Sources of informa	ation on continua	ation page. 🗸	
ARCHITECTURAL INFORMATION					
23. Category of property: ✓ building ☐ site ☐ structure ☐ objections.			37. Windows: ✓ historic replacement Pane arrangement 2/2 wood sash		
24. Vernacular or property type: Shotgun	31. Chimney placemer N/A	nt:	38 Acreage (ru		
25. Style:	32. Structural system: Frame		39. Changes (describe in box 41 cont.): Addition(s) Date(s): Altered Date(s):		
26. Plan shape Rectangular	Wood			Date(s): Date(s): Date(s):	
27. No. of stories:	34. Foundation materia Stone	al	Endangered b	y:	
28. No. of bays (1st floor):	35. Basement type: Unknown		40. No. of outboont.):	ouildings (describe in box 40	
29. Roof type: Pyramidal	36. Front porch type/pl Veranda, partial-widt			scription of building features and cources on continuation page.	
OTHER					
42. Current owner/address:	Rosin Preservation, LL 1712 Holmes Kansas City, MO 6410	43. Form prepared by (name and org.): Rosin Preservation, LLC Rachel Barr 1712 Holmes Kansas City, MO 64108 816-472-4950 rachelb@rosinpreservation.com		44. Survey date: 5/1/2018 45. Photographer: Brad Finch, f-stop Photography	
FOR SHPO USE	010 472 4330 Tachela	© TOSINPICOCIVATION.COM	'		
Date entered in inventory:	Level of survey reconnaissance	intensive		earch needed?	
National Register Status:	,	Other:			
Name:					
☐ pending listing ☐ eligible (ind ☐ eligible (district) ☐ not eligible ☐ not determined	ividually)				

ADDITIONAL INI ORMATION
21. (cont.) History and significance. Expand box as necessary, or add continuation pages. A chronological list of occupants includes: 1910 Census: Jack S. Snyder (Rosa), white, machinist at zinc mine, rents; 1920 city directory: vacant; 1935 city directory: Same as 1940 Census; 1940 Census: Wiley P. Towles, divorced, white, unemployed 104 weeks, rents home, same 1935; Ruby Maude Arnold, widowed, white, seamstress W.P.A., rents home, rural Tulsa County 1935; 1950 Sanborn: 1-story dwelling; 1960 city directory: vacant.
This resource has excellent integrity. It may not have the level of significance required of individual listing. It is not eligible because there is no concentration of resources to constitute a historic district.
22. (cont.) Sources of information. Expand box as necessary, or add continuation pages. Google Earth, 2018; Joplin City Directory, 1920-1968; United States Census, 1910-1940; Sanborn Map Company. Joplin, Jasper County, Missouri, 1884-1950.
40. (cont.) Description of environment and outbuildings. Expand box as necessary, or add continuation pages. The dwelling faces south and is in the northwest portion of the Survey Area. A concrete sidewalk abuts the south edge of the property and a concrete retaining wall abuts the sidewalk. Concrete stairs lead to the front porch. An ornamental lawn characterizes the landscaping. No outbuildings were observed.
41. (cont.) Description of primary resource. Expand box as necessary, or add continuation pages. This Shotgun dwelling faces south and has a rectangular footprint. It has a stone foundation, wood clapboard cladding, and a front-gable roof with rolled asphalt. A shed-roof addition at the north elevation has wide-profile metal cladding. The dwelling is two bays wide and four bays deep. The rear addition forms the fourth bay. A historic wood door occupies the east bay of the primary elevation while a historic two-over-two wood window occupies the west bay. Matching windows define the secondary elevation bays. All windows have modest crown molding. An open porch spans the primary elevation. It has a shed roof and wood floor supported by brick piers. Wood posts support the porch roof.





1. Survey number: JP-AS-006-272	2. Survey Name: Eas	t Town (Original Joplin)	Historic Survey I	Phase 1	
3. County: JASPER	4. Address 606	Stree	Street (name): E. Pool Street		
5. City: Joplin Vicinity		<u> </u>	7. Township/Ra T: R:	-	
8. Historic name (if known):		9. Present/other nam	e (if known):		
10. Ownership: Private Public Public	1a. Historic use (if known): Domestic/Single Dwelling		11b. Current u Domestic/Si	se: ingle Dwelling	
12. Construction date:	15. Architect:		18. Previously	surveyed?	
1910	13. Alcintoot.			ime in box 22 cont. (page 3)	
13. Significant date/period	16. Builder/contractor:		19. On National individual Cite nomination	al Register? district n name in box 22 cont. (page 3)	
14. Area(s) of significance:	Area(s) of significance: 17. Original or significant		20. National Register eligible? ☐ individually eligible ☐ district potential ☐ C ☐ ✓ not eligible ☐ not determined		
21. History and significance on continuation	page.	22. Sources of informa	ation on continua	ation page. 🗸	
ARCHITECTURAL INFORMATION					
23. Category of property: ✓ building ☐ site ☐ structure ☐ objections.	30. Roof material: Asphalt	Asphalt		37. Windows: ✓ historic replacement Pane arrangement 1/1 wood sash	
24. Vernacular or property type: Pyramid Square			38 Acreage (rural) Visible from public road? ✓		
25. Style:	32. Structural system: Frame	rame		39. Changes (describe in box 41 cont.): Addition(s) Date(s): Altered Date(s): c.1945	
26. Plan shape Rectangular	Asbestos			Date(s): Date(s):	
27. No. of stories:	34. Foundation materia Stone	al 	Endangered b	y:	
28. No. of bays (1st floor):	35. Basement type: Unknown		40. No. of outboont.):	ouildings (describe in box 40	
29. Roof type: Front-gabled	36. Front porch type/pl Veranda, full-width	lacement:		scription of building features and sources on continuation page.	
OTHER				1	
42. Current owner/address:		43. Form prepared by (name and org.): Rosin Preservation, LLC Rachel Barre 1712 Holmes		44. Survey date: 5/1/2018	
	Kansas City, MO 6410 816-472-4950 rachelb	08 @rosinpreservation.com	ı	45. Photographer: Brad Finch, f-stop Photography	
FOR SHPO USE					
Date entered in inventory:	Level of survey ☐ reconnaissance ☐ intensive ☐ yes ☐ no				
National Register Status:		Other:			
Name:					
☐ pending listing ☐ eligible (inc ☐ eligible (district) ☐ not eligible ☐ not determined	lividually)				

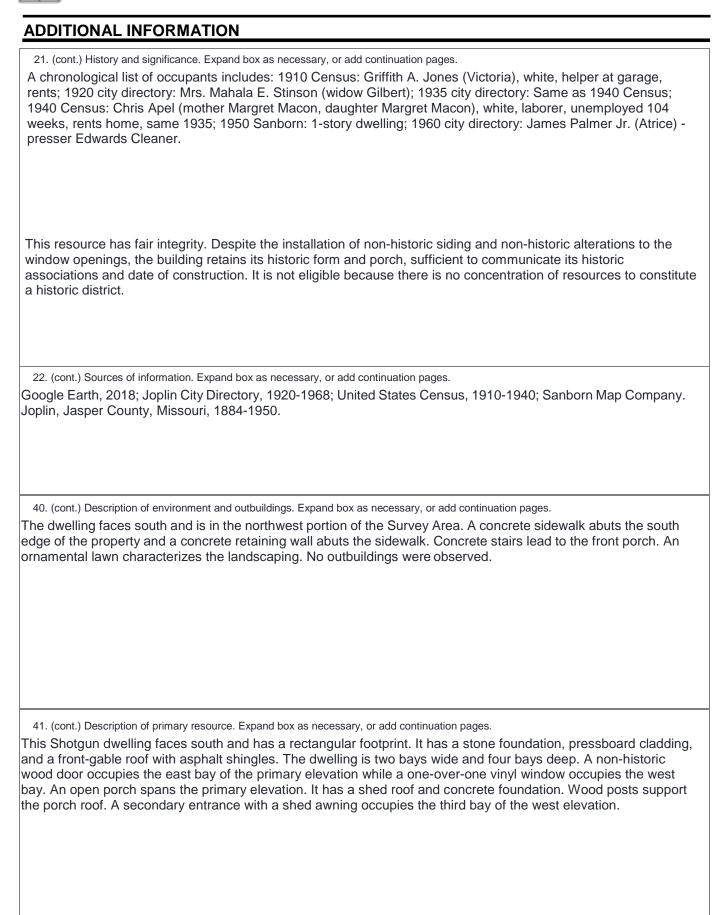








1. Survey number: JP-AS-006-27	. Survey number: JP-AS-006-273 2. Survey Name: East Town (Original Joplin) Historic Survey Phase 1			Phase 1		
3. County: JASPER		4. Address 607	ddress 607 Street (name): E. Pool Street		ol Street	
5. City: Joplin	Vicinity			7. Township/Ra	=	
8. Historic name (if known):			9. Present/other nan	ne (if known):	-	
10. Ownership: Private P	ublic 11	a. Historic use (if known): Domestic/Single Dwelling	,		11b. Current use: Domestic/Single Dwelling	
HISTORICAL INFORMA	TION			1		
12. Construction date:		15. Architect:		18. Previously Cite survey na	surveyed? me in box 22 cont. (page 3)	
13. Significant date/period		16. Builder/contractor:		19. On National Register? individual district Cite nomination name in box 22 cont. (page 3)		
14. Area(s) of significance:		17. Original or significant owner: 20. National Register e individually eligible district potential ✓ not eligible		r eligible ential C NC		
21. History and significance on co	ntinuation p	page.	22. Sources of inform	ation on continua	ation page.	
ARCHITECTURAL INFORMATIO	N					
23. Category of property: ✓ building ☐ site ☐ structure ☐ object				37. Windows: ☐ historic		
24. Vernacular or property type: 31. Chimney placement: N/A		t:	38 Acreage (rural) Visible from public road? ✓			
25. Style: 32. Structu Frame		32. Structural system: Frame		39. Changes (describe in box 41 cont.): Addition(s) Date(s): Altered Date(s): Unknown		
26. Plan shape Rectangular		33. Exterior wall cladding: Hardboard		Moved Date(s): Other Date(s):		
27. No. of stories:		34. Foundation material Stone	l	Endangered b	y:	
28. No. of bays (1st floor): 5		35. Basement type: Unknown		40. No. of outle cont.):	ouildings (describe in box 40	
29. Roof type: Cross-gabled		36. Front porch type/pla Recessed, partial-wid			scription of building features and sources on continuation page.	
OTHER					T	
		43. Form prepared by (name and org.): Rosin Preservation, LLC Rachel Barr 1712 Holmes Kansas City, MO 64108 816-472-4950 rachelb@rosinpreservation.com		45. Photographer: Brad Finch, f-stop Photograph		
FOR SHPO USE						
Date entered in inventory:		Level of survey reconnaissance intensive Additional research needed yes no				
National Register Status:			Other:	, ,		
Name:						
	igible (indiv ot eligible	ridually)				







2. Survey Name: East 1	Town (Original Joplin) Historic Survey Phase 1			
4. Address _{V44} - 600 bloc	:k	Street (name): E. Pool Street		
	·	7. Township/Ra T: R:	nge/Section: S:	
	9. Present/other		<u> </u>	
1a. Historic use (if known): Domestic/Single Dwelling		11b. Current us Vacant/Not i		
15. Architect:		18. Previously Cite survey nar	surveyed?	
		al Register? district n name in box 22 cont. (page 3)		
17. Original or significan	individually eligible district potential		eligible	
page.	22. Sources of in	formation on continua	tion page. 🗹	
30. Roof material: N/A		37. Windows: historic replacement Pane arrangement N/A		
31. Chimney placement: N/A	:	38 Acreage (ru Visible from pu		
32. Structural system: N/A	39. Changes (describe in box 41 co Addition(s) Date(s):			
33. Exterior wall cladding N/A	N/A		Date(s): Date(s):	
34. Foundation material N/A	Endangered by:		<i>/</i> :	
35. Basement type: N/A	40. No. of outbuildings (describe in b cont.):		uildings (describe in box 40	
36. Front porch type/plac N/A	cement:	tement: 41. Further description of building feat associated resources on continuation		
Rosin Preservation, LLC 1712 Holmes Kansas City, MO 64108	LC Rachel Barnhart 5/1/2018 45. Photographer: Brad Finch, f-stop		,	
Level of survey Additional research neede		arch needed?		
	Other:	1 2		
	4. Address V44 - 600 block 1a. Historic use (if known): Domestic/Single Dwelling 15. Architect: 16. Builder/contractor: 17. Original or significant significan	4. Address V44 - 600 block 9. Present/other 1a. Historic use (if known): Domestic/Single Dwelling 15. Architect: 16. Builder/contractor: 17. Original or significant owner: 22. Sources of in 30. Roof material: N/A 31. Chimney placement: N/A 32. Structural system: N/A 33. Exterior wall cladding: N/A 34. Foundation material N/A 35. Basement type: N/A 36. Front porch type/placement: N/A 43. Form prepared by (name and org.): Rosin Preservation, LLC Rache 1712 Holmes Kansas City, MO 64108 816-472-4950 rachelb@rosinpreservatior Level of survey □ reconnaissance □ intensive Other:	4. Address y44 - 600 block Trans Trans	

21. (cont.) History and significance. Expand box as necessary, or add continuation pages. The resources historically constructed on this lot were demolished c.2005. It remains vacant.
This resource has poor integrity due to the demolition of buildings previously constructed on the lot. It is not eligible or would not contribute to a potential historic district.
22. (cont.) Sources of information. Expand box as necessary, or add continuation pages. Google Earth, 2018; Joplin City Directory, 1920-1968; United States Census, 1910-1940; Sanborn Map Company. Joplin, Jasper County, Missouri, 1884-1950.
40. (cont.) Description of environment and outbuildings. Expand box as necessary, or add continuation pages.
The lot faces south and is in the northwest portion of the Survey Area. A concrete sidewalk abuts the north edge of the property and an ornamental lawn with deciduous trees characterizes the landscaping.
41. (cont.) Description of primary resource. Expand box as necessary, or add continuation pages. This grassy lot is vacant. A concrete retaining wall with concrete steps lines the south edge of the lot.



1. Survey number: JP-AS-006-275	2. Survey Name: East	urvey Name: East Town (Original Joplin) Historic Survey Phase 1			
3. County: JASPER	4. Address 610	Stre	Street (name): E. Pool Street		
5. City: Joplin Vicinity		,	7. Township/Range/Section: T: R: S:		
8. Historic name (if known):		9. Present/other na		<u> </u>	
10. Ownership:	1a. Historic use (if known): Domestic/Single Dwelling		11b. Current u Domestic/Si	se: ingle Dwelling	
HISTORICAL INFORMATION	<u> </u>			<u> </u>	
12. Construction date: 2011	15. Architect:		18. Previously Cite survey na	surveyed?	
13. Significant date/period	16. Builder/contractor:		19. On National individual Cite nomination	al Register? district n name in box 22 cont. (page 3)	
14. Area(s) of significance:	17. Original or significar	17. Original or significant owner: 20. National Register eligible individually eligible district potential ✓ not eligible		eligible C NC	
21. History and significance on continuation	page.	22. Sources of inforr	nation on continua	ation page. 🗸	
ARCHITECTURAL INFORMATION					
23. Category of property: ✓ building ☐ site ☐ structure ☐ objections.	30. Roof material: Asphalt		37. Windows: ✓ historic Pane arranger	replacement	
24. Vernacular or property type: Minimal Traditional	31. Chimney placement N/A	cement: 38 Acreage (rural) Visible from public road? ✓			
25. Style: Minimal Traditional	32. Structural system: Frame		39. Changes (describe in box 41 cor Addition(s) Date(s): Altered Date(s): Unknow		
26. Plan shape L-shaped	Vinyl	,		Date(s): Unknown Date(s): Date(s):	
27. No. of stories:	34. Foundation material Concrete	l	Endangered b	y:	
28. No. of bays (1st floor): 5	35. Basement type: Unknown		40. No. of outb	ouildings (describe in box 40	
29. Roof type: Cross-gabled	36. Front porch type/pla Recessed, partial-wide				
42. Current owner/address:	43. Form prepared by (name and org.):		44. Survey date:	
	Rosin Preservation, LLC	Rosin Preservation, LLC Rachel Barr		5/1/2018	
	Kansas City, MO 64108		45. Photographer: Brad Finch, f-stop Photography		
FOR SHPO USE					
Date entered in inventory:	Level of survey Additional research reconnaissance intensive ves no		earch needed?		
National Register Status: listed in listed district Name: pending listing eligible (ind eligible (district) not eligible	tional Register Status: listed in listed district me: pending listing eligible (individually)				

21. (cont.) History and significance. Expand box as necessary, or add continuation pages.
This resource was constructed in 2011.
This resource was constructed in 2011.
This resource is less than fifty years of age and it does not exhibit exception significance necessary to merit
individual listing the National Register. It is not eligible.
marvada noting the reational register. It is not engine.
22. (cont.) Sources of information. Expand box as necessary, or add continuation pages.
Google Earth, 2018; Joplin City Directory, 1920-1968; United States Census, 1910-1940; Sanborn Map Company.
Joplin, Jasper County, Missouri, 1884-1950.
40. (cont.) Description of environment and outbuildings. Expand box as necessary, or add continuation pages.
The dwelling faces north and is in the northwest portion of the Survey Area. A concrete sidewalk abuts the north
The dwelling faces north and is in the northwest portion of the Survey Area. A concrete sidewalk abuts the north edge of the property and a large ornamental lawn with deciduous trees characterizes the landscaping. No
The dwelling faces north and is in the northwest portion of the Survey Area. A concrete sidewalk abuts the north
The dwelling faces north and is in the northwest portion of the Survey Area. A concrete sidewalk abuts the north edge of the property and a large ornamental lawn with deciduous trees characterizes the landscaping. No
The dwelling faces north and is in the northwest portion of the Survey Area. A concrete sidewalk abuts the north edge of the property and a large ornamental lawn with deciduous trees characterizes the landscaping. No
The dwelling faces north and is in the northwest portion of the Survey Area. A concrete sidewalk abuts the north edge of the property and a large ornamental lawn with deciduous trees characterizes the landscaping. No
The dwelling faces north and is in the northwest portion of the Survey Area. A concrete sidewalk abuts the north edge of the property and a large ornamental lawn with deciduous trees characterizes the landscaping. No
The dwelling faces north and is in the northwest portion of the Survey Area. A concrete sidewalk abuts the north edge of the property and a large ornamental lawn with deciduous trees characterizes the landscaping. No
The dwelling faces north and is in the northwest portion of the Survey Area. A concrete sidewalk abuts the north edge of the property and a large ornamental lawn with deciduous trees characterizes the landscaping. No
The dwelling faces north and is in the northwest portion of the Survey Area. A concrete sidewalk abuts the north edge of the property and a large ornamental lawn with deciduous trees characterizes the landscaping. No
The dwelling faces north and is in the northwest portion of the Survey Area. A concrete sidewalk abuts the north edge of the property and a large ornamental lawn with deciduous trees characterizes the landscaping. No
The dwelling faces north and is in the northwest portion of the Survey Area. A concrete sidewalk abuts the north edge of the property and a large ornamental lawn with deciduous trees characterizes the landscaping. No
The dwelling faces north and is in the northwest portion of the Survey Area. A concrete sidewalk abuts the north edge of the property and a large ornamental lawn with deciduous trees characterizes the landscaping. No
The dwelling faces north and is in the northwest portion of the Survey Area. A concrete sidewalk abuts the north edge of the property and a large ornamental lawn with deciduous trees characterizes the landscaping. No
The dwelling faces north and is in the northwest portion of the Survey Area. A concrete sidewalk abuts the north edge of the property and a large ornamental lawn with deciduous trees characterizes the landscaping. No
The dwelling faces north and is in the northwest portion of the Survey Area. A concrete sidewalk abuts the north edge of the property and a large ornamental lawn with deciduous trees characterizes the landscaping. No
The dwelling faces north and is in the northwest portion of the Survey Area. A concrete sidewalk abuts the north edge of the property and a large ornamental lawn with deciduous trees characterizes the landscaping. No
The dwelling faces north and is in the northwest portion of the Survey Area. A concrete sidewalk abuts the north edge of the property and a large ornamental lawn with deciduous trees characterizes the landscaping. No outbuildings were observed. 41. (cont.) Description of primary resource. Expand box as necessary, or add continuation pages.
The dwelling faces north and is in the northwest portion of the Survey Area. A concrete sidewalk abuts the north edge of the property and a large ornamental lawn with deciduous trees characterizes the landscaping. No outbuildings were observed. 41. (cont.) Description of primary resource. Expand box as necessary, or add continuation pages. This dwelling faces north and has an L-shaped footprint. It has a concrete foundation, vinyl cladding, and asphalt
The dwelling faces north and is in the northwest portion of the Survey Area. A concrete sidewalk abuts the north edge of the property and a large ornamental lawn with deciduous trees characterizes the landscaping. No outbuildings were observed. 41. (cont.) Description of primary resource. Expand box as necessary, or add continuation pages. This dwelling faces north and has an L-shaped footprint. It has a concrete foundation, vinyl cladding, and asphalt shingle roof. The dwelling is five asymmetrical bays wide and three bays deep. The west three bays recede,
The dwelling faces north and is in the northwest portion of the Survey Area. A concrete sidewalk abuts the north edge of the property and a large ornamental lawn with deciduous trees characterizes the landscaping. No outbuildings were observed. 41. (cont.) Description of primary resource. Expand box as necessary, or add continuation pages. This dwelling faces north and has an L-shaped footprint. It has a concrete foundation, vinyl cladding, and asphalt shingle roof. The dwelling is five asymmetrical bays wide and three bays deep. The west three bays recede,
The dwelling faces north and is in the northwest portion of the Survey Area. A concrete sidewalk abuts the north edge of the property and a large ornamental lawn with deciduous trees characterizes the landscaping. No outbuildings were observed. 41. (cont.) Description of primary resource. Expand box as necessary, or add continuation pages. This dwelling faces north and has an L-shaped footprint. It has a concrete foundation, vinyl cladding, and asphalt shingle roof. The dwelling is five asymmetrical bays wide and three bays deep. The west three bays recede, creating a partial-width open porch. A fiberglass door occupies the center bay while six-over-six vinyl windows
The dwelling faces north and is in the northwest portion of the Survey Area. A concrete sidewalk abuts the north edge of the property and a large ornamental lawn with deciduous trees characterizes the landscaping. No outbuildings were observed. 41. (cont.) Description of primary resource. Expand box as necessary, or add continuation pages. This dwelling faces north and has an L-shaped footprint. It has a concrete foundation, vinyl cladding, and asphalt shingle roof. The dwelling is five asymmetrical bays wide and three bays deep. The west three bays recede,
The dwelling faces north and is in the northwest portion of the Survey Area. A concrete sidewalk abuts the north edge of the property and a large ornamental lawn with deciduous trees characterizes the landscaping. No outbuildings were observed. 41. (cont.) Description of primary resource. Expand box as necessary, or add continuation pages. This dwelling faces north and has an L-shaped footprint. It has a concrete foundation, vinyl cladding, and asphalt shingle roof. The dwelling is five asymmetrical bays wide and three bays deep. The west three bays recede, creating a partial-width open porch. A fiberglass door occupies the center bay while six-over-six vinyl windows
The dwelling faces north and is in the northwest portion of the Survey Area. A concrete sidewalk abuts the north edge of the property and a large ornamental lawn with deciduous trees characterizes the landscaping. No outbuildings were observed. 41. (cont.) Description of primary resource. Expand box as necessary, or add continuation pages. This dwelling faces north and has an L-shaped footprint. It has a concrete foundation, vinyl cladding, and asphalt shingle roof. The dwelling is five asymmetrical bays wide and three bays deep. The west three bays recede, creating a partial-width open porch. A fiberglass door occupies the center bay while six-over-six vinyl windows
The dwelling faces north and is in the northwest portion of the Survey Area. A concrete sidewalk abuts the north edge of the property and a large ornamental lawn with deciduous trees characterizes the landscaping. No outbuildings were observed. 41. (cont.) Description of primary resource. Expand box as necessary, or add continuation pages. This dwelling faces north and has an L-shaped footprint. It has a concrete foundation, vinyl cladding, and asphalt shingle roof. The dwelling is five asymmetrical bays wide and three bays deep. The west three bays recede, creating a partial-width open porch. A fiberglass door occupies the center bay while six-over-six vinyl windows
The dwelling faces north and is in the northwest portion of the Survey Area. A concrete sidewalk abuts the north edge of the property and a large ornamental lawn with deciduous trees characterizes the landscaping. No outbuildings were observed. 41. (cont.) Description of primary resource. Expand box as necessary, or add continuation pages. This dwelling faces north and has an L-shaped footprint. It has a concrete foundation, vinyl cladding, and asphalt shingle roof. The dwelling is five asymmetrical bays wide and three bays deep. The west three bays recede, creating a partial-width open porch. A fiberglass door occupies the center bay while six-over-six vinyl windows
The dwelling faces north and is in the northwest portion of the Survey Area. A concrete sidewalk abuts the north edge of the property and a large ornamental lawn with deciduous trees characterizes the landscaping. No outbuildings were observed. 41. (cont.) Description of primary resource. Expand box as necessary, or add continuation pages. This dwelling faces north and has an L-shaped footprint. It has a concrete foundation, vinyl cladding, and asphalt shingle roof. The dwelling is five asymmetrical bays wide and three bays deep. The west three bays recede, creating a partial-width open porch. A fiberglass door occupies the center bay while six-over-six vinyl windows
The dwelling faces north and is in the northwest portion of the Survey Area. A concrete sidewalk abuts the north edge of the property and a large ornamental lawn with deciduous trees characterizes the landscaping. No outbuildings were observed. 41. (cont.) Description of primary resource. Expand box as necessary, or add continuation pages. This dwelling faces north and has an L-shaped footprint. It has a concrete foundation, vinyl cladding, and asphalt shingle roof. The dwelling is five asymmetrical bays wide and three bays deep. The west three bays recede, creating a partial-width open porch. A fiberglass door occupies the center bay while six-over-six vinyl windows
The dwelling faces north and is in the northwest portion of the Survey Area. A concrete sidewalk abuts the north edge of the property and a large ornamental lawn with deciduous trees characterizes the landscaping. No outbuildings were observed. 41. (cont.) Description of primary resource. Expand box as necessary, or add continuation pages. This dwelling faces north and has an L-shaped footprint. It has a concrete foundation, vinyl cladding, and asphalt shingle roof. The dwelling is five asymmetrical bays wide and three bays deep. The west three bays recede, creating a partial-width open porch. A fiberglass door occupies the center bay while six-over-six vinyl windows
The dwelling faces north and is in the northwest portion of the Survey Area. A concrete sidewalk abuts the north edge of the property and a large ornamental lawn with deciduous trees characterizes the landscaping. No outbuildings were observed. 41. (cont.) Description of primary resource. Expand box as necessary, or add continuation pages. This dwelling faces north and has an L-shaped footprint. It has a concrete foundation, vinyl cladding, and asphalt shingle roof. The dwelling is five asymmetrical bays wide and three bays deep. The west three bays recede, creating a partial-width open porch. A fiberglass door occupies the center bay while six-over-six vinyl windows
The dwelling faces north and is in the northwest portion of the Survey Area. A concrete sidewalk abuts the north edge of the property and a large ornamental lawn with deciduous trees characterizes the landscaping. No outbuildings were observed. 41. (cont.) Description of primary resource. Expand box as necessary, or add continuation pages. This dwelling faces north and has an L-shaped footprint. It has a concrete foundation, vinyl cladding, and asphalt shingle roof. The dwelling is five asymmetrical bays wide and three bays deep. The west three bays recede, creating a partial-width open porch. A fiberglass door occupies the center bay while six-over-six vinyl windows



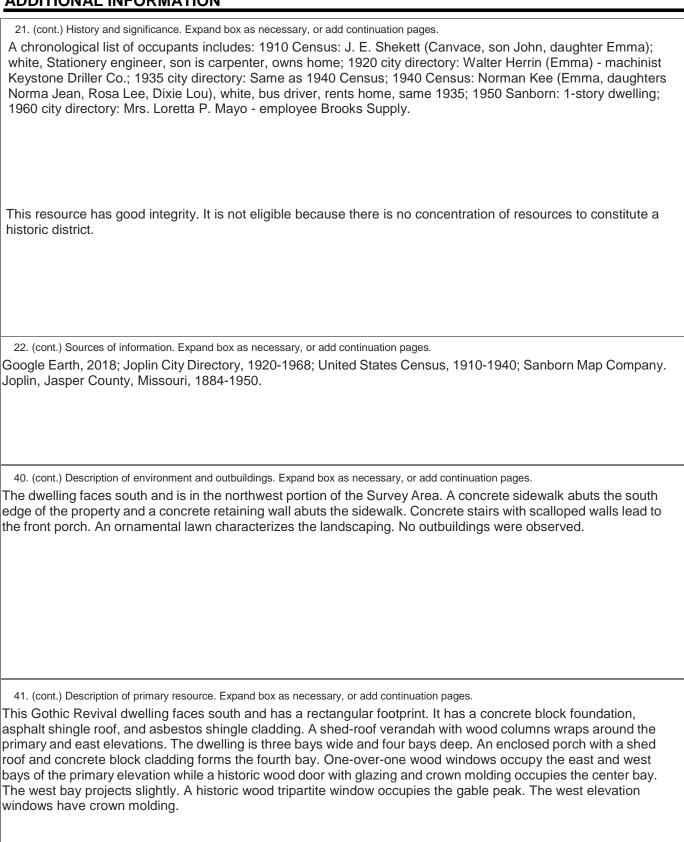


1. Survey number: JP-AS-006	-276	2. Survey Name: East	: East Town (Original Joplin) Historic Survey Phase 1			
3. County: JASPER		4. Address 706		Street (name): E. Pool Street		
5. City: Joplin	Vicinity			7. Township/Ra T: R:	=	
8. Historic name (if known):			9. Present/othe	r name (if known):	<u> </u>	
10. Ownership: ✓ Private	Public 11	a. Historic use (if known): Domestic/Single Dwelling		11b. Current u		
HISTORICAL INFORM	IATION					
12. Construction date: 2008		15. Architect:		18. Previously Cite survey na	surveyed?	
13. Significant date/period		16. Builder/contractor:		19. On Nationa individual Cite nominatio	al Register? ☐ district In name in box 22 cont. (page 3)	
14. Area(s) of significance:		17. Original or significar	17. Original or significant owner: 20. National Register eligible individually eligible district potential ✓ not eligible not eligible		eligible C NC	
21. History and significance on	continuation p	page.	22. Sources of ir	nformation on continua	ation page. 🗸	
ARCHITECTURAL INFORMAT	ΓΙΟΝ					
23. Category of property: ☐ building ✓ site ☐ struct	ture 🗌 objec	30. Roof material: t N/A		37. Windows: historic Pane arrangen	replacement	
24. Vernacular or property type Vacant Lot	э:	31. Chimney placement: N/A 38 Acreage (rural) Visible from public road				
25. Style:		32. Structural system: N/A	Addition(s) Date(s):		Date(s):	
26. Plan shape N/A		N/A			Date(s): Date(s): Date(s):	
27. No. of stories: N/A		34. Foundation material N/A		Endangered by	y:	
28. No. of bays (1st floor):		35. Basement type: N/A	40. No. of outbuildings (describe in cont.):		ouildings (describe in box 40	
29. Roof type: N/A OTHER		36. Front porch type/pla N/A	/placement: 41. Further description of building fe associated resources on continuation			
42. Current owner/address:		Rosin Preservation, LLC 1712 Holmes Kansas City, MO 64108	Rosin Preservation, LLC Rachel Barnhart 1712 Holmes 45. Pho		44. Survey date: 5/1/2018 45. Photographer: Brad Finch, f-stop Photography	
FOR SHPO USE						
Date entered in inventory:				Additional rese	earch needed? no	
National Register Status: listed in listed district Name: pending listing eligible (district)	ict] eligible (indiv] not eligible		Other:	, , —		

21. (cont.) History and significance. Expand box as necessary, or add continuation pages.
The resources historically constructed on this lot were demolished c.2008. It remains vacant.
This resource has poor integrity due to the demolition of buildings previously constructed on the lot. It is not eligible or would not contribute to a potential historic district.
22. (cont.) Sources of information. Expand box as necessary, or add continuation pages. Google Earth, 2018; Joplin City Directory, 1920-1968; United States Census, 1910-1940; Sanborn Map Company.
Joplin, Jasper County, Missouri, 1884-1950.
40. (cont.) Description of environment and outbuildings. Expand box as necessary, or add continuation pages. The lot faces north and is in the northwest portion of the Survey Area. A concrete sidewalk abuts the north edge of the property and a large ornamental lawn with deciduous trees characterizes the landscaping. No outbuildings were observed.
41. (cont.) Description of primary resource. Expand box as necessary, or add continuation pages. This grassy lot is vacant. A concrete sidewalk abuts the north edge of the lot.
This grassy let is vasani. At some side wait abute the heriti sage of the let.



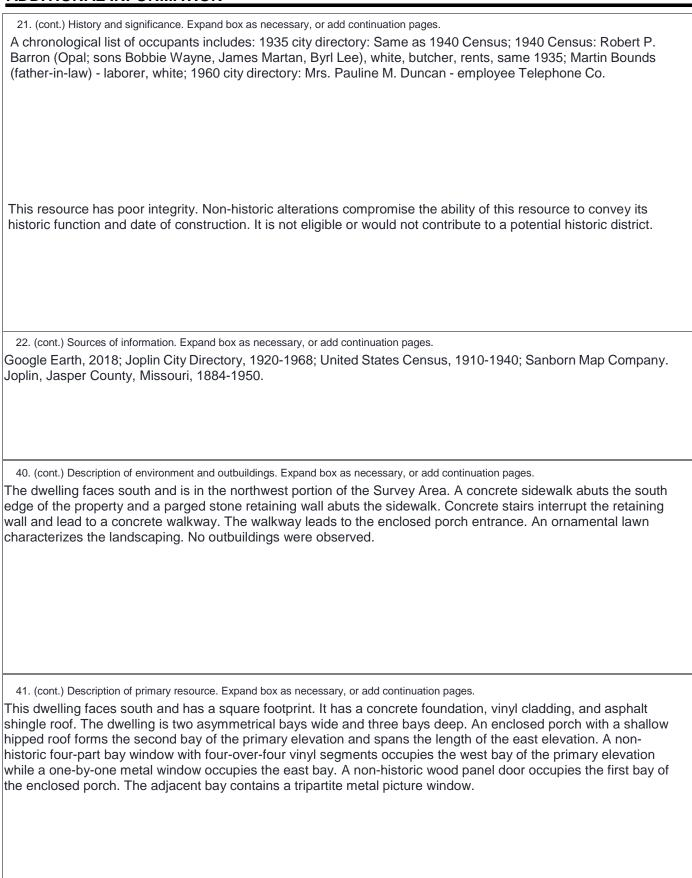
1. Survey number: JP-AS-006-27	7	2. Survey Name: East Town (Original Joplin) Historic Survey Phase 1				
3. County: JASPER		4. Address 707	Stree	Street (name): E. Pool Street		
5. City: Joplin	Vicinity			7. Township/Range/Section: T: R: S:		
8. Historic name (if known):			9. Present/other nam	ne (if known):	-	
10. Ownership: ✓ Private P	ublic 11	a. Historic use (if known): Domestic/Single Dwelling	, and the content doo.			
HISTORICAL INFORMA	TION			1		
12. Construction date: 1895		15. Architect:		18. Previously Cite survey na	surveyed? me in box 22 cont. (page 3)	
13. Significant date/period		16. Builder/contractor: 19. On National Regis individual Cite nomination name		al Register? district on name in box 22 cont. (page 3)		
14. Area(s) of significance:		17. Original or significat	Original or significant owner: 20. National Register eligible? individually eligible district potential not eligible not dete		r eligible ential C NC	
21. History and significance on co	ntinuation p	page.	22. Sources of information	ation on continua	ation page. 🗸	
ARCHITECTURAL INFORMATIO	N					
23. Category of property: ✓ building ☐ site ☐ structure	e 🗌 objec	act and action action and action action and action		replacement		
24. Vernacular or property type:				38 Acreage (re		
25. Style: Gothic Revival		32. Structural system: Frame			39. Changes (describe in box 41 cont.): Addition(s) Date(s): Altered Date(s): c 1945	
26. Plan shape Rectangular		33. Exterior wall cladding: Asbestos		Moved Other	Date(s): c.1945 Date(s): Date(s):	
27. No. of stories: 1.5		34. Foundation material CMU	I	Endangered b	y:	
28. No. of bays (1st floor):		35. Basement type: Unknown		40. No. of outboont.):	ouildings (describe in box 40	
29. Roof type: Front-gabled		36. Front porch type/pla Wraparound, veranda				
OTHER					T	
42. Current owner/address:		43. Form prepared by (in Rosin Preservation, LLC 1712 Holmes Kansas City, MO 64108 816-472-4950 rachelb@	n, LLC Rachel Barnhart 5/1/2018 45. Photographer:		•	
FOR SHPO USE					•	
Date entered in inventory:		Level of survey Additional research needed? reconnaissance intensive yes no				
National Register Status:			Other:			
Name:						
	ligible (indiv ot eligible	ridually)				







1. Survey number: JP-AS-006-278	2. Survey Name: East	t Town (Original Joplin)	Historic Survey I	Phase 1	
3. County: JASPER	4. Address 711	Stree	Street (name): E. Pool Street		
5. City: Joplin Vicinity		<u> </u>	7. Township/Ra T: R:	_	
8. Historic name (if known):		9. Present/other nam	e (if known):		
10. Ownership: Private Public 1 HISTORICAL INFORMATION	1a. Historic use (if known): Domestic/Single Dwelling		11b. Current u Domestic/Si	se: ingle Dwelling	
12. Construction date:	15 Architoct		18. Previously	curvoyed?	
1915	13. Alcillect.			me in box 22 cont. (page 3)	
13. Significant date/period	16. Builder/contractor:		19. On National individual Cite nomination	al Register? district n name in box 22 cont. (page 3)	
14. Area(s) of significance:	17. Original or significa	individually eligible district potential C		r eligible C C NC	
21. History and significance on continuation	page.	22. Sources of informa	ation on continua	ation page. 🗸	
ARCHITECTURAL INFORMATION					
23. Category of property: ✓ building ☐ site ☐ structure ☐ objections.	30. Roof material: Asphalt		37. Windows: historic Pane arranger	✓ replacement ment 4/4 vinyl sash, 1-1 metal sliding	
24. Vernacular or property type: Open Gable/Gambrel Front	31. Chimney placemer N/A	nt:	38 Acreage (rural) Visible from public road? ✓		
25. Style:	32. Structural system: Frame		39. Changes (describe in box 41 cont.): ✓ Addition(s) Date(s): c.2000 ✓ Altered Date(s): c.2000		
26. Plan shape Square	Vinyl	•		Date(s): Date(s):	
27. No. of stories:	34. Foundation materia Concrete	material Endangered by:		y:	
28. No. of bays (1st floor):	35. Basement type: Unknown	40. No. of outbuildings (describe in cont.):		ouildings (describe in box 40	
29. Roof type: Front-gabled	36. Front porch type/pl Stoop	lacement:		scription of building features and cources on continuation page.	
OTHER					
42. Current owner/address:	Rosin Preservation, LLC Rachel Barnhart 1712 Holmes Kansas City, MO 64108		44. Survey date: 5/1/2018 45. Photographer: Brad Finch, f-stop Photography		
FOR SHPO USE					
Date entered in inventory:	Level of survey Additional research needed?				
National Register Status:	1	Other:	_ ,		
Name:					
pending listing eligible (ind eligible (district) not eligible not determined	ividually)				







1. Survey number: JP-AS-006-279	ı	2. Survey Name: East Town (Original Joplin) Historic Survey Phase 1				
3. County: JASPER		4. Address 712	Street (name): E. Pool Street			
5. City: Joplin	Vicinity			7. Township/Range/Section: T: R: S:		
8. Historic name (if known):			9. Present/other nam	ne (if known):		
10. Ownership: ✓ Private □ Pu	blic 11	a. Historic use (if known): Domestic/Single Dwelling	, and the control of			
HISTORICAL INFORMAT	ION			•		
12. Construction date: 1900		15. Architect:		18. Previously Cite survey na	surveyed? me in box 22 cont. (page 3)	
13. Significant date/period		16. Builder/contractor: 19. On National Regist individual Cite nomination name		al Register? district on name in box 22 cont. (page 3)		
14. Area(s) of significance:		17. Original or significar			r eligible C NC	
21. History and significance on con	tinuation p	page.	22. Sources of inform	ation on continua	ation page. 🗸	
ARCHITECTURAL INFORMATION	I					
23. Category of property: ✓ building ☐ site ☐ structure	Objec			replacement		
24. Vernacular or property type: National Folk		31. Chimney placement: 38 Acreage (ru Center, straddle ridge Visible from pu				
25. Style:		32. Structural system: Frame		39. Changes (Addition(s)	describe in box 41 cont.): Date(s):	
26. Plan shape Rectangular		33. Exterior wall cladding: Wood		Altered Moved Other Endangered b	Date(s): Date(s): Date(s):	
27. No. of stories:		34. Foundation material Concrete	34. Foundation material Concrete		y:	
28. No. of bays (1st floor):		35. Basement type: Unknown		40. No. of outle cont.):	ouildings (describe in box 40	
29. Roof type: Side-gabled		36. Front porch type/pla Veranda, partial-width			scription of building features and cources on continuation page.	
OTHER						
42. Current owner/address:		43. Form prepared by (in Rosin Preservation, LLC 1712 Holmes Kansas City, MO 64108 816-472-4950 rachelb @	LLC Rachel Barnhart 5/1/2018 45. Photographer:		5/1/2018	
FOR SHPO USE						
Date entered in inventory:		Level of survey reconnaissance intensive Additional research needed? yes no				
National Register Status: ☐ listed ☐ in listed district			Other:			
Name:						
	gible (indiv t eligible	vidually)				

21. (cont.) History and significance. Expand box as necessary, or add continuation pages. A chronological list of occupants includes: 1935 city directory: Same as 1940 Census; 1940 Census: Rosie Moore, white, laundress, unemployed 138 weeks, owns home, same 1935; Son-in-law Fred Bigbee (Nellie, sons Archie (N.Y.A), Buddy, John, Eugene, Donald, Billie), white, unemployed 104 weeks, rural 1935; 1950 Sanborn: 1-story dwelling; 1960 city directory: Mrs. Twyla L. Cooper - waitress Keller's Bar-B-Q.
This resource has good integrity. It is not eligible because there is no concentration of resources to constitute a historic district.
22. (cont.) Sources of information. Expand box as necessary, or add continuation pages. Google Earth, 2018; Joplin City Directory, 1920-1968; United States Census, 1910-1940; Sanborn Map Company. Joplin, Jasper County, Missouri, 1884-1950.
40. (cont.) Description of environment and outbuildings. Expand box as necessary, or add continuation pages. The dwelling faces north and is in the northwest portion of the Survey Area. A concrete sidewalk abuts the north edge of the property and an ornamental lawn with trees and shrubs characterizes the landscaping. No outbuildings were observed.
41. (cont.) Description of primary resource. Expand box as necessary, or add continuation pages. This National Folk House dwelling faces north and has a rectangular footprint. It has a concrete foundation, historic wood clapboard cladding, and an asphalt roof. The dwelling is three bays wide and four asymmetrical bays deep. A non-historic open porch shelters the primary elevation bays. It has a shed roof, concrete foundation, and squared wood posts. A historic wood door occupies the center bay while narrow one-over-one wood window occupy the remaining bays. A shed-roof addition projects from the east bay and retains historic six-light wood windows while the west gable-end retains a historic six-over-six wood window.





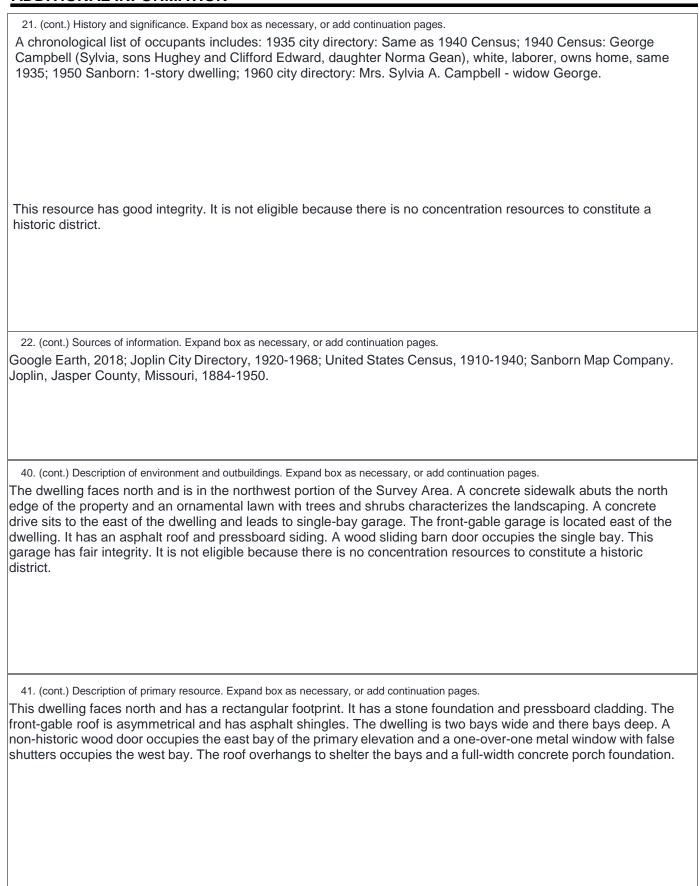
1. Survey number: JP-AS-006-280	Survey Name: East Town (Original Joplin) Historic Survey Phase 1				
3. County: JASPER	4. Address 815	Stree	Street (name): E. Pool Street		
5. City: Joplin Vicinity		<u> </u>	7. Township/Ra T: R:	_	
8. Historic name (if known):	9. Present/other name (if known):				
10. Ownership: Private Public 1 HISTORICAL INFORMATION	1a. Historic use (if known): Domestic/Single Dwelling		11b. Current u Domestic/Si	se: ingle Dwelling	
12. Construction date:	15. Architect:		18. Previously	surveved?	
1980	10.7.10.1110011			me in box 22 cont. (page 3)	
13. Significant date/period			al Register? district n name in box 22 cont. (page 3)		
14. Area(s) of significance:	17. Original or significa	individually eligible district potential C		r eligible C C NC	
21. History and significance on continuation	page.	22. Sources of information	ation on continua	ation page. 🗸	
ARCHITECTURAL INFORMATION					
23. Category of property: ✓ building ☐ site ☐ structure ☐ objections.	30. Roof material: Asphalt		37. Windows: ✓ historic Pane arranger	replacement ment 1-pane fixed wood, 6/6 vinyl sash	
24. Vernacular or property type: Minimal Traditional	31. Chimney placement: N/A 38 Acreage (rural) Visible from public road? ✓				
25. Style: Minimal Traditional	32. Structural system: Frame	Frame Addition(s) Date(s			
26. Plan shape Irregular	Wood			Date(s): Date(s):	
27. No. of stories:	34. Foundation materia Concrete	al	Endangered b	y.	
28. No. of bays (1st floor): 3	35. Basement type: Unknown		40. No. of outboont.):	ouildings (describe in box 40	
29. Roof type: Side-gabled	36. Front porch type/pl Portico	acement:		scription of building features and cources on continuation page.	
OTHER					
42. Current owner/address:	Rosin Preservation, LLC Rachel Barnhart 1712 Holmes Kansas City, MO 64108		44. Survey date: 5/1/2018 45. Photographer: Brad Finch, f-stop Photography		
FOR SHPO USE	010 472 4000 Tabileib	© TOOM Product Validition	•		
Date entered in inventory:	Level of survey reconnaissance intensive Additional research needed? yes no				
National Register Status: listed in listed district	,	Other:	1		
Name:					
☐ pending listing ☐ eligible (ind ☐ eligible (district) ☐ not eligible ☐ not determined	ividually)				

21. (cont.) History and significance. Expand box as necessary, or add continuation pages. This resource was constructed in 1980.
This resource is less than fifty years of age and it does not exhibit exception significance necessary to merit individual listing the National Register. It is not eligible.
22. (cont.) Sources of information. Expand box as necessary, or add continuation pages. Google Earth, 2018; Joplin City Directory, 1920-1968; United States Census, 1910-1940; Sanborn Map Company. Joplin, Jasper County, Missouri, 1884-1950.
40. (cont.) Description of environment and outbuildings. Expand box as necessary, or add continuation pages. The dwelling faces south and is in the northwest portion of the Survey Area. A concrete sidewalk abuts the south edge of the property and a concrete walkway leads to the front porch. A concrete drive is located east of the dwelling. An ornamental lawn with shrubs characterizes the landscaping. Hedges and fencing obscure outbuildings at the rear of the lot.
41. (cont.) Description of primary resource. Expand box as necessary, or add continuation pages. This Minimal Traditional dwelling faces south and has an irregular footprint. It has a concrete foundation, asphalt shingle roof, and wood cladding. The dwelling is four bays wide and five bays deep. A mid-century wood door with decorative panels occupies the second bay while narrow one-light vinyl windows with false shutters occupy the remaining bays. A front-gable porch with a concrete foundation and decorative metal support posts shelters the entrance. A secondary entrance with an open porch is located in the second bay of he east elevation.





1. Survey number: JP-AS-006-281		Survey Name: East Town (Original Joplin) Historic Survey Phase 1				
3. County: JASPER		4. Address 818 Stree		Street (name): E. Poo	et (name): E. Pool Street	
5. City: Joplin	Vicinity			7. Township/Ra T: R:	7. Township/Range/Section: T: R: S:	
8. Historic name (if known):			9. Present/other	name (if known):	<u> </u>	
10. Ownership: ✓ Private	Public 11a	. Historic use (if known): Domestic/Single Dwelling			11b. Current use: Domestic/Single Dwelling	
HISTORICAL INFORM	MATION			l	<u> </u>	
12. Construction date: 1910		15. Architect:			18. Previously surveyed? Cite survey name in box 22 cont. (page 3)	
13. Significant date/period		16. Builder/contractor:		individual	19. On National Register? individual district Cite nomination name in box 22 cont. (page 3)	
14. Area(s) of significance:		17. Original or significant owner:		individually	20. National Register eligible? individually eligible district potential C NC ✓ not eligible not determined	
21. History and significance or	continuation p	page.	22. Sources of inf	formation on continua	ition page. 🗸	
ARCHITECTURAL INFORMA	TION					
23. Category of property: ✓ building ☐ site ☐ structure ☐ object		30. Roof material: Asphalt		37. Windows: historic Pane arrangen		
24. Vernacular or property type:		31. Chimney placement: N/A			38 Acreage (rural) Visible from public road? ✓	
25. Style:		32. Structural system: Frame		Addition(s)	39. Changes (describe in box 41 cont.): Addition(s) Date(s): Altered Date(s): Moved Date(s): Other Date(s): Endangered by:	
26. Plan shape Rectangular		33. Exterior wall cladding: Hardboard		Moved Other		
27. No. of stories:		34. Foundation material Stone		Endangered by		
28. No. of bays (1st floor):		35. Basement type: Unknown		40. No. of outb cont.):	40. No. of outbuildings (describe in box 40 cont.):	
29. Roof type: Saltbox		36. Front porch type/placement: Platform			41. Further description of building features and associated resources on continuation page.	
42. Current owner/address:		43. Form prepared by (name and org.): Rosin Preservation, LLC Rachel Barr 1712 Holmes Kansas City, MO 64108 816-472-4950 rachelb@rosinpreservation.com			44. Survey date: 5/1/2018 45. Photographer: Brad Finch, f-stop Photography	
FOR SHPO USE		,				
Date entered in inventory:		Level of survey reconnaissance intensive		Additional rese	Additional research needed?	
National Register Status: Iisted in listed district Name: pending listing eligible (district)	rict] eligible (indiv] not eligible		Other:			



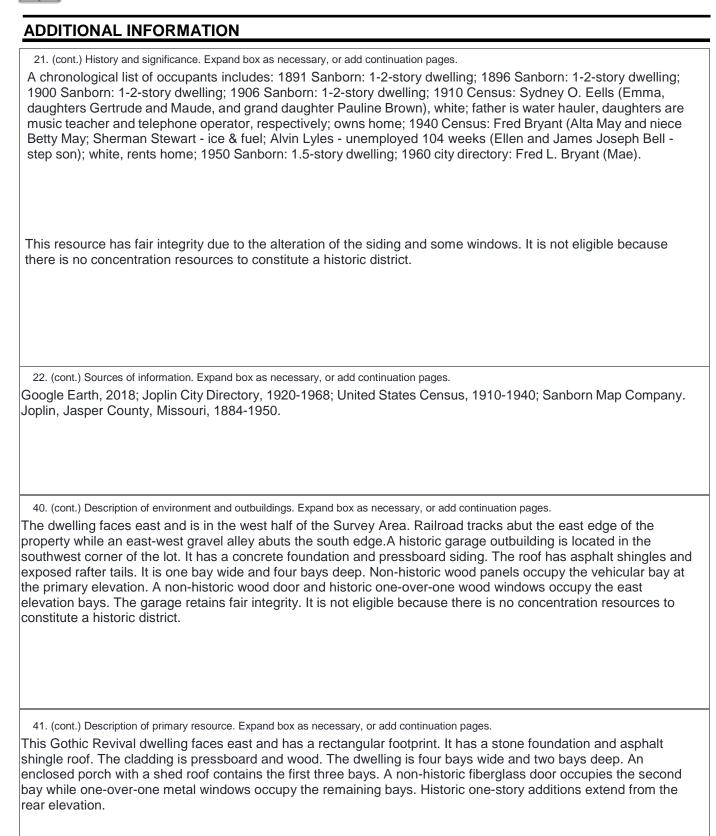








1. Survey number: JP-AS-006-282	Survey Name: East Town (Original Joplin) Historic Survey Phase 1				
3. County: JASPER	4. Address 110	Stree	et (name): N. Railroad Avenue		
5. City: Joplin Vicinity			7. Township/Ra	<u> </u>	
8. Historic name (if known):		9. Present/other nam	e (if known):		
10. Ownership: ✓ Private □ Public HISTORICAL INFORMATION	1a. Historic use (if known): Domestic/Single Dwelling	1	11b. Current u Domestic/Si	se: ingle Dwelling	
12. Construction date:	15. Architect:		18 Previously	surveyed?	
1890	13. Aldilledt.	15. Alchitect.		18. Previously surveyed? Cite survey name in box 22 cont. (page 3)	
13. Significant date/period	16. Builder/contractor:	16. Builder/contractor:		19. On National Register? individual idistrict Cite nomination name in box 22 cont. (page 3)	
14. Area(s) of significance:	17. Original or significant owner:		20. National Register eligible? ☐ individually eligible ☐ district potential ☐ C ☐ NC ✓ not eligible ☐ not determined		
21. History and significance on continuation	page.	22. Sources of information	ation on continua	ation page. 🗸	
ARCHITECTURAL INFORMATION					
23. Category of property: ✓ building ☐ site ☐ structure ☐ obje	30. Roof material: Asphalt		37. Windows: ☐ historic		
24. Vernacular or property type:	31. Chimney placemen	31. Chimney placement: N/A		38 Acreage (rural) Visible from public road? ✓	
25. Style: Gothic Revival	32. Structural system: Frame			39. Changes (describe in box 41 cont.): Addition(s) Date(s): c.1955 Altered Date(s): c.1980 Moved Date(s): Other Date(s): Endangered by:	
26. Plan shape Rectangular	Hardboard				
27. No. of stories:	34. Foundation materia Stone	34. Foundation material Stone			
28. No. of bays (1st floor):	35. Basement type: Unknown			40. No. of outbuildings (describe in box 40 cont.):	
29. Roof type: Cross-gabled	36. Front porch type/plants	36. Front porch type/placement: N/A		41. Further description of building features and associated resources on continuation page.	
OTHER					
42. Current owner/address:	Rosin Preservation, LL 1712 Holmes Kansas City, MO 6410	43. Form prepared by (name and org.): Rosin Preservation, LLC Rachel Barr 1712 Holmes Kansas City, MO 64108 816-472-4950 rachelb@rosinpreservation.com		44. Survey date:5/1/201845. Photographer:Brad Finch, f-stop Photography	
FOR SHPO USE	816-472-4950 rachelb	@rosinpreservation.com	1		
Date entered in inventory:	Level of survey			Additional research needed? yes no	
National Register Status: listed in listed district	<u>'</u>	Other:	1		
Name:					
☐ pending listing ☐ eligible (indi☐ eligible (district) ☐ not eligible ☐ not determined	ividually)				



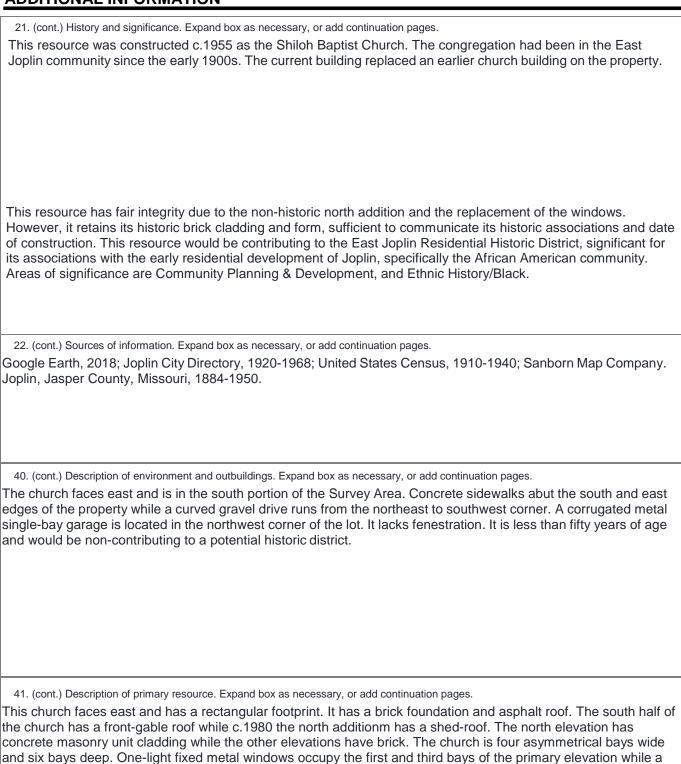








1. Survey number: JP-AS-006	urvey number: JP-AS-006-283 2. Survey Name: East Town (Original Joplin) Historic Survey Phase 1		Phase 1			
3. County: JASPER		4. Address 204	Stre	Street (name): N. School Avenue		
5. City: Joplin	Vicinity			7. Township/Range/Section: T: R: S:		
8. Historic name (if known):			9. Present/other nar	me (if known):		
10. Ownership: Private	Public 11	a. Historic use (if known): RELIGION/Religious Faci	. Historic use (if known): RELIGION/Religious Facility		11b. Current use: RELIGION/Religious Facility	
HISTORICAL INFORM	MATION					
12. Construction date: 1955		15. Architect:			v surveyed? Image in box 22 cont. (page 3)	
13. Significant date/period 1880 - 1970		16. Builder/contractor:		19. On Nation individual	al Register? district on name in box 22 cont. (page 3)	
14. Area(s) of significance:		17. Original or significa	nt owner:	20. National R	Register eligible?	
Community Planning & Devel Ethnic History/Black.	opment, and			✓ district potential	individually eligible ✓ district potential ✓ not eligible ✓ not determined	
21. History and significance or	continuation p	page.	22. Sources of inform	nation on continua	ation page. 🗸	
ARCHITECTURAL INFORMAT	TION					
23. Category of property: ✓ building ☐ site ☐ structure ☐ object				37. Windows: historic Pane arranger		
24. Vernacular or property type:		31. Chimney placemen N/A	t:		38 Acreage (rural) Visible from public road? ✓	
25. Style: Modern Movement		32. Structural system: Masonry		✓ Addition(s)		
26. Plan shape Rectangular		33. Exterior wall cladding: Brick		Altered Moved Other	Date(s): c.1990 Date(s): Date(s):	
27. No. of stories:		34. Foundation materia Brick			y:	
28. No. of bays (1st floor):		35. Basement type: Unknown		40. No. of outbuildings (describe in box 4 cont.):		
29. Roof type: Front-gabled		36. Front porch type/pla Recessed stoop	acement:	41. Further description of building features associated resources on continuation page		
OTHER						
42. Current owner/address:		43. Form prepared by (name and org.): Rosin Preservation, LLC Rachel Bard 1712 Holmes Kansas City, MO 64108 816-472-4950 rachelb@rosinpreservation.com		45. Photographer: Brad Finch, f-stop Photograph		
FOR SHPO USE		816-472-4950 Tacrieio	@rosinpreservation.co			
Date entered in inventory:		Level of survey Additional research needed Additional research needed Post Po		earch needed?		
National Register Status:	ict		Other:			
Name:						
pending listing eligible (district) not determined	eligible (indiv	ridually)				



This church faces east and has a rectangular footprint. It has a brick foundation and asphalt roof. The south half of the church has a front-gable roof while c.1980 the north additionm has a shed-roof. The north elevation has concrete masonry unit cladding while the other elevations have brick. The church is four asymmetrical bays wide and six bays deep. One-light fixed metal windows occupy the first and third bays of the primary elevation while a non-historic wood door with glazing occupies the fourth bay. A set of paired metal doors with glazing defines the primary entrance at the second bay. A squared brick tower shelters the primary entrance. The tower projects from the primary elevation and spans the height of the church, terminating at the gable peak. A front-gable projection at the south elevation contains a secondary entrance and one-light fixed metal windows. A secondary entrance also occupies the rear bay of the north elevation. Concrete stairs with metal pip railings are located at all entrances. A concrete ramp wraps around the northeast corner of the church.







1. Survey number: JP-AS-006-284	Survey Name: East Town (Original Joplin) Historic Survey Phase 1			Phase 1	
3. County: JASPER	4. Address _{V45} - 800 blo	ck Stree	et (name): E. Spr	(name): E. Spring Street	
5. City: Joplin Vicinity			7. Township/Ra T: R:	=	
8. Historic name (if known):		9. Present/other nam	ne (if known):		
10. Ownership: ☐ Private ✓ Public ☐ HISTORICAL INFORMATION	1a. Historic use (if known): Domestic/Single Dwelling		11b. Current u Vacant/Not		
12. Construction date:	15. Architect:		18. Previously	surveved?	
2000			,	Cite survey name in box 22 cont. (page 3)	
13. Significant date/period	16. Builder/contractor:	16. Builder/contractor:		19. On National Register? individual district Cite nomination name in box 22 cont. (page 3)	
14. Area(s) of significance:	17. Original or significa	17. Original or significant owner:		20. National Register eligible? individually eligible district potential reflection of the control of the con	
21. History and significance on continuation	page.	22. Sources of inform	ation on continua	ation page. 🗸	
ARCHITECTURAL INFORMATION					
23. Category of property: ☐ building ✓ site ☐ structure ☐ obje	30. Roof material: N/A		37. Windows: historic Pane arranger	replacement	
24. Vernacular or property type: Vacant Lot	31. Chimney placemen N/A	t:		38 Acreage (rural) Visible from public road? ✓	
25. Style:	32. Structural system: N/A		39. Changes (describe in box 41 cont.): Addition(s) Date(s): Altered Date(s):		
26. Plan shape N/A	33. Exterior wall claddir N/A	ng:	Moved Other	Date(s): Date(s):	
27. No. of stories: N/A	34. Foundation materia N/A	l	Endangered b	y:	
28. No. of bays (1st floor):	35. Basement type: N/A	N/A		40. No. of outbuildings (describe in box 40 cont.):	
29. Roof type: N/A	36. Front porch type/placement: N/A		41. Further description of building features and associated resources on continuation page.		
OTHER					
42. Current owner/address:	Rosin Preservation, LLo 1712 Holmes Kansas City, MO 64108	43. Form prepared by (name and org.): Rosin Preservation, LLC Rachel Barr 1712 Holmes Kansas City, MO 64108 816-472-4950 rachelb@rosinpreservation.com		44. Survey date: 5/1/2018 45. Photographer: Brad Finch, f-stop Photography	
FOR SHPO USE	1				
Date entered in inventory:	Level of survey reconnaissance intensive			earch needed?	
National Register Status:		Other:		· ··· ·	
Name:					
☐ pending listing ☐ eligible (indi☐ eligible (district) ☐ not eligible ☐ not determined	ividually)				

21. (cont.) History and significance. Expand box as necessary, or add continuation pages.
The resources historically constructed on this lot were demolished c.2000. It remains vacant.
The control of the control of the first temperature of the first control of the district of the first of
This resource has poor integrity due to the demolition of buildings previously constructed on the lot. It is not
eligible.
22. (cont.) Sources of information. Expand box as necessary, or add continuation pages.
Google Earth, 2018; Joplin City Directory, 1920-1968; United States Census, 1910-1940; Sanborn Map Company.
Joplin, Jasper County, Missouri, 1884-1950.
Johnn, Jasper County, Missouri, 1664-1950.
40. (cont.) Description of environment and outbuildings. Expand box as necessary, or add continuation pages.
This lot faces Spring Street on the south in the central portion of the Survey Area.
41. (cont.) Description of primary resource. Expand box as necessary, or add continuation pages.
41. (cont.) Description of primary resource. Expand box as necessary, or add continuation pages. This is a vacant lot characterized by grassy areas, trees, and scrub
41. (cont.) Description of primary resource. Expand box as necessary, or add continuation pages. This is a vacant lot characterized by grassy areas, trees, and scrub.

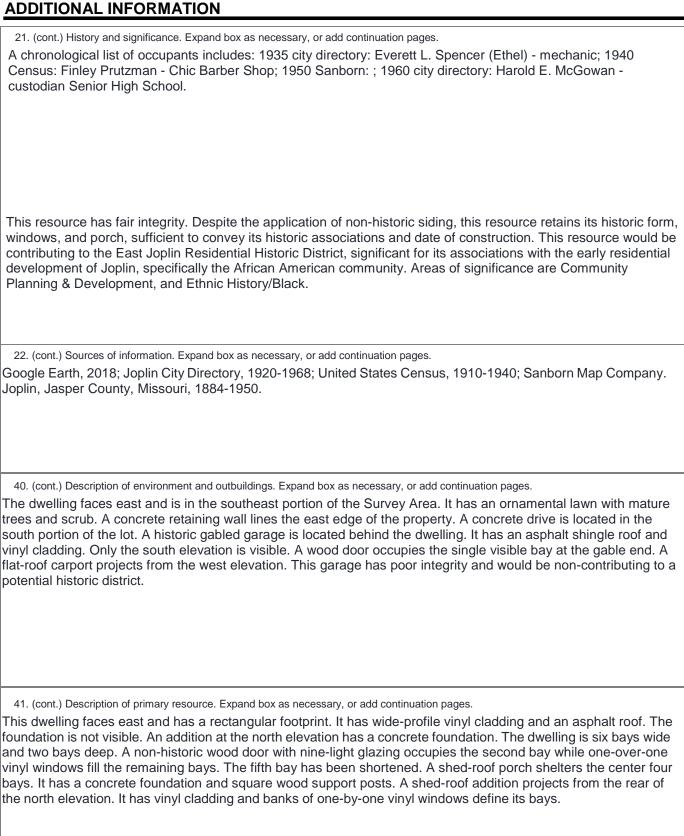


1. Survey number: JP-AS-006	6-285	2. Survey Name: East	y Name: East Town (Original Joplin) Historic Survey Phase 1			
3. County: JASPER		4. Address _{V46} - 800 bloc	ck	Street (name): E. Spring Street		
5. City: Joplin	Vicinity			7. Township/Ra	nge/Section: S:	
8. Historic name (if known):			9. Present/othe	r name (if known):	-	
10. Ownership:	Public 11	a. Historic use (if known): Domestic/Single Dwelling		11b. Current u		
HISTORICAL INFORM	MATION			1		
12. Construction date: 1980		15. Architect:			18. Previously surveyed? Cite survey name in box 22 cont. (page 3)	
13. Significant date/period		16. Builder/contractor:		individual	19. On National Register? individual district Cite nomination name in box 22 cont. (page 3)	
14. Area(s) of significance:	14. Area(s) of significance:		nt owner:	individually	20. National Register eligible? individually eligible idistrict potential idial C NC ✓ not eligible into determined	
21. History and significance or	continuation p	page.	22. Sources of in	nformation on continua	ition page. 🗸	
ARCHITECTURAL INFORMA	TION					
23. Category of property: ☐ building ✓ site ☐ struct	ture 🗌 objec	30. Roof material: t N/A		37. Windows: historic Pane arrangen	replacement	
24. Vernacular or property type: Vacant Lot		31. Chimney placement N/A	t:	· ·	38 Acreage (rural) Visible from public road? ✓	
25. Style:		32. Structural system: N/A		Addition(s)	39. Changes (describe in box 41 cont.): Addition(s) Date(s): Altered Date(s):	
26. Plan shape N/A		33. Exterior wall claddin N/A		Moved Other	Date(s): Date(s):	
27. No. of stories: N/A		34. Foundation material N/A	I	Endangered by	y:	
28. No. of bays (1st floor):	28. No. of bays (1st floor):		35. Basement type: N/A		40. No. of outbuildings (describe in box 40 cont.):	
29. Roof type: N/A		36. Front porch type/placement: N/A			scription of building features and ources on continuation page.	
42. Current owner/address:		43. Form prepared by (name and org.): Rosin Preservation, LLC Rachel Barr 1712 Holmes Kansas City, MO 64108 816-472-4950 rachelb@rosinpreservation.com			45. Photographer: Brad Finch, f-stop Photograp	
FOR SHPO USE						
Date entered in inventory:		Level of survey reconnaissance	☐ intensive	Additional rese	earch needed? no	
National Register Status: listed in listed district Name: pending listing eligible (district)	ict] eligible (indiv] not eligible		Other:	₁ — ,55 —		

21. (cont.) History and significance. Expand box as necessary, or add continuation pages.
The resources historically constructed on this lot were demolished c.1980. It remains vacant.
This resource has poor integrity due to the demolition of buildings previously constructed on the lot. It is not eligible.
22. (cont.) Sources of information. Expand box as necessary, or add continuation pages.
Google Earth, 2018; Joplin City Directory, 1920-1968; United States Census, 1910-1940; Sanborn Map Company. Joplin, Jasper County, Missouri, 1884-1950.
40. (cont.) Description of environment and outbuildings. Expand box as necessary, or add continuation pages. This lot faces Spring Street on the north in the central portion of the Survey Area.
41. (cont.) Description of primary resource. Expand box as necessary, or add continuation pages.
This is a vacant lot characterized by grassy areas, trees, and scrub.



1. Survey number: JP-AS-006-286	2. Survey Name: East	: Town (Original Joplin)	Historic Survey I	Phase 1	
3. County: JASPER	4. Address ₁₀₈	Stree	t (name): N. St.	e): N. St. Louis Avenue	
5. City: Joplin Vicinity			7. Township/Ra T: R:	•	
8. Historic name (if known):		9. Present/other nam	e (if known):		
10. Ownership: Private Public 1: HISTORICAL INFORMATION	1a. Historic use (if known): Domestic/Single Dwelling	J	11b. Current u Domestic/Si	se: ingle Dwelling	
12. Construction date:	15. Architect:		19 Proviously	countoyed?	
1935	15. Architect.		18. Previously surveyed? Cite survey name in box 22 cont. (page 3)		
13. Significant date/period 1880 - 1970	16. Builder/contractor:	16. Builder/contractor:		19. On National Register? individual district Cite nomination name in box 22 cont. (page 3)	
14. Area(s) of significance: Community Planning & Development, and Ethnic History/Black.	17. Original or significa	17. Original or significant owner:		20. National Register eligible? ☐ individually eligible ☑ district potential ☑ C ☐ NC ☐ not eligible ☐ not determined	
21. History and significance on continuation	page. 🗸	22. Sources of informa	ation on continua	ation page. 🗸	
ARCHITECTURAL INFORMATION					
23. Category of property: ✓ building ☐ site ☐ structure ☐ objections.	30. Roof material: Asphalt		37. Windows: historic Pane arranger	✓ replacement ment 1/1 vinyl sash	
24. Vernacular or property type: National Folk	31. Chimney placemen	nt:	38 Acreage (rural) Visible from public road? ✓		
25. Style:	32. Structural system: Frame		39. Changes (describe in box 41 cont.): Addition(s) Date(s): Altered Date(s): Unknown		
26. Plan shape Rectangular	Vinyl	,		Date(s): Date(s):	
27. No. of stories:	34. Foundation materia Not Visible	al	Endangered b	y:	
28. No. of bays (1st floor): 6	35. Basement type: None			40. No. of outbuildings (describe in box 40 cont.):	
29. Roof type: Side-gabled	36. Front porch type/placement: Veranda, partial-width		41. Further description of building features and associated resources on continuation page.		
OTHER					
42. Current owner/address:	Rosin Preservation, LL 1712 Holmes Kansas City, MO 6410	43. Form prepared by (name and org.): Rosin Preservation, LLC Rachel Barr 1712 Holmes Kansas City, MO 64108 816-472-4950 rachelb@rosinpreservation.com		44. Survey date: 5/1/2018 45. Photographer: Brad Finch, f-stop Photography	
FOR SHPO USE	•			·	
Date entered in inventory:				earch needed?	
National Register Status:		Other:			
Name:					
pending listing eligible (indi eligible (district) not eligible not determined	vidually)				









1. Survey number: JP-AS-006-2	87	2. Survey Name: East 1	Town (Original Joplin) Historic Survey Phase 1		Phase 1	
3. County: JASPER		4. Address V47 - 900 bloc	k	Street (name): E. Valley Street		
5. City: Joplin	Vicinity			7. Township/Ra	inge/Section: S:	
8. Historic name (if known):			9. Present/othe	r name (if known):	- -	
		a. Historic use (if known): Domestic/Single Dwelling		11b. Current u		
HISTORICAL INFORMA	ATION	<u> </u>				
12. Construction date: 1980		15. Architect:		18. Previously Cite survey na	surveyed?	
13. Significant date/period		16. Builder/contractor:		19. On Nationa individual Cite nominatio	al Register? district n name in box 22 cont. (page 3)	
14. Area(s) of significance:	14. Area(s) of significance:		t owner:	individually	20. National Register eligible? individually eligible district potential C NC not eligible not determined	
21. History and significance on c	•	page. 🗹	22. Sources of ir	nformation on continua	ition page. ✓	
ARCHITECTURAL INFORMATION	ON					
23. Category of property: ☐ building ✓ site ☐ structur	re 🗌 objec	30. Roof material: N/A		37. Windows: historic Pane arrangen	replacement	
24. Vernacular or property type: Vacant Lot		31. Chimney placement: N/A	:		38 Acreage (rural) Visible from public road? ✓	
25. Style:		32. Structural system: N/A		Addition(s)		
26. Plan shape N/A		33. Exterior wall cladding N/A	g:	Altered Moved Other	Date(s): Date(s): Date(s):	
27. No. of stories: N/A		34. Foundation material N/A	aterial Endangered by:		y:	
28. No. of bays (1st floor):		35. Basement type: N/A		40. No. of outb	uildings (describe in box 40	
29. Roof type: N/A	, ,		36. Front porch type/placement: N/A		scription of building features and ources on continuation page.	
OTHER						
42. Current owner/address:		43. Form prepared by (n Rosin Preservation, LLC 1712 Holmes Kansas City, MO 64108 816-472-4950 rachelb@	n, LLC Rachel Barnhart 5/1/2018 45. Photograph		44. Survey date: 5/1/2018 45. Photographer: Brad Finch, f-stop Photography	
FOR SHPO USE						
Date entered in inventory:		Level of survey	intensive	Additional rese	earch needed?	
National Register Status: listed in listed district Name:		ı	Other:	1 -		
	eligible (indiv not eligible	ridually)				

21. (cont.) History and significance. Expand box as necessary, or add continuation pages. The resources historically constructed on this lot were demolished c.1980. It remains vacant.
The researces meterically constitution of the earliest as in constitution of the earliest as a second of the earli
This resource has poor integrity due to the demolition of buildings previously constructed on the lot. It is not eligible.
22. (cont.) Sources of information. Expand box as necessary, or add continuation pages. Google Earth, 2018; Joplin City Directory, 1920-1968; United States Census, 1910-1940; Sanborn Map Company. Joplin, Jasper County, Missouri, 1884-1950.
40. (cont.) Description of environment and outbuildings. Expand box as necessary, or add continuation pages. This lot faces north at the intersection of E. Valley Street and N. Division Avenue, and is in the west portion of the Survey Area. It has a grass lawn dotted with mature trees.
41. (cont.) Description of primary resource. Expand box as necessary, or add continuation pages. This grassy lot is vacant.



1. Survey number: JP-AS-006	6-288	2. Survey Name: East	ey Name: East Town (Original Joplin) Historic Survey Phase 1			
3. County: JASPER		4. Address 901		Street (name): E. Valley Street		
5. City: Joplin	Vicinity			7. Township/Ra T: R:		
8. Historic name (if known):			9. Present/other	name (if known):		
10. Ownership: ✓ Private	Public 11	a. Historic use (if known): Domestic/Single Dwelling		11b. Current us Domestic/Si	se: ngle Dwelling	
HISTORICAL INFORM	MATION			1		
12. Construction date: 2006		15. Architect:		18. Previously Cite survey na	surveyed?	
13. Significant date/period		16. Builder/contractor:		19. On Nationa individual Cite nominatio	al Register? ☐ district n name in box 22 cont. (page 3)	
14. Area(s) of significance:		17. Original or significar	nt owner:	20. National R individually district pote		
21. History and significance or	n continuation p	age.	22. Sources of inf	formation on continua	ation page. 🗸	
ARCHITECTURAL INFORMA	TION					
23. Category of property: ✓ building ☐ site ☐ structure.	ture 🗌 objec	30. Roof material: Asphalt		37. Windows: ✓ historic Pane arrangen	replacement	
24. Vernacular or property type: Bungalow/Bungaloid		31. Chimney placement N/A	:		38 Acreage (rural) Visible from public road? ✓	
25. Style:		32. Structural system: Frame		Addition(s)	39. Changes (describe in box 41 cont.): Addition(s) Date(s): Altered Date(s):	
26. Plan shape L-shaped		33. Exterior wall claddin Vinyl		Moved Other	Date(s): Date(s):	
27. No. of stories:		34. Foundation material Concrete	rial Endangered by:		y:	
28. No. of bays (1st floor):			35. Basement type: None		40. No. of outbuildings (describe in box 40 cont.):	
29. Roof type: Front-gabled 36. Front porch type/placement: Veranda, partial-width OTHER				scription of building features and ources on continuation page.		
42. Current owner/address:		43. Form prepared by (name and org.): Rosin Preservation, LLC Rachel Barr 1712 Holmes Kansas City, MO 64108 816-472-4950 rachelb@rosinpreservation.com			44. Survey date: 5/1/2018 45. Photographer: Brad Finch, f-stop Photography	
FOR SHPO USE						
Date entered in inventory:	Date entered in inventory: Level of survey reconnaissance		intensive	Additional rese	earch needed? no	
National Register Status: listed in listed district Name: pending listing eligible (district)	rict] eligible (indiv] not eligible		Other:			

21. (cont.) History and significance. Expand box as necessary, or add continuation pages. This resource was constructed in 2006.
This resource is less than fifty years of age and it does not exhibit exception significance necessary to merit individual listing the National Register. It is not eligible.
22. (cont.) Sources of information. Expand box as necessary, or add continuation pages. Google Earth, 2018; Joplin City Directory, 1920-1968; United States Census, 1910-1940; Sanborn Map Company. Joplin, Jasper County, Missouri, 1884-1950.
40. (cont.) Description of environment and outbuildings. Expand box as necessary, or add continuation pages. This dwelling faces south and is in the west portion of the Survey Area. It has an ornamental lawn and concrete driveway. No outbuildings were observed.
41. (cont.) Description of primary resource. Expand box as necessary, or add continuation pages. This dwelling faces south and has an L-shaped footprint. It has as concrete foundation, vinyl cladding, and a front-gable roof with asphalt shingles. It is four bays wide and three bays deep. A two-car overhead garage door occupies the first bay while a wood door with glazing occupies the third bay. Six-over-six vinyl windows fill the remaining bays. A front-gable roofed porch shelters the east three bays.





1. Survey number: JP-AS-006-289	Survey Name: East Town (Original Joplin) Historic Survey Phase 1			Phase 1	
3. County: JASPER	4. Address 903	Stree	Street (name): E. Valley Street		
5. City: Joplin Vicinity			7. Township/Ra	ange/Section: S:	
8. Historic name (if known):	J	9. Present/other name	e (if known):		
✓ Private	a. Historic use (if known): Domestic/Single Dwelling		11b. Current us Domestic/Si	se: ngle Dwelling	
HISTORICAL INFORMATION	4- 4 15 1				
12. Construction date: 2003	15. Architect:		18. Previously Cite survey na	surveyed?	
13. Significant date/period	16. Builder/contractor:	16. Builder/contractor:		al Register? ☐ district n name in box 22 cont. (page 3)	
14. Area(s) of significance:	17. Original or significan	t owner:	individually	20. National Register eligible? individually eligible idistrict potential	
21. History and significance on continuation	page.	22. Sources of informa	tion on continua	ation page. 🗸	
ARCHITECTURAL INFORMATION					
23. Category of property: ✓ building ☐ site ☐ structure ☐ object	30. Roof material: Asphalt		37. Windows: ✓ historic Pane arrangen	replacement	
24. Vernacular or property type: Bungalow/Bungaloid	31. Chimney placement: N/A	:	38 Acreage (rural) Visible from public road? ✓		
25. Style:	32. Structural system: Frame		39. Changes (describe in box 41 cont.): Addition(s) Date(s): Altered Date(s):		
26. Plan shape L-shaped	33. Exterior wall cladding Vinyl	g:	Moved Other	Date(s): Date(s):	
27. No. of stories:	34. Foundation material Concrete		Endangered by	y:	
28. No. of bays (1st floor):	35. Basement type: None	None		40. No. of outbuildings (describe in box 40 cont.):	
29. Roof type: Front-gabled	36. Front porch type/placement: Recessed, partial-width		41. Further description of building features and associated resources on continuation page.		
OTHER					
42. Current owner/address:	Rosin Preservation, LLC 1712 Holmes Kansas City, MO 64108			44. Survey date: 5/1/2018 45. Photographer: Brad Finch, f-stop Photography	
FOR SHPO USE	•			1	
Date entered in inventory:	Level of survey	intensive	Additional rese	earch needed?	
National Register Status:		Other:			
Name:					
pending listing eligible (individual pending listing not eligible (individual pending pending listing not eligible not determined	vidually)				

21. (cont.) History and significance. Expand box as necessary, or add continuation pages. This resource was constructed in 2003.
This resource is less than fifty years of age and it does not exhibit exception significance necessary to merit individual listing the National Register. It is not eligible.
22. (cont.) Sources of information. Expand box as necessary, or add continuation pages. Google Earth, 2018; Joplin City Directory, 1920-1968; United States Census, 1910-1940; Sanborn Map Company. Joplin, Jasper County, Missouri, 1884-1950.
40. (cont.) Description of environment and outbuildings. Expand box as necessary, or add continuation pages. This dwelling faces south and is in the west portion of the Survey Area. It has an ornamental lawn and concrete driveway. No outbuildings were observed.
41. (cont.) Description of primary resource. Expand box as necessary, or add continuation pages. This dwelling faces south and has an L-shaped footprint. It has as concrete foundation, vinyl cladding, and a front-gable roof with asphalt shingles. It is three bays wide and two bays deep. A one-car overhead garage door occupies the first bay while a wood door with glazing occupies the third bay. A pair of six-over-six vinyl windows fills the center bay. A front-gable roofed porch shelters the east two bays.





1. Survey number: JP-AS-006-290		Survey Name: East Town (Original Joplin) Historic Survey Phase 1			
3. County: JASPER		4. Address 905	ss 905 Street (name): E.		ley Street
5. City: Joplin				7. Township/Range/Section: T: R: S:	
8. Historic name (if known):			9. Present/other nan	ne (if known):	
		a. Historic use (if known): Domestic/Single Dwelling		11b. Current use: Domestic/Single Dwelling	
HISTORICAL INFORMAT	TION				<u> </u>
12. Construction date:		15. Architect:		18. Previously surveyed? Cite survey name in box 22 cont. (page 3)	
2004					
13. Significant date/period		16. Builder/contractor:		19. On National Register? individual district Cite nomination name in box 22 cont. (page 3)	
14. Area(s) of significance:		17. Original or significant owner:		20. National Register eligible? ☐ individually eligible ☐ district potential ☐ C ☐ NC ☑ not eligible ☐ not determined	
21. History and significance on continuation pa		page.	22. Sources of inform	nation on continua	ation page. 🗸
ARCHITECTURAL INFORMATION	N				
23. Category of property: ✓ building ☐ site ☐ structure ☐ object		30. Roof material: Asphalt		37. Windows: ✓ historic replacement Pane arrangement 6/6 vinyl sash	
24. Vernacular or property type: Bungalow/Bungaloid		31. Chimney placement: N/A		38 Acreage (rural) Visible from public road? 39. Changes (describe in box 41 cont.): Addition(s) Date(s): Altered Date(s): Moved Date(s): Other Date(s): Endangered by:	
25. Style:		32. Structural system: Frame			
26. Plan shape L-shaped		33. Exterior wall cladding: Vinyl			
27. No. of stories:		34. Foundation material CMU			
28. No. of bays (1st floor):		35. Basement type: None		40. No. of outbuildings (describe in box 40 cont.):	
29. Roof type: Front-gabled		36. Front porch type/placement: Open, partial-width		41. Further description of building features and associated resources on continuation page.	
OTHER					
42. Current owner/address:		43. Form prepared by (name and org.): Rosin Preservation, LLC Rachel Barr 1712 Holmes Kansas City, MO 64108 816-472-4950 rachelb@rosinpreservation.com			44. Survey date:
				rnhart	5/1/2018
					45. Photographer:
				m	Brad Finch, f-stop Photography
FOR SHPO USE					
Date entered in inventory:		Level of survey reconnaissance intensive		Additional research needed?	
National Register Status:			Other:		-
Name:					
pending listing	gible (indiv ot eligible	ridually)			

21. (cont.) History and significance. Expand box as necessary, or add continuation pages.
This resource was constructed in 2004.
This resource was constructed in 2004.
This resource is less than fifty years of age and it does not exhibit exception significance necessary to merit
individual listing the National Register. It is not eligible.
individual listing the National Negister. It is not eligible.
20 (and) Courses of information. Funeral houses recognized and activities are
22. (cont.) Sources of information. Expand box as necessary, or add continuation pages.
Google Earth, 2018; Joplin City Directory, 1920-1968; United States Census, 1910-1940; Sanborn Map Company.
Joplin, Jasper County, Missouri, 1884-1950.
oopmi, daeper county, messain, rec r rece.
40. (cont.) Description of environment and outbuildings. Expand box as necessary, or add continuation pages.
This dwelling faces south and is in the west portion of the Survey Area. It has an ornamental lawn and concrete
This dwelling faces south and is in the west portion of the Survey Area. It has an ornamental lawn and concrete
This dwelling faces south and is in the west portion of the Survey Area. It has an ornamental lawn and concrete
This dwelling faces south and is in the west portion of the Survey Area. It has an ornamental lawn and concrete
This dwelling faces south and is in the west portion of the Survey Area. It has an ornamental lawn and concrete
This dwelling faces south and is in the west portion of the Survey Area. It has an ornamental lawn and concrete
This dwelling faces south and is in the west portion of the Survey Area. It has an ornamental lawn and concrete
This dwelling faces south and is in the west portion of the Survey Area. It has an ornamental lawn and concrete
This dwelling faces south and is in the west portion of the Survey Area. It has an ornamental lawn and concrete
This dwelling faces south and is in the west portion of the Survey Area. It has an ornamental lawn and concrete
This dwelling faces south and is in the west portion of the Survey Area. It has an ornamental lawn and concrete
This dwelling faces south and is in the west portion of the Survey Area. It has an ornamental lawn and concrete
This dwelling faces south and is in the west portion of the Survey Area. It has an ornamental lawn and concrete
This dwelling faces south and is in the west portion of the Survey Area. It has an ornamental lawn and concrete
This dwelling faces south and is in the west portion of the Survey Area. It has an ornamental lawn and concrete
This dwelling faces south and is in the west portion of the Survey Area. It has an ornamental lawn and concrete driveway. No outbuildings were observed. 41. (cont.) Description of primary resource. Expand box as necessary, or add continuation pages.
This dwelling faces south and is in the west portion of the Survey Area. It has an ornamental lawn and concrete driveway. No outbuildings were observed. 41. (cont.) Description of primary resource. Expand box as necessary, or add continuation pages. This dwelling faces south and has an L-shaped footprint. It has as concrete masonry unit foundation, vinyl
This dwelling faces south and is in the west portion of the Survey Area. It has an ornamental lawn and concrete driveway. No outbuildings were observed. 41. (cont.) Description of primary resource. Expand box as necessary, or add continuation pages. This dwelling faces south and has an L-shaped footprint. It has as concrete masonry unit foundation, vinyl cladding, and a front-gable roof with asphalt shingles. It is three bays wide and two bays deep. A one-car overhead
This dwelling faces south and is in the west portion of the Survey Area. It has an ornamental lawn and concrete driveway. No outbuildings were observed. 41. (cont.) Description of primary resource. Expand box as necessary, or add continuation pages. This dwelling faces south and has an L-shaped footprint. It has as concrete masonry unit foundation, vinyl cladding, and a front-gable roof with asphalt shingles. It is three bays wide and two bays deep. A one-car overhead garage door occupies the third bay while a wood door with glazing occupies the first bay. A pair of six-over-six vinyl
This dwelling faces south and is in the west portion of the Survey Area. It has an ornamental lawn and concrete driveway. No outbuildings were observed. 41. (cont.) Description of primary resource. Expand box as necessary, or add continuation pages. This dwelling faces south and has an L-shaped footprint. It has as concrete masonry unit foundation, vinyl cladding, and a front-gable roof with asphalt shingles. It is three bays wide and two bays deep. A one-car overhead
This dwelling faces south and is in the west portion of the Survey Area. It has an ornamental lawn and concrete driveway. No outbuildings were observed. 41. (cont.) Description of primary resource. Expand box as necessary, or add continuation pages. This dwelling faces south and has an L-shaped footprint. It has as concrete masonry unit foundation, vinyl cladding, and a front-gable roof with asphalt shingles. It is three bays wide and two bays deep. A one-car overhead garage door occupies the third bay while a wood door with glazing occupies the first bay. A pair of six-over-six vinyl
This dwelling faces south and is in the west portion of the Survey Area. It has an ornamental lawn and concrete driveway. No outbuildings were observed. 41. (cont.) Description of primary resource. Expand box as necessary, or add continuation pages. This dwelling faces south and has an L-shaped footprint. It has as concrete masonry unit foundation, vinyl cladding, and a front-gable roof with asphalt shingles. It is three bays wide and two bays deep. A one-car overhead garage door occupies the third bay while a wood door with glazing occupies the first bay. A pair of six-over-six vinyl
This dwelling faces south and is in the west portion of the Survey Area. It has an ornamental lawn and concrete driveway. No outbuildings were observed. 41. (cont.) Description of primary resource. Expand box as necessary, or add continuation pages. This dwelling faces south and has an L-shaped footprint. It has as concrete masonry unit foundation, vinyl cladding, and a front-gable roof with asphalt shingles. It is three bays wide and two bays deep. A one-car overhead garage door occupies the third bay while a wood door with glazing occupies the first bay. A pair of six-over-six vinyl
This dwelling faces south and is in the west portion of the Survey Area. It has an ornamental lawn and concrete driveway. No outbuildings were observed. 41. (cont.) Description of primary resource. Expand box as necessary, or add continuation pages. This dwelling faces south and has an L-shaped footprint. It has as concrete masonry unit foundation, vinyl cladding, and a front-gable roof with asphalt shingles. It is three bays wide and two bays deep. A one-car overhead garage door occupies the third bay while a wood door with glazing occupies the first bay. A pair of six-over-six vinyl
This dwelling faces south and is in the west portion of the Survey Area. It has an ornamental lawn and concrete driveway. No outbuildings were observed. 41. (cont.) Description of primary resource. Expand box as necessary, or add continuation pages. This dwelling faces south and has an L-shaped footprint. It has as concrete masonry unit foundation, vinyl cladding, and a front-gable roof with asphalt shingles. It is three bays wide and two bays deep. A one-car overhead garage door occupies the third bay while a wood door with glazing occupies the first bay. A pair of six-over-six vinyl
This dwelling faces south and is in the west portion of the Survey Area. It has an ornamental lawn and concrete driveway. No outbuildings were observed. 41. (cont.) Description of primary resource. Expand box as necessary, or add continuation pages. This dwelling faces south and has an L-shaped footprint. It has as concrete masonry unit foundation, vinyl cladding, and a front-gable roof with asphalt shingles. It is three bays wide and two bays deep. A one-car overhead garage door occupies the third bay while a wood door with glazing occupies the first bay. A pair of six-over-six vinyl
This dwelling faces south and is in the west portion of the Survey Area. It has an ornamental lawn and concrete driveway. No outbuildings were observed. 41. (cont.) Description of primary resource. Expand box as necessary, or add continuation pages. This dwelling faces south and has an L-shaped footprint. It has as concrete masonry unit foundation, vinyl cladding, and a front-gable roof with asphalt shingles. It is three bays wide and two bays deep. A one-car overhead garage door occupies the third bay while a wood door with glazing occupies the first bay. A pair of six-over-six vinyl
This dwelling faces south and is in the west portion of the Survey Area. It has an ornamental lawn and concrete driveway. No outbuildings were observed. 41. (cont.) Description of primary resource. Expand box as necessary, or add continuation pages. This dwelling faces south and has an L-shaped footprint. It has as concrete masonry unit foundation, vinyl cladding, and a front-gable roof with asphalt shingles. It is three bays wide and two bays deep. A one-car overhead garage door occupies the third bay while a wood door with glazing occupies the first bay. A pair of six-over-six vinyl
This dwelling faces south and is in the west portion of the Survey Area. It has an ornamental lawn and concrete driveway. No outbuildings were observed. 41. (cont.) Description of primary resource. Expand box as necessary, or add continuation pages. This dwelling faces south and has an L-shaped footprint. It has as concrete masonry unit foundation, vinyl cladding, and a front-gable roof with asphalt shingles. It is three bays wide and two bays deep. A one-car overhead garage door occupies the third bay while a wood door with glazing occupies the first bay. A pair of six-over-six vinyl





1. Survey number: JP-AS-006-291		2. Survey Name: East Town (Original Joplin) Historic Survey Phase 1				
3. County: JASPER		4. Address 906		Street (name): E. Vall	ley Street	
5. City: Joplin	Vicinity			7. Township/Ra T: R:		
8. Historic name (if known):			9. Present/othe	r name (if known):	-	
10. Ownership: ✓ Private	Public 11	a. Historic use (if known): Domestic/Single Dwelling			11b. Current use: Domestic/Single Dwelling	
HISTORICAL INFORM	MATION	•		l l	· · · · ·	
12. Construction date: 2001		15. Architect:		,	18. Previously surveyed? Cite survey name in box 22 cont. (page 3)	
13. Significant date/period		16. Builder/contractor:		individual	19. On National Register? individual district Cite nomination name in box 22 cont. (page 3)	
14. Area(s) of significance:			17. Original or significant owner:		20. National Register eligible? ☐ individually eligible ☐ district potential ☐ C ☐ NC ✓ not eligible ☐ not determined	
21. History and significance or	·	page.	22. Sources of ir	nformation on continua	ation page. 🗹	
ARCHITECTURAL INFORMA	TION					
23. Category of property: ✓ building ☐ site ☐ structure ☐ object		30. Roof material: Asphalt		37. Windows: ✓ historic Pane arrangen		
24. Vernacular or property type: Bungalow/Bungaloid		31. Chimney placement: N/A	31. Chimney placement: N/A		38 Acreage (rural) Visible from public road? ✓	
25. Style:		32. Structural system: Frame		Addition(s)		
26. Plan shape Rectangular		33. Exterior wall cladding: Vinyl		Altered Moved Other	Date(s): Date(s): Date(s):	
27. No. of stories:	34. Foundation mate CMU			Endangered by	y:	
28. No. of bays (1st floor):		35. Basement type: Unknown		40. No. of outb	40. No. of outbuildings (describe in box 40 cont.):	
29. Roof type: Front-gabled		36. Front porch type/placement: Open, partial-width			scription of building features and ources on continuation page.	
OTHER						
42. Current owner/address:		43. Form prepared by (name and org.): Rosin Preservation, LLC Rachel Bard 1712 Holmes Kansas City, MO 64108 816-472-4950 rachelb@rosinpreservation.com			44. Survey date: 5/1/2018 45. Photographer: Brad Finch, f-stop Photography	
FOR SHPO USE						
Date entered in inventory:		Level of survey reconnaissance intensive		Additional rese	Additional research needed? yes no	
National Register Status: listed in listed distriction. Name:	rict	1	Other:	, -		
pending listing eligible (district) not determined	eligible (indiv	vidually)				

21. (cont.) History and significance. Expand box as necessary, or add continuation pages. This resource was constructed in 2001.
This resource is less than fifty years of age and it does not exhibit exception significance necessary to merit individual listing the National Register. It is not eligible.
22. (cont.) Sources of information. Expand box as necessary, or add continuation pages. Google Earth, 2018; Joplin City Directory, 1920-1968; United States Census, 1910-1940; Sanborn Map Company. Joplin, Jasper County, Missouri, 1884-1950.
40. (cont.) Description of environment and outbuildings. Expand box as necessary, or add continuation pages. This dwelling faces north and is in the west portion of the Survey Area. It has an ornamental lawn and concrete driveway. No outbuildings were observed.
41. (cont.) Description of primary resource. Expand box as necessary, or add continuation pages. This dwelling faces north and has rectangular footprint. It has as concrete masonry unit foundation, vinyl cladding, and a front-gable roof with asphalt shingles. It is three bays wide and five bays deep. A wood door with glazing
occupies the center bay while one-over-one vinyl windows occupies the remining bays. A front-gable roofed porch shelters the east two bays.





1. Survey number: JP-AS-006-292	2. Survey Name: East Town (Original Joplin) Historic Survey Phase 1				
3. County: JASPER	4. Address 908	Address 908 Street (name): E. Valley Street		ley Street	
5. City: Joplin Vicinity		<u>.</u>	7. Township/Ra		
8. Historic name (if known):		9. Present/other nam	ne (if known):		
10. Ownership: ☐ Public ☐ 118	a. Historic use (if known): Domestic/Single Dwelling		11b. Current u	se: ngle Dwelling	
HISTORICAL INFORMATION			1		
12. Construction date: 2001	15. Architect:			18. Previously surveyed? Cite survey name in box 22 cont. (page 3)	
13. Significant date/period	16. Builder/contractor:		19. On National Register? individual district Cite nomination name in box 22 cont. (page 3)		
14. Area(s) of significance:			individually	20. National Register eligible? individually eligible district potential reflection of the control of the con	
21. History and significance on continuation p	age.	22. Sources of information	ation on continua	ation page. ✓	
ARCHITECTURAL INFORMATION					
23. Category of property: ✓ building ☐ site ☐ structure ☐ object	Aspirali		37. Windows: ✓ historic replacement Pane arrangement 6/6 vinyl sash		
24. Vernacular or property type: Bungalow/Bungaloid	31. Chimney placement: N/A	31. Chimney placement: N/A		ural) ublic road? ✓	
25. Style:	32. Structural system: Frame		39. Changes (describe in box 41 cont.): Addition(s) Date(s): Altered Date(s):		
26. Plan shape Rectangular	33. Exterior wall cladding: Vinyl		Moved Other	Date(s): Date(s):	
27. No. of stories:	34. Foundation material CMU		Endangered b	y:	
28. No. of bays (1st floor): 3	35. Basement type: Unknown		40. No. of outbuildings (describe in box 40 cont.):		
29. Roof type: Front-gabled OTHER	36. Front porch type/placement: Veranda, partial-width			scription of building features and ources on continuation page.	
42. Current owner/address:	43. Form prepared by (name and org.): Rosin Preservation, LLC Rachel Barr 1712 Holmes Kansas City, MO 64108			44. Survey date: 5/1/2018 45. Photographer: Brad Finch, f-stop Photography	
FOR SHPO USE	816-472-4950 rachelb@	rosinpreservation.com	1		
Date entered in inventory:	Level of survey		Additional rese	aarch needed?	
Date entered in inventory.	Level of survey		Additional research needed? yes no		
National Register Status: listed in listed district Name: pending listing eligible (indiversity in the ligible district) not eligible pot determined	idually)	Other:			

21. (cont.) History and significance. Expand box as necessary, or add continuation pages. This resource was constructed in 2001.
This resource is less than fifty years of age and it does not exhibit exception significance necessary to merit individual listing the National Register. It is not eligible.
22. (cont.) Sources of information. Expand box as necessary, or add continuation pages. Google Earth, 2018; Joplin City Directory, 1920-1968; United States Census, 1910-1940; Sanborn Map Company. Joplin, Jasper County, Missouri, 1884-1950.
40. (cont.) Description of environment and outbuildings. Expand box as necessary, or add continuation pages. This dwelling faces north and is in the west portion of the Survey Area. It has an ornamental lawn and concrete driveway. No outbuildings were observed.
41. (cont.) Description of primary resource. Expand box as necessary, or add continuation pages. This dwelling faces north and has rectangular footprint. It has as concrete masonry unit foundation, vinyl cladding, and a front-gable roof with asphalt shingles. It is three bays wide and five bays deep. A wood door with glazing occupies the center bay while a six-over-six vinyl windows occupies the east bay. A vinyl bay window with fifteen-light center and four-over-four side segments occupies the west bay. A front-gable roofed porch shelters the west two bays.





1. Survey number: JP-AS-006-293	2. Survey Name: East	t Town (Original Joplin)	Historic Survey I	Phase 1	
3. County: JASPER	4. Address 917	Stree	eet (name): E. Valley Street		
5. City: Joplin Vicinity			7. Township/Ra	=	
8. Historic name (if known):		9. Present/other nam	e (if known):		
10. Ownership: ✓ Private □ Public □ HISTORICAL INFORMATION	1a. Historic use (if known): Domestic/Single Dwelling	1	11b. Current u Domestic/Si	ise: ingle Dwelling	
12. Construction date:	15. Architect:		18. Previously	curvoyod2	
2003	13. Aldilledt.	13. Alchitect.		Cite survey name in box 22 cont. (page 3)	
13. Significant date/period	16. Builder/contractor:	16. Builder/contractor:		19. On National Register? individual idistrict Cite nomination name in box 22 cont. (page 3)	
14. Area(s) of significance:	17. Original or significa	17. Original or significant owner:		20. National Register eligible? ☐ individually eligible ☐ district potential ☐ C ☐ NC ☑ not eligible ☐ not determined	
21. History and significance on continuation	page.	22. Sources of informa	ation on continua	ation page. 🗸	
ARCHITECTURAL INFORMATION					
23. Category of property: ✓ building ☐ site ☐ structure ☐ obje	30. Roof material: ct Asphalt	Asphalt		37. Windows: ✓ historic replacement Pane arrangement 6/6 vinyl sash	
24. Vernacular or property type: Bungalow/Bungaloid	31. Chimney placemer N/A	31. Chimney placement: N/A		38 Acreage (rural) Visible from public road? ✓	
25. Style:	32. Structural system: Frame		39. Changes (describe in box 41 cont.): Addition(s) Date(s): Altered Date(s):		
26. Plan shape L-shaped	Vinyl	,		Date(s): Date(s):	
27. No. of stories:	34. Foundation materia CMU			y:	
28. No. of bays (1st floor):	35. Basement type: Unknown		40. No. of outbuildings (describe in box 40 cont.):		
29. Roof type: Front-gabled	36. Front porch type/placement: Veranda, partial-width		41. Further description of building features and associated resources on continuation page.		
OTHER					
42. Current owner/address:	Rosin Preservation, LL 1712 Holmes Kansas City, MO 6410	43. Form prepared by (name and org.): Rosin Preservation, LLC Rachel Barrell Rach		44. Survey date:5/1/201845. Photographer:Brad Finch, f-stop Photography	
FOR SHPO USE				1	
Date entered in inventory:	Level of survey	intensive		earch needed?	
National Register Status:		Other:			
Name:					
□ pending listing □ eligible (indi □ eligible (district) □ not eligible □ not determined	ividually)				

21. (cont.) History and significance. Expand box as necessary, or add continuation pages. This resource was constructed in 2003.
This recourse is less than fifty years of one and it does not out it it assention circuitions are reconstructed many
This resource is less than fifty years of age and it does not exhibit exception significance necessary to merit individual listing the National Register. It is not eligible.
22. (cont.) Sources of information. Expand box as necessary, or add continuation pages. Google Earth, 2018; Joplin City Directory, 1920-1968; United States Census, 1910-1940; Sanborn Map Company. Joplin, Jasper County, Missouri, 1884-1950.
40. (cont.) Description of environment and outbuildings. Expand box as necessary, or add continuation pages. This dwelling faces south and is in the west portion of the Survey Area. It has an ornamental lawn and concrete driveway. A modern shed with vinyl siding northeast of the dwelling. It is less than fifty years of age and not eligible for listing.
41. (cont.) Description of primary resource. Expand box as necessary, or add continuation pages.
This dwelling faces south and has an L-shaped footprint. It has as concrete foundation, vinyl cladding, and a front-gable roof with asphalt shingles. It is three bays wide and two bays deep. A one-car overhead garage door occupies the first bay while a wood door with glazing occupies the third bay. A pair of six-over-six vinyl windows
fills the center bay. A front-gable roofed porch shelters the east three bays.







1. Survey number: JP-AS-006-294	2. Survey Name: Eas	Survey Name: East Town (Original Joplin) Historic Survey Phase 1			
3. County: JASPER	4. Address _{V48} - 1000 I	block	Street (name): E. Valley Street		
5. City: Joplin Vicinity			7. Township/Range/Section: T: R: S:		
8. Historic name (if known):		9. Present/other	r name (if known):		
10. Ownership: ☐ Private ✓ Public HISTORICAL INFORMATION	11a. Historic use (if known): Domestic/Single Dwellin		11b. Current use: Vacant/Not in Use		
12. Construction date:	15. Architect:		18. Previously surveyed?		
2010			Cite survey name in box 22 cont. (page 3)		
13. Significant date/period 1880 - 1970	16. Builder/contractors	:	19. On National Register? individual district Cite nomination name in box 22 cont. (page		
14. Area(s) of significance: Community Planning & Development, and Ethnic History/Black.	17. Original or signific	ant owner:	20. National Register eligible? ☐ individually eligible ☑ district potential ☐ C ☑ NC ☐ not eligible ☐ not determined		
21. History and significance on continuation	n page.	22. Sources of in	formation on continuation page.		
ARCHITECTURAL INFORMATION					
23. Category of property: ☐ building ✓ site ☐ structure ☐ obj	30. Roof material: ect N/A		37. Windows: historic replacement Pane arrangement N/A		
24. Vernacular or property type: Vacant Lot	31. Chimney placeme N/A	nt:	38 Acreage (rural) Visible from public road? ✓		
25. Style:	32. Structural system: N/A		39. Changes (describe in box 41 cont.): Addition(s) Date(s):		
26. Plan shape N/A	33. Exterior wall cladd	ling:	Altered Date(s): Moved Date(s): Other Date(s):		
27. No. of stories: N/A	34. Foundation materi N/A	al	Endangered by:		
28. No. of bays (1st floor):	35. Basement type: N/A		40. No. of outbuildings (describe in box 40 cont.):		
29. Roof type: N/A	36. Front porch type/p N/A	lacement:	41. Further description of building features ar associated resources on continuation page.		
OTHER	1				
42. Current owner/address:	43. Form prepared by Rosin Preservation, L 1712 Holmes Kansas City, MO 6410 816-472-4950 rachelb	LC Rache	44. Survey date: 5/1/2018 45. Photographer: Brad Finch, f-stop Photograp		
FOR SHPO USE					
Date entered in inventory:	Level of survey	intensive	Additional research needed?		
National Register Status: Iisted in listed district		Other:	,		
Name:					
□ pending listing □ eligible (included) □ eligible (district) □ not eligible □ not determined					

21. (cont.) History and significance. Expand box as necessary, or add continuation pages. The resources historically constructed on this lot were demolished c.2010. It remains vacant.
This resource has poor integrity due to the demolition of buildings previously constructed on the lot. This resource would be non-contributing to the East Joplin Residential Historic District, significant for its associations with the early residential development of Joplin, specifically the African American community. Areas of significance are Community Planning & Development, and Ethnic History/Black.
22. (cont.) Sources of information. Expand box as necessary, or add continuation pages.
Google Earth, 2018; Joplin City Directory, 1920-1968; United States Census, 1910-1940; Sanborn Map Company. Joplin, Jasper County, Missouri, 1884-1950.
40 (cost) Description of an irrament and outbuildings Europed boy as passessory or add costinuation pages
40. (cont.) Description of environment and outbuildings. Expand box as necessary, or add continuation pages. This dwelling faces south and is in the west portion of the Survey Area. It has an ornamental lawn and concrete driveway. A modern shed with vinyl siding northeast of the dwelling. It is less than fifty years of age and not eligible for listing.
41. (cont.) Description of primary resource. Expand box as necessary, or add continuation pages. This grassy lot is vacant.



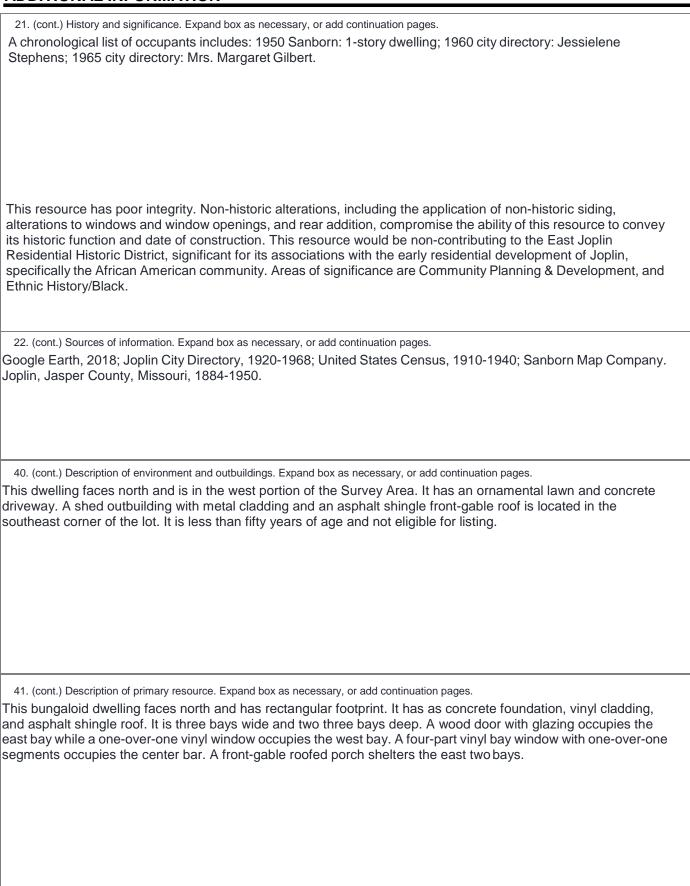
1. Survey number: JP-AS-006-295	2. Survey Name: East	Town (Original Joplin)	Historic Survey I	Phase 1	
3. County: JASPER	4. Address 1006	Stree	et (name): E. Valley Street		
5. City: Joplin Vicinity		<u> </u>	7. Township/Ra T: R:	=	
8. Historic name (if known):	<u></u>	9. Present/other nam	e (if known):		
10. Ownership: ✓ Private □ Public □ HISTORICAL INFORMATION	1a. Historic use (if known): Domestic/Single Dwelling	J	11b. Current u Domestic/Si	se: ingle Dwelling	
12. Construction date:	15. Architect:		19 Proviously	our ovod2	
2000	15. Alchitect.	13. Alcintect.		18. Previously surveyed? Cite survey name in box 22 cont. (page 3)	
13. Significant date/period 1880 - 1970	16. Builder/contractor:	16. Builder/contractor:		19. On National Register? individual district Cite nomination name in box 22 cont. (page 3)	
14. Area(s) of significance: Community Planning & Development, and Ethnic History/Black.	17. Original or significa	17. Original or significant owner:		20. National Register eligible? ☐ individually eligible ☑ district potential ☐ C ☑ NC ☐ not eligible ☐ not determined	
21. History and significance on continuation	page.	22. Sources of informa	ation on continua	ation page. 🗸	
ARCHITECTURAL INFORMATION					
23. Category of property: ✓ building ☐ site ☐ structure ☐ obje	Aspiran		37. Windows: ✓ historic replacement Pane arrangement 2/2 wood sash		
24. Vernacular or property type: Minimal Traditional	31. Chimney placemen	31. Chimney placement: N/A		38 Acreage (rural) Visible from public road? ✓	
25. Style: Minimal Traditional	32. Structural system: Frame		39. Changes (Addition(s) Altered		
26. Plan shape Rectangular	Vinyl	,		Date(s): Date(s): Date(s):	
27. No. of stories:	34. Foundation materia CMU	CMU		y:	
28. No. of bays (1st floor): 3	35. Basement type: Unknown		40. No. of outbuildings (describe in box 40 cont.):		
29. Roof type: Side-gabled	36. Front porch type/placement: Portico		41. Further description of building features and associated resources on continuation page.		
OTHER					
42. Current owner/address:	Rosin Preservation, LL 1712 Holmes Kansas City, MO 6410	43. Form prepared by (name and org.): Rosin Preservation, LLC Rachel Bard 1712 Holmes Kansas City, MO 64108 816-472-4950 rachelb@rosinpreservation.com		44. Survey date: 5/1/2018 45. Photographer: Brad Finch, f-stop Photography	
FOR SHPO USE					
Date entered in inventory:	Level of survey	intensive		earch needed?	
National Register Status:		Other:			
Name:					
pending listing eligible (indicated) not eligible (indicated) not determined	ividually)				

21. (cont.) History and significance. Expand box as necessary, or add continuation pages. This resource was constructed in 2000.
This resource is less than fifty years of age and it does not exhibit exception significance necessary to merit individual listing the National Register. This resource would be non-contributing to the East Joplin Residential Historic District, significant for its associations with the early residential development of Joplin, specifically the African American community. Areas of significance are Community Planning & Development, and Ethnic History/Black.
22. (cont.) Sources of information. Expand box as necessary, or add continuation pages. Google Earth, 2018; Joplin City Directory, 1920-1968; United States Census, 1910-1940; Sanborn Map Company. Joplin, Jasper County, Missouri, 1884-1950.
40. (cont.) Description of environment and outbuildings. Expand box as necessary, or add continuation pages. This dwelling faces north and is in the west portion of the Survey Area. It has an ornamental lawn and concrete driveway. No outbuildings were observed.
41. (cont.) Description of primary resource. Expand box as necessary, or add continuation pages. This dwelling faces north and has rectangular footprint. It has as concrete masonry unit foundation, vinyl cladding, and a side-gable roof with asphalt shingles. It is four bays wide and two bays deep. A wood door with glazing occupies the second bay while a one-car overhead garage door occupies the fourth bay. Pairs of two-over-two wood windows occupy the remaining bays. A front-gable roofed porch shelters the entrance bay.





1. Survey number: JP-AS-006-296	2. Survey Name: East	Town (Original Joplin)	Historic Survey I	Phase 1	
3. County: JASPER	4. Address 1014	Stree	et (name): E. Valley Street		
5. City: Joplin Vicinity			7. Township/Ra	=	
8. Historic name (if known):		9. Present/other nam		- -	
✓ Private	1a. Historic use (if known): Domestic/Single Dwelling	J	11b. Current u Domestic/Si	ise: ingle Dwelling	
HISTORICAL INFORMATION					
12. Construction date: 1945	15. Architect:	15. Architect:		18. Previously surveyed? Cite survey name in box 22 cont. (page 3)	
13. Significant date/period 1880 - 1970	16. Builder/contractor:	16. Builder/contractor:		19. On National Register? individual district Cite nomination name in box 22 cont. (page 3)	
14. Area(s) of significance: Community Planning & Development, and Ethnic History/Black.	17. Original or significa	17. Original or significant owner:		20. National Register eligible? ☐ individually eligible ☑ district potential ☐ C ☑ NC ☐ not eligible ☐ not determined	
21. History and significance on continuation	page.	22. Sources of informa	ation on continua	ation page. 🗸	
ARCHITECTURAL INFORMATION					
23. Category of property: ✓ building ☐ site ☐ structure ☐ objections.			37. Windows: ☐ historic		
24. Vernacular or property type: Bungalow/Bungaloid	31. Chimney placemen	nt:	38 Acreage (ru		
25. Style:	32. Structural system: Frame		39. Changes (describe in box 41 cont.): Addition(s) Date(s): Altered Date(s): Unknown		
26. Plan shape Rectangular	Vinyl	,		Date(s): Date(s):	
27. No. of stories:	34. Foundation materia Concrete			Endangered by:	
28. No. of bays (1st floor):	35. Basement type: Unknown		40. No. of outbuildings (describe in box 40 cont.):		
29. Roof type: Saltbox	36. Front porch type/placement: Veranda, partial-width		41. Further description of building features and associated resources on continuation page.		
OTHER					
42. Current owner/address:	Rosin Preservation, LL 1712 Holmes Kansas City, MO 6410	43. Form prepared by (name and org.): Rosin Preservation, LLC Rachel Barr 1712 Holmes Kansas City, MO 64108 816-472-4950 rachelb@rosinpreservation.com		44. Survey date: 5/1/2018 45. Photographer: Brad Finch, f-stop Photography	
FOR SHPO USE					
Date entered in inventory:	Level of survey	intensive		earch needed?	
National Register Status:	1	Other:	1		
Name:					
pending listing eligible (ind eligible (district) not eligible not determined	ividually)				









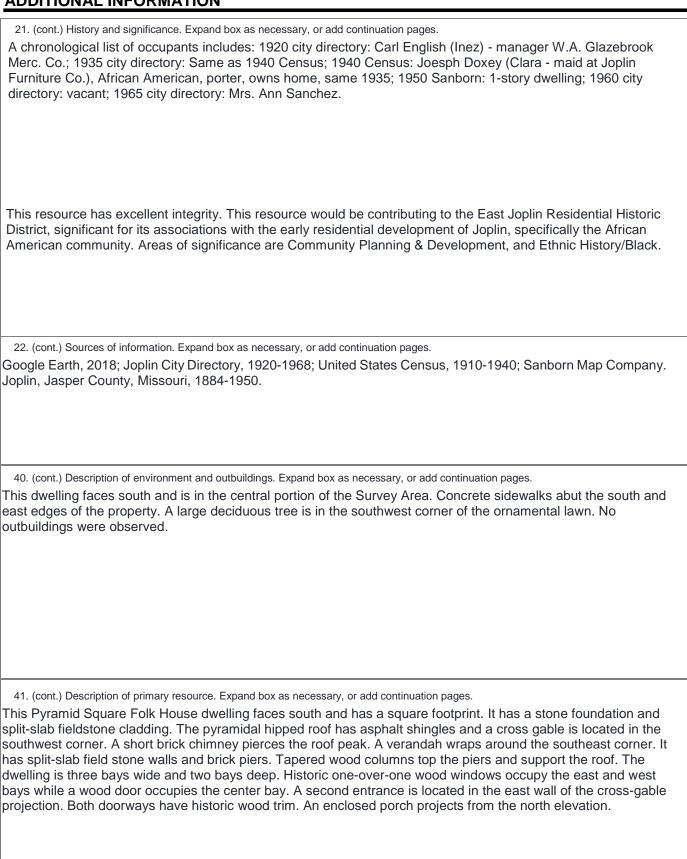
1. Survey number: JP-AS-006-297		2. Survey Name: East Town (Original Joplin) Historic Survey Phase 1				
3. County: JASPER 4. Address 1019			Street (name): E. Valley Street			
5. City: Joplin	Vicinity			7. Township/Ra T: R:	nge/Section: S:	
8. Historic name (if known):			9. Present/other	name (if known):	<u> </u>	
10. Ownership:	Public 11	a. Historic use (if known): Domestic/Single Dwelling			11b. Current use: Domestic/Single Dwelling	
HISTORICAL INFORM	ATION	•		I	· ·	
12. Construction date: 1980		15. Architect:		,	18. Previously surveyed? Cite survey name in box 22 cont. (page 3)	
13. Significant date/period 1880 - 1970		16. Builder/contractor:		individual	19. On National Register? individual district Cite nomination name in box 22 cont. (page 3)	
14. Area(s) of significance: Community Planning & Development, and Ethnic History/Black.		17. Original or significant owner:		individually		
21. History and significance on		page.	22. Sources of in	formation on continua	tion page.	
ARCHITECTURAL INFORMAT	ION					
23. Category of property: ✓ building ☐ site ☐ structure ☐ object		30. Roof material: Asphalt		37. Windows: ✓ historic Pane arrangem		
24. Vernacular or property type: Ranch		31. Chimney placement: N/A	31. Chimney placement: N/A		38 Acreage (rural) Visible from public road? ✓	
25. Style:		32. Structural system: Frame			describe in box 41 cont.): Date(s):	
26. Plan shape Rectangular		33. Exterior wall cladding: Brick, vinyl		Altered Moved Other	Date(s): Date(s): Date(s):	
27. No. of stories:			34. Foundation material Concrete		y:	
28. No. of bays (1st floor): 5		35. Basement type: None		40. No. of outb cont.):	40. No. of outbuildings (describe in box 40 cont.):	
29. Roof type: Side-gabled		36. Front porch type/placement: Veranda, partial-width			scription of building features and ources on continuation page.	
OTHER						
42. Current owner/address:		43. Form prepared by (name and org.): Rosin Preservation, LLC Rachel Barr 1712 Holmes Kansas City, MO 64108 816-472-4950 rachelb@rosinpreservation.com			44. Survey date: 5/1/2018 45. Photographer: Brad Finch, f-stop Photography	
FOR SHPO USE						
Date entered in inventory:		Level of survey		Additional rese	earch needed?	
National Register Status: listed in listed district Name: pending listing	eligible (indiv	ridually)	Other:	, ,		
eligible (district)	not eligible					

21. (cont.) History and significance. Expand box as necessary, or add continuation pages. This resource was constructed in 1980.
This resource is less than fifty years of age and it does not exhibit exception significance necessary to merit individual listing the National Register. This resource would be non-contributing to the East Joplin Residential Historic District, significant for its associations with the early residential development of Joplin, specifically the African American community. Areas of significance are Community Planning & Development, and Ethnic History/Black.
22. (cont.) Sources of information. Expand box as necessary, or add continuation pages. Google Earth, 2018; Joplin City Directory, 1920-1968; United States Census, 1910-1940; Sanborn Map Company. Joplin, Jasper County, Missouri, 1884-1950.
40. (cont.) Description of environment and outbuildings. Expand box as necessary, or add continuation pages. This dwelling faces south and is in the central portion of the Survey Area. It has an ornamental lawn and concrete driveway. No outbuildings were observed.
41. (cont.) Description of primary resource. Expand box as necessary, or add continuation pages. This one-story Ranch type house faces south. It has a poured concrete foundation and a side-gabled roof with asphalt shingles. The lower half of the exterior has brick veneer cladding and the upper half is clad with vinyl siding. A one-story, partial-width porch with a front-gabled roof with asphalt shingles and vinyl cladding in the gable spans the west portion of the primary elevation. The porch has a poured concrete slab and vinyl support posts. The primary elevation has five bays; the two west bays are sheltered by the porch. The three east bays each contain a one-over-one metal window with shutters. The second-from-west bay contains a wood door. The west bay contains a pair of one-over-one metal windows with shutters. A carport with a side-gabled roof extends from the east elevation. The carport has vinyl support posts and an attached shed with vinyl siding.





1. Survey number: JP-AS-006-298	2. Survey Name: East	t Town (Original Joplin)	Historic Survey F	Phase 1	
3. County: JASPER	4. Address 1023	Stree	Street (name): E. Valley Street		
5. City: Joplin Vicinity		l-	7. Township/Range/Section: T: R: S:		
8. Historic name (if known):	1	9. Present/other nam	e (if known):		
✓ Private	1a. Historic use (if known): Domestic/Single Dwelling)	11b. Current u Domestic/Si	se: ingle Dwelling	
HISTORICAL INFORMATION	AE Analitanti		40. Danierali		
12. Construction date: 1915	15. Architect:		18. Previously surveyed? Cite survey name in box 22 cont. (page 3)		
13. Significant date/period 1880 - 1970	16. Builder/contractor:		19. On National Register? ☐ individual ☐ district Cite nomination name in box 22 cont. (page 3)		
14. Area(s) of significance: Community Planning & Development, and Ethnic History/Black.	17. Original or significant owner:		20. National Register eligible? ☐ individually eligible ☑ district potential ☑ C ☐ NC ☐ not eligible ☐ not determined		
21. History and significance on continuation	page.	22. Sources of informa	ation on continua	ation page. 🗸	
ARCHITECTURAL INFORMATION					
23. Category of property: ✓ building ☐ site ☐ structure ☐ obje	30. Roof material: ct Asphalt		37. Windows: ✓ historic replacement Pane arrangement 1/1 wood sash		
24. Vernacular or property type: Pyramid Square	31. Chimney placement: Center, straddle ridge		38 Acreage (rural) Visible from public road? ✓		
25. Style:	32. Structural system: Frame		39. Changes (describe in box 41 cont.): Addition(s) Date(s):		
26. Plan shape Square	33. Exterior wall claddi Stone	ing:	Altered Date(s): Moved Date(s): Other Date(s):		
27. No. of stories:	34. Foundation materia Stucco	al	Endangered by:		
28. No. of bays (1st floor):	35. Basement type: Unknown	40. No. of outbuildings (describe in box 40 cont.):		ouildings (describe in box 40	
29. Roof type: Pyramidal	36. Front porch type/pl Wraparound, open, p				
OTHER					
42. Current owner/address:	Rosin Preservation, LL 1712 Holmes Kansas City, MO 6410	43. Form prepared by (name and org.): Rosin Preservation, LLC Rachel Barn 1712 Holmes Kansas City, MO 64108 816-472-4950 rachelb@rosinpreservation.com		44. Survey date: 5/1/2018 45. Photographer: Brad Finch, f-stop Photography	
FOR SHPO USE					
Date entered in inventory:	Level of survey				
National Register Status:		Other:			
Name:					
pending listing eligible (indicated) not eligible (indicated) not eligible not determined	ividually)				







1. Survey number: JP-AS-006-299	2. Survey Name: East	Town (Original Jo	plin) Historic Survey Phas	se 1		
3. County: JASPER	4. Address ₁₀₂₄		Street (name): E. Valley Street			
5. City: Joplin Vicinity			7. Township/Range	7. Township/Range/Section: T: R: S:		
8. Historic name (if known):		9. Present/other	name (if known):			
10. Ownership:	1a. Historic use (if known): Domestic/Single Dwelling		11b. Current use: Domestic/Single	Dwelling		
HISTORICAL INFORMATION			1			
12. Construction date:	15. Architect:		18. Previously surveyed? Cite survey name in box 22 cont. (page 3)			
13. Significant date/period 1880 - 1970	16. Builder/contractor:		individual	19. On National Register? individual district Cite nomination name in box 22 cont. (page 3)		
14. Area(s) of significance: Community Planning & Development, and Ethnic History/Black.	17. Original or significant owner:		individually elig			
21. History and significance on continuation	page.	22. Sources of in	formation on continuation	page. ✓		
ARCHITECTURAL INFORMATION						
23. Category of property: ✓ building ☐ site ☐ structure ☐ objections.	30. Roof material: Asphalt 37. Windows: ✓ historic replacement Pane arrangement 6/6, 1/1 vinyl sash					
24. Vernacular or property type: Ranch	31. Chimney placement: N/A	31. Chimney placement: N/A		38 Acreage (rural) Visible from public road? ✓		
25. Style:	32. Structural system: Frame			39. Changes (describe in box 41 cont.): Addition(s) Date(s): Altered Date(s):		
26. Plan shape Rectangular	33. Exterior wall cladding Wood	33. Exterior wall cladding: Wood		Moved Date(s): Other Date(s):		
27. No. of stories:	34. Foundation material CMU		Endangered by:			
28. No. of bays (1st floor):	35. Basement type: Unknown		40. No. of outbuildings (describe in box 40 cont.):			
29. Roof type: Side-gabled OTHER	36. Front porch type/plac Stoop	cement:	41. Further description of building features an associated resources on continuation page.			
42. Current owner/address:	Rosin Preservation, LLC 1712 Holmes Kansas City, MO 64108	servation, LLC Rachel Barnhart nes 45.		. Survey date: 5/1/2018 . Photographer: ad Finch, f-stop Photography		
FOR SHPO USE						
Date entered in inventory:	Level of survey reconnaissance			h needed?		
National Register Status: I listed		Other:				

ADDITIONAL INI ORMATION
21. (cont.) History and significance. Expand box as necessary, or add continuation pages. This resource was constructed in 1981.
This resource is less than fifty years of age and it does not exhibit exception significance necessary to merit individual listing the National Register. This resource would be non-contributing to the East Joplin Residential Historic District, significant for its associations with the early residential development of Joplin, specifically the African American community. Areas of significance are Community Planning & Development, and Ethnic History/Black.
22. (cont.) Sources of information. Expand box as necessary, or add continuation pages. Google Earth, 2018; Joplin City Directory, 1920-1968; United States Census, 1910-1940; Sanborn Map Company. Joplin, Jasper County, Missouri, 1884-1950.
40. (cont.) Description of environment and outbuildings. Expand box as necessary, or add continuation pages. This dwelling faces north and is in the central portion of the Survey Area. It has an ornamental lawn and concrete sidewalks abut the north and east edges of the property. No outbuildings were observed.
41. (cont.) Description of primary resource. Expand box as necessary, or add continuation pages. This Ranch dwelling faces north and has a rectangular footprint. It has a concrete masonry unit foundation, wood cladding, and a side-gable roof with asphalt shingles. It is four bays wide and two bays deep. A set of paired, six-over-six vinyl windows occupies the first bay while a wood door with glazing occupies the second bay. One-over-one vinyl windows occupy the remaining bays. All windows have false shutters. The entrance has a concrete stoop.





1. Survey number: JP-AS-006-300		2. Survey Name: East Town (Original Joplin) Historic Survey Phase 1				
3. County: JASPER		4. Address 1101	Stree	Street (name): E. Valley Street		
5. City: Joplin	icinity			7. Township/Ra	=	
8. Historic name (if known):			9. Present/other nam	ne (if known):		
10. Ownership: Private Pub	lic 11	a. Historic use (if known): Domestic/Single Dwelling	` '		11b. Current use: Domestic/Single Dwelling	
HISTORICAL INFORMATI	ON	<u> </u>			· · · · · · · · · · · · · · · · · · ·	
12. Construction date:		15. Architect:		18. Previously	surveyed?	
1980				Cite survey na	me in box 22 cont. (page 3)	
13. Significant date/period		16. Builder/contractor:	16. Builder/contractor:		19. On National Register?	
1880 - 1970				individual	district	
				Cite nomination	on name in box 22 cont. (page 3)	
14. Area(s) of significance:		17. Original or significar	nt owner:		egister eligible?	
Community Planning & Developmer	nt, and				individually eligible ✓ district potential ✓ C ✓ NC	
Ethnic History/Black.				not eligible not determined		
21. History and significance on contin	nuation p	oage.	22. Sources of inform	ation on continua	ation page. 🗸	
ARCHITECTURAL INFORMATION						
23. Category of property:		30. Roof material:		37. Windows:		
✓ building ☐ site ☐ structure	objec	Asphalt		historic replacement Pane arrangement 1/1 metal sash		
				Pane arranger	nent i/i metai sasn	
24. Vernacular or property type: Ranch		31. Chimney placement N/A	t:	38 Acreage (rural) Visible from public road? ✓		
25. Style:		32. Structural system: Frame		39. Changes (describe in box 41 cont.): Addition(s) Date(s):		
26. Plan shape Rectangular		33. Exterior wall cladding: Brick, vinyl		Altered Moved Other	Date(s): Date(s): Date(s):	
27. No. of stories:		34. Foundation material Concrete	I	Endangered b	y:	
28. No. of bays (1st floor):		35. Basement type: None		40. No. of outbuildings (describe in box 40 cont.):		
29. Roof type: Side-gabled				41. Further description of building features and associated resources on continuation page. ✓		
OTHER						
42. Current owner/address:			43. Form prepared by (name and org.):		44. Survey date:	
			Rosin Preservation, LLC Rachel Barr		5/1/2018	
		1712 Holmes Kansas City, MO 64108	2		45. Photographer:	
		816-472-4950 rachelb@		Brad Finch, f-stop Photograp		
FOR SHPO USE			·			
Date entered in inventory:		Level of survey		Additional research needed?		
Zate sinolog in inventory.		□ reconnaissance □ intensive □ yes □ no				
National Register Status:			Other:			
Name:						
pending listing eligil	ole (indiv	idually)				
eligible (district) not e	eligible					

21. (cont.) History and significance. Expand box as necessary, or add continuation pages. This resource was constructed in 1980.
This resource is less than fifty years of age and it does not exhibit exception significance necessary to merit individual listing the National Register. This resource would be non-contributing to the East Joplin Residential Historic District, significant for its associations with the early residential development of Joplin, specifically the African American community. Areas of significance are Community Planning & Development, and Ethnic History/Black.
22. (cont.) Sources of information. Expand box as necessary, or add continuation pages. Google Earth, 2018; Joplin City Directory, 1920-1968; United States Census, 1910-1940; Sanborn Map Company. Joplin, Jasper County, Missouri, 1884-1950.
40. (cont.) Description of environment and outbuildings. Expand box as necessary, or add continuation pages. This dwelling faces south and is in the central portion of the Survey Area. It has an ornamental lawn and concrete driveway. No outbuildings were observed.
41. (cont.) Description of primary resource. Expand box as necessary, or add continuation pages. This one-story Ranch type house faces south. It has a poured concrete foundation and a side-gabled roof with asphalt shingles. The lower half of the exterior has brick veneer cladding and the upper half is clad with vinyl siding. A one-story, partial-width porch with a front-gabled roof with asphalt shingles and vinyl cladding in the gable spans the west portion of the primary elevation. The porch has a poured concrete slab and vinyl support posts. The primary elevation has four bays; the two west bays are sheltered by the porch. The two east bays each contain a one-over-one metal window with shutters. The second-from-west bay contains a wood door. The west bay contains a pair of one-over-one metal windows with shutters. A carport with a side-gabled roof extends from the east elevation. The carport has vinyl support posts and an attached shed with vinylsiding.





1. Survey number: JP-AS-006-301		2. Survey Name: East Town (Original Joplin) Historic Survey Phase 1				
3. County: JASPER		4. Address 1102	Stre	Street (name): E. Valley Street		
5. City: Joplin	Vicinity		·	7. Township/Ra	_	
8. Historic name (if known):			9. Present/other nar	ne (if known):	-	
10. Ownership: Private P	ublic 11	a. Historic use (if known): Domestic/Single Dwelling	` '		11b. Current use: Vacant/Not in Use	
HISTORICAL INFORMA	TION					
12. Construction date: 2005		15. Architect:			18. Previously surveyed? Cite survey name in box 22 cont. (page 3)	
13. Significant date/period 1880 - 1970		16. Builder/contractor:		individual	19. On National Register? individual idistrict Cite nomination name in box 22 cont. (page 3)	
14. Area(s) of significance: Community Planning & Development, and Ethnic History/Black.		17. Original or significat	nt owner:	20. National R individually district pote not eligible	ential C 🗸 NC	
21. History and significance on co	ntinuation p	page.	22. Sources of inform	ation on continua	ation page. 🗹	
ARCHITECTURAL INFORMATIO	N					
23. Category of property: ☐ building ✓ site ☐ structure ☐ object				37. Windows: historic replacement Pane arrangement N/A		
24. Vernacular or property type: Vacant Lot		31. Chimney placement	t:	38 Acreage (rural) Visible from public road? ✓		
25. Style:		32. Structural system: N/A		39. Changes (Addition(s)	39. Changes (describe in box 41 cont.): Addition(s) Date(s): Altered Date(s):	
26. Plan shape N/A		33. Exterior wall claddin N/A	·		Date(s): Date(s): Date(s):	
27. No. of stories: N/A		34. Foundation material N/A	l	Endangered b	y:	
28. No. of bays (1st floor):		35. Basement type: N/A		40. No. of outbuildings (describe in box 40 cont.):		
29. Roof type: N/A		36. Front porch type/placement: N/A		41. Further description of building features and associated resources on continuation page. ✓		
OTHER						
42. Current owner/address:		43. Form prepared by (name and org.): Rosin Preservation, LLC Rachel Bare 1712 Holmes Kansas City, MO 64108 816-472-4950 rachelb@rosinpreservation.com		45. Photographer: Brad Finch, f-stop Photograph		
FOR SHPO USE		·			•	
Date entered in inventory:		Level of survey reconnaissance			Additional research needed?	
National Register Status: Iisted in listed district			Other:		-	
Name:						
	igible (indiv ot eligible	ridually)				

21. (cont.) History and significance. Expand box as necessary, or add continuation pages.
The resources historically constructed on this lot were demolished c.2005. It remains vacant.
This resource has poor integrity due to the demolition of buildings previously constructed on the lot. This resource would be non-contributing to the East Joplin Residential Historic District, significant for its associations with the early residential development of Joplin, specifically the African American community. Areas of significance are
Community Planning & Development, and Ethnic History/Black.
22. (cont.) Sources of information. Expand box as necessary, or add continuation pages.
Google Earth, 2018; Joplin City Directory, 1920-1968; United States Census, 1910-1940; Sanborn Map Company. Joplin, Jasper County, Missouri, 1884-1950.
40. (cont.) Description of environment and outbuildings. Expand box as necessary, or add continuation pages. This dwelling faces north and is in the central portion of the Survey Area. It has an ornamental lawn and concrete sidewalks abut the north and west edges of the property.
sidewalks abut the north and west edges of the property.
41. (cont.) Description of primary resource. Expand box as necessary, or add continuation pages.
This grassy lot is vacant. A concrete sidewalk abuts the north and west edges of the property.



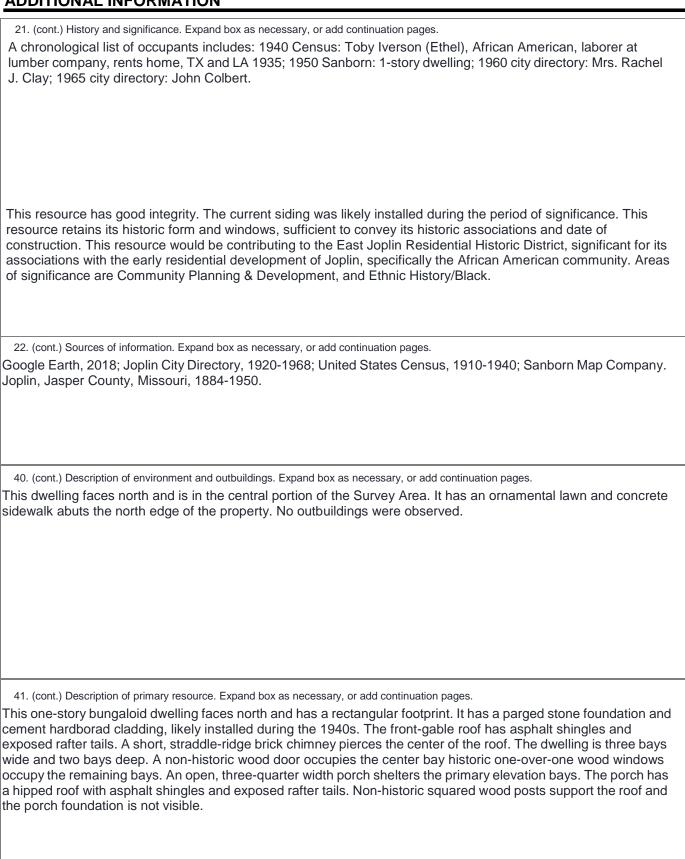
1. Survey number: JP-AS-006-302	2. Survey Name: East	Survey Name: East Town (Original Joplin) Historic Survey Phase 1			
3. County: JASPER	4. Address 1107	Stree	eet (name): E. Valley Street		
5. City: Joplin Vicinity		· · · · · · · · · · · · · · · · · · ·	7. Township/Ra T: R:	=	
8. Historic name (if known):		9. Present/other nam	e (if known):		
10. Ownership: ✓ Private □ Public □ HISTORICAL INFORMATION	1a. Historic use (if known): Domestic/Single Dwelling		11b. Current u Domestic/Si	se: ngle Dwelling	
12. Construction date:	15. Architect:		19 Proviously	oursoyed?	
1980	15. Alchitect.		18. Previously surveyed? Cite survey name in box 22 cont. (page 3)		
13. Significant date/period	16. Builder/contractor:	16. Builder/contractor:		19. On National Register?	
1880 - 1970			individual Cite nominatio	district on name in box 22 cont. (page 3)	
14. Area(s) of significance:	17. Original or significa	int owner:		egister eligible?	
Community Planning & Development, and Ethnic History/Black.			individually eligible ✓ district potential ✓ not eligible ✓ not determined		
21. History and significance on continuation	page.	22. Sources of informa	ation on continua	ation page. 🗸	
ARCHITECTURAL INFORMATION					
23. Category of property: ✓ building ☐ site ☐ structure ☐ obje	Aspirali		37. Windows: ✓ historic		
24. Vernacular or property type: Ranch	31. Chimney placemer N/A	nt:	38 Acreage (rural) Visible from public road? ✓		
25. Style:	32. Structural system: Frame		39. Changes (describe in box 41 cont.): Addition(s) Date(s): Altered Date(s):		
26. Plan shape Rectangular	33. Exterior wall claddi Brick, vinyl			Date(s): Date(s):	
27. No. of stories:	34. Foundation materia Concrete	al	Endangered b	y:	
28. No. of bays (1st floor):	35. Basement type: None	The second secon		40. No. of outbuildings (describe in box 40 cont.):	
29. Roof type: Side-gabled	36. Front porch type/placement: Veranda, partial-width		41. Further description of building features and associated resources on continuation page.		
OTHER					
42. Current owner/address:		43. Form prepared by (name and org.):		44. Survey date:	
	Rosin Preservation, LL 1712 Holmes	.C Rachel Barr	nhart	5/1/2018	
	Kansas City, MO 6410	Kansas City, MO 64108 816-472-4950 rachelb@rosinpreservation.com		45. Photographer: Brad Finch, f-stop Photography	
FOR SHPO USE	0.0 1.000				
Date entered in inventory:	Level of survey reconnaissance	☐ intensive		earch needed? no	
National Register Status:		Other:			
Name:					
☐ pending listing ☐ eligible (indi☐ eligible (district) ☐ not eligible ☐ not determined	ividually)				

21. (cont.) History and significance. Expand box as necessary, or add continuation pages. This resource was constructed in 1980.
This resource is less than fifty years of age and it does not exhibit exception significance necessary to merit individual listing the National Register. This resource would be non-contributing to the East Joplin Residential Historic District, significant for its associations with the early residential development of Joplin, specifically the African American community. Areas of significance are Community Planning & Development, and Ethnic History/Black.
22. (cont.) Sources of information. Expand box as necessary, or add continuation pages. Google Earth, 2018; Joplin City Directory, 1920-1968; United States Census, 1910-1940; Sanborn Map Company. Joplin, Jasper County, Missouri, 1884-1950.
40. (cont.) Description of environment and outbuildings. Expand box as necessary, or add continuation pages. This dwelling faces south and is in the central portion of the Survey Area. It has an ornamental lawn and concrete driveway. No outbuildings were observed.
41. (cont.) Description of primary resource. Expand box as necessary, or add continuation pages. This one-story Ranch type house faces south. It has a poured concrete foundation and a side-gabled roof with asphalt shingles. The lower half of the exterior has brick veneer cladding and the upper half is clad with vinyl siding. A one-story, partial-width porch with a front-gabled roof with asphalt shingles and vinyl cladding in the gable spans the west portion of the primary elevation. The porch has a poured concrete slab and vinyl support posts. The primary elevation has four bays; the two west bays are sheltered by the porch. The two east bays each contain a one-over-one metal window with shutters. The second-from-west bay contains a wood door. The west bay contains a pair of one-over-one metal windows with shutters. A carport with a side-gabled roof extends from the east elevation. The carport has vinyl support posts and an attached shed with vinylsiding.





1. Survey number: JP-AS-006-303		2. Survey Name: East Town (Original Joplin) Historic Survey Phase 1				
3. County: JASPER		4. Address 1110	Stre	Street (name): E. Valley Street		
5. City: Joplin	/icinity			7. Township/Ra	=	
8. Historic name (if known):			9. Present/other nar	ne (if known):	-	
10. Ownership: Private Dub	lic 11	a. Historic use (if known): Domestic/Single Dwelling	` ′		11b. Current use: Domestic/Single Dwelling	
HISTORICAL INFORMATI	ON					
12. Construction date: 1920		15. Architect:			18. Previously surveyed? Cite survey name in box 22 cont. (page 3)	
13. Significant date/period 1880 - 1970		16. Builder/contractor:		individual	19. On National Register? individual district Cite nomination name in box 22 cont. (page 3)	
14. Area(s) of significance: Community Planning & Developmer Ethnic History/Black.	nt, and	17. Original or significar	nt owner:	20. National R individually district pote not eligible	ential C NC	
21. History and significance on conti	nuation p	page.	22. Sources of inform	nation on continua	ation page. 🗸	
ARCHITECTURAL INFORMATION						
23. Category of property: ✓ building ☐ site ☐ structure ☐ object		Aspirali		37. Windows: ✓ historic replacement Pane arrangement 1/1 wood sash		
24. Vernacular or property type: Bungalow/Bungaloid		31. Chimney placement Center, straddle ridge		38 Acreage (rural) Visible from public road? ✓		
25. Style:		32. Structural system: Frame		39. Changes (Addition(s)	39. Changes (describe in box 41 cont.): Addition(s) Date(s): Altered Date(s): c.1940 Moved Date(s): Other Date(s):	
26. Plan shape T-shaped		33. Exterior wall claddin Hardboard				
27. No. of stories:		34. Foundation material Stone	l	Endangered b	y:	
28. No. of bays (1st floor):		35. Basement type: Unknown		40. No. of outbuildings (describe in box 40 cont.):		
29. Roof type: Front-gabled		36. Front porch type/placement: Veranda, full-width		41. Further description of building features and associated resources on continuation page.		
OTHER						
42. Current owner/address:		43. Form prepared by (name and org.): Rosin Preservation, LLC Rachel Barr 1712 Holmes Kansas City, MO 64108 816-472-4950 rachelb@rosinpreservation.com		45. Photographer: Brad Finch, f-stop Photograph		
FOR SHPO USE		•				
Date entered in inventory:		Level of survey reconnaissance intensive		Additional research needed?		
National Register Status: ☐ listed ☐ in listed district			Other:			
Name:						
	ble (indiv eligible	ridually)				







1. Survey number: JP-AS-006-304	Survey Name: East Town (Original Joplin) Historic Survey Phase 1			
3. County: JASPER	4. Address 1112	Stree	et (name): E. Valley Street	
5. City: Joplin Vicinity			7. Township/Ra	=
8. Historic name (if known):	-	9. Present/other nam	e (if known):	
10. Ownership: Private Public 11 HISTORICAL INFORMATION	A. Historic use (if known): Domestic/Single Dwelling		11b. Current u Domestic/Si	se: ingle Dwelling
12. Construction date:	15. Architect:		19 Proviously	oursoyed?
1980	15. Alchitect.		18. Previously surveyed? Cite survey name in box 22 cont. (page 3)	
13. Significant date/period	16. Builder/contractor:		19. On National Register?	
1880 - 1970			individual Cite nominatio	district in hox 22 cont. (page 3)
14. Area(s) of significance:	17. Original or significa	int owner:	20. National R	egister eligible?
Community Planning & Development, and Ethnic History/Black.			district pote	ential C 🗸 NC
21. History and significance on continuation	page.	22. Sources of informa	ation on continua	ation page. 🗸
ARCHITECTURAL INFORMATION				
23. Category of property: ✓ building ☐ site ☐ structure ☐ object	Aspirali		37. Windows: ✓ historic	
24. Vernacular or property type: Ranch	31. Chimney placemen N/A	nt:	38 Acreage (rural) Visible from public road? ✓	
25. Style:	32. Structural system: Frame		39. Changes (describe in box 41 cont.): Addition(s) Date(s): Altered Date(s):	
26. Plan shape Rectangular	33. Exterior wall cladding Brick, vinyl			Date(s): Date(s): Date(s):
27. No. of stories:	34. Foundation materia Concrete	al	Endangered b	y:
28. No. of bays (1st floor):	35. Basement type: None		40. No. of outbuildings (describe in box 40 cont.):	
29. Roof type: Side-gabled	36. Front porch type/placement: Veranda, partial-width		41. Further description of building features and associated resources on continuation page.	
OTHER				
42. Current owner/address:	43. Form prepared by (44. Survey date:
	Rosin Preservation, LL 1712 Holmes	.C Rachel Barr	nhart	5/1/2018
	Kansas City, MO 64108		45. Photographer: Brad Finch, f-stop Photographer	
FOR SHPO USE	816-472-4950 rachelb@	@rosinpreservation.com	<u> </u>	, , , , , ,
Date entered in inventory:	Level of survey	☐ intensive		earch needed?
National Register Status: Ilsted In listed district	l	Other:		
Name:				
pending listing eligible (individual pending listing not eligible (individual pending pending listing not eligible not determined	vidually)			

21. (cont.) History and significance. Expand box as necessary, or add continuation pages. This resource was constructed in 1980.
This resource is less than fifty years of age and it does not exhibit exception significance necessary to merit individual listing the National Register. This resource would be non-contributing to the East Joplin Residential Historic District, significant for its associations with the early residential development of Joplin, specifically the African American community. Areas of significance are Community Planning & Development, and Ethnic History/Black.
22. (cont.) Sources of information. Expand box as necessary, or add continuation pages. Google Earth, 2018; Joplin City Directory, 1920-1968; United States Census, 1910-1940; Sanborn Map Company. Joplin, Jasper County, Missouri, 1884-1950.
40. (cont.) Description of environment and outbuildings. Expand box as necessary, or add continuation pages. This dwelling faces north and is in the central portion of the Survey Area. It has an ornamental lawn and concrete driveway. No outbuildings were observed.
41. (cont.) Description of primary resource. Expand box as necessary, or add continuation pages. This one-story Ranch type house faces north. It has a poured concrete foundation and a side-gabled roof with asphalt shingles. The lower half of the exterior has brick veneer cladding and the upper half is clad with vinyl siding. A one-story, partial-width porch with a front-gabled roof with asphalt shingles and vinyl cladding in the gable spans the west portion of the primary elevation. The porch has a poured concrete slab and vinyl support posts. The primary elevation has four bays; the two west bays are sheltered by the porch. The two east bays each contain a one-over-one metal window with shutters. The second-from-west bay contains a wood door. The west bay contains a pair of one-over-one metal windows with shutters. A carport with a side-gabled roof extends from the east elevation. The carport has vinyl support posts and an attached shed with vinyl siding





1. Survey number: JP-AS-006-305		2. Survey Name: East Town (Original Joplin) Historic Survey Phase 1				
3. County: JASPER		4. Address 1115	Stre	Street (name): E. Valley Street		
5. City: Joplin	/icinity		<u> </u>	7. Township/Ra	=	
8. Historic name (if known):		l	9. Present/other nan	ne (if known):		
10. Ownership: Private Dub	lic 11	a. Historic use (if known): Domestic/Single Dwelling	` ′		11b. Current use: Domestic/Single Dwelling	
HISTORICAL INFORMAT	ON					
12. Construction date:		15. Architect:		18. Previously	•	
1980				Cite survey na	me in box 22 cont. (page 3)	
13. Significant date/period		16. Builder/contractor:		19. On Nation	al Register?	
1880 - 1970				individual	district	
				Cite nomination	on name in box 22 cont. (page 3)	
14. Area(s) of significance:		17. Original or significar	nt owner:		legister eligible?	
Community Planning & Developme	nt, and				individually eligible ✓ district potential not eligible not determined	
Ethnic History/Black.						
21. History and significance on conti	nuation p	page.	22. Sources of inform	ation on continua	ation page. 🗸	
ARCHITECTURAL INFORMATION						
23. Category of property:		30. Roof material:	30. Roof material:		37. Windows:	
✓ building ☐ site ☐ structure	objec	Asphalt		✓ historic replacementPane arrangement 1/1 metal sash		
				i alle allaligei	nent i/i metai sasii	
24. Vernacular or property type: Ranch		31. Chimney placement N/A	t:		38 Acreage (rural) Visible from public road? ✓	
25. Style:		32. Structural system: Frame		39. Changes (describe in box 41 cont.): Addition(s) Date(s): Altered Date(s):		
26. Plan shape Rectangular		33. Exterior wall claddin Brick, vinyl	33. Exterior wall cladding: Brick, vinyl		Date(s): Date(s): Date(s):	
27. No. of stories:		34. Foundation material Concrete	I	Endangered b	y:	
28. No. of bays (1st floor):		35. Basement type: None		40. No. of outbuildings (describe in box 40 cont.):		
29. Roof type: Side-gabled		36. Front porch type/placement: Veranda, partial-width		41. Further description of building features and associated resources on continuation page. ✓		
OTHER						
42. Current owner/address:		43. Form prepared by (name and org.):		44. Survey date:	
		Rosin Preservation, LLC	C Rachel Bai	rnhart	5/1/2018	
		1712 Holmes Kansas City, MO 64108	3		45. Photographer:	
		816-472-4950 rachelb@		Brad Finch, f-stop Photogra		
FOR SHPO USE						
Date entered in inventory:		Level of survey		Additional research needed?		
		reconnaissance	intensive	□ yes □	no	
National Register Status: ☐ listed ☐ in listed district			Other:			
Name:						
pending listing eligi	ble (indiv	ridually)				
eligible (district) not not determined	eligible					

21. (cont.) History and significance. Expand box as necessary, or add continuation pages. This resource was constructed in 1980.
This resource is less than fifty years of age and it does not exhibit exception significance necessary to merit individual listing the National Register. This resource would be non-contributing to the East Joplin Residential Historic District, significant for its associations with the early residential development of Joplin, specifically the African American community. Areas of significance are Community Planning & Development, and Ethnic History/Black.
22. (cont.) Sources of information. Expand box as necessary, or add continuation pages. Google Earth, 2018; Joplin City Directory, 1920-1968; United States Census, 1910-1940; Sanborn Map Company. Joplin, Jasper County, Missouri, 1884-1950.
40. (cont.) Description of environment and outbuildings. Expand box as necessary, or add continuation pages. This dwelling faces south and is in the central portion of the Survey Area. It has an ornamental lawn and concrete driveway. No outbuildings were observed.
41. (cont.) Description of primary resource. Expand box as necessary, or add continuation pages. This one-story Ranch type house faces south. It has a poured concrete foundation and a side-gabled roof with asphalt shingles. The lower half of the exterior has brick veneer cladding and the upper half is clad with vinyl siding. A one-story, partial-width porch with a front-gabled roof with asphalt shingles and vinyl cladding in the gable spans the west portion of the primary elevation. The porch has a poured concrete slab and vinyl support posts. The primary elevation has four bays; the two west bays are sheltered by the porch. The two east bays each contain a one-over-one metal window with shutters. The second-from-west bay contains a wood door. The west bay contains a pair of one-over-one metal windows with shutters. A carport with a side-gabled roof extends from the east elevation. The carport has vinyl support posts and an attached shed with vinylsiding.





1. Survey number: JP-AS-006-306	Survey Name: East Town (Original Joplin) Historic Survey Phase 1				
3. County: JASPER	4. Address 1121	Stree	reet (name): E. Valley Street		
5. City: Joplin Vicinity			7. Township/Ra	=	
8. Historic name (if known):		9. Present/other nam	e (if known):		
10. Ownership: ✓ Private □ Public □ HISTORICAL INFORMATION	1a. Historic use (if known): Domestic/Single Dwelling	J	11b. Current u Domestic/Si	se: ingle Dwelling	
	15 Architectu		10 Draviously	a curvo vo d	
12. Construction date: 1980	15. Architect:		18. Previously surveyed? Cite survey name in box 22 cont. (page 3)		
13. Significant date/period	16. Builder/contractor:	16. Builder/contractor:		al Register?	
1880 - 1970			individual Cite nominatio	☐ district on name in box 22 cont. (page 3)	
14. Area(s) of significance:	17. Original or significa	ant owner:		egister eligible?	
Community Planning & Development, and Ethnic History/Black.			individually eligible ✓ district potential not eligible not determined		
21. History and significance on continuation	page.	22. Sources of informa	ation on continua	ation page. 🗸	
ARCHITECTURAL INFORMATION					
23. Category of property: ✓ building ☐ site ☐ structure ☐ obje	Aspirali		37. Windows: ✓ historic		
24. Vernacular or property type: Ranch	31. Chimney placemer N/A	nt:	38 Acreage (rural) Visible from public road? ✓		
25. Style:	32. Structural system: Frame		39. Changes (describe in box 41 cont.): Addition(s) Date(s): Altered Date(s):		
26. Plan shape L-shaped	33. Exterior wall claddi Brick, vinyl			Moved Date(s): Other Date(s):	
27. No. of stories:	34. Foundation materia Concrete	al	Endangered b	y:	
28. No. of bays (1st floor):	35. Basement type: None	The state of the s		40. No. of outbuildings (describe in box 40 cont.):	
29. Roof type: Side-gabled	36. Front porch type/placement: Veranda, partial-width		41. Further description of building features and associated resources on continuation page.		
OTHER					
42. Current owner/address:		43. Form prepared by (name and org.):		44. Survey date:	
	Rosin Preservation, LL 1712 Holmes	.C Rachel Barr	nhart	5/1/2018	
	Kansas City, MO 6410	Kansas City, MO 64108 816-472-4950 rachelb@rosinpreservation.com		45. Photographer: Brad Finch, f-stop Photography	
FOR SHPO USE				1	
Date entered in inventory:	Level of survey	intensive		earch needed?	
National Register Status:	1	Other:			
Name:					
☐ pending listing ☐ eligible (indi☐ eligible (district) ☐ not eligible ☐ not determined	ividually)				

ADDITIONAL INI ONIMATION
21. (cont.) History and significance. Expand box as necessary, or add continuation pages. This resource was constructed in 1980.
This resource is less than fifty years of age and it does not exhibit exception significance necessary to merit individual listing the National Register. This resource would be non-contributing to the East Joplin Residential Historic District, significant for its associations with the early residential development of Joplin, specifically the African American community. Areas of significance are Community Planning & Development, and Ethnic History/Black.
22. (cont.) Sources of information. Expand box as necessary, or add continuation pages. Google Earth, 2018; Joplin City Directory, 1920-1968; United States Census, 1910-1940; Sanborn Map Company. Joplin, Jasper County, Missouri, 1884-1950.
40. (cont.) Description of environment and outbuildings. Expand box as necessary, or add continuation pages. This dwelling faces south and is in the central portion of the Survey Area. It has an ornamental lawn and concrete driveway. No outbuildings were observed.
41. (cont.) Description of primary resource. Expand box as necessary, or add continuation pages. This one-story Ranch type house faces south and has an L-shaped footprint. It has a poured concrete foundation and a side-gabled roof with asphalt shingles. The lower half of the exterior has brick veneer cladding and the upper half is clad with vinyl siding. A one-story, partial-width porch with a front-gabled roof with asphalt shingles and vinyl cladding in the gable spans the east portion of the primary elevation. The porch has a poured concrete slab and vinyl support posts. The primary elevation has four bays; the two east bays are sheltered by the porch. The two west bays each contain a one-over-one metal window with shutters. The second-from-east bay contains a wood door. The east bay contains a pair of one-over-one metal windows with shutters. A carport with a side-gabled roof extends from the east elevation. The carport has vinyl support posts and an attached shed with vinyl siding.





1. Survey number: JP-AS-006-307	Survey Name: East Town (Original Joplin) Historic Survey Phase 1				
3. County: JASPER	4. Address ₁₁₂₄	Stree	Street (name): E. Valley Street		
5. City: Joplin Vicinity			7. Township/Range/Section: T: R: S:		
8. Historic name (if known):		9. Present/other nam	e (if known):		
10. Ownership: ✓ Private Public Public Domestic/Single Dwelling HISTORICAL INFORMATION			11b. Current use: Domestic/Single Dwelling		
12. Construction date:	15 Architoct:		19 Proviously	survoyed?	
1905	15. Architect:		18. Previously surveyed? Cite survey name in box 22 cont. (page 3)		
13. Significant date/period	16. Builder/contractor:		19. On National Register?		
1880 - 1970			individual idistrict Cite nomination name in box 22 cont. (page 3)		
14. Area(s) of significance:	17. Original or significant owner:		20. National Register eligible? individually eligible		
Community Planning & Development, and Ethnic History/Black.			✓ district potential ✓ C NC not eligible not determined		
21. History and significance on continuation p	age.	22. Sources of informa	ation on continua	ation page. 🗸	
ARCHITECTURAL INFORMATION					
23. Category of property: ✓ building ☐ site ☐ structure ☐ object	30. Roof material: Asphalt		37. Windows: ✓ historic replacement Pane arrangement 1/1 wood sash		
24. Vernacular or property type: Bungalow/Bungaloid	31. Chimney placement: Center, straddle ridge		38 Acreage (rural) Visible from public road? ✓		
25. Style:	32. Structural system: Frame		39. Changes (describe in box 41 cont.): Addition(s) Date(s):		
26. Plan shape L-shaped	33. Exterior wall cladding: Hardboard		Altered Date(s): c.1950 Moved Date(s): Other Date(s):		
27. No. of stories: 1.5	34. Foundation material Stone		Endangered by:		
28. No. of bays (1st floor): 3	35. Basement type: Unknown		40. No. of outbuildings (describe in box 40 cont.):		
29. Roof type: Front-gabled	36. Front porch type/pla Recessed, partial-wid				
OTHER					
42. Current owner/address:	43. Form prepared by (name and org.): Rosin Preservation, LLC Rachel Barr 1712 Holmes Kansas City, MO 64108			44. Survey date:	
			nnart	5/1/2018	
				45. Photographer: Brad Finch, f-stop Photography	
FOR SHPO USE	816-472-4950 rachelb@	@rosinpreservation.com	1	Drag i mon, i otop i notograpin	
	I avail of available		A statistics and make		
Date entered in inventory:	Level of survey Additional research needed? reconnaissance intensive yes no				
National Register Status: Iisted In listed district		Other:			
Name:					
pending listing eligible (indiversity) not eligible not determined	idually)				

21. (cont.) History and significance. Expand box as necessary, or add continuation pages.

A chronological list of occupants includes: 1906 Sanborn: 1-story dwelling; 1910 Census: Alfred Montelius (Emma, sons Benjamin and Bertie, daughters Alma and Jessie), white, father is grocery retail merchant, son is stenographer for railroad, owns home; 1920 city directory: John T. Davenport - grocer at 210 Michigan; 1940 Census: Alfred Lovell (widowed), white, laborer WPA sewer, rents home, Joplin 1935; Robert Lovell (Grace, daughter Mary, son Robert), white, laborer WPA sewer, rents home, Joplin 1935; 1950 Sanborn: 1.5-story dwelling; 1960 city directory: Mrs. Ardella J. King - maid 1340 Crest; 1965 city directory: Mrs. Ardella J. King.

This resource has good integrity. This resource would be contributing to the East Joplin Residential Historic District, significant for its associations with the early residential development of Joplin, specifically the African American community. Areas of significance are Community Planning & Development, and Ethnic History/Black.

22. (cont.) Sources of information. Expand box as necessary, or add continuation pages.

Google Earth, 2018; Joplin City Directory, 1920-1968; United States Census, 1910-1940; Sanborn Map Company. Joplin, Jasper County, Missouri, 1884-1950.

40. (cont.) Description of environment and outbuildings. Expand box as necessary, or add continuation pages.

This dwelling faces north and is in the central portion of the Survey Area. It has an ornamental lawn and concrete sidewalks abut the north and east edges of the property. A low concrete retaining wall abuts the sidewalk at both edges. An east-west gravel alley abuts the south edge. A front-gable corrugated metal shed outbuilding sits behind the dwelling. It is less than fifty years of age and would be non-contributing to a potential historic district.

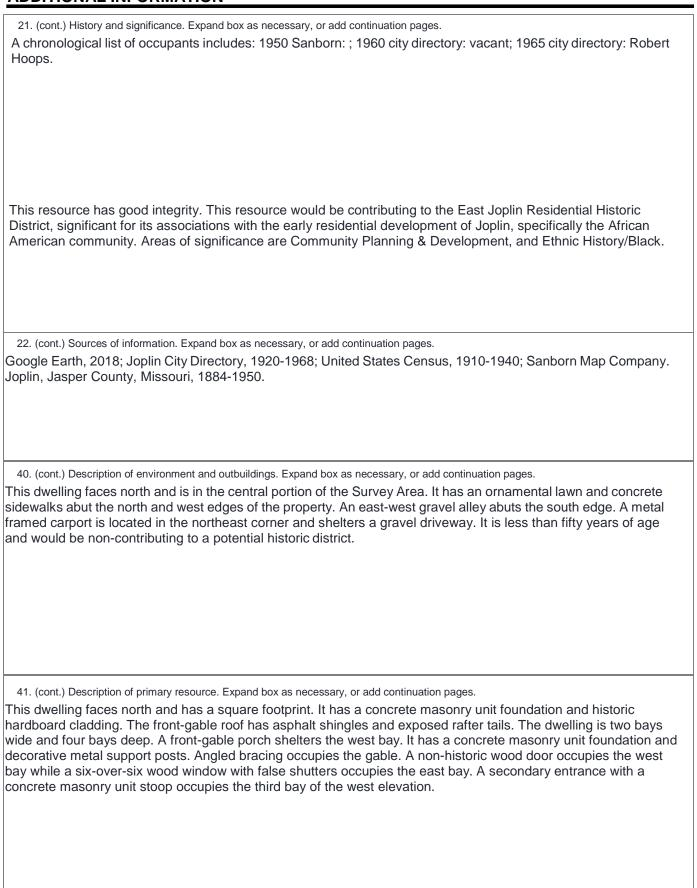
41. (cont.) Description of primary resource. Expand box as necessary, or add continuation pages.

This dwelling faces north and has an L-shaped footprint. It has a stone foundation and cementboard siding. The front-gable roof has asphalt shingles and narrow eaves. A gabled dormer with a historic one-light wood window sits on the east slope. A pair of historic one-over-one wood windows occupies the north gable end. The dwelling is three bays wide. The east two bays recede, creating a partial-width open porch. The porch has a concrete foundation and decorative metal support posts. An asphalt shingle pent spans the elevation at this level. A historic one-over-one wood window occupies the east bay and a non-historic wood door occupies the center bay. A pair of historic one-over-one wood windows occupies the west bay. The windows have modest crown molding.





1. Survey number: JP-AS-006-308	Survey Name: East Town (Original Joplin) Historic Survey Phase 1				
3. County: JASPER	4. Address 1202	Stree	Street (name): E. Valley Street		
5. City: Joplin Vicinity			7. Township/Range/Section: T: R: S:		
8. Historic name (if known):		9. Present/other nam	e (if known):		
10. Ownership: ☐ Private ☐ Public ☐ Public ☐ Domestic/Single Dwelling HISTORICAL INFORMATION			11b. Current use: Domestic/Single Dwelling		
12. Construction date:	15. Architect:		18. Previously	surveyed?	
1930	15. Architect.		Cite survey name in box 22 cont. (page 3)		
13. Significant date/period	16. Builder/contractor:		19. On National Register?		
1880 - 1970			individual district Cite nomination name in box 22 cont. (page 3)		
14. Area(s) of significance:	17. Original or significa	17. Original or significant owner:		20. National Register eligible?	
Community Planning & Development, and Ethnic History/Black.			individually ✓ district pote not eligible	ential C NC	
21. History and significance on continuation	page.	22. Sources of informa	ation on continua	ation page.	
ARCHITECTURAL INFORMATION	·				
23. Category of property: ✓ building ☐ site ☐ structure ☐ object	30. Roof material: Asphalt		37. Windows: ✓ historic replacement Pane arrangement 6/6 wood sash		
24. Vernacular or property type: Bungalow/Bungaloid	31. Chimney placement: N/A		38 Acreage (rural) Visible from public road? ✓		
25. Style:	32. Structural system: Frame		39. Changes (describe in box 41 cont.): Addition(s) Date(s):		
26. Plan shape Square	33. Exterior wall cladding: hardboard		Altered Date(s): c.1945 Moved Date(s): Other Date(s):		
27. No. of stories:	34. Foundation materia CMU	al	Endangered by:		
28. No. of bays (1st floor):	35. Basement type: Unknown		40. No. of outbuildings (describe in box 40 cont.):		
29. Roof type: Front-gabled	36. Front porch type/pla Portico	acement:	ement: 41. Further description of building features ar associated resources on continuation page.		
OTHER					
42. Current owner/address:	43. Form prepared by (43. Form prepared by (name and org.):		44. Survey date:	
	Rosin Preservation, LLC Rachel Barr		nhart	5/1/2018	
	1712 Holmes Kansas City, MO 64108 816-472-4950 rachelb@rosinpreservation.com		1	45. Photographer: Brad Finch, f-stop Photography	
FOR SHPO USE					
Date entered in inventory:	Level of survey Additional research needed? reconnaissance intensive yes no				
National Register Status:		Other:			
Name:					
□ pending listing □ eligible (indir □ eligible (district) □ not eligible □ not determined	vidually)				







1. Survey number: JP-AS-006-309	Survey Name: East Town (Original Joplin) Historic Survey Phase 1				
3. County: JASPER	4. Address _{V48B} - 120	0 block	Street (name): E. Valley Street		
5. City: Joplin Vicinit	у		7. Township/Range/Section: T: R: S:		
8. Historic name (if known):		9. Present/othe	er name (if known):		
10. Ownership: ☐ Private ✓ Public HISTORICAL INFORMATION	11a. Historic use (if known) Vacant/Not in Use):	11b. Current use: Vacant/Not in Use		
12. Construction date:	15. Architect:		18. Previously surveyed?		
1945			Cite survey name in box 22 cont. (page 3)		
13. Significant date/period 1880 - 1970	16. Builder/contracto	r:	19. On National Register? individual district Cite nomination name in box 22 cont. (pag		
14. Area(s) of significance: Community Planning & Development, an Ethnic History/Black.	17. Original or signified	cant owner:	20. National Register eligible? ☐ individually eligible ☑ district potential ☐ not eligible ☐ not determined		
21. History and significance on continuation	on page. 🗸	22. Sources of i	nformation on continuation page. 🗹		
ARCHITECTURAL INFORMATION 23. Category of property: □ building ✓ site □ structure □ of	30. Roof material: N/A		37. Windows: historic replacement Pane arrangement N/A		
24. Vernacular or property type: Vacant Lot			38 Acreage (rural) Visible from public road? ✓		
25. Style:	32. Structural system N/A	:	39. Changes (describe in box 41 cont.): Addition(s) Date(s):		
26. Plan shape N/A	33. Exterior wall clade N/A	ding:	Altered Date(s): Moved Date(s): Other Date(s):		
27. No. of stories: N/A	34. Foundation mater N/A	rial	Endangered by:		
28. No. of bays (1st floor):	35. Basement type: N/A		40. No. of outbuildings (describe in box 40 cont.):		
29. Roof type: N/A	36. Front porch type/ N/A	placement:	41. Further description of building features associated resources on continuation page		
OTHER					
42. Current owner/address:	43. Form prepared by Rosin Preservation, I 1712 Holmes Kansas City, MO 641 816-472-4950 rachel	LLC Rach	44. Survey date: 5/1/2018 45. Photographer: Brad Finch, f-stop Photographer		
FOR SHPO USE					
Date entered in inventory:	Level of survey Additional research needed? reconnaissance intensive ves no		Additional research needed?		
National Register Status:		Other:			
Name:					
☐ pending listing ☐ eligible (i ☐ eligible (district) ☐ not eligib ☐ not determined	ndividually) le				

21. (cont.) History and significance. Expand box as necessary, or add continuation pages. There were two houses present on these lots on the 1906 Sanborn Map, but the lots were vacant by the 1950 Sanborn and have been vacant ever since.
This resource has good integrity. This resource would be contributing to the East Joplin Residential Historic District, significant for its associations with the early residential development of Joplin, specifically the African American community. Areas of significance are Community Planning & Development, and Ethnic History/Black.
22. (cont.) Sources of information. Expand box as necessary, or add continuation pages.
Google Earth, 2018; Joplin City Directory, 1920-1968; United States Census, 1910-1940; Sanborn Map Company. Joplin, Jasper County, Missouri, 1884-1950.
40. (cont.) Description of environment and outbuildings. Expand box as necessary, or add continuation pages. This lot faces north and is in the central portion of the Survey Area. It has an ornamental lawn and concrete sidewalks abut the north and west edges of the property. An east-west gravel alley abuts the south edge.
41. (cont.) Description of primary resource. Expand box as necessary, or add continuation pages. This grassy lot is vacant.



1. Survey number: JP-AS-006-310	Survey Name: East Town (Original Joplin) Historic Survey Phase 1				
3. County: JASPER	4. Address _{V49} - ₁₂₀	0 block	Street (name): E. Valley Street		
5. City: Joplin Vicinit	у		7. Township/Range/Section: T: R: S:		
8. Historic name (if known):	9. Present/other name (if known):				
10. Ownership: Private Public HISTORICAL INFORMATION	11a. Historic use (if know Domestic/Single Dwel		11b. Current use: Vacant/Not in Use		
12. Construction date:	15. Architect:		18. Previously surveyed?		
1980			Cite survey name in box 22 cont. (page 3)		
13. Significant date/period 1880 - 1970	16. Builder/contract	or:	19. On National Register? individual district Cite nomination name in box 22 cont. (page		
14. Area(s) of significance: Community Planning & Development, an Ethnic History/Black.	17. Original or signi	ficant owner:	20. National Register eligible? ☐ individually eligible ☑ district potential ☐ C ☑ N ☐ not eligible ☐ not determined		
21. History and significance on continuation	on page. 🗸	22. Sources of	information on continuation page.		
ARCHITECTURAL INFORMATION 23. Category of property: □ building ✓ site □ structure □ ob	30. Roof material: N/A		37. Windows: historic replacement Pane arrangement N/A		
24. Vernacular or property type: Vacant Lot	31. Chimney placement: N/A		38 Acreage (rural) Visible from public road? ✓		
25. Style:	32. Structural system	m:	39. Changes (describe in box 41 cont.): Addition(s) Date(s):		
26. Plan shape N/A	33. Exterior wall cla N/A	dding:	Altered Date(s): Moved Date(s): Other Date(s):		
27. No. of stories: N/A	34. Foundation mat N/A	erial	Endangered by:		
28. No. of bays (1st floor):	35. Basement type: N/A		40. No. of outbuildings (describe in box 40 cont.):		
29. Roof type: N/A	36. Front porch type N/A	e/placement:	41. Further description of building features a associated resources on continuation page.		
OTHER					
42. Current owner/address:	43. Form prepared Rosin Preservation, 1712 Holmes Kansas City, MO 64 816-472-4950 rache	, LLC Raci	hel Barnhart 5/1/2018 45. Photographer: Brad Finch, f-stop Photogra		
FOR SHPO USE					
Date entered in inventory:	Level of survey Additional research needed? reconnaissance intensive ves no		Additional research needed?		
National Register Status:		Other:	· · ·		
Name:					
☐ pending listing ☐ eligible (in ☐ eligible (district) ☐ not eligible (district) ☐ not determined	ndividually) le				

21. (cont.) History and significance. Expand box as necessary, or add continuation pages. The resources historically constructed on this lot were demolished c.1980. It remains vacant.
This resource has poor integrity due to the demolition of buildings previously constructed on the lot. It is not eligible or would not contribute to a potential historic district. This resource would be non-contributing to the East Joplin Residential Historic District, significant for its associations with the early residential development of Joplin, specifically the African American community. Areas of significance are Community Planning & Development, and Ethnic History/Black.
22. (cont.) Sources of information. Expand box as necessary, or add continuation pages.
Google Earth, 2018; Joplin City Directory, 1920-1968; United States Census, 1910-1940; Sanborn Map Company. Joplin, Jasper County, Missouri, 1884-1950.
40. (cont.) Description of environment and outbuildings. Expand box as necessary, or add continuation pages. This lot faces north and is in the central portion of the Survey Area. It has an ornamental lawn and concrete sidewalks abut the north and west edges of the property. An east-west gravel alley abuts the south edge.
41. (cont.) Description of primary resource. Expand box as necessary, or add continuation pages. This grassy lot is vacant. A low concrete retaining wall with concrete steps lines the north edge of the lot.



1. Survey number: JP-AS-006-311	2. 8	2. Survey Name: East Town (Original Joplin) Historic Survey Phase 1				
3. County: JASPER	4. /	Address V50 - 1200 blo	ock St	Street (name): E. Valley Street		
5. City: Joplin Vicin	ity			7. Township/Range/Section: T: R: S:		
8. Historic name (if known):		9. Present/other name (if known):			-	
10. Ownership: ☐ Private ✓ Public HISTORICAL INFORMATION	Don	istoric use (if known): mestic/Single Dwelling		11b. Current u Vacant/Not		
12. Construction date:		5. Architect:		18. Previously	surveved?	
1980		To. Atomicot.		,	Cite survey name in box 22 cont. (page 3)	
13. Significant date/period 1880 - 1970	1	16. Builder/contractor:		individual	19. On National Register? individual district Cite nomination name in box 22 cont. (page 3)	
14. Area(s) of significance: Community Planning & Development, a Ethnic History/Black.		17. Original or significant owner:		individually district pote	20. National Register eligible? ☐ individually eligible ☑ district potential ☐ C ☑ NC ☐ not eligible ☐ not determined	
21. History and significance on continuat	ion page.	. 🗸	22. Sources of info	rmation on continua	ation page. 🗸	
ARCHITECTURAL INFORMATION 23. Category of property: ☐ building ✓ site ☐ structure ☐ object				37. Windows: historic Pane arranger		
24. Vernacular or property type: Vacant Lot	perty type: 31. Chimney placement: N/A		:	38 Acreage (rural) Visible from public road? ✓		
		2. Structural system: N/A		Addition(s)	39. Changes (describe in box 41 cont.): Addition(s) Date(s): Attack Date(s):	
26. Plan shape N/A		33. Exterior wall cladding: N/A		Altered Moved Other	Moved Date(s): Other Date(s):	
27. No. of stories: N/A	3	34. Foundation material N/A		Endangered b	y:	
28. No. of bays (1st floor):	3	5. Basement type: N/A		40. No. of outb	40. No. of outbuildings (describe in box 40 cont.):	
29. Roof type: N/A	3	6. Front porch type/pla N/A	cement:		41. Further description of building features and associated resources on continuation page.	
OTHER						
Rosin Prese 1712 Holme Kansas City		Form prepared by (name and org.): sin Preservation, LLC Rachel Barı 12 Holmes nsas City, MO 64108 6-472-4950 rachelb@rosinpreservation.com			44. Survey date: 5/1/2018 45. Photographer: Brad Finch, f-stop Photography	
FOR SHPO USE						
Date entered in inventory:	L	Level of survey ☐ reconnaissance ☐ intensive ☐ yes ☐ no				
National Register Status: ☐ listed ☐ in listed district			Other:			
Name:						
☐ pending listing ☐ eligible (☐ eligible (district) ☐ not eligible (district) ☐ not determined	individua ole	illy)				



1. Survey number: JP-AS-006-312	2. Survey Name: East	t Town (Original Joplin)	Historic Survey	Phase 1	
3. County: JASPER	4. Address 1209	Stree	Street (name): E. Valley Street		
5. City: Joplin Vicinity			7. Township/Range/Section: T: R: S:		
8. Historic name (if known):		9. Present/other nam	1	- :	
10. Ownership: ✓ Private □ Public □ HISTORICAL INFORMATION	1a. Historic use (if known): Domestic/Single Dwelling	J	11b. Current u Domestic/S	ise: ingle Dwelling	
12. Construction date:	15. Architect:		18. Previously	surveyed?	
1978				Cite survey name in box 22 cont. (page 3)	
13. Significant date/period 1880 - 1970	16. Builder/contractor:		19. On National Register? individual district Cite nomination name in box 22 cont. (page 3)		
			Cite nominatio	on name in box 22 cont. (page 3)	
14. Area(s) of significance: Community Planning & Development, and Ethnic History/Black.	17. Original or significant owner:		20. National Register eligible? ☐ individually eligible ☑ district potential ☐ C ☑ NC ☐ not eligible ☐ not determined		
21. History and significance on continuation	page.	22. Sources of informa	ation on continua	ation page.	
ARCHITECTURAL INFORMATION					
23. Category of property: ✓ building ☐ site ☐ structure ☐ obje	30. Roof material: Asphalt		37. Windows: ☐ historic		
24. Vernacular or property type: Ranch	31. Chimney placement: N/A		38 Acreage (rural) Visible from public road? ✓		
25. Style:	32. Structural system: Frame		39. Changes (describe in box 41 cont.): Addition(s) Date(s): Altered Date(s):		
26. Plan shape Rectangular	33. Exterior wall claddi Vinyl	•		Moved Date(s): Other Date(s):	
27. No. of stories:	34. Foundation materia	al	Endangered b	y:	
28. No. of bays (1st floor): 5	35. Basement type: Unknown	· · · · · · · · · · · · · · · · · · ·		40. No. of outbuildings (describe in box 40 cont.):	
29. Roof type: Side-gabled	36. Front porch type/pl Stoop	acement:	41. Further description of building features and associated resources on continuation page.		
OTHER					
42. Current owner/address: 43. Form prepared by Rosin Preservation, L 1712 Holmes Kansas City, MO 6410 816-472-4950 rachelb		.C Rachel Barı		44. Survey date: 5/1/2018 45. Photographer: Brad Finch, f-stop Photography	
FOR SHPO USE					
Date entered in inventory:	Level of survey	intensive		earch needed?	
National Register Status: ☐ listed ☐ in listed district	1 22 27 27 27 27	Other:	_ ,		
Name:					
□ pending listing □ eligible (indicate) □ eligible (district) □ not eligible □ not determined	ividually)				

21. (cont.) History and significance. Expand box as necessary, or add continuation pages. This resource was constructed in 1978.
This resource is less than fifty years of age and it does not exhibit exception significance necessary to merit individual listing the National Register. This resource would be non-contributing to the East Joplin Residential Historic District, significant for its associations with the early residential development of Joplin, specifically the African American community. Areas of significance are Community Planning & Development, and Ethnic History/Black.
22. (cont.) Sources of information. Expand box as necessary, or add continuation pages. Google Earth, 2018; Joplin City Directory, 1920-1968; United States Census, 1910-1940; Sanborn Map Company. Joplin, Jasper County, Missouri, 1884-1950.
40. (cont.) Description of environment and outbuildings. Expand box as necessary, or add continuation pages. This dwelling faces south and is in the central portion of the Survey Area. It has an ornamental lawn and concrete driveway. The driveway leads to the secondary entrance. A concrete sidewalk abuts the south edge of the property while an east-west gravel alley abuts the north edge. A modern shed with wood cladding and an asphalt shingle front-gable roof sits behind the dwelling. It would be non-contributing to a potential historic district.
41. (cont.) Description of primary resource. Expand box as necessary, or add continuation pages. This Ranch dwelling faces south and has a rectangular footprint. It has a concrete masonry unit foundation and vinyl cladding. The side-gabled roof has asphalt shingles. The dwelling is five bays wide and two asymmetrical bays deep. A wood door with glazing occupies the center bay while one-over-one wood windows occupy the west two bays. A pair of one-over-one wood windows occupies the second-from-east bay while a secondary entrance occupies the east bay.





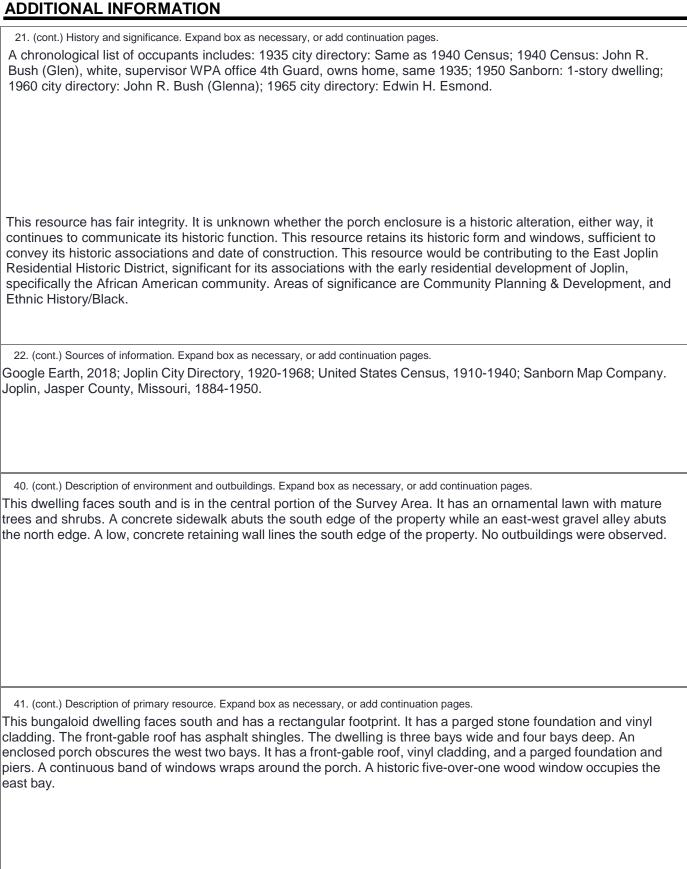


1. Survey number: JP-AS-006-313	Survey Name: East Town (Original Joplin) Historic Survey Phase 1				
3. County: JASPER	4. Address V51 - 1200 bl	lock Stree	Street (name): E. Valley Street		
5. City: Joplin Vicinity		"	7. Township/Ra T: R:	=	
8. Historic name (if known):	9. Present/other name (if known):				
10. Ownership: ☐ Private Public HISTORICAL INFORMATION	1a. Historic use (if known): Domestic/Single Dwelling		11b. Current u Vacant/Not		
12. Construction date:	15. Architect:		18. Previously	surveved?	
1980	To. Attorneod.	13. Aldilledt.		Cite survey name in box 22 cont. (page 3)	
13. Significant date/period	16. Builder/contractor:		19. On National Register?		
1880 - 1970		individual district Cite nomination name in box 22 c			
14. Area(s) of significance:	17. Original or significa	nt owner:	20. National Register eligible?		
Community Planning & Development, and Ethnic History/Black.			individually eligible ✓ district potential ✓ not eligible ✓ not determined		
21. History and significance on continuation	page.	22. Sources of inform	ation on continua	ation page. 🗸	
ARCHITECTURAL INFORMATION					
23. Category of property: ☐ building ✓ site ☐ structure ☐ obje	30. Roof material: ct N/A		37. Windows: historic Pane arranger	☐ replacement ment N/A	
24. Vernacular or property type: Vacant Lot	31. Chimney placement: N/A		38 Acreage (rural) Visible from public road? ✓		
25. Style:	32. Structural system: N/A		39. Changes (describe in box 41 cont.): Addition(s) Date(s): Altered Date(s):		
26. Plan shape N/A	33. Exterior wall claddir N/A	· ·		Altered Date(s): Moved Date(s): Other Date(s): Endangered by:	
27. No. of stories: N/A	34. Foundation materia N/A	34. Foundation material N/A		y:	
28. No. of bays (1st floor):	35. Basement type: N/A		40. No. of outbuildings (describe in box 40 cont.):		
29. Roof type: N/A	36. Front porch type/pla N/A	acement:		scription of building features and cources on continuation page.	
OTHER					
42. Current owner/address:	43. Form prepared by (43. Form prepared by (name and org.):		44. Survey date:	
	Rosin Preservation, LL	C Rachel Bar	nhart	5/1/2018	
	Kansas City, MO 64108	1712 Holmes Kansas City, MO 64108		45. Photographer: Brad Finch, f-stop Photography	
FOR SHPO USE	816-472-4950 rachelb@	@rosinpreservation.con	n ————————————————————————————————————		
Date entered in inventory:	Level of survey reconnaissance	intensive		earch needed?	
National Register Status:		Other:			
Name:					
☐ pending listing ☐ eligible (indi☐ eligible (district) ☐ not eligible ☐ not determined	ividually)				

21. (cont.) History and significance. Expand box as necessary, or add continuation pages. The resources historically constructed on this lot were demolished c.1980. It remains vacant.
This resource has poor integrity due to the demolition of buildings previously constructed on the lot. This resource would be non-contributing to the East Joplin Residential Historic District, significant for its associations with the early residential development of Joplin, specifically the African American community. Areas of significance are Community Planning & Development, and Ethnic History/Black.
22. (cont.) Sources of information. Expand box as necessary, or add continuation pages.
Google Earth, 2018; Joplin City Directory, 1920-1968; United States Census, 1910-1940; Sanborn Map Company. Joplin, Jasper County, Missouri, 1884-1950.
40. (cont.) Description of environment and outbuildings. Expand box as necessary, or add continuation pages. This lot faces south and is in the central portion of the Survey Area. It has an ornamental lawn and concrete sidewalks abut the south and east edges of the property. An east-west gravel alley abuts the north edge.
41. (cont.) Description of primary resource. Expand box as necessary, or add continuation pages. This grassy lot is vacant.



1. Survey number: JP-AS-006-314 2. Survey Name: East Town (Original Joplin) Historic Survey Phase 1				Phase 1	
3. County: JASPER	4. Address 1301	Street (name): E. Valley Street			
5. City: Joplin Vicinity		<u> </u>	7. Township/Ra T: R:	=	
8. Historic name (if known):	<u></u>	9. Present/other nam	e (if known):		
10. Ownership: ✓ Private □ Public □ HISTORICAL INFORMATION	1a. Historic use (if known): Domestic/Single Dwelling]	11b. Current u Domestic/Si	se: ingle Dwelling	
12. Construction date:	15. Architect:		18. Previously	our ovod2	
1910	15. Alchitect.			me in box 22 cont. (page 3)	
13. Significant date/period	16. Builder/contractor:		19. On National Register?		
1880 - 1970			individual district Cite nomination name in box 22 cont. (page 3)		
14. Area(s) of significance:	17. Original or significa	ant owner:		egister eligible?	
Community Planning & Development, and Ethnic History/Black.			individually eligible ✓ district potential ✓ c NC not eligible not determined		
21. History and significance on continuation	page.	22. Sources of informa	ation on continua	ation page. 🗸	
ARCHITECTURAL INFORMATION					
23. Category of property: ✓ building ☐ site ☐ structure ☐ obje	30. Roof material: ct Asphalt		37. Windows: ✓ historic Pane arranger	replacement	
24. Vernacular or property type: Bungalow/Bungaloid	31. Chimney placement: N/A		38 Acreage (rural) Visible from public road? ✓		
25. Style:	32. Structural system: Frame		39. Changes (describe in box 41 cont.): Addition(s) Date(s): Altered Date(s): Unknown		
26. Plan shape Rectangular	33. Exterior wall claddi Vinyl	,		Moved Date(s): Other Date(s): Endangered by:	
27. No. of stories:	34. Foundation materia Parged	34. Foundation material Parged		y:	
28. No. of bays (1st floor):	35. Basement type: Unknown		40. No. of outbuildings (describe in box 40 cont.):		
29. Roof type: Front-gabled	36. Front porch type/pl Closed, partial-width	acement:		scription of building features and cources on continuation page.	
OTHER					
42. Current owner/address:		43. Form prepared by (name and org.):		44. Survey date:	
	Rosin Preservation, LL 1712 Holmes	.C Rachel Barr	nhart	5/1/2018	
	Kansas City, MO 6410	Kansas City, MO 64108 816-472-4950 rachelb@rosinpreservation.com		45. Photographer: Brad Finch, f-stop Photography	
FOR SHPO USE					
Date entered in inventory:	Level of survey	intensive		earch needed?	
National Register Status:		Other:	, ,		
Name:					
□ pending listing □ eligible (indi □ eligible (district) □ not eligible □ not determined	ividually)				

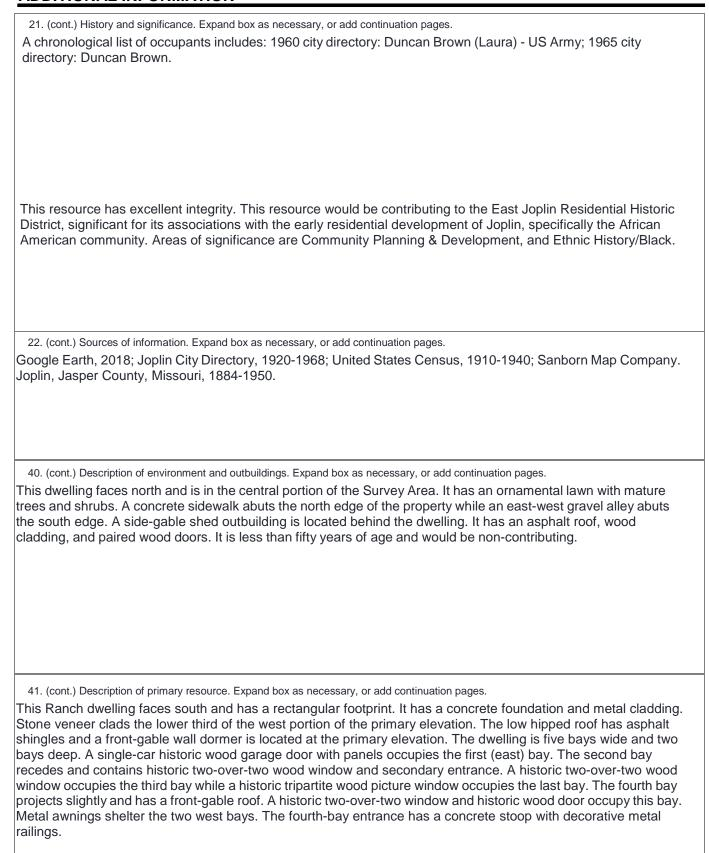








1. Survey number: JP-AS-006-315	2. Survey Name: East	Town (Original Joplin)	Historic Survey I	Phase 1	
3. County: JASPER	4. Address 1302	Street (name): E. Valley Street			
5. City: Joplin Vicinity			7. Township/Ra	=	
8. Historic name (if known):		9. Present/other nam	e (if known):		
10. Ownership: ✓ Private □ Public □ HISTORICAL INFORMATION	1a. Historic use (if known): Domestic/Single Dwelling	J	11b. Current u Domestic/Si	se: ingle Dwelling	
	45 Aughiteat		40. Draviavalu		
12. Construction date: 1959	15. Architect:		18. Previously Cite survey na	me in box 22 cont. (page 3)	
13. Significant date/period 1880 - 1970	16. Builder/contractor:	16. Builder/contractor:		19. On National Register? individual district Cite nomination name in box 22 cont. (page 3)	
14. Area(s) of significance: Community Planning & Development, and Ethnic History/Black.	17. Original or significa	17. Original or significant owner:		20. National Register eligible? ☐ individually eligible ☑ district potential ☑ C ☐ NC ☐ not eligible ☐ not determined	
21. History and significance on continuation	page.	22. Sources of informa	ation on continua	ation page. 🗸	
ARCHITECTURAL INFORMATION					
23. Category of property: ✓ building ☐ site ☐ structure ☐ obje	cture ☐ object		37. Windows: ✓ historic replacement Pane arrangement 2/2 wood sash		
24. Vernacular or property type: Ranch	31. Chimney placement: N/A		38 Acreage (rural) Visible from public road? ✓		
25. Style:	32. Structural system: Frame		39. Changes (describe in box 41 cont.): Addition(s) Date(s): Altered Date(s):		
26. Plan shape Rectangular	Metal			Moved Date(s): Other Date(s): Endangered by:	
27. No. of stories:	34. Foundation materia Concrete	34. Foundation material Concrete		y:	
28. No. of bays (1st floor): 6	35. Basement type: Unknown		40. No. of outbuildings (describe in box 40 cont.):		
29. Roof type: Hipped	36. Front porch type/pl	acement:		scription of building features and cources on continuation page.	
OTHER					
42. Current owner/address:	43. Form prepared by (name and org.): Rosin Preservation, LLC Rachel Ba 1712 Holmes Kansas City, MO 64108 816-472-4950 rachelb@rosinpreservation.com			44. Survey date: 5/1/2018 45. Photographer: Brad Finch, f-stop Photography	
FOR SHPO USE					
Date entered in inventory:	Level of survey	intensive		earch needed?	
National Register Status:		Other:	, ,		
Name:					
pending listing eligible (indicated) not eligible (indicated) not determined	ividually)				





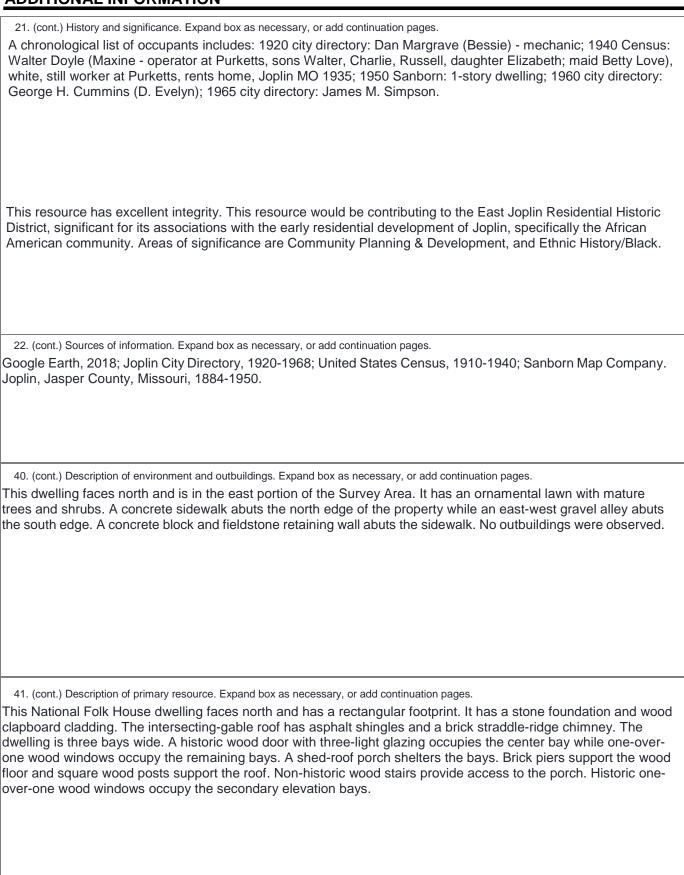


1. Survey number: JP-AS-006-316	Survey Name: East Town (Original Joplin) Historic Survey Phase 1				
3. County: JASPER	4. Address V52 - 1300 bl	lock Stre	Street (name): E. Valley Street		
5. City: Joplin Vicinity			7. Township/Range/Section: T: R: S:		
8. Historic name (if known):	9. Present/other name (if known):				
10. Ownership: ☐ Private ✓ Public ☐ HISTORICAL INFORMATION	1a. Historic use (if known): Vacant/Not in Use			11b. Current use: Vacant/Not in Use	
12. Construction date:	15. Architect:		18. Previously	surveved?	
1880	13. Aldilledi.		Cite survey name in box 22 cont. (page 3)		
13. Significant date/period 1880 - 1970	16. Builder/contractor:		19. On National Register? individual district Cite nomination name in box 22 cont. (page 3)		
14. Area(s) of significance: Community Planning & Development, and Ethnic History/Black.	17. Original or significant owner:		20. National Register eligible? individually eligible idistrict potential individually eligible idistrict potential individually eligible individually eligible individually eligible individually eligible individually eligible		
21. History and significance on continuation				ation page.	
ARCHITECTURAL INFORMATION					
23. Category of property: ☐ building ✓ site ☐ structure ☐ obje	30. Roof material: N/A 37. Windows: historic replacement Pane arrangement N/A		☐ replacement ment N/A		
24. Vernacular or property type: Vacant Lot	31. Chimney placement: N/A		38 Acreage (rural) Visible from public road? ✓		
25. Style:	32. Structural system: N/A		39. Changes (describe in box 41 cont.): Addition(s) Date(s):		
26. Plan shape N/A	33. Exterior wall claddin N/A	33. Exterior wall cladding: N/A		Altered Date(s): Moved Date(s): Other Date(s): Endangered by:	
27. No. of stories: N/A	34. Foundation materia N/A	34. Foundation material N/A		y:	
28. No. of bays (1st floor):	35. Basement type: N/A			40. No. of outbuildings (describe in box 40 cont.):	
29. Roof type: N/A	36. Front porch type/pla N/A	36. Front porch type/placement: N/A		41. Further description of building features and associated resources on continuation page.	
OTHER					
42. Current owner/address:	Rosin Preservation, LL 1712 Holmes Kansas City, MO 6410	lolmes		44. Survey date: 5/1/2018 45. Photographer: Brad Finch, f-stop Photography	
FOR SHPO USE					
Date entered in inventory:	Level of survey Additional research needed? reconnaissance intensive yes no				
National Register Status:	'	Other:			
Name:					
pending listing eligible (indicated) not eligible (indicated) not determined	ividually)				

21. (cont.) History and significance. Expand box as necessary, or add continuation pages.
This lot has been vacant historically.
This resource has good integrity. This resource would be contributing to the East Joplin Residential Historic District, significant for its associations with the early residential development of Joplin, specifically the African American community. Areas of significance are Community Planning & Development, and Ethnic History/Black.
22. (cont.) Sources of information. Expand box as necessary, or add continuation pages.
Google Earth, 2018; Joplin City Directory, 1920-1968; United States Census, 1910-1940; Sanborn Map Company.
Joplin, Jasper County, Missouri, 1884-1950.
40. (cont.) Description of environment and outbuildings. Expand box as necessary, or add continuation pages.
This lot faces north and is in the east portion of the Survey Area. It is comprised of multiple vacant lots. It has an ornamental lawn with mature trees and shrubs. A concrete sidewalk abuts the north edge of the property while an east-west gravel alley abuts the south edge.
41. (cont.) Description of primary resource. Expand box as necessary, or add continuation pages.
This grassy lot is vacant.



1. Survey number: JP-AS-006-317	Survey Name: East Town (Original Joplin) Historic Survey Phase 1				
3. County: JASPER	4. Address 1320	Stree	Street (name): E. Valley Street		
5. City: Joplin Vicinity			7. Township/Range/Section: T: R: S:		
8. Historic name (if known):	9. Present/other name (if known):			· · · · · · · · · · · · · · · · · · ·	
10. Ownership: Private Public HISTORICAL INFORMATION	1a. Historic use (if known): Domestic/Single Dwelling		11b. Current u Domestic/S	ise: ingle Dwelling	
12. Construction date:	15. Architect:	15. Architect:		18. Previously surveyed?	
1884				Cite survey name in box 22 cont. (page 3)	
13. Significant date/period 1880 - 1970	16. Builder/contractor:	16. Builder/contractor:		19. On National Register? individual district Cite nomination name in box 22 cont. (page 3)	
14. Area(s) of significance: Community Planning & Development, and Ethnic History/Black.	17. Original or significant owner:		20. National Register eligible? ☐ individually eligible ☑ district potential ☐ not eligible ☐ not determined		
21. History and significance on continuation				ation page. 🗸	
ARCHITECTURAL INFORMATION 23. Category of property: ✓ building ☐ site ☐ structure ☐ objections.	30. Roof material: Asphalt		37. Windows: ✓ historic Pane arranger	replacement	
24. Vernacular or property type: National Folk	31. Chimney placemen Center, straddle ridge		38 Acreage (rural) Visible from public road? ✓		
25. Style:	32. Structural system: Frame			39. Changes (describe in box 41 cont.): Addition(s) Date(s):	
26. Plan shape Rectangular	33. Exterior wall claddir Wood	33. Exterior wall cladding: Wood		Altered Date(s): Moved Date(s): Other Date(s):	
27. No. of stories:	34. Foundation materia Stucco	34. Foundation material Stucco		yy:	
28. No. of bays (1st floor):	35. Basement type: Unknown			ouildings (describe in box 40	
29. Roof type: Side-gabled		36. Front porch type/placement: Veranda, partial-width 41. Further description of buildir associated resources on continu		scription of building features and sources on continuation page.	
OTHER					
42. Current owner/address:	Rosin Preservation, LLi 1712 Holmes Kansas City, MO 64108	43. Form prepared by (name and org.): Rosin Preservation, LLC Rachel Barr 1712 Holmes Kansas City, MO 64108 816-472-4950 rachelb@rosinpreservation.com		44. Survey date: 5/1/2018 45. Photographer: Brad Finch, f-stop Photography	
FOR SHPO USE					
Date entered in inventory:	Level of survey Additional research needed? reconnaissance intensive yes no		1		
National Register Status:		Other:	<u>, , </u>		
Name:					
□ pending listing □ eligible (ind □ eligible (district) □ not eligible □ not determined	lividually)				







1. Survey number: JP-AS-006-318	3	2. Survey Name: East Town (Original Joplin) Historic Survey Phase 1				
3. County: JASPER		4. Address 1402	Stree	Street (name): E. Valley Street		
5. City: Joplin	Vicinity		·	7. Township/Range/Section: T: R: S:		
8. Historic name (if known):		9. Present/other name (if known):				
10. Ownership: ✓ Private □ Pu						
HISTORICAL INFORMAT	TION					
12. Construction date: 2008		15. Architect:		18. Previously surveyed? Cite survey name in box 22 cont. (page 3)		
13. Significant date/period 1880 - 1970		16. Builder/contractor:		19. On National Register? individual district Cite nomination name in box 22 cont. (page 3)		
14. Area(s) of significance: Community Planning & Development Ethnic History/Black.	ent, and	17. Original or significant owner:		20. National Register eligible? ☐ individually eligible ☑ district potential ☐ C ☑ NC ☐ not eligible ☐ not determined		
21. History and significance on con	tinuation p	page.	22. Sources of inform	ation on continua	ation page. 🗸	
ARCHITECTURAL INFORMATION	l					
23. Category of property: ✓ building ☐ site ☐ structure	Objec	30. Roof material: Asphalt		37. Windows: ✓ historic replacement Pane arrangement 6/6 vinyl sash		
24. Vernacular or property type: Minimal Traditional		31. Chimney placement: N/A		38 Acreage (rural) Visible from public road? ✓		
25. Style: Minimal Traditional		32. Structural system: Frame		39. Changes (describe in box 41 cont.): Addition(s) Date(s):		
26. Plan shape Rectangular		33. Exterior wall cladding: Vinyl		Altered Date(s): Moved Date(s): Other Date(s): Endangered by:		
27. No. of stories:		34. Foundation material CMU	34. Foundation material CMU		y.	
28. No. of bays (1st floor):		35. Basement type: Crawl Space		40. No. of outbuildings (describe in box 40 cont.):		
29. Roof type: Cross-gabled		36. Front porch type/pla Portico	36. Front porch type/placement: Portico		41. Further description of building features and associated resources on continuation page.	
OTHER						
42. Current owner/address:			C Rachel Bar	45. Photographer: Brad Finch, f-stop Photogra		
FOR SHPO USE						
Date entered in inventory:		Level of survey Additional research needed?				
National Register Status:			Other:			
Name:						
	gible (indiv t eligible	ridually)				

21. (cont.) History and significance. Expand box as necessary, or add continuation pages. This resource was constructed in 2008.
This resource is less than fifty years of age and it does not exhibit exception significance necessary to merit individual listing the National Register. This resource would be non-contributing to the East Joplin Residential Historic District, significant for its associations with the early residential development of Joplin, specifically the African American community. Areas of significance are Community Planning & Development, and Ethnic History/Black.
22. (cont.) Sources of information. Expand box as necessary, or add continuation pages. Google Earth, 2018; Joplin City Directory, 1920-1968; United States Census, 1910-1940; Sanborn Map Company. Joplin, Jasper County, Missouri, 1884-1950.
40. (cont.) Description of environment and outbuildings. Expand box as necessary, or add continuation pages. This dwelling faces north and is in the east portion of the Survey Area. A concrete sidewalk abuts the north edge of the property while an east-west gravel alley abuts the south edge. A moveable metal frame carport is located in the southwest corner of the lot.
41. (cont.) Description of primary resource. Expand box as necessary, or add continuation pages. This dwelling faces north and has a rectangular footprint. It has a concrete masonry unit foundation and vinyl cladding. The roof features asphalt shingles and wide eaves. The dwelling is three bays wide and one bay deep. A nested gable ell contains the west bay. A wood door with glazing occupies the center bay while six-over-six vinyl windows occupy the remaining bays. The projecting gable shelters the entrance bay, creating a partial-width open porch. The porch has a concrete foundation and turned wood support post. A secondary entrance with a concrete stoop occupies the west elevation bay.





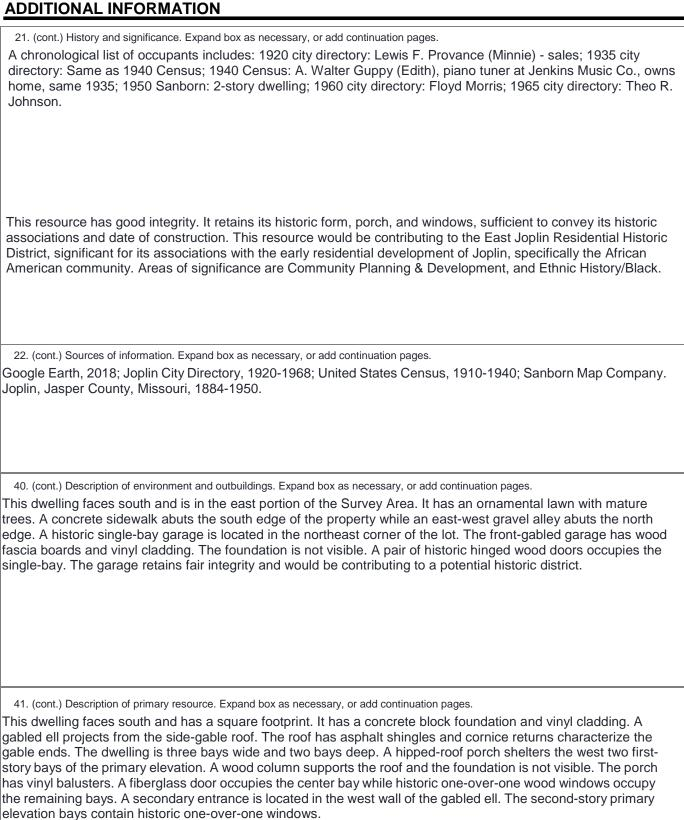
1. Survey number: JP-AS-006-319	Survey Name: East Town (Original Joplin) Historic Survey Phase 1				
3. County: JASPER	4. Address 1411	Stree	Street (name): E. Valley Street		
5. City: Joplin Vicinity		<u> </u>	7. Township/Ra T: R:	_	
8. Historic name (if known):		9. Present/other nam	e (if known):		
10. Ownership: ✓ Private □ Public HISTORICAL INFORMATION	1a. Historic use (if known): Domestic/Single Dwelling	J	11b. Current u Domestic/Si	se: ingle Dwelling	
	45 A valaita at		40. Danierali		
12. Construction date: 2007	15. Architect:		18. Previously Cite survey na	me in box 22 cont. (page 3)	
13. Significant date/period 1880 - 1970	16. Builder/contractor:		19. On National individual Cite nomination	al Register? ☐ district on name in box 22 cont. (page 3)	
14. Area(s) of significance: Community Planning & Development, and Ethnic History/Black.	17. Original or significant owner: 20. National Register eligible		ential C V NC		
21. History and significance on continuation	page. 🗸	22. Sources of informa	ation on continua	ation page. 🗸	
ARCHITECTURAL INFORMATION					
23. Category of property: ✓ building ☐ site ☐ structure ☐ obje	30. Roof material: ct Asphalt		37. Windows: historic Pane arranger	✓ replacement ment 6/6 vinyl sash	
24. Vernacular or property type: Ranch	31. Chimney placemen	nt:	38 Acreage (ru		
25. Style:	32. Structural system: Frame		39. Changes (Addition(s)	describe in box 41 cont.): Date(s):	
26. Plan shape Rectangular	33. Exterior wall claddii Vinyl	,		Altered Date(s): Moved Date(s): Other Date(s):	
27. No. of stories:	34. Foundation materia	al	Endangered b	y:	
28. No. of bays (1st floor):	35. Basement type: Crawl Space		40. No. of outboont.):	ouildings (describe in box 40	
29. Roof type: Side-gabled	36. Front porch type/pla	acement:		scription of building features and ources on continuation page.	
OTHER					
42. Current owner/address:	Rosin Preservation, LL 1712 Holmes Kansas City, MO 6410	43. Form prepared by (name and org.): Rosin Preservation, LLC Rachel Barr 1712 Holmes Kansas City, MO 64108 816-472-4950 rachelb@rosinpreservation.com		44. Survey date: 5/1/2018 45. Photographer: Brad Finch, f-stop Photography	
FOR SHPO USE					
Date entered in inventory:	Level of survey	intensive		earch needed?	
National Register Status:		Other:	, ,		
Name:					
□ pending listing □ eligible (indi □ eligible (district) □ not eligible □ not determined	vidually)				

21. (cont.) History and significance. Expand box as necessary, or add continuation pages. This resource was constructed in 2007.
This resource is less than fifty years of age and it does not exhibit exception significance necessary to merit individual listing the National Register. This resource would be non-contributing to the East Joplin Residential Historic District, significant for its associations with the early residential development of Joplin, specifically the African American community. Areas of significance are Community Planning & Development, and Ethnic History/Black.
22. (cont.) Sources of information. Expand box as necessary, or add continuation pages. Google Earth, 2018; Joplin City Directory, 1920-1968; United States Census, 1910-1940; Sanborn Map Company. Joplin, Jasper County, Missouri, 1884-1950.
40. (cont.) Description of environment and outbuildings. Expand box as necessary, or add continuation pages. This dwelling faces south and is in the east portion of the Survey Area. It has an ornamental lawn with mature trees. A concrete sidewalk abuts the south edge of the property while an east-west gravel alley abuts the north edge. A concrete drive leads to the attached garage. No outbuildings were observed.
41. (cont.) Description of primary resource. Expand box as necessary, or add continuation pages. This Ranch dwelling faces south and has a rectangular footprint. It has a concrete masonry unit foundation and vinyl cladding. The side-gable roof has asphalt shingles. The dwelling is four bays wide and two asymmetrical bays deep. A one-car overhead garage door occupies the first (west) bay while six-over-six vinyl windows occupy the second and fourth bays. A wood door occupies the center bay and is sheltered by a front-gable porch roof. The porch has a concrete masonry unit foundation and turned wood posts support the roof.





1. Survey number: JP-AS-006-320		2. Survey Name: East Town (Original Joplin) Historic Survey Phase 1			Phase 1	
3. County: JASPER		4. Address 1415	Stre	Street (name): E. Valley Street		
5. City: Joplin	Vicinity			7. Township/Ra	=	
8. Historic name (if known):			9. Present/other nar	ne (if known):		
10. Ownership: ✓ Private □ Put	olic 11	a. Historic use (if known): Domestic/Single Dwelling		11b. Current u Domestic/S	ise: ingle Dwelling	
HISTORICAL INFORMAT	ION					
12. Construction date: 1905		15. Architect:		18. Previously Cite survey na	surveyed?	
13. Significant date/period 1880 - 1970		16. Builder/contractor:		individual	19. On National Register? individual district Cite nomination name in box 22 cont. (page 3)	
14. Area(s) of significance: Community Planning & Developme Ethnic History/Black.	nt, and	uistrict potential		v eligible ential ✓ C NC		
21. History and significance on cont	inuation p	page.	22. Sources of inform	ation on continua	ation page. 🗸	
ARCHITECTURAL INFORMATION						
23. Category of property: ✓ building ☐ site ☐ structure	☐ objec	30. Roof material: Asphalt		37. Windows: ✓ historic Pane arranger	replacement	
24. Vernacular or property type:		31. Chimney placement N/A	t:	38 Acreage (re		
25. Style: Queen Anne		32. Structural system: Frame	Frame		39. Changes (describe in box 41 cont.): Addition(s) Date(s): Altered Date(s): Unknown	
26. Plan shape Square		33. Exterior wall cladding: Vinyl		Moved Date(s): Other Date(s): Endangered by:		
27. No. of stories:		34. Foundation material CMU	I	Endangered b	y.	
28. No. of bays (1st floor): 3		35. Basement type: Unknown		40. No. of outboont.):	ouildings (describe in box 40	
29. Roof type: Cross-gabled		36. Front porch type/pla Open, partial-width	acement:		scription of building features and cources on continuation page.	
OTHER						
42. Current owner/address:		43. Form prepared by (name and org.): Rosin Preservation, LLC Rachel Barr 1712 Holmes Kansas City, MO 64108 816-472-4950 rachelb@rosinpreservation.com			44. Survey date: 5/1/2018 45. Photographer: Brad Finch, f-stop Photography	
FOR SHPO USE						
Date entered in inventory:		Level of survey	intensive		earch needed?	
National Register Status:		1	Other:			
Name:						
	ible (indiv eligible	ridually)				









1. Survey number: JP-AS-006-32	1	Survey Name: East Town (Original Joplin) Historic Survey Phase 1			Phase 1
3. County: JASPER		4. Address 1416	Street (name): E. Valley Street		ley Street
5. City: Joplin	Vicinity		·	7. Township/Ra	=
8. Historic name (if known):			9. Present/other nam	ne (if known):	-
10. Ownership: Private	ublic 11	a. Historic use (if known): Domestic/Single Dwelling		11b. Current u Domestic/S	se: ingle Dwelling
HISTORICAL INFORMA	TION			I	
12. Construction date: 1905		15. Architect:		18. Previously Cite survey na	surveyed? me in box 22 cont. (page 3)
13. Significant date/period 1880 - 1970		16. Builder/contractor:		19. On National Register? individual district Cite nomination name in box 22 cont. (page 3)	
14. Area(s) of significance: Community Planning & Developm Ethnic History/Black.	nent, and	17. Original or significant owner: 20. National Register e individually eligible district potential not eligible		r eligible ential ☐ C 🗹 NC	
21. History and significance on co	ntinuation p	page.	22. Sources of inform	ation on continua	ation page. 🗸
ARCHITECTURAL INFORMATION	N				
23. Category of property: ✓ building ☐ site ☐ structure	☐ objec	30. Roof material: Asphalt		37. Windows: historic Pane arranger	✓ replacement ment 1/1 vinyl sash
24. Vernacular or property type: Bungalow/Bungaloid				38 Acreage (re	
25. Style:		32. Structural system: Frame		39. Changes (describe in box 41 cont.): Addition(s) Date(s):	
26. Plan shape Square		33. Exterior wall cladding: Vinyl		Altered Date(s): c.2000 Moved Date(s): Other Date(s): Endangered by:	
27. No. of stories:		34. Foundation material CMU	I	Endangered b	y.
28. No. of bays (1st floor):		35. Basement type: Unknown		40. No. of outboont.):	ouildings (describe in box 40
29. Roof type: Front-gabled		36. Front porch type/pla Stoop	acement:		scription of building features and cources on continuation page.
OTHER					
42. Current owner/address:		43. Form prepared by (name and org.): Rosin Preservation, LLC Rachel Barr 1712 Holmes Kansas City, MO 64108 816-472-4950 rachelb@rosinpreservation.com		45. Photographer: Brad Finch, f-stop Photogr	
FOR SHPO USE					
Date entered in inventory:		Level of survey reconnaissance intensive Additional research needed? yes no			
National Register Status:			Other:	,,,,	
Name:					
	igible (indiv ot eligible	ridually)			

21. (cont.) History and significance. Expand box as necessary, or add continuation pages.

A chronological list of occupants includes: 1910 Census: John W. Boyd, Jr. (Grace), white, salesman at grain company, owns home; 1920 city directory: John G. McLaughlin (Lizzie) - barnman Street Railway; 1940 Census: John Nelson (Mildred, son Jimmy), white, shovels underground with St. Louis M. & Smelting Co., owns home, Joplin MO 1935; 1950 Sanborn: 1-story dwelling; 1960 city directory: Mrs. Edith M. Guppy - widow; 1965 city directory: Mrs. Edith M. Guppy.

This resource has poor integrity. Non-historic alterations, including siding and windows, as well as the alteration of the front porch/stoop/vestibule, which is not what appears on the 1950 Sanborn Map, compromise the ability of this resource to convey its historic function and date of construction. This resource would be non-contributing to the East Joplin Residential Historic District, significant for its associations with the early residential development of Joplin, specifically the African American community. Areas of significance are Community Planning & Development, and Ethnic History/Black.

22. (cont.) Sources of information. Expand box as necessary, or add continuation pages.

Google Earth, 2018; Joplin City Directory, 1920-1968; United States Census, 1910-1940; Sanborn Map Company. Joplin, Jasper County, Missouri, 1884-1950.

40. (cont.) Description of environment and outbuildings. Expand box as necessary, or add continuation pages.

This dwelling faces north and is in the east portion of the Survey Area. A concrete sidewalk abuts the north edge of the property while an east-west gravel alley abuts the south edge. A concrete walkway leads to the stoop. Brick and stone edging lines the walkway and sidewalk. A large, corrugated metal garage is located east of the dwelling. It has a front-gable roof and a concrete drive leads to the single vehicular bay. The garage is less than fifty years of age and would be non-contributing to a potential historic district.

41. (cont.) Description of primary resource. Expand box as necessary, or add continuation pages.

This dwelling faces north and has a square footprint. It has a concrete block foundation, vinyl cladding, and an asphalt shingle roof. The dwelling is three bays wide and two bays deep. An enclosed entrance with an asymmetrical gable roof and wood door occupies the center bay. One-over-one vinyl windows occupy the remaining bays. The dwelling has a concrete stoop with metal pipe railings.

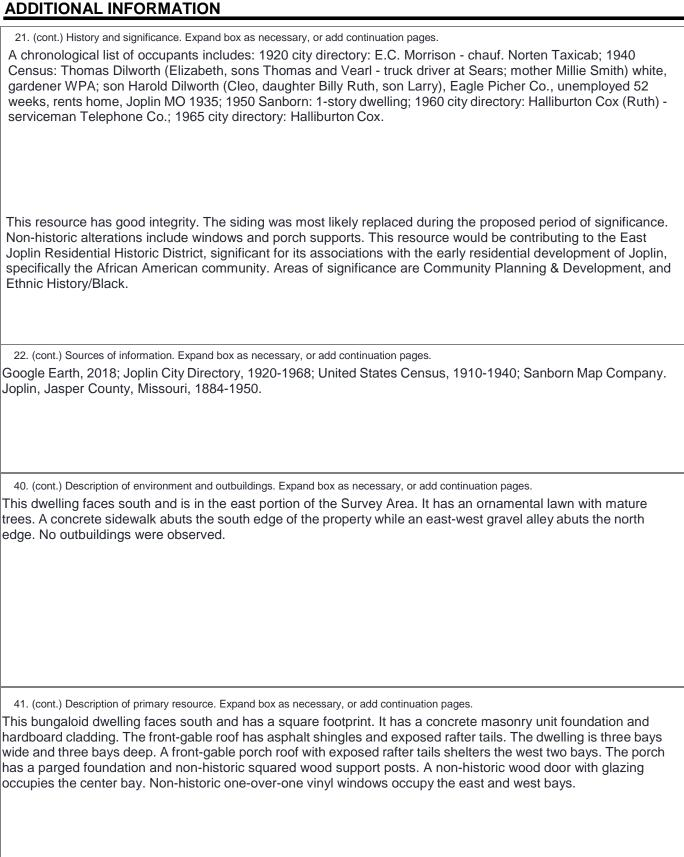








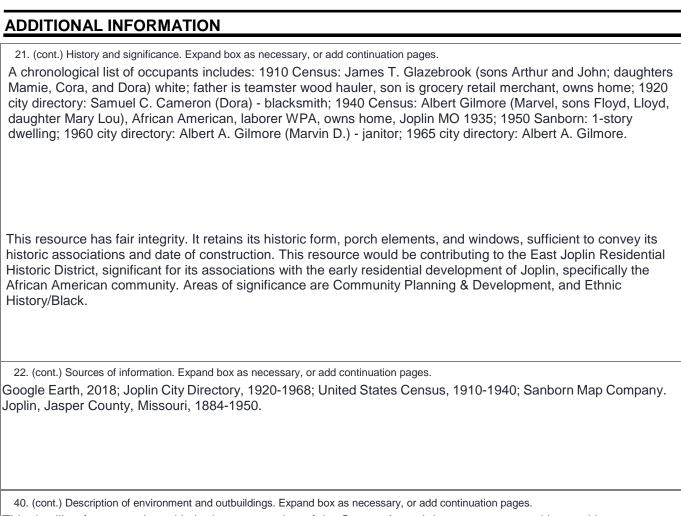
1. Survey number: JP-AS-006-32	2	Survey Name: East Town (Original Joplin) Historic Survey Phase 1			Phase 1	
3. County: JASPER		4. Address 1419	Str	Street (name): E. Valley Street		
5. City: Joplin	Vicinity		·	7. Township/Ra	=	
8. Historic name (if known):			9. Present/other na	ame (if known):		
10. Ownership: Private P	ublic 11	a. Historic use (if known): Domestic/Single Dwelling		11b. Current u Domestic/S	ise: ingle Dwelling	
HISTORICAL INFORMA	TION	<u> </u>			· ·	
12. Construction date:		15. Architect:		18. Previously	surveyed?	
1915				Cite survey na	me in box 22 cont. (page 3)	
13. Significant date/period		16. Builder/contractor:		19. On Nation	19. On National Register?	
1880 - 1970				individual	district	
				Cite nomination	on name in box 22 cont. (page 3)	
14. Area(s) of significance:		17. Original or significal	nt owner:	20. National R	Register eligible?	
Community Planning & Developm	nent, and			individually district pote		
Ethnic History/Black.				not eligible		
21. History and significance on co	ntinuation p	oage. 🗸	22. Sources of infor	mation on continua	ation page. 🗸	
ARCHITECTURAL INFORMATIO	N					
23. Category of property:		30. Roof material:	30. Roof material:		37. Windows:	
✓ building ☐ site ☐ structure	objec	Asphalt			historic replacement	
				Pane arranger	ment 1/1 vinyl sash	
24. Vernacular or property type:		31. Chimney placement	t:	38 Acreage (r	ural)	
Bungalow/Bungaloid		N/A			Visible from public road? 39. Changes (describe in box 41 cont.):	
25. Style:		32. Structural system: Frame		39. Changes (Addition(s)		
26. Plan shape		33. Exterior wall cladding	ng:	✓ Altered Moved	` '	
Square 27. No. of stories:		harcboard	34. Foundation material		Date(s):	
1		CMU	I	Endangered b	y.	
28. No. of bays (1st floor): 3		35. Basement type: Unknown		40. No. of outle cont.):	ouildings (describe in box 40	
29. Roof type: Front-gabled		36. Front porch type/pla Recessed, partial-wid			scription of building features and cources on continuation page.	
OTHER						
42. Current owner/address:		43. Form prepared by (43. Form prepared by (name and org.):		44. Survey date:	
			Rosin Preservation, LLC Rachel Barr		5/1/2018	
		1712 Holmes			45. Photographer:	
		Kansas City, MO 64108 816-472-4950 rachelb@rosinpreservation.com		om	Brad Finch, f-stop Photography	
FOR SHPO USE		810-472-4930 Tacheib	z rosinpreservation.c	OIII		
		1				
Date entered in inventory:		Level of survey reconnaissance intensive Additional research needed yes no				
National Register Status:		reconnaissance	Other:	□ yes □	TIO	
☐ listed ☐ in listed district			Caron.			
Name:						
pending listing el	igible (indiv	vidually)				
	ot eligible					
not determined						







1. Survey number: JP-AS-006-323	2. Survey Name: East	t Town (Original Joplin)	Historic Survey	Phase 1	
3. County: JASPER	4. Address 1423	Stree	Street (name): E. Valley Street		
5. City: Joplin Vicinity			7. Township/Ra	=	
8. Historic name (if known):		9. Present/other nam	l	·	
10. Ownership: ✓ Private □ Public □ HISTORICAL INFORMATION	1a. Historic use (if known): Domestic/Single Dwelling	3	11b. Current u Domestic/S	ise: ingle Dwelling	
12. Construction date:	15. Architect:		18. Previously	surveyed?	
1910			Cite survey na	me in box 22 cont. (page 3)	
13. Significant date/period 1880 - 1970	16. Builder/contractor:		19. On Nation individual Cite nomination	al Register? district n name in box 22 cont. (page 3)	
14. Area(s) of significance: Community Planning & Development, and Ethnic History/Black.	17. Original or significant owner: 20. National Register eliginal individually eligible district potential not eligible not eligible		v eligible ential ✓ C ☐ NC		
21. History and significance on continuation	page.	22. Sources of informa	ation on continua	ation page. 🗸	
ARCHITECTURAL INFORMATION 23. Category of property: ✓ building ☐ site ☐ structure ☐ obje	30. Roof material: ct Asphalt		37. Windows: ✓ historic Pane arranger	replacement	
24. Vernacular or property type: Bungalow/Bungaloid			38 Acreage (r		
25. Style:	32. Structural system: Frame		39. Changes (Addition(s) Altered		
26. Plan shape Rectangular	33. Exterior wall claddi Vinyl	,		Date(s): c.2000 Date(s): Date(s):	
27. No. of stories:	34. Foundation materia	al	Endangered b	y;	
28. No. of bays (1st floor):	35. Basement type: Unknown		40. No. of outboont.):	ouildings (describe in box 40	
29. Roof type: Front-gabled	36. Front porch type/pl Open, partial-width	acement:		scription of building features and sources on continuation page.	
OTHER					
42. Current owner/address:	Rosin Preservation, LL 1712 Holmes Kansas City, MO 6410	43. Form prepared by (name and org.): Rosin Preservation, LLC Rachel Barr 1712 Holmes Kansas City, MO 64108 816-472-4950 rachelb@rosinpreservation.com		44. Survey date: 5/1/2018 45. Photographer: Brad Finch, f-stop Photography	
FOR SHPO USE				•	
Date entered in inventory:	Level of survey	intensive		earch needed?	
National Register Status: ☐ listed ☐ in listed district		Other:			
Name:					
 □ pending listing □ eligible (indicate) □ not eligible □ not determined 	ividually)				



This dwelling faces south and is in the east portion of the Survey Area. It has an ornamental lawn with mature trees. A chain-link fence encircles the lot. A concrete sidewalk abuts the south edge of the property while an east-west gravel alley abuts the north edge. A modern gambrel roof shed is located in the northwest corner. It would be non-contributing to a potential historic district.

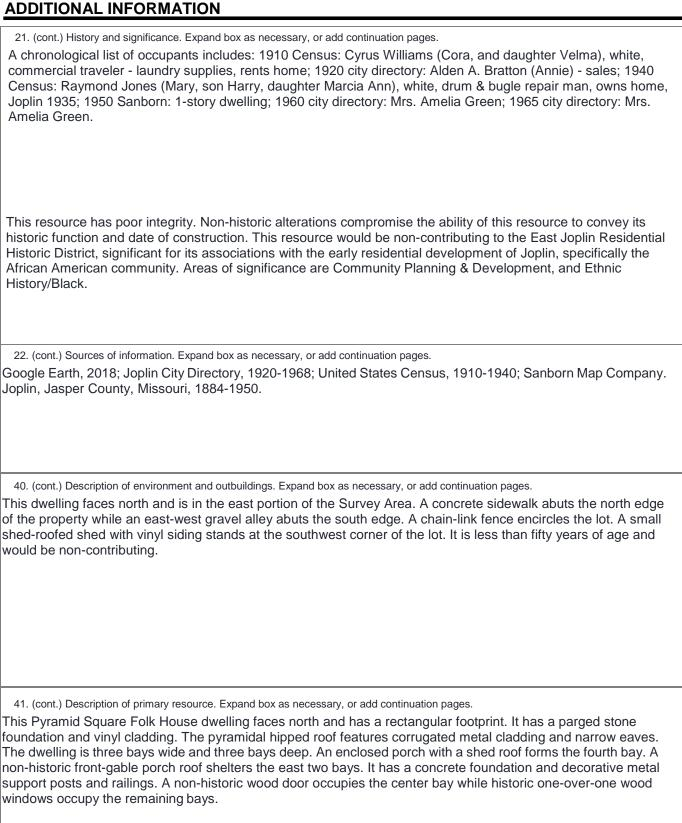
41. (cont.) Description of primary resource. Expand box as necessary, or add continuation pages.

This bungaloid dwelling faces south and has a rectangular footprint. It has a concrete block and concrete masonry unit foundation and wide-profile vinyl cladding. The front-gable roof has asphalt shingles. The dwelling is three bays wide and three bays deep. An open, front-gable roof porch shelters the west two bays. The porch has a concrete block foundation and non-historic matchstick balustrade. Tapered, vinyl-wrapped columns on concrete piers support the roof. A wood door occupies the center bay while one-over-one wood windows occupy the remaining bays.





1. Survey number: JP-AS-006-324	2. Survey Name: East Town (Original Joplin) Historic Survey Phase 1				
3. County: JASPER	4. Address 1424	Stree	Street (name): E. Valley Street		
5. City: Joplin Vicinity		<u> </u>	7. Township/Ra	=	
8. Historic name (if known):		9. Present/other nam	e (if known):		
10. Ownership: ✓ Private □ Public HISTORICAL INFORMATION	1a. Historic use (if known): Domestic/Single Dwelling		11b. Current u Domestic/Si	se: ingle Dwelling	
12. Construction date:	15. Architect:		18. Previously	oursoyed?	
1905	15. Architect.		_	me in box 22 cont. (page 3)	
13. Significant date/period 1880 - 1970	16. Builder/contractor:		19. On National individual Cite nomination	al Register? district on name in box 22 cont. (page 3)	
14. Area(s) of significance: Community Planning & Development, and Ethnic History/Black.	17. Original or significant owner: 20. National Register eligible		ential C V NC		
21. History and significance on continuation	page.	22. Sources of informa	ation on continua	ation page. 🗸	
ARCHITECTURAL INFORMATION					
23. Category of property: ✓ building ☐ site ☐ structure ☐ obje	30. Roof material: Metal		37. Windows: ✓ historic Pane arranger	replacement	
24. Vernacular or property type: Pyramid Folk	31. Chimney placemen	nt:	38 Acreage (ru		
25. Style:	32. Structural system: Frame		39. Changes (Addition(s)	describe in box 41 cont.): Date(s):	
26. Plan shape Rectangular	33. Exterior wall claddii Vinyl	,		Altered Date(s): c.2010 Moved Date(s): Other Date(s):	
27. No. of stories:	34. Foundation materia Stone	al	Endangered b	y:	
28. No. of bays (1st floor): 3	35. Basement type: Unknown		40. No. of outboont.):	ouildings (describe in box 40	
29. Roof type: Hipped with lower cross-gable	36. Front porch type/pla Open, partial-width	acement:		scription of building features and ources on continuation page.	
OTHER 42. Current owner/address: FOR SHPO USE	43. Form prepared by (Rosin Preservation, LL 1712 Holmes Kansas City, MO 6410816-472-4950 rachelbe	C Rachel Barr		44. Survey date: 5/1/2018 45. Photographer: Brad Finch, f-stop Photography	
	1				
Date entered in inventory:	Level of survey reconnaissance	intensive		earch needed? no	
National Register Status: listed in listed district		Other:			
Name:					
☐ pending listing ☐ eligible (indi☐ eligible (district) ☐ not eligible ☐ not determined	vidually)				







1. Survey number: JP-AS-006-325	2. Survey Name: East	Town (Original Joplin)	Historic Survey F	Phase 1	
3. County: JASPER	4. Address 1501	Stree	Street (name): E. Valley Street		
5. City: Joplin Vicinity			7. Township/Ra T: R:	=	
8. Historic name (if known):	<u></u>	9. Present/other nam	e (if known):		
10. Ownership: ✓ Private □ Public HISTORICAL INFORMATION	1a. Historic use (if known): Domestic/Single Dwelling	1	11b. Current u Domestic/Si	se: ngle Dwelling	
12. Construction date:	15. Architect:		18. Previously	ourwoyed?	
1910	15. Architect.			me in box 22 cont. (page 3)	
13. Significant date/period	16. Builder/contractor:		19. On Nationa	al Register?	
1880 - 1970	individual [☐ district on name in box 22 cont. (page 3)		
14. Area(s) of significance:	17. Original or significa	ant owner:		egister eligible?	
Community Planning & Development, and Ethnic History/Black.			individually eligible district potential not eligible not determined □ Individually eligible □ Individually eligible □ Individually eligible		
21. History and significance on continuation	page.	22. Sources of informa	ation on continua	ation page.	
ARCHITECTURAL INFORMATION					
23. Category of property: ✓ building ☐ site ☐ structure ☐ obje	30. Roof material: Metal		37. Windows: ✓ historic Pane arranger	replacement	
24. Vernacular or property type: Gabled-Ell	31. Chimney placemen	nt:	38 Acreage (ru		
25. Style:	32. Structural system: Frame		39. Changes (Addition(s)	describe in box 41 cont.): Date(s):	
26. Plan shape Rectangular	Stone			Altered Date(s): c.2000 Moved Date(s): Other Date(s):	
27. No. of stories:	34. Foundation materia Parged	al	Endangered b	y:	
28. No. of bays (1st floor):	35. Basement type: Unknown		40. No. of outboont.):	ouildings (describe in box 40	
29. Roof type: Hipped with lower cross-gable OTHER	36. Front porch type/pla Open, partial-width	acement:		scription of building features and ources on continuation page.	
42. Current owner/address:	43. Form prepared by (Rosin Preservation, LL 1712 Holmes Kansas City, MO 6410 816-472-4950 rachelb(.C Rachel Barr		44. Survey date: 5/1/2018 45. Photographer: Brad Finch, f-stop Photography	
FOR SHPO USE					
Date entered in inventory:	Level of survey reconnaissance	intensive		earch needed? no	
National Register Status:		Other:			
Name:					
☐ pending listing ☐ eligible (indi☐ eligible (district) ☐ not eligible ☐ not determined	ividually)				

21. (cont.) History and significance. Expand box as necessary, or add continuation pages.

A chronological list of occupants includes: 1910 Census: Fred Langdon (Weasel), white, motorman for streetcar, rents home; 1920 city directory: James H. Drennan (Minnie) - car inspector Frisco Railway; 1940 Census: Elmer McDehaven (Jennie), white, city Street Department, owns home, Joplin MO 1935; 1950 Sanborn: 1-story dwelling; 1960 city directory: Bud Spencer (Pearl) - watchman Eagle-Picher; 1965 city directory: W. Dan Cox.

This resource has fair integrity. Non-historic alterations include replacement windows and removal of the porch roof. It retains its historic form and unique cladding, sufficient to convey its historic associations and date of construction. This resource would be contributing to the East Joplin Residential Historic District, significant for its associations with the early residential development of Joplin, specifically the African American community. Areas of significance are Community Planning & Development, and Ethnic History/Black.

22. (cont.) Sources of information. Expand box as necessary, or add continuation pages.

Google Earth, 2018; Joplin City Directory, 1920-1968; United States Census, 1910-1940; Sanborn Map Company. Joplin, Jasper County, Missouri, 1884-1950.

40. (cont.) Description of environment and outbuildings. Expand box as necessary, or add continuation pages.

This dwelling faces south and is in the east portion of the Survey Area. It has an ornamental lawn with mature trees. A concrete sidewalk abuts the south edge of the property while an east-west gravel alley abuts the north edge. A concrete retaining wall abuts the sidewalk and a fieldstone retaining wall lines the west edge of the property. A historic garage outbuilding is located in the northwest corner of the lot. The front-gable roof fronts N. Garden Avenue to the west. It has a parged foundation and Permastone cladding. Asphalt shingles clad the gable. It is two bays wide and one bay deep. Historic wood hinged garage doors occupy the primary bays. A bank of three historic wood windows occupies the north elevation bay. One window retains six-light glazing while the other two are boarded up. The garage retains good integrity and would be contributing to a potential historic district.

41. (cont.) Description of primary resource. Expand box as necessary, or add continuation pages.

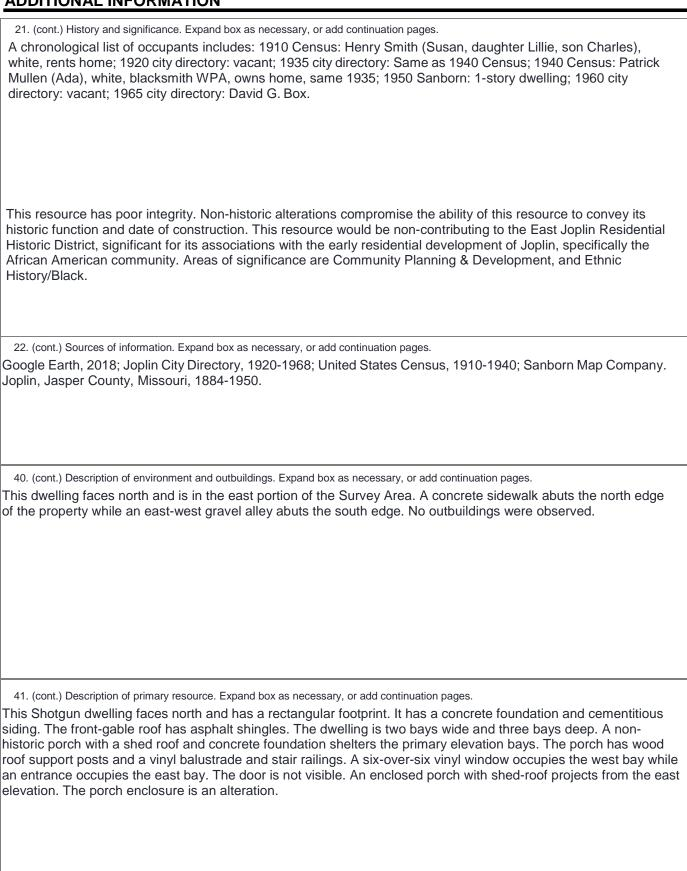
This dwelling faces south and has a rectangular footprint. It has a parged foundation and metal roof. The siding is stucco that is scored and painted to look like stone and appears to be historic, although this cannot be confirmed. The roof has wood soffits and cornice returns characterize the gable-end. The gable has wood clapboard cladding. A wide wood frieze is present at the east and west elevations. The dwelling is three bays wide and three bays deep. A gabled-ell contains the east bay. A fiberglass door occupies the center bay. A one-over-one wood window occupies the west bay while a one-over-one vinyl window occupies the east bay. The windows have historic wood trim. A non-historic, open porch spans the west two bays. It has a wood floor and matchstick balustrade. The corrugated metal shed roof shelters the center bay only.







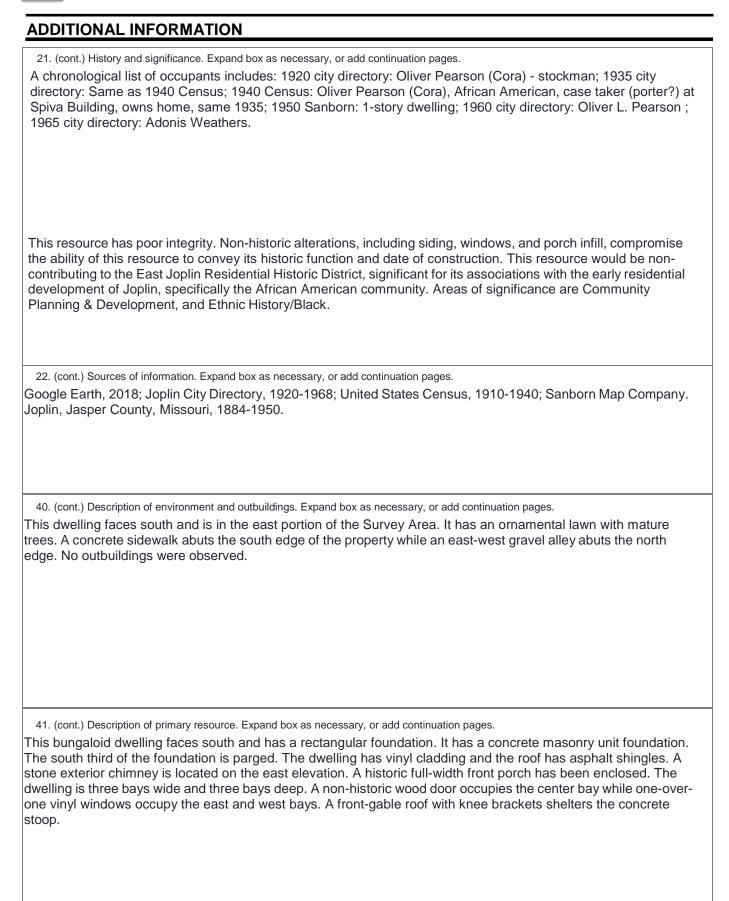
1. Survey number: JP-AS-006-326	2. Survey Name: East	Town (Original Joplin)	Historic Survey F	Phase 1	
3. County: JASPER	4. Address 1502	Stree	Street (name): E. Valley Street		
5. City: Joplin Vicinity			7. Township/Ra T: R:	=	
8. Historic name (if known):		9. Present/other nam	e (if known):		
10. Ownership: Private Public 1: HISTORICAL INFORMATION	1a. Historic use (if known): Domestic/Single Dwelling	1	11b. Current u Domestic/Si	se: ngle Dwelling	
12. Construction date:	15. Architect:		18. Previously	oursoyed?	
1910	13. Aldilledt.			me in box 22 cont. (page 3)	
13. Significant date/period	16. Builder/contractor:		19. On Nationa	al Register?	
1880 - 1970	individual [☐ district on name in box 22 cont. (page 3)		
14. Area(s) of significance:	17. Original or significa	ant owner:		egister eligible?	
Community Planning & Development, and Ethnic History/Black.			individually eligible district potential not eligible not determined □ C ✓ NC □ not determined		
21. History and significance on continuation	page.	22. Sources of informa	ation on continua	ation page.	
ARCHITECTURAL INFORMATION					
23. Category of property: ✓ building ☐ site ☐ structure ☐ objections.	30. Roof material: Asphalt		37. Windows: historic Pane arranger	✓ replacement ment 6/6 vinyl sash	
24. Vernacular or property type: Shotgun	31. Chimney placemen	nt:	38 Acreage (ru		
25. Style:	Frame		39. Changes (Addition(s)	describe in box 41 cont.): Date(s):	
26. Plan shape Rectangular	33. Exterior wall claddii Hardboard			Altered Date(s): c.2010 Moved Date(s): Other Date(s):	
27. No. of stories:	34. Foundation materia Concrete	al	Endangered b	y:	
28. No. of bays (1st floor):	35. Basement type: Unknown		40. No. of outboont.):	ouildings (describe in box 40	
29. Roof type: Front-gabled	36. Front porch type/pla Open, full-width	acement:		scription of building features and ources on continuation page.	
OTHER					
42. Current owner/address:		43. Form prepared by (name and org.):		44. Survey date:	
	Rosin Preservation, LL	.C Rachel Barr	nhart	5/1/2018	
	Kansas City, MO 6410	1712 Holmes Kansas City, MO 64108 816-472-4950 rachelb@rosinpreservation.com		45. Photographer: Brad Finch, f-stop Photography	
FOR SHPO USE					
Date entered in inventory:	Level of survey	intensive		earch needed?	
National Register Status:	1	Other:			
Name:					
□ pending listing □ eligible (indi □ eligible (district) □ not eligible □ not determined	vidually)				







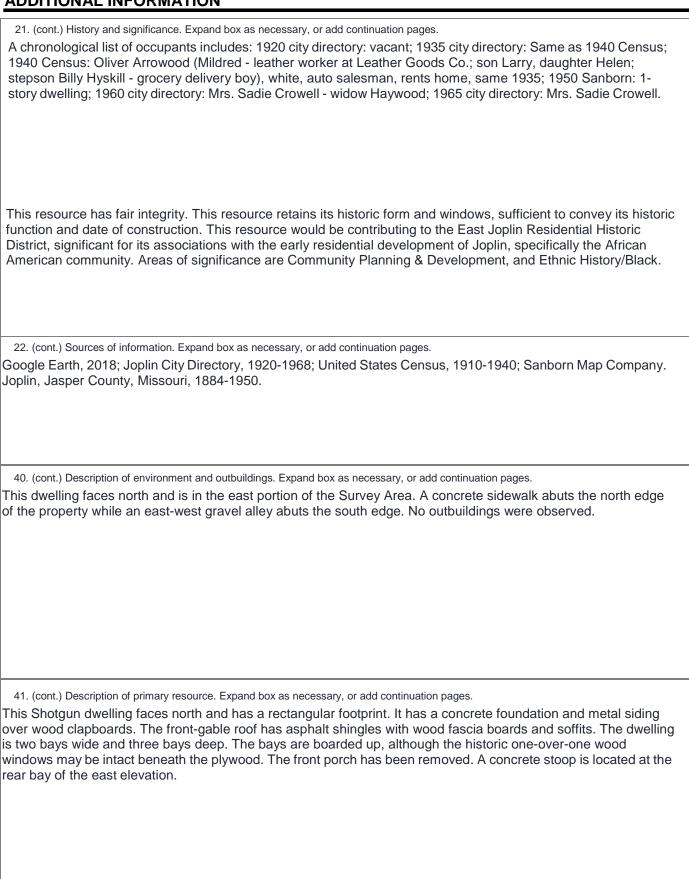
1. Survey number: JP-AS-006-327		2. Survey Name: East	Town (Original Jop	plin) Historic Survey	Historic Survey Phase 1		
3. County: JASPER		4. Address 1503 Street		Street (name): E. Val	t (name): E. Valley Street		
5. City: Joplin	icinity			7. Township/Ra	=		
8. Historic name (if known):			9. Present/other	name (if known):	-		
10. Ownership: ✓ Private Publ		a. Historic use (if known):		11b. Current u			
HISTORICAL INFORMATION		Domestic/Single Dwelling		Domestic/S	ingle Dwelling		
12. Construction date:		15. Architect:		18. Previously	curveyed?		
		13. Alchitect.			me in box 22 cont. (page 3)		
1910							
13. Significant date/period		16. Builder/contractor:			19. On National Register?		
1880 - 1970				individual	district		
				Cite nomination	on name in box 22 cont. (page 3)		
14. Area(s) of significance:		17. Original or significar	nt owner:		legister eligible?		
Community Planning & Developmen	it, and				individually eligible ✓ district potential ✓ not eligible ✓ not determined		
Ethnic History/Black.							
21. History and significance on contin	nuation pa	age.	22. Sources of inf	formation on continua	ation page.		
ARCHITECTURAL INFORMATION							
23. Category of property:		30. Roof material:	37. Windows:				
✓ building ☐ site ☐ structure [object	Asphalt			✓ historic ✓ replacement		
				Pane arranger	Pane arrangement multi/1 wood, 1/1 vinyl sash		
24. Vernacular or property type:		31. Chimney placement	:	38 Acreage (r	ural)		
Bungalow/Bungaloid		Exterior		Visible from p			
25. Style:		32. Structural system: Frame		39. Changes (✓ Addition(s)	describe in box 41 cont.): Date(s): Unknown		
26. Plan shape		33. Exterior wall claddin	ig:	✓ Altered ✓ Moved	Date(s): Unknown Date(s): Unknown Date(s):		
Rectangular		Vinyl		Other	Date(s):		
27. No. of stories:		34. Foundation material Parged		Endangered b	y:		
28. No. of bays (1st floor):		35. Basement type: Unknown		40. No. of outle cont.):	ouildings (describe in box 40		
29. Roof type: Front-gabled		36. Front porch type/pla Portico	cement:	41. Further de associated res	scription of building features and cources on continuation page.		
OTHER							
42. Current owner/address:		43. Form prepared by (name and org.):			44. Survey date:		
		Rosin Preservation, LLC	C Rachel	l Barnhart	5/1/2018		
		1712 Holmes			45. Photographer:		
			Kansas City, MO 64108 816-472-4950 rachelb@rosinpreservation.com		Brad Finch, f-stop Photograp		
FOR SHPO USE		010-472-4930 facileid@	erosinpreservation	1.00111			
		Laval of average		A delitional non			
Date entered in inventory:		Level of survey reconnaissance	intensive	yes	Additional research needed?		
National Register Status:			Other:				
☐ listed ☐ in listed district							
Name:							
	ole (indivi	dually)					
eligible (district) not e	eligible						







1. Survey number: JP-AS-006-328		2. Survey Name: East	Town (Original Joplin)	oplin) Historic Survey Phase 1		
3. County: JASPER		4. Address 1504	Stree	reet (name): E. Valley Street		
5. City: Joplin	cinity			7. Township/Ra	=	
8. Historic name (if known):		9. Present/other nam	ne (if known):			
10. Ownership: ✓ Private □ Public	118	a. Historic use (if known): Domestic/Single Dwelling			11b. Current use: Domestic/Single Dwelling	
HISTORICAL INFORMATIO	N					
12. Construction date:		15. Architect:		18. Previously	•	
1905				Cite survey na	me in box 22 cont. (page 3)	
13. Significant date/period		16. Builder/contractor:		19. On Nation	al Register?	
1880 - 1970				individual	district	
				Cite nomination	on name in box 22 cont. (page 3)	
14. Area(s) of significance:		17. Original or significar	nt owner:		egister eligible?	
Community Planning & Development, Ethnic History/Black.	, and			individually eligible ✓ district potential ✓ C NC not eligible not determined		
,						
21. History and significance on continu	ation p	age.	22. Sources of inform	ation on continua	ation page. 🗹	
23. Category of property:	1	30. Roof material:		37. Windows: historic replacement		
✓ building	object	Asphalt		Pane arrangement Not visible		
24. Vernacular or property type: Shotgun		31. Chimney placement N/A	ï	38 Acreage (ru Visible from pu		
25. Style:		32. Structural system: Frame		39. Changes (describe in box 41 cont.): Addition(s) Date(s): Altered Date(s): c 2014		
26. Plan shape Rectangular		33. Exterior wall cladding: Metal		Altered Moved Other	Date(s): c.2014 Date(s): Date(s):	
27. No. of stories:		34. Foundation material Concrete		Endangered b	y:	
28. No. of bays (1st floor):		35. Basement type: Unknown		40. No. of outb	ouildings (describe in box 40	
29. Roof type: Front-gabled		36. Front porch type/pla Platform	cement:		scription of building features and ources on continuation page.	
OTHER		•				
42. Current owner/address:		43. Form prepared by (r	43. Form prepared by (name and org.):		44. Survey date:	
			Rosin Preservation, LLC Rachel Bar		5/1/2018	
		1712 Holmes Kansas City, MO 64108	.		45. Photographer:	
		816-472-4950 rachelb@		Brad Finch, f-stop Photograp		
FOR SHPO USE						
Date entered in inventory:		Level of survey	Level of survey		Additional research needed?	
		reconnaissance	intensive	□ yes □	no	
National Register Status: ☐ listed ☐ in listed district			Other:			
Name:						
		idually)				
eligible (district) not eli not determined	gible					







1. Survey number: JP-AS-006-329		2. Survey Name: East	Town (Original Joplin)	Original Joplin) Historic Survey Phase 1		
3. County: JASPER		4. Address 1506	Stre	Street (name): E. Valley Street		
5. City: Joplin	Vicinity			7. Township/Ra	=	
8. Historic name (if known):			9. Present/other nar	ne (if known):	-	
10. Ownership: ✓ Private □ Pu	blic 11	a. Historic use (if known): Domestic/Single Dwelling		11b. Current u Domestic/S	ise: ingle Dwelling	
HISTORICAL INFORMAT	ION					
12. Construction date:		15. Architect:	15. Architect:		surveyed? me in box 22 cont. (page 3)	
13. Significant date/period 1880 - 1970		16. Builder/contractor:	19. On National Register? individual district Cite nomination name in box 22 cont		district	
14. Area(s) of significance: Community Planning & Development, and Ethnic History/Black.		17. Original or significan	nt owner:	individually	20. National Register eligible? individually eligible ✓ district potential not eligible not determined	
21. History and significance on con	tinuation p	page.	22. Sources of inform	ation on continua	ation page. 🗸	
ARCHITECTURAL INFORMATION						
23. Category of property: ✓ building ☐ site ☐ structure ☐ object		30. Roof material: Asphalt		37. Windows: ☐ historic		
24. Vernacular or property type: Gabled-Ell		31. Chimney placement	t:		38 Acreage (rural) Visible from public road? ✓	
25. Style:		32. Structural system: Frame		39. Changes (describe in box 41 cont.): Addition(s) Date(s): Altered Date(s): c.2010 Moved Date(s): Other Date(s):		
26. Plan shape Rectangular		33. Exterior wall cladding: Vinyl				
27. No. of stories: 1.5		34. Foundation material Parged	l	Endangered b	y:	
28. No. of bays (1st floor):		35. Basement type: Unknown		cont.):	ouildings (describe in box 40	
29. Roof type: Cross-gabled		36. Front porch type/pla Stoop	acement:		scription of building features and sources on continuation page.	
OTHER						
42. Current owner/address:		43. Form prepared by (name and org.): Rosin Preservation, LLC Rachel Barr 1712 Holmes Kansas City, MO 64108 816-472-4950 rachelb@rosinpreservation.com		45. Photographer: Brad Finch, f-stop Photograph		
FOR SHPO USE						
Date entered in inventory:		Level of survey reconnaissance intensive		Additional research needed? yes no		
National Register Status:			Other:		·	
Name:						
	gible (indiv : eligible	ridually)				

ADDITIONAL INFORMATION
21. (cont.) History and significance. Expand box as necessary, or add continuation pages. A chronological list of occupants includes: 1920 city directory: Arthur Barron (Maggie); 1940 Census: Leonard Collings (Gladys, sons Leonard Jr., Bobby; daughters Janet, Joan), white, truck driver, rents home, Joplin MO 1935; 1950 Sanborn: 1-story dwelling; 1960 city directory: Harry A. Irish (Margene); 1965 city directory: Harry A. Irish.
This resource has poor integrity. Non-historic alterations compromise the ability of this resource to convey its historic function and date of construction. This resource would be non-contributing to the East Joplin Residential Historic District, significant for its associations with the early residential development of Joplin, specifically the African American community. Areas of significance are Community Planning & Development, and Ethnic History/Black.
22. (cont.) Sources of information. Expand box as necessary, or add continuation pages. Google Earth, 2018; Joplin City Directory, 1920-1968; United States Census, 1910-1940; Sanborn Map Company. Joplin, Jasper County, Missouri, 1884-1950.
40. (cont.) Description of environment and outbuildings. Expand box as necessary, or add continuation pages. This dwelling faces north and is located in the east portion of the Survey Area. A single-bay garage with a front-gable roof is located in the southeast corner. It has an asphalt roof, vinyl cladding, and non-historic overhead garage door. It has poor integrity and would be non-contributing to a potential historic district.
41. (cont.) Description of primary resource. Expand box as necessary, or add continuation pages. This Gabled-Ell dwelling faces north and has a rectangular footprint. It has a parged foundation, vinyl siding, and an asphalt shingle roof. The dwelling is three bays wide and two bays deep. A non-historic enclosed porch contains the east two bays. The porch enclosure is an alteration. A non-historic wood door with glazing occupies the first (east) bay while a pair of six-over-six vinyl windows occupies the second bay. The third bay and gable-end contain a single six-over-six vinyl window each. A non-historic side-gable carport projects from the east elevation.







1. Survey number: JP-AS-006-330	Survey Name: East Town (Original Joplin) Historic Survey Phase 1				
3. County: JASPER	4. Address 1511	Stree	t (name): E. Valley Street		
5. City: Joplin Vicinity			7. Township/Ra	=	
8. Historic name (if known):	1	9. Present/other nam	e (if known):		
✓ Private	1a. Historic use (if known): Domestic/Single Dwelling		11b. Current u Domestic/Si	se: ingle Dwelling	
HISTORICAL INFORMATION	45 Auglitant		40. Danierali		
12. Construction date:	15. Architect:		18. Previously Cite survey na	me in box 22 cont. (page 3)	
13. Significant date/period 1880 - 1970	16. Builder/contractor:		19. On National Register? individual district Cite nomination name in box 22 cont. (page 3)		
14. Area(s) of significance: Community Planning & Development, and Ethnic History/Black.	nd 17. Original or significant owner: 20. National Register € individually eligible ✓ district potential not eligible		ential C V NC		
21. History and significance on continuation	page.	22. Sources of informa	ation on continua	ation page. 🗸	
ARCHITECTURAL INFORMATION					
23. Category of property: ✓ building ☐ site ☐ structure ☐ obje			37. Windows: ✓ historic replacement Pane arrangement 1/1 vinyl sash		
24. Vernacular or property type: Ranch	31. Chimney placemen	nt:	38 Acreage (ru		
25. Style:	32. Structural system: Frame		39. Changes (describe in box 41 cont.): Addition(s) Date(s): Altered Date(s):		
26. Plan shape T-shaped	33. Exterior wall claddii Brick, vinyl			Moved Date(s): Other Date(s):	
27. No. of stories:	34. Foundation materia Concrete	al	Endangered b	y:	
28. No. of bays (1st floor):	35. Basement type: Unknown		40. No. of outboont.):	ouildings (describe in box 40	
29. Roof type: Hipped	36. Front porch type/pla Veranda, partial-width			scription of building features and ources on continuation page.	
OTHER					
42. Current owner/address:	Rosin Preservation, LL 1712 Holmes Kansas City, MO 6410	43. Form prepared by (name and org.): Rosin Preservation, LLC Rachel Barr 1712 Holmes Kansas City, MO 64108 816-472-4950 rachelb@rosinpreservation.com		44. Survey date: 5/1/2018 45. Photographer: Brad Finch, f-stop Photography	
FOR SHPO USE				1	
Date entered in inventory:	Level of survey	intensive		earch needed?	
National Register Status: Iisted in listed district		Other:	, , , , , ,		
Name:					
pending listing eligible (indiese ligible (district) not eligible not determined	vidually)				

21. (cont.) History and significance. Expand box as necessary, or add continuation pages. This resource was constructed in 1977.
This resource is less than fifty years of age and it does not exhibit exception significance necessary to merit individual listing the National Register. This resource would be non-contributing to the East Joplin Residential Historic District, significant for its associations with the early residential development of Joplin, specifically the African American community. Areas of significance are Community Planning & Development, and Ethnic History/Black.
22. (cont.) Sources of information. Expand box as necessary, or add continuation pages. Google Earth, 2018; Joplin City Directory, 1920-1968; United States Census, 1910-1940; Sanborn Map Company. Joplin, Jasper County, Missouri, 1884-1950.
40. (cont.) Description of environment and outbuildings. Expand box as necessary, or add continuation pages. This dwelling faces south and is in the east portion of the Survey Area. It has an ornamental lawn with mature trees. A concrete sidewalk abuts the south edge of the property while an east-west gravel alley abuts the north edge. No outbuildings were observed.
41. (cont.) Description of primary resource. Expand box as necessary, or add continuation pages. This Ranch dwelling faces south and has a T-shaped footprint. It has a concrete foundation and asphalt shingle roof. Brick veneer clads the lower third of the dwelling while the upper two-thirds is vinyl-clad. The dwelling is seven bays wide and two bays deep. Overhead garage doors occupy the two east bays. Single one-over-one wood windows with false shutters occupy the first (west), second, and third bays. A pair of one-over-one wood windows occupies the fourth bay and a wood door with glazing occupies the center bay. A front-gable porch with decorative metal support posts shelters the third and fourth bays. A shed-roof addition with a broad brick chimney projects from the north elevation.





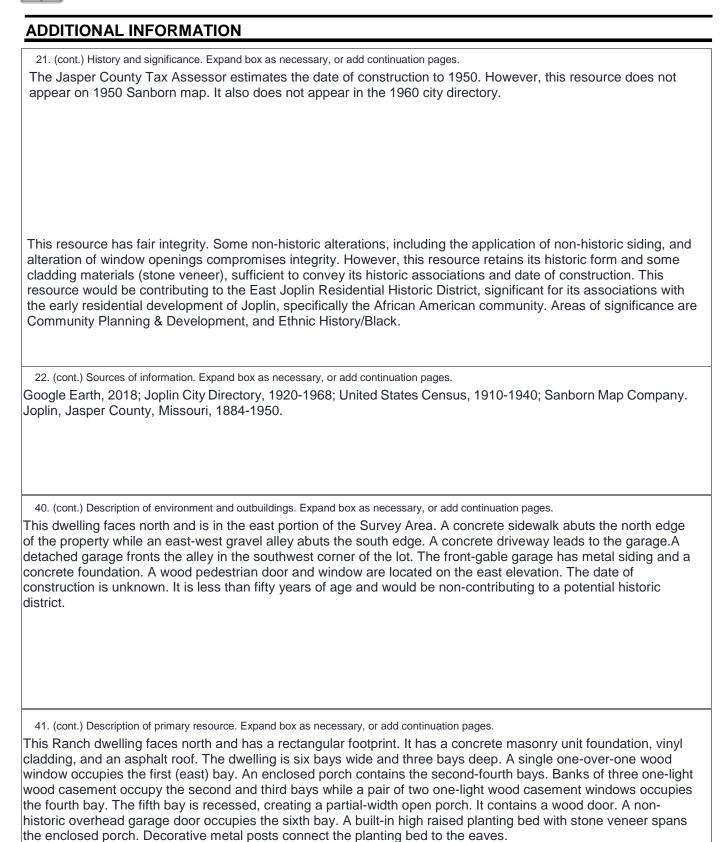
1. Survey number: JP-AS-006-331	Survey Name: East Town (Original Joplin) Historic Survey Phase 1				
3. County: JASPER 4. Address 1515 Street (name)		t (name): E. Val	ley Street		
5. City: Joplin Vicinity		<u> </u>	7. Township/Ra	=	
8. Historic name (if known):		9. Present/other nam	e (if known):		
✓ Private	1a. Historic use (if known): Domestic/Single Dwelling		11b. Current u Domestic/Si	se: ingle Dwelling	
HISTORICAL INFORMATION	45 Aughiteat		40. Danierali		
12. Construction date: 1975	15. Architect:		18. Previously Cite survey na	me in box 22 cont. (page 3)	
13. Significant date/period 1880 - 1970	16. Builder/contractor:		19. On National individual Cite nomination	al Register? district n name in box 22 cont. (page 3)	
14. Area(s) of significance: Community Planning & Development, and Ethnic History/Black.	and 17. Original or significant owner: and 20. National Regist		ential C V NC		
21. History and significance on continuation	page.	22. Sources of informa	ation on continua	ation page. 🗸	
ARCHITECTURAL INFORMATION					
23. Category of property: ✓ building ☐ site ☐ structure ☐ obje	30. Roof material: ct Asphalt	Asphalt		37. Windows: ✓ historic replacement Pane arrangement 1/1 metal sash	
24. Vernacular or property type: Ranch	31. Chimney placemen	nt:	38 Acreage (ru		
25. Style:	32. Structural system: Frame		39. Changes (describe in box 41 cont.): Addition(s) Date(s): Altered Date(s):		
26. Plan shape Rectangular	33. Exterior wall cladding Brick, vinyl			Moved Date(s): Other Date(s):	
27. No. of stories:	34. Foundation materia Concrete	al	Endangered b	y:	
28. No. of bays (1st floor): 5	35. Basement type: None		40. No. of outboont.):	ouildings (describe in box 40	
29. Roof type: Side-gabled	36. Front porch type/pla Veranda, partial-width			scription of building features and ources on continuation page.	
OTHER					
42. Current owner/address:	Rosin Preservation, LL 1712 Holmes Kansas City, MO 6410	43. Form prepared by (name and org.): Rosin Preservation, LLC Rachel Barr 1712 Holmes Kansas City, MO 64108 816-472-4950 rachelb@rosinpreservation.com		44. Survey date: 5/1/2018 45. Photographer: Brad Finch, f-stop Photography	
FOR SHPO USE				1	
Date entered in inventory:	Level of survey	intensive		earch needed?	
National Register Status:		Other:			
Name:					
pending listing eligible (indicated) not eligible (indicated) not eligible not determined	ividually)				

21. (cont.) History and significance. Expand box as necessary, or add continuation pages. This resource was constructed in 1975.
This resource is less than fifty years of age and it does not exhibit exception significance necessary to merit individual listing the National Register. This resource would be non-contributing to the East Joplin Residential Historic District, significant for its associations with the early residential development of Joplin, specifically the African American community. Areas of significance are Community Planning & Development, and Ethnic History/Black.
22. (cont.) Sources of information. Expand box as necessary, or add continuation pages. Google Earth, 2018; Joplin City Directory, 1920-1968; United States Census, 1910-1940; Sanborn Map Company. Joplin, Jasper County, Missouri, 1884-1950.
40. (cont.) Description of environment and outbuildings. Expand box as necessary, or add continuation pages. This dwelling faces south and is in the east portion of the Survey Area. It has an ornamental lawn and concrete driveway. No outbuildings were observed.
41. (cont.) Description of primary resource. Expand box as necessary, or add continuation pages. This one-story Ranch type house faces south and has rectangular footprint. It has a poured concrete foundation and a side-gabled roof with asphalt shingles. The lower half of the exterior has brick veneer cladding and the upper half is clad with vinyl siding. A one-story, partial-width porch with a front-gabled roof with asphalt shingles and vinyl cladding in the gable spans the west portion of the primary elevation. The porch has a poured concrete slab and vinyl support posts. The primary elevation has five bays; the two west bays are sheltered by the porch. The three east bays each contain a one-over-one metal window with shutters. The second-from-west bay contains a wood door. The west bay contains a pair of one-over-one metal windows with shutters. A carport with a sidegabled roof extends from the west elevation. The carport has vinyl support posts and an attached shed with vinyl siding.





1. Survey number: JP-AS-006-332		2. Survey Name: East	own (Original Joplin) Historic Survey Phase 1			
3. County: JASPER		4. Address 1524	Street (name): E. Valley Street		ey Street	
5. City: Joplin	Vicinity		·	7. Township/Ra T: R:	nge/Section: S:	
8. Historic name (if known):			9. Present/other	name (if known):	<u> </u>	
10. Ownership: ✓ Private	Public 11	a. Historic use (if known): Domestic/Single Dwelling		11b. Current us Domestic/Si	se: ngle Dwelling	
HISTORICAL INFORM	MATION	•			· ·	
12. Construction date: 1950		15. Architect:		18. Previously Cite survey nar	surveyed?	
13. Significant date/period 1880 - 1970		16. Builder/contractor:		19. On Nationa individual Cite nominatio	al Register? district n name in box 22 cont. (page 3)	
14. Area(s) of significance: Community Planning & Development, and Ethnic History/Black.		17. Original or significan	17. Original or significant owner: 20. National Re individually ✓ district pote not eligible			
21. History and significance or	-	page.	22. Sources of in	formation on continua	tion page.	
ARCHITECTURAL INFORMA	TION					
23. Category of property: ✓ building ☐ site ☐ structure ☐ object				37. Windows: historic Pane arrangen		
24. Vernacular or property type: Ranch		31. Chimney placement: N/A	38 Acreage (visible from p			
25. Style:		32. Structural system: Frame		39. Changes (Addition(s)	describe in box 41 cont.): Date(s):	
26. Plan shape Rectangular		33. Exterior wall cladding Vinyl	,		Date(s): c.2000 Date(s): Date(s):	
27. No. of stories:		34. Foundation material CMU		Endangered by	y:	
28. No. of bays (1st floor):		35. Basement type: Unknown		40. No. of outb cont.):	uildings (describe in box 40	
29. Roof type: Cross-hipped		36. Front porch type/plac Recessed stoop	cement:		scription of building features and ources on continuation page.	
OTHER					_	
42. Current owner/address:		43. Form prepared by (name and org.): Rosin Preservation, LLC Rachel Barnl 1712 Holmes Kansas City, MO 64108 816-472-4950 rachelb@rosinpreservation.com			45. Photographer: Brad Finch, f-stop Photograph	
FOR SHPO USE						
Date entered in inventory:		Level of survey reconnaissance			earch needed? no	
National Register Status: listed in listed distribution	_	idually)	Other:	, .		
pending listing eligible (district) not determined	☐ eligible (indiv☐ not eligible	ridually)				









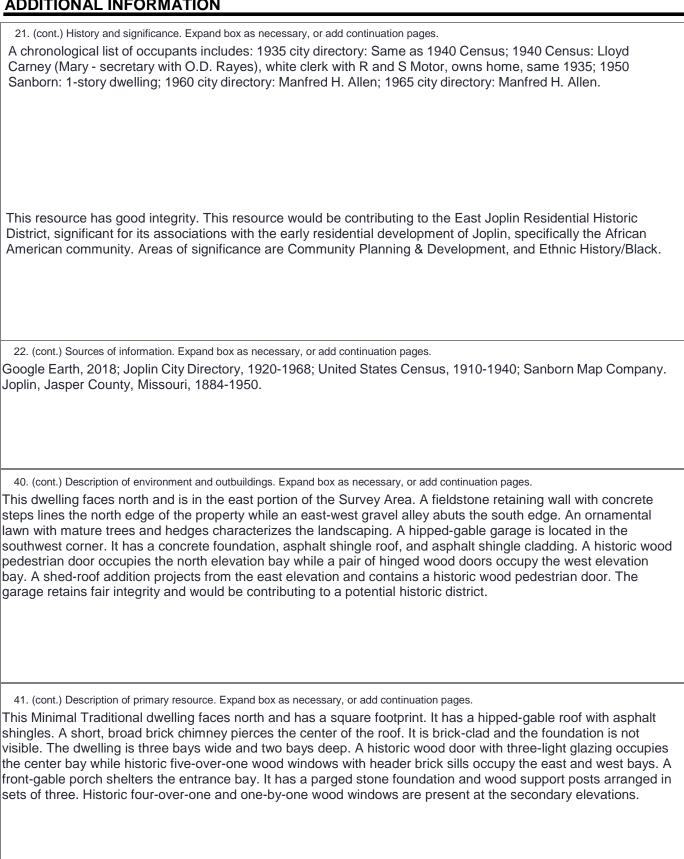
1. Survey number: JP-AS-006-333	2. Survey Name: East	Name: East Town (Original Joplin) Historic Survey Phase 1			
3. County: JASPER	County: JASPER 4. Address 1601 Street (name): E. Valley Street		lley Street		
5. City: Joplin Vicinity			7. Township/Ra	=	
8. Historic name (if known):	1	9. Present/other nam	e (if known):		
✓ Private	1a. Historic use (if known): Domestic/Single Dwelling	J	11b. Current u Domestic/Si	ise: ingle Dwelling	
HISTORICAL INFORMATION	45 A valaita at		40. Draviavalu		
12. Construction date: 1904	15. Architect:		18. Previously Cite survey na	me in box 22 cont. (page 3)	
13. Significant date/period 1880 - 1970	16. Builder/contractor:		19. On National Register? individual idistrict Cite nomination name in box 22 cont. (page 3)		
14. Area(s) of significance: Community Planning & Development, and Ethnic History/Black.	17. Original or significant owner: 20. National Register e ☐ individually eligible ☑ district potential ☐ not eligible		v eligible ential ✓ C NC		
21. History and significance on continuation	page. 🗸	22. Sources of informa	ation on continua	ation page. 🗸	
ARCHITECTURAL INFORMATION					
23. Category of property: ✓ building ☐ site ☐ structure ☐ obje	Aspirali		37. Windows: ✓ historic replacement Pane arrangement 1/1 wood sash		
24. Vernacular or property type: Pyramid Square	31. Chimney placemen	nt:	38 Acreage (ru		
25. Style:	32. Structural system: Frame		39. Changes (describe in box 41 cont.): Addition(s) Date(s): c.1980 Altered Date(s): c.2000		
26. Plan shape Rectangular	33. Exterior wall claddii Vinyl	,		Moved Date(s): Other Date(s):	
27. No. of stories:	34. Foundation materia CMU	al	Endangered b	y:	
28. No. of bays (1st floor):	35. Basement type: Unknown		40. No. of outboont.):	ouildings (describe in box 40	
29. Roof type: Pyramidal	36. Front porch type/place Open, partial-width	acement:		scription of building features and cources on continuation page.	
OTHER					
42. Current owner/address:	Rosin Preservation, LL 1712 Holmes Kansas City, MO 6410	43. Form prepared by (name and org.): Rosin Preservation, LLC Rachel Barr 1712 Holmes Kansas City, MO 64108 816-472-4950 rachelb@rosinpreservation.com		44. Survey date: 5/1/2018 45. Photographer: Brad Finch, f-stop Photography	
FOR SHPO USE	1				
Date entered in inventory:	Level of survey	intensive		earch needed?	
National Register Status:		Other:			
Name:					
□ pending listing □ eligible (indi □ eligible (district) □ not eligible □ not determined	vidually)				

ADDITIONAL INFORMATION
21. (cont.) History and significance. Expand box as necessary, or add continuation pages. A chronological list of occupants includes: 1910 Census: Andrew Wilson (Minnie and daughter Isabel), white, horse trainer and laundress, respectively; wife owns home; 1920 city directory: vacant; 1940 Census: Harvey Wicks (Theola, daughter Nancy Lee), white, line man with Emp. District, owns home, Joplin MO 1935; 1950 Sanborn: 1-story dwelling; 1960 city directory: Clarence C. Riley (Nina) - warehouse man Inter State Group; 1965 city directory: Rev. A. G. Thurman.
This resource has fair integrity. It retains its historic form and windows, sufficeint to convey its historic associations and date of construction. This resource would be contributing to the East Joplin Residential Historic District, significant for its associations with the early residential development of Joplin, specifically the African American community. Areas of significance are Community Planning & Development, and Ethnic History/Black.
22. (cont.) Sources of information. Expand box as necessary, or add continuation pages. Google Earth, 2018; Joplin City Directory, 1920-1968; United States Census, 1910-1940; Sanborn Map Company. Joplin, Jasper County, Missouri, 1884-1950.
40. (cont.) Description of environment and outbuildings. Expand box as necessary, or add continuation pages. This dwelling faces south and is in the east portion of the Survey Area. It has an ornamental lawn and gravel driveway. A concrete sidewalk abuts the south edge of the property. No outbuildings were observed.
41. (cont.) Description of primary resource. Expand box as necessary, or add continuation pages. This Pyramid Folk House dwelling faces south and has a rectangular footprint. It has a concrete masonry unit foundation and vinyl cladding. The pyramidal hipped roof has asphalt shingles with wood fascia boards and soffits. The dwelling is three bays wide and three bays deep. A non-historic front-gable porch with a concrete foundation and matchstick balustrade shelters the two east bays. A non-historic wood door occupies the center bay and one-over-one wood windows with false shutters occupy the remaining bays. A garage addition is attached to the northeast corner of the dwelling. It has a front-gable roof and vinyl cladding. The foundation is not visible. A pair of non-historic plywood doors occupies the single bay.





1. Survey number: JP-AS-006-334	Survey Name: East Town (Original Joplin) Historic Survey Phase 1				
3. County: JASPER	4. Address 1602	Stree	et (name): E. Valley Street		
5. City: Joplin Vicinity		<u>'</u>	7. Township/Ra	=	
8. Historic name (if known):	1	9. Present/other nam	e (if known):		
✓ Private	1a. Historic use (if known): Domestic/Single Dwelling		11b. Current u Domestic/Si	se: ingle Dwelling	
HISTORICAL INFORMATION	AE Augliteur		40. Dundamak		
12. Construction date: 1925	15. Architect:		18. Previously Cite survey na	me in box 22 cont. (page 3)	
13. Significant date/period 1880 - 1970	16. Builder/contractor:		19. On National Register? individual district Cite nomination name in box 22 cont. (page 3)		
14. Area(s) of significance: Community Planning & Development, and Ethnic History/Black.	17. Original or significant owner: 20. National Register elig		r eligible ential ✓ C ☐ NC		
21. History and significance on continuation	page.	22. Sources of informa	ation on continua	ation page. 🗸	
ARCHITECTURAL INFORMATION					
23. Category of property: ✓ building ☐ site ☐ structure ☐ obje	Aspirali		37. Windows: ✓ historic replacement Pane arrangement 5/1 wood sash		
24. Vernacular or property type: Minimal Traditional	31. Chimney placemen Offset left, rear slope		38 Acreage (ru		
25. Style: Minimal Traditional	32. Structural system: Frame		39. Changes (describe in box 41 cont.): Addition(s) Date(s): Altered Date(s):		
26. Plan shape Square	33. Exterior wall cladding Brick			Moved Date(s): Other Date(s):	
27. No. of stories:	34. Foundation materia Not Visible	al	Endangered b	y:	
28. No. of bays (1st floor):	35. Basement type: Full		40. No. of outboont.):	ouildings (describe in box 40	
29. Roof type: Clipped side-gable	36. Front porch type/pla Portico	acement:		scription of building features and ources on continuation page.	
OTHER					
42. Current owner/address:	Rosin Preservation, LL 1712 Holmes Kansas City, MO 6410	43. Form prepared by (name and org.): Rosin Preservation, LLC Rachel Barr 1712 Holmes Kansas City, MO 64108 816-472-4950 rachelb@rosinpreservation.com		44. Survey date: 5/1/2018 45. Photographer: Brad Finch, f-stop Photography	
FOR SHPO USE					
Date entered in inventory:	Level of survey	intensive		earch needed?	
National Register Status:		Other:			
Name:					
pending listing eligible (indiese ligible (district) not eligible not determined	vidually)				









1. Survey number: JP-AS-006-335	2. Survey Name: East	Survey Name: East Town (Original Joplin) Historic Survey Phase 1			
3. County: JASPER	4. Address 1603	Stree	Street (name): E. Valley Street		
5. City: Joplin Vicinity			7. Township/Ra	_	
8. Historic name (if known):	<u></u>	9. Present/other nam	e (if known):		
✓ Private	1a. Historic use (if known): Domestic/Single Dwelling]	11b. Current u Domestic/Si	ise: ingle Dwelling	
HISTORICAL INFORMATION	45 Analista at		40. Draviavalu		
12. Construction date: 2005	15. Architect: 18. Previously s Cite survey nam		me in box 22 cont. (page 3)		
13. Significant date/period 1880 - 1970	16. Builder/contractor: 19. On National Register? individual ind				
14. Area(s) of significance: Community Planning & Development, and Ethnic History/Black.	17. Original or significa	17. Original or significant owner: 20. National Register eligible? ☐ individually eligible ☑ district potential ☐ C ☐ not eligible ☐ not determine		r eligible ential ☐ C 🗸 NC	
21. History and significance on continuation	page.	22. Sources of information on continuation page.		ation page. 🗸	
ARCHITECTURAL INFORMATION					
23. Category of property: ✓ building ☐ site ☐ structure ☐ obje	30. Roof material: ct Asphalt		37. Windows: ✓ historic replacement Pane arrangement 6/6 vinyl sash		
24. Vernacular or property type: Bungalow/Bungaloid	31. Chimney placement: N/A 38 Acreage (rural) Visible from public road? ✓				
25. Style:	32. Structural system: Frame	ural system: 39. Changes (describe in box 41 con Addition(s) Date(s):		(describe in box 41 cont.): Date(s):	
26. Plan shape Square	33. Exterior wall cladding: Vinyl		Altered Date(s): Moved Date(s): Other Date(s):		
27. No. of stories:	34. Foundation materia CMU	al	Endangered by:		
28. No. of bays (1st floor):	35. Basement type: Unknown		40. No. of outbuildings (describe in box cont.):		
29. Roof type: Front-gabled	36. Front porch type/pl Open, partial-width				
OTHER					
42. Current owner/address:	Rosin Preservation, LLC Rachel Barnhart 5/1/201 1712 Holmes Kansas City, MO 64108		44. Survey date: 5/1/2018 45. Photographer: Brad Finch, f-stop Photography		
FOR SHPO USE					
Date entered in inventory:	Level of survey ☐ reconnaissance ☐ intensive ☐ yes ☐ no				
National Register Status:		Other:			
Name:					
pending listing eligible (indicated) not eligible (indicated) not eligible not determined	ividually)				

ADDITIONAL INFORMATION

21. (cont.) History and significance. Expand box as necessary, or add continuation pages. This resource was constructed in 2005.
This resource is less than fifty years of age and it does not exhibit exception significance necessary to merit individual listing the National Register. This resource would be non-contributing to the East Joplin Residential Historic District, significant for its associations with the early residential development of Joplin, specifically the African American community. Areas of significance are Community Planning & Development, and Ethnic History/Black.
22. (cont.) Sources of information. Expand box as necessary, or add continuation pages. Google Earth, 2018; Joplin City Directory, 1920-1968; United States Census, 1910-1940; Sanborn Map Company. Joplin, Jasper County, Missouri, 1884-1950.
40. (cont.) Description of environment and outbuildings. Expand box as necessary, or add continuation pages. This dwelling faces south and is in the east portion of the Survey Area. It has an ornamental lawn with mature trees. A concrete driveway leads to the attached garage and a concrete sidewalk abuts the south edge of the property. No outbuildings were observed.
41. (cont.) Description of primary resource. Expand box as necessary, or add continuation pages. This bungaloid dwelling faces south and has a square footprint. It has a concrete masonry unit foundation, vinyl cladding, and asphalt shingle roof. The dwelling is three bays wide and three days deep. A front-gable porch shelters the east two bays. An overhead garage door occupies the west bay. The door was not visible at the time of survey. A fiberglass door occupies the center bay while a six-over-six vinyl window occupies the east bay.





1. Survey number: JP-AS-006-336	2. Survey Name: East	Survey Name: East Town (Original Joplin) Historic Survey Phase 1			
3. County: JASPER	4. Address 1609	Stree	Street (name): E. Valley Street		
5. City: Joplin Vicinity			7. Township/Ra	=	
8. Historic name (if known):		9. Present/other nam	e (if known):		
10. Ownership: ✓ Private □ Public □ HISTORICAL INFORMATION	1a. Historic use (if known): Domestic/Single Dwelling	J	11b. Current u Domestic/Si	se: ingle Dwelling	
	AE Analiticati		40. Dundamak		
12. Construction date: 1905	15. Architect: 18. Previously surveyed? Cite survey name in box 22 co		•		
13. Significant date/period 1880 - 1970	16. Builder/contractor: 19. On National Register? individual idistrict Cite nomination name in box 22		district		
14. Area(s) of significance: Community Planning & Development, and Ethnic History/Black.	17. Original or significa			eligible ential C NC	
21. History and significance on continuation	page.	22. Sources of informa	ation on continua	ation page. 🗸	
ARCHITECTURAL INFORMATION					
23. Category of property: ✓ building ☐ site ☐ structure ☐ obje	30. Roof material: ct Asphalt		37. Windows: ✓ historic replacement Pane arrangement 1/1 wood sash		
24. Vernacular or property type: National Folk	31. Chimney placement: N/A 38 Acreage (rural) Visible from public road? ✓				
25. Style:	32. Structural system: Frame		39. Changes (describe in box 41 cont.): Addition(s) Date(s):		
26. Plan shape L-shaped	Vinyl	33. Exterior wall cladding: Vinyl		Moved Date(s): Other Date(s):	
27. No. of stories:	34. Foundation materia Stucco	al	Endangered by:		
28. No. of bays (1st floor): 5	35. Basement type: Unknown		40. No. of outbuildings (describe in box cont.):		
29. Roof type: Hipped with lower cross-gable OTHER	36. Front porch type/place Closed, full-width, 1 s				
42. Current owner/address: FOR SHPO USE	43. Form prepared by Rosin Preservation, LL 1712 Holmes Kansas City, MO 6410 816-472-4950 rachelbo	LC Rachel Barnhart 5/1/2018 45. Photographer:		5/1/2018	
Date entered in inventory:	Level of survey ☐ reconnaissance ☐ intensive ☐ yes ☐ no				
National Register Status:		Other:			
Name:					
☐ pending listing ☐ eligible (indi☐ eligible (district) ☐ not eligible ☐ not determined	ividually)				

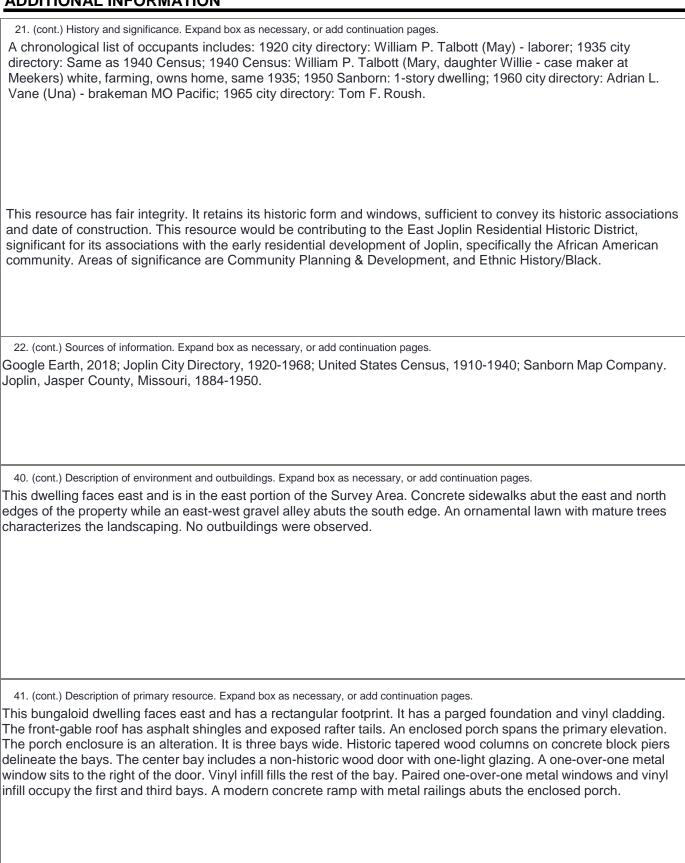
ADDITIONAL INFORMATION
21. (cont.) History and significance. Expand box as necessary, or add continuation pages. A chronological list of occupants includes: 1910 Census: Robert F. Whited (Laura, sons Carl, Adolphus, and Riley; daughters Ida and Eva), white, foreman at lead and zinc mines; son is grocery salesman, owns home; 1920 city directory: Carl Whited (Ollie) - employee Redell Mg.; 1940 Census: Joseph McCaffie (Florence, daughters Maxine, Naomi, Bonnie, Sharon), white, miner with ABC for Childress, owns home, Cardin OK 1935; 1950 Sanborn: 1-story dwelling; 1960 city directory: John A. Cook (Thelma) - serviceman Consumer Services; 1965 city directory: Harvey M. Spencer.
This resource has fair integrity. It retains its historic form and windows, sufficient to convey its historic associations and date of construction. This resource would be contributing to the East Joplin Residential Historic District, significant for its associations with the early residential development of Joplin, specifically the African American community. Areas of significance are Community Planning & Development, and Ethnic History/Black.
22. (cont.) Sources of information. Expand box as necessary, or add continuation pages. Google Earth, 2018; Joplin City Directory, 1920-1968; United States Census, 1910-1940; Sanborn Map Company. Joplin, Jasper County, Missouri, 1884-1950.
40. (cont.) Description of environment and outbuildings. Expand box as necessary, or add continuation pages. This dwelling faces south and is in the east portion of the Survey Area. It has an ornamental lawn with mature trees. No outbuildings were observed.
41. (cont.) Description of primary resource. Expand box as necessary, or add continuation pages. This National Folk House dwelling faces south and has an L-shaped footprint. It has a stucco foundation, vinyl cladding, and asphalt roof. An enclosed porch spans the primary elevation and is an alteration. It is five bays wide. Paired, one-over-one metal windows occupy the first and second bays while a non-historic wood door occupies the center bay. One-over-one metal windows fill the remaining bays. One-over-one wood windows remain at the secondary elevations and historic wood louvers are located in the east and west gable ends. A shed roof porch shelters a secondary elevation at the west elevation.





1. Survey number: JP-AS-006-337	2. Survey Name: East	2. Survey Name: East Town (Original Joplin) Historic Survey Phase 1			
3. County: JASPER	4. Address 1626	Stree	Street (name): E. Valley Street		
5. City: Joplin Vicinity		l-	7. Township/Ra	_	
8. Historic name (if known):	<u></u>	9. Present/other nam	e (if known):		
10. Ownership: ✓ Private □ Public □ HISTORICAL INFORMATION	1a. Historic use (if known): Domestic/Single Dwelling	3	11b. Current u Domestic/Si	ise: ingle Dwelling	
12. Construction date:	15 Architoct		19 Proviously	v survovod2	
1920	15. Architect: 18. Previously surveyed? Cite survey name in box 22		ime in box 22 cont. (page 3)		
13. Significant date/period	16. Builder/contractor:	16. Builder/contractor:		19. On National Register?	
1880 - 1970	individual district Cite nomination name in box 22				
14. Area(s) of significance:	17. Original or significa	17. Original or significant owner:		20. National Register eligible?	
Community Planning & Development, and Ethnic History/Black.			ential ✓ C ☐ NC		
21. History and significance on continuation	page.	22. Sources of informa	ation on continua	ation page. 🗸	
ARCHITECTURAL INFORMATION					
23. Category of property: ✓ building ☐ site ☐ structure ☐ obje	30. Roof material: ct Asphalt		37. Windows: ✓ historic replacement Pane arrangement 1/1 wood, 1/1 metal sash		
24. Vernacular or property type: Bungalow/Bungaloid	31. Chimney placement: N/A 38 Acreage (rural) Visible from public road? ✓				
25. Style:	32. Structural system: Frame		39. Changes (describe in box 41 cont.): Addition(s) Date(s):		
26. Plan shape Rectangular	33. Exterior wall claddi Vinyl		Moved Date(s): Other Date(s):		
27. No. of stories:	34. Foundation material Parged	al	Endangered by:		
28. No. of bays (1st floor):	35. Basement type: Unknown		40. No. of outbuildings (describe in box cont.):		
29. Roof type: Front-gabled	36. Front porch type/pl Closed, full-width, 1 s				
OTHER					
42. Current owner/address:		43. Form prepared by (name and org.): Rosin Preservation, LLC Rachel Barr		44. Survey date:	
	•			5/1/2018	
	1712 Holmes Kansas City, MO 64108 816-472-4950 rachelb@rosinpreservation.com		1	45. Photographer: Brad Finch, f-stop Photography	
FOR SHPO USE					
Date entered in inventory:	Level of survey Additional research needed? reconnaissance intensive yes no				
National Register Status:	1	Other:			
Name:					
☐ pending listing ☐ eligible (indi☐ eligible (district) ☐ not eligible ☐ not determined	ividually)				

ADDITIONAL INFORMATION







1. Survey number: JP-AS-006-338	Survey Name: East Town (Original Joplin) Historic Survey Phase 1			
3. County: JASPER	4. Address 503	Stree	Street (name): E. Wilson Street	
5. City: Joplin Vicinity		<u> </u>	7. Township/Ra T: R:	9
8. Historic name (if known):		9. Present/other nam	e (if known):	
10. Ownership: Private Public 1: HISTORICAL INFORMATION	1a. Historic use (if known): Domestic/Single Dwelling	1	11b. Current u Domestic/Si	ise: ingle Dwelling
12. Construction date:	15. Architect:		18 Previously	surveyed?
1940			me in box 22 cont. (page 3)	
13. Significant date/period	16. Builder/contractor: 19. On National Register? individual idistrict Cite nomination name in box 22 of		district	
14. Area(s) of significance:	17. Original or significa	ant owner:	er: 20. National Register eligible? individually eligible district potential C not eligible not determined	
21. History and significance on continuation	page.	22. Sources of informa	ation on continua	ation page. 🗸
ARCHITECTURAL INFORMATION				
23. Category of property: ✓ building ☐ site ☐ structure ☐ objections.	30. Roof material: Asphalt		37. Windows: ✓ historic replacement Pane arrangement 6/1 wood, 1/1 metal sash	
24. Vernacular or property type: Ranch	31. Chimney placement: Offset left, front slope 38 Acreage (rural) Visible from public road? ✓			
25. Style:	32. Structural system: Frame		39. Changes (describe in box 41 cont.): Addition(s) Date(s): Altered Date(s):	
26. Plan shape Irregular	33. Exterior wall cladding: Metal		Moved Date(s): Other Date(s):	
27. No. of stories:	34. Foundation materia Not Visible	al	Endangered by:	
28. No. of bays (1st floor):	35. Basement type: Unknown		40. No. of outbuildings (describe in box 4 cont.):	
29. Roof type: Side-gabled	36. Front porch type/place Closed, partial-width			
OTHER				
42. Current owner/address:		43. Form prepared by (name and org.): Rosin Preservation, LLC Rachel Barr		44. Survey date: 5/1/2018
	1712 Holmes Kansas City, MO 64108 816-472-4950 rachel@rosinpreservation.com			45. Photographer: Brad Finch, f-stop Photography
FOR SHPO USE				
Date entered in inventory:	Level of survey ☐ reconnaissance ☐ intensive ☐ yes ☐ no			
National Register Status:	1	Other:	1	
Name:				
pending listing eligible (indi eligible (district) not eligible not determined	vidually)			

ADDITIONAL INFORMATION

21. (cont.) History and significance. Expand box as necessary, or add continuation pages. A chronological list of occupants includes: 1940 city directory: Charles Laughter (Roseanna) - maintenance man at Fox Theatre, white, owns home; 1960 city directory: Mrs. Rose A. Laughter (widow Charles) - employee Groadway Drive Inn.
This resource has good integrity. It is not eligible because there is no concentration of resources to constitute a historic district.
22. (cont.) Sources of information. Expand box as necessary, or add continuation pages. Google Earth, 2018; Joplin City Directory, 1920-1968; United States Census, 1910-1940; Sanborn Map Company. Joplin, Jasper County, Missouri, 1884-1950.
40. (cont.) Description of environment and outbuildings. Expand box as necessary, or add continuation pages. This dwelling faces south and is in the west portion of the Survey Area. It has an ornamental lawn with mature trees, planting beds, and fieldstone retaining walls. Parged stone and concrete steps lead from the street to the dwelling. No outbuildings were observed.
41. (cont.) Description of primary resource. Expand box as necessary, or add continuation pages. This Ranch dwelling faces south and has an irregular footprint. It has metal cladding and an asphalt shingle roof. The foundation is not visible. A broad brick chimney pierces the roof at the west end of the primary elevation. The dwelling is four bays wide. Enclosed porches define the first (west) and third bays. The enclosed portions are an alteration. The first bay features a band of eight one-over-one metal windows. A historic six-over-one wood window with false shutters occupies the center bay. A flat-roof enclosed porch with a continuous band of one-over-one metal windows projects from the elevation and defines the third bay. A single-car garage with a corrugated metal roof occupies the fourth bay. A frame carport projects from the east elevation.

































































