Reference No. Roll/Frame B10

Historic Name Other Names

Address City/Quad County Harrisonville 300 Arnold Avenue 037 Cass

Ownership Area(s) of Significance/Context(s)

private architecture

Significant Event Date(s) Significant Person(s)

Architect/Builder/Designer/Engineer

Vernacular Type **Architectural Style** 49 undetermined 80 other

Construction Date Alteration Date(s)

c. 1925-1929 0000

Owner's Name & Address (if different)

Historic Function Historic Subfunction **Anciliary Structures**

01A single dwelling 01 domestic

No. of Stories **Resource Type**

building

Structural Systems **Exterior Wall Materials** Other Materials

PR platform frame 92 vinyl 20 wood

Roof Materials Roof Features Roof Shapes

63 asphalt GB gable

Foundation Materials **Porches** Plan

RC rectangle ST stoop 65 concrete

Description of Environment and Outbuildings

Located in a residential neighborhood featuring houses of various styles and construction dates.

Prepared by Organization Date

Millstein/Becker Architectural & Art Historical Research Jan. '95

Page No. 2

Reference No.

Historic Name

County 037 Cass Address 300 Amold Ave.

T: History and Significance

Visually, it appears that this home was constructed c. 1925-1929. The siding reduces the property's overall historic integrity.

2X: Further Description

The main elevation faces east. Additional features include centered entry with prominent brick surround; one/one double-hung, sash fenestration with wooden surrounds; secondary porch, north elevation; brick straddle-ridge chimney.



02112002-002

MISSOURI HISTORIC PROPERTY INVENTORY FORM

Reference No. Roll/Frame B9

Historic Name

Other Names

Schoonover; Henry; house

County 037 Cass **Address**

City/Quad

303 Arnold Avenue

Harrisonville

Ownership

private

Area(s) of Significance/Context(s)

Significant Event Date(s)

Architect/Builder/Designer/Engineer

Architectural Style

Significant Person(s)

Vernacular Type

18 Open Gable

Construction Date

Alteration Date(s)

c. 1940

0000

Owner's Name & Address (if different)

Historic Function

Historic Subfunction

Anciliary Structures

01 domestic

01A single dwelling

Resource Type

building

No. of Stories

Structural Systems

PR platform frame

Exterior Wall Materials

Other Materials

64 asbestos

20 wood

Roof Shapes

Roof Materials

Roof Features

GB gable

65 concrete

Foundation Materials

Porches

63 asphalt

Plan

ST stoop

RC rectangle

Description of Environment and Outbuildings

Located in a residential neighborhood featuring houses of various styles and construction dates.

Prepared by

Organization

Date

Millstein/Becker

Architectural & Art Historical Research

Ian. '95

Page No. 2

Reference No.

Historic Name

County 037 Cass Address 303 Amold Ave.

T: History and Significance

Visually, this home appears to have been constructed c. 1940.

2X: Further Description

The main elevation features a stoop with shed roof and wrought-iron supports. Other features include double-hung, sash fenestration with wooden surrounds and a prominent, board and batten addition to the rear. Similar to 305 Arnold Avenue.



Reference No. Roll/Frame B8

Historic Name Other Names

Knapp, Ralph; house

County **Address** City/Quad 037 Cass 305 Arnold Avenue Harrisonville

Area(s) of Significance/Context(s) Ownership

private

Significant Person(s) Significant Event Date(s)

Architect/Builder/Designer/Engineer

Architectural Style Vernacular Type

18 Open Gable

Alteration Date(s) **Construction Date**

0000 c. 1940

Owner's Name & Address (if different)

Historic Function Historic Subfunction **Ancillary Structures**

01 domestic 01A single dwelling

No. of Stories Resource Type

building

Other Materials Structural Systems **Exterior Wall Materials**

PR platform frame 21 board and batten 20 wood

Roof Materials Roof Features Roof Shapes

GB gable 63 asphalt

Plan Foundation Materials **Porches**

ST stoop RC rectangle 65 concrete

Description of Environment and Outbuildings

Located in a residential neighborhood featuring houses of various styles and construction dates.

Prepared by Organization Date Architectural & Art Historical Research Millstein/Becker Jan. '95

Page No. 2

Reference No.

Historic Name

County 037 Cass Address 305 Arnold Ave.

T: History and Significance

Visually, this home appears to have been constructed c. 1940.

2X: Further Description

The main elevation features a shed roof stoop with wooden posts. Additional features include double-hung, sash fenestration with wooden surrounds and a rear addition. Similar to 303 Arnold Avenue.



Reference No. Roll/FrameG12

Historic Name

Other Names

County 037 Cass **Address**

City/Quad

602 Chestnut Street

Harrisonville

Ownership private

Area(s) of Significance/Context(s)

architecture

Significant Person(s)

Significant Event Date(s)

Architect/Builder/Designer/Engineer

Architectural Style

Vernacular Type

80 other

02 Central passage-Double Pile

Construction Date

c. 1875-1885

Alteration Date(s)

Owner's Name & Address (If different)

Historic Function

Historic Subfunction 01A single dwelling

Ancillary Structures

01 domestic

Resource Type

No. of Stories

building

Exterior Wall Materials

Other Materials

PR platform frame

Structural Systems

21 clapboard

20 wood

Roof Shapes

Roof Materials

Roof Features

GB gable; SD shed

63 asphalt

Foundation Materials

Porches

Plan

65 concrete; 30 brick

FU full

RC rectangle

Description of Environment and Outbuildings

Located in a residential neighborhood featuring houses of various styles and construction dates. Detached one bay gable roof garage to rear.

Prepared by Millstein/Becker Organization Architectural & Art Historical Research Date

Ian. '95

Page No. 2

Reference No.

Historic Name

County 037 Cass Address 602 Chestnut St.

T: History and Significance

Former occupants of this historic home were the Davidson sisters. Visually, it appears that this house was constructed c. 1875-1885. It retains a high degree of its historic integrity.

2X: Further Description

The main elevation faces south. Additional features include centered entrance with sidelights; non-original full-width porch with wood railing and supports; two/two and six/one double hung sash fenestration with entablature surrounds; projecting bay, south elevation, second story with centered door and non-original balustrade; non-original shed roof addition, west elevation.

2Z: Sources of Information

Irene Webster. Interview with authors, 6 March 1995.



Reference No. Roll/Frame A3

Historic Name Other Names

"African School"; "Colored School";

Prince Whipple School

Address City/Quad County 037 Cass 902 East Elm Street Harrisonville

Area(s) of Significance/Context(s) Ownership

education and ethnic heritage private

Significant Event Date(s) Significant Person(s)

Architect/Builder/Designer/Engineer

Architectural Style Vernacular Type

89 other vernacular schools 80 other

Construction Date Alteration Date(s)

c. 1896-1911 0000

Owner's Name & Address (if different)

Historic Function Historic Subfunction Ancillary Structures

05A school 05 education

Resource Type No. of Storles

building

Exterior Wall Materials Other Materials Structural Systems

20 wood PR platform frame 30 brick

Roof Features Roof Materials **Roof Shapes**

GB gable: SD shed 63 asphalt

Foundation Materials **Porches** Plan not visible CB central bay IR irregular

Description of Environment and Outbuildings

Located in a residential neighborhood featuring houses of various styles and construction dates.

Date Organization Prepared by Ian. '95

Architectural & Art Historical Research Millstein/Becker

Page No. 2

Reference No.

Historic Name
Prince Whipple School

County 037 Cass Address 902 E. Elm Street

T: History and Significance

The building that originally stood on this site was a two-room wood frame structure known as the "African" or "Colored" school. This building was destroyed by fire in c. 1910-1920. A modest brick building with minimal fenestration replaced the original frame schoolhouse. Before integration, teachers from Kansas City commuted to teach at this school. In the 1920s, the school was named Prince Whipple School in honor of a slave named Prince who served captain William Whipple during the Revolutionary War. It appears that this building was constructed c. 1896-1911. The drastic alterations have greatly reduced the historic integrity of this property.

2X: Further Description

The main elevation faces south. The original school house has been drastically altered. Additional non-original features include an off-centered entry with gable roof; diagonal board; casement fenestration with gablets, west elevation; shed-roof additions, south and north elevations.

2Z: Sources of Information

Harrisonville Heritage Association. *History of Harrisonville, Missouri, Cass County*. Marceline: Walsworth Pub. Company,1988, 55-56.



Reference No. Roll/Frame B5,7

Roof Features

Historic Name

Other Names

CountyAddressCity/Quad037 Cass907 E. Elm StreetHarrisonville

Ownership

Area(s) of Significance/Context(s)

private

Significant Person(s) Significant Event Date(s)

Architect/Builder/Designer/Engineer

Architectural Style Vernacular Type 80 other 49 undetermined

Construction Date Alteration Date(s)

c, 1905-1910 0000

Owner's Name & Address (If different)

Historic Function Historic Subfunction Anciliary Structures

01 domestic 01A single dwelling 0

Resource Type No. of Stories

building

Structural Systems Exterior Wall Materials Other Materials
PR platform frame 61 Stucco 20 wood; 25 shingle

Roof Shapes Roof Materials
GB gable; SD shed 63 asphalt

Foundation Materials Porches Plan
65 concrete ST stoop IR irregular

Description of Environment and Outbuildings

Located in a residential neighborhood featuring houses of various styles and construction dates.

Prepared by Organization Date
Millstein/Becker Architectural & Art Historical Research Jan. '95

Page No. 2

Reference No.

Historic Name

County 037 Cass Address 907 E. Elm Street

T: History and Significance

Because of drastic modifications and overall condition, this home has not maintained its historic integrity and therefore should be considered non-contributing. Visually, it appears that the original portion of this home was constructed c. 1905-1910.

2X: Further Description

The main elevation features a modest stoop with shed roof. Fenestration of the original gable end unit is double-hung, sash with wooden surrounds. Shed roof addition to rear.





Reference No. Roll/Frame A4

Historic Name

Other Names
Kirk, Randy; house

County

Address

City/Quad

037 Cass

1001 East Elm Street

Harrisonville

Ownership

Area(s) of Significance/Context(s)

private

architecture

Significant Person(s)

Significant Event Date(s)

Architect/Builder/Designer/Engineer

Architectural Style

Vernacular Type

80 other

11 pyramid

Construction Date

Alteration Date(s)

c. 1910-1915

0000

Owner's Name & Address (if different)

Historic Function

Historic Subfunction

Ancillary Structures

01 domestic

01A single dwelling

Resource Type

No. of Stories

building

Exterior Wall Materials

Other Materials

Structural Systems PR platform frame

92 vinyl

20 wood

Roof Shapes

Roof Materials

Roof Features

HP hipped

63 asphalt

Foundation Materials

Porches

Plan

65 concrete

ST stoop

IR irregular

Description of Environment and Outbuildings

Located in a residential neighborhood featuring houses of various styles and construction dates.

Prepared byMillstein/Becker

Organization

Architectural & Art Historical Research

Date Jan. '95

Page No. 2

Reference No.

Historic Name

County 037 Cass Address 1001 E. Elm St.

T: History and Significance

Visually, it appears that this house was constructed c. 1910-1915. The siding and alterations reduce the property's historic integrity.

2X: Further Description

The main elevation faces north. Additional features include: centered entrance with non-original stoop; one/one double-hung, sash-type fenestration with shutters; large addition, south elevation.



Reference No. Roll/Frame A5

Historic Name

Other Names

County 037 Cass Address 1006 East Elm Street City/Quad Harrisonville

Ownership

Area(s) of Significance/Context(s)

private

architecture

Significant Person(s)

Significant Event Date(s)

Architect/Builder/Designer/Engineer

Architectural Style

Vernacular Type

45 Queen Anne

Construction Date

Alteration Date(s)

1888-1890

0000

Owner's Name & Address (if different)

Historic Function

Historic Subfunction

Ancillary Structures

01 domestic

01A single dwelling

Resource Type

No. of Stories

building

1

Structural Systems

Exterior Wall Materials

Other Materials

PR platform frame

21 clapboard

22 shingle

Roof Shapes

Roof Materials

Roof Features

IG intersection gable

63 asphalt

Foundation Materials

Porches

Plan LS L-shape

40 stone

Description of Environment and Outbuildings

Located in a residential neighborhood featuring houses of various styles and construction dates. Detached one-bay gable roof garage, rear (north) elevation

Prepared by

Organization

Date

Millstein/Becker Architectural & Art

Architectural & Art Historical Research

Jan. '95

Page No. 2

Reference No.

Historic Name

County 037 Cass Address 1006 E. Elm St.

T: History and Significance

Visually, it appears that this house was constructed c. 1888-1890. It retains a high degree of historic integrity.

2X: Further Description

The main elevation faces south. Additional features include off-centered entrance; semi-hexagonal bay, south facade; projecting bay, east facade; one/one, double-hung fenestration with entablature surrounds; imbricated shingles, gable ends; single wooden porch pier on brick plinth, south elevation (original porch has been enclosed); addition, rear elevation.



Reference No. Roll/Frame A6

Historic Name

Other Names

Osburn, Loran A.; house

County 037 Cass Address

City/Quad

1200 E. Elm Street

Harrisonville

Ownership

Area(s) of Significance/Context(s)

private

architecture

Significant Person(s)

Significant Event Date(s)

Architect/Builder/Designer/Engineer

Architectural Style

Vernacular Type

80 other

11 pyramid

Construction Date

Alteration Date(s)

c. 1900-1905

Owner's Name & Address (if different)

Historic Function

Historic Subfunction

Ancillary Structures

01 domestic

01A single dwelling

No. of Stories

Resource Type

1 1/2

building

Structural Systems

Exterior Wali Materials

Other Materials

PR platform frame

21 clapboard

20 wood

Roof Shapes

Roof Materials 63 asphalt

Roof Features

HP hipped; GB gable

DR dormer

Foundation Materials

Porches

Plan

40 stone: 65 concrete

CB central bay

IR irregular

Description of Environment and Outbuildings

Located in a residential neighborhood featuring houses of various styles and construction dates.

Prepared by Millstein/Becker Organization

Date

Architectural & Art Historical Research

Kansas City, Missouri

Jan. '95

Page No. 2

Reference No.

Historic Name

County 037 Cass

Address 1200 E. Elm St.

T: History and Significance
Visually, it appears that this home was constructed c. 1900-1915. It retains a high degree of historic integrity.

2X: Further Description

The main elevation faces south. Additional features include a hipped-roof central bay porch with Classically-inspired doric columns; centered entrance; one/one double-hung fenestration with entablature surrounds; pedimented dormer, south elevation; continuous gabled dormer, rear elevation, non-original porch, west elevation.



Reference No. Roll/Frame Q3

Historic Name

Other Names

County 037 Cass **Address**

City/Quad

1103 N. Independence

Harrisonville

Ownership

private

Area(s) of Significance/Context(s)

Significant Person(s)

Significant Event Date(s)

Architect/Builder/Designer/Engineer

Architectural Style

80 other

Vernacular Type 61 False Front

Construction Date

c. 1900-1905

Alteration Date(s)

0000

Owner's Name & Address (If different)

Historic Function

02 Commerce Trade

Historic Subfunction

02F general store

Ancillary Structures

0

Resource Type

building

No. of Stories

1

Structural Systems

PR platform frame

Exterior Wali Materials

21 clapboard

Other Materials

20 wood

Roof Shapes

GB gable

Roof Materials

63 asphalt

Roof Features

PR parapet

Foundation Materials

40 stone

Porches

FU full

Pian

RC rectangular

Description of Environment and Outbuildings

Located in a light industrial area north of downtown Harrisonville on the Missouri Pacific Railroad tracks.

Prepared by Millstein/Becker Organization

Architectural & Art Historical Research

Date May '95

Page No. 2

Reference No.

Historic Name

County 037 Cass Address 1103 N. Lexington

T: History and Significance

It appears that this building was used as a grocery in the 1910s. According to Irene Webster, an early occupant and business owner was George Anderson, who ran the grocery and also resided at this location. Visually, it appears that this building was constructed c. 1900-1905. Several modifications have slightly reduced the historic integrity of this building.

2X: Further Description

The main elevation faces southeast. Additional features include an off-centered entrance with transom; multipaned storefront fenestration; shed roof porch with wooden supports; two/two, double-hung sash fenestration with wooden surrounds; exposed rafter tails; false front at main facade; straddle-ridge chimney; non-original addition, east facade.

2Z: Sources of Information
Sanborn Map of Harrisonville, 1918.
Interview with Irene Webster, 26 May 1995.





Reference No. Roll/Frame P 35-36:

Q 4-5

Historic Name

Gwathmey Manufacturing Company

Other Names Carney's Car Cleaning

County 037 Cass **Address**

1203 N. Independence

City/Quad Hamisonville

Ownership

Area(s) of Significance/Context(s)

private

Significant Person(s)

Significant Event Date(s)

Architect/Builder/Designer/Engineer

Architectural Style

80 other

Vernacular Type 69 undetermined

Construction Date

1895-1905

Alteration Date(s)

0000

Owner's Name & Address (if different)

Historic Function

10 Industry

Historic Subfunction

10A Manufacturing facility

Ancillary Structures

Resource Type

building

No. of Stories

Structural Systems

LB loadbearing brick

Exterior Wall Materials

30 brick; 50 metal

Other Materials

20 wood

Roof Shapes

GB gable

Roof Materials

50 metal

Roof Features

Foundation Materials

40 stone; 65 concrete

Porches

Plan IR irregular

Description of Environment and Outbuildings

Located in an industrial area near the Missouri Pacific Railroad tracks.

Prepared by

Organization

Date

Millstein/Becker

Architectural & Art Historical Research

May '95

Page No. 2

Reference No. Historic Name County Address

Gwathmey Manf. Co. 037 Cass 1203 N. Independence

T: History and Significance

It appears that the original occupant of this building complex was Gwathmey Manufacturing Company, a foundry and machine shop. This company is identified in a 1918 Sanborn Insurance Map of Harrisonville. Because of several modifications to the original brick structure, the historic integrity of this property has been reduced.

2X: Further Description

The main elevation faces southwest. Additional features include an off-centered recessed entrance; segmental arched fenestration with wooden louvers and brick sills at the first story; second story fenestration at the primary facade has been covered over. East elevation features a secondary entrance with segmental arch surround; segmental arched fenestration with multipanes and brick sills. Metal vents at ridge line. Original roofline of the main building has been altered; gabled additions have been constructed to the rear or north elevation of this property.

2Z: Sources of Information

Sanborn Insurance Map of Harrisonville, 1918. Interview with Irene Webster, 26 May 1995.









Reference No. Roll/Frame P34

Historic Name

Other Names

First Christian Church

County 037 Cass Address 400 S. Independence City/Quad Harrisonville

Ownership

Area(s) of Significance/Context(s)

private

030 architecture

Significant Person(s)

Significant Event Date(s)

Architect/Builder/Designer/Engineer

Brostrom, Ernest O., architect (Kansas City, Missouri)

Architectural Style 52 Classical Revival

Vernacular Type

52 Ciassical nevival

Alteration Date(s)

Construction Date 1916-1917

0000

Owner's Name & Address (if different)

Historic Function

Historic Subfunction

Ancillary Structures

06 Religion

building

Resource Type

No. of Stories

06A Church

2

Structural Systems LB load bearing brick

Exterior Wall Materials

30 brick; 40 stone

Other Materials

Roof Shapes

Roof Materials

Roof Features

PR parapet

30 brick

99 other

Foundation Materials

Porches

Plan RC rectangle

Description of Environment and Outbuildings

Located near the town square in a residential neighborhood featuring houses of various styles and construction dates.

Prepared byMillstein/Becker

Organization
Architectural & Art Historical Research

Date May '95

Page No. 2

Reference No. Historic Name County Address

First Christian Church 037 Cass 400 S. Independence

T: History and Significance

The First Christian Church was organized in 1856 by a group of merchants and two physicians---all immigrants from Tennessee, Kentucky, Pennsylvania and Virginia. Originally, church services were held in various homes in Harrisonville until 1860 when a frame church was built on this site. In 1882, this first structure was razed and a second church was constructed. The cost of this building, which measured 30 x 60 feet and featured a corner belfry measuring 30 feet in height and tower, was \$3500. The first service was held on June 10, 1884. On February 28, 1916, this building was destroyed by fire. Immediately, construction to build a third church began. The corner stone was laid on September 14, 1916 and the dedication was held on April 22, 1917. The cost of the structure was \$22,000. An addition to the church was made in 1966. This church is the same design as the Metropolitan Baptist Temple, Kansas City, Kansas, constructed in 1915.

2X: Further Description

The main elevation faces north. Additional features include two off-centered entrances with wide entablature surrounds, carved stone brackets and prominent transoms; one/one, double-hung, sash fenestration with art glass and stone lugsills; prominent centered projecting pediments supported by engaged monumental lonic fluted columns and brick piers flanking a series of paired windows divided by spandrels; continuous molded stone water table and belt coursing; rusticated brickwork at the basement level; stone coping at roof line. An addition to the west and south facades was constructed in 1966.

2Z: Sources of Information

100th Anniversary of the Founding of the First Christian Church 1856-1956. Sanborn Insurance Map of Harrisonville, 1909, 1918. Kansas Historic Resources Inventory, Metropolitan Baptist Church



LEASOCT CIE

MISSOURI HISTORIC PROPERTY INVENTORY FORM

Reference No. Roll/Frame R-6

Historic Name

Other Names

County

Address

-4

037 Cass

501 South Independence Street

City/Quad Harrisonville

Ownership

Area(s) of Significance/Context(s)

non-contributing

Significant Person(s)

Significant Event Date(s)

Architect/Builder/Designer/Engineer

Architectural Style

Vernacular Type

Construction Date

Alteration Date(s)

Owner's Name & Address (if different)

Historic Function

Historic Subfunction

Anciliary Structures

Resource Type

No. of Stories

Structural Systems

Exterior Wall Materials

Other Materials

Roof Shapes

Roof Materials

Roof Features

Foundation Materials

Porches

Plan

Description of Environment and Outbuildings

Prepared by Millstein/Becker

Organization

Architectural & Art Historical Research

Kansas City, Missouri

Date May '95



CENCEDE OF

MISSOURI HISTORIC PROPERTY INVENTORY FORM

Reference No. Roll/Frame 1-9

Historic Name Other Names

Stice, Larry; house

Address City/Quad County 502 S. Independence Harrisonville 037 Cass

Area(s) of Significance/Context(s) Ownership

architecture private

Significant Person(s) Significant Event Date(s)

Architect/Builder/Designer/Engineer

Architectural Style Vernacular Type 80 other 01 American Four Square

Construction Date Alteration Date(s)

c.1910-1916

Owner's Name & Address (if different)

Historic Subfunction Ancillary Structures Historic Function

01A single dwelling 01 domestic

No. of Stories Resource Type

building

Exterior Wall Materials Other Materials Structural Systems

LB load bearing brick 30 brick; 40 stone 20 wood

Roof Materials **Roof Features** Roof Shapes

63 asphalt DR dormer HP hipped

Porches Plan Foundation Materials 40 stone FU full SQ square

Description of Environment and Outbuildings

Located in a residential neighborhood featuring houses of various styles and construction dates. Gable roof garage to the rear.

Organization Date Prepared by Millstein/Becker Architectural & Art Historical Research Jan'95

Page No. 2

Reference No. Historic Name County Address

037 502 S. Independence

T: History and Significance

Visually, it appears that this American Four Square vernacular type residence was constructed c. 1910-1916. The building retains a high degree of integrity. Possibly the original owner was George Bird.

2X: Further Description

The main facade faces east. Additional features include: 1/1 light, double-hung, sash windows with stone lintel and lugsills; full-width open porch with closed balustrade; brick piers support flat roof porch; gable dormer with paired window; exterior end brick chimney (south); non-original iron fence runs width of front porch.

2Z: Sources of Information

Irene Webster, Cass County Historical Society



Reference No. Roll/Frame I-8

Historic Name

Other Names The Care Ousel: house

County

Address

City/Quad

037 Cass

503 S. Independence

Harrisonville

Ownership

Area(s) of Significance/Context(s)

private

architecture

Significant Person(s)

Significant Event Date(s)

Architect/Builder/Designer/Engineer

Architectural Style

Vernacular Type

80 other

07 Gabled Ell

Construction Date

Alteration Date(s)

c.1900-1905

0000

Owner's Name & Address (If different)

Historic Function

Historic Subfunction 01A single dwelling

Ancillary Structures

01 domestic

No. of Stories

Resource Type building

Structural Systems

Exterior Wall Materials

Other Materials

PR platform frame

61 stucco; 20 wood

40 stone

Roof Shapes

Roof Materials

Roof Features

IG intersecting gable

FT flat

63 asphalt

Foundation Materials

Porches

Plan

40 stone

OB other bay

IR irregular

Description of Environment and Outbuildings

Located in a residential neighborhood featuring houses of various styles and construction dates.

Prepared by

Organization

Date

Millstein/Becker

Architectural & Art Historical Research

Ian '95

Page No. 2

Reference No. Historic Name County Address

503 S. Independence

T: History and Significance

Visually, it appears that this Gabled-Ell vernacular type residence was constructed c. 1900-1905. A former occupant was H. Clay Daniels. Alterations have reduced the integrity of this building.

2X: Further Description

The main facade faces west. Additional features include: 1/1 light, double- hung, sash windows with surrounds and entablatures; open porch with no balustrade; flat roof porch supported by battered columns resting on pressed stone base; exposed pressed stone basement; non-original bay and rear additions; interior brick chimney-center ridge.

2Z: Sources of Information

Irene Webster, Cass County Historical Society, Harrisonville, MO.



Reference No. Roll/Frame I-11

15 Mactic - Olas

Historic Name

Other Names

Thomas, F. J.; apartments

County

Address

City/Quad

037 Cass

504 S. Independence/

Harrisonville

100 Washington

Ownership

Area(s) of Significance/Context(s)

private

architecture

Significant Person(s)

Significant Event Date(s)

Architect/Builder/Designer/Engineer

Architectural Style

Vernacular Type

80 other

51 Double-House

Construction Date

Alteration Date(s)

c.1925-1930

Owner's Name & Address (if different)

Historic Function

Historic Subfunction

Anciliary Structures

01 domestic

building

01B multiple dwelling

Resource Type

No. of Stories

Structural Systems

PR platform frame

Exterior Wall Materials

64 asbestos

20 wood

Roof Shapes

IG intersecting gable

Roof Materials

Plan

63 asphalt

Foundation Materials

Porches

Roof Features

Other Materials

40 stone

CB central bay; ST stoop

RC rectangle

Description of Environment and Outbuildings

This building is situated on a corner lot and is located in a residential neighborhood featuring houses of various styles and construction dates. A detached garage with three overhead doors is located to the rear.

Prepared by

Organization

Date

Millstein/Becker

Architectural & Art Historical Research

Jan '95

Page No. 2

Reference No.

Historic Name

County 037 Address

504 S. Independence/ 100 Washington

T: History and Significance

Visually, it appears that this apartment building was constructed c. 1920-1930. Much of the integrity of the building has been retained. The building was constructed originally as apartments, probably by F. J. Thomas.

2X: Further Description

The main facade faces east. Additional features include: paired 1/1 light, double-hung, sash windows with surrounds; non-original aluminum awnings on main facade and first bay of south facade; centrally place entrance overed by a modern aluminum storm door; pediment supported by columns cover main entrance; octagonal opening second story; louvered opening -gable end. Secondary facade- features a two-story gable projection with single 6/1 light, double-hung, sash windows; to the west of the projection is a secondary entrance which is covered by a pediment supported by columns; the next two bays feature ribbon windows with 6/1 lights, double-hung, sash windows with surround, sills and shutters; a shed roof covers the first story of these two bays.

2Z: Sources of Information

Irene Webster, Cass County Historical Society, Harrisonville, MO.



CEMCCOLON

MISSOURI HISTORIC PROPERTY INVENTORY FORM

Reference No. Roll/Frame 1-10

Historic Name Other Names

Apartments

CountyAddressClty/Quad037 Cass505 S. IndependenceHarrisonville

Ownership Area(s) of Significance/Context(s)

private architecture

Significant Person(s) Significant Event Date(s)

Architect/Builder/Designer/Engineer

Architectural Style

80 other

Vernacular Type
21 Composite

Construction Date Alteration Date(s)

c.1890-1900 0000

Owner's Name & Address (if different)

Historic Function Historic Subfunction Anciliary Structures

01 domestic 01A single dwelling

Resource Type No. of Stories

building

StructuralSystemsExteriorWallMaterialsOtherMaterialsPR platform frame64 asbestos20 wood; 40 stone

Roof Shapes Roof Materials Roof Features

CM complex 63 asphalt

Foundation Materials Porches Plan
40 stone OB other bay IR irregular

Description of Environment and Outbuildings

The building is set back from the street and is located in a residential neighborhood featuring houses of various styles and construction dates.

Prepared by Organization Date
Millstein/Becker Architectural & Art Historical Research Jan'95

Page No. 2

Reference No. Historic Name County Address

037 505 S. Independence

T: History and Significance

Visually, it appears that this Composite type residence was constructed c. 1890-1900. An historic photograph shows that both the porch and gabled end have been altered. Originally, the porch posts were turned and there was a pediment on the porch over the entrance. Fenestration in the gable end were larger single light with transom. A former occupant was the J. T. Willis family. Willis ran the Cass County Telephone Company.

2X: Further Description

The main facade faces west. Additional features include: 6/6 light, double-hung, sash windows with surrounds; non-original asbestos siding; shed roof porch with battered columns resting on pressed stone base; non-original plain balustrade; gable features decorative sunburst motif, paired louvered openings and vertical horizontal boards; non-original rear porch.

2Z: Sources of Information

Photographic files, Cass County Historical Society. Irene Webster, Cass County Historical Society.



CIMILLOZ - MY

MISSOURI HISTORIC PROPERTY INVENTORY FORM

Reference No. Roll/Frame I-12

Historic Name Other Names

Morton, Dexter; house

County **Address** City/Quad 037 Cass 600 S. Independence Harrisonville

Area(s) of Significance/Context(s) Ownership

private architecture

Significant Event Date(s) Significant Person(s)

Architect/Builder/Designer/Engineer

Vernacular Type **Architectural Style**

07 Gabled Ell 80 other

Construction Date Alteration Date(s)

c.1890-1900 0000

Owner's Name & Address (if different)

Historic Function Historic Subfunction Ancillary Structures

01A single dwelling 01 domestic

No. of Stories Resource Type

building

Other Materials **Exterior Wall Materials** Structural Systems

61 stucco; 22 shingle 20 wood PR platform frame

Roof Shapes Roof Materials **Roof Features**

63 asphalt IG intersecting gable

Plan **Porches** Foundation Materials LS L-shape 40 stone OB other bay

Description of Environment and Outbuildings

This building is situated on a comer lot and is located in a residential neighborhood featuring houses of various styles and construction dates.

Organization Date Prepared by Millstein/Becker Architectural & Art Historical Research Jan '95

Page No. 2

Reference No. Historic Name County Address

037 600 S. Independence

T: History and Significance

Visually, it appears that this Gabled-Ell vernacular type residence was constructed c. 1890-1900. Alterations to this residence has been minor and much of the original integrity has been retained. A former occupant of this residence was the John White, an early band leader who was blind.

2X: Further Description

The main facade faces east. Additional features include: one-story canted bay with hood; 1/1 light, double-hung, sash windows with surrounds and entablature; diamond shingle gable with sash window; open porch with turned posts and spindlework frieze; multi-light storm door covers main entrance.

2Z: Sources of Information

File- Harrisonville Homes, Cass County Historical Society. Irene Webster, Cass County Historical Society.



CSASCIL .O.

MISSOURI HISTORIC PROPERTY INVENTORY FORM

Reference No. Roll/Frame J7

Historic Name

Other Names

County 037 Cass **Address**

City/Quad

602 S. Independence Street

Harrisonville

Ownership

Area(s) of Significance/Context(s)

private

architecture

Significant Person(s)

Significant Event Date(s)

Architect/Builder/Designer/Engineer

Architectural Style 45 Queen Anne elements Vernacular Type

07 Gabled Ell

0000

Construction Date

Alteration Date(s)

c. 1888-1890.

Owner's Name & Address (if different)

Historic Function

Historic Subfunction 01B multiple dwelling

Ancillary Structures

01 domestic

Resource Type

No. of Stories

building

Structural Systems

Exterior Wall Materials

Other Materials

PR platform frame

92 Vinyl

20 wood

Roof Shapes

Roof Materials

Roof Features

GB gable

65 concrete

63 asphalt

Foundation Materials

Porches OH one-half

Plan LS L-shape

Description of Environment and Outbuildings

Located in a residential neighborhood featuring houses of various styles and construction dates. Detached one bay gable roof garage.

Prepared by Millstein/Becker Organization

Architectural & Art Historical Research

Date Jan. '95

Page No. 2

Reference No. Historic Name County Address 037 Cass 602 S. Independence St.

T: History and Significance

An early occupant of this home was L. A. Austin. Visually, it appears that this house was constructed c. 1888-1890. Siding and probable porch alteration reduce the property's historic integrity.

2X: Further Description

The main elevation faces east. Additional features include dual entrances, one canted and one off-center; half-width porch with turned supports, one/one double-hung sash fenestration with wood surrounds; prominent front-facing gable; close rake; semi-hexagonal bay, main facade; non-original rear addition.

2Z: Sources of Information

Irene Webster. Interview with authors, 6 March 1995.



CENSONE DED

MISSOURI HISTORIC PROPERTY INVENTORY FORM

Reference No. Roll/Frame J8

Historic Name Other Names

Berry, Ruth; house

CountyAddressClty/Quad037 Cass603 S. Independence StreetHarrisonville

Ownership Area(s) of Significance/Context(s)

private architecture

Significant Person(s) Significant Event Date(s)

Architect/Builder/Designer/Engineer

Architectural Style Vernacular Type

80 other 02 Central Passage-Double Pile

Construction Date Alteration Date(s)

c. 1880-1885 0000

Owner's Name & Address (if different)

Historic Function Historic Subfunction Ancillary Structures

01 domestic 01A single dwelling 0

Resource Type No. of Storles

building

Structural Systems Exterior Wall Materials

Structural Systems Exterior Wall Materials Other Materials PR platform frame 64 asbestos 20 wood; 40 stone

Roof Shapes Roof Materials Roof Features

GB gable; FT flat 63 asphalt

Foundation Materials Porches Plan
40 stone TQ three-quarter IR irregular

Description of Environment and Outbuildings

Located in a residential neighborhood featuring houses of various styles and construction dates.

Prepared by Organization Date
Millstein/Becker Architectural & Art Historical Research Jan. '95

Page No. 2

Reference No. Historic Name County Address 037 Cass 603 Independence St.

T: History and Significance

A former occupant of this home was H. F. Acuff, who owned a car agency. Visually, it appears that this house was constructed c. 1880-1885. The siding and alterations slightly reduce the property's overall historic integrity.

2X: Further Description

The main elevation faces west. Additional features include centered entrance; three-quarter porch with stone piers; two/one and one/one double-hung sash fenestration with wooden surrounds; projecting bay, south elevation; gable roof is flat at apex.

2Z: Sources of Information

Irene Webster. Interview with authors, 6 March 1995.



Reference No. Roll/Frame J9

Historic Name

Other Names

County

Address

City/Quad

037 Cass

604 S. Independence Street

Harrisonville

Ownership

Area(s) of Significance/Context(s)

private

architecture

Significant Person(s)

Significant Event Date(s)

Architect/Builder/Designer/Engineer

Architectural Style

80 other

Vernacular Type 18 Open Gable

Construction Date

c. 1920-1925

Alteration Date(s)

Owner's Name & Address (if different)

Historic Function

01 domestic

Historic Subfunction

01A single dwelling

Ancillary Structures

Resource Type

building

No. of Stories

Structural Systems

Foundation Materials

PR platform frame

Exterior Wall Materials

21 clapboard

Other Materials

20 wood; 30 brick

Roof Shapes

GB gable

Roof Materials

Roof Features

63 asphalt

Porches

Plan

40 stone

TQ three-quarter

RC rectangle

Description of Environment and Outbuildings

Located in a residential neighborhood featuring houses of various styles and construction dates.

Prepared by

Organization

Date

Millstein/Becker

Architectural & Art Historical Research

Jan. '95

Page No. 2

Reference No. Historic Name County Address 037 Cass 604 S. Independence St.

T: History and Significance

Early occupants of this home were the Kohntopp family. Visually, it appears that this house was constructed c. 1920-1925. It retains a high degree of its historic integrity.

2X: Further Description

The main elevation faces east. Additional features include centered entrance; three-quarter gabled porch with battered wood piers on brick plinths; non-original wrought-iron railing; one/one, double-hung sash and fixed, three vertical light fenestration with wood entablature surrounds.

2Z: Sources of Information

Irene Webster. Interview with authors, 6 March 1995.



(10 × 2) (2 × 2) (2

MISSOURI HISTORIC PROPERTY INVENTORY FORM

Reference No. Roll/Frame J10

Historic Name Other Names

Davis, Jessie; house

CountyAddressClty/Quad037 Cass605 S. Independence StreetHarrisonville

Ownership Area(s) of Significance/Context(s)

private architecture

Significant Person(s) Significant Event Date(s)

Architect/Builder/Designer/Engineer

Architectural Style Vernacular Type 45 Queen Anne elements 07 Gabled Ell

Construction Date Alteration Date(s)

c. 1888-1890 0000

Owner's Name & Address (if different)

Historic Function Historic Subfunction Anciliary Structures

01 domestic 01A single dwelling 1

Resource Type No. of Stories

building

Structural Systems Exterior Wall Materials Other Materials

PR platform frame 92 vinyl 20 wood

Roof Shapes Roof Materials Roof Features

CM complex 63 asphalt

Foundation Materials Porches Pian
43 limestone WA wrap-around IR irregular

Description of Environment and Outbuildings

Located in a residential neighborhood featuring houses of various styles and construction dates. Detached cat slide vertical board garage to rear.

Prepared by Organization Date
Millstein/Becker Architectural & Art Historical Research Jan. '95

Vennes City Misseuri

Page No. 2

Continuation Sheet

Reference No. Historic Name

County 037 Cass Address 605 S. Independence St.

T: History and Significance

An early occupant of this home was Mary Chilton, a property owner. Another early occupant was Mr. Tuttle. Visually, it appears that this house was constructed c. 1888-1890. It retains a high degree of its historic integrity in spite of the alterations.

2X: Further Description

The main elevation faces west. Additional features include off-centered entrance; semi-hipped wrap-around porch with non-original wrought-iron supports; one/one double-hung sash fenestration with wood surrounds; prominent gable end, main elevation; wood bracketing; close rake.

2Z: Sources of Information

Irene Webster. Interview with authors, 6 March 1995. 1895 Atlas, Harrisonville, Missouri.



CENSOCK CZZ

MISSOURI HISTORIC PROPERTY INVENTORY FORM

Reference No. Roll/Frame J11

Historic Name

Other Names

County **Address** City/Quad 701 S. Independence Street Harrisonville 037 Cass

Area(s) of Significance/Context(s) Ownership

architecture private

Significant Person(s) Significant Event Date(s)

Architect/Builder/Designer/Engineer

Architectural Style Vernacular Type 80 other 22 bungalow/bungaloid

Construction Date Alteration Date(s)

c. 1910-1919

Owner's Name & Address (if different)

Historic Function Historic Subfunction Ancillary Structures

01 domestic 01A single dwelling

Resource Type No. of Stories

building

Structural Systems **Exterior Wall Materials** Other Materials

PR platform frame 30 brick 20 wood

Roof Shapes Roof Materials Roof Features

GB gable; FT flat 63 asphalt

Plan Foundation Materials **Porches**

40 stone TQ three-quarter RC rectangular

Description of Environment and Outbuildings

Located in a residential neighborhood featuring houses of various styles and construction dates.

Prepared by Organization Date Ian. '95

Millstein/Becker Architectural & Art Historical Research

Page No. 2

Continuation Sheet

Reference No. Historic Name

County 037 Cass Address 701 S. Independence St.

T: History and Significance

A former occupant of this home was Sallie Smith. Visually, it appears that this house was constructed c. 1910-1919. It retains a high degree of its historic integrity.

2X: Further Description

The main elevation faces west. Additional features include an off-centered main entrance with stone lintel and multipaned door; three vertical light over one double-hung, sash fenestration with wide stone lintels and sills; three-quarter flat roof porch with battered piers on stone and brick plinths and open wood railing; stone water table; non-original rear addition; wide eaves.

2Z: Sources of Information

Irene Webster. Interview with authors, 6 March 1995.



1-10-5002H35

MISSOURI HISTORIC PROPERTY INVENTORY FORM

Reference No. Roll/Frame J12

Historic Name

Other Names Essary, Gerald; house

County

Address

City/Quad

037 Cass

703 S. Independence Street

Harrisonville

Ownership private

Area(s) of Significance/Context(s)

architecture

Significant Person(s)

Significant Event Date(s)

Architect/Builder/Designer/Engineer

Architectural Style

51 Colonial Revival (1920s alteration)

Vernacular Type

Construction Date

c. 1889-1894

Alteration Date(s)

c. 1920-1925

Owner's Name & Address (if different)

Historic Function

01 domestic

Historic Subfunction

01A single dwelling

Ancillary Structures

0

Resource Type

building

No. of Stories

1 3/4

Structural Systems

PR platform frame

Exterior Wall Materials

92 vinyl; 30 brick

Other Materials

40 stone; 20 wood

Roof Shapes

GM gambrel

Roof Materials

63 asphalt

Roof Features

DR dormer

Foundation Materials

43 limestone

Porches

FU full

Plan RC rectangle

Description of Environment and Outbuildings

Located in a residential neighborhood featuring houses of various styles and construction dates.

Prepared by Millstein/Becker

Organization

Architectural & Art Historical Research

Date

Kansas City, Missouri

Jan. '95

Page No. 2

Reference No. Historic Name County Address 037 Cass 703 S. Independence St.

T: History and Significance

An early occupant of this home was J. C. Bridges. Other former occupants were the Ovserholser family and then the Triplett family. It appears that this house was constructed in two phases, c. 1889-1894 and from visual inspection, c. 1920-1925. The alterations, which are in themselves historic, have not reduced the property's overall historic integrity.

2X: Further Description

The main elevation faces west. Additional features include a centered entrance; full-width porch with brick piers and railing has been screened in; one/one and nine/one double-hung sash fenestration with wide stone lintels and sills (first story) and wood surrounds (second story); semi-hexagonal bay, south elevation; non-continuous stone water table; prominent shed dormer, west elevation; close rake. The brick first story is the extant visible portion of the c. 1889-1894 construction. The second story and porch alterations were added c. 1920-1925.

2Z: Sources of Information

Cass County Democrat, April 12, 1894, 3.

Irene Webster. Interview with aurthors, 6 March 1995.



Reference No. Roll/Frame K-3

JE12012 CC

Historic Name Other Names

Apartments

CountyAddressCity/Quad037 Cass704 S. IndependenceHarrisonville

Ownership Area(s) of Significance/Context(s)

private architecture

Significant Person(s) Significant Event Date(s)

Architect/Builder/Designer/Engineer

Architectural Style Vernacular Type 44 Eastlake 21 Composite

Construction Date Alteration Date(s)

c. 1880-1889 0000

Owner's Name & Address (if different)

Historic Function Historic Subfunction Anciliary Structures

01 domestic 01A single dwelling

Resource Type No. of Stories

building

Structural Systems Exterior Wall Materials Other Materials

PR platform frame 64 asbestos; 22 shingles 20 wood

Roof Shapes Roof Materials Roof Features

CM complex 63 asphalt

Foundation Materials Porches Plan
40 stone WA wrap-around IR irregular

Description of Environment and Outbuildings

Located in a residential neighborhood featuring houses of various styles and construction dates.

Prepared by Organization Date
Millstein/Becker Architectural & Art Historical Research Jan'95

Page No. 2

Reference No. Historic Name County Address

704 S. Independence

T: History and Significance

Visually, it appears that this Eastlake type residence was constructed c. 1880-1889. Although the building has been covered in siding and minor alterations have occurred, the alterations in themselves maybe historic. The overall design of the building still is retained. A former occupant of this residence was the Burch family.

2X: Further Description

The main facade faces east. Additional features include: wrap-around porch with incised fretwork frieze, turn porch posts; 1/1 light, double-hung, sash windows with entablature surround; two-story semi-hexagonal bay with canted corners; non-original rear addition; transom over door; pressed stone exposed basement.

2Z: Sources of Information

Irene Webster, Cass County Historical Society.



Reference No. Roll/Frame K-4

Historic Name Other Names

Creach, C; Nickel, Charles; Tosatto, J; duplex

CountyAddressClty/Quad037 Cass709 S. IndependenceHarrisonville

Ownership Area(s) of Significance/Context(s)

private architecture

Significant Person(s) Significant Event Date(s)

Architect/Builder/Designer/Engineer

Architectural Style
80 other
Vernacular Type
20 Crossplan

Construction Date Alteration Date(s)

c.1895-1900 0000

Owner's Name & Address (If different)

Historic Function Historic Subfunction Ancillary Structures

01 domestic 01B multiple dwelling 1

Resource Type No. of Storles

building

Structural Systems Exterior Wall Materials Other Materials

PR platform frame 92 vinyl 20 wood

Roof Shapes Roof Materials Roof Features

IG intersecting gable 63 asphalt

Foundation Materials Porches Plan
40 stone OT other bay CR cross

Description of Environment and Outbuildings

Located in a residential neighborhood featuring houses of various styles and construction dates. Gable roof detached garage with overhead door to the rear.

Prepared byOrganizationDateMillstein/BeckerArchitectural & Art Historical ResearchJan'95

instent/ becker Architectural & Art Instolical Re

Page No. 2

Reference No. Historic Name County Address

709 S. Independence

T: History and Significance

Visually, it appears that this Crossplan vernacular type double house was constructed c.1899. Vinyl siding has reduced the integrity of this building. A former occupant was Fred Meyer, a county official.

2X: Further Description

The main facade faces west. Additional features include: non-original siding; 1/1 light, sash-type windows; shed roof porch with turned posts; non-original rear addition.

2Z: Sources of Information

Irene Webster, Cass County Historical Society.



Continue in the

MISSOURI HISTORIC PROPERTY INVENTORY FORM

Reference No. Roll/Frame R-9

Date

May '95

Historic Name Other Names

CountyAddressCity/Quad037 Cass800 South Independence StreetHarrisonville

Ownership Area(s) of Significance/Context(s)

non-contributing

Significant Person(s) Significant Event Date(s)

Architect/Builder/Designer/Engineer

Architectural Style Vernacular Type

Construction Date Alteration Date(s)

Owner's Name & Address (if different)

Historic Function Historic Subfunction Anciliary Structures

Resource Type No. of Stories

Structural Systems Exterior Wall Materials Other Materials

Roof Shapes Roof Materials Roof Features

Foundation Materials Porches Plan

Description of Environment and Outbuildings

Prepared by Organization
Millstein/Becker Architectural & Art Historical Research



Reference No. Roll/Frame R10

A Same I Same

Historic Name

Other Names

County

Address

City/Quad

037 Cass 801 South Independence Street

Harrisonville

Ownership

Area(s) of Significance/Context(s)

non-contributing

Significant Person(s)

Significant Event Date(s)

Architect/Builder/Designer/Engineer

Architectural Style

Vernacular Type

Construction Date

Alteration Date(s)

Owner's Name & Address (if different)

Historic Function

Historic Subfunction

Ancillary Structures

Resource Type

No. of Stories

Structural Systems

Exterior Wali Materials

Other Materials

Roof Shapes

Roof Materials

Roof Features

Foundation Materials

Porches

Pian

Description of Environment and Outbuildings

Prepared by Millstein/Becker Organization

Architectural & Art Historical Research

Date May '95



Reference No. Roll/Frame R11

J. C. 17 . - 17 . - 1

Historic Name

Other Names

County

Address

City/Quad

037 Cass

802 South Independence Street

Harrisonville

Ownership

Area(s) of Significance/Context(s)

non-contributing

Significant Person(s)

Significant Event Date(s)

Architect/Builder/Designer/Engineer

Architectural Style

Vernacular Type

Construction Date

Alteration Date(s)

Owner's Name & Address (if different)

Historic Function

Historic Subfunction

Ancillary Structures

Resource Type

No. of Stories

Structural Systems

Exterior Wail Materials

Other Materials

Roof Shapes

Roof Materials

Roof Features

Foundation Materials

Porches

Plan

Description of Environment and Outbuildings

Prepared by Millstein/Becker Organization

Architectural & Art Historical Research

Date May '95



Reference No. Roll/Frame K-5

Historic Name

Other Names

County 037 Cass **Address**

803 S. Independence

City/Quad Harrisonville

Ownership

Area(s) of Significance/Context(s)

private architecture

Significant Person(s)

Significant Event Date(s)

Architect/Builder/Designer/Engineer

Architectural Style

80 other

Vernacular Type

02 Central Passage-Double Pile

Construction Date

c. 1910-1920

Alteration Date(s)

0000

Owner's Name & Address (if different)

Historic Function

01 domestic

Historic Subfunction

01A single dwelling

1

Resource Type

building

No. of Stories

2

Structural Systems

PR platform frame

Exterior Wall Materials

56 aluminum siding

Other Materials

Ancillary Structures

20 wood

Roof Shapes

GB gable

40 stone

Roof Materials

63 asphalt

Roof Features

Foundation Materials

Porches

Plan

CB central bay

RC rectangle

Description of Environment and Outbuildings

Located in a residential neighborhood featuring houses of various styles and construction dates. Gable roof detached garage with two overhead garage doors.

Prepared by Millstein/Becker

Organization

Architectural & Art Historical Research

Date Jan'95

Page No. 2

Reference No.

Historic Name

County 037 **Address**

803 S. Independence

T: History and Significance

Visually, it appears that this residence was constructed c. 1910-1920. Alterations have changed the original design which included a porch across the front of the facade. A former occupant was Ben Prater, County surveyor.

2X: Further Description

The main facade faces west. Additional features include: 1/1 light, double-hung sash windows, some with entablature surround; non-original two story addition; tow-story pedimented portico.

2Z: Sources of Information

Irene Webster, Cass County Historical Society.



Reference No. Roll/Frame K-7

Contract Contract

Historic Name

Other Names Saling, Jerry; house

County

Address

City/Quad

037 Cass

805 S. Independence

Harrisonville

Ownership

Area(s) of Significance/Context(s)

private

architecture

Significant Person(s)

Significant Event Date(s)

Architect/Builder/Designer/Engineer

Architectural Style

Vernacular Type

80 other

20 Crossplan

Construction Date

Alteration Date(s)

c.1895-1900

Owner's Name & Address (if different)

Historic Function

Historic Subfunction

01 domestic

01A single dwelling

Ancillary Structures

Resource Type

No. of Stories

building

Exterior Wali Materials

Structural Systems

Roof Materials

Other Materials 20 wood: 30 brick

PR platform frame

21 clapboard

Roof Features

Roof Shapes GB gable

63 asphalt

Pian

Foundation Materials

Porches

LS L-shape

OT other bay; RS rear 40 stone

Description of Environment and Outbuildings

Located in a residential neighborhood featuring houses of various styles and construction dates. Low stone retaining wall runs along the property.

Prepared by

Organization

Date

Millstein/Becker

Architectural & Art Historical Research

Jan '95

Page No. 2

Reference No. Historic Name County Address

037 805 S. Independence

T: History and Significance

Visually, it appears that this Crossplan vernacular type residence was constructed c. 1890-1900. The building retains a high degree of integrity.

2X: Further Description

The main facade faces west. Additional features include: 1/1 light, double-hung sash windows with entablature surround, shed roof porch with Doric columns; brick closed balustrade; semi-hexagonal bay-first story-main and secondary facades; paired windows-gabled end, non-original rear addition; rear recessed porch.

2Z: Sources of Information



Reference No. Roll/Frame K-8

Historic Name

Other Names

Feugate, Henry; house

County

Address

City/Quad

037 Cass

807 S. Independence

Harrisonville

Ownership

Area(s) of Significance/Context(s)

private

architecture

Significant Person(s)

Significant Event Date(s)

Architect/Builder/Designer/Engineer

Architectural Style

80 other

Vernacular Type

07 Gabled Ell

Construction Date

Alteration Date(s)

c.1895-1900

0000

Owner's Name & Address (if different)

Historic Function

01 domestic

Historic Subfunction

01A single dwelling

Resource Type

ilding

building

No. of Stories

2

Structural Systems

PR platform frame

Exterior Wall Materials

21 clapboard

Other Materials

Ancillary Structures

20 wood

Roof Shapes

GB gable

Roof Materials

63 asphalt

Roof Features

Foundation Materials

40 stone

Porches
OT other bay

Plan

LS L-shape

Description of Environment and Outbuildings

Located in a residential neighborhood featuring houses of various styles and construction dates.

Prepared by

Organization

Date

Millstein/Becker

Architectural & Art Historical Research

Ian '95

Page No. 2

Reference No. Historic Name County Address

037 807 S. Independence

T: History and Significance

Visually, it appears that this Gabled-Ell vernacular type residence was constructed c. 1895-1900. The building retains much of its original design.

2X: Further Description

The main facade faces west. Additional features include: shed roof porch with Doric columns; 1/1 light, double-hung sash windows; semi-hexagonal two-story bay;, non-original balustrade, non-original rear additions.

2Z: Sources of information



Reference No. Roll/Frame K-6

The state of the

Historic Name

Other Names Timblin, Shirley; house

County

Address

City/Quad

037 Cass

private

808 S. Independence

Harrisonville

Ownership

Area(s) of Significance/Context(s)

architecture

Significant Person(s)

Significant Event Date(s)

Architect/Builder/Designer/Engineer

Architectural Style

Vernacular Type

80 other

49 undetermined vernacular

Construction Date

Alteration Date(s)

c. 1890-1900

0000

Owner's Name & Address (if different)

Historic Function

Historic Subfunction

01A single dwelling

Resource Type

No. of Stories

building

01 domestic

Structural Systems

PR platform frame

Exterior Wall Materials

20 wood

61 stucco

Roof Shapes

Roof Materials 63 asphalt

Roof Features DR dormer

Other Materials

Ancillary Structures

GB gable

40 stone

Porches

Pian

Foundation Materials

CB central bay; SI side

RC rectangle

Description of Environment and Outbuildings

Located in a residential neighborhood featuring houses of various styles and construction dates.

Prepared by

Organization

Date

Millstein/Becker

Architectural & Art Historical Research

Jan '95

Page No. 2

Reference No. Historic Name County Address

037 808 S. Independence

T: History and Significance

Visually, it appears that this residence was constructed c. 1890-1900. The original design appears to have been a central passage-single pile, however rear additions have altered the design. A former occupant of this residence was the Moudy family. Mr. Moudy was in the grain business.

2X: Further Description

The main facade faces east. Additional features include: 1/1 light, double-hung, sash windows with entablature surround; semi-hip roof side and center porch; center end gable main facade; non-original rear addition;

2Z: Sources of Information

Irene Webster, Cass County Historical Society.



Reference No. Roll/Frame K-9

Value of the second

Historic Name Other Names

Lukenbills, Dennis & Michelle; house

CountyAddressCity/Quad037 Cass900 S. IndependenceHarrisonville

Ownership Area(s) of Significance/Context(s)

private architecture

Significant Person(s) Significant Event Date(s)

Architect/Builder/Designer/Engineer

Architectural Style Vernacular Type

80 other 49 Undetermined vernacular

Construction Date Alteration Date(s)

c. 1895-1900 0000

Owner's Name & Address (if different)

Historic Function Historic Subfunction Anciliary Structures

01 domestic 01A single dwelling 1

Resource Type No. of Storles

building

Structural Systems Exterior Wall Materials Other Materials

PR platform frame 64 asbestos 20 wood

Roof Shapes Roof Materials Roof Features

GB gable 63 asphalt

Foundation Materials Porches Plan

40 stone CB central bay RC rectangle

Description of Environment and Outbuildings

Located in a residential neighborhood featuring houses of various styles and construction dates. Detached garage to the rear.

Prepared by Organization Date

Millstein/Becker Architectural & Art Historical Research Jan'95

Page No. 2

Reference No. Historic Name County Address

900 S. Independence

T: History and Significance

Visually, it appears that this residence was constructed c. 1895-1900. Much of it's original integrity has been retained.

2X: Further Description

The main facade faces east. Additional features include: 1/1 light, double-hung, sash window with entablature surround, semi-hexagonal bay, exposed stone basement; wooden piers support pedimented portico, gable return on pediment.

2Z: Sources of Information



Reference No. Roll/Frame R12

NELL 1 1 035

Historic Name

Other Names

CountyAddressCity/Quad037 Cass901 South Independence StreetHarrisonville

Ownership Area(s) of Significance/Context(s)

non-contributing

Significant Person(s) Significant Event Date(s)

Architect/Builder/Designer/Engineer

Architectural Style Vernacular Type

Construction Date Alteration Date(s)

Owner's Name & Address (if different)

Historic Function Historic Subfunction Ancillary Structures

Resource Type No. of Stories

Structural Systems Exterior Wall Materials Other Materials

Roof Shapes Roof Materials Roof Features

Foundation Materials Porches Plan

Description of Environment and Outbuildings

Prepared by Organization Date
Millstein/Becker Architectural & Art Historical Research May '95



0212001-026

MISSOURI HISTORIC PROPERTY INVENTORY FORM

Reference No. Roll/Frame R13

Historic Name Other Names

CountyAddressCity/Quad037 Cass902 South Independence StreetHarrisonville

Ownership Area(s) of Significance/Context(s)

non-contributing

Significant Person(s) Significant Event Date(s)

Architect/Builder/Designer/Engineer

Architectural Style Vernacular Type

Construction Date Alteration Date(s)

Owner's Name & Address (if different)

Historic Function Historic Subfunction Ancillary Structures

Resource Type No. of Stories

Structural Systems Exterior Wall Materials Other Materials

Roof Shapes Roof Materials Roof Features

Foundation Materials Porches Plan

Description of Environment and Outbuildings

Prepared by Organization Date
Millstein/Becker Architectural & Art Historical Research May '95



3545 JOS - C.S. 1

MISSOURI HISTORIC PROPERTY INVENTORY FORM

Reference No. Roll/Frame K-10

Historic Name Other Names

Beasley, Donald; house

CountyAddressCity/Quad037 Cass903 S. IndependenceHarrisonville

Ownership Area(s) of Significance/Context(s)

private architecture

Significant Person(s) Significant Event Date(s)

Architect/Builder/Designer/Engineer

Architectural Style Vernacular Type

80 other 07 Gabled Ell

Construction Date Alteration Date(s)

c.1899-1905 0000

Owner's Name & Address (if different)

Historic Function Historic Subfunction Anciliary Structures

01 domestic 01A single dwelling

Resource Type No. of Stories

building

Structural Systems Exterior Wall Materials Other Materials

PR platform frame 64 asbestos 20 wood

Roof Shapes Roof Materials Roof Features

IG intersecting gable 63 asphalt

Foundation Materials Porches Plan
40 stone OH one-half LS L-shape

Description of Environment and Outbuildings

Located in a residential neighborhood featuring houses of various styles and construction dates.

Prepared by Organization Date

Millstein/Becker Architectural & Art Historical Research Jan'95

Historic Name County Address

903 S. Independence

T: History and Significance

Reference No.

Visually, it appears that this Gabled-Ell vernacular type residence was constructed c. 1899-1900. The porch alteration has reduced the integrity of this building.

2X: Further Description

The main facade faces west. Additional features include: single light with transom and entablature surround in gable end; non-original screened porch.



22-029

MISSOURI HISTORIC PROPERTY INVENTORY FORM

Reference No. Roll/Frame K-11

Historic Name

Other Names

Watson, David and Sweitzer, Wally; apartments

County

Address

City/Quad

037 Cass

905 S. Independence

Harrisonville

Ownership

private

Area(s) of Significance/Context(s)

architecture

Significant Person(s)

Significant Event Date(s)

Architect/Builder/Designer/Engineer

Eavey, Ed, builder

Architectural Style

Vernacular Type

65 Bungalow/Craftsman

Construction Date

Alteration Date(s)

c.1910-1919

Owner's Name & Address (if different)

Historic Function

Historic Subfunction

Ancillary Structures

01 domestic

01A single dwelling

No. of Stories

Resource Type

1 1/2

building

Structural Systems

PR platform frame

Exterior Wall Materials

Other Materials

21 clapboard

20 wood; 30 brick

Roof Shapes

GB gable

Roof Materials

Roof Features DR dormer

63 asphalt

Porches

Plan

Foundation Materials 40 stone

FU full; SI side

IR irregular

Description of Environment and Outbuildings

Located in a residential neighborhood featuring houses of various styles and construction dates. Detached garage located to the rear.

Prepared by

Organization

Date

Millstein/Becker

Architectural & Art Historical Research

Ian'95

Page No. 2

Continuation Sheet

Reference No. Historic Name

County 037 **Address**

905 S. Independence

T: History and Significance

Visually, it appears that this Bungalow/Craftsman style residence was constructed c. 1910-1919. The residence was built by Ed Eavey and Myrtle Eavey was a former occupant. Although the building has been covered with siding much of the original integrity has been retained. The residence is presently being used as apartments.

2X: Further Description

The main facade faces west. Additional features include: full-with open porch with continuous roof; non-original balustrades; battered columns resting on brick plinths support roof; shed dormer with triple windows and exposed roof rafters; 6/1 lights, double-hung, sash windows; secondary entrance covered by gable roof porch with exposed rafter tails; non-original storm door covers main entrance.

2Z: Sources of Information

Irene Webster, Cass County Historical Society.



CCNC - -025

MISSOURI HISTORIC PROPERTY INVENTORY FORM

Reference No. Roll/Frame K-12

Historic Name

Other Names Parris. Paul: house

County

Address

City/Quad

037 Cass

906 S. Independence

Harrisonville

Ownership

private

Area(s) of Significance/Context(s)

architecture

Significant Person(s)

Significant Event Date(s)

Architect/Builder/Designer/Engineer

Architectural Style

80 other

Vernacular Type 18 Open Gable

Construction Date

Alteration Date(s)

c.1890-1900

0000

Owner's Name & Address (if different)

Historic Function

01 domestic

Historic Subfunction

01A single dwelling

Ancillary Structures

Resource Type

building

No. of Stories

Structural Systems

PR platform frame

Exterior Wall Materials

21 clapboard

Other Materials

20 wood

Roof Shapes

GB gable

Roof Materials

63 asphalt

Roof Features

DR dormer

Foundation Materials

40 stone

Porches

TQ three-quarter

RS rear

Plan

RC rectangle

Description of Environment and Outbuildings

Located in a residential neighborhood featuring houses of various styles and construction dates. Detached garage located to the rear.

Prepared by

Organization

Date

Millstein/Becker

Architectural & Art Historical Research

Jan '95

Page No. 2

Reference No. Historic Name County Address

906 S. Independence

T: History and Significance

Visually, it appears that this Open-Gabled vernacular type residence was constructed c. 1890-1900. The porch alteration has obscured part of the original design and has reduced the integrity of this building. A former occupant of this residence was the Polk Patrick family.

2X: Further Description

The main facade faces east. Additional features include screened front porch with flat roof; 1/1 light, double-hung, sash windows, gable dormers with sash windows; non-original rear addition; non-original back porch.

2Z: Sources of Information

Irene Webster, Cass County Historical Society.



CSHUTCL ONO

MISSOURI HISTORIC PROPERTY INVENTORY FORM

Reference No. Roll/Frame L4

Historic Name Other Names

McLanahan, Patti; house

County Address CIty/Quad 037 Cass 1000 S. Independence Street Harrisonville

Ownership Area(s) of Significance/Context(s)

private architecture

Significant Person(s) Significant Event Date(s)

Architect/Builder/Designer/Engineer

Architectural Style Vernacular Type

80 other 02 Central Passage-Double Pile

Construction Date Alteration Date(s)

c. 1875-1885 0000

Owner's Name & Address (If different)

Historic Function Historic Subfunction Ancillary Structures

01 domestic 01A single dwelling 0

•

Resource Type No. of Stories

building

Structural Systems Exterior Wall Materials Other Materials

PR platform frame 64 asbestos 20 wood

Roof Shapes Roof Materials Roof Features

GB gable 63 asphalt

Foundation Materials Porches Plan
30 brick ST stoop IR irregular

Description of Environment and Outbuildings

Located in a residential neighborhood featuring houses of various styles and construction dates.

Prepared by Organization Date
Millstein/Becker Architectural & Art Historical Research Jan. '95

Page No. 2

Continuation Sheet

Reference No.

Historic Name

County 037 Cass Address 1000 S. Independence St.

T: History and Significance

An early occupant was Ernest Shepherd. Visually, it appears that this house was constructed c. 1875-1885. The siding has slightly reduced the property's historic integrity.

2X: Further Description

The main elevation faces east. Additional features include centered entrance with shed roof and brackets; one/one double-hung, sash fenestration with wood surrounds; non-original rear addition.

2Z: Sources of Information

Irene Webster. Interview with authors, 6 March 1995.



C212002 - C111

MISSOURI HISTORIC PROPERTY INVENTORY FORM

Reference No. Roll/Frame L9

Other Materials

Historic Name Other Names

County Address City/Quad 037 Cass 1001 S. Independence Street Harrisonville

Area(s) of Significance/Context(s) Ownership

architecture private

Significant Event Date(s) Significant Person(s)

Architect/Builder/Designer/Engineer

Architectural Style Vernacular Type 80 other 07 Gabled Ell

Construction Date Alteration Date(s)

c. 1890-1894

Owner's Name & Address (If different)

Historic Function Historic Subfunction **Ancillary Structures**

01 domestic 01A single dwelling

No. of Stories Resource Type

building

Structural Systems **Exterior Wall Materials** PR platform frame 92 vinyl 20 wood

Roof Shapes Roof Materials **Roof Features**

GB gable 63 asphalt

Foundation Materials **Porches** Plan

40 stone OH one-half LS L-shape

Description of Environment and Outbuildings

Located in a residential neighborhood featuring houses of various styles and construction dates.

Prepared by Organization Date Millstein/Becker Architectural & Art Historical Research Ian. '95

Page No. 2

Continuation Sheet

Reference No. Historic Name

County 037 Cass Address
1001 S. Independence St.

T: History and Significance

The first verifiable occupant was the Ben Smith family. Visually, it appears that this home was constructed c. 1890-1899. It appears in an historic photograph dated c. 1900. The siding and probable porch addition only slightly reduce the overall historic integrity.

2X: Further Description

The main elevation faces west. Additional features include a half-width shed roof porch with wooden porch piers and non-original wrought-iron railing; one/one,double-hung, sash fenestration with entablature surrounds; addition to rear.

2Z: Sources of Information
1895 Atlas, Harrisonville, Missouri.
Historic Photograph, Cass County Historical Society.



251202-042

MISSOURI HISTORIC PROPERTY INVENTORY FORM

Reference No. Roll/Frame L3

Historic Name Other Names

Thurman, Susan; house

Address County City/Quad 037 Cass 1003 S. Independence Street Harrisonville

Ownership Area(s) of Significance/Context(s)

architecture private

Significant Person(s) Significant Event Date(s)

Architect/Builder/Designer/Engineer

Architectural Style Vernacular Type

80 other 09 I- House

Construction Date Alteration Date(s)

1870-1875 0000

Owner's Name & Address (if different)

Historic Function Historic Subfunction Anciliary Structures

01B multiple dwelling 01 domestic

Resource Type No. of Stories

building

Exterior Wall Materials Other Materials Structural Systems

PR platform frame 64 asbestos 20 wood: 30 brick

Roof Shapes Roof Materials Roof Features

GB gable 63 asphalt

Foundation Materials **Porches** Plan

TQ three-quarter PR rectangle 65 concrete

Description of Environment and Outbuildings

Located in a residential neighborhood featuring houses of various styles and construction dates.

Prepared by Organization Date Jan. '95

Millstein/Becker Architectural & Art Historical Research

Page No. 2

Reference No.

Historic Name

County 037 Cass Address 1003 S. Independence St.

T: History and Significance

An early occupant was the Eidson Family. Visually, it appears that this house was constructed c. 1870-1875. The siding, porch and side stair alterations/additions reduce the property's historic integrity.

2X: Further Description

The main elevation faces west. Additional features include three entrances; three-quarter porch with brick piers and wood railing is more than likely non-original; two/two double-hung, sash fenestration with wood surrounds; semi-hexagonal bay, south facade; non-original stair run, south facade.

2Z: Sources of Information

Irene Webster. Interview with authors, 6 March 1995.



Reference No. Roll/Frame L5

Other Names **Historic Name**

Address City/Quad County 037 Cass 1004 S. Independence Street Harrisonville

Area(s) of Significance/Context(s) Ownership

architecture private

Significant Event Date(s) Significant Person(s)

Architect/Builder/Designer/Engineer

Architectural Style Vernacular Type 80 other 11 Pyramid Square

Construction Date Alteration Date(s)

c. 1910

Owner's Name & Address (if different)

Historic Function Historic Subfunction Ancillary Structures

01A single dwelling 01 domestic

No. of Stories **Resource Type**

building

Structural Systems **Exterior Wall Materials** Other Materials

92 vinvl 20 wood; 65 concrete PR platform frame

Roof Materials Roof Features Roof Shapes

HP hipped 63 asphalt

Foundation Materials **Porches** Plan

65 concrete TQ three-quarter RC rectangle

Description of Environment and Outbuildings

Located in a residential neighborhood featuring houses of various styles and construction dates. Detached two bay gabled garage to rear.

Organization Date Prepared by Ian. '95 Millstein/Becker

Architectural & Art Historical Research

Page No. 2

Reference No.

Historic Name

County 037 Cass Address 1004 S. Independence St.

T: History and Significance

Visually, it appears that this house was constructed c. 1910.

2X: Further Description

The main elevation faces east. Additional features include centered entrance; three-quarter porch with wooden piers on pressed stone plinths; six/one double-hung sash fenestration with wood surrounds.



CSASOCE - COM

MISSOURI HISTORIC PROPERTY INVENTORY FORM

Reference No. Roll/Frame R19

Historic Name

Other Names Weil, Kathy; house

County 037 Cass Address

1005 S. Independence Street

Clty/Quad Harrisonville

Ownership private

Area(s) of Significance/Context(s)

architecture

Significant Person(s)

Significant Event Date(s)

Architect/Builder/Designer/Engineer

Architectural Style

80 other

Vernacular Type

49 undetermined vernacular

Construction Date

c. 1925-1930

Alteration Date(s)

0000

Owner's Name & Address (if different)

Historic Function

01 domestic

Historic Subfunction

01A single dwelling

Anciliary Structures

Resource Type

building

No. of Stories

Structural Systems

PR platform frame

Roof Shapes

Exterior Wali Materials

61 stucco

Other Materials 20 wood: 30 brick

Roof Materials 63 asphalt

Roof Features

CG clipped gable

Foundation Materials

61 stucco (covered)

Porches

ST stoop

Plan

RC rectangular

Description of Environment and Outbuildings

Located in a residential rieighborhood featuring houses of various styles and construction dates. A one bay, detached clipped gable garage to rear.

Prepared by Millstein/Becker Organization

Architectural & Art Historical Research

Date May '95

Page No. 2

Continuation Sheet

Reference No.

Historic Name

County 037 Cass Address 1005 Independence

T: History and Significance

Visually, it appears that this home was constructed c. 1925-1930. Because of the side addition, the integrity of this home has been reduced.

2X: Further Description

The main elevation faces west. Additional features include a centered entry with flat roof stoop and wooden columns; six/one, double-hung sash fenestration with wooden surrounds; exterior brick chimney; addition to the south.



CEASCOL-045

MISSOURI HISTORIC PROPERTY INVENTORY FORM

Reference No. Roll/Frame L8

Historic Name Other Names

Wright, Robert; house

County **Address** City/Quad 037 Cass 1006 S. Independence Street Harrisonville

Area(s) of Significance/Context(s) Ownership

architecture private

Significant Person(s) Significant Event Date(s)

Architect/Builder/Designer/Engineer

Architectural Style Vernacular Type

65 Bungalow/Craftsman

Construction Date

Alteration Date(s)

c. 1910-1919

Owner's Name & Acidress (if different)

Historic Function Historic Subfunction Ancillary Structures

01A single dwelling 01 domestic

Resource Type No. of Stories

1 1/2 building

Structural Systems **Exterior Wall Materials** Other Materials

PR platform frame 21 clapboard; 20 wood

Roof Materials Roof Features **Roof Shapes**

DR dormer GB gable: SH shed 63 asphalt

Foundation Materials **Porches** Plan

FU full RC rectangle 61 stucco

Description of Environment and Outbuildings

Located in a residential neighborhood featuring houses of various styles and construction dates.

Organization Date Prepared by Architectural & Art Historical Research Jan. '95 Millstein/Becker

Page No. 2

Reference No. Historic Name County Address

037 Cass 1006 S. Independence St.

T: History and Significance

An early occupant was Ed Eavey, who may have been the builder. Visually, it appears that this house was constructed c. 1910-1919. It retains a high degree of its historic integrity.

2X: Further Description

The main elevation face's east. Additional features include off-centered entrance; full-width porch with battered piers on plinths and an open wooden railing; three vertical light/one double-hung sash fenestration with wooden surrounds; cat slide roof with wide eaves and prominent wooden brackets; shed roof dorrner, east elevation; prominent exterior brick chimney, north elevation.



Reference No. Roll/Frame L6

Historic Name Other Names

Fordyce, Dean; house

CountyAddressClty/Quad037 Cass1007 S. Independence StreetHarrisonville

Ownership Area(s) of Significance/Context(s)

private architecture

Significant Person(s) Significant Event Date(s)

Architect/Builder/Designer/Engineer

Architectural Style
80 other
Vernacular Type
22 Bungalow/Bungaloid

Construction Date Alteration Date(s)

c. 1910-1919

Owner's Name & Address (if different)

Historic Function Historic Subfunction Ancillary Structures

01 domestic 01A single dwelling 1

Resource Type No. of Stories

building

StructuralSystemsExteriorWallMaterialsOtherMaterialsPR platform frame21 clapboard20 wood; 61 stucco

Roof Shapes Roof Materials Roof Features

GB gable 63 asphalt

Foundation Materials Porches Plan
65 concrete TQ three-quarter LS L-shape

Description of Environment and Outbuildings

Located in a residential neighborhood featuring houses of various styles and construction dates. Detached two bay gable roof garage to rear.

Prepared by Organization Date

Millstein/Becker Architectural & Art Historical Research Jan. '95

Page No. 2

Reference No.

Historic Name

County 037 Cass Address 1007 S. Independence St.

T: History and Significance

Visually, it appears that this house was constructed c. 1910-1919. It retains a high degree of its historic integrity.

2X: Further Description

The main elevation faces west. Additional features include off-centered entrance with eight/one light; three-quarter porch with battered piers on stucco plinths; open wood railing; six/one and eight/one double-hung, sash fenestration with wood surrounds; projecting bay, south facade is an historic addition (contains secondary entrance).



02 NOOT -647

MISSOURI HISTORIC PROPERTY INVENTORY FORM

Reference No. Roll/Frame L7

Historic Name

Other Names Licht, John; house

County 037 Cass **Address**

City/Quad

1009 S. Independence Street

Harrisonville

Ownership

Area

Area(s) of Significance/Context(s)

private

architecture

Significant Person(s)

Significant Event Date(s)

Architect/Builder/Designer/Engineer

Architectural Style

Vernacular Type

80 other

20 Cross Plan

Construction Date

Alteration Date(s)

c. 1890-1895

Owner's Name & Address (if different)

Historic Function

Historic Subfunction 01A single dwelling **Ancillary Structures**

01 domestic

Resource Type

No. of Stories

building

Exterior Wall Materials

Other Materials

Structural Systems
PR platform frame

21 clapboard

20 wood; 30 brick

Roof Shapes

Roof Materials

Roof Features

IG intersecting gable

63 asphalt

Foundation Materials

43 limestone

Porches

WA wrap-around

Plan IR irregular

Description of Environment and Outbuildings

Located in a residential neighborhood featuring houses of various styles and construction dates. A car port is located to the rear.

Prepared byMillstein/Becker

Organization

Architectural & Art Historical Research

Date Jan. '95

Page No. 2

Reference No.

Historic Name

County 037 Cass Address 1009 S. Independence St.

T: History and Significance

Early occupants were the W. W. Liggett family. Visually, it appears that this house was constructed c. 1890-1895. It retains a high degree of its historic integrity.

2X: Further Description

The main elevation faces west. Additional features include off-centered entrance; wrap-around porch with wooden columns and a pedimented porch entrance; one/one double-hung, sash windows with entablature surrounds; imbrication in the principal gable end; non-original rear additions.

2Z: Sources of Information

Irene Webster. Interview with authors, 6 March 1995.



22HSCCZ -047

MISSOURI HISTORIC PROPERTY INVENTORY FORM

Reference No. Roll/Frame L9A

Historic Name

Other Names Raisky, Ray: house

County 037 Cass Address
1100 S. Independence Street

City/Quad Harrisonville

Ownership

private

Area(s) of Significance/Context(s)

Significant Person(s) Significant Event Date(s)

Architect/Builder/Designer/Engineer

Architectural Style

Vernacular Type

80 other

09 I-House

Construction Date

Alteration Date(s)

1870-1875

0000

Owner's Name & Address (if different)

Historic Function

Historic Subfunction 01A single dwelling

Ancillary Structures

01 domestic

Resource Type building

No. of Stories

Structural Systems

Exterior Wall Materials

PR platform frame

61 stucco; 22 decorative shingle 20 wood

Roof Shapes

Roof Materials

Roof Features

Other Materials

IG intersecting gable

63 asphalt

Foundation Materials 40 stone

Porches
OB other bay

Plan LS L-shape

Description of Environment and Outbuildings

Located in a residential neighborhood featuring houses of various styles and construction dates.

Prepared byMillstein/Becker

Organization

Date May '

Architectural & Art Historical Research

May '95

Page No. 2

Reference No. Historic Name County Address

037 Cass 1100 S. Independence

T: History and Significance

An early occupant of this home was Rev. George Monroe. Visually, it appears that this home was constructed c. 1870-1875. It retains a high degree of integrity.

2X: Further Description

The main elevation faces north. Additional features include a broken-pediment roof stoop with wooden piers; one/one, double-hung sash windows with entablature surrounds and non-original shutters; sawtooth and fishscale shingles in gable ends; side entrance; rear addition. As seen from the east, the home appears as a Gabled Ell with a shed roof porch.

2Z: Sources of InformationInterview with Irene Webster, 26 May 1995.
Atlas of Harrisonville, 1895.



1245-272421

MISSOURI HISTORIC PROPERTY INVENTORY FORM

Reference No. Roll/Frame L9A

Historic Name
Other Names

Rajsky, Ray; house

CountyAddressCity/Quad037 Cass1100 S. Independence StreetHarrisonville

Ownership

private

Area(s) of Significance/Context(s)

Significant Person(s) Significant Event Date(s)

Architect/Builder/Designer/Engineer

Architectural Style Vernacular Type

80 other 07 Gabled Ell

Construction Date Alteration Date(s)

1880-1890 0000

Owner's Name & Address (If different)

Historic Function Historic Subfunction Ancillary Structures

01 domestic 01A single dwelling 0

Resource Type No. of Stories

building

Structural Systems Exterior Wall Materials Other Materials

PR platform frame 61 stucco; 22 decorative shingle 20 wood

Roof Shapes Roof Materials Roof Features

IG intersecting gable 63 asphalt

Foundation Materials Porches Plan
40 stone OB other bay LS L-shape

Description of Environment and Outbuildings

Located in a residential neighborhood featuring houses of various styles and construction dates.

Prepared by Organization Date
Millstein/Becker Architectural & Art Historical Research May '95

Page No. 2

Reference No.

Historic Name

County 037 Cass Address

1100 S. Independence

T: History and Significance

An early occupant of this home was Rev. George Monroe. Visually, it appears that this home was constructed c. 1880-1890. It retains a high degree of integrity.

2X: Further Description

The main elevation faces east. Additional features include a half-width flat roof porch with classically-inspired piers; one/one, double-hung sash windows with entablature surrounds; sawtooth and fishscale shingles in gable ends; side entrance; rear addition.

2Z: Sources of Information
Interview with Irene Webster, 26 May 1995.
Atlas of Harrisonville, 1895.



0575-C02-CEC

MISSOURI HISTORIC PROPERTY INVENTORY FORM

Reference No. Roll/Frame L10A

Historic Name Other Names

Kenagy, Georgia; house

CountyAddressClty/Quad037 Cass1102 S. Independence StreetHarrisonville

Ownership

private

Area(s) of Significance/Context(s)

Significant Person(s) Significant Event Date(s)

Architect/Builder/Designer/Engineer

Architectural Style Vernacular Type

65 Craftsman

Construction Date Alteration Date(s)

c. 1915-1920 0000

Owner's Name & Address (if different)

Historic Function Historic Subfunction Anciliary Structures

01 domestic 01A single dwelling 1

Resource Type No. of Stories

building 1 1/2

Structural Systems Exterior Wall Materials Other Materials

PR platform frame 92 vinyl 20 wood

Roof Shapes Roof Materials Roof Features

GB gable 63 asphalt DR dormer

Foundation Materials Porches Plan

65 concrete (pressed stone) FU full RC rectangle

Description of Environment and Outbuildings

Located in a residential neighborhood featuring houses of various styles and construction dates.

Detached garage to rear.

Prepared by Organization Date
Millstein/Becker Architectural & Art Historical Research May '95

Page No. 2

Reference No.

Historic Name

County 037 Cass Address 1102 S. Independence

T: History and Significance

Visually, it appears that this home was built c. 1915-1920. It retains a much of its historic integrity, despite the addition of siding.

2X: Further Description

The main elevation faces east. Additional features include a centered entrance with multipaned sidelights; ten/one and six/one, double-hung, sash fenestration with wooden surrounds; full-width recessed porch with pressed stone railing and battered piers on pressed stone plinths; prominent gabled dormer with ribboned fenestration and wood knee-bracing; non-original stairs at north facade to second story entrance.

2Z: Sources of Information Interview with Irene Webster, 26 May 1995.



Reference No. Roll/Frame R15

Historic Name

Other Names

County

Address

037 Cass

1103 South Independence Street

City/Quad Harrisonville

Ownership

Area(s) of Significance/Context(s)

non-contributing

Significant Person(s)

Significant Event Date(s)

Architect/Builder/Designer/Engineer

Architectural Style

Vernacular Type

Construction Date

Alteration Date(s)

Owner's Name & Address (if different)

Historic Function

Historic Subfunction

Ancillary Structures

Resource Type

No. of Stories

Structural Systems

Exterior Wall Materials

Other Materials

Roof Shapes

Roof Materials

Roof Features

Foundation Materials

Porches

Plan

Description of Environment and Outbuildings

Prepared by Millstein/Becker Organization

Architectural & Art Historical Research

Date May '95



Reference No. Roll/Frame L 11A

The Print of the Control

Historic Name

Other Names

County

Address

City/Quad

037 Cass

1107 S. Independence Street

Harrisonville

Ownership

private

Area(s) of Significance/Context(s)

Significant Person(s)

Significant Event Date(s)

Architect/Builder/Designer/Engineer

Architectural Style

80 other

Vernacular Type 21 composite

Construction Date

c. 1895-1899

Alteration Date(s)

Owner's Name & Address (if different)

Historic Function

01 domestic

Historic Subfunction

Ancillary Structures

01A single dwelling

Resource Type

building

No. of Stories

Structural Systems

PR platform frame

Exterior Wall Materials

21 clapboard

Other Materials

20 wood

Roof Shapes

CM complex

Roof Materials

Roof Features

63 asphalt

DR dormer

Foundation Materials

40 stone

Porches

Plan

WA wrap-around

LS L-shape

Description of Environment and Outbuildings

Located in a residential neighborhood featuring houses of various styles and construction dates.

Prepared by

Organization

Date

Millstein/Becker Architectural & Art Historical Research

May '95

Page No. 2

Reference No. Historic Name County Address

037 Cass 1107 S. Independence

T: History and Significance

Visually, it appears that this home was constructed c. 1895-1899. It retains much of its historic integrity.

2X: Further Description

The main elevation faces west. Additional features include a half-width, flat roof wrap-around porch with non-original wooden piers and railing; off-centered entrance; one/one, double-hung sash windows with entablature surrounds; combination hipped and gable roof with gabled dormer and close rake; non-original wooden shutter at principle elevation. Design is the same as 1109 S. Independence Street.

2Z: Sources of Information
Interview with Irene Webster, 26 May 1995.
Atlas of Harrisonville, 1895.



Reference No. Roll/Frame R20

Mary Mary Commencer of the second

Historic Name

Other Names Pippen, Linda; house

County 037 Cass **Address**

City/Quad

1108 S. Independence Street

Harrisonville

Ownership private

Area(s) of Significance/Context(s)

architecture

Significant Person(s)

Significant Event Date(s)

Architect/Builder/Designer/Engineer

Architectural Style

Vernacular Type

53 Tudor Revival

Aiteration Date(s)

Construction Date c. 1930-1935

0000

Owner's Name & Address (if different)

Historic Function

Historic Subfunction 01A single dwelling

Ancillary Structures

01 domestic

Resource Type

No. of Stories

building

Structural Systems

PR platform frame

Exterior Wali Materials

92 vinyl

Other Materials 40 stone; 20 wood

Roof Shapes

Roof Materials

Roof Features

GB gable; SD shed

63 asphalt

DR dormer

Plan

Foundation Materials

Porches SI side

RC rectangle

40 stone: 65 concrete

Description of Environment and Outbuildings Located in a residential neighborhood featuring houses of various styles and construction dates.

Prepared by Millstein/Becker Organization

Architectural & Art Historical Research

Date May '95

Page No. 2

Reference No.

Historic Name

County 037 Cass Address

1108 S. Independence

T: History and Significance

Visually, it appears that this home was constructed c. 1930-1935. Although the home has been covered with siding, the home retains a high degree of its original historic integrity. An early resident was Dr. E. H. Owen.

2X: Further Description

The main elevation faces east. Additional features include an off-centered arched entrance set in a stone faced projecting gable with voussoirs and keystone; six/six, double-hung sash fenestration with wooden surrounds; continuous shed dormers at the north and south elevations; enclosed porch at the south facade; addition to rear; side porch, north facade.

2Z: Sources of Information

Interview with Irene Webster, 26 May 1995.



Reference No. Roll/Frame L 12A

MENTERS CONT.

Historic Name

Other Names

County

private

Address

City/Quad

037 Cass

1109 S. Independence Street

Harrisonville

Ownership

Area(s) of Significance/Context(s)

Significant Person(s)

Significant Event Date(s)

Architect/Builder/Designer/Engineer

Architectural Style

80 other

Vernacular Type

21 Composite

Construction Date

c. 1895-1899

Alteration Date(s)

0000

Owner's Name & Address (if different)

Historic Function

01 domestic

Historic Subfunction

Ancillary Structures 01A single dwelling

Resource Type

building

No. of Stories

Structural Systems

PR platform frame

Exterior Wall Materials

21 clapboard

Other Materials

20 wood

Roof Shapes

CM complex

Roof Materials

63 asphalt

Roof Features

DR dormer

Foundation Materials

40 stone

Porches

WA wrap-around

Pian LS L-shape

Description of Environment and Outbuildings

Located in a residential neighborhood featuring houses of various styles and construction dates. Detached garage to rear.

Prepared by Millstein/Becker Organization

Architectural & Art Historical Research

Date May '95

Page No. 2

Reference No.

Historic Name

County

Address

037 Cass

1109 S. Independence

T: History and Significance

Visually, its appears that this home was constructed c. 1895-1899. It retains a high degree of integrity despite the porch modifications.

2X: Further Description

The main elevation faces west. Additional features include a half-width, flat roof wrap-around porch with original battered wooden pier on a brick plinth and non-original railing and post; off-centered multipaned entrance; one/one, double-hung sash windows with entablature surrounds; combination hipped and gable roof with gabled dormer and close rake. Design is the same as 1107 S. Independence Street.

2Z: Sources of Information Interview with Irene Webster, 26 May 1995. Atlas of Harrisonville, 1895.



Reference No. Roll/Frame R16

The Mark the same of the same

Historic Name

Other Names

County

Address

City/Quad

037 Cass

1200 South Independence Street

Harrisonville

Ownership

Area(s) of Significance/Context(s)

non-contributing

Significant Person(s)

Significant Event Date(s)

Architect/Builder/Designer/Engineer

Architectural Style

Vernacular Type

Construction Date

Alteration Date(s)

Owner's Name & Address (if different)

Historic Function

Historic Subfunction

Ancillary Structures

Resource Type

No. of Stories

Structural Systems

Exterior Wall Materials

Other Materials

Roof Shapes

Roof Materials

Roof Features

Foundation Materials

Porches

Plan

Description of Environment and Outbuildings

Prepared by

Organization

Date

Millstein/Becker

Architectural & Art Historical Research

Kansas City, Missouri

May '95



CEACCOZ-CEL

MISSOURI HISTORIC PROPERTY INVENTORY FORM

Reference No. Roll/Frame R17

Historic Name Other Names

CountyAddressCity/Quad037 Cass1201 South Independence StreetHarrisonville

Ownership Area(s) of Significance/Context(s)

non-contributing

Significant Person(s) Significant Event Date(s)

Architect/Builder/Designer/Engineer

Architectural Style Vernacular Type

Construction Date Alteration Date(s)

Owner's Name & Address (If different)

Historic Function Historic Subfunction Ancillary Structures

Resource Type No. of Stories

Structural Systems Exterior Wall Materials Other Materials

Roof Shapes Roof Materials Roof Features

Foundation Materials Porches Pian

Description of Environment and Outbuildings

Prepared by Organization Date
Millstein/Becker Architectural & Art Historical Research May '95



Reference No. Roll/Frame R18

ALHERT CET

Historic Name

Other Names

County

Address

City/Quad

037 Cass

1203 South Independence Street

Harrisonville

Ownership

Area(s) of Significance/Context(s)

non-contributing

Significant Person(s)

Significant Event Date(s)

Architect/Builder/Designer/Engineer

Architectural Style

Vernacular Type

Construction Date

Alteration Date(s)

Owner's Name & Address (if different)

Historic Function

Historic Subfunction

Ancillary Structures

Resource Type

No. of Stories

Structural Systems

Exterior Wall Materials

Other Materials

Roof Shapes

Roof Materials

Roof Features

Foundation Materials

Porches

Plan

Description of Environment and Outbuildings

Prepared by Millstein/Becker Organization

Architectural & Art Historical Research

Date May '95



CENCOCK OF !

MISSOURI HISTORIC PROPERTY INVENTORY FORM

Reference No. Roll/Frame M 3

Historic Name

Other Names
Wright, Katie; house

County

Address

City/Quad

037 Cass

1301 S. Independence Street

Harrisonville

Ownership

private

Area(s) of Significance/Context(s)

Significant Person(s)

Significant Event Date(s)

Architect/Builder/Designer/Engineer

Architectural Style

80 other

Vernacular Type

21 Composite (with Queen Anne elements)

Construction Date

c. 1890-1894

Alteration Date(s)

0000

Owner's Name & Address (if different)

Historic Function

01 domestic

Historic Subfunction 01A single dwelling

Ancillary Structures

Ω

Resource Type

building

No. of Stories

1 1/2

Structural Systems

PR platform frame

Exterior Wall Materials

92 vinvl

Other Materials

20 wood

Roof Shapes

CM complex

Roof Materials

63 asphalt

Roof Features

Foundation Materials

40 stone

Porches WA wrap-around Plan IR irregular

Description of Environment and Outbuildings

Located in a residential neighborhood featuring houses of various styles and construction dates.

Prepared by Millstein/Becker Organization

Date

Architectural & Art Historical Research

Kansas City, Missouri

May '95

Page No. 2

Reference No. Historic Name County Address

037 Cass 1301 S. Independence

T: History and Significance

Early occupants of this home were Richard and Iza White, who lived at this location during the 1920s. Visually, it appears that this home was constructed c. 1890-1894. It retains a high degree of integrity.

2X: Further Description

The main elevation faces west. Additional features include a centered entrance with prominent wooden surround; half-width, wrap-around porch with original, Classically-inspired columns; railing is extant; one/one, double-hung fenestration with wooden surrounds; semi-hexagonal bay, west facade.

2Z: Sources of Information

Interview with Irene Webster, 26 May 1995.



P30 - 501298

MISSOURI HISTORIC PROPERTY INVENTORY FORM

Reference No. Roll/Frame Q 6-7

Historic Name

Other Names Kiefer; John D.; house

County 037 Cass **Address** 1406 Jefferson Parkway City/Quad Harrisonville

Ownership

Area(s) of Significance/Context(s)

private

030 architecture

Significant Person(s)

Significant Event Date(s)

Architect/Builder/Designer/Engineer

Architectural Style 65 Bungalow/Craftsman Vernacular Type

Construction Date

Alteration Date(s)

c. 1920-1925

Owner's Name & Address (if different)

Historic Function

Historic Subfunction 01A single dwelling

Anciliary Structures

01 domestic

Resource Type building

No. of Stories

1 1/2

Structural Systems

Exterior Wali Materials

Other Materials

PR platform frame

40 stone; 61 stucco

20 wood

Roof Shapes

Roof Materials 63 asphalt

Roof Features

GB gable

DR dormer

Foundation Materials

40 stone

Porches FU full

RC rectangle

Plan

Description of Environment and Outbuildings

Located in a rural setting. A park and 19th century house are located to the north. A gabled roof garage, barn and shed are also sited on this property.

Prepared by Millstein/Becker Organization

Date

Architectural & Art Historical Research

May '95

Page No. 2

Reference No.

Historic Name

County 037 Cass Address

1406 Jefferson Parkway

T: History and Significance

Early residents of this home were Georgia and E. L. Harrison. Visually, it appears that this home was constructed c. 1920-1925. It has retained its historic integrity and remains in excellent condition.

2X: Further Description

The main elevation faces east. Additional features include an off-centered entrance with multipaned sidelights; a full-width porch with prominent stone piers and solid stone railing; twelve/one and eight/one, double-hung sash fenestration with stone sills; prominent gabled dormer with ribboned fenestration and wooden entablature surrounds; projecting bay, south elevation; exposed rafter tails; porte-cochere; multiple stone chimneys; stone piers with wooden fencing.

2Z: Sources of Information

Interview with Irene Webster, 26 May 1995.





Reference No. Roll/Frame Q8

Historic Name Other Names

Spohr, Carl; house

CountyAddressClty/Quad037 Cass2104 Jefferson ParkwayHarrisonville

Ownership Area(s) of Significance/Context(s)

private 030 architecture

Significant Person(s) Significant Event Date(s)

Architect/Builder/Designer/Engineer

Architectural Style Vernacular Type

45 Queen Anne

Construction Date Alteration Date(s)

c. 1889-1895 0000

Owner's Name & Address (If different)

Historic Function Historic Subfunction Ancillary Structures

01 domestic 01A single dwelling 1

Resource Type No. of Stories

building

Structural Systems Exterior Wall Materials Other Materials

PR platform frame 64 asbestos 20 wood

Roof Shapes Roof Materials Roof Features

CM complex 63 asphalt TW tower

Foundation Materials Porches Plan

40 stone WA wrap-around IR irregular

Description of Environment and Outbuildings

Located in a rural setting. To the south is a Craftsman-styled home and a park. A gabled stone outbuilding is sited at this location.

Prepared by Organization Date
Millstein/Becker Architectural & Art Historical Research May '95

Page No. 2

Reference No. Historic Name County Address

037 Cass 2104 Jefferson Parkway

T: History and Significance

Visually, it appears that this home was constructed c. 1890-1895. It retains a high degree of its historic integrity.

2X: Further Description

The main elevation faces east. Additional features include a canted entrance with multipaned sidelights; half-hipped roof wrap-around porch with spindlework supports and railing; pedimented second-story porch with incised gable returns; one/one, double-hung sash fenestration with wooden surrounds.

2Z: Sources of Information

Interview with Irene Webster, 26 May 1995.



Reference No. Roll/Frame C12

Historic Name Other Names

Thiry, Robert L.; house

Address County City/Quad 037 Cass 103 N. King Avenue Harrisonville

Area(s) of Significance/Context(s) Ownership

private architecture

Significant Person(8) Significant Event Date(s)

Architect/Builder/Designer/Engineer

Vernacular Type Architectural Style 80 other 18 Open Gable

Construction Date Alteration Date(s)

c. 1880-1890 c. 1920

Owner's Name & Address (if different)

Historic Function Historic Subfunction **Ancillary Structures**

01 domestic 01A single dwelling

Resource Type No. of Stories

1 3/4 building

Structural Systems **Exterior Wall Materials** Other Materials PR platform frame 21 clapboard 22 shingle decorative

Roof Materials Roof Features Roof Shapes **DR** dormers GB gable 63 asphalt

Foundation Materials **Porches** Plan

not visible ST stoop RC rectangle

Description of Environment and Outbuildings

Located in a residential neighborhood featuring houses of various styles and construction dates. Detached one bay gable roof garage to rear.

Organization Prepared by Date Millstein/Becker Architectural & Art Historical Research Ian. '95

Page No. 2

Reference No.

Historic Name

County 037 Cass Address 103 N. King Ave.

T: History and Significance

An early occupant of this home was J. C. Poulson. Visually, it appears that this house was constructed c. 1880-1889. Furthermore, there appears to have been an early alteration to this property, c. 1920. The alterations, in themselves, may be historic.

2X: Further Description

The main elevation faces west. Additional features include off-centered gabled entrance with wooden columns; one/one double-hung sash fenestration with wooden surrounds; imbrication in gable ends; open porch, south elevation; projecting bay, north elevation.

2Z: Sources of Information

Irene Webster. Interview with authors, 6 March 1995.



Reference No. Roll/Frame C11

Historic Name

Other Names

Anderson, Kevin L.: house

County

Address

City/Quad

037 Cass

104 N. King Avenue

Harrisonville

Ownership

Area(s) of Significance/Context(s)

private

architecture

Significant Person(s)

Significant Event Date(s)

Architect/Builder/Designer/Engineer

Architectural Style

Vernacular Type

80 other

49 undetermined

Construction Date

Alteration Date(s)

c. 1880-1885

0000

Owner's Name & Address (if different)

Historic Function

Historic Subfunction

Ancillary Structures

01 domestic

01A single dwelling

Resource Type

No. of Stories

building

Structural Systems

Exterior Wall Materials

Other Materials

UD undetermined

30 brick

20 wood

Roof Shapes

Roof Materials

Roof Features

HP hipped

63 asphalt

Foundation Materials

Porches

Plan

30 brick

ST stoop

IR irregular

Description of Environment and Outbuildings

Located in a residential neighborhood featuring houses of various styles and construction dates.

Prepared by Millstein/Becker Organization

Date

Architectural & Art Historical Research

Ian. '95

Page No. 2

Continuation Sheet

Reference No.

Historic Name

County 037 Cass **Address** 104 N. King Ave.

T: History and Significance

This house occupies the north 1/2 of a large lot that was the location of the historic Scruggs home. This late 19th century house was demolished in 1949. It is quite possible that this house was a originally a guest house. Visually, it appears that this home was constructed c. 1880-1885.

2X: Further Description

The main elevation faces east. Additional features include off-centered entrance with metal canopy; six/six double-hung sash segmental arched windows with brick sills; curved bay window with multipaned casement windows; denticulated stringcoursing; brick chimney, west elevation.

2Z: Sources of Information

Irene Webster. Interview with authors, 6 March 1995.



Reference No. Roll/Frame B3

Historic Name

Other Names

County

Address

City/Quad

037 Cass

300 N. King Avenue

Harrisonville

Ownership

Area(s) of Significance/Context(s)

private

Significant Person(8)

Significant Event Date(s)

Architect/Builder/Designer/Engineer

Architectural Style

Vernacular Type

49 undetermined vernacular

Construction Date

Alteration Date(s)

c. 1910

0000

Owner's Name & Address (if different)

Historic Function

Historic Subfunction

01A single dwelling

Ancillary Structures

01 domestic

No. of Stories

Resource Type

building

Structural Systems

PR platform frame

Exterior Wall Materials

63 asbestos

Other Materials

20 wood

Roof Shapes

65 concrete

IG intersecting gable; SD shed

Roof Materials

Roof Features

63 asphalt

Foundation Materials

Porches

Plan

RC rectangular

Description of Environment and Outbuildings

Located in a residential neighborhood featuring houses of various styles and construction dates.

Prepared by

Organization

Date

Millstein/Becker

Architectural & Art Historical Research

Ian. '95

Page No. 2

Reference No.

Historic Name

County 037 Cass Address 300 N. King Ave.

T: History and Significance

Because of drastic modifications and overall condition, this home has not maintained its historic integrity and therefore should be considered non-contributing. Visually, this home appears to have been constructed c. 1910.

2X: Further Description

The original design of this home has been drasticcally altered. Fenestration is six/six, double-hung sash with wooden surrounds; non-original shed roof additions flank the cross-gable.



Reference No. Roll/Frame B6

Historic Name Other Names

County **Address** City/Quad 037 Cass 303 N. King Avenue Harrisonville

Ownership Area(s) of Significance/Context(s)

architecture private

Significant Person(s) Significant Event Date(s)

Architect/Builder/Designer/Engineer

Vernacular Type **Architectural Style**

49 undetermined vernacular 80 other

Construction Date Alteration Date(s)

c. 1910 0000

Owner's Name & Address (if different)

Historic Subfunction **Historic Function Anciliary Structures**

01A single dwelling 01 domestic

Resource Type No. of Stories

building

Exterior Wall Materials Other Materials Structural Systems

64 asbestos 20 wood PR platform frame

Roof Materials Roof Features Roof Shapes

63 asphalt GB gable

Foundation Materials **Porches** Pian

DK deck 40 stone RC rectangle

Description of Environment and Outbuildings

Located in a residential neighborhood featuring houses of various styles and construction dates.

Date Prepared by Organization

Architectural & Art Historical Research Ian. '95 Millstein/Becker

Page No. 2

Continuation Sheet

Reference No.

Historic Name

County 037 Cass Address 303 N. King Ave.

T: History and Significance

Visually, it appears that this home was constructed c. 1910.

2X: Further Description

The main elevation features a non-original deck. Off-centered main entrance is flanked by double-dung, sash fenestration with wooden surrounds and non-original shutters. Shed roof addition to rear. Straddle-ridge chimney.



Reference No. Roll/Frame B4

Historic Name Other Names

Stuart, Mary A.; house

CountyAddressClty/Quad037 Cass304 N. King AvenueHarrisonville

Ownership Area(s) of Significance/Context(s)

private architecture

Significant Person(s) Significant Event Date(s)

Architect/Builder/Designer/Engineer

Architectural Style

80 other

Vernacular Type
49 undetermined

Construction Date Alteration Date(s)

c. 1940

Owner's Name & Address (If different)

Historic Function Historic Subfunction Ancillary Structures

01 domestic 01A single dwelling 0

Resource Type No. of Stories

building

Structural Systems Exterior Wall Materials Other Materials

PR platform frame 21 clapboard 20 wood

Roof Shapes Roof Materials Roof Features

GB gable 63 asphalt

Foundation Materials Porches Plan

65 concrete RC rectangle

Description of Environment and Outbuildings

Located in a residential neighborhood featuring houses of various styles and construction dates.

Prepared by Organization Date
Millstein/Becker Architectural & Art Historical Research Jan. '95

Page No. 2

Reference No.

Historic Name

County 037 Cass Address 304 N. King Ave.

T: History and Significance
Visually, it appears that this house was constructed c. 1940.

2X: Further Description

The main elevation faces east. Additional features include off-centered entry; one/one double hung fenestration with wood surrounds.



Reference No. Roll/Frame O-15

Other Names **Historic Name**

Emmons, Nancy; house

Address City/Quad County

037 Cass 203 W Mechanic Harrisonville

Area(s) of Significance/Context(s) Ownership

architecture private

Significant Event Date(s) Significant Person(s)

Architect/Builder/Designer/Engineer

Architectural Style Vernacular Type

07 Gabled ell 80 other

Construction Date Alteration Date(s)

c. 1895-1900 0000

Owner's Name & Address (if different)

Historic Subfunction Ancillary Structures Historic Function

01A single dwelling 01 domestic

No. of Stories Resource Type

building

Other Materials Structural Systems **Exterior Wall Materials**

21 clapboard; 22 shingle 20 wood PR platform frame

Roof Features Roof Materials Roof Shapes

63 asphalt IG intersecting gable

Plan **Porches** Foundation Materials OH one-half IR irregular 65 concrete

Description of Environment and Outbuildings

Located in a residential neighborhood featuring houses of various styles and construction dates. Two-bay, gable roof garage to the rear.

Prepared by Organization Date Ian'95

Architectural & Art Historical Research Millstein/Becker

Page No. 2

Reference No. Historic Name County Address

037 203 W. Mechanic

T: History and Significance

Visually, it appears that this Gabled Ell residence was constructed c. 1895-1900. Alterations and additions have reduced the integrity of this building.

2X: Further Description

The main facade faces north. Additional features include: 1/1 light, double-hung sash windows with entablature surround; single fixed light with art glass transom; variety of decorative shinglesgable end; non-original shed roof porch, balustrade and brackets; non-original lancet and art glass windows flanking entrance; non-original rear additions and rear deck.



Reference No. Roll/Frame N-10

Historic Name Other Names

CountyAddressClty/Quad037 Cass204 W MechanicHarrisonville

Ownership Area(s) of Significance/Context(s)

private architecture

Significant Person(s) Significant Event Date(s)

Architect/Builder/Designer/Engineer

Architectural Style
80 Other
Vernacular Type
18 Open Gable

Construction Date Alteration Date(s)

c. 1900-1905 0000

Owner's Name & Address (if different)

Historic Function Historic Subfunction Ancillary Structures

01 domestic 01A single dwelling

Resource Type No. of Storles

building

Structural Systems Exterior Wall Materials Other Materials

PR platform frame 92 vinyl; 21 clapboard 40 stone

Roof Shapes Roof Materials Roof Features

GB gable 63 asphalt

Foundation Materials Porches Plan

40 stone FU full; SI side RC rectangle

Description of Environment and Outbuildings

Located in a residential neighborhood featuring houses of various styles and construction dates.

Prepared by Organization Date

Millstein/Becker Architectural & Art Historical Research Jan '95

Page No. 2

Reference No. Historic Name County Address 037 204 W. Mechanic

T: History and Significance

Visually, it appears that this residence was constructed. c. 1900-1905. A former occupant of this residence was Dr. M. P. Overholser. Presently the residence is being used as apartments.

2X: Further Description

The main facade faces south. Additional features include: full width, flat roof porch; stone piers support porch roof; closed stone balustrade; two-story side porch with second story open balustrade; side porch-collumns resting on stone piers support gable roof; Prairie glazing sash windows; tripartite windows in gable end.

2Z: Sources of Information

Interview with Irene Webster, Cass County Historical Society. Photo file, Cass County Historical Society.



OSPICOE-CU?

MISSOURI HISTORIC PROPERTY INVENTORY FORM

Reference No. Roll/Frame O-16

Historic Name Other Names

Moone, Michelle;house

CountyAddressClty/Quad037 Cass205 W. MechanicHarrisonville

Ownership Area(s) of Significance/Context(s)

private architecture

Significant Person(s) Significant Event Date(s)

Architect/Builder/Designer/Engineer

Architectural Style Vernacular Type

80 other 49 undetermined vernacular

Construction Date Alteration Date(s)

c.1940

Owner's Name & Address (if different)

Historic Function Historic Subfunction Ancillary Structures

01 domestic 01A single dwelling 0

Resource Type No. of Stories

building

Structural Systems Exterior Wall Materials Other Materials

PR platform frame 21 clapboard 20 wood

Roof Shapes Roof Materials Roof Features

CG clipped gable 63 asphalt

Foundation Materials Porches Pian

40 stone CB central bay; SI side RC rectangle

Description of Environment and Outbuildings

Located in a residential neighborhood featuring houses of various styles and construction dates.

Prepared by Organization Date
Millstein/Becker Architectural & Art Historical Research Jan'95

Page No. 2

Reference No. Historic Name County Address

037 205 W. Mechanic

T: History and Significance

Visually, it appears that this residence was constructed c. 1940.

2X: Further Description

The main facade faces north. Additional features include: 6/1 light, sash windows; pedimented central bay porch; gable porch roof supported by wooden piers; central interior brick chimney.



CSP-0012-009

MISSOURI HISTORIC PROPERTY INVENTORY FORM

Reference No. Roll/Frame N-9

Other Names **Historic Name**

Bostou. Mike: house

Address City/Quad County 037 Cass 206 W. Mechanic Harrisonville

Area(s) of Significance/Context(s) Ownership

architecture private

Significant Event Date(s) Significant Person(s)

Architect/Builder/Designer/Engineer

Architectural Style Vernacular Type

07 Gabled ell 80 Other

Construction Date Alteration Date(s)

c.1900-1905 0000

Owner's Name & Address (if different)

Historic Subfunction Ancillary Structures Historic Function

01A single dwelling 01 domestic

No. of Stories Resource Type

building

Other Materials Structural Systems **Exterior Wall Materials**

PR platform frame 61 stucco 20 wood

Roof Features Roof Materials Roof Shapes

63 asphalt IG intersecting gable

Plan **Porches** Foundation Materials LS L-shape 40 stone WA wrap around

Description of Environment and Outbuildings

Located in a residential neighborhood featuring houses of various styles and construction dates.

Prepared by Organization Date

Millstein/Becker Architectural & Art Historical Research Ian '95

Page No. 2

Reference No. Historic Name County 037 Address 206 W. Mechanic

T: History and Significance

It appears that this Gablecl-ell type residence was constructed c. 1900-1905. A former occupant was J. U.Scott. Porch alterations have reduced the integrity of this residence.

2X: Further Description

The main facade faces south. Additional features include: Doric columns support a non-original wrap around porch; flat roof porch; 1/1 light, double hung sash windows with surrounds; non-original rear addition, dual entrances- upper panel light; single light transom over door;

2Z: Sources of Information

Irene Webster, Cass County Historical Society.



05ASICZ-070

MISSOURI HISTORIC PROPERTY INVENTORY FORM

Reference No. Roll/Frame O-17

Historic Name

Other Names Duff, Rodney; house

County 037 Cass **Address**

207 W. Mechanic

City/Quad Harrisonville

Ownership

Area(s) of Significance/Context(s)

private

architecture

Significant Person(s)

Significant Event Date(s)

Architect/Builder/Designer/Engineer

Architectural Style

Vernacular Type 22 Crossplan

80 other

Construction Date

Alteration Date(s) 0000

c.1900-1905

Owner's Name & Address (if different)

Historic Function

Historic Subfunction

01A single dwelling

Ancillary Structures

Resource Type

No. of Stories

building

01 domestic

Structural Systems PR platform frame

Exterior Wall Materials 22 shingle; 21 vertical board Other Materials 20 wood: 40 stone

Roof Shapes

Roof Materials

Roof Features

IG intersecting gable

63 asphalt

Plan **CR** cross

Foundation Materials 65 concrete

Porches WA wrap-around

Description of Environment and Outbuildings

Located in a residential neighborhood featuring houses of various styles and construction dates. Gable roof garage to the rear. Chain link fence runs along the front of the property.

Prepared by

Organization

Date

Millstein/Becker

Architectural & Art Historical Research

Jan '95

Page No. 2

Reference No. Historic Name County Address

037 207 W. Mechanic

T: History and Significance

Visually, it appears that this Crossplan type residence was constructed c. 1900-1905. Catherine McIntyre was a former occupant during the 1920s.

2X: Further Description

The main facade faces north. Additional features include: wrap around porch with semi-hip roof; porch roof supported by battered columns resting on stone base; 1/1 light, double-hung, sash window with entablature surrounds; canted entrance; variety of decorative shingles-gables; non-original balustrade;

2Z: Sources of Information

Irene Webster, Cass County Historical Society.



CCHSCC2-071

MISSOURI HISTORIC PROPERTY INVENTORY FORM

Reference No. Roll/Frame N-8

Historic Name Other Names

Story, Kenneth; house

County Address 037 Cass 300 W. Mechanic City/Quad Harrisonville

Ownership Area(s) of Significance/Context(s)

private architecture

Significant Person(s) Significant Event Date(s)

Architect/Builder/Designer/Engineer

Architectural Style

80 other

Vernacular Type
01 Cube house

Construction Date Alteration Date(s)

1900-1910 0000

Owner's Name & Address (if different)

Historic Function Historic Subfunction Ancillary Structures

01 domestic 01A single dwelling

Resource Type No. of Storles

building 2 1/2

Structural Systems Exterior Wall Materials
PR platform frame 92 vinyl 20 wood; 30 brick

Roof Shapes Roof Materials Roof Features

GB gable 63 asphalt DR dormer

Foundation Materials Porches Plan

40 stone TQ three quarter RC rectangle

Description of Environment and Outbuildings

Located in a residential neighborhood featuring houses of various styles and construction dates.

Prepared by Organization Date

Millstein/Becker Architectural & Art Historical Research Jan'95

Page No. 2

Reference No. Historic Name County 037 Address 300 W. Mechanic

T: History and Significance

It appears that this residence was built c. 1900-1910. W.L.P. Burney had this residence built as well as 302 and 304 W. Mechanic. An former occupant was George Cable. This residence retains a high degree of integrity.

2X: Further Description

The main facade faces south. Additional features include: 1/1 light, double-hung, sash windows with surround; pedimented dormer with multi-light window; Doric columns support semi-hip roof three quarter porch; open balustrade, oval light upper panel of door; modern storm door over entrance; semi-hexagonal one story bay- east elevation; interior center brick chimney.



JEASCOL - CTZ

MISSOURI HISTORIC PROPERTY INVENTORY FORM

Reference No.
Roll/Frame O-18

Historic Name Other Names

McMillan, Charlotte; house

CountyAddressClty/Quad037 Cass301 W. MechanicHarrisonville

Ownership Area(s) of Significance/Context(s)

private architecture

Significant Person(s) Significant Event Date(s)

Architect/Builder/Designer/Engineer

Architectural Style Vernacular Type

80 other 22 Crossplan

Construction Date Alteration Date(s)

c. 1890-1895 0000

Owner's Name & Address (if different)

Historic Function Historic Subfunction Ancillary Structures

01 domestic 01A single dwelling

Resource Type No. of Stories

building

Structural Systems Exterior Wall Materials Other Materials

PR platform frame 21 clapboard; 22 shingle

Roof Shapes Roof Materials Roof Features

IG intersecting gable 63 asphalt

Foundation Materials Porches Plan

40 stone; 65 concrete OT other bay; SI side CR cross

Description of Environment and Outbuildings

Located in a residential neighborhood featuring houses of various styles and construction dates.

Prepared by Organization Date

Millstein/Becker Architectural & Art Historical Research Jan'95

Page No. 2

Reference No. Historic Name County Address 301 W. Mechanic

T: History and Significance

Visually, it appears that this Crossplan type residence was constructed c. 1890-1895. Although there is a rear addition to this property, this building retains a high degree of integrity.

2X: Further Description

The main entrance faces north. Additional features include: decorative shingle-gable end; semi-hexagonal bays with pendants above; shed roof porch with spindle frieze; turned porch posts; non-original rear addition, side porch and rear deck; 1/1 light, double-hung, sash window with entablature surround;



CCHC007 - 6 13

MISSOURI HISTORIC PROPERTY INVENTORY FORM

Reference No. Roll/Frame N-7

Historic Name Other Names

Jackson, Kevin; house

CountyAddressCity/Quad037 Cass302 W MechanicHarrisonville

Ownership Area(s) of Significance/Context(s)

private architecture

Significant Person(s) Significant Event Date(s)

Architect/Builder/Designer/Engineer

Architectural Style Vernacular Type

80 other 49 Undetermined vernacular

Construction Date Alteration Date(s)

c. 1900-1910 0000

Owner's Name & Address (if different)

Historic Function Historic Subfunction Ancillary Structures

01 domestic 01A single dwelling

Resource Type No. of Storles

building 2 /12

Structural Systems Exterior Wall Materials Other Materials

PR platform frame 21 clapboard 20 wood; 30 brick

Roof Shapes Roof Materials Roof Features

CG clipped gable 63 asphalt

Foundation Materials Porches Plan
40 stone WA wrap-around IR irregular

Description of Environment and Outbuildings

Located in a residential neighborhood featuring houses of various styles and construction dates.

Prepared by Organization Date

Millstein/Becker Architectural & Art Historical Research Jan'95

Page No. 2

Reference No. Historic Name County Address 037 302 W Mechanic

T: History and Significance

Visually, it appears that this residence was built c. 1900-1910. W.L.P. Burney, a banker had this residence, as well as 300 and 304 W. Mechanic built. A former occupant of this residence was Louie Turner. Much of the integrity of this residence has been retained.

2X: Further Description

The main facade faces south. Additional features include: wrap-around porch with flat roof; battered columns support porch roof; columns rest on brick piers; closed brick balustrade; 1/1 light, double-hung, sash window with entablature surrounds; multi-light window with shutters in gable end; wide banding above second story; one story semi-hexagonal bay-east facade.

2Z: Sources of Information

Irene Webster, Cass County Historical Society.



Cansoc -614

MISSOURI HISTORIC PROPERTY INVENTORY FORM

Reference No. Roll/Frame O-19

Historic Name Other Names

Vacant

Address City/Quad County 037 Cass 303 W. Mechanic Harrisonville

Area(s) of Significance/Context(s) Ownership

non-contributing private

Significant Event Date(s) Significant Person(s)

Architect/Builder/Designer/Engineer

Architectural Style Vernacular Type

Construction Date Alteration Date(s)

Owner's Name & Address (if different)

Historic Function Historic Subfunction Ancillary Structures

01 domestic 01A single dwelling

No. of Stories Resource Type

building

Structural Systems **Exterior Wall Materials** Other Materials

Roof Materials Roof Features Roof Shapes

Foundation Materials **Porches** Plan

Description of Environment and Outbuildings

Located in a residential neighborhood featuring houses of various styles and construction dates.

Date Prepared by Organization Jan '95

Millstein/Becker Architectural & Art Historical Research

Kansas City, Missouri

MISSOURI HISTORIC PROPERTY INVENTORY FORM Page No. 2 **Continuation Sheet**

Reference No. Historic Name County 037 Address 303 W. Mechanic

T: History and Significance

This building has been drastically altered and no longer retains its integrity.

2X: Further Description

2Z: Sources of Information



CCHCCCZ CIT

MISSOURI HISTORIC PROPERTY INVENTORY FORM

Reference No. Roll/Frame N-6

Historic Name Other Names

Duplex

CountyAddressClty/Quad037 Cass304 W. MechanicHarrisonville

Ownership Area(s) of Significance/Context(s)

private architecture

Significant Person(s) Significant Event Date(s)

Architect/Builder/Designer/Engineer

Architectural Style Vernacular Type 44 Eastlake 21 Composite

Construction Date Alteration Date(s)

c. 1900-1910

Owner's Name & Address (if different)

Historic Function Historic Subfunction Ancillary Structures

01 domestic 01A single dwelling

Resource Type No. of Stories

building

Structural Systems Exterior Wall Materials Other Materials

PR platform frame 92 vinyl 20 wood

Roof Shapes Roof Materials Roof Features

GB gable 63 asphalt

Foundation Materials Porches Plan
40 stone WA wrap around IR irregular

Description of Environment and Outbuildings

Located in a residential neighborhood featuring houses of various styles and construction dates.

Prepared by Organization Date

Millstein/Becker Architectural & Art Historical Research Jan'95

Page No. 2

Reference No. Historic Name County Address 304 W. Mechanic

T: History and Significance

Visually, it appears that this Eastlake type building was constructed c. 1900-1910. W.L.P. Burney, a banker had this residence as well as 300 and 302 W. Mechanic built. Much of the integrity of this building has been retained.

2X: Further Description

The main facade faces south. Additional features include dual entrance; 1/1 light, double-hung sash window with surround; paired lancet windows in gable end; wrap around porch with turned posts; spindlework frieze and brackets; open balustrade; large fixed window-first story.

2Z: Sources of Information

Irene Webster, Cass County Historical Society.



Reference No. Roll/Frame O-8

But the Town of the

Historic Name

Other Names King, Georgia; house

County

Address

City/Quad

037 Cass

305 W. Mechanic

Harrisonville

Ownership

Area(s) of Significance/Context(s)

private

architecture

Significant Person(s)

Significant Event Date(s)

Architect/Builder/Designer/Engineer

Architectural Style

Vernacular Type

80 other

21 Composite

Construction Date

Alteration Date(s)

c.1890-1894

Owner's Name & Address (if different)

Historic Function

Historic Subfunction

01A single dwelling

Ancillary Structures

Resource Type

No. of Stories

building

01 domestic

1 1/2

Structural Systems

Exterior Wall Materials

Other Materials

PR platform frame

21 clapboard; 22 clapboard

20 wood

Roof Shapes

Roof Materials

Roof Features
DR dormer

HP hipped

63 asphalt

Plan

Foundation Materials 40 stone

Porches
TQ three-quarter

IR irregular

Description of Environment and Outbuildings

Located in a residential neighborhood featuring houses of various styles and construction dates. A one-bay, gable roof shed to the rear.

Prepared by

Organization

Date

Millstein/Becker

Architectural & Art Historical Research

Jan '95

Page No. 2

Reference No. Historic Name County Address

037 305 W. Mechanic

T: History and Significance

Visually, it appears that this residence was constructed c. 1890-1894. A former occupant was Paul O'Riley. Much of the integrity of this residence has been retained.

2X: Further Description

The main facade faces north. Additional features include: decorative shingle dormer with 1/1 light, double-hung, sash windows with entablature surround; three-quarter porch with battered columns resting on brick base, non-original balustrade; semi-hexagonal bay; non-original rear addition.

2Z: Sources of Information

Irene Webster, Cass County Historical Society.



Reference No. Roll/Frame N 5

Historic Name M. E. Church

Other Names **Bockelman Apartments**

County 037 Cass **Address**

400 W. Mechanic Street

City/Quad Harrisonville

Ownership

private

Area(s) of Significance/Context(s)

Significant Event Date(s) Significant Person(s)

Architect/Builder/Designer/Engineer

Architectural Style

80 other

Vernacular Type 07 Gabled Ell

Construction Date c. 1890-1899

Alteration Date(s)

0000

Owner's Name & Address (if different)

Historic Function

06 Religion

Historic Subfunction

06A Church

Ancillary Structures

Resource Type

building

No. of Stories

1 1/2

Structural Systems

PR platform frame

Exterior Wall Materials

21 clapboard

Other Materials 20 wood; 22 shingle

Roof Shapes

IG intersecting gable

Roof Materials

63 asphalt

Roof Features

Foundation Materials

40 stone

Porches

WA wrap-around

Plan LS L-shape

Description of Environment and Outbuildings

Located in a residential neighborhood featuring houses of various styles and construction dates.

Prepared by Millstein/Becker Organization

Architectural & Art Historical Research

Date May '95

Page No. 2

Reference No. Historic Name County Address

037 Cass 400 W. Mechanic

T: History and Significance

The first occupant of this building was, more than likely, the M. E. Church. A footprint of this home with the name "M. E. Church" does appear in the 1902 Sanborn Insurance Map of Harrisonville. Visually, it appears that this building was constructed c. 1890-1899. It remains in excellent condition and has retained much of its historic integrity.

2X: Further Description

The main elevation faces south. Additional features include a canted entrance; half-width, wrap-around porch with wooden columns on paneled plinths, pedimented entrance; carved brackets and wooden railing; one/one, double-hung sash fenestration with wooden surrounds (often paired); decorative shingle in gable end. It appear that the original one-story structure was later modified to its present form.

2Z: Sources of Information

Interview with Irene Webster, 26 May 1995. Sanborn Insurance Map of Harrisonville, 1902.



Carried Land

MISSOURI HISTORIC PROPERTY INVENTORY FORM

Reference No. Roll/Frame O-9

Historic Name

Other Names
Pace, Carmen; house

County 037 Cass Address 401 W. Mechanic City/Quad Harrisonville

Ownership

Area(s) of Significance/Context(s)

private

architecture

Significant Person(s)

Significant Event Date(s)

Architect/Builder/Designer/Engineer

Architectural Style

Vernacular Type

80 other

20 Crossplan

Construction Date

Alteration Date(s)

c. 1895-1900

0000

Owner's Name & Address (if different)

Historic Function

Historic Subfunction

01A single dwelling

Resource Type

No. of Stories

building

01 domestic

1

Structural Systems

PR platform frame

Exterior Wall Materials 92 vinyl

Other Materials

Ancillary Structures

02y.

20 wood; 51 iron

Roof Shapes

Roof Materials

Roof Features

GB gable

63 asphalt

Foundation Materials

Porches

Plan

40 stone

WA wrap around

CR cross-plan

Description of Environment and Outbuildings

Located in a residential neighborhood featuring houses of various styles and construction dates.

Prepared by

Organization

Date

Millstein/Becker

Architectural & Art Historical Research

Jan '95

Page No. 2

Reference No. Historic Name County Address

037 401 W. Mechanic

T: History and Significance

Visually, it appears that this Crossplan type residence was constructed c. 1895-1900. Porch alterations have reduced the integrity of this residence.

2X: Further Description

The main facade faces north. Additional features include: semi-hexagonal bay; wrap around porch with non-original iron supports; non-original 6/4 light windows in bay; 1/1 light, double-hung sash windows with entablature surround - secondary facade; non-original rear addition.

2Z: Sources of Information



Reference No. Roll/Frame O-10

LE PENSON LA TONING

Historic Name

Other Names

County 037 Cass Address 403 W. Mechanic City/Quad Harrisonville

Ownership private

Area(s) of Significance/Context(s)

architecture

Significant Person(s)

Significant Event Date(s)

Architect/Builder/Designer/Engineer

Architectural Style

Vernacular Type 18 Open Gable

80 other

16 Open Gable

Construction Date

Alteration Date(s)

c. 1900

0000

Owner's Name & Address (if different)

Historic Function

Historic Subfunction

01A single dwelling

Ancillary Structures

Resource Type

No. of Stories

building

01 domestic

1

Structural Systems

Foundation Materials

Exterior Wall Materials

Other Materials

PR platform frame

21 clapboard

20 wood

Plan

Roof Shapes

Roof Materials

25 shake shingle

Roof Features

GB gable

65 concrete

Porches

R1 recessed first story

RC rectangle

Description of Environment and Outbuildings

Located in a residential neighborhood featuring houses of various styles and construction dates. Gable roof garage to the rear. Ornate wrought iron fence runs along the front of the property.

Prepared by

Organization

Date

Millstein/Becker

Architectural & Art Historical Research

Jan '95

Page No. 2

Reference No. Historic Name County Address

037 403 W. Mechanic

T: History and Significance

Substantial alterations to the main facade have reduced the integrity of this residence and has made it difficult to date. It appears that it was constructed c. 1900. A former occupant was Lee marquette, a manager for the lumber yard. This building appears in the 1902 Sanborn map.

2X: Further Description

The main facade faces north. Additional features include: 6/6 light, sash-type windows; shed porch roof; decorative brackets; knee brace.

2Z: Sources of Information

Irene Webster, Cass County Historical Society.



LE RECYCL PAR

MISSOURI HISTORIC PROPERTY INVENTORY FORM

Reference No. Roll/Frame O-11

Historic Name Other Names

Warren, Terry; house

Address County 405 W. Mechanic 037 Cass

City/Quad Harrisonville

Area(s) of Significance/Context(s) Ownership

architecture private

Significant Person(s) Significant Event Date(s)

Architect/Builder/Designer/Engineer

Vernacular Type **Architectural Style** 80 other 21 Composite

Construction Date Alteration Date(s)

c.1895-1900 0000

Owner's Name & Address (if different)

Historic Function Historic Subfunction **Ancillary Structures**

01 domestic 01A single dwelling

No. of Stories **Resource Type**

1 1/2 building

Other Materials Structural Systems **Exterior Wall Materials**

21 clapboard 20 wood PR platform frame

Roof Materials **Roof Features** Roof Shapes

CM complex 63 asphalt

Foundation Materials **Porches** Plan IR irregualr 40 stone; 65 concrete St stoop; RS rear

Description of Environment and Outbuildings

Located in a residential neighborhood featuring houses of various styles and construction dates.

Prepared by Organization Date Ian '95

Architectural & Art Historical Research Millstein/Becker

Page No. 2

Reference No. Historic Name County Address 037 405 W. Mechanic

T: History and Significance

This residence was built by Mr. Brilles in c.1895-1900. A former occupant of this residence was Orion J. L. Brookhart. Originally, this residence had a turret and a full width porch.

2X: Further Description

The main facade faces north. Additional features include: 1/1 light, double-hung, sash windows with entablature surround; flat roof stoop; Doric square columns support wide entablature; paired windows, gable end; two-story bay-secondary facade; rear porch.

2Z: Sources of Information

Irene Webster, Cass County Historical Society.



Reference No. Roll/Frame N 3-4

Historic Name

Other Names

City/Quad County Address 410 W. Mechanic Street Harrisonville 037 Cass

Area(s) of Significance/Context(s) Ownership

architecture private

Significant Person(s) Significant Event Date(s)

Architect/Builder/Designer/Engineer

Vernacular Type Architectural Style 80 other 21 Composite

Construction Date Alteration Date(s) c. 1902-1905 0000

Owner's Name & Address (if different)

Historic Subfunction **Historic Function Ancillary Structures**

01A single dwelling 01 domestic

No. of Stories Resource Type

building 1 1/2

Exterior Wall Materials Other Materials Structural Systems

PR platform frame 92 vinyl 20 wood

Roof Materials Roof Features Roof Shapes 63 asphalt DR dormers CM complex

Foundation Materials **Porches** Plan

WA wrap-around IR irregular 40 stone

Description of Environment and Outbuildings

Located in a residential neighborhood featuring houses of various styles and construction dates.

Organization Date Prepared by Millstein/Becker Architectural & Art Historical Research May '95

Page No. 2

Continuation Sheet

Reference No.

Historic Name

County 037 Cass Address 410 W. Mechanic

T: History and Significance

An early occupant of this home was Lee Hurtzler who owned a general store. Visually, it appears that this home was constructed c. 1902-1905. While it does appear on the 1909 Sanborn Map, it is not illustrated in the 1902 edition. Despite the addition of siding, it retains a high degree of its historic integrity.

2X: Further Description

The main elevation faces south. Additional features include an off-centered entrance; half-width, semi-hipped roof wrap-around porch with Classically-inspired columns; one/one, double-hung sash fenestration with wooden surrounds; multiple pediment dormers; semi-hexagonal bay at main and east facades.

2Z: Sources of Information Interview with Irene Webster, 26 May 1995. Sanborn Insurance Map, 1902, 1909.





CSASCOS - COZ

MISSOURI HISTORIC PROPERTY INVENTORY FORM

Reference No. Roll/Frame M13

Historic Name
Glenn, Allen Judge; house

Other Names
Hunt, Gary; house

CountyAddressClty/Quad037 Cass500 W. Mechanic StreetHarrisonville

Ownership Area(s) of Significance/Context(s)

private 030 architecture

Significant Person(s) Significant Event Date(s)

Architect/Builder/Designer/Engineer

Architectural Style Vernacular Type

45 Queen Anne

Construction Date Alteration Date(s)

c. 1888-1894

Owner's Name & Address (if different)

Historic Function Historic Subfunction Ancillary Structures

01 domestic 01A single dwelling 1

Resource Type No. of Storles

building

Structural Systems Exterior Wall Materials Other Materials

PR platform frame 21 clapboard;25 shingle 20 wood

Roof Shapes Roof Materials Roof Features

CM complex 63 asphalt

Foundation Materials Porches Plan

40 stone WA wrap-around IR irregular

Description of Environment and Outbuildings

Located in a residential reighborhood featuring houses of various styles and construction dates. A two-bay garage/studio is located to the rear of the main house.

Prepared by Organization Date

Millstein/Becker Architectural & Art Historical Research May '95

Page No. 2

Reference No. Historic Name County Address

Glenn; Allen; house 037 Cass 500 W. Mechanic Street

T: History and Significance

The original occupant appears to have been Judge Allen Glenn. Visually, it appears that this home was constructed c. 1888-1894. It retains a high degree of its historic integrity.

2X: Further Description

The main elevation faces south. Additional features include two off-centered entrances; wrap-around porch with spindlework supports and railing; one/one, double-hung sash fenestration with wooden surrounds and transoms; art glass; non-original rear porch.

2Z: Sources of Information
Interview with Irene Webster 26 May 1995.
Atlas of Harrisonville, 1895.



LSASCOZ - OTZ

MISSOURI HISTORIC PROPERTY INVENTORY FORM

Reference No. Roll/Frame O-12

Historic Name Other Names

Briles, Belva; house

City/Quad County **Address** 501 W. Mechanic Harrisonville 037 Cass

Ownership Area(s) of Significance/Context(s)

architecture private

Significant Person(s) Significant Event Date(s)

Architect/Builder/Designer/Engineer

Vernacular Type **Architectural Style**

80 other 07 Gabled Ell

Construction Date Aiteration Date(s)

0000 c. 1895-1900

Owner's Name & Address (if different)

Historic Subfunction **Anciliary Structures Historic Function**

01A single dwelling 01 domestic

No. of Stories Resource Type

building

Structural Systems **Exterior Wali Materials** Other Materials

PR platform frame 21 clapboard

Roof Shapes Roof Materials Roof Features

IG intersecting gable 63 asphalt

Porches Pian Foundation Materials

IR irregular 40 stone: 65 concrete OT other bay

Description of Environment and Outbuildings

Located in a residential neighborhood featuring houses of various styles and construction dates. Gable roof outbuilding to the rear.

Prepared by Organization Date Jan '95

Millstein/Becker Architectural & Art Historical Research

Page No. 2

Reference No.

Historic Name

County 037

Address 501 W. Mechanic

T: History and Significance

Visually, it appears that this residence was constructed c. 1895-1900. This building appears in the 1902 Sanborn map. Although there have been additions, much of the integrity has been retained.

2X: Further Description

The main facade faces north. Additional features include: 1/1 light; sash-type windows; shed roof porch with fretwork; non-original side and rear additions to the rear; dual entrances(single light) covered with multi-light storm doors.

2Z: Sources of Information



Reference No. Roll/Frame M11

Historic Name

Other Names

County 037 Cass **Address**

502 W. Mechanic Street

City/Quad Harrisonville

Ownership

private

Area(s) of Significance/Context(s)

Significant Person(s) Significant Event Date(s)

Architect/Builder/Designer/Engineer

Architectural Style

80 other

Vernacular Type

07 Gabled Ell

Construction Date

c. 1890-1894

Alteration Date(s)

0000

Owner's Name & Address (if different)

Historic Function

01 domestic

Historic Subfunction

Ancillary Structures 01A single dwelling

Resource Type

building

No. of Stories

Structural Systems

PR platform frame

Exterior Wall Materials

64 asbestos

Other Materials

20 wood

Roof Shapes

IG intersecting gable

Roof Materials

63 asphalt

Roof Features

Foundation Materials

65 concrete

Porches

OH one-half

Plan LS L-shape

Description of Environment and Outbuildings

Located in a residential neighborhood featuring houses of various styles and construction dates.

Prepared by

Organization

Date

Millstein/Becker

Architectural & Art Historical Research

May '95

Page No. 2

Reference No. Historic Name County Address 037 Cass 502 W. Mechanic

T: History and Significance

Visually, it is difficult to date this home because of some modifications to the exterior. A footprint of this house does appear in the 1895 Atlas of Harrisonville, so it is possible that it was constructed c. 1890-1894. It retains some of its historic integrity despite several modifications.

2X: Further Description

The main elevation faces south. Additional features include an obscured entrance; half-width recessed porch with turned supports and non-original railing; one/one, double-hung sash fenestration with wooden surrounds; basement entrance addition to east elevation.

2Z: Sources of Information Interview with Irene Webster, 26 May 1995. Atlas of Harrisonville, 1895.





Reference No. Roll/Frame O-13

22112 -075

Historic Name Other Names

Duncan, Tom; house

County Address 503 W. Mechanic

City/Quad Harrisonville

Ownership Area(s) of Significance/Context(s)

private architecture

Significant Person(s) Significant Event Date(s)

Architect/Builder/Designer/Engineer

Architectural Style
80 other
Vernacular Type
18 Open Gable

Construction Date Alteration Date(s)

c. 1915-1920 0000

Owner's Name & Address (if different)

Historic Function Historic Subfunction Anciliary Structures

01 domestic 01A single dwelling 1

Resource Type No. of Stories

building

iding

Structural Systems Exterior Wall Materials Other Materials

PR platform frame 21 clapboard 51 iron

Roof Shapes Roof Materials Roof Features

GB gable 63 asphalt

Foundation Materials Porches Pian

40 stone TQ three-quarters RC rectangle

Description of Environment and Outbuildings

Located in a residential neighborhood featuring houses of various styles and construction dates. One-bay gable roof garage to the rear.

Prepared by Organization Date

Millstein/Becker Architectural & Art Historical Research Jan'95

Page No. 2

Reference No. Historic Name County Address

037 503 W. Mechanic

T: History and Significance

Visually, it appears that this Open gable type residence was constructed c. 1915-1920. Porch alterations have reduced the integrity of the residence.

2X: Further Description

The main facade faces north. Additional features include: pressed stone basement; three vertical light over one and 1/1 lights with entablature surrounds; non-original wrought iron porch supports and balustrade; gable roof porch; exposed roof rafters; knee braces; non-original modern door with three stepped lights.

2Z: Sources of Information



Reference No. Roll/Frame M 10

121-112-016

Historic Name

Other Names Larsen, Agatha; house

County

Address

City/Quad

037 Cass

504 W. Mechanic Street

Harrisonville

Ownership

private

Area(s) of Significance/Context(s)

Significant Person(s)

Significant Event Date(s)

Architect/Builder/Designer/Engineer

Architectural Style

80 other

Vernacular Type

07 Gabled Ell

Construction Date

c. 1890-1894

Alteration Date(s)

0000

Owner's Name & Address (if different)

Historic Function

01 domestic

Historic Subfunction 01A single dwelling

Ancillary Structures

Resource Type

building

No. of Stories

Structural Systems

PR platform frame

Exterior Wall Materials

55 aluminum

Other Materials

20 wood

Roof Shapes

IG intersecting gable

Roof Materials

63 asphalt

Roof Features

Foundation Materials

40 stone

Porches OH one-half Plan LS L-shape

Description of Environment and Outbuildings

Located in a residential neighborhood featuring houses of various styles and construction dates.

Prepared by

Organization

Date

Millstein/Becker

Architectural & Art Historical Research

May '95

Page No. 2

Reference No. Historic Name County Address

037 Cass 504 W. Mechanic

T: History and Significance

Visually, it appears that this home was constructed c. 1890-1894. It retains a much of its historic integrity despite porch modifications and the addition of siding.

2X: Further Description

The main elevation faces south. Additional features include an off-centered entrance; one-half width shed roof porch with non-original frieze and porch supports; one/one, double-hung sash fenestration with wooden surrounds; non-original wooden shutters.

2Z: Sources of InformationInterview with Irene Webster, 26 May 1995.
Atlas of Harrisonville, 1895.



Reference No. Roll/Frame O-14

me promise in the

Historic Name

Other Names
Koehler, David; house

County 037 Cass Address 507 W. Mechanic

City/Quad Harrisonville

Ownership

Area(s) of Significance/Context(s)

private

architecture

Significant Person(s)

Significant Event Date(s)

Architect/Builder/Designer/Engineer

Architectural Style

Vernacular Type

44 Eastlake

21 Composite

Construction Date

Alteration Date(s)

c. 1888-1895

0000

Owner's Name & Address (If different)

Historic Function

Historic Subfunction

Ancillary Structures

01 domestic

01A single dwelling

Resource Type

No. of Stories

building

2

Structural Systems

Exterior Wall Materials

Other Materials

PR platform frame

21 clapboard

20 wood

Roof Shapes

Roof Materials

Roof Features

IG intersecting gable

63 asphalt

Foundation Materials 40 stone

Porches
WA wrap-around

Plan IR irregular

Description of Environment and Outbuildings

Located in a residential neighborhood featuring houses of various styles and construction dates. A gable roof garage to the rear.

Prepared by

Organization

Date

Millstein/Becker

Architectural & Art Historical Research

Ian '95

Page No. 2

Reference No. Historic Name County Address

037 507 W. Mechanic

T: History and Significance

Visually, it appears that this Composite type residence with minimal Eastlake decoration was constructed c. 1888-1895. A former occupant of this residence was the Boardman family. Although some alterations have occurred, this residence has maintained much of its integrity.

2X: Further Description

The main facade faces north. Additional features include: wrap around semi-hip roof porch with spindle fretwork; turned porch posts; 1/1 light, double-hung, sash windows with entablature surround; non-original rear addition; incised truss work; Queen Anne window, first story; semi-hexagonal bay with semi hip roof-secondary facade.

2Z: Sources of Information

Irene Webster, Cass County Historical Society.



011-02 600

MISSOURI HISTORIC PROPERTY INVENTORY FORM

Reference No. Roll/Frame O-20

Historic Name Other Names

Dodson, Jacquelin & Hardy, Charles; house

CountyAddressCity/Quad037 Cass603 W. MechanicHarrisonville

Ownership Area(s) of Significance/Context(s)

private architecture

Significant Person(s) Significant Event Date(s)

Architect/Builder/Designer/Engineer

Architectural Style
80 other
Vernacular Type
18 Open Gable

Construction Date Alteration Date(s)

c. 1915-1920 0000

Owner's Name & Address (if different)

Historic Function Historic Subfunction Ancillary Structures

01 domestic 01A single dwelling

Resource Type No. of Stories

building

Structural Systems Exterior Wall Materials Other Materials

PR platform frame 61 stucco 51 iron

Roof Shapes Roof Materials Roof Features

GB gable 63 asphalt

Foundation Materials Porches Plan

40 stone; 65 concrete TQ three quarter; DK deck RC rectangle

Description of Environment and Outbuildings

Located in a residential neighborhood featuring houses of various styles and construction dates. One-bay, gable roof garage.

Prepared by Organization Date
Millstein/Becker Architectural & Art Historical Research Jan'95

Page No. 2

Reference No. Historic Name County Address

037 603 W. Mechanic

T: History and Significance

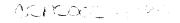
Visually, it appears that this Open Gable type residence was constructed c. 1915-1920. Porch alterations have reduced the integrity of this residence.

2X: Further Description

The main facade faces north. Additional features include: three vertical lights over one; with entablature surrounds; semi-hip roof porch with non-original wrought iron posts; multi-light storm door covers entrance.

2Z: Sources of information





Reference No. Roll/Frame P28

Historic Name

Other Names Tripod, James; house

County 037 Cass **Address** 604 W. Mechanic Street

City/Quad Harrisonville

Ownership

private

Area(s) of Significance/Context(s)

Significant Person(s) Significant Event Date(s)

Architect/Builder/Designer/Engineer

Architectural Style 51 Colonial Revival

Vernacular Type

Construction Date

Alteration Date(s)

c. 1922-1925

0000

Owner's Name & Address (if different)

Historic Function

Historic Subfunction 01A single dwelling

Ancillary Structures

01 domestic

No. of Stories

Resource Type building

Structural Systems

Exterior Wall Materials

Other Materials

92 vinyl

20 wood

Roof Shapes

PR platform frame

Roof Materials

Roof Features

GB gable

63 asphalt

Foundation Materials

Porches

Plan

65 concrete

ST stoop

RC rectangle

Description of Environment and Outbuildings

Located in a residential neighborhood featuring houses of various styles and construction dates.

Prepared by Millstein/Becker Organization

Date May '95

Architectural & Art Historical Research

Page No. 2

Reference No.

Historic Name

County 037 Cass Address 604 W. Mechanic

T: History and Significance

A former resident of this home was clement Lynch, a city clerk. Visually, it appears that this home was constructed c. 1922-1925. It has retained much of its historic integrity.

2X: Further Description

The main elevation faces south. Additional features include a centered entrance with starburst pediment surround and wooden pilasters; one/one, double-hung sash fenestration with wooden surrounds and shutters; addition to west facade; stone retaining wall. Close rake.

2Z: Sources of Information Interview with Irene Webster, 26 May 1995.



Reference No. Roll/Frame O-19

Historic Name Other Names

duplex

Address City/Quad County Harrisonville 605 W. Mechanic 037 Cass

Area(s) of Significance/Context(s) Ownership

architecture private

Significant Event Date(s) Significant Person(s)

Architect/Builder/Designer/Engineer

Architectural Style Vernacular Type

80 other 51 duplex

Construction Date Alteration Date(s)

0000 c. 1920-1930

Owner's Name & Address (if different)

Historic Subfunction **Ancillary Structures Historic Function**

01A single dwelling 01 domestic

No. of Stories Resource Type

building

Structural Systems **Exterior Wall Materials** Other Materials

22 shingle PR platform frame

Roof Materials Roof Features Roof Shapes

DR dormer 63 asphalt GB gable

Porches Plan Foundation Materials

RC rectangle 40 stone ST stoop

Description of Environment and Outbuildings

Located in a residential neighborhood featuring houses of various styles and construction dates.

Organization Date Prepared by Jan '95

Millstein/Becker Architectural & Art Historical Research

Page No. 2

Continuation Sheet

Reference No.

Historic Name

County

Address

037

605 W. Mechanic

T: History and Significance

This building was originally constructed by the Thomas family as apartments. It appears that the building was constructed c. 1920-1930.

2X: Further Description

The main facade faces north. Additional features include: through the cornice shed dormer; 1/1 light, sash windows with surrounds; pedimented stoop with non-original aluminum awning; large fixed picture windows flank entrance;

2Z: Sources of Information



USASCOZ -CCH

MISSOURI HISTORIC PROPERTY INVENTORY FORM

Reference No. Roll/Frame O-22

Historic Name Other Names

Rogers. Matthew; house

CountyAddressCity/Quad037 Cass607 W. MechanicHarrisonville

Ownership Area(s) of Significance/Context(s)

private architecture

Significant Person(s) Significant Event Date(s)

Architect/Builder/Designer/Engineer

Architectural Style Vernacular Type

80 other 49 undetermined vernacular

Construction Date Alteration Date(s)

c. 1920-1930 0000

Owner's Name & Address (if different)

Historic Function Historic Subfunction Ancillary Structures

01 domestic 01A single dwelling

Resource Type No. of Stories

building

Structural Systems Exterior Wall Materials Other Materials

PR platform frame 56 aluminum 20 wood

Roof Shapes Roof Materials Roof Features

IG intersecting gable 63 asphalt

Foundation Materials Porches Pian
65 concrete OH one half IR irregular

Description of Environment and Outbuildings

Located in a residential neighborhood featuring houses of various styles and construction dates.

Prepared by Organization Date

Millstein/Becker Architectural & Art Historical Research Jan'95

Page No. 2

Reference No. Historic Name County Address 607 W. Mechanic

T: History and Significance

Visually, it appears that this residence was constructed c. 1920-1930. The porch alteration has reduced the original integrity of the house. A former occupant of this residence was the DeLozier family who resided in the house in the 1940s.

2X: Further Description

The main facade faces north. Additional features include: shed roof screened porch; 6/1 light, double-hung, sash windows; tripartite windows-front gable; non-original rear additions.

2Z: Sources of Information

Irene Webster, Cass County Historical Society.



Reference No. Roll/Frame O-23

Historic Name

Other Names
Webb, Tina; house

County

Address

City/Quad

037 Cass

609 W. Mechanic

Harrisonville

Ownership

Area(s) of Significance/Context(s)

private

architecture

Significant Person(s)

Significant Event Date(s)

Architect/Builder/Designer/Engineer

Architectural Style

80 other

Vernacular Type 18 Open Gable

Construction Date

Alteration Date(s)

c. 1915-1920

0000

Owner's Name & Address (if different)

Historic Function

01 domestic

Historic Subfunction

01A single dwelling

Resource Type

building

No. of Stories

1

Structural Systems

PR platform frame

Exterior Wall Materials

61 stucco

20 wood; 40 stone

n piationii iranie

Foundation Materials

Roof Materials

Roof Features

Other Materials

Ancillary Structures

Roof Shapes

GB gable

40 stone

63 asphalt

ait

Pian

Porches
TQ three quarters

RC rectangle

Description of Environment and Outbuildings

Located in a residential neighborhood featuring houses of various styles and construction dates.

Prepared by Millstein/Becker

Organization

Architectural & Art Historical Research

Date Jan'95

Page No. 2

Reference No. Historic Name County Address 037 609 W. Mechanic

T: History and Significance

Visually, it appears that this residence was constructed c. 1915-1920. A former occupant was Bud Cox, a former marshall in Harrisonville.

2X: Further Description

The main facade faces north. Additional features include: three vertical lights over one with entablature surround; three quarter porch with semi-hip roof; wood piers resting on pressed stone base support porch roof; non-original balustrade; exposed pressed brick basement; rear porch.

2Z: Sources of Information

Irene Webster, Cass County Historical Society.



Reference No. Roll/Frame O-24

Historic Name Other Names

Harris, Donna; house

City/Quad **Address** County 701 W. Mechanic Harrisonville 037 Cass

Area(s) of Significance/Context(s) Ownership

architecture private

Significant Event Date(s) Significant Person(s)

Architect/Builder/Designer/Engineer

Architectural Style Vernacular Type 80 other 11 Pyramid Square

Alteration Date(s) **Construction Date**

c. 1895-1905 0000

Owner's Name & Address (if different)

Historic Subfunction Historic Function **Ancillary Structures**

01A single dwelling 01 domestic

No. of Stories Resource Type

building

Structural Systems **Exterior Wali Materials** Other Materials

PR platform frame 64 asbestos 20 wood

Roof Materials **Roof Features Roof Shapes**

HP hipped 63 asphalt

Foundation Materials **Porches** Pian 40 stone CB central bay SQ square

Description of Environment and Outbuildings

Located in a residential neighborhood featuring houses of various styles and construction dates.

Prepared by Organization Date Jan '95

Millstein/Becker Architectural & Art Historical Research

Page No. 2

Reference No. Historic Name County Address 701 W. Mechanic

T: History and Significance

Visually, it appears that this Pyramid Square residence was constructed c. 1895-1900. Porch and rear alterations have reduced the integrity of this residence.

2X: Further Description

The main facade faces north. Additional features include: 1/1 light, double-hung sash windows with entablature surrounds; non-original flat roof porch; multi-panel door with single light; two vertical light over two-secondary facade.

2Z: Sources of information



CEALCOE GAH

MISSOURI HISTORIC PROPERTY INVENTORY FORM

Reference No. Roll/Frame O-25

Historic Name Other Names

CountyAddressClty/Quad037 Cass703 W. MechanicHarrisonville

Ownership Area(s) of Significance/Context(s)

private architecture

Significant Person(s) Significant Event Date(s)

Architect/Builder/Designer/Engineer

Architectural Style Vernacular Type

80 other 09 I-house

Construction Date Alteration Date(s)

c. 1870-1880 0000

Owner's Name & Address (if different)

Historic Function Historic Subfunction Ancillary Structures

01 domestic 01A single dwelling

Resource Type No. of Stories

building

Structural Systems Exterior Wall Materials Other Materials

PR platform frame 56 aluminum 20 wood

Roof Shapes Roof Materials Roof Features

GB gable 63 asphalt

Foundation Materials Porches Plan
40 stone CB central bay TS T-shape

Description of Environment and Outbuildings

Located in a residential reighborhood featuring houses of various styles and construction dates.

Prepared by Organization Date

Millstein/Becker Architectural & Art Historical Research Jan'95

Page No. 2

Reference No. Historic Name County Address

037 703 W. Mechanic

T: History and Significance

This residence has been substantially altered from its original design, which appears to be that of an I-house. The residence was possibly built c. 1870-1880. Porch alterations and aluminum siding have reduce the integrity of this residence.

2X: Further Description

The main facade faces north. Additional features include: 1/1 light, double hung sash windows; non-original shutters; peclimented two-story central bay porch; non-original rear addition; exposed stone basement; vertical board in pediment with scallop design below.

2Z: Sources of Information



Reference No. Roll/Frame O-26

Historic Name

Other Names

County 037 Cass

Address 705 W. Mechanic City/Quad Harrisonville

Ownership

private

Area(s) of Significance/Context(s)

architecture

Significant Person(s)

Significant Event Date(s)

Architect/Builder/Designer/Engineer

Architectural Style

80 other

Vernacular Type

07 Gabled Ell

Construction Date

c.1910

Alteration Date(s)

0000

Owner's Name & Address (if different)

Historic Function

01 domestic

Historic Subfunction

01A single dwelling

Resource Type

building

No. of Stories

Structural Systems

PR platform frame

Exterior Wali Materials

64 asbestos

Other Materials

Ancillary Structures

20 wood; 51 iron

Roof Shapes

IG intersecting gable

Roof Materials

63 asphalt

Roof Features

Foundation Materials

40 stone

Porches OH one-half Plan IR irregular

Description of Environment and Outbuildings

Located in a residential neighborhood featuring houses of various styles and construction dates.

Prepared by Millstein/Becker Organization

Date Jan '95

Architectural & Art Historical Research

Page No. 2

Reference No. Historic Name County Address 705 W. Mechanic

T: History and Significance

Visually, it appears that this Gabled-ell residence was constructed c. 1910. Carl E. Francie was a former occupant of this residence. Alterations have reduced the integrity of this residence.

2X: Further Description

The main facade faces north. Additional features include: non-original tripartite windows-gable end; shed roof porch; non-original wrought iron post support porch roof; non-original one-bay, flat roof, attached garage.

2Z: Sources of Information

Irene Webster, Cass County Historical Society.



asassas. - 0907

MISSOURI HISTORIC PROPERTY INVENTORY FORM

Reference No. Roll/Frame M 9

Historic Name Other Names

Winchel, E.; house

County **Address** City/Quad 037 Cass 706 W. Mechanic Street Harrisonville

Ownership

Area(s) of Significance/Context(s)

private

Significant Person(s) Significant Event Date(s)

Architect/Builder/Designer/Engineer

Architectural Style Vernacular Type

80 other 22 bungalow

Construction Date Alteration Date(s)

c. 1915-1919 0000

Owner's Name & Address (if different)

Historic Function Historic Subfunction **Ancillary Structures**

01 domestic 01A single dwelling

Resource Type No. of Stories

building

Exterior Wall Materials Other Materials Structural Systems

PR platform frame 92 vinvl 20 wood

Roof Materials **Roof Shapes Roof Features**

GB gable 63 asphalt

Foundation Materials **Porches** Plan

65 concrete FU full RC rectangle

Description of Environment and Outbuildings

Located in a residential neighborhood featuring houses of various styles and construction dates. Detached garage to rear.

Organization Prepared by Date Millstein/Becker Architectural & Art Historical Research May '95

Page No. 2

Reference No. Historic Name County Address

037 Cass 706 W. Mechanic

T: History and Significance

Visually, it appears that this home was constructed c. 1915-1919. It retains a high degree of its historic integrity despite the addition of vinyl siding.

2X: Further Description

The main elevation faces south. Additional features include an off-centered entrance; full-width, recessed porch with battered wooden columns on pressed stone plinths and a non-original solid wood railing; one/one, double-hung sash fenestration with entablature surrounds; prominent wooden knee-bracing. Chain-link fence at boundary.

2Z: Sources of Information

Interview with Irene Webster, 26 May 1995.



Q-142002 - C91

MISSOURI HISTORIC PROPERTY INVENTORY FORM

Reference No. Roll/Frame M 8

Historic Name

Other Names Proctor, James: house

County 037 Cass

Address 800 W. Mechanic Street City/Quad Harrisonville

Ownership

private

Area(s) of Significance/Context(s)

Significant Person(s) Significant Event Date(s)

Architect/Builder/Designer/Engineer

Architectural Style 80 other

Vernacular Type 49 undetermined

Construction Date

Alteration Date(s)

c. 1890-1894

0000

Owner's Name & Address (If different)

Historic Function

Historic Subfunction 01A single dwelling

Ancillary Structures

01 domestic

No. of Stories

Resource Type building

1 1/2

Structural Systems

Exterior Wall Materials

Other Materials

PR platform frame

99 other

20 wood

Roof Shapes

Roof Materials

Roof Features DR dormer

GB gable

63 asphalt

Foundation Materials

Porches

Plan

40 stone

FU full

RC rectangle

Description of Environment and Outbuildings

Located in a residential reighborhood featuring houses of various styles and construction dates.

Prepared by

Organization

Date

Millstein/Becker Architectural & Art Historical Research May '95

Page No. 2

Reference No.

Historic Name

County 037 Cass Address 800 W. Mechanic

T: History and Significance

Early occupants of this home were J. H. Nickelson, an attorney and George Coover. visually, it appears that this home was constructed c. 1890-1894. Because of the porch addition, the historic integrity of this home has been reduced.

2X: Further Description

The main elevation faces south. Additional features include a centered entrance; non-original full-width hipped roof porch wi wooden supports, carved brackets and railing; one/one, double-hung, sash windows with entablature surrounds; prominent pediment dormer with ribboned fenestration.

2Z: Sources of Information
Interview with Irene Webster, 26 May 1995.
Atlas of Harrisonville, 1895 and 1912.



12 FCCC02 - C99

MISSOURI HISTORIC PROPERTY INVENTORY FORM

Reference No. Roll/Frame O-27

Historic Name Other Names

McCue, Margorie; house

Address County City/Quad 037 Cass 801 W. Mechanic Harrisonville

Ownership Area(s) of Significance/Context(s)

architecture private

Significant Person(s) Significant Event Date(s)

Architect/Builder/Designer/Engineer

Architectural Style Vernacular Type

70 Modern Movement

Construction Date Alteration Date(s)

c. 1935-40 0000

Owner's Name & Address (if different)

Historic Function Historic Subfunction Ancillary Structures

01A single dwelling 01 domestic

No. of Stories **Resource Type**

building

Exterior Wall Materials Other Materials Structural Systems

PR platform frame 22 shingle 51 iron

Roof Materials **Roof Features Roof Shapes**

CM complex 63 asphalt

Pian Foundation Materials **Porches** R1 recessed first story IR irregular 65 concrete

Description of Environment and Outbuildings

Located in a residential neighborhood featuring houses of various styles and construction dates. One-bay, gable roof garage.

Prepared by **Organization** Date Jan '95

Architectural & Art Historical Research Millstein/Becker

Page No. 2

Reference No.

Historic Name

County 037 Address 801 W. Mechanic

T: History and Significance

Visually, it appears that this Minimal Traditional type residence was constructed c. 1935-1940. This residence retains much of its integrity.

2X: Further Description

The main facade faces north. Additional features include: 6/6 light, double-hung, sash windows with wood surround and shutters; prominent front facing gable; recessed porch with continuous shed roof supported by non-original wrought iron balustrade.

2Z: Sources of Information



1517-002-00g

MISSOURI HISTORIC PROPERTY INVENTORY FORM

Reference No. Roll/Frame M7

Other Names **Historic Name**

Cooley, Ronald; house

Address City/Quad County 037 Cass 802 W. Mechanic Street Harrisonville

Ownership

private

Area(s) of Significance/Context(s)

Significant Person(s) Significant Event Date(s)

Architect/Builder/Designer/Engineer

Architectural Style Vernacular Type 80 other 07 Gabled Ell

Construction Date Alteration Date(s)

c. 1890-1894

Owner's Name & Acidress (if different)

Historic Subfunction **Ancillary Structures** Historic Function

01A single dwelling 01 domestic

Resource Type No. of Stories

building

Other Materials **Exterior Wall Materials** Structural Systems

20 wood PR platform frame 64 asbestos

Roof Shapes Roof Materials **Roof Features**

IG intersecting gable 63 asphalt

Porches Plan Foundation Materials

OH one-half LS L-shape 40 stone

Description of Environment and Outbuildings

Located in a residential neighborhood featuring houses of various styles and construction dates.

Organization Date Prepared by May '95

Millstein/Becker Architectural & Art Historical Research

Page No. 2

Continuation Sheet

Reference No.

Historic Name County Address

037 Cass 802 W. Mechanic

T: History and Significance

An early occupant of this home was Matilda Holloway (1912). Visually, it appears that this home was constructed c. 1890-1894. Much of the historic integrity of this home has been retained despite the addition of asbestos siding.

2X: Further Description

The main elevation faces south. Additional features include two off-centered entrances; a half-width semi-hipped porch with turned supports; double-hung, sash fenestration with entablature surrounds; non-original wooden shutters; addition to rear; fretwork in gable ends.

2Z: Sources of Information Interview with Irene Webster, 26 May 1995. Atlas of Harrisonville, 1895, 1912.



12 R2006-100

MISSOURI HISTORIC PROPERTY INVENTORY FORM

Reference No. Roll/Frame 0-28

Historic Name

Other Names

Mickelberry, James :house

County 037 Cass Address

803 W. Mechanic

City/Quad Harrisonville

Ownership

Area(s) of Significance/Context(s)

private

architecture

Significant Person(s)

Significant Event Date(s)

Architect/Builder/Designer/Engineer

Architectural Style

Vernacular Type

80 other

09 I-house

Construction Date

Alteration Date(s)

c. 1870-1875

0000

Owner's Name & Address (if different)

Historic Function

Historic Subfunction

01 domestic

01A single dwelling

Anciliary Structures

Resource Type

No. of Stories

building

Structural Systems

Exterior Wall Materials

Other Materials

PR platform frame

21 clapboard; 22 shingle

20 wood

Roof Shapes

Roof Materials

Roof Features

GB gable

63 asphalt

Foundation Materials

Porches

Plan

40 stone

CB central bay; SI side

TS T-shape

Description of Environment and Outbuildings

Located in a residential neighborhood featuring houses of various styles and construction dates. Three-bay garage to rear.

Prepared by

Organization

Date

Millstein/Becker

Architectural & Art Historical Research

Jan '95

Page No. 2

Reference No. Historic Name County Address

037 803 W. Mechanic

T: History and Significance

Visually, it appears that this I-house was constructed c. 1870-1875. Porch alterations and additions have reduced the integrity of this residence. Originally, this residence had a porch across the front of the main facade.

2X: Further Description

The main facade faces north. Additional features include: 1/1 light, double-hung, sash window with entablature surround; enclosed central bay porch with decorative shingles in gable end; open side porch with semi-hip roof; non-original rear additions; gable features variety of shingles and a single fixed light.

2Z: Sources of Information

Irene Webster, Cass County Historical Society.



254502-101

MISSOURI HISTORIC PROPERTY INVENTORY FORM

Reference No. Roll/Frame M 6

Historic Name

Cannadly, Willard; house

Other Names

County 037 Cass

Address 804 W. Mechanic Street

City/Quad Harrisonville

Ownership

private

Area(s) of Significance/Context(s)

Significant Person(8) Significant Event Date(s)

Architect/Builder/Designer/Engineer

Architectural Style

80 other

Vernacular Type

07 Gabled Ell

Construction Date

c. 1900-1905

Alteration Date(s) 0000

Owner's Name & Address (if different)

Historic Function

01 domestic

Historic Subfunction

Ancillary Structures

01A single dwelling

Resource Type

building

No. of Stories

Structural Systems

PR platform frame

Exterior Wall Materials

21 clapboard; 65 concrete

(pressed stone)

Other Materials

20 wood

Roof Shapes

IG intersecting gable

Roof Materials 63 asphalt

Roof Features

Foundation Materials

40 stone

Porches OH one-half Plan LS L-shape

Description of Environment and Outbuildings

Located in a residential neighborhood featuring houses of various styles and construction dates.

Prepared by Millstein/Becker Organization

Architectural & Art Historical Research

Date May '95

Page No. 2

Reference No. Historic Name County Address

037 Cass 804 W. Mechanic

T: History and Significance

An early occupant of this home was Dora Kimbrell (1912). This residence retains much of its historic integrity.

2X: Further Description

The main elevation faces south. Additional features include an obscured entrance; a half-width hipped roof porch with battered wooden piers on pressed stone plinths and a non-original railing; one/one, double-hung, sash fenestration with entablature surrounds; fretwork in gable ends; non-original wooden shutter.

2Z: Sources of InformationInterview with Irene Webster, 26 May 1995.
Atlas of Harrisonville, 1912.



301-5002H30

MISSOURI HISTORIC PROPERTY INVENTORY FORM

Reference No. Roll/Frame O-29

Historic Name

Other Names

Cass County Farm Bureau

County 037 Cass **Address**

805 W. Mechanic

City/Quad Harrisonville

Ownership

private

Area(s) of Significance/Context(s)

architecture

Significant Person(s)

Significant Event Date(s)

Architect/Builder/Designer/Engineer

Architectural Style

Vernacular Type

Construction Date

Aiteration Date(s)

Owner's Name & Address (if different)

Historic Function

Historic Subfunction

Ancillary Structures

Resource Type

building

No. of Stories

Structural Systems

Exterior Wali Materials

Other Materials

Roof Shapes

Roof Materials

Roof Features

Foundation Materials

Porches

Pian

Description of Environment and Outbuildings

Located in a residential neighborhood featuring houses of various styles and construction dates.

Prepared by

Organization

Date

Millstein/Becker

Architectural & Art Historical Research

Jan'95

Reference No. Historic Name County Address

037 805 W. Mechanic

T: History and Significance

This building was originally built by the Jehovah's Witnesses.

2X: Further Description

2Z: Sources of Information



CEMS002-11-3

MISSOURI HISTORIC PROPERTY INVENTORY FORM

Reference No. Roll/Frame M 5

Historic Name

Other Names Aldridge, Cindy; house

County 037 Cass Address 806 W. Mechanic Street City/Quad Harrisonville

Ownership

Area(s) of Significance/Context(s)

private

architecture

Significant Person(s)

Significant Event Date(s)

Architect/Builder/Designer/Engineer

Architectural Style 44 Eastlake elements

Vernacular Type 21 Composite

Construction Date

Alteration Date(s)

c. 1890-1894

0000

Owner's Name & Address (if different)

Historic Function

Historic Subfunction 01A single dwelling

Ancillary Structures

Resource Type

No. of Stories

1 3/4

building

01 domestic

Exterior Wall Materials

Other Materials

PR platform frame

Structural Systems

21 clapboard

20 wood

Roof Shapes

Roof Materials

Roof Features

IG intersecting gable

63 asphalt

Foundation Materials

Porches

Plan

40 stone

WA wrap-around

IR irregular

Description of Environment and Outbuildings

Located in a residential neighborhood featuring houses of various styles and construction dates.

Prepared by
Millstein / Becker

Organization

Date

Millstein/Becker Architectural & Art Historical Research

May '95

Page No. 2

Reference No. Historic Name County Address 037 Cass 806 W. Mechanic

T: History and Significance

Early occupants of this home was the Laura Arnold (and sisters), who were in the sewing trade (1912). Visually, it appears that this residence was constructed c. 1890-1894. It retains a high degree of its historic integrity.

2X: Further Description

The main elevation faces south. Additional features include an off-centered entrance with prominent entablature surround; one/one, double-hung sash fenestration with entablature surrounds; wrap-around porch with spindlework posts and non-original wooden railing; decorative Eastlake trim in the gable ends; rear addition; non-original chimney enclosure, west facade.

2Z: Sources of Information Interview with Irene Webster, 26 May 1995. Atlas of Harrisonville, 1912.



Reference No. Roll/Frame O-30

Historic Name

CountyAddressClty/Quad037 Cass901 W. MechanicHarrisonville

Other Names

Ownership Area(s) of Significance/Context(s)

private architecture

Significant Person(s) Significant Event Date(s)

Architect/Builder/Designer/Engineer

Architectural Style
80 Other

Vernacular Type
49 Undetermined

Construction Date Alteration Date(s)

c. 1890-1899 0000

Owner's Name & Address (If different)

Historic Function Historic Subfunction Ancillary Structures

01 domestic 01A single dwelling 1

Resource Type No. of Stories

building

Structural Systems Exterior Wall Materials Other Materials

PR platform frame 21 clapboard 20 wood

Roof Shapes Roof Materials Roof Features

CM complex 63 asphalt

Foundation Materials Porches Plan
40 stone WA wrap around LS L-shape

Description of Environment and Outbuildings

Located in a residential neighborhood featuring houses of various styles and construction dates.

Prepared by Organization Date

Millstein/Becker Architectural & Art Historical Research Jan'95

Page No. 2

Reference No. Historic Name County Address

037 901 W. Mechanic

T: History and Significance

Visually, it appears that this residence was constructed c. 1890-1899. This building is presently used as apartments. A former occupant of this building was the Downey family. Porch alterations and rear addition have reduced the integrity of this residence.

2X: Further Description

The main facade faces north. Additional features include: 1/1 light, double-hung, sash windows with entablature surrounds; turned post support semi-hip porch roof; spindlework frieze; non-original rear additions.

2Z: Sources of Information

Irene Webster, Cass County Historical Society.



Reference No. Roll/Frame M 4

Jana Color

Historic Name Willet, V. J.; house Other Names

Dunmire, Del and Debbie; house

County

Address

City/Quad

037 Cass

902 W. Mechanic Street

Harrisonville

Ownership

Area(s) of Significance/Context(s)

private

030 architecture

Significant Person(s)

Significant Event Date(s)

Architect/Builder/Designer/Engineer

Architectural Style

Vernacular Type

80 other

01 American Foursquare

Construction Date

c. 1900-1905

Alteration Date(s)

Owner's Name & Address (if different)

Historic Function

Historic Subfunction

Ancillary Structures

01 domestic

01A single dwelling

Resource Type

PR platform frame

Structural Systems

No. of Stories 2 1/2

building

Exterior Wall Materials

21 clapboard

Other Materials

20 wood

Roof Shapes

Roof Materials

Roof Features

HP hipped

63 asphalt

Plan

Foundation Materials

Porches

RC rectangle

40 stone

WA wrap-around

Description of Environment and Outbuildings

Located on a large lot in a residential neighborhood featuring houses of various styles and construction dates.

Prepared by Millstein/Becker Organization

Architectural & Art Historical Research

Date May '95

Page No. 2

Reference No. Historic Name County Address

Willet, V. J.; house 037 Cass 902 W. Mechanic

T: History and Significance

It appears that this home was built c. 1900-1905 for V. J. Willet. It retains much of its historic integrity. Presently, it is being renovated for future use as a bed and breakfast business.

2X: Further Description

The main elevation faces south. Additional features include a centered entrance with transom; wrap-around shed roof porch with Classically inspired columns and turned wooden railing; one/one, double-hung sash fenestration with entablature surrounds; hipped dormers with double-hung sash windows featuring leaded glass in the upper sash.

2Z: Sources of Information
Interview with Irene Webster, 26 May 1995.
Atlas of Harrisonville, 1912.



CEHROCZ - 100

MISSOURI HISTORIC PROPERTY INVENTORY FORM

Reference No. Roll/Frame O-31

Historic Name Other Names

Skinner, Randy; house

CountyAddressCity/Quad037 Cass903 W. MechanicHarrisonville

Ownership Area(s) of Significance/Context(s)

private architecture

Significant Person(s) Significant Event Date(s)

Architect/Builder/Designer/Engineer

Architectural Style

80 other

Vernacular Type
18 Open Gable

Construction Date Alteration Date(s)

c.1940 0000

Owner's Name & Address (if different)

Historic Function Historic Subfunction Ancillary Structures

01 domestic 01A single dwelling

Resource Type No. of Stories

building

Structural Systems Exterior Wall Materials Other Materials

PR platform frame 21 weatherboard 20 wood

Roof Shapes Roof Materials Roof Features

GB gable 63 asphalt

Foundation Materials Porches Plan

40 stone CB central bay RC rectangle

Description of Environment and Outbuildings

Located in a residential neighborhood featuring houses of various styles and construction dates.

Prepared by Organization Date
Millstein/Becker Architectural & Art Historical Research Jan'95

Page No. 2

Reference No. Historic Name County Address

903 W. Mechanic

T: History and Significance

Visually, it appears that this Open Gable residence was constructed c. 1940. Porch alterations have reduced the integrity of the building.

2X: Further Description

The main facade faces north. additional features include: 1/1 light, double-hung sash windows, central bay pedimented porch; wood piers support porch roof; rear screened porch.

2Z: Sources of Information



1-107

MISSOURI HISTORIC PROPERTY INVENTORY FORM

Reference No. Roll/Frame O-32,33

Historic Name Other Names

apartments

Address City/Quad County 400 Oakland Harrisonville 037 Cass

Area(s) of Significance/Context(s) Ownership

architecture private

Significant Person(s) Significant Event Date(s)

Architect/Builder/Designer/Engineer

Architectural Style Vernacular Type

53 Tudor Revival

Construction Date Alteration Date(s)

c.1933-1940 0000

Owner's Name & Address (if different)

Historic Function Historic Subfunction Ancillary Structures

01A single dwelling 01 domestic

Resource Type No. of Stories

building

Exterior Wall Materials Structural Systems Other Materials PR platform frame 30 brick; 40 stone 61 stucco; 20 wood

Roof Materials Roof Features Roof Shapes

DR dormer 63 asphalt GB gable

Plan **Foundation Materials Porches** 65 concrete ST stoop IR irregular

Description of Environment and Outbuildings

Located in a residential neighborhood featuring houses of various styles and construction dates.

Organization Prepared by Date Jan '95

Millstein/Becker Architectural & Art Historical Research

Page No. 2

Reference No. Historic Name County 037 Address 401 W. Mechanic

T: History and Significance

This building was built by Floyd Atkinson probably soon after he moved to Harrisonville in 1933. The gabled roof detached building to the rear was used as a museum for Mr. Atkinson's collection of farm objects.

2X: Further Description

The main facade faces east. Additional features include: central entrance with stone quoining and brick lintel; multi-light fixed windows flank entrance; remaining fenestration-6/6 light, double-hung sash windows with brick lintels and surrounds; false half-timbering-gable ends; prominent chimney with decorative brick and stucco panel; exposed concrete basement; vertical brick continuous sill coursing, plinth coursing; stoop with wrought iron balustrade and stair railing-secondary facade.

2Z: Sources of Information

Irene Webster, Cass County Historical Society.





Reference No. Roll/Frame O-34

Historic Name Other Names

Address County City/Quad 037 Cass 500 Oakland Harrisonville

Ownership Area(s) of Significance/Context(s)

architecture private

Significant Person(s) Significant Event Date(s)

Architect/Builder/Designer/Engineer

Architectural Style Vernacular Type

65 Bungalow

Construction Date Alteration Date(s)

1920-1925 0000

Owner's Name & Address (If different)

Historic Function Historic Subfunction Ancillary Structures

01A single dwelling 01 domestic

No. of Stories **Resource Type**

1 1/2 building

Structural Systems **Exterior Wall Materials** Other Materials

PR platform frame 30 brick; 21 clapboard 40 stone

Roof Materials Roof Features Roof Shapes

GB gable 63 asphalt

Foundation Materials **Porches** Plan

61 stucco R1 recessed one-story RC rectangle

Description of Environment and Outbuildings

Located in a residential neighborhood featuring houses of various styles and construction dates. One bay, gable roof garage to the rear.

Prepared by Organization Date Jan '95

Millstein/Becker Architectural & Art Historical Research

Page No. 2

Reference No. Historic Name County Address 500 Oakland

T: History and Significance

The residence and 502, 504 and 506 Oakland are nearly identical in design and were probably constructed at the same time, c. 1920-1925. Historically, these houses are known as the "Burney Houses, presumably A.L. Burney, attorney had the houses built.

2X: Further Description

The main facade faces east. Additional features include: full width, recessed porch; brick piers with stone accents support porch roof; closed brick balustrade; 6/1 lights with stone sills, rectangular projecting clapboard bay on secondary facade; gable end is clapboard; rectangular light with brackets-gable end; exterior chimney-secondary facade; exposed rafter tails.

2Z: Sources of Information

Irene Webster, Cass County Historical Society.



Reference No. Roll/Frame N-11, O-35

Historic Name Other Names

Robertson, Jerry; house

CountyAddressClty/Quad037 Cass502 OaklandHarrisonville

Ownership Area(s) of Significance/Context(s)

private architecture

Significant Person(s) Significant Event Date(s)

Architect/Builder/Designer/Engineer

Architectural Style Vernacular Type

65 Bungalow

Construction Date Alteration Date(s)

1920-1925

Owner's Name & Address (if different)

Historic Function Historic Subfunction Ancillary Structures

01 domestic 01A single dwelling 1

Resource Type No. of Stories

building 1 1/2

Structural Systems Exterior Wall Materials Other Materials

PR platform frame 30 brick; 21 clapboard 40 stone

Roof Shapes Roof Materials Roof Features

GB gable 63 asphalt

Foundation Materials Porches Plan

61 stucco R1 recessed one-story RC rectangle

Description of Environment and Outbuildings

Located in a residential neighborhood featuring houses of various styles and construction dates. One bay, gable roof garage to the rear.

Prepared by Organization Date

Millstein/Becker Architectural & Art Historical Research Jan'95

Page No. 2

Reference No.

Historic Name

County 037 Address 502 Oakland

T: History and Significance

The residence and 500, 504 and 506 Oakland are nearly identical in design and were probably constructed at the same time, c. 1920-1925. Historically, these residence are known as the "Burney Houses", presurnably built for A. L. Burney, attorney.

2X: Further Description

The main facade faces east. Additional features include: full width, recessed porch; brick piers with stone accents support porch roof; closed brick balustrade; 6/1 lights with stone sills, rectangular projecting clapboard bay on both secondary facades; gable end is clapboard; rectangular light with brackets-gable end.

2Z: Sources of Information

Irene Webster, Cass County Historical Society.





JEHECOT-110

MISSOURI HISTORIC PROPERTY INVENTORY FORM

Reference No. Roll/Frame N-12,O-36

Historic Name Other Names

Todd, Mike; house

CountyAddressClty/Quad037 Cass504 OaklandHarrisonville

Ownership Area(s) of Significance/Context(s)

private architecture

Significant Person(s) Significant Event Date(s)

Architect/Builder/Designer/Engineer

Architectural Style Vernacular Type

65 Bungalow

Construction Date Alteration Date(s)

1920-1925 0000

Owner's Name & Address (If different)

Historic Function Historic Subfunction Anciliary Structures

01 domestic 01A single dwelling 1

Resource Type No. of Stories

building 1 1/2

Structural Systems Exterior Wall Materials Other Materials

PR platform frame 30 brick; 21 clapboard 40 stone

Roof Shapes Roof Materials Roof Features

GB gable 63 asphalt

Foundation Materials Porches Plan

61 stucco R1 recessed one-story RC rectangle

Description of Environment and Outbuildings

Located in a residential neighborhood featuring houses of various styles and construction dates. One bay, gable roof garage to the rear.

Prepared by Organization Date
Millstein/Becker Architectural & Art Historical Research Jan'95

Page No. 2

Reference No. Historic Name County Address 037 504 Oakland

T: History and Significance

The residence and 500, 502 and 506 Oakland are nearly identical in design and were probably constructed at the same time, c. 1920-1925. Historically, these houses are known as the "Burney Houses", presumably A.L. Burney had them constructed.

2X: Further Description

The main facade faces east. Additional features include: full width, recessed porch; brick piers with stone accents support porch roof; closed brick balustrade; 6/1 lights with stone sills, rectangular projecting clapboard bay on secondary facades; gable end has been altered; rectangular opening in gable end; multi light door with multi-light sidelight-non-original.

2Z: Sources of Information

Irene Webster, Cass County Historical Society.





111-50CJH229

MISSOURI HISTORIC PROPERTY INVENTORY FORM

Reference No. Roll/Frame O-37, P-3

Historic Name Other Names

Caskey, Ron & Pam; house

CountyAddressCity/Quad037 Cass506 OaklandHarrisonville

Ownership Area(s) of Significance/Context(s)

private architecture

Significant Person(s) Significant Event Date(s)

Architect/Builder/Designer/Engineer

Architectural Style Vernacular Type

65 Bungalow

Construction Date Alteration Date(s)

1920-1925

Owner's Name & Address (if different)

Historic Function Historic Subfunction Ancillary Structures

01 domestic 01A single dwelling 1

Resource Type No. of Stories

building 1 1/2

Structural Systems Exterior Wall Materials Other Materials

PR platform frame 30 brick; 21 clapboard 40 stone

Roof Shapes Roof Materials Roof Features

GB gable 63 asphalt

Foundation Materials Porches Plan

61 stucco R1 recessed one-story RC rectangle

Description of Environment and Outbuildings

Located in a residential neighborhood featuring houses of various styles and construction dates. One bay, gable roof garage to the rear.

Prepared by Organization Date

Millstein/Becker Architectural & Art Historical Research Jan'95

Page No. 2

Reference No.

Historic Name

County 037 Address 506 Oakland

T: History and Significance

The residence and 500, 502 and 504 Oakland are nearly identical in design and were probably constructed at the same time, c. 1920-1925. Historically, these houses are known as the "Burney Houses", presumably A.L. Burney, an attorney had these houses built.

2X: Further Description

The main facade faces east. Additional features include: full width, recessed porch; brick piers with stone accents support porch roof; closed brick balustrade; 6/1 lights with stone sills, rectangular projecting clapboard bay on both secondary facades; gable end is clapboard; rectangular light with brackets-gable end.

2Z: Sources of Information

Irene Webster, Cass County Historical Society.



0.5ACOO7 - 112

MISSOURI HISTORIC PROPERTY INVENTORY FORM

Reference No. Roll/FrameG13

Historic Name Other Names

County **Address** City/Quad 037 Cass 900 Oakland Street Harrisonville

Ownership Area(s) of Significance/Context(s)

architecture private

Significant Person(s) Significant Event Date(s)

Architect/Builder/Designer/Engineer

Vernacular Type **Architectural Style**

21 Composite/07 Gabled Ell 80 other

Construction Date Alteration Date(s)

0000 c. 1885-1890

Owner's Name & Address (if different)

Historic Function Historic Subfunction **Ancillary Structures**

01 domestic 01A single dwelling

No. of Stories Resource Type

building

Other Materials Structural Systems **Exterior Wall Materials**

PR platform frame 64 asbestos 20 wood

Roof Shapes Roof Materials Roof Features

CM complex 63 asphalt

Foundation Materials **Porches** Plan

40 stone OB other bay; BA balcony IR irregular

Description of Environment and Outbuildings

Located in a residential neighborhood featuring houses of various styles and construction dates. Detached garage.

Prepared by Organization Date

Millstein/Becker Architectural & Art Historical Research Jan. '95

Page No. 2

Reference No. Historic Name County Address 900 Oakland St.

T: History and Significance

A former occupant of this home was William May Davis, who lived here in the 1920s. Visually, it appears that this house was constructed c. 1885-1890. It retains a high degree of its historic integrity, in spite of the alterations and siding.

2X: Further Description

The main elevation faces east. Additional features include off-centered entrance with shed roof, turned supports and fret work at cornice line; second-story balcony with non-original turned supports and railing; one/one double-hung sash fenestration with wood surrounds; non-original rear addition; non-original wheel chair ramp.

2Z: Sources of Information

Irene Webster. Interview with authors, 6 March 1995.



Reference No. Roll/Frame Q 9-13

Historic Name

Grogger's Cow and Dairy Barn

Other Names Grogger, Jean

County 037 Cass Address 1704 Oakland City/Quad Harrisonville

Ownership

private

Area(s) of Significance/Context(s)

030 architecture

Significant Person(s)

Significant Event Date(s)

Architect/Builder/Designer/Engineer

Architectural Style

80 other

Vernacular Type

Gabled Entry Barn (no designation) and Circular

Tile Block Silo with Hemisphere

Construction Date

c. 1920s (cattle barn, hay barn and silo) c. 1940 (dairy barn)

Alteration Date(s)

Owner's Name & Address (if different)

Historic Function

09 Agriculture/Subsistence

Historic Subfunction

09D Animal Facility

Ancillary Structures

multiple

Resource Type

building

No. of Stories

1

Structural Systems

PR platform frame

Exterior Wall Materials

70 glazed tile

Other Materials

tile 20 wood; 50 metal

Roof Shapes

GB gable

Roof Materials

50 metal

Roof Features

DR dormer

Foundation Materials

65 concrete

Porches

Plan

RC rectangle

Description of Environment and Outbuildings

Located in a residential neighborhood featuring houses of various styles and construction dates.

Prepared byMillstein/Becker

Organization

Architectural & Art Historical Research

Date May '95

Page No. 2

Reference No. Historic Name County Address
Grooger's Barn 037 Cass 1704 Oakland

T: History and Significance

It appears that the tile barn and silo were constructed c. 1920s. The earliest known owner of the property was the Grogger family, who used the property as a dairy barn from c. 1940-1972. The tile barn and silo have retained much of their historic integrity and are both somewhat of a rare property type due to the use of exterior tile. Tile building blocks were occasionally employed, but generally they were too costly for widespread adoption. Also, according to Noble, "the blocks were somewhat brittle and an accidental sudden impact would often cause the blocks to crack." The hay barn, which is also tile cladded, has retained much of its historic integrity. The dairy barn, constructed c. 1940, is in poor condition.


2X: Further Description

The main elevation faces north. Additional features include a series of eight wooden cattle (cow) doors with metal hinges flanked by a series of eight three/three double-hung sash windows. Gabled ends feature drive-in doors with smaller entrances. Roof ridge features three prominent gabled dormers with vents. To the east of the tile barn is a hay barn with clipped gable roof and gabled dormer. At the north west corner of the main barn is a circular tile block silo with hemisphere used to store corn. To the south of the main barn is the clapboard dairy barn which is in poor condition.

2Z: Sources of information

Allen G. Noble. Wood Brick and Stone: The North American Settlement Landscape. Volume 2: Barns and Farm Structures. Amherst: The University of Massachusetts Press, 1984. Telephone interview with Jean Grogger, 2 June 1995.











Reference No. Roll/FrameG11

Historic Name

Other Names

Smith, Margaret; house

County

Address

City/Quad

037 Cass

306 E. Pearl Street

Harrisonville

Ownership

Area(s) of Significance/Context(s)

private

architecture

Significant Person(8)

Significant Event Date(s)

Architect/Builder/Designer/Engineer

Architectural Style

45 Queen Anne

Vernacular Type

Construction Date

c. 1889

Alteration Date(s)

Owner's Name & Address (if different)

Historic Function

01 domestic

Historic Subfunction

01A single dwelling

Ancillary Structures

Resource Type

building

No. of Stories

2 1/2

Structural Systems

PR platform frame

Exterior Wall Materials

64 asbestos

Other Materials

20 wood; 40 stone

Roof Shapes

CM complex

Roof Materials

63 asphalt

Roof Features

TW tower

Foundation Materials

Porches

Plan

40 stone

WA wrap-around; SI side

IR irregular

Description of Environment and Outbuildings

Located in a residential neighborhood featuring houses of various styles and construction dates.

Prepared by

Organization

Date

Millstein/Becker

Architectural & Art Historical Research

Jan. '95

Page No. 2

Reference No.

Historic Name

County 037 Cass Address 306 E. Pearl St.

T: History and Significance

A former occupant of this home was Cora Van Riper. Visually, it appears that this house was constructed c. 1889. It retains a high degree of its historic integrity.

2X: Further Description

The main elevation faces south. Additional features include dual entrances, south elevation; half-hipped wrap-around porch with stone piers and Doric-styled columns on stone plinths; two-story pyramidal roof tower, west end south elevation; prominent gable returns; one/one double-hung sash fenestration with wooden surrounds; projecting bay, east elevation; gabled side porch with wooden piers, east elevation.

2Z: Sources of Information

Irene Webster. Interview with authors, 6 March 1995.



Reference No. Roll/FrameG10

Historic Name Other Names

Reece, Larry; house

County **Address** City/Quad 400 E. Pearl Street 037 Cass Harrisonville

Ownership Area(s) of Significance/Context(s)

private architecture

Significant Person(8) Significant Event Date(s)

Architect/Builder/Designer/Engineer

Architectural Style Vernacular Type

53 Tudor Revival

Construction Date Alteration Date(s)

c. 1925

Owner's Name & Address (if different)

Historic Function Historic Subfunction **Ancillary Structures**

01A single dwelling 01 domestic

Resource Type No. of Stories

building

Structural Systems **Exterior Wall Materials** Other Materials

30 brick 41 limestone; 20 wood PR platform frame

25 shingle

Roof Shapes Roof Materials **Roof Features**

DR dormer GB gable; SD shed 63 asphalt

Foundation Materials **Porches** Plan

30 brick; 40 stone IR irregular

Description of Environment and Outbuildings

Located in a residential neighborhood featuring houses of various styles and construction dates. Detached one bay brick gable roof garage.

Prepared by Organization Date

Millstein/Becker Architectural & Art Historical Research Jan. '95

Page No. 2

Reference No. Historic Name County Address

037 Cass 400 E. Pearl St.

T: History and Significance

An early occupant of this home was Dr. Graves, a veterinary physician. Graves possibly constructed this home. Another former occupant was Ray Schubert, an attorney. Visually, it appears that this house was constructed c. 1925. It retains a high degree of its historic integrity.

2X: Further Description

the main elevation faces south. Additional features include off-centered gabled and buttressed entrance with multipaned door; recessed, multipaned fenestration with brick lintels and sills; original porch with prominent arches, east elevation, has been enclosed; shed dormer, west elevation with wood shingles; non-original addition, west facade; prominent exterior brick chimney, west elevation.

2Z: Sources of Information

Irene Webster. Interview with authors, 6 March 1995.



Reference No. Roll/Frame G9

Historic Name Other Names

CountyAddressClty/Quad037 Cass403 E. Pearl StreetHarrisonville

Ownership Area(s) of Significance/Context(s)

private architecture

Significant Person(s) Significant Event Date(s)

Architect/Builder/Designer/Engineer

Architectural Style Vernacular Type 80 other 07 Gabled Ell

Construction Date Alteration Date(s)

c. 1900-1905 0000

Owner's Name & Address (If different)

Historic Function Historic Subfunction Ancillary Structures

01 domestic 01A single dwelling 1

Resource Type No. of Storles

building

•

Structural Systems Exterior Wall Materials Other Materials

PR platform frame 61 stucco 20 wood

Roof Shapes Roof Materials Roof Features

GB gable; HP hipped 63 asphalt

Foundation MaterialsPorchesPlan40 stone; 65 concreteOH one-halfLS L-shape

Description of Environment and Outbuildings

Located in a residential neighborhood featuring houses of various styles and construction dates.

Prepared by Organization Date
Millstein/Becker Architectural & Art Historical Research Jan. '95

Page No. 2

Reference No.

Historic Name

County 037 Cass Address 403 E. Pearl St.

T: History and Significance

Visually, it appears that this house was constructed c. 1900-1905. Alterations and overall condition reduce the property's overall historic integrity.

2X: Further Description

The main elevation faces north. Additional features include centered main entrance; semi-hipped roof porch with non-original wrought-iron supports; one/one double-hung sash fenestration with entablature surrounds; prominent gable returns.

2Z: Sources of Information



Reference No. Roll/Frame G8

Historic Name

Other Names

Hoerman, George; house

County 037 Cass **Address**

City/Quad

405 E. Pearl Street

Harrisonville

Ownership

Area(s) of Significance/Context(s)

private

architecture

Significant Person(s)

Significant Event Date(s)

Architect/Builder/Designer/Engineer

Architectural Style

80 other

Vernacular Type 49 undetermined

Construction Date

c. 1935-1940

Alteration Date(s)

Owner's Name & Address (if different)

Historic Function

01 domestic

Historic Subfunction

01A single dwelling

Ancillary Structures

0

Resource Type

building

No. of Stories

1

Structural Systems

Foundation Materials

PR platform frame

Exterior Wall Materials

30 brick

Other Materials

Roof Features

Roof Shapes

GB gable

Roof Materials

63 asphalt

Porches

Plan

65 concrete

ST stoop; OB other bay

IR irregular

Description of Environment and Outbuildings

Located in a residential neighborhood featuring houses of various styles and construction dates.

Prepared byMillstein/Becker

Organization

Architectural & Art Historical Research

Date Ian. '95

Page No. 2

Reference No.

Historic Name

County 037 Cass Address 405 E. Pearl St.

T: History and Significance

Visually, it appears that this house was constructed c. 1935-1940. It retains a high degree of its historic integrity.

2X: Further Description

The main elevation faces north. Additional features include a gabled entrance, west end of main facade; open porch with prominent arches, east end, main facade; secondary entrance, east elevation; multipaned double-hung sash and multipaned casement fenestration with brick sills and lintels; close rake. Non-original rear addition.

2Z: Sources of Information



12 4572 - 112

MISSOURI HISTORIC PROPERTY INVENTORY FORM

Reference No. Roll/Frame R21

Historic Name

Other Names

County

Address

City/Quad

037 Cass

406 E. Pearl Street

Harrisonville

Ownership

Area(s) of Significance/Context(s)

non-contributing

Significant Person(s)

Significant Event Date(s)

Architect/Builder/Designer/Engineer

Architectural Style

Vernacular Type

Construction Date

Alteration Date(s)

Owner's Name & Address (if different)

Historic Function

Historic Subfunction

Ancillary Structures

Resource Type

No. of Storles

Structural Systems

Exterior Wall Materials

Other Materials

Roof Shapes

Roof Materials

Roof Features

Foundation Materials

Porches

Plan

Description of Environment and Outbuildings

Prepared by

Organization

Millstein/Becker

Architectural & Art Historical Research

Kansas City, Missouri

Date May '95



Reference No. Roll/Frame G-6

Historic Name Methodist Church South Other Names
Grace Baptist Church

County 037 Cass Address 500 E. Pearl City/Quad Harrisonville

Ownership

Area(s) of Significance/Context(s)

private

architecture

Significant Person(s)

Significant Event Date(s)

Architect/Builder/Designer/Engineer

Architectural Style

Vernacular Type

53 Tudor Revival

Construction Date Alteration Date(s)

1929-1930

1956

Owner's Name & Address (If different)

Historic Function

Historic Subfunction 06A religious facility

Ancillary Structures

06 religion

Resource Type No. of Storles

building

2

Structural Systems

Exterior Wall Materials

Other Materials

LB load bearing brick

30 brick

Roof Features 65 concrete

Roof Shapes
IG intersecting gable

Roof Materials 63 asphalt; 40 stone

oo concrete

Foundation Materials 40 stone

Porches

CR cross

Plan

Description of Environment and Outbuildings

Prepared by Millstein/Becker

Organization

Date

Architectural & Art Historical Research

Jan ' 95

Page No. 2

Reference No.

Historic Name

County 037 Address 500 E. Pearl

T: History and Significance

In 1929, this church was constructed as the Harrisonville United Methodist Church, under the leadership of Rev. G. E.Hargis. The building was dedicated on the first Sunday in May 1930. On June 1956, the cornerstone was laid for a new Education Unit which expanded the church facilities to include an office, nursery, parlor and thirteen classrooms. In the late 1960s land was purchased for a future building site. Groundbreaking for the new building occurred on May 5, 1985 and the new sanctuary, office space and classrooms were completed in 1986. The present building became the Grace Baptist church after 1986.

2X: Further Description

The main facade faces south. Additional features include: 1/1 art glass, double-hung sash windows with stone lug sills; main facade three-bays wide; central bay houses double door entrance with art glass transom; entry is recessed and place in segmental arch with brick surround; projecting central gable bay with cut stone parapet; large art glass window in pointed arch with stone drip mold; end bays contain sash-type windows and stepped cut stone parapet.

2Z: Sources of Information

History of Harrisonville. Missouri. p.27-28.



12/12/10/2 120

MISSOURI HISTORIC PROPERTY INVENTORY FORM

Reference No. Roll/Frame G-7

Historic Name

Other Names

Powell, Barbara.; house

County 037 Cass **Address**

501 E. Pearl

City/Quad Harrisonville

Ownership

private

Area(s) of Significance/Context(s)

architecture

Significant Person(s)

Significant Event Date(s)

Architect/Builder/Designer/Engineer

Architectural Style

80 other

Vernacular Type

09 I-house

Construction Date

c. 1860-1870

Alteration Date(s)

0000

Owner's Name & Address (if different)

Historic Function

01 domestic

Historic Subfunction

01A single dwelling

Ancillary Structures

1

Resource Type

building

No. of Stories

2

Structural Systems

BF balloon frame

Exterior Wall Materials

21 clapboard,

Other Materials

20 wood

Roof Shapes

GB gable

Roof Materials

63 asphalt

Roof Features

Foundation Materials

40 stone

Porches

CB central bay; DK deck

Plan TS T-shape

Description of Environment and Outbuildings

Located in a residential neighborhood featuring houses of various styles and construction dates. Decorative iron fence runs along the property.

Prepared by

Organization

Date

Millstein/Becker

Architectural & Art Historical Research

Jan ' 95

Page No. 2

Reference No.

Historic Name

County 037 Address 501 E. Pearl

T: History and Significance

Visually, it appears that this residence was constructed c. 1860-1870. This residence retains a high degree of integrity and is probably eligible for individual National Register listing.

2X: Further Description

The main facade faces north. Additional features include: two vertical light over two, sash-type windows with surround, entablature and shutters; paired windows on first story; centrally placed entrance covered by pediment with gable return; pilasters support pediment; interior ridge chimney; non-original one story addition to the east with flat roof porch and balustrade



Reference No. Roll/Frame G-5

Historic Name

Other Names

County 037 Cass Address 503 E. Pearl City/Quad Harrisonville

Ownership

private

Area(s) of Significance/Context(s)

architecture

Significant Person(s)

Significant Event Date(s)

Architect/Builder/Designer/Engineer

Architectural Style 45 Queen Anne

Vernacular Type 21 Composite

Construction Date

Alteration Date(s)

c. 1890-1900

Owner's Name & Address (if different)

Historic Function

Historic Subfunction

01A single dwelling

Resource Type

01 domestic

No. of Stories

building

1 1/2

Structural Systems

Exterior Wall Materials

Other Materials 20 wood

PR platform frame

21 clapboard; 22 shingle

__

Roof Shapes

Roof Materials

Roof Features
DR dormer

Ancillary Structures

CM complex

63 asphalt

Plan

Foundation Materials 40 stone

Porches
WA wrap-around

IR irregular

Description of Environment and Outbuildings

Located in a residential neighborhood featuring houses of various styles and construction dates.

Prepared by Millstein/Becker Organization

Architectural & Art Historical Research

Date Jan'95

Page No. 2

Reference No. Historic Name County Address 503 E. Pearl

T: History and Significance

Visually, it appears that this Queen Anne style residence was constructed c. 1890-1900. This residence retains a high degree of historic integrity.

2X: Further Description

The main facade faces north. Additional features include: 1/1 light, sash-type windows with surround and shutters; gable domer with fixed light; wrap-around porch with continuous roof supported by Doric columns; tripartite window-gable end; decorative brackets with spindles on projecting bay.



COMEDIA

MISSOURI HISTORIC PROPERTY INVENTORY FORM

Reference No. Roll/Frame R22

Historic Name

Other Names

County 037 Cass **Address**

City/Quad Harrisonville

Ownership

Area(s) of Significance/Context(s)

non-contributing

504 E. Pearl Street

Significant Person(s)

Significant Event Date(s)

Architect/Builder/Designer/Engineer

Architectural Style

Vernacular Type

Construction Date

Alteration Date(s)

Owner's Name & Address (If different)

Historic Function

Historic Subfunction

Ancillary Structures

Resource Type

No. of Stories

Structural Systems

Exterior Wall Materials

Other Materials

Roof Shapes

Roof Materials

Roof Features

Foundation Materials

Porches

Pian

Description of Environment and Outbuildings

Prepared by

Organization

Date May '95

Millstein/Becker

Architectural & Art Historical Research

C'----



Reference No. Roll/Frame G-4 CCACOCO

Historic Name

Other Names

Mousseau. Vicki: house

County 037 Cass **Address** 505 E. Pearl

City/Quad Harrisonville

Ownership

private

Area(s) of Significance/Context(s)

architecture

Significant Person(s)

Significant Event Date(s)

Architect/Builder/Designer/Engineer

Architectural Style

Vernacular Type

80 other

49 undetermined vernacular

Construction Date

Alteration Date(s)

c. 1895-1900

0000

Owner's Name & Address (if different)

Historic Function

Historic Subfunction 01A single dwelling

Ancillary Structures

01 domestic

No. of Stories

Resource Type building

40 stone

Structural Systems PR platform frame

Exterior Wall Materials 21 clapboard; 22 shingle

Other Materials 20 wood, 30 brick

Roof Shapes

Roof Materials

Roof Features

IG intersecting gable

63 asphalt

Plan

Foundation Materials

Porches OB other bay

LS L-shape

Description of Environment and Outbuildings

Located in a residential neighborhood featuring houses of various styles and construction dates. Wooden fence runs along front of property.

Prepared by Millstein/Becker Organization

Architectural & Art Historical Research

Date Ian '95

Page No. 2

Reference No. Historic Name County Address 037 505 E. Pearl

T: History and Significance

Visually, it appears that this residence was constructed c. 1895-1900. Alterations as well as an addition has reduced the historic integrity of this residence.

2X: Further Description

The main facade faces north. Additional features include: fenestration of 1/1 light, sash-type windows with surround, entablature and shutters; prominent bay-first story features picture window with transom; gable projection in end bay features entrance within a brick surround; a non-original one-story addition with semi-hip roof; gable end features decorative shirigles.



Reference No. Roll Frame F-13

A Company of the Comp

Historic Name

Other Names Allen, G. M.; house

County 037 Cass

Address 600 E. Pearl City/Quad Harrisonville

Ownership

Area(s) of Significance/Context(s)

private

architecture

Significant Person(s)

Significant Event Date(s)

Architect/Builder/Designer/Engineer

Architectural Style

Vernacular Type

51 Colonial Revival

Construction Date

Alteration Date(s)

c. 1918-1920

0000

Owner's Name & Address (if different)

Historic Function

Historic Subfunction

Ancillary Structures

01 domestic

01A single dwelling

Resource Type

No. of Stories

building

2

Structural Systems

Exterior Wall Materials

Other Materials

PR platform frame

21 clapboard

20 wood

Roof Shapes

Roof Materials

Roof Features

GM gambrel

63 asphalt

DR dormer

Foundation Materials

Porches

Plan

not visible

CB central bay

RC rectangle

Description of Environment and Outbuildings

Located in a residential neighborhood featuring houses of various styles and construction dates.

Prepared by Millstein/Becker Organization

Date Jan '95

Architectural & Art Historical Research

Page No. 2

Reference No.

Historic Name

County 037 Address 600 E. Pearl

T: History and Significance

Visually, it appears that this Colonial Revival Style residence was constructed in c. 1918-1920. The original occupant of this house was Judge Noah Givan. The two, two-story wings were added, date unknown. The building retains a high degree integrity.

2X: Further Description

Additional features include: 6/1 light, double-hung, sash windows with shutters; small and large shed dormers, pedimented central bay porch supported by lonic columns; entrance covered by storm door; multi-light sidelights

2Z: Sources of Information

Irene Webster, Cass County Historical Society.



NEMBROE - E. T.

MISSOURI HISTORIC PROPERTY INVENTORY FORM

Reference No. Roll/Frame G-3

Other Names **Historic Name**

Hampton, K. K.; house

Address City/Quad County 037 Cass 601 E. Pearl Harrisonville

Area(s) of Significance/Context(s) Ownership

architecture private

Significant Event Date(s) Significant Person(s)

Architect/Builder/Designer/Engineer

Architectural Style Vernacular Type

51 Colonial Revival

Construction Date Aiteration Date(s)

c. 1920

Owner's Name & Address (If different)

Historic Subfunction Anciliary Structures Historic Function

01A single dwelling 01 domestic

No. of Stories **Resource Type**

building

Other Materials Structural Systems **Exterior Wall Materials**

PR platform frame 92 vinyl 20 wood

Roof Materials **Roof Features Roof Shapes**

63 asphalt GB gable

Plan Foundation Materials **Porches**

RC rectangle 65 concrete OB other bay

Description of Environment and Outbuildings

Located in a residential neighborhood featuring houses of various styles and construction dates.

Prepared by Organization Date Architectural & Art Historical Research Jan '95 Millstein/Becker

Page No. 2

Reference No.

Historic Name

County 037 Address 601 E. Pearl

T: History and Significance

Visually, it appears that this modest example of a Colonial Revival style residence was constructed c. 1920. The side addition and the vinyl siding have reduced the integrity of this residence.

2X: Further Description

The main facade faces north. Additional features include: fenestration of 1/1, sash-type windows with shutter, non-original one-story addition to the east; entrance covered by pediment supported by square Doric columns; multi-light transom and sidelight.



15 ASOOE - 1110

MISSOURI HISTORIC PROPERTY INVENTORY FORM

Reference No. Roll Frame F-12

Historic Name Other Names Xanders, Rose; house Parsonage

Address City/Quad County 037 Cass 603 E. Pearl Harrisonville

Area(s) of Significance/Context(s) Ownership

architecture private

Significant Event Date(s) Significant Person(s)

Architect/Builder/Designer/Engineer

Architectural Style Vernacular Type

07 Gabled Ell 80 other

Construction Date Alteration Date(s)

1899

Owner's Name & Address (If different)

Historic Function Historic Subfunction Ancillary Structures

01 domestic 01A single dwelling

No. of Stories **Resource Type**

building

Other Materials Structural Systems **Exterior Wall Materials**

PR platform frame 22 shingles, 21 clapboard 20 wood

Roof Shapes Roof Materials Roof Features

CM complex 63 asphalt

Foundation Materials **Porches** Plan OB other bay; SI side LS L-shape 40 stone

Description of Environment and Outbuildings

Located in a residential neighborhood featuring houses of various styles and construction dates.

Prepared by Organization Date Millstein/Becker Architectural & Art Historical Research Jan '95

Page No. 2

Reference No. Historic Name County Address
Parsonage 037 603 E. Pearl

T: History and Significance

This residence was constructed in 1899 as the Methodist Parsonage. It cost \$850.00 to construct. The Parsonage remained in the church until 1953. At that time a new house was constructed for the minister. Mrs. Xanders acquired the residence in 1992. The building retains a high degree of integrity.

2X: Further Description

The main facade faces north. Additional features include: 1/1 light, double-hung, sash windows with surrounds and entablature; semi-hip porch roof supported by turned-post; open balustrade; lace-like porch brackets; incised porch frieze; square but shingles - gable end; gable return; side screen porch with shed roof and decorative frieze; exposed stone.

2Z: Sources of Information

Files, Cass County Historical Society, Harrisonville, MO.



Reference No. Roll Frame F-11

Historic Name Other Names Apartments

CountyAddressClty/Quad037 Cass604 E. PearlHarrisonville

Ownership Area(s) of Significance/Context(s)

private architecture

Significant Person(s) Significant Event Date(s)

Architect/Builder/Designer/Engineer

Architectural Style Vernacular Type

80 other 49 undetermined vernacular

Construction Date Alteration Date(s)

c. 1890-1895

Owner's Name & Address (if different)

Historic Function Historic Subfunction Ancillary Structures

01 domestic 01A single dwelling

Resource Type No. of Stories

building

Structural Systems Exterior Wall Materials Other Materials

PR platform frame 55 aluminum 20 wood

Roof Shapes Roof Materials Roof Features

CM complex 63 asphalt DR dormer

Foundation Materials Porches Plan
40 stone WA wrap-around IR irregular

Description of Environment and Outbuildings

Located in a residential neighborhood featuring houses of various styles and construction dates.

Prepared by Organization Date
Millstein/Becker Architectural & Art Historical Research Jan' 95

Page No. 2

Continuation Sheet

Reference No.

Historic Name

County 037 Address 604 E. Pearl

T: History and Significance

Visually, it appears that this residence was constructed c. 1890-1895. The building retains a high degree of integrity. A former occupant of this residence was Wm. Clement.

2X: Further Description

The main facade faces south. Additional features include: recessed central bay; wrap-around porch with both flat and sem-hip roof; both wooden columns and piers support the porch roof; fenestration is 1/1 light, clouble-hung, sash windows with surrounds, entablature and shutters; large picture window with art glass transom; one story semi-hexagonal bay easternmost bay; projecting end bays (east with pyramidal roof, west with gable).

2Z: Sources of Information

Irene Webster, Cass County Historical Society, Harrisonville, MO.





Reference No. Roll/Frame F-10

Historic Name Other Names

Bolling, Edward R.; house

Address City/Quad County 701 E. Pearl 037 Cass Harrisonville

Area(s) of Significance/Context(s) Ownership

architecture private

Significant Person(s) Significant Event Date(s)

Architect/Builder/Designer/Engineer

Architectural Style Vernacular Type

80 other 07 Gabled Ell

Construction Date Alteration Date(s)

0000 c. 1899

Owner's Name & Address (if different)

Historic Subfunction Historic Function Ancillary Structures

01A single dwelling 01 domestic

No. of Stories Resource Type

building

Structural Systems **Exterior Wall Materials** Other Materials 21 clapboard; 22 shingle 20 wood; 40 stone PR platform frame

Roof Shapes Roof Materials **Roof Features**

IG intersecting gable 63 asphalt

Plan Foundation Materials **Porches** 40 stone WA wrap-around IR irregular

Description of Environment and Outbuildings

Located in a residential neighborhood featuring houses of various styles and construction dates.

Prepared by Organization Date

Millstein/Becker Architectural & Art Historical Research Ian'95

Page No. 2

Reference No. Historic Name County Address 701 E. Pearl

T: History and Significance

Visually, it appears that this Gabled-Ell Vernacular type residence was constructed c. 1899. The is residence retains much of its historic integrity. A former occupant of this residence was D. K. Hall.

2X: Further Description

The main facade faces north. Additional features include: 1/1 light, double hung, sash windows, prominent window with art glass transom in gable end; decorative shingle gable end; open porch with flat roof supported by wood Doric columns on stone base; non-original rear addition.

2Z: Sources of Information

Irene Webster, Cass County Historical Society.



and Maria Maria

MISSOURI HISTORIC PROPERTY INVENTORY FORM

Reference No. Roll Frame F-9

Other Materials

Other Names **Historic Name** Conger, Arthur; house Check, Dwight; house

Address County City/Quad 702 E. Pearl Harrisonville 037 Cass

Ownership Area(s) of Significance/Context(s)

architecture private

Significant Person(s) Significant Event Date(s)

Architect/Builder/Designer/Engineer

Architectural Style Vernacular Type 80 other 21 Composite

Construction Date Alteration Date(s)

c. 1888-1890 0000

Owner's Name & Address (if different)

Historic Function Historic Subfunction **Ancillary Structures**

01A single dwelling 01 domestic

No. of Stories **Resource Type**

building

Structural Systems **Exterior Wall Materials**

PR platform frame 22 shingles, 21 clapboard 20 wood

Roof Features Roof Materials

Roof Shapes CM complex 63 asphalt

Foundation Materials **Porches** Plan 40 stone IR irregular

Description of Environment and Outbuildings

Located in a residential neighborhood featuring houses of various styles and construction dates.

Organization Date Prepared by Tan '95

Architectural & Art Historical Research Millstein/Becker

Page No. 2

Reference No. Historic Name County Address 037 702 E. Pearl

T: History and Significance

It appears that this Composite Vernacular type residence was constructed c. 1880-1890. This residence was built for the Arthur Conger, Sr. family. With the alteration of the front porch, the historic integrity of this building has been reduced.

2X: Further Description

The main facade faces south. Additional features include: fenestration of 1/1 light, double-hung, sash windows with surrounds, entablatures, and shutters; two story semi-hexagonal bay; main entrance features oval light; secondary entrance-upper panel light; original porch roof remains however remainder of porch has been removed; second story clad in shingles.

2Z: Sources of information

Irene Webster, Cass County Historical Society, Harrisonville, MO.



Carried Town

MISSOURI HISTORIC PROPERTY INVENTORY FORM

Reference No. Roll/Frame F-8

Historic Name

Other Names Shick, Ray; house

County 037 Cass **Address** 703 E. Pearl

City/Quad Harrisonville

Ownership

Area(s) of Significance/Context(s)

private

architecture

Significant Person(s)

Significant Event Date(s)

Architect/Builder/Designer/Engineer

Architectural Style

Vernacular Type 51 Double-House

80 other

Construction Date c. 1870-1875

Alteration Date(s) 0000

Owner's Name & Address (If different)

Historic Function

Historic Subfunction 01B multiple dwelling

Ancillary Structures

01 domestic

No. of Stories **Resource Type**

building

Structural Systems

Exterior Wall Materials

Other Materials

PR platform frame

21 clapboard

20 wood

Roof Shapes IG intersecting gable **Roof Materials**

63 asphalt

Roof Features

FT flat

Foundation Materials

Porches

Plan

40 stone

SL sleeping, OB other bay

IR irregular

Description of Environment and Outbuildings

Located in a residential neighborhood featuring houses of various styles and construction dates.

Prepared by Millstein/Becker Organization

Date Tan '95

Architectural & Art Historical Research

Page No. 2

Reference No.

Historic Name

County 037 **Address** 703 E. Pearl

T: History and Significance

Visually, it appears that this duplex was constructed c. 1870-1875. The two story addition to the main facade has reduced the historic integrity.

2X: Further Description

The main entrance faces north. Additional features include: double entrances in prominent front gable; transom over entrance; wood surround and entablature; fenestration of two vertical lights over two, double-hung, sash-type windows with surround and entablature; non-original second story porch has ribbon of 1/1 light, double-hung, sash-type windows; screened first story porch; rectangular bays-east facade; lattice and incised decoration in truss area.



L'ALME TOUR

MISSOURI HISTORIC PROPERTY INVENTORY FORM

Reference No. Roll/Frame F-7

Historic Name

Other Names

Hoffman, Donnaleen; house

County 037 Cass Address 704 E. Pearl City/Quad Harrisonville

Ownership

Area(s) of Significance/Context(s)

private

architecture

Significant Person(s)

Significant Event Date(s)

Architect/Builder/Designer/Engineer

Architectural Style

Vernacular Type

51 Colonial Revival

Construction Date

Alteration Date(s)

c. 1940-1945

0000

Owner's Name & Address (if different)

Historic Function

Historic Subfunction

01A single dwelling

Resource Type

No. of Stories

building

01 domestic

2

Structural Systems

Exterior Wall Materials

Other Materials

Ancillary Structures

PR platform frame

22 shingles; 30 brick

20 wood

Roof Shapes

Roof Materials

Roof Features
DR dormer

GB gable

63 asphalt

- - - -

Plan

Foundation Materials 65 concrete

Porches
DK deck; SU sun

RC rectangle

Description of Environment and OutbuildingsLocated in a residential neighborhood featuring houses of various styles and construction dates.
Stone retaining wall runs in front of property. Detached gable roof garage to the rear.

Prepared by

Organization

Millstein/Becker

Architectural & Art Historical Research

Date Jan'95

Page No. 2

Reference No. Historic Name

Historic Name County 037

Address 704 E. Pearl

T: History and Significance

Visually, it appears that this Colonial Revival style residence was constructed c.1940-1945. A former occupant of this residence was the Arthur Conger, Jr. family. The building retains a high degree of historic integrity.

2X: Further Description

Additional features include: through-the-cornice gable dormers; 6/9 and 6/6 light, double-hung, sash windows with shutters; shed roof separates first and second story; multi-light sun porch with balustrade and flat roof; multi-light upper panel door.



151/2 - 12 - 12

MISSOURI HISTORIC PROPERTY INVENTORY FORM

Reference No. Roll/Frame F-6

City/Quad

Harrisonville

Historic Name Other Names

Haddock, Vicki: house

County **Address** 705 E. Pearl 037 Cass

Area(s) of Significance/Context(s) Ownership

architecture private

Significant Event Date(s) Significant Person(s)

Architect/Builder/Designer/Engineer

Architectural Style Vernacular Type 80 other 18 Open-Gable

Construction Date Alteration Date(s)

0000 c. 1925-1930

Owner's Name & Address (if different)

Historic Function Historic Subfunction Ancillary Structures

01 domestic 01A single dwelling

No. of Stories **Resource Type**

building

Exterior Wall Materials Other Materials Structural Systems

PR platform frame 22 shingle 20 wood; 30 brick

Roof Materials Roof Shapes Roof Features

IG intersecting gable 63 asphalt

Foundation Materials **Porches** Plan 40 stone IR irregular

Description of Environment and Outbuildings

Located in a residential neighborhood featuring houses of various styles and construction dates.

Organization Date Prepared by

Architectural & Art Historical Research Ian '95 Millstein/Becker

Page No. 2

Reference No. Historic Name County

037

Address 705 E Pearl

T: History and Significance

Visually, it appears that this residence was constructed c. 1925-1930. A former occupant of this residence was the Ewing family.

2X: Further Description

Additional features include: 6/1 light, double-hung, sash windows with shutters; half-round lunette in gable end; multi-light upper panel in entrance; single multi-light sidelight; rear addition; porte cochere.

2Z: Sources of Information

Irene Webster, Cass County Historical Society.



A Committee Comm

MISSOURI HISTORIC PROPERTY INVENTORY FORM

Reference No. Roll/Frame F-5

Historic Name

Other Names
Deacon, Will E; house

County 037 Cass Address 706 E. Pearl City/Quad Harrisonville

Ownership

Area(s) of Significance/Context(s)

private

architecture

Significant Person(s)

Significant Event Date(s)

Architect/Builder/Designer/Engineer

Architectural Style

80 other

Vernacular Type 18 Open Gable

Construction Date

c. 1900-1905

Alteration Date(s)

Owner's Name & Address (if different)

Historic Function

Historic Subfunction

01 domestic

01A single dwelling

Ancillary Structures

TA Single aweiling

Resource Type

No. of Stories

building

Exterior Wall Materials

PR platform frame 2

21 clapboard; 22 shingle 20 wood

Roof Shapes

Roof Materials

Roof Features

Other Materials

GB gable

63 asphalt

Foundation Materials

Porches

Plan BC rectangle

40 stone

Structural Systems

WA wrap-around

RC rectangle

Description of Environment and Outbuildings

Located in a residential neighborhood featuring houses of various styles and construction dates. Detached garage with hip roof and two overhead garage doors.

Prepared by Millstein/Becker Organization

Date

Architectural & Art Historical Research

Jan '95

Page No. 2

Reference No.

Historic Name

County 037 Address 706 E. Pearl

T: History and Significance

This Open Gable Vernacular type residence retains a high degree of integrity. Visually, it appears that this residence was constructed c. 1900-1905. The Deacon family were occupants of this residence.

2X: Further Description

The main facade faces south. Additional features include: fenestration of 1/1 light, double-hung, sash windows with wood surround and entablature; wrap-around open porch with open balustrade; paired columns resting on paneled base support a semi-hip roof; gable end covered with decorative shingles; louvered opening-gable end.

2Z: Sources of Information

Irene Webster, Cass County Historical Society, Harrisonville, MO.



CERSCOZ - 12-

MISSOURI HISTORIC PROPERTY INVENTORY FORM

Reference No. Roll/Frame F-4

Historic Name

Other Names

Frankenfield, Nicole; house

County 037 Cass **Address** 707 E. Pearl City/Quad Harrisonville

Ownership

Area(s) of Significance/Context(s)

private

architecture

Significant Person(s)

Significant Event Date(s)

Architect/Builder/Designer/Engineer

Architectural Style

80 other

Vernacular Type 75 Temple-Front

Construction Date

Alteration Date(s)

c. 1915-1920

0000

Owner's Name & Address (if different)

Historic Function

Historic Subfunction

Ancillary Structures 01A single dwelling

01 domestic

No. of Stories

Resource Type building

Structural Systems

PR platform frame

Exterior Wall Materials

Other Materials 51 iron, 30 brick

92 vinyl

Roof Shapes

Roof Materials

Roof Features

CM complex

63 asphalt

Foundation Materials

Porches

Plan

65 concrete

FU full

IR irregular

Description of Environment and Outbuildings

Located in a residential neighborhood featuring houses of various styles and construction dates.

Prepared by

Organization

Date

Millstein/Becker

Architectural & Art Historical Research

Ian '95

Page No. 2

Reference No.

Historic Name

County 037 Address 707 E. Pearl

T: History and Significance

Visually, it appears that this vernacular Temple-Front type residence was constructed c. 1915-1920. The original porch supports and balustrade have been removed and therefore have reduced the historic integrity of this property.

2X: Further Description

The main facade faces north. Additional features include: three vertical lights over three vertical light, double-hung, sash windows; open full-width gable roof porch; non-original wrought iron balustrade and posts; exposed brackets; exterior end brick chimney; non-original rear addition; vertical lights in upper panel of main entrance.



1243X2 - 125

MISSOURI HISTORIC PROPERTY INVENTORY FORM

Reference No. Roll/Frame F-12

Historic Name Other Names

Weaver, Eldine: house

County Address City/Quad 708 E. Pearl 037 Cass Harrisonville

Ownership Area(s) of Significance/Context(s)

architecture private

Significant Person(s) Significant Event Date(s)

Architect/Builder/Designer/Engineer

Architectural Style Vernacular Type

65 Bungalow/Craftsman

Construction Date Alteration Date(s)

c. 1920-1925

Owner's Name & Address (if different)

Historic Function Historic Subfunction **Ancillary Structures**

01 domestic 01A single dwelling

No. of Stories Resource Type

building 1 1//2

Structural Systems **Exterior Wall Materials** Other Materials

PR platform frame 30 brick; 63 asphalt

Roof Materials Roof Shapes Roof Features

CG clipped gable 63 asphalt

Foundation Materials **Porches** Plan

30 brick, 40 stone FU full RC rectangle

Description of Environment and Outbuildings

Located in a residential neighborhood featuring houses of various styles and construction dates. Detached one-bay, gable roof garage to the rear

Prepared by Organization Date Ian '95

Architectural & Art Historical Research Millstein/Becker

Page No. 2

Reference No. Historic Name County Address 037 708 E. Pearl

T: History and Significance

Visually, it appears that this Bungalow/Craftsman residence was constructed c. 1920-1925. The building retains a high degree of historic integrity.

2X: Further Description

The main facade faces south. Additional features include: exposed rafter tails and brackets; jerkinhead or clipped gable roof; asphalt shingles gable end; multi-light fenestration with wood surrounds; full-width porch with continuous roof; closed porch balustrade; gable roof detached garage.



Reference No. **Boll/Frame F-3**

Historic Name

Other Names McClure, Greg; house

County 037 Cass Address 709 E. Pearl City/Quad Harrisonville

Ownership

Area(s) of Significance/Context(s)

private

architecture

Significant Person(s)

Significant Event Date(s)

Architect/Builder/Designer/Engineer

Architectural Style

Vernacular Type

'80 other

49 undetermined vernacular

Construction Date

Alteration Date(s)

c. 1890

0000

Owner's Name & Address (if different)

Historic Function

Historic Subfunction

01 domestic

01A single dwelling

Ancillary Structures

Resource Type

No. of Stories

building

Structural Systems

Exterior Wall Materials

Other Materials

PR platform frame

55 aluminum

20 wood

Roof Shapes

Roof Materials

Roof Features

IG intersecting gable

63 asphalt, 25 shake

Foundation Materials

Porches

Plan

40 stone

ST stoop

LS L-shape

Description of Environment and Outbuildings

Located in a residential neighborhood featuring houses of various styles and construction dates.

Prepared by Millstein / Becker Organization

Date

Architectural & Art Historical Research

Ian '95

Page No. 2

Continuation Sheet

Reference No.

Historic Name

County 037 Address 709 E. Pearl

T: History and Significance

Visually, it appears that this residence was constructed c. 1890. A former occupant was the Ewing family. Alterations to the front bay and probably the main entrance area have reduced the historic integrity of this property.

2X: Further Description

The main facade faces north. Additional features include: fenestration of two vertical lights over two vertical lights, double-hung, sash windows with surround and lintel; rectangular bay with semi-hip roof in gable end; octagonal window gable end; entrance located in a gable roof projection.

2Z: Sources of Information

Irene Webster, Cass County Historical Society, Harrisonville, MO.



Reference No. Roll/Frame R23

2:12:1 -127

Historic Name

Other Names

County 037 Cass Address 800 E. Pearl Street City/Quad Harrisonville

Ownership

Area(s) of Significance/Context(s)

non-contributing

Significant Person(s)

Significant Event Date(s)

Architect/Builder/Designer/Engineer

Architectural Style

Vernacular Type

Construction Date

Alteration Date(s)

Owner's Name & Address (If different)

Historic Function

Historic Subfunction

Ancillary Structures

Resource Type

No. of Stories

Structural Systems

Exterior Wall Materials

Other Materials

Roof Shapes

Roof Materials

Roof Features

Foundation Materials

Porches

Pian

Description of Environment and Outbuildings

Prepared by Millstein/Becker Organization

Architectural & Art Historical Research

Date May '95



1. 11. 1. 1.29

MISSOURI HISTORIC PROPERTY INVENTORY FORM

Reference No. Roll/Frame E-11

Historic Name Barnett, D. C.: house Other Names Yoder, Garry; house

County 037 Cass Address 801 E. Pearl City/Quad Harrisonville

Ownership

Area(s) of Significance/Context(s)

private

architecture

Significant Person(s)

Significant Event Date(s)

Architect/Builder/Designer/Engineer

Architectural Style

Vernacular Type

45 Queen Anne

Construction Date

Alteration Date(s)

c. 1890

Owner's Name & Address (If different)

Historic Function

Historic Subfunction

Ancillary Structures

01 domestic

01A single dwelling

Resource Type

No. of Stories

building

Structural Systems

Exterior Wall Materials

Other Materials

BF balloon frame

21 weatherboard

20 wood

Roof Shapes

Roof Materials

Roof Features

HP hipped

63 asphalt

DR dormer

Foundation Materials

Porches

Plan

40 stone

WA wrap-around

IR irregular

Description of Environment and Outbuildings

Located in a residential neighborhood featuring houses of various styles and construction dates.

Prepared by Millstein/Becker Organization

Date Ian'95

Architectural & Art Historical Research

Page No. 2

Reference No.

Historic Name

County 037 Address 801 E. Pearl

T: History and Significance

D. C. Barnett had this house built for his family. DeWitt Clinton Barnett, a prominent attorney of Cass Co. moved to Harrisonville in 1883. He married in 1889 and probably had this residence built shortly there after. This residence retains a high degree of integrity and would probably be individually eligible for National Register listing.

2X: Further Description

The main facade faces north. Additional features include: 1/1 double-hung, sash-type windows with wood surrounds; hip roof dormer with paired windows; semi-hexagonal bay-second story; wrap-around porch with open balustrade; Doric columns support shed roof; two-story semi-hexagonal bay; center ridge interior chimney; non-original wooden door.

2Z: Sources of Information

Cass County Archives, Files-Social History. History of Cass County, p. 301



1212 129

MISSOURI HISTORIC PROPERTY INVENTORY FORM

Reference No. Roll/Frame E-10

Historic Name Other Names

Courey, J.; house

Address City/Quad County 037 Cass 803 E. Pearl Harrisonville

Area(s) of Significance/Context(s) Ownership

architecture private

Significant Event Date(s) Significant Person(s)

Architect/Builder/Designer/Engineer

Vernacular Type Architectural Style

51 Colonial Revival

Construction Date Alteration Date(s)

c.1920-1925

Owner's Name & Address (if different)

Historic Subfunction Ancillary Structures Historic Function

01A single dwelling 01 domestic

No. of Storles Resource Type

building

Other Materials Structural Systems **Exterior Wall Materials**

PR platform frame 21 clapboard 20 wood

Roof Materials Roof Features Roof Shapes

63 asphalt **DR** dormer GB gable

Foundation Materials Porches Plan

40 stone CB central bay, St Stoop RC rectangle

SI side

Description of Environment and Outbuildings

Located in a residential neighborhood featuring houses of various styles and construction dates. Picket fence surrounds property. Detached garage to the rear.

Organization Date Prepared by

Architectural & Art Historical Research Ian '95 Millstein/Becker

Page No. 2

Reference No. Historic Name County Address 037 803 E. Pearl

T: History and Significance

Visually, it appears that this Colonial Revival style, with Dutch Colonial influences, residence was constructed c. 1920-1925. This building retains a high degree of integrity.

2X: Further Description

The main facade faces north. Additional features include: fenestration of 6/6 light, sash-type windows; shed dormer; projecting central bay housing main entrance; pedimented portico over main entrance; flat roof screened porch with square wood columns; exposed pressed-stone basement.



Reference No. Roll/Frame E-9

· 1 + 2 - 2 - 2 - 1 - 1

Historic Name

Other Names

Weaver, Eldine: house

County 037 Cass

Address 804 E. Pearl City/Quad

Harrisonville

Ownership

Area(s) of Significance/Context(s)

private

architecture

Significant Person(s)

Significant Event Date(s)

Architect/Builder/Designer/Engineer

Architectural Style 65 Bungalow/Craftsman Vernacular Type

22 Bungaloid

Construction Date

Alteration Date(s)

c. 1910-1920

Owner's Name & Address (if different)

Historic Function

Historic Subfunction

01A single dwelling

Ancillary Structures

Resource Type

No. of Stories

building

01 domestic

1 1/2

Structural Systems

Exterior Wall Materials

Other Materials

PR platform frame

22 shingle

40 stone; 20 wood

Roof Shapes

Roof Materials

Roof Features

GB gable

63 asphalt

DR dormer

Foundation Materials

Porches

Plan

40 stone

FU full; RS rear

RC rectangle

Description of Environment and Outbuildings

Located in a residential reighborhood featuring houses of various styles and construction dates.

Prepared by

Organization

Date

Millstein/Becker

Architectural & Art Historical Research

Jan '95

Page No. 2

Reference No. Historic Name County Address 037 804 E. Pearl

T: History and Significance

Visually, it appears that this Bungaloid type residence was constructed c. 1910-1920. This building retains a high degree of integrity. A former occupant of this residence was J. F. Atkinson. it is possible that Atkinson had the residence built.

2X: Further Description

The main facade faces south. Additional features include: shed roof dormer with ribbon windows; full-width open porch with closed balustrade and stone piers; continuous roof over porch; main entrance - multi-light upper panel; entrance framed by non-original shutters; interior end chimney.

2Z: Sources of Information

Irene Webster, Cass County Historical Society.



Reference No. Roll/Frame E-8

Historic Name Other Names

Pollock, E. G.; house

CountyAddressClty/Quad037 Cass805 E. PearlHarrisonville

Ownership Area(s) of Significance/Context(s)

private architecture

Significant Person(s) Significant Event Date(s)

Architect/Builder/Designer/Engineer

Architectural Style Vernacular Type

80 other 49 undetermined vernacular

Construction Date Alteration Date(s)

c. 1900 0000

Owner's Name & Address (If different)

Historic Function Historic Subfunction Ancillary Structures

01 domestic 01A single dwelling

Resource Type No. of Stories

building

Structural Systems Exterior Wall Materials Other Materials

PR platform frame 55 aluminum 20 wood

Roof Shapes Roof Materials Roof Features

IG intersecting gable 63 asphalt

FoundationMaterialsPorchesPlan40 stoneST stoopLS L-shape

Description of Environment and Outbuildings

Located in a residential neighborhood featuring houses of various styles and construction dates.

Prepared by Organization Date
Millstein/Becker Architectural & Art Historical Research Jan '95

Page No. 2

Reference No.

Historic Name

County 037 Address 805 E. Pearl

T: History and Significance

Visually, it appears that this residence was constructed c. 1900. This building has no affinity to any architectural style or vernacular type.

2X: Further Description

The main facade face north. Additional features include: fenestration 4/4 light and 8/8 light, sash-type windows with wood surround and entablature; non-original shutters flank windows; exposed pressed-stone basement; centrally placed entrance covered by pediment supported by turned posts; exterior end chimney.





Reference No. Roll/Frame E-7

Other Names **Historic Name**

Bennett, David K.; house

Address City/Quad County 806 E. Pearl Harrisonville 037 Cass

Ownership Area(s) of Significance/Context(s)

architecture private

Significant Person(s) Significant Event Date(s)

Architect/Builder/Designer/Engineer

Vernacular Type Architectural Style

45 Queen Anne

Construction Date Aiteration Date(s)

1894 c. 1895

Owner's Name & Address (if different)

Historic Subfunction Ancillary Structures Historic Function

01A single dwelling 01 domestic

No. of Stories **Resource Type**

building

Exterior Wall Materials Other Materials Structural Systems

21 clapboard 20 wood PR platform frame

Roof Shapes Roof Materials Roof Features

IG intersecting gable 63 asphalt DR dormer

Plan Foundation Materials Porches

40 stone WA wrap-around LS L-shape

Description of Environment and Outbuildings

Located in a residential neighborhood featuring houses of various styles and construction dates.

Organization Date Prepared by

Architectural & Art Historical Research Ian'95 Millstein/Becker

Page No. 2

Reference No.

Historic Name

County 037 Address 806 E. Pearl

T: History and Significance

Visually, it appears that this Queen Anne cottage was constructed c. 1895. The Porter family were occupants of this residence. In 1894 the Bennett family purchased the house and at that same time began an extensive restoration program. At that time, the wrap-around porch was removed and restored to its original size. Boards from the original porch were used to build the present railing.

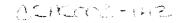
2X: Further Description

The main entrance faces south. Additional features include: sash-type windows with surround and entablature; gable dormer with decorative vergeboard; wrap-around porch with turned post and spindles; center ridge chimney; canted wall bay with hood; prominent gable with return and vergeboard.

2Z: Sources of Information

Cass County Historical Society, Files-Houses





Reference No. Roll/Frame E-6

Historic Name Other Names

Morris, Delmar; house

County **Address** City/Quad 807 E. Pearl Harrisonville 037 Cass

Ownership Area(s) of Significance/Context(s)

architecture private

Significant Person(s) Significant Event Date(s)

Architect/Builder/Designer/Engineer

Architectural Style Vernacular Type 80 other 21 Composite

Construction Date Alteration Date(s)

c. 1900 0000

Owner's Name & Address (if different)

Historic Function Historic Subfunction Ancillary Structures

01A single dwelling 01 domestic

No. of Stories **Resource Type**

building

Exterior Wall Materials Other Materials Structural Systems

21 clapboard; 22 shingle PR platform frame 20 wood

Roof Shapes Roof Materials **Roof Features**

DR dormer 63 asphalt CM complex

Foundation Materials **Porches** Plan

65 concrete R1 recessed first story IR irregular SI side

Description of Environment and Outbuildings

Located in a residential neighborhood featuring houses of various styles and construction dates.

Prepared by Organization Date Tan '95

Architectural & Art Historical Research Millstein/Becker

Page No. 2

Reference No. Historic Name County Address 037 807 E. Pearl

T: History and Significance

Visually, it appears that this Composite type residence was constructed c. 1900. Although the main entrance area has been altered, the alteration is minor and much of the historic integrity has been retained.

2X: Further Description

The main facade faces north. Additional features include: gable dormer; square-butt shingles-gable end; paired 6/6 light windows with wood surround-gable end; first story window 1/1 light with surround and entablature; recessed entrances covered by continuous complex roof; vertical board plinth.



OSPECCZ-1111

MISSOURI HISTORIC PROPERTY INVENTORY FORM

Reference No. Roll/Frame E-4

Historic Name Other Names

Rice, Craig; house

CountyAddressCity/Quad037 Cass809 E. PearlHarrisonville

Ownership Area(s) of Significance/Context(s)

private architecture

Significant Person(s) Significant Event Date(s)

Architect/Builder/Designer/Engineer

Architectural Style Vernacular Type

80 other 07 Gabled Ell

Construction Date Alteration Date(s)

c.1900-1905 0000

Owner's Name & Address (if different)

Historic Function Historic Subfunction Ancillary Structures

01 domestic 01A single dwelling

Resource Type No. of Stories

building

Structural Systems Exterior Wall Materials Other Materials

PR platform frame 21 clapboard 20 wood

Roof Shapes Roof Materials Roof Features

IG intersecting gable 63 asphalt

Foundation Materials Porches Plan
40 stone: 65 concrete LS L-shape

Description of Environment and Outbuildings

Located in a residential neighborhood featuring houses of various styles and construction dates.

Prepared by Organization Date

Millstein/Becker Architectural & Art Historical Research Jan'95
Kansas City, Missouri

Page No. 2

Continuation Sheet

Reference No.

Historic Name

County 037 Address 809 E. Pearl

T: History and Significance

Visually, it appears that this Gabled-ell type residence was constructed c. 1900-1905. Alterations have reduced the integrity of this residence.

2X: Further Description

The main facade faces north. Additional features include: fenestration of 6/6 light, sash-type windows, prominent gable end features paired windows; non-original addition to the east.

2Z: Sources of information



05ASOC] - 145

MISSOURI HISTORIC PROPERTY INVENTORY FORM

Reference No. Roll/Frame E-5

Historic Name Other Names

Hanchar, Mike; house

County **Address** City/Quad 900 E. Pearl Harrisonville 037 Cass

Ownership Area(s) of Significance/Context(s)

architecture private

Significant Event Date(s) Significant Person(s)

Architect/Builder/Designer/Engineer

Architectural Style Vernacular Type

51 Colonial Revival

Construction Date Alteration Date(s)

c. 1935-1940

Owner's Name & Address (If different)

Historic Function Historic Subfunction Ancillary Structures

01A single dwelling 01 domestic

No. of Storles Resource Type

building

Exterior Wall Materials Other Materials Structural Systems

22 shingles; 30 brick 20 wood PR platform frame

Roof Features Roof Shapes Roof Materials

GB gable 63 asphalt **DR** dormer

Foundation Materials **Porches** Plan

65 concrete ST stoop RC rectangle

Description of Environment and Outbuildings

Located in a residential neighborhood featuring houses of various styles and construction dates.

A gable roof detached garage is to the rear.

Organization Prepared by Date Jan '95

Millstein/Becker Architectural & Art Historical Research

Page No. 2

Reference No. Historic Name County Address 900 E. Pearl

T: History and Significance

Visually, it appears that this Colonial Revival style residence was constructed c. 1935-1940. This building retains a high degree of integrity.

2X: Further Description

Additional features include: semi-hexagonal oriel, through-the-cornice dormer; large gable dormer with paired windows; fenestration is 6/6 light, double=hung, sash windows; iron security door covers main entrance.



ALMOND THE

MISSOURI HISTORIC PROPERTY INVENTORY FORM

Reference No. Roll/Frame E-3

Historic Name Other Names

McIntyre, Tom; house

CountyAddressCity/Quad037 Cass903 E. PearlHarrisonville

Ownership Area(s) of Significance/Context(s)

private architecture

Significant Person(s) Significant Event Date(s)

Architect/Builder/Designer/Engineer

Architectural Style Vernacular Type

65 Bungalow (Airplane)

Construction Date Alteration Date(s)

c. 1910-1919

Owner's Name & Address (if different)

Historic Function Historic Subfunction Ancillary Structures

01 domestic 01A single dwelling

Resource Type No. of Stories

building 1 1/2

Structural SystemsExterior Wall MaterialsOther MaterialsPR platform frame21 clapboard; 22 shingle20 wood; 30 brick

Roof Shapes Roof Materials Roof Features

GB gable 63 asphalt

Foundation Materials Porches Plan

not visible FU full RC rectangle

Description of Environment and Outbuildings

Located in a residential neighborhood featuring houses of various styles and construction dates.

Prepared byOrganizationDateMillstein/BeckerArchitectural & Art Historical ResearchJan'95

Page No. 2

Reference No.

Historic Name

County 037 Address 903 E. Pearl

T: History and Significance

Visually, it appears that this airplane Bungalow was constructed c. 1910-1919. This residence retains a high degree of historic integrity.

2X: Further Description

The main facade faces north. Additional features include: fenestration of 9/1 light, sash-type windows with wood surround; full-width open porch with battered piers resting on brick base support a continuous gable roof; exposed roof rafters and brackets; open gable with decorative bracing; multi-light upper panel entrance.

2Z: Sources of Information



Mary Mary Town I want

MISSOURI HISTORIC PROPERTY INVENTORY FORM

Reference No. Roll/Frame R24

Historic Name

Other Names

County 037 Cass Address 904 E. Pearl Street City/Quad Harrisonville

Ownership

Area(s) of Significance/Context(s)

non-contributing

Significant Person(s)

Significant Event Date(s)

Architect/Builder/Designer/Engineer

Architectural Style

Vernacular Type

Construction Date

Alteration Date(s)

Owner's Name & Address (if different)

Historic Function

Historic Subfunction

Ancillary Structures

Resource Type

No. of Stories

Structural Systems

Exterior Wall Materials

Other Materials

Roof Shapes

Roof Materials

Roof Features

Foundation Materials

Porches

Pian

Description of Environment and Outbuildings

Prepared byMillstein/Becker

Organization

Architectural & Art Historical Research

Date May '95



Reference No. Roll/Frame E-2

Historic Name

Other Names

Dunmire, Del & Debbie; house

County 037 Cass

Address 905 E. Pearl

City/Quad Harrisonville

Ownership

Area(s) of Significance/Context(s)

private

architecture

Significant Person(s)

Significant Event Date(s)

Architect/Builder/Designer/Engineer

Architectural Style

Vernacular Type

80 other

49 undetermined vernacular

Construction Date

Alteration Date(s)

c. 1917-1920

0000

Owner's Name & Address (if different)

Historic Function

Historic Subfunction 01A single dwelling

Resource Type

No. of Stories

building

01 domestic

Exterior Wall Materials

Other Materials

21 clapboard

40 stone: 20 wood

Ancillary Structures

Roof Shapes OT other-bellcast

PR platform frame

Roof Materials

Roof Features

63 asphalt

DR dormer

Foundation Materials

Structural Systems

Porches

Plan

40 stone

FU full; SI side

RC rectangle

Description of Environment and Outbuildings

Located in a residential neighborhood featuring houses of various styles and construction dates.

Prepared by

Organization

Date

Millstein/Becker

Architectural & Art Historical Research

Tan '95

Page No. 2

Continuation Sheet

Reference No.

Historic Name

County 037 Address 905 E. Pearl

T: History and Significance

It appears that originally, this residence was design in the Colonial Revival style with a gambrel roof. A former occupant was Mrs. Laura Allen. The following alterations have reduced the integrity of the building: the altered roof and the enclosure of the front porch.

2X: Further Description

The main facade faces north. Additional features include: bellcast gambrel roof; fenestration of 6/1 light, sash-type windows; original open porch infilled with non-original siding and louvered windows; prominent gable dormer with gable returns and tripartite sash-type window; stone exterior chimney; non-original two-story rear addition.

2Z: Sources of Information

Irene Webster, Cass County Historical Society, Harrisonville, MO.



Reference No. Roll/Frame D-12

I was the same of the same of

Historic Name Other Names

Coburn, Chester ,Mrs.; house

County Address City/Quad 908 E. Pearl 037 Cass Harrisonville

Ownership Area(s) of Significance/Context(s)

private architecture

Significant Person(s) Significant Event Date(s)

Architect/Builder/Designer/Engineer

Architectural Style Vernacular Type

51 Colonial Revival

Construction Date Alteration Date(s)

c. 1929-1930

Owner's Name & Address (if different)

Historic Function Historic Subfunction **Ancillary Structures**

01 domestic 01A single dwelling

Resource Type No. of Stories

building

Structural Systems **Exterior Wall Materials** Other Materials

PR platform frame 22 shingles 20 wood

Roof Materials **Roof Features Roof Shapes**

GB gable 63 asphalt

Foundation Materials **Porches** Plan 65 concrete CB central bay CR cross

Description of Environment and Outbuildings

Located in a residential neighborhood featuring houses of various styles and construction dates.

Prepared by Organization Date Millstein/Becker Architectural & Art Historical Research Jan '95

Page No. 2

Reference No. Historic Name County Address 908 E. Pearl

T: History and Significance

Visually, it appears that this Colonial Revival style residence was constructed c. 1929-1930. The residence retains a high degree of integrity. A former occupant of this residence was M. E. Halcomb, a teacher and then was in the clothing business. It is very probable that Mr. Halcomb had the residence built.

2X: Further Description

The main facade faces south. Additional features include: fenestration of 8/12 and 6/6 lights, sash-type windows with shutter; flat roof curved portico with balustrade; entrance features fanlight and sidelight; denticulated cornice.

2Z: Sources of Information

Irene Webster, Cass County Historical Society.



12 1620 1 1100

MISSOURI HISTORIC PROPERTY INVENTORY FORM

Reference No. Roll/Frame D-11

Historic Name Other Names

vacant

CountyAddressCity/Quad037 Cass909 E. PearlHarrisonville

Ownership Area(s) of Significance/Context(s)

private architecture

Significant Person(s) Significant Event Date(s)

Architect/Builder/Designer/Engineer

Architectural Style Vernacular Type

80 other 49 undetermined vernacular

Construction Date Alteration Date(s)

c. 1870-1875 1935, 1966-1970,1994-1995

Owner's Name & Address (if different)

Historic Function Historic Subfunction Ancillary Structures

01 domestic 01A single dwelling

Resource Type No. of Stories

building

iding

Structural Systems Exterior Wall Materials Other Materials

BF balloon frame; 21 weatherboard 20 wood

PR platform frame

Roof Shapes Roof Materials Roof Features

IG intersecting gable; 63 asphalt GB gable

FT flat

Foundation Materials Porches Plan 65 concrete; 40 stone ST stoop IR irregular

Description of Environment and Outbuildings

Located in a residential neighborhood featuring houses of various styles and construction dates. House is situated on corner location.

Prepared by Organization Date

Millstein/Becker Architectural & Art Historical Research Jan'95

Page No. 2

Reference No.

Historic Name

County 037 Address 909 E. Pearl

T: History and Significance

This residence was originally an I-House. However, the many alterations and additions to the house as obscured the original design and therefore no longer retains its integrity. It appears that the original portion of the residence was constructed c. 1870-1875. A former occupant of this residence was the Crouch family. There is possibly a log cabin incorporated in this residence, however no documentation has been found to substantiate this.

2X: Further Description

Over the years this residence has had multiple additions. It appears that the original design for this house was that of an I-house. This original portion houses the main entrance. Additional features include: fenestration of 1/1 light, sash-type windows with wood surrounds, entablatures and shutters; projecting two-story end bay- west- has semi-hexagonal bay on first story and casement ribbon windows on the second story; exterior end chimney; large fix window with transom located on the second story over the main entrance; pediment supported by engaged columns over entrance; multi-light transom and sidelight; large rear addition with flat roof.

2Z: Sources of information

Irene Webster, Cass County Historical Society.



J. Hamilton C.

MISSOURI HISTORIC PROPERTY INVENTORY FORM

Reference No. Roll/Frame D-9

Other Names **Historic Name**

Hawkins, Jennifer: house

Address City/Quad County 1000 E. Pearl Harrisonville 037 Cass

Area(s) of Significance/Context(s) Ownership

architecture private

Significant Event Date(s) Significant Person(s)

Architect/Builder/Designer/Engineer

Burney, carpenter

Architectural Style Vernacular Type

65 Bungalow/Craftsman

Construction Date Alteration Date(s)

c. 1915-1920

Owner's Name & Address (If different)

Historic Function Historic Subfunction Ancillary Structures

01 domestic 01A single dwelling

No. of Stories Resource Type

building

Exterior Wall Materials Other Materials Structural Systems PR platform frame 61 stucco: 21 clapboard 20 wood: 50 metal

Roof Materials Roof Features Roof Shapes

GB gable 63 asphalt

Foundation Materials **Porches** Plan

OH one-half RC rectangle 65 concrete

Description of Environment and Outbuildings

Located in a residential neighborhood featuring houses of various styles and construction dates. Detached garage to the rear.

Prepared by Organization Date

Millstein/Becker Architectural & Art Historical Research Ian '95

Page No. 2

Reference No. Historic Name County Address 1000 E. Pearl

T: History and Significance

It appears that this Bungalow was constructed c. 1915-1920. Mr. Burney built this residence and 1002 E. Pearl for speculation. The residence retains a high degree of historic integrity.

2X: Further Description

This residence is similar in design to 1002 E. Pearl. The main facade faces south. Additional features include: 6/1 lights, double-hung, sash-type windows with wood surrounds and entablature; 4/1 sidelight flank main facade windows; gable roof porch supported by decorative stucco piers, gable over porch is open with decorative wood supports; exposed roof rafters.

2Z: Sources of Information

Irene Webster, Cass County Historical Society, Harrisonville



Reference No. Roll/Frame D-10

Historic Name Other Names

CountyAddressClty/Quad037 Cass1001 E. PearlHarrisonville

Ownership Area(s) of Significance/Context(s)

private architecture

Significant Person(s) Significant Event Date(s)

Architect/Builder/Designer/Engineer

Architectural Style Vernacular Type

80 other 07 Gabled Ell

Construction Date Alteration Date(s)

c. 1900-1905

Owner's Name & Address (if different)

Historic Function Historic Subfunction Ancillary Structures

01 domestic 01A single dwelling

Resource Type No. of Stories

building

Structural Systems Exterior Wall Materials Other Materials

PR platform frame 21 clapboard 20 wood

Roof Shapes Roof Materials Roof Features

IG intersecting gable 63 asphalt

OT- pyramidal

Foundation MaterialsPorchesPian40 stoneWA wrap-aroundLS L-shape

Description of Environment and Outbuildings

Located in a residential neighborhood featuring houses of various styles and construction dates.

Prepared by Organization Date
Millstein/Becker Architectural & Art Historical Research Jan'95

Page No. 2

Reference No. Historic Name County Address 1001 E. Pearl

T: History and Significance

Visually, it appears that this Gabled-Ell type residence was constructed c. 1900-1915. This residence retains a high degree of historic integrity.

2X: Further Description

The main facade faces north. Additional features include: full-width open porch with semi-hip roof supported by wooden Doric columns; closed balustrade; fenestration is 1/1 light, sash-type windows; square-butt shingle -gable end; gable return; intersecting gable and pyramidal roof.

2Z: Sources of Information



Reference No. Roll/Frame D-8

Commence of the second

Historic Name

Other Names Dotson, Karen; house

County 037 Cass **Address** 1002 E. Pearl City/Quad Harrisonville

Ownership

private

Area(s) of Significance/Context(s)

architecture

Significant Person(s)

Significant Event Date(s)

Architect/Builder/Designer/Engineer

Burney, carpenter

Architectural Style 65 Bungalow/Craftsman

Vernacular Type

Construction Date

Alteration Date(s)

c. 1915-1920

Owner's Name & Address (if different)

Historic Function

01 domestic

Historic Subfunction 01A single dwelling

Anciliary Structures

Resource Type

building

No. of Stories

Structural Systems

PR platform frame

Exterior Wall Materials

Other Materials

61 stucco 21 clapboard 20 wood

Roof Shapes

GB gable

Roof Materials

63 asphalt

Roof Features

Foundation Materials

Porches

Pian

65 concrete

OH one-half

RC rectangle

Description of Environment and Outbuildings

Located in a residential neighborhood featuring houses of various styles and construction dates. Detached garage to the rear.

Prepared by

Organization

Date

Millstein/Becker

Architectural & Art Historical Research

Jan '95

Page No. 2

Reference No. Historic Name County Address 037 1002 E. Pearl

T: History and Significance

It appears that this Bungalow was constructed c. 1915-1920. Mr. Burney, a carpenter built this residence and 1000 E. Pearl for speculation. The residence retains a high degree of historic integrity.

2X: Further Description

This residence is similar in design to 1000 E. Pearl. The main facade faces south. Additional features include: fenestration of 6/1 light, double-hung, sash-type windows with wood surrounds and entablature, 4/1 light sidelights flank main facade windows; exterior end chimney; gable roof porch supported by stucco piers; band coursing separates clapboard and stucco; one-story semi-hexagonal bay-east facade; non-original wrought iron stair railing.

2Z: Sources of Information

Irene Webster, Cass County Historical Society, Harrisonville, Mo.



ALL HOLL HEA

MISSOURI HISTORIC PROPERTY INVENTORY FORM

Reference No. Roll/Frame D-7

Historic Name

Other Names Hellwig, Jane; house

County 037 Cass Address 1003 E. Pearl City/Quad Harrisonville

Ownership

Area(s) of Significance/Context(s)

private

architecture

Significant Person(s)

Significant Event Date(s)

Architect/Builder/Designer/Engineer

Architectural Style

Vernacular Type

80 other

49 undetermined vernacular affinity

Construction Date

Alteration Date(s)

c. 1943

0000

Owner's Name & Address (if different)

Historic Function

Historic Subfunction 01A single dwelling

Ancillary Structures

01 domestic

on single and inte

Resource Type

No. of Stories

building

Exterior Wall Materials

Other Materials

Structural Systems PR platform frame

64 asbestos

55 aluminum

Roof Shapes

Roof Materials

Roof Features

GB gable

63 asphalt

Foundation Materials

Porches

Plan

65 concrete

St stoop

p T-plan

Description of Environment and Outbuildings

Located in a residential neighborhood featuring houses of various styles and construction dates. Three door detached garage to the rear.

Prepared by Millstein/Becker Organization

Architectural & Art Historical Research

Date Jan'95

Page No. 2

Continuation Sheet

Reference No.

Historic Name

County 037 Address 1003 E. Pearl

T: History and Significance

Visually, it appears that this residence was constructed c. 1943-1945. The building does not possess architectural significance.

2X: Further Description

The main facade faces north. Additional features include: fenestration of two horizontal lights over two lights, sash-type windows; concrete block exposed basement; non-original awning over entrance; non-original entrance and one-story addition to the east.

2Z: Sources of Information



Charles Carlot

MISSOURI HISTORIC PROPERTY INVENTORY FORM

Reference No. Roll/Frame D-6

Historic Name

Other Names Lyon, Debbie; house

County 037 Cass Address 1004 E. Pearl

City/Quad Harrisonville

Ownership

Area(s) of Significance/Context(s)

private

architecture

Significant Person(s)

Significant Event Date(s)

Architect/Builder/Designer/Engineer

Architectural Style

Vernacular Type

65 Bungalow/Craftsman

Alteration Date(s)

Construction Date c. 1920

Owner's Name & Address (if different)

Historic Function

Historic Subfunction

Ancillary Structures 01A single dwelling

Resource Type

01 domestic

No. of Stories

building

Structural Systems

Exterior Wall Materials PR platform frame 22 decorative shingle

Roof Materials Roof Shapes

63 asphalt CG clipped gable

Foundation Materials **Porches** Plan

40 stone R1 recessed 1 story RC rectangle

Description of Environment and Outbuildings

Located in a residential neighborhood featuring houses of various styles and construction dates. Detached garage to the rear.

Prepared by Millstein/Becker Organization

Architectural & Art Historical Research

Date Jan '95

Other Materials

20 wood, 30 brick

Roof Features

Page No. 2

Reference No.

Historic Name

County 037 Address 1004 E. Pearl

T: History and Significance

Visually, it appears that this residence, which features a modicum of the Craftsman style, was constructed c. 1920. The building retains a high degree of integrity.

2X: Further Description

The main facade faces south. Additional features include: 6/1 lights, double-hung, sash-type windows with wood surrounds and entablature; prominent exterior front chimney; recessed front half porch with continuous roof supported by battered columns resting on brick piers; front entrance centrally place and covered by a pediment supported by brackets; multi-light sidelights flank entrance; three vertical light upper panel in entrance; exposed stone foundation; jerkinhead or clipped gable type roof.

2Z: Sources of Information



activity the

MISSOURI HISTORIC PROPERTY INVENTORY FORM

Reference No. Roll/Frame R25

Historic Name Other Names

County Address City/Quad 037 Cass 1005 E. Pearl Street Harrisonville

Ownership Area(s) of Significance/Context(s)

non-contributing

Significant Person(s) Significant Event Date(s)

Architect/Builder/Designer/Engineer

Architectural Style Vernacular Type

Construction Date Alteration Date(s)

Owner's Name & Address (if different)

Historic Function Historic Subfunction Ancillary Structures

Resource Type No. of Stories

Structural Systems Exterior Wall Materials Other Materials

Roof Shapes Roof Materials Roof Features

Foundation Materials Porches Plan

Description of Environment and Outbuildings

Prepared by Organization Date
Millstein/Becker Architectural & Art Historical Research May '95



O'-11-17 -15. 1

MISSOURI HISTORIC PROPERTY INVENTORY FORM

Reference No. Roll/Frame D-5

Other Names **Historic Name**

Buford, Bob; house

Address Clty/Quad County 037 Cass 1006 E. Pearl Harrisonville

Area(s) of Significance/Context(s) Ownership

architecture private

Significant Person(s) Significant Event Date(s)

Architect/Builder/Designer/Engineer

Webster, Dale; builder

Architectural Style Vernacular Type

53 Tudor Revival

Construction Date Alteration Date(s)

c. 1925-1929

Owner's Name & Address (If different)

Historic Function Historic Subfunction Ancillary Structures

01 domestic 01A single dwelling

No. of Stories Resource Type

building

Structural Systems **Exterior Wall Materials** Other Materials

PR platform frame 61 stucco 20 wood

Roof Materials Roof Features Roof Shapes

GB gable 63 asphalt

Foundation Materials **Porches** Plan

65 concrete IR irregular

Description of Environment and Outbuildings

Located in a residential neighborhood featuring houses of various styles and construction dates.

Prepared by Organization Date Jan '95

Millstein/Becker Architectural & Art Historical Research

MISSOURI HISTORIC PROPERTY INVENTORY FORM

Page No. 2

Continuation Sheet

Reference No.

Historic Name

County 037 Address 1006 E. Pearl

T: History and Significance

Visually, it appears that this residence, which features a modicum of Tudor Revival style elements, was constructed c. 1925-1929. The builder for this residence was Dale Webster. The building retains a high degree of integrity.

2X: Further Description

The main facade faces south. Additional features include: fenestration is 6/1 lights, sash-type windows with wood surrounds; false half-timbering in double gable; projecting central gable housing main entrance, upper panel light in entrance; wooden door with door surround and entablature; end chimney; non-original multiple rear additions.

2Z: Sources of Information

Irene Webster, Cass County Historical Society, Harrisonville, Mo.



041 W 30 2 158

MISSOURI HISTORIC PROPERTY INVENTORY FORM

Reference No. Roll/Frame D-4

Historic Name Other Names

Weddington, Billy and Wieber, Jim; house

County **Address** City/Quad 037 Cass 1100 E. Pearl Harrisonville

Area(s) of Significance/Context(s) Ownership

architecture private

Significant Person(s) Significant Event Date(s)

Architect/Builder/Designer/Engineer

Architectural Style Vernacular Type

22 Bungaloid

Construction Date Alteration Date(s)

0000 c.1910-1919

Owner's Name & Address (if different)

Historic Subfunction **Anciliary Structures Historic Function**

01A single dwelling 01 domestic

No. of Stories Resource Type

1 1/2 building

Exterior Wall Materials Other Materials Structural Systems

PR platform frame 61 stucco 20 wood

Roof Materials **Roof Features Roof Shapes**

DR dormer GB gable 63 asphalt

Foundation Materials **Porches** Pian

65 concrete FU full RC rectangle

Description of Environment and Outbuildings

Detached garage, stone retaining wall on portion of property.

Located in a residential neighborhood featuring houses of various styles and construction dates.

Prepared by Organization Date Ian'95

Millstein/Becker Architectural & Art Historical Research

Page No. 2

Reference No.

Historic Name

County 037 Address 1100 E. Pearl

T: History and Significance

Visually, it appears that this Bungaloid residence was constructed c. 1910-1919. A former occupant of this residence was the Chamberlain family. Alterations to the original porch reduces to a lesser degree the historic integrity for this building.

2X: Further Description

The main facade faces south. Additional features include: shed dormer with 6/1 lights, sash-type windows; open full-width porch with continuous roof; fenestration is 6/1 lights with wood surrounds and entablatures; non-original porch posts, balustrades and steps; one-story non-original addition to the west.

2Z: Sources of Information

Irene Webster, Cass County Historical Society, Harrisonville, Mo.



05/2002 - 191

MISSOURI HISTORIC PROPERTY INVENTORY FORM

Reference No. Roll/Frame D-4

Historic Name

Other Names Lucas, John; house

County 037 Cass Address 1106 E. Pearl

City/Quad Harrisonville

Ownership

Area(s) of Significance/Context(s)

private

architecture

Significant Person(8)

Significant Event Date(s)

Architect/Builder/Designer/Engineer

Architectural Style

Vernacular Type 22 Bungaloid

Construction Date

Alteration Date(s)

c.1910-1919

0000

Owner's Name & Address (if different)

Historic Function

Historic Subfunction

Ancillary Structures

01 domestic

01A single dwelling

Resource Type

No. of Stories

building

Exterior Wall Materials

61 stucco

Other Materials

20 wood

Roof Shapes

PR platform frame

Roof Materials

Roof Features

GB gable

63 asphalt

DR dormer

Foundation Materials

Structural Systems

Porches

Plan

65 concrete

FU full

RC rectangle

Description of Environment and Outbuildings

Detached garage, stone retaining wall on portion of property.

Located in a residential neighborhood featuring houses of various styles and construction dates.

Prepared by Millstein/Becker Organization

Architectural & Art Historical Research

Date Jan'95

Page No. 2

Reference No.

Historic Name

County 037 Address 1106 E. Pearl

T: History and Significance

Visually, it appears that this Bungaloid residence was constructed c. 1910-1919. A former occupant of this residence was the Chamberlain family. Alterations to the original porch reduces to a lesser degree the historic integrity for this building.

2X: Further Description

The main facade faces south. Additional features include: shed dormer with 6/1 lights, sash-type windows; open full-width porch with continuous roof; fenestration is 6/1 lights with wood surrounds and entablatures; non-original porch posts, balustrades and steps; one-story non-original addition to the west.

2Z: Sources of Information

Irene Webster, Cass County Historical Society, Harrisonville, Mo.



COMP DE TURO

MISSOURI HISTORIC PROPERTY INVENTORY FORM

Reference No. Roll/Frame A13

Historic Name

Other Names
Cook, Chris; house

County

Address

City/Quad

037 Cass

1100 Pine Street

Harrisonville

Ownership

private

Area(s) of Significance/Context(s)

architecture

Significant Person(s)

Significant Event Date(s)

Architect/Builder/Designer/Engineer

Architectural Style

Vernacular Type

45 Queen Anne (elements)

Alteration Date(s)

Construction Date c. 1900

0000

Owner's Name & Address (If different)

Historic Function

01 domestic

Historic Subfunction

Ancillary Structures

01A single dwelling

Resource Type

building

No. of Stories

2

Structural Systems

PR platform frame

Exterior Wall Materials

21 clapboard

Other Materials

20 wood; 25 shingle

(painted)

Roof Shapes

GB gable; SD shed

Roof Materials

63 asphalt

Roof Features

Foundation Materials

65 concrete (?)

Porches

Plan IR irregular

Description of Environment and Outbuildings

Located in a residential neighborhood featuring houses of various styles and construction dates.

Prepared by Millstein/Becker Organization

Date

Architectural & Art Historical Research

Jan. '95

Page No. 2

Reference No.

Historic Name

County 037 Cass Address 1100 Pine St.

T: History and Significance

Visually, it appears that this home was constructed c. 1900. The porch and rear alterations reduce the property's historic integrity.

2X: Further Description

The main elevation face's south. Additional features include non-original off-centered entry; one/one double-hung, sash and non-original fixed fenestration with wood surrounds; polygonal bay, south facade; shingles in gable end; non-original addition, north elevation. Original porch at main facade has been enclosed.

2Z: Sources of Information



151-202 - 1101

MISSOURI HISTORIC PROPERTY INVENTORY FORM

Reference No. Roll/Frame D-2

Historic Name Other Names

CountyAddressCity/Quad037 Cass1106 PineHarrisonville

Ownership Area(s) of Significance/Context(s)

private architecture

Significant Person(s) Significant Event Date(s)

Architect/Builder/Designer/Engineer

Architectural Style Vernacular Type

80 other 49 undetermined vernacular

Construction Date Alteration Date(s)

c. 1890-1899 0000

Owner's Name & Address (if different)

Historic Function Historic Subfunction Ancillary Structures

01 domestic 01A single dwelling 1

Resource Type No. of Stories

building

Structural Systems Exterior Wall Materials Other Materials

BF balloon frame 21 clapboard 20 wood

Roof Shapes Roof Materials Roof Features

Cm complex 63 asphalt

Foundation Materials Porches Plan
40 stone; 65 concrete St stoop; SU sun IR irregular

Description of Environment and Outbuildings

Located in a residential neighborhood featuring houses of various styles and construction dates. Detached garage

Prepared by Organization Date
Millstein/Becker Architectural & Art Historical Research Jan'95

Page No. 2

Reference No.

Historic Name

County 037 Address 1106 Pine

T: History and Significance

Visually, it appears that this residence was constructed c. 1890-1899. Originally, the residence was designed as a Gabled Ell type. However, with the alterations of the screened porch and the one-story addition, the properties historic integrity has been reduced.

2X: Further Description

It appears that the original design for this residence was a Gabled-Ell. The one-story addition and the screened porch has altered the original design. Additional features include: fenestration of 1/1 light, sash-type windows with surrounds and entablature; non-original shutters; pent roof over entrance; non-original screened porch with shed roof; exposed stone and concrete basement.

2Z: Sources of Information



05 NE 202 - 166

MISSOURI HISTORIC PROPERTY INVENTORY FORM

Reference No. Roll/Frame A12

Historic Name Other Names

Santee, Kevin; house

CountyAddressClty/Quad037 Cass1200 Pine StreetHarrisonville

Ownership Area(s) of Significance/Context(s)

private architecture

Significant Person(s) Significant Event Date(s)

Architect/Builder/Designer/Engineer

Architectural Style
80 other

Vernacular Type
49 undetermined

Construction Date Alteration Date(s)

c. 1900-1910 0000

Owner's Name & Acidress (if different)

Historic Function Historic Subfunction Ancillary Structures

01 domestic 01A single dwelling 1

Resource Type No. of Stories

building 1 3/4

StructuralSystemsExteriorWallMaterialsOtherMaterialsPR platform frame55 aluminum20 wood; 65 concrete

Roof Shapes Roof Materials Roof Features

GM gambrel; SD shed 63 asphalt DR dormer

Foundation Materials Porches Plan 40 stone (cast) FU full IR irregular

Description of Environment and Outbuildings

Located in a residential neighborhood featuring houses of various styles and construction dates. Detached two-bay gable roof garage.

Prepared by Organization Date
Millstein/Becker Architectural & Art Historical Research Jan. '95

Page No. 2

Reference No.

Historic Name

County 037 Cass Address 1200 Pine St.

T: History and Significance

An occupant of this home was the Andrews family. Visually, it appears that this home was constructed c. 1900-1910. The alterations, including roof and porch modifications, reduce the property's historic integrity.

2X: Further Description

The main elevation faces south. Additional features include centered main entry; full-width porch with Classically-inspired columns on pressed-stone piers; six/one double hung, sash fenestration; continuous shed roof dormer, south elevation; non-original addition, north elevation.

2Z: Sources of Information



CINCOC-WE

MISSOURI HISTORIC PROPERTY INVENTORY FORM

Reference No. Roll/Frame A11

Historic Name

Other Names

Clatworthy, Tom; house

County 037 Cass **Address**

City/Quad

1204 Pine Street

Harrisonville

Ownership

Area(s) of Significance/Context(s)

private

architecture

Significant Person(s)

Significant Event Date(s)

Architect/Builder/Designer/Engineer

Architectural Style

Construction Date

Vernacular Type

46 Shingle Style

Alteration Date(s)

c. 1895-1899

Owner's Name & Address (if different)

Historic Function

Historic Subfunction

Ancillary Structures

01 domestic

01A single dwelling

Resource Type

No. of Stories

building

2 1/2

Structural Systems

Exterior Wall Materials

Other Materials

PR platform frame

25 shingle painted

20 wood; 43 stone

Roof Shapes

Roof Materials

Roof Features

CM complex

63 asphalt

TW tower

Foundation Materials

40 stone

Porches FU full Plan IR irregular

Description of Environment and Outbuildings

Located in a residential neighborhood featuring houses of various styles and construction dates. Detached two-bay gabled roof garage.

Prepared by

Organization

Date

Millstein/Becker Architectural & Art Historical Research

Ian. '95

Page No. 2

Reference No.

Historic Name

County 037 Cass Address 1204 Pine St.

T: History and Significance

An early occupant of this home was H. R. Pearson, Sr., who was in the grocery business. Visually, it appears that this home was constructed c. 1895-1899. It retains a high degree of historic integrity.

2X: Further Description

The main elevation faces south. Additional features include a full-width porch with prominent stone piers that has been partially screened-in; off-centered, double-door entrance with wide transom; one/one double-hung, sash fenestration with wood surrounds; imbrication; tower bay with pyramidal roof, non-original addition to rear elevation.

2Z: Sources of Information



ashsooz - la-

MISSOURI HISTORIC PROPERTY INVENTORY FORM

Reference No. Roll/Frame A10

Historic Name Other Names

Runnenburger, Mary; house

Address County City/Quad 1300 Pine Street Harrisonville 037 Cass

Area(s) of Significance/Context(s) Ownership

architecture private

Significant Person(8) Significant Event Date(s)

Architect/Builder/Designer/Engineer

Vernacular Type Architectural Style

51 Colonial Revival

Construction Date Alteration Date(s)

c. 1925-1930

Owner's Name & Address (if different)

Historic Subfunction Historic Function **Ancillary Structures**

01A single dwelling 01 domestic

No. of Stories **Resource Type**

building 1 3/4

Exterior Wall Materials Other Materials Structural Systems

PR platform frame 21 clapboard 20 wood

Roof Shapes Roof Materials **Roof Features**

GM gambrel 63 asphalt DR dormer

Foundation Materials **Porches** Plan

65 concrete CB central bay RC rectangle

Description of Environment and Outbuildings

Located in a residential neighborhood featuring houses of various styles and construction dates. Detached one-bay gable garage to rear.

Organization Prepared by Date Jan. '95

Architectural & Art Historical Research Millstein/Becker

Page No. 2

Reference No. Historic Name County Address

037 Cass

1300 Pine St.

T: History and Significance

An early occupant of this home was Ernest Runnenburger. Visually, it appears that this home was constructed c. 1925-1930. It retains a high degree of historic integrity.

2X: Further Description

The main elevation faces south. Additional features include centered entry with gabled roof and wood piers; six/one double hung sash fenestration with wood surrounds; continuous shed roof dormer, south elevation; screened porch, east elevation; exterior brick chimney, west facade.

2Z: Sources of Information



CSASCOZ WE

MISSOURI HISTORIC PROPERTY INVENTORY FORM

Reference No. Roll/Frame A9

Other Materials

Historic Name Other Names

Burton, Larry; house

CountyAddressCity/Quad037 Cass1304 Pine StreetHarrisonville

Ownership Area(s) of Significance/Context(s)

private architecture

Significant Person(s) Significant Event Date(s)

Architect/Builder/Designer/Engineer

Architectural Style Vernacular Type

80 other 11 pyramid

Construction Date Alteration Date(s)

c. 1885-1889 0000

Owner's Name & Address (if different)

Historic Function Historic Subfunction Ancillary Structures

Exterior Wall Materials

01 domestic 01A single dwelling 0

Resource Type No. of Stories

building 1 1/2

Structural Systems

PR platform frame 21 clapboard 20 wood

Roof Shapes Roof Materials Roof Features

HP hipped; GB gable 63 asphalt DR dormer

Foundation Materials Porches Plan
43 limestone TQ three-quarter IR irregular

Description of Environment and Outbuildings

Located in a residential neighborhood featuring houses of various styles and construction dates.

Prepared by Organization Date
Millstein/Becker Architectural & Art Historical Research Ian. '95

Page No. 2

Reference No.

Historic Name

County 037 Cass Address 1304 Pine St.

T: History and Significance

A former occupant of this residence F. E. Runnenburger. The Runnenburger family was in the wholesale and retail furniture trade in addition to the undertaking and embalming business. Visually, it appears that this home was constructed c. 1885-1889. This home retains a high degree of historic integrity. The alterations, in themselves, may be historic; therefore the alterations have not obscured the original historic integrity

2X: Further Description

The main elevation faces south. Additional features include off-centered entrance; original wrap-around porch with lonic columns has been altered, eastern portion has been enclosed with casement-style fenestration; imbricated shingles at south facade; one/one double hung sash windows; arched dormer, south elevation; projecting bay, west facade.

22: Sources of Information
1895 Atlas of Harrisonville, Missouri
Irene Webster. Interview with authors, 6 March 1995.





MISSOURI HISTORIC PROPERTY INVENTORY FORM

Reference No. Roll/Frame B11

Historic Name Other Names

Caldwell, Donald L.; house

CountyAddressClty/Quad037 Cass101 N. Price AvenueHarrisonville

Ownership Area(s) of Significance/Context(s)

private architecture

Significant Person(s) Significant Event Date(s)

Architect/Builder/Designer/Engineer

Architectural Style
53 Tudor Revival elements
Vernacular Type
49 undetermined

Construction Date Alteration Date(s)

c. 1920 0000

Owner's Name & Address (If different)

Historic Function Historic Subfunction Ancillary Structures

01 domestic 01A single dwelling 0

Resource Type No. of Storles

building

•

Structural Systems Exterior Wall Materials
UD undetermined 40 stone 20 wood; 25 shingle

Roof ShapesRoof MaterialsRoof FeaturesGB gable63 asphaltDR dormers

Foundation Materials Porches Pian

40 stone LS L-shape

Description of Environment and Outbuildings

Located in a residential neighborhood featuring houses of various styles and construction dates. Sited on a large corner lot.

Prepared by Organization Date
Millstein/Becker Architectural & Art Historical Research Jan. '95

Page No. 2

Reference No.

Historic Name

County 037 Cass Address 101 N. Price Ave.

T: History and Significance

A former occupant of this home was the Coryell family. Mr. Coryell worked for the Highway Department. Visually, it appears that this house was constructed c. 1920. It retains a high degree of its historic integrity.

2X: Further Description

The main elevation faces west. Additional features include an arched, off-centered gabled entry with arched wood door; multipaned, double-hung, sash and casement fenestration; gabled dormers. Polychromatic limestone; stone chimneys at gable ends; paired lancet windows. Non-original rear addition.

2Z: Sources of Information



Carry Long

MISSOURI HISTORIC PROPERTY INVENTORY FORM

Reference No. Roll/Frame A-8

Historic Name Other Names

Tarwater, John K.; house

CountyAddressClty/Quad037 Cass205 N. Price AvenueHarrisonville

Ownership Area(s) of Significance/Context(s)

private architecture

Significant Person(s) Significant Event Date(s)

Architect/Builder/Designer/Engineer

Architectural Style Vernacular Type
80 other 01 American Four Square

Construction Date Alteration Date(s)

c. 1910-1916 0000

Owner's Name & Address (If different)

Historic Function Historic Subfunction Ancillary Structures

01 domestic 01A single dwelling 0

Resource Type No. of Stories

building 2 1/2

Structural Systems Exterior Wall Materials
PR platform frame 21 clapboard 40 stone; 20 wood

Roof ShapesRoof MaterialsRoof FeaturesHP hipped63 asphaltDR dormers

Foundation Materials Porches Plan

43 limestone FU Full RC rectangle

Description of Environment and Outbuildings

Located in a residential neighborhood featuring houses of various styles and construction dates.

Prepared by Organization Date
Millstein/Becker Architectural & Art Historical Research Jan. '95

V----- Cit- Mi-----i

Page No. 2

Reference No.

Historic Name

County 037 Cass Address 205 N. Price Ave.

T: History and Significance

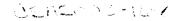
A former occupant of this home was Judge Smith, who resided here in the 1930s. Visually, it appears that this home was constructed c. 1910-1916. This residence retains a high degree of historic integrity.

2X: Further Description

The main elevation faces west. Additional features include off-centered entrance; full-width hipped roof porch with stone piers and rail; double-hung, sash-type fenestration with Prairie style glazing; cross, hipped roof dormers; carved wooden bracketing throughout eaves; non-original two bay clipped gable garage with breezeway and hipped dormer.

2Z: Sources of Information





MISSOURI HISTORIC PROPERTY INVENTORY FORM

Reference No. Roll/Frame A7

Historic Name

Other Names Keith, Glen E.; house

CountyAddressClty/Quad037 Cass301 N. Price AvenueHarrisonville

Ownership Area(s) of Significance/Context(s)

private architecture

Significant Person(s) Significant Event Date(s)

Architect/Builder/Designer/Engineer

Jones Brothers, builders

Architectural Style
80 other

Vernacular Type
21 composite

Construction Date Alteration Date(s)

c. 1890-1894

Owner's Name & Address (if different)

Historic Function Historic Subfunction Anciliary Structures

01 domestic 01A single dwelling 1

Resource Type No. of Stories

building 2 1/2

Structural Systems Exterior Wall Materials Other Materials

PR platform frame 22 shingle 20 wood

Roof ShapesRoof MaterialsRoof FeaturesHP hipped63 asphaltDR dormer; TW tower

Foundation Materials Porches Plan
40 stone ST stoop IR irregular

Description of Environment and Outbuildings

Located in a residential neighborhood featuring houses of various styles and construction dates. A two-bay, hipped roof garage with attached breezeway is located to the north of the main house.

Prepared byOrganizationDateMillstein/BeckerArchitectural & Art Historical ResearchJan. '95

Page No. 2

Reference No. Historic Name County Address 037 Cass 301 N. Price Ave.

T: History and Significance

The first verifiable occupant was Arthur Conger, in the abstract title business, c. 1894. It appears that another early occupant of this home was Dr. Edward Jones, a physician. Visually, it appears that this home was constructed c. 1890-1894. It retains a high degree of historic integrity.

2X: Further Description

The main elevation faces west. Additional features include an off-centered entry with multi-paned sidelights; non-original wrought-iron balcony above main entrance; one/one double-hung and casement fenestration with shutters; hipped dormers; multiple brick chimneys.

2Z: Sources of Information
1895 Atlas of Harrisonville, Missouri
Irene Webster. Interview with authors, 6 March 1995.





Reference No. Roll/Frame H-4

Historic Name Other Names

Address City/Quad County 302 W. Wall 037 Cass Harrisonville

Area(s) of Significance/Context(s) Ownership

architecture private

Significant Person(s) Significant Event Date(s)

Architect/Builder/Designer/Engineer

Architectural Style Vernacular Type

44 Eastlake

Construction Date Alteration Date(s)

c.1888-1895 0000

Owner's Name & Address (if different)

Historic Function Historic Subfunction Ancillary Structures

01 domestic 01A single dwelling

No. of Stories Resource Type

building

Other Materials **Exterior Wall Materials** Structural Systems

PR platform frame 64 asbestos siding 20 wood

Roof Materials Roof Features Roof Shapes

63 asphalt CM complex

Foundation Materials Porches Plan FU full LS L-shape 40 stone

Description of Environment and Outbuildings

Located in a residential neighborhood featuring houses of various styles and construction dates. Detached garage to the rear.

Organization Prepared by Date

Architectural & Art Historical Research Millstein/Becker Jan '95

Page No. 2

Reference No. Historic Name County Address 037 302 W. Wall

T: History and Significance

Visually, it appears that this Eastlake style residence was constructed c. 1888-1895. Although the building has been covered with siding much of the original integrity has been retained.

2X: Further Description

The main facade faces south. Additional features include: non-original asbestos siding; 1/1 light, double-hung, sash windows with surrounds and entablature; semi-hip roof full-width porch with turned posts, spindlework frieze and incised brackets; incised decorative truss with spindlework in gables; Queen Anne window first story; main entrance covered by non-original modern storm door; exposed stone basement; non-original rear addition.



CSHCCOE - 15

MISSOURI HISTORIC PROPERTY INVENTORY FORM

Reference No. Roll/Frame H-5

Historic Name Other Names

Harrisonville Head Start Center/West Central

Community Action Agency; house

CountyAddressClty/Quad037 Cass304 W. WallHarrisonville

Ownership Area(s) of Significance/Context(s)

private architecture

Significant Person(s) Significant Event Date(s)

Architect/Builder/Designer/Engineer

Architectural Style Vernacular Type

80 other 07 Gabled Ell

Construction Date Alteration Date(s)

c.1900-1905 0000

Owner's Name & Address (if different)

Historic Function Historic Subfunction Ancillary Structures

01 domestic 01A single dwelling

Resource Type No. of Stories

building

Structural Systems Exterior Wall Materials Other Materials

PR platform frame 64 asbestos 20 wood

Roof Shapes Roof Materials Roof Features

IG intersecting gable 63 asphalt

Foundation Materials Porches Plan
65 concrete OH one-half; SI side LS L-shape

Description of Environment and Outbuildings

Located in a residential neighborhood featuring houses of various styles and construction dates.

Prepared byOrganizationDateMillstein/BeckerArchitectural & Art Historical ResearchJan'95

Page No. 2

Reference No. Historic Name County Address 304 W. Wall

T: History and Significance

Visually, it appears that this Gabled Ell vernacular type residence was constructed c. 1900-1905. The alterations to the front porch and the addition of siding has reduce the degree of integrity of the building.

2X: Further Description

Main facade faces south. Additional features include: 1/1 light; double-hung, sash windows with surrounds and entablature; non-original modern storm door covers main entrance; one-half porch with flat roof; porch roof supported square columns, non-original balustrade, stair and ramp railing; non-original side porch with low pitch gable roof; interior brick chimney-center ridge.



CSASCOZ-ITH

MISSOURI HISTORIC PROPERTY INVENTORY FORM

Reference Roll/Frame R28

Historic Name Other Names

Wall Street Office Building

CountyAddressCity/Quad037 Cass305 W. Wall StreetHarrisonville

Ownership Area(s) of Significance/Context(s)

non-contributing

Significant Person(s) Significant Event Date(s)

Architect/Builder/Designer/Engineer

Architectural Style Vernacular Type

Construction Date Alteration Date(s)

Owner's Name & Address (If different)

Historic Function Historic Subfunction Ancillary Structures

Resource Type No. of Stories

Structural Systems Exterior Wall Materials Other Materials

Roof Shapes Roof Materials Roof Features

Foundation Materials Porches Pian

Description of Environment and Outbuildings

Prepared by Organization Date
Millstein/Becker Architectural & Art Historical Research May '95



211-5002-112

MISSOURI HISTORIC PROPERTY INVENTORY FORM

Reference No. Roll/Frame H-7

Other Names **Historic Name** Hight, Mr. & Mrs. Charles W.; house Spencer Hall

City/Quad **Address** County Harrisonville 037 Cass 402 W. Wall

Area(s) of Significance/Context(s) Ownership

architecture private

Significant Person(s) Significant Event Date(s)

Architect/Builder/Designer/Engineer

Architectural Style Vernacular Type 01 American Four Square 80 other

Construction Date Alteration Date(s)

1916

Owner's Name & Address (if different)

Historic Function Historic Subfunction **Ancillary Structures**

01A single dwelling 01 domestic

No. of Stories Resource Type

2 1/2 building

Exterior Wall Materials Other Materials Structural Systems

PR platform frame 61 stucco; 40 stone; 20 wood

22 shingle

Roof Materials Roof Features Roof Shapes

HP hipped 63 asphalt DR dormer

Plan Foundation Materials **Porches** 40 stone; 65 concrete CB central; SI side SQ square

Description of Environment and Outbuildings

Located in a residential neighborhood featuring houses of various styles and construction dates.

Prepared by Organization Date Jan '95

Architectural & Art Historical Research Millstein/Becker

Page No. 2

Reference No. Historic Name County Address 037 402 W. Wall

T: History and Significance

This residence was constructed in 1916 for Mr. and Mrs. Charles W. Hight. At the time of its construction, it was considered to be the "handsomest in Cass county". The building was designed and planned by Earl B. Ferrel and Gus Handley of the contracting firm of Ferrel & Handley, Belton, Mo. The foundation for the residence was completed by Jacob H. Davis, Harrisonville. Others who worked on the building were: L. Payne, Belton and J. M. Hunt, Clem Jones, Evarts. S. Jones and F. E. Webster, Harrisonville. The stone and concrete work was done by Jacob H. Davis. The interior featured dark furned oak, mahogany doors and fireplace with Rockwood tile front. When completed the house cost \$15,000 to construct. The roof of the east porch was designed for a conservatory, with parapets of built-in flower boxes.

In 1960, the property including the house was purchased by St. Peter's Episcopal church. The building was named :The Robert Nelson Spencer Hall:, named for the beloved Bishop Spencer who always did so much for the growth and the good of St. Peter's church.

2X: Further Description

The main facade faces south. Additional features include: 8/1 light, double-hung, sash windows with surrounds; hip dormer with tripartite sash window; terra cotta tile ridge coping; central bay porch with hip roof supported by stone piers; main entrance-multi-light door with multi-light sidelight; two-story stone pilasters visually separates the main facade into bays; one-story, flat roof side porch with closed balustrade(east); porch entrance placed in a segmental arch opening; entrance is multi-light with sidelights.

2Z: Sources of Information

<u>Cass County Democrat</u>, February 24, 1916, p. 1. Scrapbook, Cass County Historical Society.



Reference No. Roll/Frame H-8

Historic Name Other Names

Cochran, S. L.; house

CountyAddressClty/Quad037 Cass405 W. WallHarrisonville

Ownership Area(s) of Significance/Context(s)

private architecture

Significant Person(s) Significant Event Date(s)

Architect/Builder/Designer/Engineer

Architectural Style
80 other

Vernacular Type
21 Composite

Construction Date Alteration Date(s)

c.1900-1905

Owner's Name & Address (if different)

Historic Function Historic Subfunction Ancillary Structures

01 domestic 01A single dwelling

Resource Type No. of Stories

building

Structural Systems Exterior Wall Materials Other Materials

PR platform frame 30 brick; 22 shingle 20 wood

Roof Shapes Roof Materials Roof Features

CM complex 63 asphalt DR dormer

Foundation Materials Porches Plan
40 stone WA wrap-around IR irregular

Description of Environment and Outbuildings

Located in a residential neighborhood featuring houses of various styles and construction dates.

Prepared by Organization Date
Millstein/Becker Architectural & Art Historical Research Jan'95

Page No. 2

Reference No. Historic Name County Address 037 405 W. Wall

T: History and Significance

Visually, it appears that this Composite vernacular type residence was constructed c. 1900-1905. This residence retains a high degree of integrity.

2X: Further Description

The main facade faces north. Additional features include: wrap-around porch with semi-hip roof supported by Doric columns resting on brick base; cut stone trim tops base; main entrance is a single light door; 1/1 light, double-hung, sash windows with stone lug sills; paired windows with surround in gable dormers; exposed stone basement; open balustrade on main porch; semi-hexagonal bay to the east; screened rear porch.



Reference No. Roll/Frame H-6

Historic Name Other Names

Address City/Quad County 407 W. Wall Harrisonville 037 Cass

Ownership Area(s) of Significance/Context(s)

architecture private

Significant Event Date(s) Significant Person(s)

Architect/Builder/Designer/Engineer

Architectural Style Vernacular Type 80 other 21 Composite

Construction Date Alteration Date(s)

0000 c. 1880-1889

Owner's Name & Address (if different)

Historic Function Historic Subfunction Ancillary Structures

01 domestic 01A single dwelling

No. of Stories Resource Type

building

Exterior Wall Materials Other Materials Structural Systems

64 asbestos; 22 shingle 20 wood PR platform frame

Roof Materials **Roof Features Roof Shapes**

CM complex 63 asphalt

Porches Plan Foundation Materials IR irregular 40 stone WA wrap-around

Description of Environment and Outbuildings

Located in a residential neighborhood featuring houses of various styles and construction dates. Two bay detached garage to the rear.

Organization Prepared by Date Jan '95

Architectural & Art Historical Research Millstein/Becker

Page No. 2

Reference No. Historic Name County Address 037 407 W. Wall

T: History and Significance

Visually, it appears that this Composite vernacular type residence was constructed c. 1880-1889. The porch alterations and addition of asbestos shingles have reduced the properties integrity.

2X: Further Description

The main facade faces north. Additional features include: 1/1 light, double-hung, sash windows with surrounds and entablatures; wrap-around porch with semi-hip roof; Doric columns support porch roof; non-original second story porch with turned post supporting semi-hip roof; asphalt shingles in gable ends; gable returns; interior brick chimney; non-original rear addition; exposed stone basement.



Reference No. Roll/Frame H-9

Historic Name Other Names

Scruggs, William; house Bockelman, Donald; house

CountyAddressClty/Quad037 Cass501 W. WallHarrisonville

Ownership Area(s) of Significance/Context(s)

private architecture

Significant Person(s) Significant Event Date(s)

Architect/Builder/Designer/Engineer

Architectural Style Vernacular Type

45 Queen Anne

Construction Date Alteration Date(s)

1891 1987-1991 Owner's Name & Address (If different)

Historic Function Historic Subfunction Ancillary Structures

01 domestic 01A single dwelling 1

Resource Type No. of Storles

building

Structural Systems Exterior Wall Materials Other Materials

PR platform frame 21 clapboard; 22 shingle 20 wood

Roof ShapesRoof MaterialsRoof FeaturesCM complex63 asphaltTW turret; DR dormer

Foundation Materials Porches Plan
40 stone R2 recessed 2nd story IR irregular

Description of Environment and Outbuildings

Located on a corner lot in a residential neighborhood featuring houses of various styles and construction dates. Two-story, clipped gable roof carriage house to the rear of property.

Prepared byOrganizationDateMillstein/BeckerArchitectural & Art Historical ResearchJan '95

Page No. 2

Reference No. Historic Name County Address 037 501 W. Wall

T: History and Significance

William Scruggs, an earlier Harrisonville businessman purchased the lot this residence is situated in 1891 from Walter Brown. Shortly after the residence was constructed for him. In 1904 Scruggs sold the house to Hattie Brown. There were nine owners following Brown. In 1987, Don Bockelman acquired the property and undertook a large restoration project, completing his project in 1991. During this project, the design for the house was changed to Queen Anne. Originally the design was that of a Gabled-Ell.

2X: Further Description

The main facade faces north. Additional features include: 1/1 light, double-hung, sash windows with ornate surrounds and entablatures; first story-clapboard; second story and gables clad in shingles including square butt and scallop; alternating circle and rectangular panel motif in vergeboard; ornate collar braces; non-original two-story, open porch with turned posts, spindlework frieze and open balustrade; two-story conical roof porch-non-original; two-story canted bay to the west; exposed stone basement; continuous roof rear porch with turned post, spindlework frieze and open balustrade; gable dormer over rear porch.

2Z: Sources of Information

Files, Cass County Historical Society, Harrisonville, MO.



12/2 - 11/10

MISSOURI HISTORIC PROPERTY INVENTORY FORM

Reference No. Roll/Frame R29

Historic Name

Other Names
First Baptist Church

County 037 Cass Address 504 W. Wall Street City/Quad Harrisonville

Ownership

Area(s) of Significance/Context(s)

non-contributing

Significant Person(s)

Significant Event Date(s)

Architect/Builder/Designer/Engineer

Architectural Style

Vernacular Type

Construction Date

Alteration Date(s)

Owner's Name & Address (if different)

Historic Function

Historic Subfunction

Anciliary Structures

Resource Type

No. of Stories

Structural Systems

Exterior Wall Materials

Other Materials

Roof Shapes

Roof Materials

Roof Features

Foundation Materials

Porches

Pian

Description of Environment and Outbuildings

Prepared by Millstein/Becker

Organization

Architectural & Art Historical Research

Date May '95



1212 1000-111

MISSOURI HISTORIC PROPERTY INVENTORY FORM

Reference No. Roll/Frame H-10

Historic Name Other Names

Krans, Kenneth; house

CountyAddressCity/Quad037 Cass505 W. WallHarrisonville

Ownership Area(s) of Significance/Context(s)

private architecture

Significant Person(s) Significant Event Date(s)

Architect/Builder/Designer/Engineer

Architectural Style Vernacular Type

80 other 07 Gabled -Ell

Construction Date Alteration Date(s)

c. 1890-1900 0000

Owner's Name & Address (if different)

Historic Function Historic Subfunction Ancillary Structures

01 domestic 01A single dwelling

Resource Type No. of Stories

building

Structural Systems Exterior Wall Materials Other Materials

PR platform frame 61 stucco; 22 shingle 20 wood

Roof Shapes Roof Materials Roof Features

CM complex 63 asphalt

Foundation Materials Porches Plan
40 stone WA wrap-around IR irregular

Description of Environment and Outbuildings

Located in a residential neighborhood featuring houses of various styles and construction dates.

Prepared by Organization Date

Millstein/Becker Architectural & Art Historical Research Ian '95

Page No. 2

Reference No.

Historic Name

County 037 Address 505 W. Wall

T: History and Significance

Visually, it appears that this Gabled-Ell vernacular type residence was constructed c. 1890-1900. Additions and alterations to the porch has lessen the degree of integrity of this building. A former occupant of the building was the Idol family.

2X: Further Description

Main facade faces north. Additional features include: 1/1 light, double-hung, sash windows with surrounds; non-original wrap-around porch with flat roof supported by Doric columns; semi-hexagonal bay to the west; shingle gable end; non-original rear addition with semi-Mansard roof; secondary entrance covered by aluminum storm door; exposed stone basement; transom over main entrance.

2Z: Sources of Information

Irene Webster, Cass County Historical Society.



City Carrie and a

MISSOURI HISTORIC PROPERTY INVENTORY FORM

Reference No. Roll/Frame H-11

Other Names **Historic Name**

Burton, Timothy L.; house

Address City/Quad County 601 W. Wall Harrisonville 037 Cass

Ownership Area(s) of Significance/Context(s)

Significant Person(s) Significant Event Date(s)

Architect/Builder/Designer/Engineer

Architectural Style Vernacular Type

80 other 49 undetermined vernacular

Construction Date Alteration Date(s)

c,1920-1930 0000

Owner's Name & Address (If different)

Historic Function Historic Subfunction **Ancillary Structures**

01A single dwelling 01 domestic

No. of Stories **Resource Type**

building

Exterior Wall Materials Other Materials Structural Systems

21 clapboard 20 wood PR platform frame

Roof Materials **Roof Features** Roof Shapes

GB gable 63 asphalt

Foundation Materials Porches Plan

40 stone CB central bay RC rectangle

Description of Environment and Outbuildings

Located in a residential neighborhood featuring houses of various styles and construction dates.

Prepared by Organization Date Jan '95

Architectural & Art Historical Research Millstein/Becker

Page No. 2

Reference No. Historic Name County Address 037 601 W. Wall

T: History and Significance

Visually, it appears that this residence was constructed c. 1920-1930. It has no particular style of vernacular type. Due to the addition of the projecting entryway, this building no longer retains it original design and integrity.

2X: Further Description

Main entrance faces north. Additional features include: non-original projecting central gable vestibule; pressed stone exposed basement; three vertical light over one, double-hung, sash window; non-original multi-light entrance; non-original rear deck



Reference No. Roll/Frame R30

Employed The Comment of the

Historic Name

Other Names

County

Address

City/Quad

037 Cass

609 W. Wall Street

Harrisonville

Ownership

Area(s) of Significance/Context(s)

non-contributing

Significant Person(s)

Significant Event Date(s)

Architect/Builder/Designer/Engineer

Architectural Style

Vernacular Type

Construction Date

Alteration Date(s)

Owner's Name & Address (if different)

Historic Function

Historic Subfunction

Anciliary Structures

Resource Type

No. of Stories

Structural Systems

Exterior Wall Materials

Other Materials

Roof Shapes

Roof Materials

Roof Features

Foundation Materials

Porches

Pian

Description of Environment and Outbuildings

Prepared by Millstein/Becker Organization

Architectural & Art Historical Research

Date May '95



Reference No. Roll/Frame 1-2

Historic Name

Other Names Little, Wm.; house

County 037 Cass Address 701 W. Wall City/Quad Harrisonville

Ownership

private

Area(s) of Significance/Context(s)

architecture

Significant Person(s)

Significant Event Date(s)

Architect/Builder/Designer/Engineer

Architectural Style

80 other

Vernacular Type

07 Gabled Ell

Construction Date

c.1899

Alteration Date(s)

Owner's Name & Address (if different)

Historic Function

01 domestic

Historic Subfunction

01A single dwelling

Ancillary Structures

Resource Type

building

No. of Stories

Structural Systems

PR platform frame

Exterior Wall Materials

92 vinyl; 20 wood

Other Materials

Roof Shapes

IG intersecting gable

Roof Materials

Roof Features

Foundation Materials

40 stone

Porches OB other bay

63 asphalt

Plan IR irregular

Description of Environment and Outbuildings

Located in a residential neighborhood featuring houses of various styles and construction dates. A pyramidal roof garage with overhead door to the rear.

Prepared by

Organization

Date Ian'95

Millstein/Becker

Architectural & Art Historical Research

Page No. 2

Continuation Sheet

Reference No.

Historic Name

County 037 Address 701 W. Wall

T: History and Significance

Visually, it appears that this Gabled-Ell vemacular type residence was constructed c. 1899. Porch alterations have reduced the integrity of this building.

2X: Further Description

The main facade faces south. Additional features include: 1/1 light, double-hung, sash-type windows; large picture window with art glass transom- front facing gable; vertical board -gable end; incised decorative truss-gable end; entrance features an oval light; saw tooth banding runs at bottom of gable end-primary facade; Doric columns support shed roof porch; interior brick chimney-ridge; non-original rear addition.



and the control

MISSOURI HISTORIC PROPERTY INVENTORY FORM

Reference No. Roll/Frame 1-3

Historic Name Other Names

Dubois, Mary and Gladder, John; house

CountyAddressClty/Quad037 Cass703 W. WallHarrisonville

Ownership Area(s) of Significance/Context(s)

private architecture

Significant Person(s) Significant Event Date(s)

Architect/Builder/Designer/Engineer

Architectural Style Vernacular Type

80 other 07 Gabled Ell

Construction Date Alteration Date(s)

c. 1888-1890 0000

Owner's Name & Address (if different)

Historic Function Historic Subfunction Ancillary Structures

01 domestic 01A single dwelling

Resource Type No. of Stories

building

Structural Systems Exterior Wall Materials Other Materials

PR platform frame 21 clapboard; 22 shingle 20 wood

Roof Shapes Roof Materials Roof Features

IG intersecting gable 63 asphalt

Foundation Materials Porches Plan

40 stone CB central bay LS L-shape

Description of Environment and Outbuildings

Located in a residential neighborhood featuring houses of various styles and construction dates.

Prepared by Organization Date

Millstein/Becker Architectural & Art Historical Research Jan'95

Page No. 2

Reference No.

Historic Name

County 037 Address 703 W. Wall

T: History and Significance

Visually, it appears that this Gabled-Ell vernacular type residence was constructed c. 1888-1890. during the 1920s this building was used as the Harrisonville Hospital. The addition to the west has reduced the integrity of this building.

2X: Further Description

The main facade faces riorth. Additional features include: 1/1 light, double-hung, sash windows with wood surrounds and entablatures; two-story canted bay with hood; decorative shingle gable over bay; open central bay porch with shed roof supported by Doric columns; non-original second story, flat roof addition; original wrap-around porch partially enclosed at east end.

2Z: Sources of Information

Irene Webster, Cass County Historical Society, Harrisonville, MO.



12/10/2019 -193

MISSOURI HISTORIC PROPERTY INVENTORY FORM

Reference No. Roll/Frame 1-5

Other Names **Historic Name**

Knoche, Keith; house

Address City/Quad County 705 W. Wall Harrisonville 037 Cass

Ownership Area(s) of Significance/Context(s)

architecture private

Significant Person(s) Significant Event Date(s)

Architect/Builder/Designer/Engineer

Vernacular Type **Architectural Style**

80 other 07 Gabled Ell

Construction Date Alteration Date(s)

c. 1905-1910 0000

Owner's Name & Address (if different)

Historic Function Historic Subfunction **Ancillary Structures**

01A single dwelling 01 domestic

Resource Type No. of Storles

building

Exterior Wall Materials Other Materials Structural Systems 20 wood; 40 stone

65 asbestos PR platform frame

Roof Shapes Roof Materials Roof Features

IG intersecting gable 63 asphalt

Porches Plan Foundation Materials OB other bay LS L-shape 40 stone

Description of Environment and Outbuildings

Located in a residential neighborhood featuring houses of various styles and construction dates. Detached garage to the rear.

Organization Prepared by Date Architectural & Art Historical Research Millstein/Becker Ian '95

Page No. 2

Continuation Sheet

Reference No.

Historic Name

County 037 Address 705 W. Wall

T: History and Significance

Visually, it appears that this Gabled-Ell vernacular type residence was constructed c. 1905-1910. The alteration to the porch has reduced the integrity of the building to a lesser degree.

2X: Further Description

The main facade faces north. Additional features include: paired,1/1 light, double-hung, sash windows with surrounds and entablature on main facade; flat roof porch supported by battered piers resting on a pressed stone base; closed porch balustrade; porch enclosed with screen; multi-light non-original porch door; main entrance-vertical light upper panel.

2Z: Sources of Information



Reference No. Roll/Frame 1-4

Historic Name Dogget, E.; house Other Names
Bray, Jesse H.; house

County 037 Cass

Address 706 W. Wall City/Quad Harrisonville

Ownership

Area(s) of Significance/Context(s)

private

architecture

Significant Person(s)

Significant Event Date(s)

Architect/Builder/Designer/Engineer

Architectural Style

Vernacular Type

46 Shingle

Construction Date

Alteration Date(s)

c.1890-1894 0000

Owner's Name & Address (if different)

Historic Function

Structural Systems

Historic Subfunction

Ancillary Structures

01 domestic

01A single dwelling

No. of Stories

Resource Type

building

Exterior Wall Materials

Other Materials

21 clapboard; 22 shingle

20 wood

Roof Shapes

PR platform frame

Roof Materials

Roof Features

CM complex

63 asphalt

DR dormer; TW tower

·

Porches

Plan

Foundation Materials 40 stone

OB other bay

IR irregular

Description of Environment and Outbuildings

Located in a residential neighborhood featuring houses of various styles and construction dates. Residence is set back from the street and a stone retaining wall runs along the front of the property.

Prepared by Millstein/Becker

Organization

Date

Architectural & Art Historical Research

Kansas City, Missouri

Jan '95

Page No. 2

Reference No. Historic Name Co

County 037 Address 706 W. Wall

T: History and Significance

Visually, it appears that this Shingle style residence was constructed c. 1890-1894. The original occupant was possibly E. Dogget. Although there have been several addition to the rear, the residence retains a high degree of integrity. A former occupant of the house was the Leslie family.

2X: Further Description

The main facade faces south. Additional features include: mixed fenestration including 1/1 light and 8;1 light, double-hung, sash windows with surround and lugsills, continuous roof covers porch; wooden piers resting on stone base support an arcade frieze below porch roof; two-story conical roof tower consist of first story semi-octagonal clad in clapboard and second story rounded with square-butt shingles; large picture window with art glass transom located on first story of tower; shed roof dormer with sash window and iron balcony; exposed stone basement; gable end- secondary facade features a half-circle window; multiple non-original rear additions.

2Z: Sources of Information

Irene Webster, Cass County Historical Society 1895 Cass County Atlas.



Reference No. Roll/Frame 1-6

A ST grant Commence of the

Historic Name

Gwathmey, Joseph; house

Other Names Zaroor, Phillip; house

County

Address

City/Quad

037 Cass

800 W. Wall

Harrisonville

Ownership

Area(s) of Significance/Context(s)

private

architecture

Significant Person(s)

Significant Event Date(s)

Architect/Builder/Designer/Engineer

Architectural Style

Vernacular Type

51 Colonial Revival

Alteration Date(s)

Construction Date 1927

1960s, 1983

Owner's Name & Address (if different)

Historic Function

Historic Subfunction

Ancillary Structures

01 domestic

01A single family

Resource Type

No. of Stories

building

Structural Systems

PR platform frame

Exterior Wall Materials

Other Materials

30 brick; 61 stucco

20 wood

Roof Shapes

GM gambrel

Roof Materials 63 asphalt

Roof Features DR dormer

Porches

Plan

Foundation Materials not visible: 65 concrete

CB central bay

IR irregular

Description of Environment and Outbuildings

Located in a residential neighborhood featuring houses of various styles and construction dates. Stone retaining wall runs in front of property.

Prepared by

Organization

Date

Millstein/Becker

Architectural & Art Historical Research

Jan '95

Page No. 2

Reference No. Historic Name County Address
Gwathmey, Joseph;house 037 800 W. Wall

T: History and Significance

This Colonial Revival style residence was constructed by George Eavey, for Joseph Gwathmey in 1927. Sometime in the 1960s the house was converted to apartments. In 1983 The Zaroor family property and began a ten year restoration project. The prominent one-story addition on the west reduces the integrity of the building.

2X: Further Description

The main facade faces south. Additional features include: 6/1 lights, double-hung, sash windows; large shed donner; projecting gable entryway housing main entrance; clad in "yellow" brick; gable end, dormer and addition clad in stucco; one-story prominent addition with balustrade and oriel with multi-light windows; rear additions including a three-bay attached garage with overhead doors.

2Z: Sources of Information

Files, Cass County Historical Society.



Reference No. Roll/Frame R31

(C17210) - 15

Historic Name

Other Names

CountyAddressClty/Quad037 Cass801 W. Wall StreetHarrisonville

Ownership Area(s) of Significance/Context(s)

non-contributing

Significant Person(s) Significant Event Date(s)

Architect/Builder/Designer/Engineer

Architectural Style Vernacular Type

Construction Date Alteration Date(s)

Owner's Name & Address (if different)

Historic Function Historic Subfunction Anciliary Structures

Resource Type No. of Stories

Structural Systems Exterior Wall Materials Other Materials

Roof Shapes Roof Materials Roof Features

Foundation Materials Porches Pian

Description of Environment and Outbuildings

Prepared by Organization Date
Millstein/Becker Architectural & Art Historical Research May '95



Maria May 18

MISSOURI HISTORIC PROPERTY INVENTORY FORM

Reference No. Roll/Frame 1-7

Historic Name

Other Names

County 037 Cass Address 805 W. Wall

Clty/Quad Harrisonville

Ownership private

Area(s) of Significance/Context(s) architecture

Significant Person(s) Significant Event Date(s)

Architect/Builder/Designer/Engineer

Architectural Style

Vernacular Type 07 Gabled Ell

80 other

Alteration Date(s)

Construction Date

c. 1900-1905

Owner's Name & Address (If different)

Historic Function

Historic Subfunction 01A single dwelling **Anciliary Structures**

01 domestic

No. of Stories

Resource Type building

40 stone

1

Structural Systems

Exterior Wall Materials

Other Materials

PR platform frame

22 shingle

20 wood

Roof Shapes

Roof Materials

Roof Features

IG intersecting gable

Foundation Materials

63 asphalt

Porches OB other bay; Plan TS T-shape

Description of Environment and OutbuildingsLocated in a residential neighborhood featuring houses of various styles and construction dates. This residence is set back from the street and its main facade faces away from the street.

Prepared by Millstein/Becker **Organization**Architectural & Art Historical Research

Date Jan '95

Page No. 2

Reference No.

Historic Name

County 037 Address 805 W. Wall

T: History and Significance

Visually, it appears that this Gabled-ell type residence was constructed c. 1900-1905. A former occupant was H. E. Hull. The building retains much of its original design.

2X: Further Description

The main facade of this residence faces west, away from the street. Additional features include: three vertical lights over one, double-hung, sash windows with surrounds and entablature; paired windows-gable end; flat roof porch supported by wooden piers; balustrade features spoke motif; full exposed basement on the south; rear porch enclosed with multi-light; basement entrance faces south and is located in a segmental opening; interior brick chimney - center ridge.

2Z: Sources of Information

1912 Cass County Atlas.



Reference No. Roll/Frame R27

15-1-6-1-1-1

Historic Name

Other Names

County

Address

City/Quad

037 Cass

1000 E. Walnut Street

Harrisonville

Ownership

Area(s) of Significance/Context(s)

non-contributing

Significant Person(s)

Significant Event Date(s)

Architect/Builder/Designer/Engineer

Architectural Style

Vernacular Type

Construction Date

Alteration Date(s)

Owner's Name & Address (if different)

Historic Function

Historic Subfunction

Anciliary Structures

Resource Type

No. of Stories

Structural Systems

Exterior Waii Materials

Other Materials

Roof Shapes

Roof Materials

Roof Features

Foundation Materials

Porches

Pian

Description of Environment and Outbuildings

Prepared by Millstein/Becker Organization

Architectural & Art Historical Research

Date May '95



OSIKINO2 -119

MISSOURI HISTORIC PROPERTY INVENTORY FORM

Reference No. Roll/Frame C10

Historic Name Deacon, Andrew; house Other Names Loefel, Norma; house

County

Address

City/Quad

037 Cass

1004 Walnut Street

Harrisonville

Ownership

Area(s) of Significance/Context(s)

private

architecture

Significant Person(s)

Significant Event Date(s)

Architect/Builder/Designer/Engineer

Architectural Style

Vernacular Type

45 Queen Anne

Construction Date 1890

Alteration Date(s) 0000

Owner's Name & Address (If different)

Historic Function

Historic Subfunction

Ancillary Structures

01 domestic

01A single dwelling

Resource Type

No. of Stories

building

Exterior Wall Materials

Other Materials

Structural Systems PR platform frame

55 aluminum

20 wood; 40 stone

Roof Shapes HP hipped

Roof Materials

Roof Features

63 asphalt

DR dormer

Foundation Materials

Porches

Plan

40 stone

WA wrap-around

IR irregular

Description of Environment and Outbuildings

Located in a residential neighborhood featuring houses of various styles and construction dates. Detached one bay gable roof garage.

Prepared by Millstein/Becker Organization

Architectural & Art Historical Research

Date Jan. '95

Page No. 2

Reference No. Historic Name County Address
Deacon; Andrew 037 Cass 1004 Walnut St.

T: History and Significance

The original owner, Andrew Deacon, was a business magnate who constructed several commercial and residential properties in Harrisonville. His most notable commercial building is the Deacon Building, built c. 1892. This home was the second home for Deacon and his family. Built in 1890, this Queen Anne style residence replaced "Locust House" which was destroyed by fire in 1889. Another early resident was W. S. Byram, attorney. The home remains in good condition and retains much of its original integrity. Although there has been some alterations and siding has been added, the home still retains a high degree of its historic integrity

2X: Further Description

The main elevation faces south. Additional features include off-centered entrance; wrap-around porch with pedimented roof supported by wooden columns on a solid stone railing; one/one double-hung sash fenestration; second-story porch, south elevation, with shed roof and non-original wooden supports; projecting bay, east elevation; secondary entrance with shed roof, east facade; pedimented dorrner, main elevation; non-original addition, rear elevation.

2Z: Sources of Information

"Harrisonville Historic Homes", October 1992. Photograph dated 1909. Historic Scrapbook

Business Directory, 1906-1907. Sedalia: Sedalia Printing Company, 1906.



CSHROOZ -11/9

MISSOURI HISTORIC PROPERTY INVENTORY FORM

Reference No. Roll/Frame C9

Historic Name

Other Names Hoge, Phillip; house

County 037 Cass Address 1100 Walnut Street City/Quad Harrisonville

Ownership

Area(s) of Significance/Context(s)

private

architecture

Significant Person(s)

Significant Event Date(s)

Architect/Builder/Designer/Engineer

Architectural Style 45 Queen Anne elements Vernacular Type 49 undetermined

Construction Date

Alteration Date(s)

c. 1895-1900

0000

Owner's Name & Address (If different)

Historic Function

Historic Subfunction 01A single dwelling

Ancillary Structures

01 domestic

Resource Type

No. of Stories

building

Exterior Wall Materials

Other Materials

Structural Systems PR platform frame

55 aluminum

20 wood

Roof Shapes

Roof Materials

Roof Features

GB gable

63 asphalt

Foundation Materials

Porches

Pian IR irregular

40 stone

OB other bay; DK deck

Description of Environment and Outbuildings

Located in a residential neighborhood featuring houses of various styles and construction dates. Detached one bay gable roof garage to rear.

Prepared by Millstein/Becker Organization

Date

Architectural & Art Historical Research

Jan. '95

Page No. 2

Reference No.

Historic Name

County 037 Cass Address 1100 Walnut St.

T: History and Significance

Visually, it appears that this house was constructed c. 1895-1900. The siding and porch alterations have minimally reduced the overall historic integrity of this property.

2X: Further Description

The main elevation faces south. Additional features include off centered gabled roof entrance with turned porch supports; non-original deck with turned railing, main elevation; 1/1 double-hung sash fenestration with pediment surrounds and shutters at the main elevation; non-original addition, rear elevation.

2Z: Sources of Information



シテントこう つ

MISSOURI HISTORIC PROPERTY INVENTORY FORM

Reference No. Roll/Frame C8

Historic Name

Other Names Bell, Omer; house

County

Address

City/Quad

037 Cass

1102 Walnut Street

Harrisonville

Ownership

Area(s) of Significance/Context(s)

private

architecture

Significant Person(s)

Significant Event Date(s)

Architect/Builder/Designer/Engineer

Architectural Style 65 Bungaloid Craftsman Vernacular Type

Construction Date

Alteration Date(s)

c. 1900-1919

Owner's Name & Address (if different)

Historic Function

Historic Subfunction

Exterior Wall Materials

Ancillary Structures

01 domestic

01A single dwelling

Resource Type

No. of Stories 1 1/2

building

Other Materials

Structural Systems PR platform frame

55 aluminum

20 wood: 40 stone

Roof Shapes GB gable; SD shed Roof Materials

Roof Features

63 asphalt

DR dormer

Foundation Materials

Porches

Plan

40 stone

FU full

RC rectangle

Description of Environment and Outbuildings

Located in a residential neighborhood featuring houses of various styles and construction dates. One bay gable roof garage with prominent wood brackets to rear of house.

Prepared by

Organization

Date

Millstein/Becker

Architectural & Art Historical Research

Jan. '95

Page No. 2

Reference No.

Historic Name

County 037 Cass Address 1102 Walnut St.

T: History and Significance

Visually, it appears that this house was constructed c. 1900-1919. It retains a high degree of its historic integrity.

2X: Further Description

The main elevation faces south. Additional features include centered entry; full-width porch with battered piers resting on stone plinths and a solid stone railing; four/one double-hung sash fenestration with wooden surrounds; shed dormer; wide eaves with prominent wooden brackets; exposed rafter tails; prominent stone chimney. Similar to 1104 Walnut Street.

2Z: Sources of Information



Reference No. Roll/Frame C7

12/12/10/20

Historic Name

Other Names Gibson, Earl; house

County

Address

City/Quad

037 Cass

1104 Walnut Street

Harrisonville

Ownership

private

Area(s) of Significance/Context(s)

architecture

Significant Person(s)

Significant Event Date(s)

Architect/Builder/Designer/Engineer

Architectural Style 65 Bungaloid Craftsman Vernacular Type

Construction Date

c. 1910-1919

Alteration Date(s)

Owner's Name & Address (if different)

Historic Function

01 domestic

Historic Subfunction

01A single dwelling

Ancillary Structures

Resource Type

building

No. of Stories

1 1/2

Structural Systems

PR platform frame

Exterior Wall Materials

25 wood shingle

Other Materials

20 wood; 55 aluminum

Roof Shapes

GB gable; SD shed

Roof Materials

Roof Features

DR dormer

Foundation Materials

40 stone

Porches

63 asphalt

FU full

Plan

RC rectangle

Description of Environment and Outbuildings

Located in a residential neighborhood featuring houses of various styles and construction dates.

Prepared by

Organization

Millstein/Becker

Architectural & Art Historical Research

Date Ian. '95

Page No. 2

Reference No.

Historic Name

County 037 Cass Address 1104 Walnut St.

T: History and Significance

The first occupant of this historic home may have been Hogan Davis. Visually, it appears that this house was constructed c. 1900-1919. It retains a high degree of its historic integrity.

2X: Further Description

The main elevation faces south. Additional features include centered entrance; full-width battered porch with shingle clad piers resting on stone plinths and a solid stone rail; four/one ribboned fenestration with wooden surrounds; shed roof dormer; prominent stone chimney, east elevation; exposed rafter tails; wide eaves. Similar to 1102 Walnut Street.

2Z: Sources of Information

Irene Webster. Interview with authors, 6 March 1995.



Reference No. Roll/Frame C5

Yang January Comment

Historic Name

Other Names

Railey, Robert T. and Martha; House

Menke, Roger and Cathy; house

County 037 Cass Address

City/Quad

1200 Walnut Street

Harrisonville

Ownership private

Area(s) of Significance/Context(s)

architecture

Significant Person(s)

Significant Event Date(s)

Architect/Builder/Designer/Engineer

Architectural Style

Vernacular Type

42 Italianate

Construction Date

Alteration Date(s)

1888

1991

Owner's Name & Address (If different)

Historic Function

Historic Subfunction

Ancillary Structures

01 domestic

01A single dwelling

Resource Type

No. of Stories

building

Structural Systems PR platform frame

Exterior Wall Materials 21 clapboard

Other Materials 20 wood: 40 stone

Roof Shapes

Roof Materials

Roof Features

HP hipped

40 stone

63 asphalt

Foundation Materials

Porches WA wrap-around Pian IR irregular

Description of Environment and Outbuildings

Located in a residential neighborhood featuring houses of various styles and construction dates. Detached one bay gabled garage to rear.

Prepared by Millstein/Becker Organization

Date

Architectural & Art Historical Research

Kansas City, Missouri

Jan. '95

Page No. 2

Reference No.

Historic Name

County 037 Cass Address 1200 Walnut St.

T: History and Significance

This house was built for Martha and Robert T. Railey by Martha's father, Dr. Thomas Beattie, in 1888. Railey was a practicing attorney in Harrisonville and subsequently became a Missouri Supreme Court Judge. Other notable residents of this home include: Lee Spicer, a businessman and Jack Moody, a physician and medical missionary to India, Nepal and Afghanistan. Although this home has been altered, it still retains a high degree of its historic integrity.

2X: Further Description

The main elevation face's south. Additional features include an off-centered entrance; wrap-around porch with wooden piers and non-original solid railing; two/two double-hung sash fenestration with decorative surrounds and shutters; wide eaves; carved brackets and wooden dentils; projecting bay, east elevation; non-original addition, east elevation.

2Z: Sources of Information

"Harrisonville Historic Homes", October, 1992.



Reference No. Roll/Frame C6

1 - Part of Contract of the

Historic Name

Other Names

Snider, Robert W.; house

County

Address

City/Quad

037 Cass

1201 Walnut Street

Harrisonville

Ownership

Area(s) of Significance/Context(s)

private

architecture

Significant Person(s)

Significant Event Date(s)

Architect/Builder/Designer/Engineer

Architectural Style

40 Late Victorian; Folk Victorian

Vernacular Type

21 composite

Construction Date

c. 1880-1885

Alteration Date(s)

Owner's Name & Address (If different)

Historic Function

01 domestic

Historic Subfunction

01A single dwelling

Ancillary Structures

٨

Resource Type

building

No. of Stories

1

Structural Systems

PR platform frame

Exterior Wall Materials

21 clapboard

Other Materials

20 wood

Roof Shapes

CM complex

Roof Materials

63 asphalt

Roof Features
DR dormers

Foundation Materials

65 concrete: 30 brick

Porches
OB other bay

Plan IR irregular

Description of Environment and Outbuildings

Located in a residential neighborhood featuring houses of various styles and construction dates.

Prepared byMillstein/Becker

Organization

Architectural & Art Historical Research

Date Jan. '95

Page No. 2

Reference No.

Historic Name

County 037 Cass Address 1201 Walnut St.

T: History and Significance

An early occupant of this home was Gerald Gray, who resided here c. 1930s-1940s. Visually, it appears that this house was constructed c. 1880-1885. It retains a high degree of its historic integrity.

2X: Further Description

The main elevation faces west. Additional features include off-centered entrance protected with non-original metal canopy; non-original wrought-iron support; two/two double-hung sash windows with wooden surrounds; flat, jigsaw cut trim; gabled and pediment dormers; projecting bay, west elevation; straddle ridge brick chimney; non-original deck, rear facade.

2Z: Sources of Information

Irene Webster. Interview with authors, 6 March 1995.



Charles S. T.

MISSOURI HISTORIC PROPERTY INVENTORY FORM

Reference No. Roll/Frame C3

Historic Name Bybee, Arthur; house Other Names Hayes, James R.

County 037 Cass Address
1204 Walnut Street

City/Quad Harrisonville

Ownership private

Area(s) of Significance/Context(s)

architecture

Significant Person(s)

Significant Event Date(s)

Architect/Builder/Designer/Engineer

Architectural Style 51 Colonial Revival

Vernacular Type

Construction Date

Alteration Date(s)

c. 1930-1935

0000

Owner's Name & Address (if different)

Historic Function

Historic Subfunction

Ancillary Structures

01 domestic

01A single dwelling

Resource Type

No. of Stories

1 1/2

building

1 1/2

Structural Systems
PR platform frame

Exterior Wall Materials

Other Materials 20 wood

21 weatherboard 2

Roof Shapes GB gable Roof Materials

Roof Features

63 asphalt

DR dormer

Foundation Materials

Porches

Pian

65 concrete

CB central bay

RC rectangle

Description of Environment and Outbuildings

Located in a residential neighborhood featuring houses of various styles and construction dates.

Prepared by Millstein/Becker

Organization

Date Jan. '95

Architectural & Art Historical Research

Page No. 2

Reference No. Historic Name County
Bybee, Arthur; house 037 Cass 1204 Walnut St.

T: History and Significance

It appears that the first occupant was Arthur Bybee and family. Visually, it appears that this house was constructed c. 1930-1935. It retains a high degree of its historic integrity.

2X: Further Description

The main elevation faces south. Additional features include centered entrance with gabled roof and wooden piers; six/six double hung sash fenestration with wooden surrounds and shutters; gabled dormers; central bay, main facade, projects. Straddle ridge brick chimney; stone retaining wall. Attached one bay gable roof garage with breezeway.

2Z: Sources of Information

Irene Webster. Interview with authors, 6 March 1995.



MISSOURI HISTORIC PROPERTY INVENTORY FORM

Reference No. Roll/Frame C4

ALL I The Table

Historic Name Other Names

Wills, Tom; house

CountyAddressCity/Quad037 Cass1205 Walnut StreetHarrisonville

Ownership Area(s) of Significance/Context(s)

private architecture

Significant Person(s) Significant Event Date(s)

Architect/Builder/Designer/Engineer

Architectural Style Vernacular Type 65 Bungalow/Craftsman 22 bungaloid

Construction Date Alteration Date(s)

c. 1926-1929 0000

Owner's Name & Address (if different)

Historic Function Historic Subfunction Ancillary Structures

01 domestic 01A single dwelling 1

Resource Type No. of Stories

building

Structural Systems Exterior Wall Materials Other Materials

PR platform frame 30 brick 20 wood; 61 stucco

Roof Shapes Roof Materials Roof Features
GB gable: HP hipped: 63 asphalt DR dormer

GB gable; HP hipped; 63 asphalt DR dormer SD shed

Foundation Materials Porches Plan

30 brick ST stoop IR irregular

Description of Environment and Outbuildings

Located in a residential neighborhood featuring houses of various styles and construction dates. Detached one bay gable roof garage to rear.

Prepared by Organization Date

Millstein/Becker Architectural & Art Historical Research Jan. '95

Page No. 2

Reference No.

Historic Name

County 037 Cass Address 1205 Walnut St.

T: History and Significance

A former occupant of this home was Mr. Twyman. Visually, it appears that this house was constructed c. 1926-1929. It retains a high degree of its historic integrity.

2X: Further Description

The main elevation faces north. Additional features include off-centered entrance with gabled roof supported by prominent brackets; solid brick rail; 5/1 double hung sash fenestration, first story; shed dormer features ribboned 2/1 double hung sash fenestration. Screened-in porch, east elevation.

2Z: Sources of Information

Irene Webster. Interview with authors, 6 March 1995.



MISSOURI HISTORIC PROPERTY INVENTORY FORM

Reference No. Roll/Frame B13

July Comment

Historic Name

Other Names

Douglas, Elvin S. Jr.; house

County 037 Cass **Address**

City/Quad

1304 Walnut Street

Harrisonville

Ownership

Area(s) of Significance/Context(s)

private

architecture

Significant Person(s)

Significant Event Date(s)

Architect/Builder/Designer/Engineer

Architectural Style

80 other

Vernacular Type 01 American Four Square

Construction Date

c. 1900-1916

Alteration Date(s)

Owner's Name & Address (if different)

Historic Function

Historic Subfunction 01A single dwelling

Ancillary Structures

01 domestic

No. of Stories

building

2 1/2

Structural Systems

Foundation Materials

PR platform frame

Resource Type

Exterior Wall Materials

21 clapboard

Other Materials

40 stone

Roof Shapes

Roof Materials

Roof Features DR dormers

HP hipped

63 asphalt

Plan

40 stone

Porches FU full

RC rectangle

Description of Environment and Outbuildings

Located in a residential neighborhood featuring houses of various styles and construction dates.

Prepared by Millstein/Becker Organization

Architectural & Art Historical Research

Date Jan. '95

Page No. 2

Reference No.

Historic Name

County 037 Cass Address 1304 Walnut St.

T: History and Significance

Visually, it appears that this house was constructed c. 1900-1916. It retains a high degree of its historic integrity.

2X: Further Description

The main elevation faces south. Additional features include centered main entry; full shed roof porch with stone piers and solid stone rail; one/one double-hung sash fenestration with wood surrounds; cross hipped dormers; wooden brackets; semi-hexagonal bay, east elevation. Prominent exterior brick chimney, east facade.

2Z: Sources of Information



CINC 06 -1

MISSOURI HISTORIC PROPERTY INVENTORY FORM

Reference No. Roll/Frame C 2

Historic Name

Other Names

Bradshaw, Don K.; house

County

Address

City/Quad

037 Cass

1301 Walnut Street

Harrisonville

Ownership

Area(s) of Significance/Context(s)

private

architecture

Significant Person(s)

Significant Event Date(s)

Architect/Builder/Designer/Engineer

Architectural Style

65 Bungalow/Craftsman elements

Vernacular Type 49 undetermined

Construction Date

c. 1915-1920

Alteration Date(s)

0000

Owner's Name & Address (If different)

Historic Function

01 domestic

Historic Subfunction

Anciliary Structures

01A single dwelling

Resource Type

building

No. of Stories

Structural Systems

PR platform frame

Exterior Wall Materials

92 vinyl

Other Materials

20 wood: 30 brick

Roof Features

Roof Shapes

CG clipped gable

Roof Materials

63 asphalt

Foundation Materials

30 brick

Porches

CB central bay; DK deck

Plan

IR irregular

Description of Environment and Outbuildings

Located in a residential neighborhood featuring houses of various styles and construction dates. Detached two bay gable roof garage.

Prepared by Millstein/Becker Organization

Architectural & Art Historical Research

Date Jan. '95

MISSOURI HISTORIC PROPERTY INVENTORY FORM

Page No. 2

Continuation Sheet

Reference No.

Historic Name

County 037 Cass Address 1301 Walnut St.

T: History and Significance

Visually, it appears that this house was constructed c. 1915-1920. The siding and alterations reduce the property's historic integrity.

2X: Further Description

The main elevation faces north. Additional features include centered main entrance with gabled roof and wooden piers; four/one double hung, sash fenestration with wooden surrounds (ribboned at north elevation); original porch, east facade, has been enclosed (porch pier and solid brick rail extant); non-original deck, south or rear elevation.

2Z: Sources of Information



MISSOURI HISTORIC PROPERTY INVENTORY FORM

Reference No. Roll/Frame P16

Historic Name

Other Names

Van Meter, Howard; house

County

Address

City/Quad

037 Cass

201 W. Washington

Harrisonville

Ownership

private

Area(s) of Significance/Context(s)

Significant Event Date(s)

Architect/Builder/Designer/Engineer

Architectural Style 51 Colonial Revival

Significant Person(s)

Vernacular Type

Construction Date

Alteration Date(s)

c. 1925

Owner's Name & Address (if different)

Historic Function

Historic Subfunction 01A single dwelling

Ancillary Structures

01 domestic

No. of Stories

Resource Type building

1 1/2

Structural Systems

Exterior Wall Materials

Other Materials

21 clapboard

20 wood

Roof Shapes

PR platform frame

GM gambrel

Roof Materials

Roof Features
DR dormer

63 asphalt

Pian

Foundation Materials
65 concrete (pressed stone)

Porches FU full

RC rectangle

Description of Environment and Outbuildings

Located in a residential neighborhood featuring houses of various styles and construction dates. One-bay, gable roof garage to rear.

Prepared byMillstein/Becker

Organization

Architectural & Art Historical Research

Date May '95

Page No. 2

Reference No. Historic Name County Address

037 Cass 201 W. Washington

T: History and Significance

A former occupant of this home was Ray Schubert, an attorney. Visually, it appears that this home was constructed c. 1925. It has retained its historic integrity.

2X: Further Description

The main elevation faces north. Additional features include an off-centered entrance; full-width recessed porch with Classically-inspired columns with wood railing and wide entablature; six/one double-hung sash fenestration with wooden surrounds; continuous shed dormer; semi-hexagonal bay at east elevation.

2Z: Sources of information



CSASOOZ -15.

MISSOURI HISTORIC PROPERTY INVENTORY FORM

Reference No. Roll/Frame P27

Historic Name

Other Names Swartz, Keith; house

County 037 Cass Address

City/Quad

-

Harrisonville

Ownership private

Area(s) of Significance/Context(s)

204 W. Washington

architecture

Significant Person(s)

Significant Event Date(s)

Architect/Builder/Designer/Engineer

Architectural Style 65 Bungalow/Craftsman

Vernacular Type

Construction Date

Alteration Date(s)

c 1920-1925

Owner's Name & Address (if different)

Historic Function

01 domestic

Historic Subfunction

01A single dwelling

Ancillary Structures

1

Resource Type

building

No. of Storles

1 1/2

Structural Systems

PR platform frame

Exterior Wall Materials

21 clapboard

Other Materials 40 stone: 20 wood

Roof Shapes

GB gable

Roof Materials

63 asphalt

Roof Features

DR dormer

Foundation Materials

40 stone

Porches

FU full

Plan

RC rectangle

Description of Environment and Outbuildings

Located in a residential neighborhood featuring houses of various styles and construction dates.

Prepared by Millstein/Becker Organization

Architectural & Art Historical Research

Date May '95

Page No. 2

Reference No. Historic Name County Address

037 Cass 204 W. Washington

T: History and Significance

Former occupants of this home were Maude and Roy Smart. Visually, it appears that this home was constructed c. 1920-1925. It has retained its historic integrity.

2X: Further Description

The main elevation faces south. Additional features include a centered entrance with entablature surround; full-width recessed porch with prominent stone piers and solid stone riling; six over one vertical light and four/one double-hung sash fenestration with entablature surrounds; prominent shed roof dormer with ribboned fenestration and exposed rafter tails; rear porch.

2Z: Sources of Information



1-12-200

MISSOURI HISTORIC PROPERTY INVENTORY FORM

Reference No. Roll/Frame P17

Historic Name

Other Names Lemler, Chris; house

County

Address

City/Quad

037 Cass

205 W. Washington

Harrisonville

Ownership

private

Area(s) of Significance/Context(s)

Significant Person(s) Significant Event Date(s)

Architect/Builder/Designer/Engineer

Architectural Style

80 other

Vernacular Type

22 Bungaloid

Construction Date

c. 1915-1919

Alteration Date(s)

Owner's Name & Address (if different)

Historic Function

01 domestic

Historic Subfunction 01A single dwelling

Ancillary Structures

Resource Type

building

No. of Stories

1 1/2

Structural Systems

PR platform frame

Exterior Wall Materials

21 clapboard

Other Materials 25 shingle; 20 wood

Roof Shapes

GB gable; Sd shed

Roof Materials

Roof Features

63 asphalt

DR dormer

Foundation Materials

65 concrete (pressed stone)

Porches

Plan

FU full: DK deck

RC rectangle

Description of Environment and Outbuildings

Located in a residential neighborhood featuring houses of various styles and construction dates. Two-bay gabled garage to rear.

Prepared by Millstein/Becker Organization

Architectural & Art Historical Research

Date May '95

Page No. 2

Reference No. Historic Name County Address

037 Cass 205 W. Washington

T: History and Significance

At one time, this home was called the "Mechanic Street House" when it was the location of a home for the handicapped. Visually, it appears that it was constructed c. 1915-1920. Although it is in fair to poor condition, it retains much of its historic integrity.

2X: Further Description

The main elevation faces north. Additional features include a centered entrance; full-width porch with battered piers on pressed stone plinths and wooden railing; six/one and three vertical over one, double-hung, sash fenestration with wooden surrounds; shed roof dormer with ribboned fenestration; rear deck.

2Z: Sources of Information



105-2005 -201

MISSOURI HISTORIC PROPERTY INVENTORY FORM

Reference No. Roll/Frame P26

Historic Name

Other Names

Edmondson; A. J.; house

County 037 Cass **Address**

City/Quad

300 W. Washington

Harrisonville

Ownership

private

Area(s) of Significance/Context(s)

Significant Person(s) Significant Event Date(s)

Architect/Builder/Designer/Engineer

Architectural Style

80 other

Vernacular Type 18 Open Gable

Construction Date

Alteration Date(s)

c. 1900-1905

0000

Owner's Name & Address (If different)

Historic Function

01 domestic

Historic Subfunction

Ancillary Structures

01A single dwelling

Resource Type

.

No. of Stories

building

Structural Systems

PR platform frame

Exterior Wall Materials

64 asbestos

Other Materials

20 wood

Roof Shapes

GB gable

Roof Materials

63 asphalt

Roof Features

Foundation Materials 40 stone: 65 concrete

Porches
WA wrap-around

Plan IR irregular

Description of Environment and Outbuildings

Located in a residential neighborhood featuring houses of various styles and construction dates. Pyramidal roof, one-bay garage to rear.

Prepared byMillstein/Becker

Organization

Architectural & Art Historical Research

Date May '95

Page No. 2

Reference No. Historic Name County Address

037 Cass 300 W. Washington

T: History and Significance

A former resident was James D. Idol. Visually, it appears that this home was constructed c. 1900-1905. Despite the addition of siding, this home has retained much of its historic integrity.

2X: Further Description

The main elevation faces south. Additional features include an off-centered entrance with transom that has been covered over; half-hipped, wrap-around porch with Classically-inspired wood columns, wide entablature and wooden railing; one/one, double-hung sash fenestration with entablature surround; semi-hexagonal bay, secondary facades; screened-in porch, rear facade.

2Z: Sources of Information



12 Page - 200

MISSOURI HISTORIC PROPERTY INVENTORY FORM

Reference No. Roll/Frame P18

Historic Name Other Names

Lehr, Maureen; house

CountyAddressCity/Quad037 Cass301 W. WashingtonHarrisonville

Ownership Area(s) of Significance/Context(s)

private architecture

Significant Person(s) Significant Event Date(s)

Architect/Builder/Designer/Engineer

Architectural Style
80 other
Vernacular Type
18 Open Gable

Construction Date Alteration Date(s)

c. 1910-1915 0000

Owner's Name & Address (if different)

Historic Function Historic Subfunction Anciliary Structures

01 domestic 01A single dwelling 0

Resource Type No. of Stories

building 1 1/2

Structural Systems Exterior Wall Materials Other Materials

PR platform frame 64 asbestos 20 wood

Roof Shapes Roof Materials Roof Features

GB gable; SD shed 63 asphalt DR dormer

Foundation Materials Porches Plan

65 concrete OH one-half; DK deck RC rectangle

Description of Environment and Outbuildings

Located in a residential neighborhood featuring houses of various styles and construction dates.

Prepared by Organization Date
Millstein/Becker Architectural & Art Historical Research May '95

instent/ becker Architectural & Architectural

Page No. 2

Reference No. Historic Name County Address

037 Cass 301 W. Washington

T: History and Significance

Visually, this home appears to have been constructed c. 1910-1915. This home retains much of its historic integrity although modifications have been made to the exterior.

2X: Further Description

The main elevation faces north. Additional features include an off-centered entrance; double-hung sash fenestration with prairie glazing and wooden entablature surrounds; partial width shed roof porch with battered columns on brick (?) plinths and wooden railing; exposed rafters; shed roof dormer at east facade; rear deck.

2Z: Sources of Information



JUNUA - 202

MISSOURI HISTORIC PROPERTY INVENTORY FORM

Reference No. Roll/Frame P25

Historic Name

Other Names

CountyAddressClty/Quad037 Cass302 W. WashingtonHarrisonville

Ownership

private

Area(s) of Significance/Context(s)

Significant Person(s) Significant Event Date(s)

Architect/Builder/Designer/Engineer

Architectural Style

65 Bungalow/Craftsman

Vernacular Type

Construction Date

Alteration Date(s)

c. 1920-1925

0000

Owner's Name & Address (If different)

Historic Function

Historic Subfunction 01A single dwelling

Ancillary Structures

01 domestic

No. of Stories

Resource Type

1

<u>-</u>

Structural Systems

Exterior Wall Materials

Other Materials

PR platform

building

21 clapboard; 20 wood

40 stone; 30 brick

Roof Shapes

Roof Materials

Roof Features

CM complex

40 stone

63 asphalt

Foundation Materials

Porches OH one-half Pian IR irregular

Description of Environment and Outbuildings

Located in a residential neighborhood featuring houses of various styles and construction dates.

Prepared by Millstein/Becker Organization

Architectural & Art Historical Research

Date May '95

Page No. 2

Reference No.

Historic Name

County 037 Cass Address 302 W. Washington

T: History and Significance

A former resident of this home was Ed Clatworthy. Visually, it appear that this home was constructed c. 1920-1925. It remains in excellent condition and retains its historic integrity.

2X: Further Description

The main elevation face's south. Additional features include a centered entrance with prominent entablature surround; multipaned, Prairie glazed, double-hung, sash fenestration with entablature surrounds; partial-width porch with battered piers on stone plinths and a wood railing; gable ends with carved knee-bracing; exposed rafter tails; projecting bay, east elevation; multiple brick chimneys.

2Z: Sources of Information



0211002-200

MISSOURI HISTORIC PROPERTY INVENTORY FORM

Reference No. Roll/Frame P24

Historic Name

Other Names

VanMeter, Jo-Ann; house

County 037 Cass **Address** 304 W. Washington

City/Quad Harrisonville

Ownership

private

Area(s) of Significance/Context(s)

Significant Person(s) Significant Event Date(s)

Architect/Builder/Designer/Engineer

Architectural Style 80 other

Vernacular Type 20 Crossplan (original)

Construction Date

Alteration Date(s)

c. 1900-1905

0000

Owner's Name & Address (if different)

Historic Function

Historic Subfunction

01A single dwelling

Ancillary Structures

01 domestic

No. of Stories

Resource Type building

Structural Systems

Exterior Wall Materials

Other Materials

21 clapboard

20 wood

Roof Shapes

PR platform frame

Roof Materials

Roof Features DR dormer

CM complex

63 asphalt

Plan

Foundation Materials

Porches

40 stone

OH one-half

IR irregular

Description of Environment and Outbuildings

Located in a residential neighborhood featuring houses of various styles and construction dates.

Prepared by

Organization

Date

Millstein/Becker

Architectural & Art Historical Research

May '95

Page No. 2

Reference No.

Historic Name

County 037 Cass Address 304 W. Washington

T: History and Significance

Visually, it appears that this home was constructed c. 1900-1905. The porch addition has reduced the historic integrity of this home.

2X: Further Description

The main elevation faces south. Additional features include an off-centered, non-original entrance; partial-width, non-original arcaded porch with wooden columns; one/one, double-hung, sash fenestration with entablature surrounds; rear addition; secondary entrance.

2Z: Sources of Information Interview with Irene Webster, 26 May 1995. Sanborn Insurance Map, 1909.



1CASCOCIAZOS

MISSOURI HISTORIC PROPERTY INVENTORY FORM

Reference No. Roll/Frame P19

Historic Name

Other Names

Peterson, Kenneth; house

County

Address

City/Quad

037 Cass

305 W. Washington

Harrisonville

Ownership

private

Area(s) of Significance/Context(s)

Significant Person(s)

Significant Event Date(s)

Architect/Builder/Designer/Engineer

Architectural Style

80 other

Vernacular Type 07 Gabled Ell (original)

Construction Date

c. 1895-1900

Alteration Date(s)

0000

Owner's Name & Address (If different)

Historic Function

01 domestic

Historic Subfunction

Ancillary Structures

01A single dwelling

Resource Type

building

No. of Stories

Structural Systems

PR platform frame

Exterior Wall Materials

64 asbestos

Other Materials

20 wood

Roof Shapes

IG intersecting gable

Roof Materials

Roof Features

Foundation Materials

65 concrete

Porches

63 asphalt

SI side

Plan IR irregular

Description of Environment and Outbuildings

Located in a residential neighborhood featuring houses of various styles and construction dates.

Prepared by Millstein/Becker Organization

Architectural & Art Historical Research

Date May '95

Page No. 2

Reference No. Historic Name County Address

037 Cass 305 W. Washington

T: History and Significance

Former occupants of the home were Robert and Louise Numbers. At one time, this address was the location of a beauty shop and at a later date, it was modified into apartments. Visually, it appears that this home was constructed c. 1895-1900. A footprint of this home appears to be illustrated in the 1895 Atlas of Harrisonville, but its accuracy is not certain. Because of several atterations, the overall historic integrity has been jeopardized.

2X: Further Description

The main elevation faces north. Additional features include an off-centered entrance; two/two vertical light and six/six, double-hung sash fenestration with wooden shutters and entablature surrounds; recessed side porch, west facade; addition to east elevation; carport.

2Z: Sources of Information
Interview with Irene Webster, 26 May 1995.
Atlas of Harrisonville, 1895.
Sanborn Insurance Map of Harrisonville, 1909.



12 Hall - 1706

MISSOURI HISTORIC PROPERTY INVENTORY FORM

Reference No. Roll/Frame P23

Historic Name Other Names

Downey, Kenneth; house

County **Address** City/Quad 400 W. Washington Harrisonville 037 Cass

Ownership

private

Area(s) of Significance/Context(s)

Significant Person(s) Significant Event Date(s)

Architect/Builder/Designer/Engineer

Architectural Style Vernacular Type 80 other 18 Open Gable

Construction Date Alteration Date(s)

c. 1910-1915

Owner's Name & Address (if different)

Historic Function Historic Subfunction Ancillary Structures

01 domestic 01A single dwelling

Resource Type No. of Stories

building

Structural Systems **Exterior Wall Materials** Other Materials 64 asbestos 20 wood; 65 concrete PR platform

Roof Materials Roof Features Roof Shapes

63 asphalt GB gable

Foundation Materials **Porches** Plan

FU full RC rectangle 65 concrete

Description of Environment and Outbuildings

Located in a residential neighborhood featuring houses of various styles and construction dates.

Organization Prepared by Date Millstein/Becker Architectural & Art Historical Research May '95

Page No. 2

Reference No.

Historic Name

County 037 Cass Address 400 W. Washington

T: History and Significance

Visually, this home appears to have been constructed c. 1910-1915. Although this home has been altered with siding, the overall historic integrity has been maintained.

2X: Further Description

The main elevation faces south. Additional features include a centered entrance; full-width recessed porch with battered piers on concrete block plinths and wooden railing; one/one, double-hung sash fenestration with wooden surrounds and shutters; front-facing gable; exposed rafters.

2Z: Sources of information



CSMSCOZ - 3CM

MISSOURI HISTORIC PROPERTY INVENTORY FORM

Reference No. Roll/Frame P20

Historic Name Other Names

Brewster, Gary; house

CountyAddressClty/Quad037 Cass403 W. WashingtonHarrisonville

Ownership Area(s) of Significance/Context(s)

private

Significant Person(s) Significant Event Date(s)

Architect/Builder/Designer/Engineer

Architectural Style Vernacular Type

80 other 07 Gabled Ell

Construction Date Alteration Date(s)

c. 1890-1894 0000

Owner's Name & Address (if different)

Historic Function Historic Subfunction Ancillary Structures

01 domestic 01A single dwelling 0

Resource Type No. of Stories

building

Structural Systems Exterior Wall Materials
PR platform frame 64 asbestos 21 clapboard; 20 wood

Roof Shapes Roof Materials Roof Features

IG intersecting gable 63 asphalt

Foundation Materials Porches Plan
65 concrete OH one-half LS L-shape

Description of Environment and Outbuildings

Located in a residential neighborhood featuring houses of various styles and construction dates.

Prepared by Organization Date
Millstein/Becker Architectural & Art Historical Research May '95

Page No. 2

Reference No. Historic Name County Address

037 Cass 403 W. Washington

T: History and Significance

Visually, it appears that this home was constructed c. 1890--1894. The addition of a rear unit has slightly reduced the overall historic integrity of this home.

2X: Further Description

The main elevation faces north. Additional features include an off-centered entrance; partial width porch with turned supports and wooden post; one/one, double-hung sash fenestration with entablature surrounds; screened rear porch.

2Z: Sources of Information Interview with Irene Webster, 26 May 1995. Atlas of Harrisonville, 1895. Sanborn Insurance Map of Harrisonville, 1909.



CSASOOZ - 107

MISSOURI HISTORIC PROPERTY INVENTORY FORM

Reference No. Roll/Frame P21

Historic Name

Other Names Lash, Dennis; house

County 037 Cass **Address** 405 W. Washington

City/Quad Harrisonville

Ownership

private

Area(s) of Significance/Context(s)

Significant Person(s) Significant Event Date(s)

Architect/Builder/Designer/Engineer

Architectural Style 80 other

Vernacular Type 11 Pyramid Square

Construction Date

Alteration Date(s)

c. 1909-1910

Owner's Name & Address (If different)

Historic Function

Historic Subfunction

Ancillary Structures

01 domestic

01A single dwelling

Resource Type

No. of Stories

building

Structural Systems

Exterior Wall Materials

Other Materials

PR platform frame

21 clapboard

30 brick: 20 wood

Roof Shapes

Roof Materials

Roof Features

HP hipped

63 asphalt

Plan

DR dormer

Foundation Materials

Porches

65 concrete

FU full

SQ square

Description of Environment and Outbuildings

Located in a residential neighborhood featuring houses of various styles and construction dates.

Prepared by

Organization

Date

Millstein/Becker

Architectural & Art Historical Research

May '95

Page No. 2

Reference No. Historic Name County Address

037 Cass 405 W. Washington

T: History and Significance

Visually, it appears that this home was constructed c. 1909-1910. A footprint of this home does not appear in the 1909 Sanborn Map of Harrisonville. Overall, the historic integrity of this home has been retained.

2X: Further Description

The main elevation faces north. Additional features include a centered entrance; full-width recessed porch with battered piers on brick and stone plinths and clapboard clad railing; six vertical light over one double-hung sash fenestration with wood entablature surrounds; shed dormer, principal facade, with exposed rafter tails; rear addition.

2Z: Sources of Information Interview with Irene Webster, 26 May 1995. Sanborn Insurance Map, 1909.



Reference No. Roll/Frame P22

Charles and the Langer

Historic Name

Other Names

McCleave, Randall; house

County 037 Cass **Address** 407 W. Washington City/Quad

Ownership

Harrisonville

private

Area(s) of Significance/Context(s)

Significant Person(s) Significant Event Date(s)

Architect/Builder/Designer/Engineer

Architectural Style

Vernacular Type

80 other

07 Gabled Ell

Construction Date

Alteration Date(s)

c. 1895-1900

0000

Owner's Name & Address (if different)

Historic Function

Historic Subfunction 01A single dwelling

Ancillary Structures

01 domestic

No. of Storles

Resource Type building

Structural Systems

Exterior Wall Materials

Other Materials

PR platform frame

64 asbestos

20 wood

Roof Shapes

Roof Materials

Roof Features

IG intersecting gable

63 asphalt

Foundation Materials

Porches

Pian

65 concrete

OH one-half

LS L-shape

Description of Environment and Outbuildings

Located in a residential neighborhood featuring houses of various styles and construction dates. One-bay gabled roof garage to rear.

Prepared by Millstein/Becker Organization

Architectural & Art Historical Research

Date May '95

Page No. 2

Reference No. Historic Name County Address

037 Cass 407 W. Washington

T: History and Significance

A former occupant of this home was W. E. Welborn, in the coal business. Visually, it appears that this home was constructed c. 1895-1900. Despite several modifications, this home has maintained much of its historic integrity.

2X: Further Description

The main elevation faces north. Additional features include a centered entrance; four/four, double-hung sash fenestration with entablature surrounds; partial width porch with non-original wrought-iron supports.

2Z: Sources of Information Interview with Irene Webster, 26 May 1995. Atlas of Harrisonville, 1895. Sanborn Insurance Map, 1909.



Reference No. Roll/Frame P14

Historic Name

Other Names Kropf, Kirby; house

County

Address

City/Quad

037 Cass

500 W. Washington

Harrisonville

Ownership

private

Area(s) of Significance/Context(s)

Significant Person(s)

Significant Event Date(s)

Architect/Builder/Designer/Engineer

Architectural Style 45 Queen Anne elements

Vernacular Type 07 Gabled Ell

Construction Date

Alteration Date(s)

c. 1890-1894

0000

Owner's Name & Address (if different)

Historic Function

Historic Subfunction 01A single dwelling

Ancillary Structures

01 domestic

Resource Type

No. of Stories

building

Structural Systems PR platform frame

Exterior Wall Materials

Other Materials

92 vinyl

20 wood

Roof Shapes

Roof Materials

Roof Features

IG intersecting gable

63 asphalt

Foundation Materials 65 concrete (pressed stone)

Porches WA wrap-around Plan LS L-shape

Description of Environment and Outbuildings

Located in a residential neighborhood featuring houses of various styles and construction dates. Gabled roof, one-bay garage to rear.

Prepared by Millstein/Becker Organization

Architectural & Art Historical Research

Date May '95

Page No. 2

Reference No. Historic Name County Address

037 Cass 500 W. Washington

T: History and Significance

an early occupant of this home was Cosmo Scavuzo. Visually, it appears that this home was constructed c. 1890-1894. Despite modifications, this home has retained much of its historic integrity.

2X: Further Description

The main elevation faces south. Additional features include an off-centered entrance with transom; partial width, wrap-around porch with wooden posts; fretwork in gable ends; one/one, double-hung, sash fenestration; semi-hexagonal bay at main elevation; rear addition.

2Z: Sources of Information
Interview with Irene Webster, 26 May 1995.
Atlas of Harrisonville, 1895.
Sanborn Map of Harrisonville, 1909.



Reference No. Roll/Frame P15

Historic Name

Other Names

Cauzlarich, Victor; house

County 037 Cass **Address**

City/Quad

501 W. Washington

Harrisonville

Ownership

private

Area(s) of Significance/Context(s)

Significant Person(s) Significant Event Date(s)

Architect/Builder/Designer/Engineer

Architectural Style

80 other

Vernacular Type

07 Gabled Ell

Construction Date

Alteration Date(s) c. 1900-1910 0000

Owner's Name & Address (If different)

Historic Function

01 domestic

Historic Subfunction 01A single dwelling

Anciliary Structures

Resource Type

building

No. of Stories

Structural Systems

PR platform frame

Exterior Wall Materials

64 asbestos

Other Materials

20 wood

Roof Shapes

IG intersecting gable

Roof Materials

Roof Features

63 asphalt Porches

Plan

Foundation Materials 65 concrete (pressed stone)

WA wrap-around

LS L-shape

Description of Environment and Outbuildings

Located in a residential neighborhood featuring houses of various styles and construction dates. Gable roof, one-bay garage to rear.

Prepared by Millstein/Becker Organization

Architectural & Art Historical Research

Date May '95

Page No. 2

Reference No. Historic Name County Address

037 Cass 501 W. Washington

T: History and Significance

Visually, it appears that this home as constructed c. 1900-1910. A footprint of this home does appear in the 1909 Sanborn Insurance Map of Harrisonville. Because of the porch modification, the historic integrity of this home has been jeopardized.

2X: Further Description

The main elevation faces north. Additional features include a centered entrance; non-original half-hipped roof porch with battered piers on pressed stone plinths and wooden railing; one/one, double-hung fenestration with entablature surrounds; rear addition; screened-in porch, south elevation.

2Z: Sources of Information

Interview with Irene Webster, 26 May 1995. Sanborn Insurance map of Harrisonville, 1909.



Reference No. Roll/Frame P13

Historic Name

Other Names

Smith, James E.; house

County 037 Cass **Address**

City/Quad

503 W. Washington

Harrisonville

Ownership

private

Area(s) of Significance/Context(s)

Significant Person(s)

Significant Event Date(s)

Architect/Builder/Designer/Engineer

Architectural Style

Vernacular Type

70 Modern Movement (Minimal Traditional)

Construction Date

Alteration Date(s)

c. 1935-1940

Owner's Name & Address (if different)

Historic Function

Historic Subfunction

Ancillary Structures

01 domestic

01A single dwelling

Resource Type

No. of Stories

building

1

Structural Systems

PR platform frame

Exterior Wall Materials

30 brick

Other Materials

40 stone; 20 wood

Roof Shapes

GB gable

Roof Materials

Roof Features

63 asphalt

DR dormer

Foundation Materials

Porches

Plan

40 stone: 65 concrete

R1 recessed one-story

RC rectangle

Description of Environment and Outbuildings

Located in a residential neighborhood featuring houses of various styles and construction dates.

Prepared byMillstein/Becker

Organization

Architectural & Art Historical Research

Kansas City, Missouri

Date May '95

Page No. 2

Reference No. Historic Name County Address

037 Cass 503 W. Washington

T: History and Significance

An early occupant of this home was Annie Scavuzo, owner of a candy store and grocery. Visually, this home appears to have been constructed c. 1935-1940. It retains its historic integrity.

2X: Further Description

The main elevation faces north. Additional features include an obscured entrance; partial-width recessed arched porch with stone keystone and coping. One/one, double-hung sash fenestration with brick lintels and stone sills; prominent exterior brick chimney with stone coping; gabled dormer features non-original siding; brick buttressing with stone coping.

2Z: Sources of Information



Reference No. Roll/Frame P12

Historic Name

Other Names

County 037 Cass **Address** 505 W. Washington City/Quad Harrisonville

Ownership

private

Area(s) of Significance/Context(s)

Significant Person(s) Significant Event Date(s)

Architect/Builder/Designer/Engineer

Architectural Style

80 other

Vernacular Type 18 Open Gable

Construction Date

c. 1900-1905

Alteration Date(s)

Owner's Name & Address (if different)

Historic Function

01 domestic

Historic Subfunction 01A single dwelling

Ancillary Structures

Resource Type

building

No. of Stories

Structural Systems

PR platform frame

Exterior Wall Materials

61 stucco

Other Materials

20 wood

Roof Shapes

IG intersecting gable

Roof Materials

Roof Features

Foundation Materials

Porches

63 asphalt

Plan

40 stone: 65 concrete WA wrap-around; DK deck

RC rectangle

Description of Environment and Outbuildings

Located in a residential neighborhood featuring houses of various styles and construction dates. Pyramidal roof garage to rear.

Prepared by Millstein/Becker Organization

Date May '95

Architectural & Art Historical Research

Page No. 2

Reference No. Historic Name County Address

037 Cass 505 W. Washington

T: History and Significance

A former occupant of this home was Paulene Eckert. Visually, this home appears to have been constructed c. 1900-1905. A footprint of this home does appear in the 1909 Sanborn Insurance Map of Harrisonville. It has retained much of its historic integrity.

2X: Further Description

The main elevation faces north. Additional features include an off-centered entrance; prominent, wrap-around porch with Classically-inspired wooden columns and wooden railing; one/one, double-hung, sash fenestration with wooden surrounds; close rake; rear deck.

2Z: Sources of Information

Interview with Irene Webster, 26 May 1995. Sanborn Insurance Map of Harrisonville, 1909.



Reference No. Roll/Frame P11

Market Carlot

Historic Name

Other Names Hawkins, Paul; house

County

Address

City/Quad

037 Cass

701 W. Washington

Harrisonville

Ownership

Area(s) of Significance/Context(s)

private

architecture

Significant Person(s)

Significant Event Date(s)

Architect/Builder/Designer/Engineer

Architectural Style

80 other

Vernacular Type

07 Gabled Ell (original); 21 Composite (present)

Construction Date

c. 1900-1905

Alteration Date(s)

0000

Owner's Name & Address (if different)

Historic Function

01 domestic

Historic Subfunction

Anciliary Structures

01A single dwelling

Resource Type

building

No. of Stories

Structural Systems

PR platform frame

Exterior Wall Materials

92 vinyl

Other Materials

Roof Features

20 wood

Roof Shapes

CM complex

Roof Materials

63 asphalt

Foundation Materials

40 stone: 65 concrete

Porches OH one-half Pian IR irregular

Description of Environment and Outbuildings

Located in a residential neighborhood featuring houses of various styles and construction dates. Gabled roof, one-bay garage to rear.

Prepared by

Organization

Date

Millstein/Becker Architectural & Art Historical Research

May '95

Page No. 2

Reference No. Historic Name County Address

037 Cass 701 W. Washington

T: History and Significance

An early occupant of this home was J. D. Glover. Visually, this home appears to have been constructed c. 1900-1905. Because of several modifications, the historic integrity of this home has been jeopardized.

2X: Further Description

The main elevation faces north. Additional features include two off-centered entrances; a partial-width shed porch with spindlework frieze and supports; one/one, double-hung sash fenestration with wooden surrounds; addition, east elevation.

2Z: Sources of Information



AS BLOGICA OF

MISSOURI HISTORIC PROPERTY INVENTORY FORM

Reference No. Roll/Frame P10

Historic Name

Other Names Todd. William: house

County 037 Cass **Address**

801 W. Washington

City/Quad Harrisonville

Ownership

private

Area(s) of Significance/Context(s)

Significant Person(s) Significant Event Date(s)

Architect/Builder/Designer/Engineer

Architecturai Style

80 other

Vernacular Type 49 undetermined

Construction Date

c. 1910-1920

Alteration Date(s)

0000

Owner's Name & Address (If different)

Historic Function

01 domestic

Historic Subfunction

01A single dwelling

Resource Type

building

No. of Stories

Structural Systems

PR platform frame

Exterior Wall Materials

64 asbestos

Other Materials

Roof Features

Ancillary Structures

20 wood

Roof Shapes

CM complex

Roof Materials

63 asphalt

Foundation Materials

Porches

Pian

ST stoop RC rectangle 65 concrete (pressed stone)

Description of Environment and Outbuildings

Located in a residential neighborhood featuring houses of various styles and construction dates. One bay garage to rear.

Prepared by Millstein/Becker Organization

Architectural & Art Historical Research

Date May '95

Page No. 2

Reference No. Historic Name County Address

037 Cass 801 W. Washington

T: History and Significance

Visually, it appears that this home was constructed c. 1910-1920. Because of several modifications, the historic integrity of this home has been slightly maintained.

2X: Further Description

The main elevation faces north. Additional features include a centered gabled entrance with wooden trellis supports; three vertical light over one, double-hung sash fenestration with wooden surrounds; complex roof; rear porch.

2Z: Sources of Information



Reference No. Roll/Frame P7

I for the second

Historic Name

Other Names
Dooley, William; house

County 037 Cass Address 802 W. Washington City/Quad Harrisonville

Ownership

private

Area(s) of Significance/Context(s)

Significant Person(s) Significant Event Date(s)

Architect/Builder/Designer/Engineer

Architectural Style

80 other

Vernacular Type

07 Gabled Ell

Construction Date

c. 1930-1935

Alteration Date(s)

0000

Owner's Name & Address (if different)

Historic Function

01 domestic

Historic Subfunction

01A single dwelling 1

Resource Type

building

No. of Stories

1 1/2

Structural Systems

PR platform frame

Exterior Wall Materials

64 asbestos

Other Materials

Anciliary Structures

20 wood

Roof Shapes

IG intersecting gable

Roof Materials

Roof Features

63 asphalt

DR dormer

Foundation Materials

40 stone

Porches

R1 recessed one-story

Plan LS L-shape

Description of Environment and Outbuildings

Located in a residential neighborhood featuring houses of various styles and construction dates.

Prepared by Millstein/Becker Organization

Architectural & Art Historical Research

Date May '95

Page No. 2

Reference No. Historic Name County Address 802 W. Washington

T: History and Significance

A former occupant of this home was Mr. Lewis, a postal worker. Visually, it appears that this home was constructed c. 1930-1935. Because of several modifications, this home slightly retains its historic integrity.

2X: Further Description

The main elevation faces south. Additional features include an off-centered entrance; recessed partial width porch with wooden posts, single brick plinth and railing; sex/six, double-hung sash fenestration with wooden surrounds; wooden shutters; gable dormers at the west facade.

2Z: Sources of Information



Reference No. Roll/Frame P9

Historic Name

Other Names Smith, William; house

County 037 Cass **Address**

City/Quad

803 W. Washington

Harrisonville

Ownership

private

Area(s) of Significance/Context(s)

Significant Person(s)

Significant Event Date(s)

Architect/Builder/Designer/Engineer

Architectural Style

80 other

Vernacular Type 49 undetermined

Construction Date

Alteration Date(s) 0000

c. 1930s

Owner's Name & Address (if different)

Historic Function

Historic Subfunction 01A single dwelling

Ancillary Structures

01 domestic

Resource Type

No. of Stories

Structural Systems

PR platform frame

Exterior Wall Materials

64 asbestos

Other Materials

20 wood

Roof Shapes

HP hipped

building

Roof Materials

Roof Features

Foundation Materials

Porches

63 asphalt

Plan

65 concrete

R1 recessed one-story

IR irregular

Description of Environment and Outbuildings

Located in a residential neighborhood featuring houses of various styles and construction dates.

Prepared by Millstein/Becker Organization

Date

Architectural & Art Historical Research

May '95

Page No. 2

Reference No. Historic Name County Address

037 Cass 803 W. Washington

T: History and Significance

Visually, it appears that this home was constructed c. 1930s. Because of several modifications, the historic integrity of this home has been slightly jeopardized.

2X: Further Description

The main elevation faces north. Additional features include an obscured entrance; recessed one bay porch with non-original trellis supports; eight/eight, double-hung sash fenestration with wooden surrounds; multipaned semi-hexagonal bay, north facade; close rake; brick chimney.

2Z: Sources of Information



Reference No. Roll/Frame P8

221 - 102 17

Historic Name

Other Names

Aksamit, Johnnie; house

County 037 Cass Address 805 W. Washington City/Quad Harrisonville

Ownership

private

Area(s) of Significance/Context(s)

Significant Person(s) Significant Event Date(s)

Architect/Builder/Designer/Engineer

Architectural Style

80 other

Vernacular Type 11 Pyramid Square

Construction Date

c. 1905-1910

Alteration Date(s)

Owner's Name & Address (If different)

Historic Function

01 domestic

Historic Subfunction

Ancillary Structures

01A single dwelling

Resource Type

building

No. of Stories

1

Structural Systems

PR platform frame

Exterior Wall Materials

92 vinyl; 20 wood

Other Materials

Roof Shapes

HP hipped

Roof Materials

Roof Features
DR dormer

63 asphalt

р

DH dollilei

Foundation Materials

65 concrete

Porches
ST stoop; DK deck

Plan SQ square

Description of Environment and Outbuildings

Located in a residential neighborhood featuring houses of various styles and construction dates.

Prepared by Millstein/Becker

Organization

Architectural & Art Historical Research

May '95

Date

Page No. 2

Reference No. Historic Name County Address

037 Cass 805 W. Washington

T: History and Significance

Visually, it appears that this home was constructed c. 1905-1910. It retains much of its historic integrity.

2X: Further Description

The main elevation faces north. Additional features include a centered entrance with hipped roof and wooden supports; three vertical light over one, double-hung sash fenestration with wooden surrounds; hipped dormer at main facade with exposed rafter tails; rear deck.

2Z: Sources of Information



Reference No. Roll/Frame P6

To Fill Com

Historic Name

Other Names

County 037 Cass **Address**

City/Quad

900 W. Washington Street

Harrisonville

Ownership

private

Area(s) of Significance/Context(s)

architecture

Significant Person(s)

Significant Event Date(s)

Architect/Builder/Designer/Engineer

Atkinson, Floyd, builder

Architectural Style

Vernacular Type

53 Tudor Revival

Construction Date

Alteration Date(s)

c. 1933-1940

0000

Owner's Name & Address (if different)

Historic Function

Historic Subfunction 01A single dwelling

Ancillary Structures

01 domestic

No. of Stories

Resource Type

PR platform frame

Structural Systems

building

Exterior Wall Materials

Other Materials

61 stucco; 30 brick

20 wood; 40 stone

Roof Shapes

Roof Materials

Roof Features

CM complex

63 asphalt

Plan

Foundation Materials **Porches** 65 concrete

ST stoop

RC rectangle

Description of Environment and Outbuildings

Located in a residential neighborhood featuring houses of various styles and construction dates.

Prepared by Millstein/Becker Organization

Date

Architectural & Art Historical Research

May '95

Page No. 2

Reference No. Historic Name County Address 900 N. Washington

T: History and Significance

This home was constructed by Floyd Atkinson, a local builder. Visually, it appears that this home was constructed c. 1933-1940. It is similar to 400 Oakland. This home has retained its historic integrity.

2X: Further Description

The main elevation faces south. Additional features include an off-centered entrance with stone quoining; six/six, double-hung sash fenestration with wooden surrounds; multiple, front-facing gable ends; prominent brick and stone chimney; false half-timbering in gable ends; large rear addition; flat-roof attached garage.

2Z: Sources of Information



CSMICCE -

MISSOURI HISTORIC PROPERTY INVENTORY FORM

Reference No. Roll/Frame P5

Historic Name

Other Names Wornell, Gary; house

County 037 Cass **Address**

City/Quad

905 W. Washington

Harrisonville

Ownership private

Area(s) of Significance/Context(s)

architecture

Significant Person(s)

Significant Event Date(s)

Architect/Builder/Designer/Engineer

Architectural Style

80 other

Vernacular Type

020 Crossplan

Construction Date

c. 1888-1890

Alteration Date(s)

Owner's Name & Address (If different)

Historic Function

01 domestic

Historic Subfunction

01A single dwelling

Ancillary Structures

Resource Type

building

No. of Stories

Structural Systems

PR platform frame

Exterior Wall Materials

21 clapboard

Other Materials

20 wood

Roof Shapes

IG intersecting gable

Roof Materials

WA wrap-around

63 asphalt

Roof Features

Foundation Materials 40 stone; 65 concrete

Porches

Pian TS t-shape

Description of Environment and Outbuildings

Located in a residential neighborhood featuring houses of various styles and construction dates.

Prepared by Millstein/Becker Organization

Architectural & Art Historical Research

Date May '95

Page No. 2

Reference No.

Historic Name

County 037 Cass Address

905 W. Washington

T: History and Significance

A former occupant of this home was Mr. Fitzgerald. Visually, it appears that this home was constructed c. 1888-1890. Despite its condition, it retains much of its historic integrity.

2X: Further Description

The main elevation faces north. Additional features include off-centered, paired doors with single-light upper panel; one/one, double-hung sash fenestration with wooden surrounds; prominent wrap-around porch with spindlework frieze and wooden columns; decorative shingle in gable ends; vergeboards feature modillions; rear addition.

2Z: Sources of Information

