# National Register of Historic Places Registration Form

This form is for use in nominating or requesting determinations for individual properties and districts. See instructions in *How to Complete the National Register of Historic Places Registration Form* (National Register Bulletin 16A). Complete each item by marking "x' in the appropriate box or by entering the information requested. If an item does not apply to the property being documented, enter "N/A" for "not applicable." For functions, architectural classification, materials, and areas of significance, enter only categories and subcategories from the instructions. Place additional entries and narrative items on continuation sheets (NPS Form 10-900a). Use a typewriter, word processor, or computer, to complete all items.

1. Name of Property
historic name Harrison School
other name/site number N/A
2. Location
street & town 4224 Fair Avenue N/A not for publication
city or town St. Louis N/A vicinity
state Missouri code MO county St. Louis (Independent City) code 510 zip code 36115
8) State/Federal Agency Certification
As the designated authority under the National Historic Preservation Act, as amended, I hereby certify that this important in the National Register of Historic Places and meets the procedural and professional requirements set forth in 36 CFR Part 60. In my opinion, the property important in the National Register criteria. I recommend that this property be considered significant in the nationally in the property in the National Register criteria. I recommend that this property be considered significant in the nationally in the property in the national significant in the national significant in the National Register criteria. I recommend that this property be considered significant in the national significant in the national significant in the National Register criteria. I recommend that this property be considered significant in the national Register criteria. I recommend that this property be considered significant in the national Register criteria. I recommend that this property be considered significant in the National Register criteria. I recommend that this property be considered significant in the National Register criteria. I recommend that this property be considered significant in the National Register criteria. I recommend that this property be considered significant in the National Register criteria. I recommend that this property be considered significant in the National Register criteria. I recommend that this property be considered significant in the National Register criteria. I recommend that this property be considered significant in the National Register criteria. I recommend that this property be considered significant in the National Register criteria. I recommend that this property be considered significant in the National Register criteria. I recommend that this property be considered significant in the National Register criteria. I recommend that this property be considered significant in the National Register criteria. I recommend that this property be considered significant in the Nation
Signature of certifying official/Title Date
State or Federal agency and bureau
A National Park Sevice Carification I hereby certify that the property is:    centered in the National Register.   See continuation sheet.   determined eligible for the   National Register.   See continuation sheet.   determined not eligible for the   National Register.   removed from the National   Register.   other, (explain:)

Harrison School		 
Name of Property		

St. Louis (Independent City), MO	
County and State	

Ownership of Property (check as many boxes as apply)	Category of Property (check only one box)	Number of Resources within Property (Do not include previously listed resources in the count.)			
		Contributing	Noncontributing		
⊠ private	⊠ building(s)	1	0	buildings	
public-local	☐ district			sites	
public-State	☐ site			structures	
public-Federal	structure structure			objects	
	☐ object	1	0	Total	
Name of related multiple prop (Enter "N/A" if property is not part of a		Number of contrib in the National Re	outing resources pr gister	eviously listed	
N/A		0			
6. Function or Use Historic Function (Enter categories from instructions)		Current Fu (Enter catego	Inction ries from instructions)		
Education: School		Vacant	·		
				<del></del>	
	<del></del>				
১ চাল্লগ্ৰহাট্যাটা।					
Architectural Classification (Enter categories from instructions)		Materials (Enter catego	ries from instructions)		
Late 19th and Early 20th Century Re	evivals	foundation	Stone		
Romanesque Revival		walls	Brick		
			Stone		
		roof	Slate		
		other			

Narrative Description (Describe the historic and current condition of the property on one or more continuation sheets.)

See continuation sheet(s) for Section No. 7

Harrison School Name of Property	St. Louis (Independent City), MO County and State
Statement of Significance Applicable National Register Criteria (Mark "x" in one or more boxes for the criteria qualifying the property for National Register listing.)	Areas of Significance (enter categories from instructions)
A Property is associated with events that have made a significant contribution to the broad patterns of our history	ARCHITECTURE
☐ B Property is associated with the lives of persons significant in our past.	
C Property embodies the distinctive characteristics of a type, period, or method of construction or represents the work of a master, or possesses high artistic values, or represents a significant and distinguishable entity whose components lack individual distinction.	
D Property has yielded, or is likely to yield, information important in prehistory or history.	Period of Significance
Criteria Considerations (Mark "x" in all the boxes that apply )	Significant Dates 1899
Property is:	1909
☐ A owned by a religious institution or used for religious purposes.	1913
☐ B removed from its original location.	Significant Persons (Complete if Criterion B is marked above) N/A
C a birthplace or grave.	Cultural Affiliation
D a cemetery.	N/A
☐ E a reconstructed building, object, or structure.	Architect/Builder Kirchner, August H.
☐ F a commemorative property.	Ittner, William B
☐ G less than 50 years of age or achieved significance within the past 50 years.	H. Lloyd Building and Construction Company.
Narrative Statement of Significance (Explain the significance of the property on one or more continuation sheets.)  :) (Explain Tablicate Property on one or more continuation sheets.)  :) (Explain the significance of the property on one or more continuation sheets.)  :) (Explain the significance of the property on one or more continuation sheets.)  :) (Explain the significance of the property on one or more continuation sheets.)  :) (Explain the significance of the property on one or more continuation sheets.)	See continuation sheet(s) for Section No. 8
Previous documentation on file (NPS):	Primary location of additional data:
preliminary determination of individual listing (36 CFR 67) has been requested previously listed in the National Register previously determined eligible by the National Register designated a National Historic Landmark recorded by Historic American Buildings Survey  recorded by Historic American Engineering Record #	<ul> <li>State Historic Preservation Office</li> <li>□ Other State agency</li> <li>□ Federal agency</li> <li>□ Local government</li> <li>□ University</li> <li>□ Other Name of repository:</li> </ul>
	See continuation sheet(s) for Section No. 9

Harrison School Name of Property	St. Louis (Independent City), MO County and State
10. Geographical Data	
Acreage of Property 1.157 acres	
UTM References (Place additional boundaries of the property on a continuation sheet.)	
1 Zone 15 741520 Easting 4284120 Northing	2 / Zone Easting / / / / / Northing
3 / / Zone Easting Northing	4 / Zone Easting / / / / / / Northing
Verbal Boundary Description (Describe the boundaries of the property.)	
Property Tax No.	
Boundary Justification (Explain why the boundaries were selected.)	
11. Form Prepared By	See continuation sheet(s) for Section No. 10
name/title Julie Wooldridge	
organization Lafser & Associates	date December 21, 2006
street & number 2285 County Road 316	telephone 573-243-6965
city or town	state MO zip code 63755
A continue of the sum of the completed form:	
Continuation Sheets  Maps A USGS map (7.5 or 15 minute series) indicating the pro- A Sketch map for historic districts and properties having  Photographs: Representative black and white photographs of  Additional items: (Check with the SHPO or FPO for any additional items)	large acreage or numerous resources.  f the property.
Property Oynter name/title HFM Partnership LLC	
street & number 3617 Route CC	telephone 573-635-0211
city or town Jefferson City	
City of town deflerson City	state MO zip code 63109

Paperwork Reduction Act Statement: This information is being collected for applications to the National Register of Historic Places to nominate properties for listing or determine eligibility for listing, to list properties, and to amend existing listings. Response to this request is required to obtain a benefit in accordance with the National Historic Preservation Act, as amended (16 U.S.C. 470 et seq.).

Estimated Burden Statement: Public reporting burden for this form is estimated to average 18.1 hours per response including time for reviewing instructions, gathering and maintaining data, and completing and reviewing the form. Direct comments regarding this burden estimate or any aspect of this form to the Chief, Administrative Services Division, National Park Service, P.O. Box 37127, Washington, DC 20013-7127; and the Office of Management and Budget, Paperwork Reductions Projects (1024-0018), Washington, DC 20503.

# National Register of Historic Places Continuation Sheet

Section number _	7	_ Page	1	Harrison School	
				St. Louis (Independent City), MO	

## Summary:

Constructed in three main phases from 1895 through 1909, Harrison School is a threestory brick elementary school located at 4224 Fair Avenue in St. Louis, Missouri, The south-facing building sits on the northeast corner of Fair Avenue and Green Lea Place. The brick and stone building has a raised basement and three floors of classrooms in two distinct segments linked by an enclosed stairwell. Harrison School is an intact representation of late 19<sup>th</sup> century prototypical elementary school design in St. Louis, with modest Romanesque Revival architectural details in its primary elevation. The details include semicircular brick arches supported by stubby pilasters with simplified Corinthian capitals on the main entrance bay and multiple stone beltcourses. Other details include triple grouped windows, radiating voussoirs (in the arches) and a massive stone keystone with the date, 1895, in raised letters. Architect August H. Kirchner designed the four room first floor of the original building in 1895. William B. Ittner added two floors in 1899 followed by a three-story addition at the rear in 1909. Except for some general updating and vandalism. Harrison School looks much as it did in the early part of the 20<sup>th</sup> century. It retains integrity of location, design, setting, materials, association, and feeling from its period of significance.

## **Elaboration:**

### Site:

Harrison School encompasses the southwest corner of City Block 4897, bounded by Fair Avenue on the west, East Green Lea Place on the south, an alley on the east, and East Carter Avenue on the north. The property measures approximately 160' X 309', enclosed by an iron fence and a rear chain link fence, and bordered by concrete sidewalks. The site includes the main school building measuring approximately 80' x 176', including the 1909 rear addition, the metal name marker and an approximately 33,800 square foot asphalt play yard on the north and east side of the building. (See Figure 1) The surrounding area is comprised of late nineteenth and early twentieth century residential and commercial buildings. When owned by the St. Louis Public School Board the building's address was 4163 Green Lea Place, but after it was sold the property's address was changed by the city to 4224 Fair Avenue.

### **Exterior:**

Harrison School follows the footprint of the prototypical 19<sup>th</sup> century elementary school, designed as an 80' x 76' square block with a 10' X 32' front projection containing the

# National Register of Historic Places Continuation Sheet

Section number	7	Page	_2	Harrison School
		-		St. Louis (Independent City), MO

main entrance. The three story rear addition is a slightly smaller brick cube measuring 76' X 80' with two heptagonal alcoves on the first floor. The addition is connected to the original building by a 36' X 20' corridor. The exterior walls of the original building are red brick with belt courses dividing each level. The rear addition is multicolored brick with a stone course separating the lower level from the upper floors, and protruding from the east side are two heptagonal projections. The low pitched hipped roof is lined with stone coping.

## Front Façade:

The symmetrical primary façade faces southwest. The main entrance is centered on the three story projection, and consists of two boarded doors with four single pane windows in the transom, which rises to an eight pane camber window. Squat stone pilasters hold the wide tan colored brick arch above the central entrance. The date "1895" is inscribed in the keystone. The stone arches and squat columns are mimicked over the two double hung sash windows with fanlight transoms that flank either side of the entrance. "HARRISON" and "SCHOOL" are etched in brick relief above the first level windows. Thick belt courses are found below the first and second level windows, creating a raised basement and denoting the separation between the original building and the 1889 addition. Two eight pane windows fill the basement. The second and third level of the projection contain lighter brick quoined triple banded sash windows with transoms centered on the façade, with stone quoined sash windows with double pane transoms down either side. Flanking the projection on each floor is a group of three brick quoined windows. The second and third levels contain six-over-six windows, with a bricked lower sash resting just above the belt courses. Four pane fixed windows rest above the third floor windows and just below the roofline. The first level contains single pane triple hung windows. Twelve pane windows break the raised basement. These are accented by gauged brick arches. A recessed stone plague is located on the corner of the facade's western first floor (Photo 1 & 2).

## Southeast and Northwest Elevations:

The southeast and northwest elevations are identical, with a few variations as noted below.

The southeast elevation of the original building implements the design features of the main façade. Eight bricked windows fill the raised basement, which is separated from the rest of the building by a thick belt course. The first level contains four brick quoined double-hung windows with transoms on either side of a wide chimney. The chimney rises to the window sills of the second floor, with belt courses at the sill and lintel line of the first floor fenestration. The second and third floor continue the fenestration spacing of the first floor, with eight brick quoined windows found in groups of four. These are

# National Register of Historic Places Continuation Sheet

Section number _	7	_ Page	3	Harrison School	
				St. Louis (Independent City), MO	

twelve-over-twelve pane double hung windows with two pane transoms on the secondfloor, and four-over-four double hung windows with two pane transoms on the third. The northwest elevation of the original building mirrors the southeast elevation, though some twelve-over twelve pane windows can be seen on the third floor. Due to vandalism, some of the windows are missing from both elevations (Photos 2-6).

A stairwell was constructed at the rear of the building in 1899, when the second- and third- floors were added to the main building. Viewed from either the southeast or northwest elevation, the top two floors of this corridor are set back, containing paired four-over-four sash windows. The third-floor fenestration includes two vertically stacked two-light transoms above each window, while the second level only contains one. Two sets of paired metal doors are found on the first level, with ten light transoms above. A stone coped shed roof covers these doors. These entrances were added in 1909, when the rear addition was constructed. The entrances were previously flush with the rest of the corridor, containing paired wood entrance doors with a four-light transom and a four-over-four double hung window to the north east (Photo 3).

The corridor entrances are flush against the multi-colored brick 1909 rear addition. Six paired six-over-twelve wood windows fill the upper levels of the northwest elevation, with boarded windows in the red brick raised basement. Stone belt courses separate the first level from the basement below and the second-floor above. Four two-pane "lookouts" or transom lights are found at the stone coped roofline. The southeast elevation is similar to the northwest, though the basement and first level contain two heptagonal flat roofed 22' wide projections with boarded windows and six pane transoms (Photos 2-6).

## Northeast Elevation:

The rear of the building is symmetrical and divided into three bays. The outer bays contain fifteen pane casement windows. The central bay contains a small brick projection that rises from ground level to the middle of the first floor. It is accented by a flat roof and paired metal entrance doors with ten pane transoms. Three twelve pane casement windows with six pane transoms rest just above the entrance projection. Extending from the second floor into the third are three twelve pane casement windows with two vertically stacked six-light transoms above each window (Photos 4 & 5).

## Interior:

### First Floor:

The original building maintains the prototypical 19<sup>th</sup> century floor plan, with two 28' X 28' classrooms on either side of a 64' long corridor (See Figure 2). The main entrance

# National Register of Historic Places Continuation Sheet

Section number _	7	Page	4	Harrison School
				St. Louis (Independent City), MO

opens to a large vestibule with entry doors to the main hallway (Photo 7 & 8). The original wood doors open to large classrooms which still maintain many of the original features, including chalkboards, wood trims, wood windows, and hardwood floors. Archways open to wardrobes containing the metal hooks that were present at construction. Though new lighting has been installed, the ceiling height has been maintained (Photo 9).

Narrow stairwells separate the original building from the 1909 addition, with thick projecting walls creating a clear division between the two sections (Photo 10). On the east side of the addition is the kindergarten classroom. Accessed by a central door, the kindergarten is 76' x 40' including a wardrobe at the northern end of the room and two large bay windows. The room maintains its wood cabinetry, chalkboards, trim, ceiling height, wood windows, central fireplace, and wood floors. A sink was added to the workroom on the southern side of the room. When the building closed the kindergarten room was used as a lunchroom (Photo 11).

Across the hall is the principal's office, with the original trims and hardwood floors intact. The office consists of two long rectangular rooms connected by a central door. The rooms which house the principal's office were originally designed as a teacher's lounge and girls' bathroom. Beside the office on the west wall of the building is a 40' X 25' classroom that also maintains the original features found in the other classrooms (Photo 12). At the rear of the building is a large glass and wood entry way which accesses the rear stairwell (Photo 13). Stairs lead downward to a rear entrance and up to the second floor (Photos 34-36).

## Second and Third Floor:

The second and third floors are nearly identical, with a few differences as noted below (See Figure 3 & 4). The rear stairwell empties into the central corridor, with two 40' X 25' classrooms on the east and one on the west. The remainder of the west wall is occupied by the girls' and boys' restrooms and the nurse's office (which is a storage room on the third floor). Beyond the central stairwells are two 28' X 28' classrooms on each side of the corridor. The front stairwell on the south side of the building is accessed by glass and wood entrances (Photo 14). The stairwell was added in 1913, with the second floor originally designed to house a principal's office, and the third to be occupied by a library and store room. The rooms on these two floors also maintain the original elements found on the first floor, including wood trims, floors, cabinetry, doors, windows, and ceiling height.

#### Basement:

The basement of Harrison School has a fairly open plan (See Figure 5). The basement area of the original building contains two large store rooms and boys' and girls'

NPS Form 10-900-8 OMB Approval No. 1024-0018 (8-86)

United States Department of the Interior National Park Service

# National Register of Historic Places Continuation Sheet

Section number	7	Page	5	Harrison School
				St. Louis (Independent City), MO

bathrooms with a storage room between them. The rear addition contains a boiler room on the west side of a long corridor and a fan room on the east.

## Integrity:

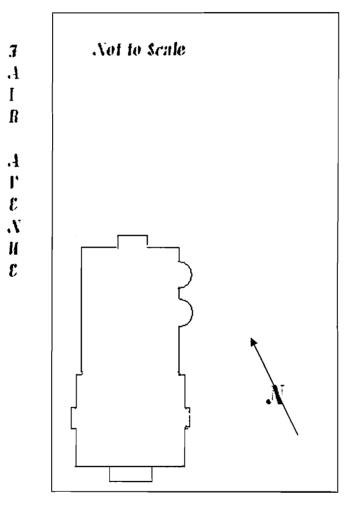
Harrison School is in fair condition, though some vandalism has affected its interior elements. With the exceptions of updates to comply with code, the interior Harrison School has remained unchanged since its historic alterations. The exterior looks much as it did when constructed, though some stone accents have been removed as well as the exterior front stairwell. The building retains excellent integrity of setting, design, feeling, location, and association within its period of significance.

# National Register of Historic Places Continuation Sheet

Section number	7	Page _	6	Harrison School
				St. Louis (Independent City), MO

Figure 1: Site Plan
Designed by Julie Wooldridge, Lafser & Associates: January 10, 2007.

## East Carter Avenue

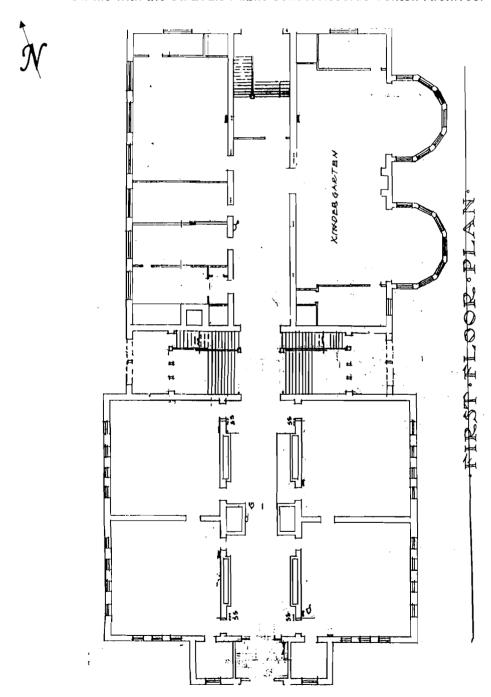


East Green Lea Place

# **National Register of Historic Places Continuation Sheet**

Se <b>c</b> tion numb <b>e</b> r	7	Page	7	Harrison School
				St. Louis (Independent City), MO

Figure 2: First Floor Plan
Source: Ittner, William B. Alteration & Addition: Harrison School, St. Louis: 9 February 1909. On file with the St. Louis Public School Records Center/ Archives.

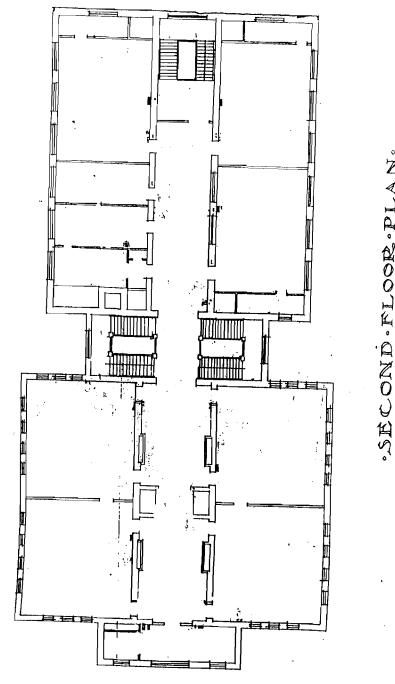


# National Register of Historic Places Continuation Sheet

Section number	7	Page	8	Harrison School
				St. Louis (Independent City), MO

Figure 3: Second Floor Plan

Source: Ittner, William B. Alteration & Addition: Harrison School, St. Louis: 9 February 1909. On file with the St. Louis Public School Records Center/ Archives.



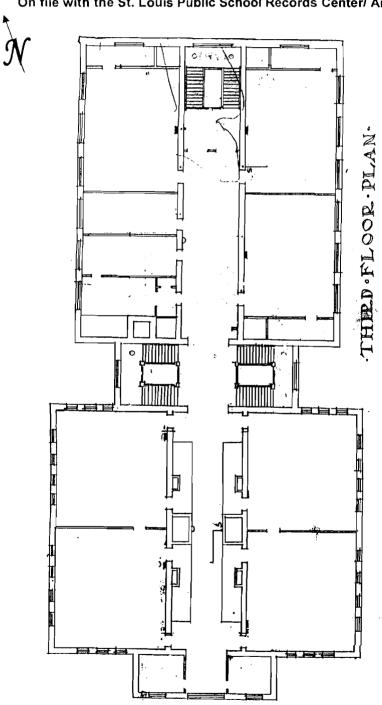
# National Register of Historic Places Continuation Sheet

Section number	7	Page	9	Harrison School
				St. Louis (Independent City), MO

Figure 4: Third Floor Plan

Source: Ittner, William B. Alteration & Addition: Harrison School, St. Louis: 9 February 1909.

On file with the St. Louis Public School Records Center/ Archives.



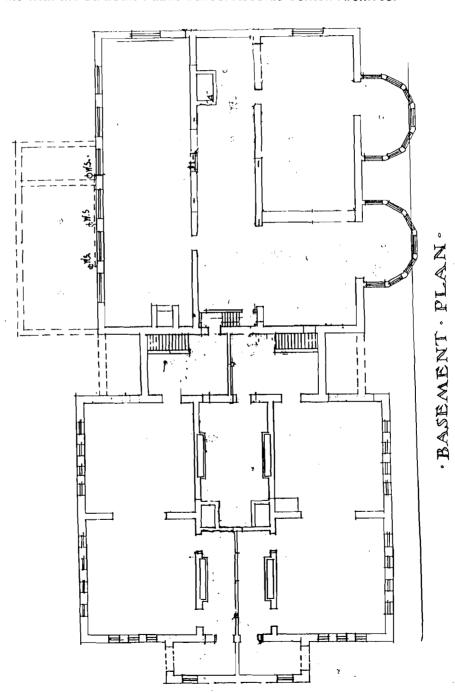
# National Register of Historic Places Continuation Sheet

Section number	7	Page _	10	Harrison School
				St. Louis (Independent City), MO

Figure 5: Basement Floor Plan

Source: Ittner, William B. Alteration & Addition: Harrison School, St. Louis: 9 February 1909.

On file with the St. Louis Public School Records Center/ Archives.



# National Register of Historic Places Continuation Sheet

Section number _	8	Page	11	Harrison School
				St. Louis (Independent City) County, MO

## **Summary:**

Harrison School, located at 4224 Fair Avenue in St. Louis, MO, is locally significant under National Register Criterion C in the area of Architecture. Harrison School is an intact representative example of the prototypical 19<sup>th</sup> century St. Louis elementary school design with modest Romanesque Revival features in its primary elevation. When constructed in 1895, Harrison School represented School Board Architect August H. Kirchner's interpretation of the mandated floor design set by the St. Louis Board of Education. With wide hallways and smaller classrooms, the original one story building catered to the small number of children attending school in the Fairgrounds neighborhood of St. Louis, while implementing the requirements for increased light and air circulation. Additions to the top (1899) and rear (1909) of the building by Commissioner of Schools William B. Ittner, making it into the three-story building that exists today, are indicative of the increase in school attendance and the evolution of school architecture in St. Louis under Ittner's direction. The 1895-1913 period of significance represents the period of time in which considerable historic changes were made to the building.

## Background:

The Fairgrounds neighborhood takes its name from the old St. Louis Fairground Park, which is bounded by North Grand Boulevard, Natural Bridge Avenue, Fair Avenue, and Kossuthe Avenue. Subdivision of the area began in the early 1860s, and development north and west of the park became more rapid at the turn of the century. In 1895 Harrison School was constructed at 4163 Green Lea Place (the address has changed to 4224 Fair Avenue). As the population of the neighborhood increased Harrison School was altered to accommodate the increased number of pupils. The building served as a school in the St. Louis Public School System until 1995 when it was closed, and has remained vacant to the present.

### **Elaboration:**

When August H. Kirchner began working as an architect for the St. Louis Board of Education, strict parameters dictated the function and design of a school building. Rejecting the Lancaster model of education, in which a teacher could have a hundred students at all knowledge levels in one room, the 1857 St. Louis Board of Education selected a graded system that segregated students based on age and achievement. Superintendent Ira Divoll and William Torry Harris worked together to create an educational system and school design that would instill "discipline, life skills, and values as well as the mechanics of reading writing, and arithmetic" into the students' daily activities. The classroom could no longer be housed in any building that contained

# National Register of Historic Places Continuation Sheet

Section number _	8	Page	12	Harrison School
				St. Louis (Independent City) County, MO

vacant space, but instead a school would be designed and constructed specifically for the purpose of education. The mandated model would consist of "uniform buildings for the graded system of education, which would contain twelve classrooms for about 700 students, with the lowest achievement on the first floor and the highest on the third." <sup>2</sup>

These rules constrained the architects who worked for the St. Louis Board of Education until the turn of the century, including School Board Architect H. W. Kirchner. He and his brother, August produced many school buildings in the 1880s, all of which followed the mandated design. After his brother left St. Louis, August was selected as School Board Architect and designed several school buildings between 1891 and 1897. Recognizing the poor air circulation and lack of light available in the other mandated schoolhouses, Kirchner created new designs for his buildings that made them student-friendly. Some of Kirchner's inclusions were wide hallways with large windows at both ends, and smaller classrooms that would allow light to reach every desk, creating a more suitable work environment for pupils and teachers. Many of his buildings incorporated these elements, including Mt. Pleasant School (1896, NR listed 2 May 1985) and Grant School (1893, NR listed 14 February 2006).

By 1895 many of Kirchner's design elements were adopted by the St. Louis Board of Education as necessities in all elementary schools. In the 1895 Annual Report the Board explained that a school should be open to light and air from all sides, which would make a corner lot the most advantageous. A total of 176.6 cubic feet was to be allotted in each classroom per pupil, with the length of the room limited to 33 feet and the width 24 feet. In addition, a classroom was dictated to be no less than 12 feet high and have at least 1/3 of the wall space devoted to windows. Other regulations for stair height and floor materials were described as important parts in keeping a healthy and sanitary school.<sup>4</sup>



St. Louis Board of Education, Annual Report- St. Louis
Board of Education. (St. Louis: St. Louis City), 1895.

Following these guidelines,
August Kirchner designed
Harrison School to serve the
students of the Fairgrounds
neighborhood in the central part of
North St. Louis. Prior to Harrison,
Ashland School, a six room
elementary school constructed in
1870, was the only school in the
area and was constructed prior to
the Fairgrounds neighborhood
inclusion in the St. Louis City
boundaries.<sup>5</sup> Twenty five years
later, Harrison was constructed

# National Register of Historic Places Continuation Sheet

Section number _	8	Page	13	Harrison School
			_	St. Louis (Independent City) County, MO

(for \$14,000) as a four room, one-story building with a foundation capable of supporting two additional stories. This forethought in designing the school to accommodate additional classrooms as the neighborhood's population increased probably saved he Board of Education an immense amount of money.<sup>6</sup>

Harrison School contained the typical exterior elements found on many of Kirchner's buildings. Constructed in the Romanesque Revival style, the school incorporated Kirchner's signature buff brick triple arches with columns, sandstone belt courses and brick basement, though little decoration is featured on the remainder of the building.

In 1897 the Board of Education was significantly reorganized, and William B. Ittner was elected to be the first Commissioner of School Buildings. Ittner had attended public schools in St. Louis, understood their design flaws, and knew how to improve them. When asked to construct the addition to Harrison School in 1899, Ittner was restrained by the foundation from implementing a new design. His two-story \$30,000 addition mimicked the layout of the first floor, but a rear stairwell increased the amount of light obtained by the hallways. Ittner included space for a principal's office and library on the supplementary floors, which had been absent in the previous building. The exterior of the building also reflected Kirchner's work, notably the location of sash windows with transoms and belt courses that replicated the positioning used by Kirchner.

As the first Commissioner of School Buildings, Ittner became a prominent architect in St. Louis and across the country. Designing buildings that discarded the design guidelines of the previous century, Ittner created fireproof buildings that allowed optimal light and air circulation in the absence of electricity, as well as encouraging learning. His designs incorporated the first indoor plumbing and ventilation systems in St. Louis schools, as well as changing classroom sizes and incorporating large kindergarten rooms. Though his first few schools repeated the elements of his predecessors, Ittner eventually altered the floor plan significantly, producing three well recognized "open plan" designs that were modified as required by lot space or budget. These plans include the H-Shape, U-Shape, and E(Open)-Shape Plans, the latter becoming the "standard by which other schools in St. Louis were judged." His experiments in design significantly changed the structure of schools in St. Louis as he produced forty-nine public school buildings during his 17 year career with the School Board, and was copied by architects across the country.

In 1905 Governor Joseph Folk signed compulsory education into law, <sup>10</sup> and forced the St. Louis Public School System to expand its facilities for the education of the additional 2,629 students who had not previously attended. Harrison School's 12 rooms grew increasingly crowded as enrollment quickly swelled to 501 students. <sup>11</sup> Alleviating some of the congestion, Ittner constructed the Farragut School at 4025 Sullivan Avenue which could hold up to 1194 pupils. <sup>12</sup> However, the continuing growth of the city left no choice

# National Register of Historic Places Continuation Sheet

Section number _	8	_ Page	14	Harrison School
_				St. Louis (Independent City) County, MO

but to expand Harrison School once again.

In 1909 Itter added a three floor addition to the rear of the building. At a cost of \$98,000<sup>13</sup> the "new building," as noted in the Annual Reports, mirrored the layout of the original structure, while implementing some atypical features. Created with rectangular classrooms, bathrooms on every floor, and a stairwell at the end of the corridor, the "new building" was conducive to foot traffic in hallways. Students no longer needed to walk to the basement (previously accessed only from the exterior) to use the restroom. Ittner also implemented a unique design for a kindergarten classroom on the first floor, which included two heptagonal bay windows on either side of a central fireplace. Based on a Survey of St. Louis Public Schools conducted in 1989 no other extant school replicates this design feature, though the Grant School possesses a single pentagonal bay on its 1901 addition.

In 1913 Ittner once again remodeled the Harrison School, this time eliminating the principal's office and library to incorporate a front stairwell. This new element not only complied with the fire code, but also allowed a cascade of light to pass farther down the hallways.<sup>16</sup>

Ittner delicately reflected the decorative elements of the original building in the rear addition, continuing the use of stone belt courses and dark brick, as well as window treatment. Ittner also incorporated some of Kirchner's stylistic features, including built in wardrobes, while adding his own details, such as his wood cabinetry. These elements are still present in the building, reflecting the work of two extraordinary architects and the evolution of school architecture at the turn of the century. The design and alterations of Harrison School represent not only the structure of the prototypical school but also the evolution of school designs at the turn of the century. Harrison is the oldest extant public school in the Fairgrounds neighborhood, and its alterations and additions reflect the expansion and development of the neighborhood. Harrison School retains integrity of setting, design, feeling, location, and association within its period of significance.

# National Register of Historic Places Continuation Sheet

Section number _	8	Page _	_15	Harrison School
_		_		St. Louis (Independent City) County, MO

## Notes:

- 1. City of St. Louis. June 30, 1996. St. Louis Historic Context: Education.
- http://stlouis.missouri.org/government/heritage/history/education.htm. (Accessed January 11, 2007).
- 2. Board of Education, Public School Messenger (St. Louis: Department of Instruction of the St. Louis Public Schools, 1938) 104- 105.
- 3. St. Louis Star, The City of St. Louis and Its Resources, St. Louis, 1893, 142.
- 4. St. Louis Board of Education. Annual Report- St. Louis Board of Education 1885-1886. (St. Louis: City of St. Louis 1886)
- 5. Norman L. Wagman. History of St. Louis Neighborhoods-Fairgrounds.

http://stlouis.missouri.org/neighborhoods/history/fairgrounds/text11.htm (Accessed 11 January 2007).

- 6. St. Louis Board of Education.
- 7. Cynthia H. Longwisch. National Register of Historic Places Multiple Property Nomination "The St. Louis, Missouri, Public Schools of William B. Ittner." (Washington D.C.: United States Department of the Interior National Park Service, 2 September 1992.)
- 8. Ittner, William B. Alteration & Addition: Harrison School, St. Louis: 9 February 1909.
- 9. Longwisch.
- 10. City of St. Louis.
- 11. St. Louis Board of Education. Annual Report-St. Louis Board of Education 1906-1907(St. Louis: City of St. Louis 1907) p 132
- 12. Wayman
- 13. City of St. Louis Building Permits. On file with the Comptroller's Office, City Hall.
- 14. Ittner.
- 15. Cynthia H. Longwisch, Architectural/ Historic Survey of St. Louis City Schools. (Missouri State Historic Preservation Office 1989)
- 16. City of St. Louis Building Permits.

# National Register of Historic Places Continuation Sheet

Section number _	9	Page _	16	Harrison School
				St. Louis (Independent City) County, MO

## Bibliography:

Board of Education, <u>Public School Messenger</u>, St. Louis: Department of Instruction of the St. Louis Public Schools, 1938.

City of St. Louis Building Permits. On file with the Comptroller's Office, City Hall.

City of St. Louis. St. Louis Historic Context: Education. Modified 30 June 1996. Accessed December 6, 2006. http://stlouis.missouri.org/government/heritage/history/education.htm

Ittner, William B. Alteration & Addition: Harrison School, St. Louis: 9 February 1909.

Longwisch, Cynthia H. Architectural/ Historic Survey of St. Louis City Schools. Missouri State Historic Preservation Office, 1989.

National Register of Historic Places Multiple Property Nomination "The St. Louis, Missouri, Public Schools of William B. Ittner." Washington D.C.: United States Department of the Interior National Park Service, 2 September 1992.

St. Louis Board of Education. *Annual Report- St. Louis Board of Education 1885-1886.* St. Louis: City of St. Louis 1886.

Annual Report-St. Louis Board of Education 1906-1907. St. Louis: City of St. Louis 1907.

St. Louis Star, The City of St. Louis and Its Resources, St. Louis, 1893

Wagman, Norman L.. History of St. Louis Neighborhoods-Fairgrounds.

http://stlouis.missouri.org/neighborhoods/history/fairgrounds/text11.htm (Accessed 11 January 2007).

# National Register of Historic Places Continuation Sheet

Section number	10	Page	<u> 17</u>	Harrison School
_				St. Louis (Independent City) County, MC

## Verbal Boundary Description:

Harrison School is located at 4224 Fair Avenue on a 50,449 square foot lot on the northwest corner of City Block 4897 as follows: Beginning at the southwest corner of the property, at the intersection of Green Lea and Fair, proceed northeast along Fair Avenue a distance of 309 feet to the property line at East Carter Avenue; then proceed southeast a distance of 106 feet to the property line at the alley east of the schoolhouse; proceed 309 feet southwest down the alley to the property line at Green Lea Place; proceed northwest on Green Lea Place 106 feet to the intersection with Fair Avenue, the point of origin.

## **Boundary Justification:**

The selected boundaries are those historically associated with the Harrison School, including the school itself and its fenced lot.

# National Register of Historic Places Continuation Sheet

Section number	_ 10	Page _	18	Harrison School
_				St. Louis (Independent City) County, MO

## Photograph Log:

The following information applies to all photographs:

Harrison School

St. Louis (Independent City), MO Photographer: Cary Winchester

Date: December 2006

Negative Location:

Lafser & Associates 2285 County Road 316 Jackson, MO 63755

Photo #	<u>View</u>
1	Front (SW) elevation from Green Lea Place
2	SW elevation from Green Lea Place
3	SE elevation from lot
4	SE & NE elevations from East Carter Avenue
5	NW elevation from corner of Fair Avenue and East Carter
6	NW elevation from corner of Fair Avenue and Green Lea Place
7	Front stairwell 1 <sup>st</sup> floor
8	1 <sup>st</sup> floor hall
9	1895 classroom 1 <sup>st</sup> floor
10	Side stairwell 1 <sup>st</sup> floor
11	Kindergarten
12	1909 classroom 1 <sup>st</sup> floor
13	Rear stairwell 1st Floor
14	2 <sup>nd</sup> Floor stairwell

# **National Register of Historic Places Continuation Sheet**

Section number	10	Page	19	Harrison School
	-	-		St. Louis (Independent City) County, MO

Photo Key- Adapted from: Ittner, William B. Alteration & Addition: Harrison School, St. Louis: 9 February 1909. On file with the St. Louis Public School Records Centerl Archives.

