

REFERENCE NUMBER	REFERENCE NUMBER  A. HISTORIC NAME									
B. COUNTY	· · · · · · · · · · · · · · · · · · ·	C. (	OTHER NAME (S)							······································
031 Cape Girard	leau	Cap	oe Girardeau Vis	itor's Bure	au					
D. ADDRESS			313.300		E. CITY		F. VICINITY	G. RES	TRICTED	H. ACREAGE
100 Broadway					Cape Girardeau					
I. SECTION	J. TOWNSHIP	K. RANG	E L. SPANISH	1 LAND GRAI	VT	M. QUARTER SECTION	ONS	N. OWNERSHI	P	
5								PRIVATE MIXED	] LOCAL ⊠ S	TATE   FEDERAL
O. AGENCY(S)							•			***************************************
1.			NORTHING			2.				
P. UTM ZONE		US	GS QUADRANGLE	Q. AF	REA(S) OF SIGN	IFICANCE/CONT	EXT(S)			
1.	1 1 1 1 1		1 1 1	1 1			1. 0	50 Comme	erce	
2.	1 1 1 1 1		1 1 1	1 1			2.			
3.	1 1 1 1 1		1 1 1	1 1			3.			
4.	1 1 1 1 1		1 1 1	/ /			4.			
R. SIGNIFICANT PERSON(S)				T. 9	SIGNIFICAN	CE				
1.						ded into three sect				
2.				pro	jects slig	ntly past the westerns or astern section is or	ern section. A	bove entrand	ce is verticall	y-corrugated
3.	on	the Broad	dway façade. The	east elevation	n of the build	ling has ten s	ingle pane			
S. SIGNIFICANT EVENT DATE(S)					windows divided with vertical aluminum beams and each has a metal kickplate below.  On either side of the windows is corrugated concrete.					
1.										
2.					See Con	tinuation Sheet				

Broadway 2. A. ARCHITECT/BUILDER/DESIGNER/ENGINEER 1. 2. 3. 2.b. ARCHITECTURAL STYLE 2.C. VERNACULAR TYPE 70 Modern Movement 2.D. CONSTRUCTION DATE 2.E. ALTERATION DATE (CIRCA) 1956 1. 3. 2. 5. 2.F. RECONSTRUCTION DATE 2.G. DATE MOVED 2.H. DESTRUCTION DATE 2.I. OWNER'S NAME & ADDRESS (IF DIFFERENT) (CIRCA) 2.J. HISTORIC FUNCTION 1. 02 COMMERCE/TRADE 2. 04 GOVERNMENT 3. 5. 2.K. HISTORIC SUBFUNCTION 2.L. NO. OF ANCILLARY STRUCTURES 2.M. RESOURCE TYPE 2.N. STORIES 

 □
 □
 □
 □
 □
 □
 □
 □
 □
 □
 □
 □
 □
 □
 □
 □
 □
 □
 □
 □
 □
 □
 □
 □
 □
 □
 □
 □
 □
 □
 □
 □
 □
 □
 □
 □
 □
 □
 □
 □
 □
 □
 □
 □
 □
 □
 □
 □
 □
 □
 □
 □
 □
 □
 □
 □
 □
 □
 □
 □
 □
 □
 □
 □
 □
 □
 □
 □
 □
 □
 □
 □
 □
 □
 □
 □
 □
 □
 □
 □
 □
 □
 □
 □
 □
 □
 □
 □
 □
 □
 □
 □
 □
 □
 □
 □
 □
 □
 □
 □
 □
 □
 □
 □
 □
 □
 □
 □
 □
 □
 □
 □
 □
 □
 □
 □
 □
 □
 □
 □
 □
 □
 □
 □
 □
 □
 □
 □
 □
 □
 □
 □
 □
 □
 □
 □
 □
 □
 □
 □
 □
 □
 □
 □
 □
 □
 □
 □
 □
 □
 □
 □
 □
 □
 □
 □
 □
 □
 □
 □
 □
 □
 □
 □
 □
 □
 □
 □
 □
 □
 □
 □
 □
 □
 □
 □
 □
 □
 □
 □
 □
 □
 □
 □
 □
 □
 □
 □
 □
 □
 □
 □
 □
 □
 □
 □
 □
 □
 □
 □
 □
 □
 □
 □
 □
 □
 □
 □
 □
 □
 □
 □
 □
 □
 □
 □
 □
 □
 □
 □
 □
 □
 □
 □
 □
 □
 □
 □
 □
 □
 □
 □
 □
 □
 □
 □
 □
 □
 □
 □
 □
 □
 □
 □
 □
 □
 □
 □
 □
 □
 □
 □
 □
 □
 □
 □
 □
 □
 □
 □
 □
 □
 □
 □
 □
 □
 □
 □
 □
 □
 □
 □
 □
 □
 □
 □
 □
 □
 □
 □
 □
 □
 □
 □
 □
 □
 □
 □
 □
 □
 □
 □
 □
 □
 □
 □
 □
 □
 □
 □
 □
 □
 □
 □
 □
 □
 □
 □
 □
 □
 □
 □
 □
 □
 □
 □
 □
 □
 □
 □
 □
 □
 □
 □
 □
 □
 □
 □
 □
 □
 □
 □
 □
 □
 □
 □
 □
 □
 □
 □
 □
 □
 □
 □
 □
 □
 □
 2.O. STRUCTURAL SYSTEMS 2.P. EXTERIOR WALL MATERIALS 2.O. OTHER MATERIALS 1. CB Concrete block 1. 1. 30 Brick 2. LB Load bearing brick 2.R. ROOF SHAPES 2.S. ROOF MATERIALS 2.T. ROOF FEATURES 1. FT Flat 1. 1. 2.U. FOUNDATION MATERIALS 2. 2. 2. 3. 3. 3. 2.V. PORCHES 2.W. PLAN RC Rectangle 1. 2.X. FURTHER DESCRIPTION 2.Y. DESCRIPTION OF ENVIRONMENT AND OUTBUILDINGS

2.Z. SOURCES OF INFORMATION PREPARED BY ORGANIZATION DATE Julie Wooldridge, Melissa Winter, Frank Ruf Southeast Missouri State University April 17, 2006



REFERENCE NUMBER			A. HISTO	ORIC NAME								
B. COUNTY		'	C. OTHER	R NAME (S)								
031 Cape	e Girardeau		Renaissa	ance								
D. ADDRESS					E. CITY			F. VI	CINIT	,	G. RESTRICTED	H. ACREAGE
109 Broadway					Cap	Cape Girardeau						~
I. SECTION	J. TOWNSHIP	K. RA	ANGE	L. SPANISH LAND	GRANT		M. QUARTER SEC	TIONS		N. O	WNERSHIP	
5	30	14	1								RIVATE   LOCAL	STATE   FEDERAL
O. AGENCY(S)												
1.				,,,,,,,,,,,,,,,,,,,,,,,,,,,,,,,,,,,,,,			2.		,			
P. UTM ZONE	EASTING		NOF	RTHING		US	GS QUADRANGLE		Q. <i>I</i>	AREA(S)	OF SIGNIFICANCE/COM	NTEXT(S)
1.	/ / / /								1.	050 C	Commerce	
2.	1 1 1 1	1	/	'					2.			
3.	1 1 1 1	1							3.			
4.	1 1 1 1	1	/	1 1 1 1					4.			
R. SIGNIFICANT PERSO	DN(S)				T. SIGNIF	ICAN	CE				•	
1.											mercial store entra	
2.					has herri	ngb	one pattern brick	k design :	sectio	ned in	dows. The area ab to three portions, of of each section. F	one above each
3.							,					
S. SIGNIFICANT EVENT DATE(S)												
1.												
					☐ See (	Cont	inuation Sheet					

109 Broadway

2. A. ARCHITECT/BUILDER/DESIGNER	R/ENGINEER				
1.	2.		3.		
2.b. ARCHITECTURAL STYLE		2.C.	VERNACULAR TYPE		
		67	Multiple Entry with Display Windows		
2.D. CONSTRUCTION DATE (CIRCA)	2.E. ALTERATION DATE	•			
1925	1.	2. 3.	4.	5.	
2.F. RECONSTRUCTION DATE (CIRCA)	2.G. DATE MOVED 2.H. DEST	RUCTION DATE 2.I	. OWNER'S NAME & ADDRESS (IF DIFFERENT)		
2.J. HISTORIC FUNCTION	<u> </u>	***************************************	A SAME TO A SAME		
1. 02 COMMERCE/TRADE	2.	3.	4.	5.	
2.K. HISTORIC SUBFUNCTION					
1.	2.	3.	4.	5.	
2.L. NO. OF ANCILLARY STRUCTURES	2.M. RESOURCE TYPE		2.N. STORIES		
	BUILDING SITE	STRUCTURE OBJECT	1. 1 2.	3.	
2.O. STRUCTURAL SYSTEMS	2.P. EXTERIOR WALL MA	ATERIALS 2	.Q. OTHER MATERIALS		
1. UD Undetermined	1. 30 Brick	1	3.		
2.	2.	2	2. 4.		
2.R. ROOF SHAPES	2.S. ROOF MATERIALS	2	T.T. ROOF FEATURES		
1. FT Flat	1.	1	٠. <b>4</b> .		
2.	2.	2	2.U. FOUNDATION MA 2. 1.	TERIALS	
3.	3.	3	3. 2.		
2.V. PORCHES 1.	2.	3.	2.W. PLAN RC Rectangl	e	
2.X. FURTHER DESCRIPTION		2.Y. DESCRIPTION	N OF ENVIRONMENT AND OUTBUILDINGS		
2.Z. SOURCES OF INFORMATION	PREPARED BY		ORGANIZATION DA		
Julie Wooldridge, Melissa Winter, Frank Ruf			f Southeast Missouri State University		



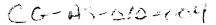
## CG-PS-010-003 MISSOURI HISTORIC PROPERTY INVENTORY FORM

REFERENCE NUMBER		A.	A. HISTORIC NAME								
B. COUNTY		C. (	OTHER NA	AME (S)							
031 Cape Girar	deau		ur House								
D. ADDRESS					E. CITY F. V			F. VICINITY		G. RESTRICTED	H. ACREAGE
113 Broadway					Cape Girardeau						
I. SECTION	J. TOWNSHIP	K. RANG	GE L	SPANISH LAND							
5										RIVATE   LOCAL   S	TATE   FEDERAL
O. AGENCY(S)											
1.			:	2.							
P. UTM ZONE	IING		USGS	QUADRANGLE	Q. A	REA(S)	OF SIGNIFICANCE/CONT	EXT(S)			
1.	1 1 1 1 1		/	/ / / /				1.			
2.	1 1 1 1 1		/	1 1 1 1				2.			
3.	1 1 1 1 1		/	1 1 1 1	,			3.			
4.	1 1 1 1 1		/	1 1 1 1				4.			
R. SIGNIFICANT PERSON(S)					T. SIGNIFI	CANCE	-				
1.					One story	y bric	k building with fla	at roof, conc	rete fo	oundation, and comm	non bond brick.
2.					by a rece	essed	second entrance	and display	windo	ge display window a w. Display window	to the west of
3.		main entr	rance	e has vertical sidii	ng as kickpla	te. Av	wning runs the lengt	h of the façade.			
S. SIGNIFICANT EVENT DATE(S)											
1.					☐ See Continuation Sheet						
2.					∐ See C	_ontir	nuation Sheet				

113 Bloadway

2. A. ARCHITECT/BUILDER/DESIGNER/ENGINEER										
1.		2.			3.					
2.b. ARCHITECTURAL STYLE			2.C.	. VERNACULAR TYPE						
			67	Multiple Entry with	Display Windows					
2.D. CONSTRUCTION DATE	2.E. ALTERATION DATE									
(CIRCA) 1920	1.	2.	3.		4.	5.				
2.F. RECONSTRUCTION DATE (CIRCA)	2.G. DATE MOVED	2.H. DESTRUCTION DATE	2.1	I. OWNER'S NAME & AI	DDRESS (IF DIFFERENT)					
2.J. HISTORIC FUNCTION										
1. 18 UNKNOWN	2.		3.		4.		5.			
2.K. HISTORIC SUBFUNCTION					-					
1.	2.	3.		4.		5.				
2.L. NO. OF ANCILLARY STRUCTURES	2.M. RESOURCE 1	YPE		2.N. STORIES						
	BUILDING     ■	SITE STRUCTU	RE OBJECT	1. 1	2.		3.			
2.O. STRUCTURAL SYSTEMS	2.P. EXTERIOR	WALL MATERIALS		2.Q. OTHER MATERIAL						
1. UD Undetermined	1. 30 Brick		:	1	3.					
2.	2.			2.	4.					
2.R. ROOF SHAPES	2.S. ROOF MATE	RIALS		2.T. ROOF FEATURES						
1. FT Flat	1.			1.	4.					
2.	2.		:	2.	<ol> <li>2.U. FOUNDATION MATERIA</li> <li>65 Concrete</li> </ol>	LS				
3.	3.			3.	2.	-				
2.V. PORCHES 1.	2.		3.		2.W. PLAN RC Rectangle					
2.X. FURTHER DESCRIPTION			2.Y. DESCRIPTIO	N OF ENVIRONMENT AI	ND OUTBUILDINGS					
2.Z. SOURCES OF INFORMATION	PREPARED BY			ORGANIZATION			DATE			
	Julie Wooldridge, Melissa Winter, Frank Ruf			f Southeast Missouri State University			April 17, 2006			





REFERENCE NUMBER										
B. COUNTY		C. C	OTHER NAME (S)							· · · · · · · · · · · · · · · · · · ·
031 Cape Girar	deau	Rive	erview Counceling							
D. ADDRESS				E	E. CITY F. VICIN				G. RESTRICTED	H. ACREAGE
115 Broadway					Cape Girardeau					
I. SECTION	J. TOWNSHIP	K. RANG	E L. SPANISH LA	ND GRANT		M. QUARTER SECTION	ONS	N. OW	NERSHIP	
5								_	VATE LOCAL S	TATE   FEDERAL
O. AGENCY(S)										
1.						2.				
P. UTM ZONE EASTING NORTHING					US	GS QUADRANGLE	Q. AF	REA(S) (	OF SIGNIFICANCE/CONT	EXT(S)
1.			1 1 1 1	1			1. 0	)50 Cd	ommerce	
2.	1 1 1 1 1		1 1 1 1	1			2.			
3.	1 1 1 1 1		1 1 1 1	1			3.			
4.	1 1 1 1 1		1 1 1 1	1			4.			
R. SIGNIFICANT PERSON(S)			•	T. SIG	NIFICAN	CE	•			
1.				Two s	tory br	ick commercial bu	ilding with sid	le gabl	led roof. Four deco	rative, not
2.				colum	ns are	1/4 of the width of	of the outer co	olumns	the first floor. Two	m light is
3.					ns is o	ne single pane wir	ndow. A deco	rative	the first/second and faux band sits abovenree symmetrically	e the columns,
S. SIGNIFICANT EVENT DATE(S)				sliding windows with segmental arches and plain lug sills. Cornice line has dentils. Sky light centered on north side of roof.						
1. 2.					See Continuation Sheet					
2.					C COIII	indution Sheet				

115 Broadway

2. A. ARCHITECT/BUILDER/DESIGNER	/ENGINEER						
1.		2.		3	3.		
2.b. ARCHITECTURAL STYLE			2.C. V	ERNACULAR TYPE			
			69 O	ther vernacular co	ommercial building		
2.D. CONSTRUCTION DATE (CIRCA)	2.E. ALTERATION DATE						
(CIRCA)	1.	2.	3.		4.	5.	
2.F. RECONSTRUCTION DATE (CIRCA)	2.G. DATE MOVED	2.H. DESTRUCTION DAT	E 2.I.	OWNER'S NAME & AD	DRESS (IF DIFFERENT)		
2.J. HISTORIC FUNCTION		J					
1. 02 COMMERCE/TRADE	2. 12 l	HEALTH CARE	3.		4.		5.
2.K. HISTORIC SUBFUNCTION							
1.	2.	3.		4.		5.	
2.L. NO. OF ANCILLARY STRUCTURES	2.M. RESOURC	E TYPE		2.N. STORIES			
	BUILDING	SITE STRUCT	URE OBJECT	1. 2	2.		3.
2.O. STRUCTURAL SYSTEMS	2.P. EXTERI	OR WALL MATERIALS		OTHER MATERIALS			<u> </u>
1. LB Load bearing brick	1. 30 Brick		1.		3.		
2.	2.		2.	2. 4.			
2.R. ROOF SHAPES	2.S. ROOF M/	ATERIALS	2.1	. ROOF FEATURES			
1. GB Gable	1.		1.		4.		
2.	2.		2.		2.U. FOUNDATION MATERIA	LS	
			3	1000	1.		
3.	3.		3.		2.		
2.V. PORCHES 1.	2.		3.		2.W. PLAN RC Rectangle		
2.X. FURTHER DESCRIPTION	۷.			OF ENVIRONMENT AN	<u> </u>		
2.Z. SOURCES OF INFORMATION	2.Z. SOURCES OF INFORMATION PREPARED BY				ORGANIZATION DATE		
Catie Myers, Melissa Winter, Frank Ruf				Southeast Missouri State University			April 17, 2006



CG-HS-60-005 MISSOURI HISTORIC PROPERTY INVENTORY FORM

REFERENCE NUMBER	HISTORIC NAME					,			
B. COUNTY		C. C	OTHER NAME (S)						
031 Cape Girard	deau	Ye (	Olde House						
D. ADDRESS	· · · · · · · · · · · · · · · · · · ·			E. CITY	•	F. VICINITY	G. RESTRICTED	H. ACREAGE	
120 Broadway				Cape Girardeau					
I. SECTION	J. TOWNSHIP	K. RANGI	E L. SPANISH LANI	O GRANT	OWNERSHIP				
5	30	14					PRIVATE LOCAL S	STATE   FEDERAL	
O. AGENCY(S)						•			
1.				_	2.				
P. UTM ZONE	EASTING		NORTHING	U	SGS QUADRANGLE	Q. AREA(	S) OF SIGNIFICANCE/CON	TEXT(S)	
1.			1 1 1 1	/		1. 030	Architecture		
2.	1 1 1 1 1		1 1 1 1	1		2. 050	Commerce		
3.	1 1 1 1 1		1111	/		3.			
4.	1 1 1 1 1		1 1 1 1 1			4.			
R. SIGNIFICANT PERSON(S)				T. SIGNIFICA	NCE		-		
1.				2 story red	brick building with	side gabled roof.	Three arched inset b	ays on façade	
2.		has cast iro	n balcony, with doo	or in the center fla	in the two western ba anked by two window	s; all three			
3.		openings have brick segmental arches. Decorative brick cornice line. West elevation first floor has three windows. South window is same as the first floor windows on south façade. Two northern windows on first floor and three evenly spaced windows.							
S. SIGNIFICANT EVENT DATE(S		on second floor are same as windows on second floor of south façade. Cast iron balcony on the north and center windows. Two windows are located in the gable.							
1. 2.									
۷.		See Continuation Sheet							

120 Broadway

2. A. ARCHITECT/BUILDER/DESIGNER/	ENGINEER		· · · · · · · · · · · · · · · · · · ·					
1.		2.			3	3.		
2.b. ARCHITECTURAL STYLE			2.0	.C. VE	RNACULAR TYPE			
80 Other			69	Ot	ther vernacular co	ommerical buildings		
2.D. CONSTRUCTION DATE (CIRCA)	2.E. ALTERATION DATE							
	1.	2.	3.	•		4.	5.	
2.F. RECONSTRUCTION DATE (CIRCA)	2.G. DATE MOVED	2.H. DESTRUCTION DAT	E 2	2.I. O	OWNER'S NAME & ADI	DRESS (IF DIFFERENT)		-
2.J. HISTORIC FUNCTION								
1. 02 COMMERCE/TRADE	2.		3.			4.		5.
2.K. HISTORIC SUBFUNCTION								
1.	2.	3.			4.		5.	
2.L. NO. OF ANCILLARY STRUCTURES	2.M. RESOURCE	TYPE		2.	.N. STORIES			
	BUILDING	SITE STRUCT	URE OBJECT	1	. 2.5	2.		3.
2.O. STRUCTURAL SYSTEMS	2.P. EXTERI	OR WALL MATERIALS			OTHER MATERIALS			J.
1. LB Load bearing brick	1. 30 Brick			1.		3.		
2. CB Concrete block	2.			2.		4.		!
2.R. ROOF SHAPES	2.S. ROOF MA	TERIALS		2.T.	ROOF FEATURES			
1. GB Gable	1.			1.		4.		
2.	2.			2.		2.U. FOUNDATION MATE  1.	RIALS	
3.	3.			3.		2.		
2.V. PORCHES			2			2.W. PLAN RC Rectangle		
1. 2.X. FURTHER DESCRIPTION	2.		3. 2.Y. DESCRIPTION	ON O	F ENVIRONMENT AN	<del></del>	<u></u>	
2.Z. SOURCES OF INFORMATION	PREPARED BY				ORGANIZATION			DATE
Melissa Winter and Frank Ruf				Southeast Missouri State University			April 17, 2006	





DESCRIPTION AND AND AND AND AND AND AND AND AND AN											
REFERENCE NUMBER		A. H	HISTORIC NAME								
							.,,				
B. COUNTY		C. 0	THER NAME (S)								
031 Cape Girard	leau	Key'	's Music								
D. ADDRESS		<u> </u>		E. CITY	,	F. VICINITY	/ IG	i. RESTRICTED	H. ACREAGE		
				Cape Girardeau				,			
121 Broadway	T					<u> </u>	1				
I. SECTION	J. TOWNSHIP	K. RANGE	L. SPANISH LAND	GRANT	M. QUARTER SECTION	ONS	N. OWN	ERSHIP			
-	20							ATE 🗌 LOCAL 🔲 S	TATE  FEDERAL		
5 O. AGENCY(S)	30	14	- L	_			MIXI	ED			
O. AGENCI(3)											
1.					2.						
P. UTM ZONE	NORTHING	U	SGS QUADRANGLE	Q. <i>A</i>	AREA(S) OF	SIGNIFICANCE/CONT	EXT(S)				
	1 1 1 1 1	,									
1.	/ / / / /		, , , , ,			1.	050 Com	merce			
				,							
2.	1 1 1 1 1		1 1 1 1 1			2.					
						2.		· · · · · · · · · · · · · · · · · · ·			
3.	1 1 1 1 1		1 1 1 1 1	'		3.					
	1 1 1 1 1		1 1 1 1 1			4.					
4.											
R. SIGNIFICANT PERSON(S)				T. SIGNIFICA	NCE						
1.				3 story brick	k building with hipp	ed roof. Fac	cade has	five bays, four of	which are		
					dows with 2 pane to						
2.					e second bay from						
3.					nn supporting the e						
3.			irse with three sets bove. Another belt								
S. SIGNIFICANT EVENT DATE(S)											
	!	three sets of paired windows with decorative arched brick above and concrete sills below. Similar window patterns are found on the east elevation, with three awing-									
1.		covered bays on the first floor.									
2.				☐ See Continuation Sheet							
۷.	2.					See Continuation Sheet					
				1							

121 Brosoway

2. A. ARCHITECT/BUILDER/DESIGNE	R/ENGINEER					
1.		2.			3.	
2.b. ARCHITECTURAL STYLE			2.0	C. VERNACUL	AR TYPE	
62 Commercial Style			63	Corner Ent	rance	
2.D. CONSTRUCTION DATE (CIRCA)	2.E. ALTERATION DATE					
1892	1.	2.	3.		4.	5.
2.F. RECONSTRUCTION DATE (CIRCA)	2.G. DATE MOVED	2.H. DESTRUCTION DAT	TE 2	.I. OWNER'S	NAME & ADDRESS (IF DIFFERENT)	
2.J. HISTORIC FUNCTION						
1. 02 COMMERCE/TRADE	2. 03 9	SOCIAL	3.		4.	5.
2.K. HISTORIC SUBFUNCTION						
NO. OF ANCILLARY STRUCTURES	2. 2.M. RESOURCE	3. F TYPE		2.N. STO	4. RIFS	5.
Z.E. NO. OF ANGLES IN STRUCTURES		SITE STRUCT	une 🗆 oniect	2 0.0		
					3 2.	3.
2.O. STRUCTURAL SYSTEMS	2.P. EXTER	IOR WALL MATERIALS		2.Q. OTHER	MATERIALS	
LB Load bearing brick	1. 30 Brick			1.	3.	
2.	2.			2.	4.	
2.R. ROOF SHAPES	2.S. ROOF M	ATERIALS		2.T. ROOF F	EATURES	
1. HP Hipped	1.			1.	4.	
2.	2.			2.	2.U. FOUNDATION MATERI 1.	ALS
3.	3.			3.	2.	
2.V. PORCHES	2	· ·	2		2.W. PLAN RC Rectangle	
1. 2.X. FURTHER DESCRIPTION	2.		3.  2.Y. DESCRIPTION	ON OF ENVIR	DNMENT AND OUTBUILDINGS	
2.Z. SOURCES OF INFORMATION	PREPARED BY			ORGANIZATION		
Julie Wooldridge, Melissa Winter, Frank Ruf			rank Ruf	Southeast Missouri State University		






## CG・Aラーローロー MISSOURI HISTORIC PROPERTY INVENTORY FORM

REFERENCE NUMBER	HISTORIC NAME									
B. COUNTY  031 Cape Girard	leau		OTHER NAME (S) st General Baptist Chui	rch						
D. ADDRESS	10-10-10-10-10-10-10-10-10-10-10-10-10-1	<b>_</b>	9	E. CITY F. VI			G. RESTRICTED	H. ACREAGE		
200 Broadway				Cape Girardeau						
I. SECTION	J. TOWNSHIP	K. RANG	E L. SPANISH LAND	GRANT	M. QUARTER SECTION	ONS	N. OWNERSHIP			
5	30	14					□ PRIVATE □ LOCAL □     □ MIXED	STATE   FEDERAL		
O. AGENCY(S)	•		•			•	-			
1.					2.					
P. UTM ZONE	EASTING		NORTHING	U:	GGS QUADRANGLE	Q. AF	REA(S) OF SIGNIFICANCE/C	ONTEXT(S)		
1.	1 1 1 1 1		11111			1. 2	260 Religion			
2.	1 1 1 1 1		1 1 1 1 1			2.				
3.	1 1 1 1 1		1 1 1 1 1			3.				
4.	1 1 1 1 1		1 1 1 1 1			4.				
R. SIGNIFICANT PERSON(S)			1	T. SIGNIFICA	NCE	· · · · · · · · · · · · · · · · · · ·				
1.				Gothic Reviv	al church with arc	hed stained gl	lass windows and stee	ple. Front façade		
2.	,			has a bricke	d-in arched door a continues into a wa	ind decorative	brick cornice line above	ve. Decorative		
3.										
S. SIGNIFICANT EVENT DATE(S)	)									
1.										
2.				☐ See Con	tinuation Sheet					

260 Prochains

2. A. ARCHITECT/BUILDER/DESIGNE	R/ENGINEER		J					
1.		2.		3	3.			
2.b. ARCHITECTURAL STYLE			2.C. \	ERNACULAR TYPE				
54 Late Gothic Revival			73 S	iide Steeple				
2.D. CONSTRUCTION DATE	2.E. ALTERATION DATE		_					
(CIRCA) 1893	1. 1950	2. 1988	3.		4.	5.		
2.F. RECONSTRUCTION DATE (CIRCA)	2.G. DATE MOVED	2.H. DESTRUCTION DAT	E 2.I.	OWNER'S NAME & AD	DRESS (IF DIFFERENT)			
2.J. HISTORIC FUNCTION								
1. 06 RELIGION	2.		3.		4.		5.	
2.K. HISTORIC SUBFUNCTION								
1.	2.	3.		4.		5.		
2.L. NO. OF ANCILLARY STRUCTURES	S 2.M. RESOURC	E TYPE		2.N. STORIES		-		
	BUILDING	SITE STRUCTU	JRE OBJECT	1. 1	2.		3.	
2.O. STRUCTURAL SYSTEMS	2.P. EXTER	OR WALL MATERIALS	2.0	OTHER MATERIALS	5			
1. LS Load bearing stone	1. 30 Brick		1.		3.			
2.	2.		2.	2. 4.				
2.R. ROOF SHAPES	2.S. ROOF MA	ATERIALS	2.1	. ROOF FEATURES				
1. GB Gable	1.		1.		4.			
2.	2.		2.		2.U. FOUNDATION MATERI	ALS		
					1.			
3.	3.		3.		2.			
2.V. PORCHES 1.	2		2		2.W. PLAN TS T-shape			
2.X. FURTHER DESCRIPTION	2.		3. 2.Y. DESCRIPTION (	OF ENVIRONMENT AN				
2.Z. SOURCES OF INFORMATION	PREPARED BY			ORGANIZATION			DATE	
	Julie Wooldri	dge, Melissa Winter, Fr	rank Ruf	Southeast Missouri State University				

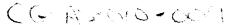


REFERENCE NUMBER  A. HISTORIC NAME										
B. COUNTY		C. 0	OTHER NAME (S)							
031 Cape Girard	leau	Boys	s and Girls Club							
D. ADDRESS				E. CITY F. VICINITY G. RESTRICTED F				H. ACREAGE		
232 Broadway				Cape Girardeau						
I. SECTION	J. TOWNSHIP	K. RANGE	E L. SPANISH LAND	GRANT		M. QUARTER SECTION	ONS	N. OV	WNERSHIP	
5	30	14						_	RIVATE 🗌 LOCAL 🖾 S MIXED	TATE   FEDERAL
O. AGENCY(S)										
1.						2.				
P. UTM ZONE	EASTING		NORTHING		US	GS QUADRANGLE	Q. A	REA(S)	OF SIGNIFICANCE/CONT	TEXT(S)
1.	1 1 1 1 1		1 1 1 1 1			·	1.	300 C	Other	
2.	1 1 1 1 1		1 1 1 1 1				2.			
3.	1 1 1 1 1						3.			
4.	1 1 1 1 1		1 1 1 1 1				4.			
R. SIGNIFICANT PERSON(S)				T. SIGNI	IFICAN	Œ	•			
1.									rge single pane disp	
2.									consist of single disp f building, from left t	
				recesse	ed ent	ryway, two single	display wind	ows, t	hen another set of t	wo display
3.									ace above the windo ed above the recesse	
S. SIGNIFICANT EVENT DATE(S)					ui a s	econiu story. Plat	TOUL SIGHT	encere.	ed above the recesse	eu enu yway.
1.										
2.				☐ See Continuation Sheet						

252 5 Aug

2. A. ARCHITECT/BUILDER/DESIGNER	R/ENGINEER						
1.	2.		3.				
2.b. ARCHITECTURAL STYLE		2.C. \	VERNACULAR TYPE				
70 Modern Movement		64 S	ingle Entry with Display Window(s)				
2.D. CONSTRUCTION DATE (CIRCA)	2.E. ALTERATION DATE  1.	3.	4	r			
3.F. DECONCEDUCATION DATE	2. 2.G. DATE MOVED 2.H. DESTRUCTION		4.	5.			
2.F. RECONSTRUCTION DATE (CIRCA)	2.G. DATE MOVED 2.H. DESTRUCTION	DATE 2.1.	OWNER'S NAME & ADDRESS (IF DIFFERENT)				
2.J. HISTORIC FUNCTION							
1. 08 RECREATION AND CULT	ΓURE 2.	3.	4.	5.			
2.K. HISTORIC SUBFUNCTION							
1.	2. 3.		4.	5.			
2.L. NO. OF ANCILLARY STRUCTURES	2.M. RESOURCE TYPE		2.N. STORIES				
	⊠ BUILDING □ SITE □ STR	UCTURE OBJECT	1. 2.	3.			
2.O. STRUCTURAL SYSTEMS	2.P. EXTERIOR WALL MATERIALS	2.0	Q. OTHER MATERIALS				
1. CB Concrete block	1. 65 Concrete	1.	1. 3.				
2.	2.	2.					
2.R. ROOF SHAPES	2.S. ROOF MATERIALS	2.	T. ROOF FEATURES				
1. FT Flat	1.	1.	4.				
2.	2.	2.	2.U. FOUNDATION MATE	ERIALS			
3.	3.	3.	2.				
2.V. PORCHES 1.	2.	3.	2.W. PLAN RC Rectangle				
2.X. FURTHER DESCRIPTION		2.Y. DESCRIPTION	OF ENVIRONMENT AND OUTBUILDINGS				
2.Z. SOURCES OF INFORMATION	PREPARED BY		ORGANIZATION	DATE			
	Catie Myers, Melissa Winter, Fra	ank Ruf	Southeast Missouri State University	April 17, 2006			





REFERENCE NUMBER	STORIC NAME								
B. COUNTY		C. OTH	HER NAME (S)						
031 Cape Girarc	leau	Luxur	y Living						
D. ADDRESS				E. CIT	Υ	F. VICINITY	G. RESTRICTED	H. ACREAGE	
234 Broadway				Cape	Girardeau				
I. SECTION	J. TOWNSHIP	K. RANGE	L. SPANISH LAND	GRANT	M. QUARTER SECTI	ONS N	OWNERSHIP		
5	30	14					PRIVATE   LOCAL	STATE   FEDERAL	
O. AGENCY(S)	<u> </u>	L.,,,,,,,,				1 =			
1.					2.				
P. UTM ZONE	EASTING	1	IORTHING	1	JSGS QUADRANGLE	Q. ARE	A(S) OF SIGNIFICANCE/CO	NTEXT(S)	
1.	1 1 1 1 1		1 1 1 1 1	1		1. 05	O Commerce		
	1 1 1 1 1		1 1 1 1 1	,					
2.						2.			
3.	1 1 1 1 1		1 1 1 1 1	/		3.			
4	1 1 1 1 1		1 1 1 1 1			4.			
R. SIGNIFICANT PERSON(S)		<u> </u>		T. SIGNIFICA	NCE				
1.				Brick buildi	ng with steel corne		roof. First floor is div		
2.				with the st	reet. Western half	of first level is p	a projecting piece of arking garage, with m	netal barring in	
3.				on the wes	t by glass block wir	ndows and to th	estern half has a center e east by metal barring	g. Second floor	
S. SIGNIFICANT EVENT DATE(S)	)						concrete belt course		
1.				below the second floor windows. The west façade of building mimics the Broadway façade on the second floor; the first floor slopes with the street and has evenly					
4.					spaced grated window-sized openings with a concrete belt course above and below.  A larger grate-covered opening is at the south edge.				
2.				☐ See Continuation Sheet					

234 Broad way

2. A. ARCHITECT/BUILDER/DESIGNER	2. A. ARCHITECT/BUILDER/DESIGNER/ENGINEER										
1.	2.		3.								
2.b. ARCHITECTURAL STYLE		2.C. \	VERNACULAR TYPE								
070 Modern Movement		69 O	ther Vernacular commercial build	ding							
2.D. CONSTRUCTION DATE (CIRCA)	2.E. ALTERATION DATE										
(CINCA)	1. 2.	3.	4.	5.							
2.F. RECONSTRUCTION DATE (CIRCA)	2.G. DATE MOVED 2.H. DESTRUCTION	DATE 2.I.	2.I. OWNER'S NAME & ADDRESS (IF DIFFERENT)								
2.J. HISTORIC FUNCTION			· · · · · · · · · · · · · · · · · · ·								
1. 02 COMMERCE/TRADE	2. 02 COMMERCE/TRAD	E 3.	4.	5.							
2.K. HISTORIC SUBFUNCTION											
1.	2. 3.		4.	5.							
2.L. NO. OF ANCILLARY STRUCTURES	2.M. RESOURCE TYPE		2.N. STORIES								
	☑ BUILDING   ☐ SITE   ☐ STF	RUCTURE   OBJECT	1. 2	2. 3.							
2.O. STRUCTURAL SYSTEMS	2.P. EXTERIOR WALL MATERIALS	2.0	Q. OTHER MATERIALS								
1. ST Steel	1. 30 Brick	1.	1. 3.								
2.	2.	2.	4.								
2.R. ROOF SHAPES	2.S. ROOF MATERIALS	2.1	T. ROOF FEATURES								
1. FT Flat	1.	1.	4.								
2.	2.	2.	2.U. FOUNDATI	ON MATERIALS							
3.	3.	3.	2.								
2.V. PORCHES 1.	2.	3.	2.W. PLAN RC Re	ctangle							
2.X. FURTHER DESCRIPTION		2.Y. DESCRIPTION	OF ENVIRONMENT AND OUTBUILDINGS								
2.Z. SOURCES OF INFORMATION	PREPARED BY	1	ORGANIZATION	DATE							
	Catie Myers, Melissa Winter, Fr	ank Ruf	Southeast Missouri State Unive	ersity April 1	17, 2006						





REFERENCE NUMBER  A. HISTORIC NAME									
B. COUNTY		C. OTH	IER NAME (S)						
031 Cape Girard	deau		resbyterian Church	า					
D. ADDRESS				E. CITY		F. VICINITY	G. RESTRICTED	H. ACREAGE	
235 Broadway				Cape (	pe Girardeau				
I. SECTION	J. TOWNSHIP	K. RANGE	L. SPANISH LAND	GRANT	M. QUARTER SECTION	ONS N. O	WNERSHIP	·	
5	30	14					RIVATE   LOCAL   S	STATE  FEDERAL	
O. AGENCY(S)  1.					2.		_		
P. UTM ZONE	EASTING	N	ORTHING	US	GGS QUADRANGLE	Q. AREA(S)	OF SIGNIFICANCE/CON	TEXT(S)	
1.	1 1 1 1 1		1 1 1 1 1	,		1. 260 F	Religion		
2.	1 1 1 1 1		1 1 1 1 1			2. 100 E	ducation		
3.	1 1 1 1 1		1 1 1 1 1			3.			
4.	1 1 1 1 1		1 1 1 1 1			4.			
R. SIGNIFICANT PERSON(S)				T. SIGNIFICAN	ICE				
1.							nber of additions and over the sanctuary a		
2.				window on t	the Broadway facac	de. The bell tower	is square with battle	ments and a flat	
3.				both Broadv	vay and Lorimier. T	he education secti	es over the arched on of the building had educational additional additional additional educational additional additional additional educational educat	as a bay window.	
S. SIGNIFICANT EVENT DATE(S)	)			timbering in	a gable end and a	steeply pitched ro	of with two floors w	ith casement	
1.					windows on the east elevation. The Broadway side has casement windows along with the bow window. There are a large number of concrete steps to the church and education building. The arches are in stone as is the trim for the rose window.				
2.	·			☐ See Con	tinuation Sheet				

235 Brown

2. A. ARCHITECT/BUILDER/DESIGNER/I	2. A. ARCHITECT/BUILDER/DESIGNER/ENGINEER										
1.		2.		3	3.						
2.b. ARCHITECTURAL STYLE			2.C. V	ERNACULAR TYPE							
90 Mixed			79 C	Other vernacular ch	hurch						
2.D. CONSTRUCTION DATE (CIRCA)	2.E. ALTERATION DATE		-								
	1.	2.	3.		4.	5.					
2.F. RECONSTRUCTION DATE (CIRCA) 1980	2.G. DATE MOVED 2.H	. DESTRUCTION DATE	2.I. (	OWNER'S NAME & ADI	DRESS (IF DIFFERENT)						
2.J. HISTORIC FUNCTION	1										
1. 06 RELIGION	2.		3.		4.	5.					
2.K. HISTORIC SUBFUNCTION											
1.	2.	3.		4.		5.					
2.L. NO. OF ANCILLARY STRUCTURES 2.M. RESOURCE TYPE 2.N. STORIES											
	BUILDING □	SITE STRUCTUR	RE OBJECT	1. 2	2.	3.					
2.O. STRUCTURAL SYSTEMS	2.P. EXTERIOR W	/ALL MATERIALS		OTHER MATERIALS							
1. LB Load bearing brick	1. 030 Brick		1.	1. 3.							
2.	2.		2.	2. 4.							
2.R. ROOF SHAPES	2.S. ROOF MATERI	ALS	2.Т	. ROOF FEATURES							
1. GB Gable	1.		1.		4.						
2.	2.		2.		2.U. FOUNDATION MATERIALS  1.						
3.	3.		3.		2.						
2.V. PORCHES	^		2		2.W. PLAN						
1. 2.X. FURTHER DESCRIPTION	2.		3. 2.Y. DESCRIPTION (	OF ENVIRONMENT ANI	D OUTBUILDINGS						
2.Z. SOURCES OF INFORMATION	PREPARED BY			ORGANIZATION DATE							
	Melissa Winter ar	nd Frank Ruff		Southeast Missouri State University April 17, 2006							



CG-AS-010-011

REFERENCE NUMBER		A. HIST	TORIC NAME							
		Opera	House							
B. COUNTY		C. OTH	ER NAME (S)							
031 Cape Girar	deau	Turner	Hall, Royal N'Orle	eans, La P	etite N'Orleans					
D. ADDRESS				E. CITY F. VICINITY			G. RESTRICTED	H. ACREAGE		
300 Broadway				Ca	pe Girardeau	Girardeau 0.10 a				
I. SECTION	J. TOWNSHIP	K. RANGE	L. SPANISH LAND	GRANT	M. QUARTER SECTI	ONS N. O	WNERSHIP			
5	30	14					RIVATE LOCAL S	TATE   FEDERAL		
O. AGENCY(S)										
1.					2.					
P. UTM ZONE	EASTING	NO	ORTHING		USGS QUADRANGLE	Q. AREA(S)	OF SIGNIFICANCE/CONT	TEXT(S)		
1.				/ 		1. 030 A	RCHITECTURE			
2.	1 1 1 1 1		1 1 1 1 1	′		2 050 0	OMMERCE			
				,						
3.						3. 120 E	ENTERTAINMEN/REC	REATION		
4.	1 1 1 1 1	,	/ / / / /			4.				
R. SIGNIFICANT PERSON(S)				T. SIGNIF	TCANCE	·				
1.					era House has served (					
2.				house, N	ry. It has served as the Masonic Hall, and resta	urant.				
3.				seven ba	ding is a three-story, rays. On the first floor, tucco covers the front	three multi-paned	windows flank a cer	tralized double		
S. SIGNIFICANT EVENT DATE(S	)			seven w	indows comprised of to	wo six over six dou	ble-paned windows	and fanlight. An		
1.					arched vent is centrally located. Along the edge of the gable is a corbel table. Wall and corner butresses line the walls. On the east elevation is an intersecting gable and parapet.					
2.				⊠ See	Continuation Sheet					

300 Broading

2. A. ARCHITECT/BUILDER/DESIGNE	2. A. ARCHITECT/BUILDER/DESIGNER/ENGINEER										
1. Nicholas Gonner		2.			3.			!			
2.b. ARCHITECTURAL STYLE			2.C.	VERNACULAR TYPE							
47 Romanesque											
2.D. CONSTRUCTION DATE	2.E. ALTERATION DATE										
(CIRCA) 1868	1. 1891	2. 1903	3.	1955	4.	1989	5. 19	991			
2.F. RECONSTRUCTION DATE (CIRCA)	2.G. DATE MOVED	2.H. DESTRUCTION DA	TE 2.I	2.I. OWNER'S NAME & ADDRESS (IF DIFFERENT)							
(CIRCA)			Јо	John P. and Jerrianne Wyman							
2.J. HISTORIC FUNCTION	2.J. HISTORIC FUNCTION										
1. 08 RECREATION AND CULTURE 2. 01 DOMESTIC 3. 02 COMMERCE/TRADE 4. 03 SOCIAL 5.											
2.K. HISTORIC SUBFUNCTION											
1. 01B Multiple Dwelling 2. 02G Restaurant 3. 03A Meeting Hall 4. 08D Music Facility 5. 08A Theater											
2.L. NO. OF ANCILLARY STRUCTURES 2.M. RESOURCE TYPE 2.N. STORIES											
0	BUILDING	TURE OBJECT	1. 3		2.		3.				
2.O. STRUCTURAL SYSTEMS	2.P. EXTER	OR WALL MATERIALS	2	2.Q. OTHER MATERIALS							
1. LB Load bearing brick	1. 30 Brick		1	1. 61 Stucco 3.							
2.	2.		2	2. 4.							
2.R. ROOF SHAPES	2.S. ROOF MA	ATERIALS	2	2.T. ROOF FEATURES							
1. GB Gable	1. 50 Meta	al	1		4.						
					2.U. FOL	JNDATION MATER	IALS				
2. PR Parapet	2.		2	<b></b>	1. 65 0	Concrete					
3. IG Intersecting gable	3.		3		2. 30	Brick					
2.V. PORCHES			<u>+</u> _		2.W. PL						
1.     2.X. FURTHER DESCRIPTION	2.		3.	OF ENVIRONMENT AN		C Rectangle					
2.A. FUNTHER DESCRIPTION			Z.T. DESCRIPTION	I OF EINVIKUIMMEINT AN	AD OO LEGIT	DINGS					
2.Z. SOURCES OF INFORMATION	PREPARED BY			ORGANIZATION				DATE			
See Continuation Sheet	Michael Brick	nell and Diane Riley		Southeast Missouri State University April 4,				April 4, 2006			

PAGE NO. 3

REFERENCE NUMBER	A. HISTORIC NAME	B. COUNTY	C. ADDRESS
	Opera House	031 Cape Girardeau	300 Broadway

### T. Significance Continued

The west elevation features a one-story brick addition that serves as the restaurant's main entrance. The addition features three double hung windows with fanlights.

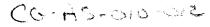
### 2Z. Sources of Information

Hente, David. "Old Opera Building 'Total Loss." Southeast Missourian. March 8, 1990. 1A.

"Images of the Past in the City of Roses." Southeast Missourian. 1993.

Snider, Felix Eugene. Cape Girardeau Biography of a City. Cape Girardeau: Ramfre Press, 1956.





REFERENCE NUMBER			HISTORIC outheast I	NAME Missourian Bui	lding					
B. COUNTY		C. (	OTHER NA	ME (S)						
031 Cape Girard	leau									
D. ADDRESS					E. CITY		F. VICINITY	G. RES	TRICTED	H. ACREAGE
301 Broadway		_			Cape Girardeau					.3
I. SECTION	J. TOWNSHIP	K. RANG	GE L.	. SPANISH LAND	GRANT	M. QUARTER SECTI	ONS	N. OWNERSHI	Р	
5	30	14						☐ PRIVATE ☐ MIXED	LOCAL S	TATE   FEDERAL
O. AGENCY(S)										
1.			2.							
P. UTM ZONE	EASTING		NORTH:	ING	L	SGS QUADRANGLE	Q. AF	REA(S) OF SIGN	IFICANCE/CONT	EXT(S)
1.	1 1 1 1 1		/	/ / / /			1. C	)60 Communi	ications	
2.	1 1 1 1 1		/	1 1 1 1			2. (	)30 Architectı	ure	
3.	1 1 1 1 1		/	1 1 1 1			3.			
4.	1 1 1 1 1		/ /				4.			
R. SIGNIFICANT PERSON(S)					T. SIGNIFICA	NCE				
1.						ory elaborate Spanis newspaper. The fa				
2.					arched win	dows, and glazed d	ecorative tiles	. The hipped	d roof is done	e in multi-color
3.	<del>(10</del>				6/1/2005.	s. The building wa	s usteu on the	: Mauonai Ke(	yistei Oi MIST	one Places On
S. SIGNIFICANT EVENT DATE(S)										
1. 1925										
2. 1934					☐ See Continuation Sheet					

301 Browning

2. A. ARCHITECT/BUILDER/DESIGNER/ENGINEER											
1. T.P. Barnett		2.	J.W. Gerha	rdt		3.	•				
2.b. ARCHITECTURAL STYLE					2.C. VI	ERNACULAR TYPE					
55 Mission/Spanish Reviva	l										
2.D. CONSTRUCTION DATE	2.E. ALTERATION DATE			•							
(CIRCA) 1924	1. 1934		2. 1951	:	3. 19	964	4.	1993	5.		
2.F. RECONSTRUCTION DATE (CIRCA)	2.G. DATE MOVED	2.H. DES	STRUCTION DA	TE	2.I. OWNER'S NAME & ADDRESS (IF DIFFERENT)						
(CIRCA)					Cape	e-Mississippi Devel	lopment	Company	P.O. Box 699		
2.J. HISTORIC FUNCTION								· · · · · · · · · · · · · · · · · · ·			
1. 02 COMMERCE/TRADE	2. 01 [	OOMESTI	С	3. 10	INDU	JSTRY/PROCESSIN	NG/EXTR	ACTION	4.	5.	
2.K. HISTORIC SUBFUNCTION											
1. O2B Professional											
2.L. NO. OF ANCILLARY STRUCTURES 2.M. RESOURCE TYPE 2.N. STORIES											
0	BUILDING	SITE	STRUCT	TURE OBJECT	1	1. 2.5		2.		3.	
2.O. STRUCTURAL SYSTEMS	2.P. EXTERI	OR WALL N	1ATERIALS		2.Q.	. OTHER MATERIALS				-	
1. LB Load bearing brick	1. 61 Stucco	·			1.	62 Terra Cotta		3.			
2.	2. 30 Brick				2. 70 Ceramic Tile 4.						
2.R. ROOF SHAPES	2.S. ROOF MA	TERIALS			2.T.	. ROOF FEATURES					
1. HP Hipped	1. 62 Terr	a Cotta			1.		4.				
2. PR Parapet	2.				2.		2.U. FOU	NDATION MA	ATERIALS		
2. TR Tarapet	2.				<u> </u>		1. 65 C	oncrete			
3.	3.				3.		2.				
2.V. PORCHES											
1.      2.X. FURTHER DESCRIPTION	2.		1 - 1 - 2 - 2 - 2 - 2 - 2 - 2 - 2 - 2 -	3. 2.Y. DESCRIPT	TION O	OF ENVIRONMENT AND		C Rectang	Jie		
				200,411	2277.0						
2.Z. SOURCES OF INFORMATION	PREPARED BY				ORGANIZATION DATE			DATE			
	Michael Bricknell and Diane Riley				Southeast Missouri State University April 4, 2006					April 4, 2006	





REFERENCE NUMBER		Ι Δ Ι	HISTORIC NAME						
REFERENCE NOMBER			sch Tower						
B. COUNTY		C. C	OTHER NAME (S)						
004 0 00		L/D	/C 40 70 / D 155;						
031 Cape Girard	leau	KFV	/S-12 TV Building						
D. ADDRESS				E. CIT	7	F. VICINITY	G. RESTRICTED	H. ACREAGE	
310 Broadway				Cape	Girardeau			.5	
I. SECTION	J. TOWNSHIP	K. RANG	E L. SPANISH LAND	GRANT	N. OWNERSHIP				
							☑ PRIVATE ☐ LOCAL ☐	STATE  FEDERAL	
5	30	14					MIXED		
O. AGENCY(S)									
1.					2.				
P. UTM ZONE	JTM ZONE EASTING NORTHING					Q. Al	REA(S) OF SIGNIFICANCE/CON	TEXT(S)	
	1 1 1 1 1			,					
1.						1. (	030 Architecture		
	1 1 1 1 1		1 1 1 1 1	,					
2.						2.			
3.	1 1 1 1 1		, , , , ,	,		3.			
	,								
	/ / / / /		1 1 1 1 1			4			
4.						4.			
R. SIGNIFICANT PERSON(S)				T. SIGNIFICA	NCE				
1.				The KFVS-1	2 building is compr	rised of two co	onnected buildings. The	first portion is a	
				tower thirte	en stories tall. The	ere are five ba	ays of windows that run t	he length of the	
2.							dows. Thickened piers r		
3.				mechanical	ng the outer eages penthouse. The se	econd portion	ws. At the top of the bu of the building is a two-	iiuiiig is a storv rectangular	
		building. T			tiple pillars that run the l				
S. SIGNIFICANT EVENT DATE(S)		building.							
1.									
2.				☐ See Continuation Sheet					

310 Broadway

	<u> </u>		<u> </u>						
2. A. ARCHITECT/BUILDER/DESIGNER/	ENGINEER								
1.		2.			3	3.			
2.b. ARCHITECTURAL STYLE			2.	.C. V	ERNACULAR TYPE				
70 MODERN MOVEMENT									
	2.E. ALTERATION DATE		· · · · · · · · · · · · · · · · · · ·						
(CIRCA) 1967	1.	2.	3	ł		4.	5.		
2.F. RECONSTRUCTION DATE	2.G. DATE MOVED	2.H. DESTRUCTION DAT		2.I. OWNER'S NAME & ADDRESS (IF DIFFERENT)					
(CIRCA)	Z.G. DATE MOVED	Z.II. DESTRUCTION DA							
				Raycon-US, Inc.					
2.J. HISTORIC FUNCTION		3.00							
1. 10 INDUSTRY/PROCESSING/	EXTRACTION 2.		3.			4.		5.	
2.K. HISTORIC SUBFUNCTION									
1. 10E Communications Facili	2.	3.			4.		5.		
2.L. NO. OF ANCILLARY STRUCTURES	2.M. RESOURC	E TYPE		7	2.N. STORIES				
1	BUILDING	TURE OBJECT		1. 12	2. 2		3.		
2.O. STRUCTURAL SYSTEMS	2.P. EXTERI	OR WALL MATERIALS		_	. OTHER MATERIALS				
1. ST Steel	1. 65 Reinfo	orced Concrete		1. 50 METAL 3.					
2.	2. 99 Other:	Exposed Aggregate		2.		4.			
2.R. ROOF SHAPES	2.S. ROOF MA	ATERIALS		2.T.	. ROOF FEATURES				
1. FT Flat	1. B.J. / T.	.B.G.		1.		4.			
						2.U. FOUNDATION MATE	ERIALS		
2.	2.			2.		1. 65 Concrete			
3.	3.			3.		2.			
a v popoviso		10-000				2.144 . DI ANI			
2.V. PORCHES 1.	2.		3.			2.W. PLAN RC Rectangle			
2.X. FURTHER DESCRIPTION				ION C	OF ENVIRONMENT AN	<del> </del>			
2.Z. SOURCES OF INFORMATION	MATION PREPARED BY			ORGANIZATION			DATE		
Michael Bricknell and Diane Riley				Southeast Missouri State University			April 4, 2006		



CG-AS-010-014

REFERENCE NUMBER		Surety	TORIC NAME / Savings and Loan	Association				
B. COUNTY		C. OTH	IER NAME (S)					
031 Cape Girard	deau							
D. ADDRESS				E. CITY		F. VICINITY	G. RESTRICTED	H. ACREAGE
320 Broadway				Cape	Girardeau			.1
I. SECTION	J. TOWNSHIP	K. RANGE	L. SPANISH LAND	GRANT	M. QUARTER SECTION	ONS N. O	WNERSHIP	
5	30	14				l	RIVATE   LOCAL   S	STATE   FEDERAL
O. AGENCY(S)  1.					2.			
P. UTM ZONE	EASTING	N	ORTHING	U	SGS QUADRANGLE	Q. AREA(S)	OF SIGNIFICANCE/CON	TEXT(S)
1.	1 1 1 1 1		1 1 1 1 1			1. 030 A	RCHITECTURE	
2.	1 1 1 1 1		1 1 1 1 1			2. 050 C	OMMERCE	
3.	1 1 1 1 1		1 1 1 1 1			3.		
4.	1 1 1 1 1		1 1 1 1 1	-		4.		
R. SIGNIFICANT PERSON(S)				T. SIGNIFICA	NCE			
1.							ed on the National F roadway and North I	
2.				Historic Dist		It is significant be	ecause it was one of	
3.				The building	j is a brick, two-sto	ory, rectangular bu	ilding. The first floo and west sides of th	
S. SIGNIFICANT EVENT DATE(S)		A terra cott	a cornice separates	the first and seco	nd floors. The build	ing has four bays		
1.	!	with five industrial multi-paned windows. The second bay, flanked by two terra-cotta pilasters, is composed of two windows with a centrailized terra cotta shield. Medallions are centered in the other bays.						
2.		See Cor	tinuation Sheet					

320 Broodway

2. A. ARCHITECT/BUILDER/DESIGNER/ENGINEER											
1.		2.			3	3.					
2.b. ARCHITECTURAL STYLE				2.C. V	ERNACULAR TYPE						
55 Mission/Spanish Revival			1	67 Mu	ıltiple Entry with D	Display Windows					
2.D. CONSTRUCTION DATE (CIRCA)	2.E. ALTERATION DATE										
	1. c. 1940	2. c. 196	0	3. c.	1992	4.	5.				
2.F. RECONSTRUCTION DATE (CIRCA)	2.G. DATE MOVED	2.H. DESTRUCTION DAT	E	2.I. (	OWNER'S NAME & AD	DRESS (IF DIFFERENT)					
2.J. HISTORIC FUNCTION	· <u>.</u>			<u> </u>							
1. 02 COMMERCE/TRADE	2.		3.			4.		5.			
2.K. HISTORIC SUBFUNCTION							<del></del>				
1. 02D Financial Institution	2.	3.			4.		5.				
2.L. NO. OF ANCILLARY STRUCTURES	2.M. RESOURCE	TYPE		7	2.N. STORIES						
0	BUILDING	SITE STRUCT	URE OBJEC	л :	1. 2	2.		3.			
2.O. STRUCTURAL SYSTEMS	2.P. EXTERIO	R WALL MATERIALS		2.Q	. OTHER MATERIALS						
1. LB Load bearing brick	1. 30 BRICK			1. 62 TERRA COTTA 3.							
2.	2.			2.		4.					
2.R. ROOF SHAPES	2.S. ROOF MAT	ERIALS		2.T	. ROOF FEATURES	•					
1. FT Flat	1. B.U./ T 8	ι G		1.		4.					
2. PR Parapet	2.			2.		<ol> <li>2.U. FOUNDATION MATERIA</li> <li>65 Concrete</li> </ol>	ALS				
3.	3.			3.		2.					
2.V. PORCHES	00 0 1 1										
2.X. FURTHER DESCRIPTION	2.		3. 2.Y. DESCRIP	TION C	OF ENVIRONMENT AN	J					
2.Z. SOURCES OF INFORMATION	PREPARED BY				ORGANIZATION			DATE			
See Continuation Sheet	Michael Brickn	ell and Diane Riley		Southeast Missouri State University April 4, 2				April 4, 2006			

PAGE NO. 3

REFERENCE NUMBER	A. HISTORIC NAME	B. COUNTY	C. ADDRESS
	Surety Savings and Loan Association	031 Cape Girardeau	320 Broadway

## T. Significance Continued

A chimney is located between the third and fourth bay. The building's roof is flat with small parapets at each bay and with a decorative terra-cotta cornice.

### 2.Z. Sources of Information Continued

National Register Nomination for the Broadway and North Fountain Streets Historic District. Cape Girardeau: 2003.





REFERENCE NUMBER								
B. COUNTY		C. C	OTHER NAME (S)					
031 Cape Girarc	leau		nmer Brothers Radio S	Station				
D. ADDRESS				E. CITY		F. VICINITY	G. RESTRICTED	H. ACREAGE
324 Broadway				Cape Girardeau				.1
I. SECTION	J. TOWNSHIP	K. RANGI	E L. SPANISH LAND	GRANT	M. QUARTER SECTION	ONS N. C	WNERSHIP	
5	30	14					RIVATE LOCAL S	TATE   FEDERAL
O. AGENCY(S)								
1.					2.			
P. UTM ZONE	EASTING		NORTHING	U:	GGS QUADRANGLE	Q. AREA(S) OF SIGNIFICANCE/CO		EXT(S)
1.	1 1 1 1 1		1 1 1 1	'		1. 030 A	ARCHITECTURE	
2.	1 1 1 1 1		1 1 1 1 1	,		2.		
3.	1 1 1 1 1		1 1 1 1 1	,		3.		
4.	1 1 1 1 1		1 1 1 1 1			4.		
R. SIGNIFICANT PERSON(S)				T. SIGNIFICA	NCE			
1.							a radio station. The	
2.				sheet metal	cornice running th	e length of the ro	second floor has a mo of. The building abuts to the Marquette Build	the Surety
3.				]	Louis Danding, and	a is situated field	o and harquette built	~···9·
S. SIGNIFICANT EVENT DATE(S)								
1.	<del></del>							
2.		☐ See Continuation Sheet						

304 Broadway

2. A. ARCHITECT/BUILDER/DESIGNER	/ENGINEER		<del>-</del>						
1.		2.		3	3.				
2.b. ARCHITECTURAL STYLE			2.C.	VERNACULAR TYPE					
70 MODERN MOVEMENT									
2.D. CONSTRUCTION DATE (CIRCA)	2.E. ALTERATION DATE			<del></del>					
c. 1940	1. c. 1960	2. 1940	3.	1988	4.	1992	5.		
2.F. RECONSTRUCTION DATE (CIRCA)	2.G. DATE MOVED	2.H. DESTRUCTION DAT	E 2.I.	OWNER'S NAME & AD	DRESS (IF D	DIFFERENT)			
(Circa)			Zim	Zimmer Properties LLC					
2.J. HISTORIC FUNCTION									
1. 10 INDUSTRY/PROCESSING	G/EXTRACTION 2.		3.		4.			5.	
2.K. HISTORIC SUBFUNCTION									
1. 10E Communications	2.	3.		4.			5.		
2.L. NO. OF ANCILLARY STRUCTURES 2.M. RESOURCE TYPE 2.N. STORIES								-	
1	1. 2		2. 1		3.				
2.O. STRUCTURAL SYSTEMS	2.P. EXTERIO	OR WALL MATERIALS	2.	Q. OTHER MATERIALS	5				
1. UD Undetermined	1. 30 Brick		1. 50 METAL 3.						
2.	2. 65 Concret	e	2.			4.			
2.R. ROOF SHAPES	2.S. ROOF MA	TERIALS	2.	T. ROOF FEATURES					
1. FT Flat	1. B. U. / 7	Г.В.G.	1		4.				
2.	2.		2		2.U. FOU	NDATION MATERIA	LS		
Z.	2.			•	1. 65 C	oncrete			
3.	3.		3		2.				
2.V. PORCHES 1.	2.	3.		2.W. PLA	N C Rectangle		, -		
2.X. FURTHER DESCRIPTION			2.Y. DESCRIPTION	OF ENVIRONMENT AN	ID OUTBUILI	DINGS			
2.Z. SOURCES OF INFORMATION	PREPARED BY		<u></u>	ORGANIZATION				DATE	
NRHP BROADWAY AND N. FOUN. Michael Bricknell and Diane Riley			Southeast Missouri State University April 4, 200					April 4, 2006	





REFERENCE NUMBER		A. I	HISTORIC NAME						
B. COUNTY  031 Cape Girard	leau		OTHER NAME (S) curity Bank & Trust Col	mpany					
D. ADDRESS				E. CITY		F. VICINITY	G. RESTRICTED	H. ACREAGE	
325 Broadway				Cape (	Girardeau			.8	
I. SECTION	J. TOWNSHIP	K. RANGI	E L. SPANISH LAND	GRANT	M. QUARTER SECTION	ONS N. C	N. OWNERSHIP		
5	30	14					PRIVATE LOCAL S	TATE   FEDERAL	
O. AGENCY(S)									
1.					2.				
P. UTM ZONE	EASTING		NORTHING	US	GS QUADRANGLE	Q. AREA(S	) OF SIGNIFICANCE/CONT	rext(s)	
1.	1 1 1 1 1		1 1 1 1 1			1. 030 A	ARCHITECTURE		
2.	1 1 1 1 1		1 1 1 1 1		2.				
3.	1 1 1 1 1		1 1 1 1 1			3.			
4.	1 1 1 1 1		1 1 1 1 1			4.			
R. SIGNIFICANT PERSON(S)				T. SIGNIFICAN	ICE				
1. 2. 3. S. SIGNIFICANT EVENT DATE(S) 1.				A two story primary glass modern style building. The façade is a curtain wall that has two symmertical offset awnings that split the interior floors from the façade. The minimal entrance is offset to the eastern side of the façade. Has a central awning that projects off the top of the building that is corrigated. The central awning is supported by two steel beams that protrude toward the street. Horizontal and vertical elements are intermixed. The building serves as a bank and has a teller machine on the west side.					
2.				☐ See Continuation Sheet					

MO 780-1257 (5-92) MISSOURI DEPARTMENT OF NATURAL RESOURCES HISTORIC PRESERVATION DEPARTMENT

P.O. BOX 176 JEFFERSON CITY, MO 65102

2. A. ARCHITECT/BUILDER/DESIGNER/ENGINEER 1. 2. 3. 2.b. ARCHITECTURAL STYLE 2.C. VERNACULAR TYPE 70 MODERN MOVEMENT 2.D. CONSTRUCTION DATE 2.E. ALTERATION DATE (CIRCA) c. 1964 3. 2.I. OWNER'S NAME & ADDRESS (IF DIFFERENT) 2.F. RECONSTRUCTION DATE 2.G. DATE MOVED 2.H. DESTRUCTION DATE (CIRCA) Merriwether Investments, Inc. 2.J. HISTORIC FUNCTION 1. 02 COMMERCE/TRADE 2. 3. 5. 2.K. HISTORIC SUBFUNCTION 02D Financial Institution 2.L. NO. OF ANCILLARY STRUCTURES 2.M. RESOURCE TYPE 2.N. STORIES 

 ■ BUILDING 
 □ SITE 
 □ STRUCTURE 
 □ OBJECT
 □

 2.O. STRUCTURAL SYSTEMS 2.P. EXTERIOR WALL MATERIALS 2.Q. OTHER MATERIALS 1. LB Load bearing brick 1. 92 Vinyl 1. 30 Brick 3. 2. 65 Concrete 2. 2.R. ROOF SHAPES 2.S. ROOF MATERIALS 2.T. ROOF FEATURES 1. FT Flat 1. 65 Concrete 2.U. FOUNDATION MATERIALS 2. OT Other 2. 2. 1. 65 Concrete 3. 3. 3. 2. 2.V. PORCHES 2.W. PLAN RC Rectangle 2. 2.X. FURTHER DESCRIPTION 2.Y. DESCRIPTION OF ENVIRONMENT AND OUTBUILDINGS

2.V. PORCHES

1. 2. 3. RC Rectangle

2.X. FURTHER DESCRIPTION

2.Y. DESCRIPTION OF ENVIRONMENT AND OUTBUILDINGS

2.Z. SOURCES OF INFORMATION

PREPARED BY
Michael Bricknell and Diane Riley



REFERENCE NUMBER			HISTORIC NAME rquette Hotel							
B. COUNTY		C. C	OTHER NAME (S)							
031 Cape Girard	leau	Mai	rquette Tower							
D. ADDRESS					E. CITY F. \			•	G. RESTRICTED	H. ACREAGE
338 Broadway					Cape Girardeau				.6	
I. SECTION	J. TOWNSHIP	K. RANG	E L. SPANISH LA	AND GRAN	IT	M. QUARTER SECTION	ONS	N. OV	WNERSHIP	-
5	30	14							RIVATE   LOCAL   S	TATE TEDERAL
O. AGENCY(S)						1,47,4				
1.						2.				
P. UTM ZONE EASTING NORTHING					US	GS QUADRANGLE	Q. A	REA(S)	OF SIGNIFICANCE/CONT	EXT(S)
1.	1 1 1 1 1	.,	1 1 1 1	1			1.	030 AI	RCHITECTURE	
2.	1 1 1 1 1		1 1 1 1	/	2. 050 COMMERCE			OMMERCE		
3.	1 1 1 1 1		1 1 1 1	1			3.	120 E	NTERTAINMENT/RE	CREATION
4.	1 1 1 1 1		1 1 1 1	1			4.	280 9	SOCIAL HISTORY	
R. SIGNIFICANT PERSON(S)				T. S	IGNIFICAN	ICE				
1.									high and constructed	
2.									ular, but the upper for canish style towers.	
۷.	2.								the National Registe	
3.						er lever consist of a rices. Was listed on t				
S. SIGNIFICANT EVENT DATE(S)						ig building is used Historic Places 4/1:		aic Oill	ices. Was listed Off t	ile Natulai
1. 1928										
. 1936					See Con	tinuation Sheet				

33x Broadway 2. A. ARCHITECT/BUILDER/DESIGNER/ENGINEER 1. Walter P. Manske George F. Bartling 3. 2.b. ARCHITECTURAL STYLE 2.C. VERNACULAR TYPE 55 MISSION/SPANISH REVIVAL 2.D. CONSTRUCTION DATE 2.E. ALTERATION DATE (CIRCA) 1. 1930 1927 2004 3. 4. 5. 2.F. RECONSTRUCTION DATE 2.H. DESTRUCTION DATE 2.I. OWNER'S NAME & ADDRESS (IF DIFFERENT) 2.G. DATE MOVED (CIRCA) Marquette Office Building, LLC. 2.J. HISTORIC FUNCTION 1. 01 DOMESTIC 2. 3. 4. 5. 2.K. HISTORIC SUBFUNCTION 01D HOTEL 2.L. NO. OF ANCILLARY STRUCTURES 2.M. RESOURCE TYPE 2.N. STORIES 2.O. STRUCTURAL SYSTEMS 2.P. EXTERIOR WALL MATERIALS 2.Q. OTHER MATERIALS 1. LB Load bearing brick 1. 30 Brick 1. 62 Terra Cotta 2. 2. 4. 2.R. ROOF SHAPES 2.S. ROOF MATERIALS 2.T. ROOF FEATURES 1. FT Flat 62 Terra Cotta 1. 2.U. FOUNDATION MATERIALS 2. 65 Concrete 2. 1. 65 Concrete 3. 3. 3. 2. 2.V. PORCHES 2.W. PLAN LS L-shape 2.X. FURTHER DESCRIPTION 2.Y. DESCRIPTION OF ENVIRONMENT AND OUTBUILDINGS 2.Z. SOURCES OF INFORMATION PREPARED BY **ORGANIZATION** DATE

Southeast Missouri State University

April 4, 2006

Michael Bricknell and Diane Riley

NRHP 2001



# CG・AS-010-0代 MISSOURI HISTORIC PROPERTY INVENTORY FORM

REFERENCE NUMBER	Federal Building									
B. COUNTY		c. c	OTHER NAME (S)							
031 Cape Girard	leau									
D. ADDRESS				E. CIT	Υ	F. VICINITY	G. RESTRICTED	H. ACREAGE		
339 Broadway				Cape	Girardeau			1		
I. SECTION	J. TOWNSHIP	K. RANGE	E L. SPANISH LAND	GRANT	M. QUARTER SECTI	IONS N. C	WNERSHIP			
5	30	14					PRIVATE LOCAL S	STATE  FEDERAL		
O. AGENCY(S)										
1. United States Governmen	nt				2.					
P. UTM ZONE	EASTING		NORTHING		JSGS QUADRANGLE	Q. AREA(S	) of significance/con	TEXT(S)		
1.	1 1 1 1 1		1 1 1 1 1			1. 030 A	RCHITECTURE			
2.	1 1 1 1 1		1 1 1 1 1			2.				
3.	1 1 1 1 1		11111			3.				
4.	1 1 1 1 1		1 1 1 1 1			4.				
R. SIGNIFICANT PERSON(S)				T. SIGNIFIC	ANCE					
1.							ouilding with a centra			
2.							m the sidewalk. The de. Two fixed windo			
				bay, which	are separated by to	wo-story columns.	Four rectangular co	lumns support		
3.					nice tops the building	g. The east				
S. SIGNIFICANT EVENT DATE(S)		elevation repeats the fenestration pattern from the front façade.								
2.						· · · · · · · · · · · · · · · · · · ·				

MO 780-1257 (5-92) MISSOURI DEPARTMENT OF NATURAL RESOURCES HISTORIC PRESERVATION DEPARTMENT

P.O. BOX 176 JEFFERSON CITY, MO 65102 339 Broadway

2. A. ARCHITECT/BUILDER/DESIGNER/ENGINEER											
1.		2.			3.						
2.b. ARCHITECTURAL STYLE			2.0	. VERNACULAR TYPE							
71 Moderne											
2.D. CONSTRUCTION DATE (CIRCA)	2.E. ALTERATION DATE										
c. 1965	1.	2.	3.		4. 5.						
2.F. RECONSTRUCTION DATE (CIRCA)	2.G. DATE MOVED	2.H. DESTRUCTION DAT	E 2.	I. OWNER'S NAME & AD	DDRESS (IF DIFFERENT)						
2.J. HISTORIC FUNCTION			<u></u>								
1. 04 GOVERNMENT	2.		3.	3. 4. 5.							
2.K. HISTORIC SUBFUNCTION											
1. 04E Government Office	2. 04J Courtho			4.		5.					
2.L. NO. OF ANCILLARY STRUCTURES 2.M. RESOURCE TYPE 2.N. STORIES											
BUILDING SITE STRUCTURE OBJECT 1. 2 2. 3.											
2.O. STRUCTURAL SYSTEMS	2.P. EXTERIOR	R WALL MATERIALS		2.Q. OTHER MATERIALS	3						
1. UD Undetermined	1. 30 BRICK			1. 3.							
2.	2. 65 CONCRET			2.	4.						
2.R. ROOF SHAPES	2.S. ROOF MATI	ERIALS		2.T. ROOF FEATURES							
1. FT Flat	1.			1.	4.						
2.	2.			2.	FOUNDATION MATERIALS     Goncrete						
3.	3.			3.	2.						
2.V. PORCHES 1. CB Central Bay	2.		3.		2.W. PLAN RC Rectangle						
2.X. FURTHER DESCRIPTION			2.Y. DESCRIPTIO	N OF ENVIRONMENT AN	D OUTBUILDINGS						
2.Z. SOURCES OF INFORMATION	PREPARED BY			ORGANIZATION DATE							
	Michael Brickne	Michael Bricknell and Diane Riley			Southeast Missouri State University Ap						



## 

REFERENCE NUMBER  A. HISTORIC NAME Himmelberger and Harris				on Building						
B. COUNTY		c. c	OTHER NAME (S)							
031 Cape Girard	erty National Life Build	ling, H & H B	uilding							
D. ADDRESS				E. CITY		F. VICINITY	G. RESTRICTED	H. ACREAGE		
400 Broadway				Cape (	Girardeau			.30 acre		
I. SECTION	J. TOWNSHIP	K. RANGE	E L. SPANISH LAND	GRANT	M. QUARTER SECTION	ONS N.	OWNERSHIP			
15	30	5		_			PRIVATE LOCAL S	STATE   FEDERAL		
O. AGENCY(S)			-					· · · · · · · · · · · · · · · · · · ·		
1.					2.					
P. UTM ZONE	EASTING		NORTHING	US	GS QUADRANGLE	Q. AREA(S) OF SIGNIFICANCE/CONTEXT(S)				
1.	1 1 1 1 1		1 1 1 1 1			1. 050 COMMERCE				
2.	1 1 1 1 1		1 1 1 1 1		2. 030 ARCHITECTURE					
3.	1 1 1 1 1		1 1 1 1 1			3.				
4.	1 1 1 1 1		1 1 1 1 1			4.				
R. SIGNIFICANT PERSON(S)				T. SIGNIFICAN	ICE					
1.							ed, building. The firs e Tuscan pillars. The			
2.				entrance to	the building is flan	ked by two Tusca	n columns. A cornice de has seven symmet	e separates the		
3.				bays. The o	louble-hung windo	ws have limeston	e rectangular sills and The roof is flat and r	lintels.		
S. SIGNIFICANT EVENT DATE(S)							emoved for safety rea			
1. c. 1908-1952										
2.				⊠ See Continuation Sheet						

400 Brookway

2. A. ARCHITECT/BUILDER/DESIGNER/ENGINEER							
1. Barnett, Haynes & Barnett-Ard	chitect	2. H. C. Hoyer-In	terior Designer	3	3.		
2.b. ARCHITECTURAL STYLE			2.C.	2.C. VERNACULAR TYPE			
51 Colonial Revival/Georgi	an		67 M	ulitple Entry with [	Display Windows		
2.D. CONSTRUCTION DATE (CIRCA)	2.E. ALTERATION DATE						
1907-1908	1. 1936	2. c. 1950	3. 0	c. 1978	4. 1985	5.	
2.F. RECONSTRUCTION DATE (CIRCA)	2.G. DATE MOVED	2.H. DESTRUCTION DATE	2.I.	OWNER'S NAME & AD	DRESS (IF DIFFERENT)		
(care y			Mer	rriwether Investme	ents: 20 North Spanish,	, 63701	
2.J. HISTORIC FUNCTION							
1. 02 COMMERCE/TRADE	2.		3.		4.		5.
2.K. HISTORIC SUBFUNCTION							
1. 02A Business	2. O2B Profes	sional 3.		4.		5.	
2.L. NO. OF ANCILLARY STRUCTURES	2.M. RESOURCE	TYPE		2.N. STORIES			
0	BUILDING	SITE STRUCTURE	: 🗌 ОВЈЕСТ	1. 5	2.		3.
2.O. STRUCTURAL SYSTEMS	2.P. EXTERIO	OR WALL MATERIALS	2.0	Q. OTHER MATERIALS	<u> </u>		
1. RC Reinforced concrete	1. 30 Brick		1.	43 Limestone	3.		
2.	2. 65 Concrete	•	2.		4.		
2.R. ROOF SHAPES	2.S. ROOF MA	TERIALS	2.	T. ROOF FEATURES			
1. FT Flat	1. 65 Conci	rete	1.		4.		
2.					2.U. FOUNDATION MATER	IALS	===
Z.	2.		2.		1. 65 Concrete		
3.	3.		3.		2.		
2.V. PORCHES 1.			2		2.W. PLAN HS H-shape		
2.X. FURTHER DESCRIPTION	2.	2.	3. Y. DESCRIPTION	OF ENVIRONMENT AN		· · · · · · · · · · · · · · · · · · ·	
2.Z. SOURCES OF INFORMATION	PREPARED BY			ORGANIZATION			DATE
	Michael Brickn	ell and Diane Riley		Southeast Misso	uri State University		April 4, 2006

### MISSOURI HISTORIC BUILDING INVENTORY FORM - CONTINUATION SHEET

PAGE NO. 3

REFERENCE NUMBER	A. HISTORIC NAME	B. COUNTY	C. ADDRESS
	Himmelberger and Harrison Building	031 Cape Girardeau	400 Broadway Cape Girardeau, Missouri 63701

The H & H Building was listed on the National Register of Historic Places individually on 7/17/2003 and as a contributing building in the Broadway and North Fountain Historic District for its significance to local commerce on 7/15/2003. The building helped bring major businesses and industries to the area, thus contributing to the expansion of the development of commerce in Cape Girardeau.



CG-A5-010-020

REFERENCE NUMBER  A. HISTORIC NAME 403, 405, 407, 409 E				dway				
B. COUNTY		С. ОТН	ER NAME (S)					
031 Cape Girardeau 403, 405, 407, 409 Broa				dway				
D. ADDRESS				E. CITY		F. VICINITY	G. RESTRICTED	H. ACREAGE
403, 405, 407, 409 Broadw	<b>/ð/</b>			Cape (	Girardeau			1/10
I. SECTION	J. TOWNSHIP	K. RANGE	L. SPANISH LAND	GRANT	M. QUARTER SECTION	ONS N. O	WNERSHIP	
05	30	14			1		RIVATE   LOCAL   S	TATE FEDERAL
O. AGENCY(S)								
1.					2.			
P. UTM ZONE	EASTING	N	ORTHING	US	GS QUADRANGLE	Q. AREA(S)	) OF SIGNIFICANCE/CON	rext(s)
1.	1 1 1 1 1		1 1 1 1 1	,		1. 050 C	Commerce	
2.	1 1 1 1 1		1 1 1 1 1	,		2.		
3.	1 1 1 1 1		1 1 1 1 1	,		3.		
4.	1 1 1 1 1		1 1 1 1 1			4.		
R. SIGNIFICANT PERSON(S)				T. SIGNIFICAN	ICE			
1.							co façade. The first set three to four fee	
2.				surrounded	by large single par	ne windows with al	luminum trim. The v	vindows
3.				the windows	s. The second floo	r has two sections	ade. A kickplate follo of three double hun rouping of windows.	g single pane
S. SIGNIFICANT EVENT DATE(S)				is identical t	o the second. The	e east façade is stu	icco and is divided in	to three irregular
1.				shaped sections. The furthest north section is a massive square with a mural covering 2/3 of the surface, the middle and back sections are divided into apartments. The middle is inset and has balconies running the length of the section				
2.								
2.				See Continuation Sheet				

403,405, 407 409 Breadway

2. A. ARCHITECT/BUILDER/DESIGNER	R/ENGINEER	<del>)</del>		The state of the s			
1.	2.		3.				
2.b. ARCHITECTURAL STYLE		2.C. \	VERNACULAR TYPE				
		67 Mu	ultiple Entry with Display W	indows			
2.D. CONSTRUCTION DATE (CIRCA)	2.E. ALTERATION DATE	•					
1930	1. 3/28/88 2. 1/3/9	90 3. 7	/18/90 4.	3/6/2000 5.			
2.F. RECONSTRUCTION DATE	2.G. DATE MOVED 2.H. DESTRUCTION DA	TE 2.I.	OWNER'S NAME & ADDRESS (IF I	DIFFERENT)	· · · · · · · · · · · · · · · · · · ·		
(CIRCA)		Loy	Welker, 8630 E Appaloosa	Tr, Scottsdale, AZ			
2.J. HISTORIC FUNCTION							
1. 02 COMMERCE/TRADE	2. 01 DOMESTIC	3.	4.		5.		
2.K. HISTORIC SUBFUNCTION							
1. 02E Specialty Store	2. 01B Multiple Dwelling 3.		4.	5.			
2.L. NO. OF ANCILLARY STRUCTURES	2.M. RESOURCE TYPE		2.N. STORIES				
0	BUILDING ☐ SITE ☐ STRUCT		1. 3	2.	3.		
2.O. STRUCTURAL SYSTEMS	2.P. EXTERIOR WALL MATERIALS	2.0	Q. OTHER MATERIALS				
1. CB Concrete block	1. 61 Stucco	1.	1. 71 Glass 3.				
2.	2. 30 Brick	2.	2. 55 Aluminum 4.				
2.R. ROOF SHAPES	2.S. ROOF MATERIALS	2.1	2.T. ROOF FEATURES				
1. FT Flat	1. 99 Other	1.	4.				
2.	2.	2.	2.U. FOU	NDATION MATERIALS			
			1. 65 C	onctrete			
3.	3.	3.	2.				
2.V. PORCHES 1. BA Balcony	, , , , , , , , , , , , , , , , , , ,	3	2.W. PLA	NN C Rectangle			
2.X. FURTHER DESCRIPTION	2.	3. 2.Y. DESCRIPTION	OF ENVIRONMENT AND OUTBUIL				
2.Z. SOURCES OF INFORMATION	PREPARED BY		ORGANIZATION		DATE		
	Catie Myers and Julie Wooldridge		Southeast Missouri State University 03				


### MISSOURI HISTORIC BUILDING INVENTORY FORM - CONTINUATION SHEET

PAGE NO. 3

REFERENCE NUMBER	A. HISTORIC NAME	B. COUNTY	C. ADDRESS
	403, 405, 407, 409 Broadway	031 Cape Girardeau	403, 405, 407, 409 Broadway

on the second and third stories, with simple 1/1 sash windows. The back section steps down to become only two stories; in the portion that is three stories, there is a circular window.





CG-15-010-021

## MISSOURI HISTORIC PROPERTY INVENTORY FORM

REFERENCE NUMBER			ISTORIC NAME & 413 Broadway	3.00						
B. COUNTY	······	с. о	THER NAME (S)							
031 Cape Girard	leau	411	& 413 Broadway							
D. ADDRESS					E. CITY F. VICINITY G. RESTRICTED			H. ACREAGE		
411 & 413 Broadway					<u> </u>	irardeau				1/10
I. SECTION	J. TOWNSHIP	K. RANGE	L. SPANISH LAND	GRANT	•	M. QUARTER SECT	IONS	N. OV	VNERSHIP	
05	30	14							IVATE LOCAL S	TATE   FEDERAL
O. AGENCY(S)										
1.						2.				
P. UTM ZONE	EASTING	1	NORTHING		US	GS QUADRANGLE	Q. A	REA(S)	OF SIGNIFICANCE/CONT	EXT(S)
1.	1 1 1 1 1		11111			· · · · · · · · · · · · · · · · · · ·	1.	050 C	ommerce	
2.	1 1 1 1 1		1 1 1 1				2.			
3.	1 1 1 1 1		1 1 1 1 1				3.			
4.	1 1 1 1 1		1 1 1 1 1				4.			
R. SIGNIFICANT PERSON(S)				T. SIG	NIFICAN	Œ				
1.									o entryways, both in	
2.				one d	loor is g	lass, the other w	ood. A large	storefr	ng with transom ligh ont single paned gla	iss window is
3.				windo	ow and	doors. The secon	nd story is cor	nplete	shed panels outlining ly brick with three ex th 2/2 lights, while t	venly spaced
S. SIGNIFICANT EVENT DATE(S)				windows. The two on the left are double hung with 2/2 lights, while the one of the right is double hung with 4/4 lights. All three windows have segmental arches with plain lug sills. The roof is flat, with a stepped gable on the north edge of the building.						
1. 2.				☐ See Continuation Sheet						

MO 780-1257 (5-92) MISSOURI DEPARTMENT OF NATURAL RESOURCES HISTORIC PRESERVATION DEPARTMENT

P.O. BOX 176 JEFFERSON CITY, MO 65102 411+413 Brandway

2. A. ARCHITECT/BUILDER/DESIGNE	R/ENGINEER							
1.		2.			:	3.		
2.b. ARCHITECTURAL STYLE				2.C. V	ERNACULAR TYPE			
				67 Mu	ıltiple Entry with I	Display Windows		
2.D. CONSTRUCTION DATE	2.E. ALTERATION DATE							
(CIRCA) 1930	1. 4/14/88	2. 9/21/8	8	3.		4.	5.	
2.F. RECONSTRUCTION DATE	2.G. DATE MOVED	2.H. DESTRUCTION DATE	E	2.I. (	OWNER'S NAME & AD	DRESS (IF DIFFERENT)		
(CIRCA)			***************************************	Wm	A. Day, 24 S Mt	Auburn, Cape Girarde	eau	
2.J. HISTORIC FUNCTION								
1. 02 COMMERCE/TRADE	2. 01 1	DOMESTIC	3.			4.		5.
2.K. HISTORIC SUBFUNCTION								
1. 02E Specialty Store	2. 01A Single	e Dwelling 3.			4.		5.	
2.L. NO. OF ANCILLARY STRUCTURES 2.M. RESOURCE TYPE				7	2.N. STORIES			
0	BUILDING	SITE STRUCTU	JRE OBJEC	т	1. 2	2.		3
2.0. STRUCTURAL SYSTEMS	2.P. EXTERI	OR WALL MATERIALS		2.Q	. OTHER MATERIALS	5		
1. CB Concrete block	1. 30 Brick			1. 71 Glass 3.				
2.	2.			2. 99 Other 4.				
2.R. ROOF SHAPES	2.S. ROOF M/	ATERIALS		2.T. ROOF FEATURES				
1. FT Flat	1. 99 Othe	er		1.		4.		
2.	2.			2.		2.U. FOUNDATION MAT	ERIALS	
				<u> </u>		1. 65 Conctrete		
3.	3.			3.		2.		
2.V. PORCHES	·····					2.W. PLAN		
1.     2.X. FURTHER DESCRIPTION	2.		3.	TION O	F ENVIRONMENT AN	RC Rectangle		
2.A. PURTHER DESCRIPTION			Z.T. DESCRIP	TION	AL ENVIRONMENT AN	D OO I BUILDINGS		
2.Z. SOURCES OF INFORMATION	PREPARED BY		<del></del>		ORGANIZATION			DATE
	Catie Myers a	and Julie Wooldridge			Southeast Misso	uri State University		03/11/06



CG-AS-010.022

REFERENCE NUMBER  A. HISTORIC NAME 415, 417, 419 Broadway			,							
B. COUNTY		с. отн	IER NAME (S)							
031 Cape Girardeau 415, 417, 419 Broadwa				,						
D. ADDRESS				E. (	CITY		F. VICINITY	,	G. RESTRICTED	H. ACREAGE
415, 417, 419 Broadway				Ca	pe Gi	rardeau				1/10
I. SECTION	J. TOWNSHIP	K. RANGE	L. SPANISH LAND	GRANT		M. QUARTER SECTI	ONS	N. OW	NERSHIP	
05	30	14							VATE LOCAL S	TATE FEDERAL
O. AGENCY(S)										
1.						2.				
P. UTM ZONE	EASTING	N	IORTHING		USG	S QUADRANGLE	Q. A	REA(S) C	OF SIGNIFICANCE/CONT	EXT(S)
1.	1 1 1 1 1		1 1 1 1 1				1.	050 Coi	mmerce	
2.	1 1 1 1 1		1 1 1 1 1		3		2.			
3.	/ / / / /		1 1 1 1 1	,			3.			
4.	1 1 1 1 1		1 1 1 1 1				4.			
R. SIGNIFICANT PERSON(S)				T. SIGNIF	ICANC	E				
1.									ide gabled roof. Bu	
2.				display v	vindo	ws, with the doo	r at the weste	ern edg	e of section. The rection. Door in the	middle section is
3.				is center	ed ar	nd slightly inset a	nd is flanked	by two	large display windo has a slightly inset	ows on each
S. SIGNIFICANT EVENT DATE(S)				west side	e of t	he building, and	3 large displa	y windo	ows to the east. Ea	ach section of
1.				the display windows has decorative vertical siding above and below, varing in height. The middle section has a painted design above the siding. Second floor has ten						
2.										

415, 417, 419 Brandway

					<del></del>		
2. A. ARCHITECT/BUILDER/DESIGNE	R/ENGINEER	_					
1.		2.		:	3.		
2.b. ARCHITECTURAL STYLE			2.C.	VERNACULAR TYPE			<u> </u>
			67 M	lultiple Entry with I	Display Windows		
			0, 1,	idiciple Enery Wien	Display Willages		
2.D. CONSTRUCTION DATE (CIRCA)	2.E. ALTERATION DATE		1.00				
1930	1. 4/14/88	2. 9/21/88	3. 7	2/21/92	4.	5.	
2.F. RECONSTRUCTION DATE	2.G. DATE MOVED 2.H	. DESTRUCTION DATE			DDRESS (IF DIFFERENT)		
(CIRCA)		DESTROGRES DATE					
			Coi	mmunity Counselir	ng Center 24 South Mo	unt Auburn	
2.J. HISTORIC FUNCTION							
1. 02 COMMERCE/TRADE	2.		3.		4.		5.
2.K. HISTORIC SUBFUNCTION							
02E Specialty Store	2.	3.		4.		5.	
2.L. NO. OF ANCILLARY STRUCTURES	2.M. RESOURCE TYP	Έ		2.N. STORIES			
	BUILDING □	SITE STRUCTURE	☐ OBJECT	1. 2	2.		3.
2.O. STRUCTURAL SYSTEMS	2.P. EXTERIOR W	ALL MATERIALS	2.	Q. OTHER MATERIALS			<u>J.</u>
CB Concrete block	1. 30 Brick		1.	. 71 Glass	3.		
2.	2.		2.		4.		
2.R. ROOF SHAPES	2.S. ROOF MATERI	ALS	2.	T. ROOF FEATURES			
1. GB Gable	1. 99 Other		1.		4.		
	050 Malal				2.U. FOUNDATION MATER	RIALS	
2.	2. 050 Metal		2.	•	1. 65 Conctrete		
	_						
3.	3.		3.	•	2.		
2.V. PORCHES		<u></u>		· · · · · · · · · · · · · · · · · · ·	2.W. PLAN	7	
1.	2.		3.	OF ELD TROUBERT	RC Rectangle		
2.X. FURTHER DESCRIPTION		2.Y	r. DESCRIPTION	OF ENVIRONMENT AN	D OO IROIEDINGS		
2.7. COLIDERE OF INFORMATION	DOEDADED DV			L ODCANIZATION			DATE
2.Z. SOURCES OF INFORMATION	PREPARED BY			ORGANIZATION			DATE
ĺ	Catie Myers and J	ulie Wooldridge		Southeast Misso	uri State University		03/11/06

415, 417, 419 Broadway
MISSOURI HISTORIC BUILDING INVENTORY FORM - CONTINUATION SHEET

PAGE NO. 3

REFERENCE NUMBER	A. HISTORIC NAME	B. COUNTY	C. ADDRESS					
	445 417 410 Breadway	031 Cana Cirardaa	445 447 440 Busedous					
	415, 417, 419 Broadway	031 Cape Girardeau	415, 417, 419 Broadway					
	identical, evenly spaced segmental arched windows with lug sills. The 7 eastern windows are boarded up. The 3 in the west section have 1/1 sash windows.							







REFERENCE NUMBER		Т д нт	STORIC NAME							
NEI ENENGE NOMBER			Broadway							
			,							
B. COUNTY		COTI	HER NAME (S)							
b. coonti		0	HER WAITE (5)							
031 Cape Girard	leau	Sun a	and Tan Tanning S	alon						
D. ADDRESS				E. CITY		F. VICINITY	G. RESTRICTED	H. ACREAGE		
421 Broadway				Cape C	Girardeau			1/10		
I. SECTION	J. TOWNSHIP	K. RANGE	L. SPANISH LAND	GRANT	M. QUARTER SECTI	ONS N. O	WNERSHIP			
							DT. (4TE	TATE		
05	30	14			:		RIVATE 🗌 LOCAL 🔲 S MIXED	STATE FEDERAL		
O. AGENCY(S)										
1.					2.					
P. UTM ZONE	EASTING	1	NORTHING	US	GS QUADRANGLE	Q. AREA(S	OF SIGNIFICANCE/CONT	TEXT(S)		
	1 1 1 1 1		1 1 1 1 1	,						
1.					· <u>-</u> .	1. 050 C	ommerce			
				,						
2.	, , , , , ,		, , , , ,			2.				
3.	1 1 1 1 1		/ / / / /	'		3.				
	1 1 1 1 1		1 1 1 1 1			4.				
R. SIGNIFICANT PERSON(S)				T. SIGNIFICAN	ICE .					
R. SIGNII ICAN FERSON(S)				i i sionii ican						
1.							y has large single pa			
2.							ve, below, and along nter and is inset thre			
							far left window. Fou			
3.				evenly space	ed double hung sin	nge plane windows	on the second floor.	Windows have		
S SIGNIFICANT EVENT DATE(S)							til, and appoximately eture with six evenly			
S. SIGNIFICANT EVENT DATE(S)							eture with six evenly Four evenly spaced			
1.							ects from the second			
				the two center windows.						
2.				See Continuation Sheet						
· <del>- ·</del>				See Continuation Sheet						

2. A. ARCHITECT/BUILDER/DESIGNER/ENGINEER J										
1.		2.			3	3.				
2.b. ARCHITECTURAL STYLE			2.	.C. V	ERNACULAR TYPE					
			67	7 Mu	ıltiple entry with d	lisplay windows				
2.D. CONSTRUCTION DATE (CIRCA)	2.E. ALTERATION DATE									
1930	1.	2.	3.			4.	5.			
2.F. RECONSTRUCTION DATE (CIRCA)	2.G. DATE MOVED	2.H. DESTRUCTION DAT	TE 2	2.I. OWNER'S NAME & ADDRESS (IF DIFFERENT)						
(care )			1	Mike	e and Terrie Helma	an 1416 Pemiscot				
2.J. HISTORIC FUNCTION										
1. 02 COMMERCE/TRADE	2. 01 [	DOMESTIC	3.			4.		5.		
2.K. HISTORIC SUBFUNCTION										
1. 02E Specialty Store	2. 01A Single				4.		5.			
2.L. NO. OF ANCILLARY STRUCTURES 2.M. RESOURCE TYPE 2.N. STORIES										
	☑ BUILDING	SITE STRUCT	URE OBJECT		1. 2	2.		3.		
2.O. STRUCTURAL SYSTEMS	2.P. EXTERI	OR WALL MATERIALS		2.Q	. OTHER MATERIALS					
1. CB Concrete block	1. 30 Brick			1.	71 Glass	3.				
2.	2.			2.		4.				
2.R. ROOF SHAPES	2.S. ROOF MA	ATERIALS		2.T.	. ROOF FEATURES					
1. FT Flat	1. 99 Othe	er		1.		4.				
2	2			_		2.U. FOUNDATION MATERIA	LS			
2.	2.			2.		1. 65 Conctrete				
3.	3.			3.		2.				
2.V. PORCHES 1.	2.		3.			2.W. PLAN RC Rectangle				
2.X. FURTHER DESCRIPTION				ON C	OF ENVIRONMENT AN	<del></del>				
2.Z. SOURCES OF INFORMATION	PREPARED BY				ORGANIZATION			DATE		
	Catie Myers a	and Julie Wooldridge			Southeast Misso	uri State University		03/11/06		



REFERENCE NUMBER	423 & 425 Broads											
B. COUNTY		C. C	OTHER NAME (S)									
031 Cape Girar	deau	Ow	ens Realty Company									
D. ADDRESS				E. CIT	1	F. VICINITY	G. RESTRICTED	H. ACREAGE				
423 & 425 Broadway				Cape	Girardeau			1/10				
I. SECTION	J. TOWNSHIP	K. RANGI	E L. SPANISH LANI	D GRANT	M. QUARTER SECTION	ONS N.	OWNERSHIP					
05	30	14					PRIVATE LOCAL S	STATE   FEDERAL				
O. AGENCY(S)												
1.					2.							
P. UTM ZONE	EASTING		NORTHING	U	SGS QUADRANGLE	Q. AREA(	S) OF SIGNIFICANCE/CONT	TEXT(S)				
1.	1 1 1 1 1		1 1 1 1	1		1. 050	Commerce					
2.	1 1 1 1 1	:	1 1 1 1	/		2.						
3.	1 1 1 1 1	!	/ / / /	/		3.						
4.	/ / / / /		1 1 1 1 1			4.						
R. SIGNIFICANT PERSON(S)				T. SIGNIFICA	NCE	•						
1.				A single sto	ry brick and concre	ete building with a	symmetric façade ac east and mirrored on	cented by a				
2.				wood board	l awning is situated	from one end of	the building's façade te moulding encases	to the other,				
3.		doors, which	h are set back into	the building abou	it two feet, with a cor	crete step as an						
S. SIGNIFICANT EVENT DATE(S)				entrance way. A lighted sign projects from the center of the roofline, and the roof is flat and unseen from the street.								
1.												
2.				See Cor	ntinuation Sheet							

MO 780-1257 (5-92) MISSOURI DEPARTMENT OF NATURAL RESOURCES HISTORIC PRESERVATION DEPARTMENT

P.O. BOX 176 JEFFERSON CITY, MO 65102

4231425 Tronde au 2. A. ARCHITECT/BUILDER/DESIGNER/ENGINEER 1. 3. 2.b. ARCHITECTURAL STYLE 2.C. VERNACULAR TYPE 69 Other vernacular commercial buildings 2.D. CONSTRUCTION DATE 2.E. ALTERATION DATE (CIRCA) 1. 1960 3. 5. 2. 2.F. RECONSTRUCTION DATE 2.G. DATE MOVED 2.H. DESTRUCTION DATE 2.I. OWNER'S NAME & ADDRESS (IF DIFFERENT) (CIRCA) Hollis L and Jeanne R Owens Rt 6 Bx 117 Jackson 2.J. HISTORIC FUNCTION 1. 02 COMMERCE/TRADE 2. 01 DOMESTIC 5. 3. 4. 2.K. HISTORIC SUBFUNCTION 02B Professional 2. 01A Single Dwelling 3. 2.L. NO. OF ANCILLARY STRUCTURES 2.M. RESOURCE TYPE 2.N. STORIES 

 □ BUILDING □ SITE □ STRUCTURE □ OBJECT

 2.O. STRUCTURAL SYSTEMS 2.P. EXTERIOR WALL MATERIALS 2.Q. OTHER MATERIALS 1. CB Concrete block 1. 30 Brick 1. 71 Glass 2. 65 Concrete 2. 2.R. ROOF SHAPES 2.S. ROOF MATERIALS 2.T. ROOF FEATURES 1. FT Flat 1. 99 Other 2.U. FOUNDATION MATERIALS 2. 2. 1. 65 Conctrete 3. 3. 3. 2. 2.V. PORCHES 2.W. PLAN IR Irregular 2.X. FURTHER DESCRIPTION 2.Y. DESCRIPTION OF ENVIRONMENT AND OUTBUILDINGS

ORGANIZATION

Southeast Missouri State University

DATE

March 11, 2006

2.Z. SOURCES OF INFORMATION

PREPARED BY


Catie Myers and Julie Wooldridge



CG-HS-010-025
MISSOURI HISTORIC PROPERTY INVENTORY FORM

REFERENCE NUMBER  A. HISTORIC NAME 427 Broadway  B. COUNTY  C. OTHER NAME (S)										
B. COUNTY		C. C	OTHER NAME (S)		·					_
031 Cape Girard	deau	Cap	oe Professional Se	ervices						
D. ADDRESS					E. CITY F.				G. RESTRICTED	H. ACREAGE
427 Broadway					Cape Girardeau				1/10	
I. SECTION	J. TOWNSHIP	K. RANG	E L. SPANISH L	LAND GRAN	Т	M. QUARTER SECTION	ONS	N. OW	NERSHIP	
05	30	14						_	IVATE LOCAL S	TATE   FEDERAL
O. AGENCY(S)										
1.						2.				
P. UTM ZONE	EASTING		NORTHING		US	GS QUADRANGLE	Q. A	REA(S) C	OF SIGNIFICANCE/CONT	EXT(S)
1.	1 1 1 1 1		1 1 1 1 1				1. (	050 Co	mmerce	
2.	1 1 1 1 1		1 1 1 1	1			2.			
3.	1 1 1 1 1		1 1 1 1	1			3.			
4.	1 1 1 1 1		1 1 1 1	1			4.			
R. SIGNIFICANT PERSON(S)				T. S	IGNIFICAN	ICE				
1.									and ogie arch on the wns the side gabled	
2.				gate	ed parap	et has a cross gab	le with a step	ped ro	ofline. Wooden brad vindow asserts itself	ces separate the
3.					ern two	thirds of the build	ing. Polychroi	matic b	orickwork creates tw	o diamond
S. SIGNIFICANT EVENT DATE(S)					shapes along the estern corner, and a small light rests above the arched tower entrance.					
1.						tinuation Chast				
2.					see con	tinuation Sheet				

2. A. ARCHITECT/BUILDER/DESIGNER								
	LIVOLIVELIX							
1.		2.			3	3.		
2.b. ARCHITECTURAL STYLE			2.0	C. V	ERNACULAR TYPE			
ł				·	ooiaa/Caaaiah Da	المدان		
			55	MIS	ssion/ Spanish Re	vivai		
	2.E. ALTERATION DATE							
(CIRCA) 1930	1.							
1930	1.	2.	3.	•		4.	5.	
	2.G. DATE MOVED	2.H. DESTRUCTION DAT	TE 2	2.I. OWNER'S NAME & ADDRESS (IF DIFFERENT)				
(CIRCA)			1	_arn	y and Rebecca Su	ımmarv		
					,			
2.J. HISTORIC FUNCTION								
1. 02 COMMERCE/TRADE	2.		3.			4.		5.
2.K. HISTORIC SUBFUNCTION								
1. 02B Professional	2.	3.			4.		5.	
2.L. NO. OF ANCILLARY STRUCTURES	2.M. RESOURCE		1	2.N. STORIES				
	BUILDING	SITE STRUCT	URE OBJECT					
2.O. STRUCTURAL SYSTEMS	2 D EVTEDI	OR WALL MATERIALS			1. 1.5 OTHER MATERIALS	2.		3.
		OR WALL MATERIALS		2.Q	. OTHER MATERIALS	•		
1. CB Concrete block	1. 30 Brick	·····		1.		3.		
2.	2.			2.		4.		
2.R. ROOF SHAPES	2.S. ROOF MA	TERIALS			. ROOF FEATURES			
1 IC Intercepting cable	62 T							
IG Intersecting gable	1. 62 Terra	а сотта		1.		4.		
2.	2.			2.		2.U. FOUNDATION MATER	IALS	
						1. 65 Conctrete		
1,				_				
3.	3.			3.		2.		
2.V. PORCHES			···			2.W. PLAN		
1. BA Balcony	2.		3.			RC Rectangle		
2.X. FURTHER DESCRIPTION			2.Y. DESCRIPTION	ON C	OF ENVIRONMENT AN	D OUTBUILDINGS		
					·			
2.Z. SOURCES OF INFORMATION	PREPARED BY				ORGANIZATION			DATE
	Catie Myers a	nd Julie Wooldridge			Southeast Misso	uri State University		March 11, 2006



A. HISTORIC NAME 429, 431, 433 Broad  B. COUNTY  C. OTHER NAME (S)								
B. COUNTY		C. OTHE	R NAME (S)	-				
031 Cape Girard	leau	429, 43	1, 433 Broadway					
D. ADDRESS				E. CITY F. VICINITY			G. RESTRICTED	H. ACREAGE
429, 431, 433 Broadway				Cape Girardeau			1/10	
I. SECTION	J. TOWNSHIP	K. RANGE	L. SPANISH LAND	GRANT	M. QUARTER SECTION	ONS N	I. OWNERSHIP	
05	30	14		_			PRIVATE LOCAL S	STATE   FEDERAL
O. AGENCY(S)								
1.					2.			
P. UTM ZONE	EASTING	NO	RTHING	U	GGS QUADRANGLE	Q. ARE	A(S) OF SIGNIFICANCE/CON	TEXT(S)
1.	1 1 1 1 1		1 1 1 1 1			1. 05	0 Commerce	
2.	1 1 1 1 1	,	1 1 1 1 1					
2.						2.		
3.			1 1 1 1 1			3.		
	1 1 1 1 1	/	1 1 1 1			4.		
R. SIGNIFICANT PERSON(S)				T. SIGNIFICA	ICE			
1.				one on each	edge of the buildi	ing's front. The	ng three entryways ever e left portion has a glass	door inset three
2.							pane display windows of door, and the centered of	
3.		glass block	ights. The right po	ortion has two	larger square display window is a large white pla	ndows to the left		
S. SIGNIFICANT EVENT DATE(S)				The second	floor has seven ev	enly spaced op	enings. The 2 <sup>nd</sup> and 3 <sup>rd</sup>	from the left are
1.				doors that open onto a shared balcony. The 2 <sup>nd</sup> window from the right has a balcony All 2 <sup>nd</sup> floor windows are double hung with 1/1 lights and have segmental arches with plain lug sills. Three sections of patterned brick set above the first and second set of				
2.				See Cor     See Cor	tinuation Sheet			

429,431, 153 Broadway

2. A. ARCHITECT/BUILDER/DESIGNER/	2. A. ARCHITECT/BUILDER/DESIGNER/ENGINEER										
1.		2.			3	3.					
2.b. ARCHITECTURAL STYLE				2.C. V	/ERNACULAR TYPE						
			6	57 Mu	ultiple Entry with D	Display Windows					
2.D. CONSTRUCTION DATE (CIRCA)	2.E. ALTERATION DATE						. <u>-</u>				
	1.	2.		3.		4.	5.				
2.F. RECONSTRUCTION DATE (CIRCA)	2.G. DATE MOVED	2.H. DESTRUCTION DAT	E	2.I. OWNER'S NAME & ADDRESS (IF DIFFERENT)							
(Circa)				Jess	sie Jo Bryan, 1616	Themis, Cape Girardeau	J				
2.J. HISTORIC FUNCTION											
1. 02 COMMERCE/TRADE	2. 01 0	OOMESTIC	3.			4.		5.			
2.K. HISTORIC SUBFUNCTION											
02E Specialty Store	2.			4.		5.					
2.L. NO. OF ANCILLARY STRUCTURES	2.M. RESOURCE			2.N. STORIES							
0	BUILDING	SITE STRUCT	URE OBJEC	т	1. 2	2.		3.			
2.O. STRUCTURAL SYSTEMS	2.P. EXTERI	OR WALL MATERIALS		2.0	OTHER MATERIALS						
1. CB Concrete block	1. 30 Brick			1.	71 Glass	3.					
2.	2.			2.	99 Other	4.					
2.R. ROOF SHAPES	2.S. ROOF MA	TERIALS		2.T	. ROOF FEATURES						
1. FT Flat	1. 99 Othe	r		1.		4					
2.	2.			2.		2.U. FOUNDATION MATERI	ALS				
2.				<u></u>		1. 65 Conctrete					
3.	3.			3.	!	2.					
2.V. PORCHES 1. BA Balcony	2.		3.	<b></b>		2.W. PLAN RC Rectangle					
2.X. FURTHER DESCRIPTION			2.Y. DESCRIP	TION (	OF ENVIRONMENT AN	D OUTBUILDINGS					
2.Z. SOURCES OF INFORMATION	PREPARED BY				ORGANIZATION			DATE			
Tax Records	Catie Myers a	nd Julie Wooldridge		,	Southeast Misso	uri State University		03/11/06			

MISSOURI HISTORIC BUILDING INVENTORY FORM - CONTINUATION SHEET

PAGE NO.

<u></u>			
REFERENCE NUMBER	A. HISTORIC NAME	B. COUNTY	C. ADDRESS
	429, 431, 433 Broadway	031 Cape Girardeau	429, 431, 433 Broadway
	door and the section of three windo ch end and one larger bracket as th		e has fourteen evenly spaced brackets, with a larger The roof is flat.
!			



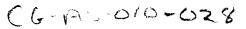


REFERENCE NUMBER		1 1	HISTORIC NAME					· · · · · · · · · · · · · · · · · · ·		
KLI LKLINCE NOMBER		^. '	HISTORIC NAME							
B. COUNTY		c. o	OTHER NAME (S)	<u> </u>						
021 Cana Cira	rdoou	Hori	izon Printing							
031 Cape Gira	rueau 	ПОП		<del></del>						
D. ADDRESS				E. C	CITY	F. VICINITY	G. RESTRICTED	H. ACREAGE		
430 Broadway				Car	oe Girardeau			.7		
I. SECTION	J. TOWNSHIP	K. RANGE	E L. SPANISH LAN	SPANISH LAND GRANT M. QUARTER SECTIONS			OWNERSHIP			
							PRIVATE LOCAL S	STATE   FEDERAL		
5	30	14					MIXED			
O. AGENCY(S)										
1.					2.					
P. UTM ZONE	EASTING		NORTHING		USGS QUADRANGLE	Q. AREA(	S) OF SIGNIFICANCE/CON	TEXT(S)		
	1 1 1 1 1			/						
1.							ARCHITECTURE			
	1 1 1 1 1		, , , ,	/						
2.				2. 050 COMMERCE						
3.	1 1 1 1 1			1						
J.	, , , , , ,	ļ		,		3.				
			, , , , ,							
4.	1 1 1 1 1					4.				
R. SIGNIFICANT PERSON(S)			•	T. SIGNIFI	ICANCE	•				
1.				A two sto	ory commercial buildir	na The western i	nortion of the facade i	is made of		
					cal frontage covered b					
2.				with brick	k decoration beneath	the five groups of	f windows that alterna	ate in groupings		
3.			and two. A separate, a concrete minimal m							
5.			ing section of the build							
S. SIGNIFICANT EVENT DATE(		theatre is	s located between two							
				service.						
2.				See Continuation Sheet						

2. A. ARCHITECT/BUILDER/DESIGNER	2. A. ARCHITECT/BUILDER/DESIGNER/ENGINEER											
1.		2.			3.							
2.b. ARCHITECTURAL STYLE			2.C	. VERNACULAR TYPE								
90 MIXED												
2.D. CONSTRUCTION DATE (CIRCA)	2.E. ALTERATION DATE											
c. 1910	1. 1920	2.	3.		4. 5.							
2.F. RECONSTRUCTION DATE (CIRCA)	2.G. DATE MOVED	2.H. DESTRUCTION DAT	TE 2.1	2.I. OWNER'S NAME & ADDRESS (IF DIFFERENT)								
(CIRCA)			Co	Concord Publishing House, Inc.								
2.J. HISTORIC FUNCTION												
1. 08 RECREATION AND CULT	URE 2. 02 0	COMMERCE/TRADE	3.		4.	5.						
2.K. HISTORIC SUBFUNCTION			<u></u>									
1. 08A Theater       2. 02A Business       3.       4.       5.												
2.L. NO. OF ANCILLARY STRUCTURES	L. NO. OF ANCILLARY STRUCTURES 2.M. RESOURCE TYPE 2.N. STORIES											
3	BUILDING	SITE STRUCT	TURE OBJECT	1. 2	2. 2	3. 2						
2.O. STRUCTURAL SYSTEMS	2.P. EXTERI	OR WALL MATERIALS	:	2.Q. OTHER MATERIA	LS	· · · · · · · · · · · · · · · · · · ·						
1. UD Undetermined	1. 30 Brick			1. 3.								
2.	2. 65 Concret	e		2.	4.							
2.R. ROOF SHAPES	2.S. ROOF MA	ATERIALS		2.T. ROOF FEATURES								
1. FT Flat	1.			1.	4.							
2 DD Daranot			4	2	2.U. FOUNDATION MATERIALS							
2. PR Parapet	2.			2.	1. 65 Concrete							
3.	3.			3.	2.	!						
2.V. PORCHES			_		2.W. PLAN							
2.X. FURTHER DESCRIPTION	2.		3.	ON OF ENVIRONMENT	RC Rectangle							
			2 2256(4) 110		001901291100							
2.Z. SOURCES OF INFORMATION	PREPARED BY			ORGANIZATION		DATE						
	Michael Brick	nell and Diane Riley		Southeast Missouri State University April 4, 20								







REFERENCE NUMBER	B. COUNTY  A. HISTORIC NAME 437 and 439 Broad  C. OTHER NAME (S)							
B. COUNTY  031 Cape Giran	deau	C. OTH	ER NAME (S)					
D. ADDRESS				E. CITY	,	F. VICINITY	G. RESTRICTED	H. ACREAGE
437 and 439 Broadway				Cape	Girardeau			1/10
I. SECTION	J. TOWNSHIP	K. RANGE	L. SPANISH LAND	GRANT	M. QUARTER SECTION	ONS N. O	WNERSHIP	
05	30	14					RIVATE LOCAL S	STATE   FEDERAL
O. AGENCY(S)								
1.					2.			
P. UTM ZONE	EASTING	NO	ORTHING	U	SGS QUADRANGLE	Q. AREA(S)	OF SIGNIFICANCE/CON	TEXT(S)
1.	1 1 1 1 1		1 1 1 1 1	'		1. 050 C	ommerce	
2.	1 1 1 1 1		1 1 1 1 1	,		2.		
3.	1 1 1 1 1		1 1 1 1 1	,		3.		
4.	1 1 1 1 1	,	/ / / / /			4.		
R. SIGNIFICANT PERSON(S)				T. SIGNIFICAL	NCE			
1.				entablature.	A polychromatic c	ornice line accents	at roof flanked by a the second story, ju	ıst above the six
2.							ounded by seven br d sixth pillasters met	
3.		outward, wi	th the western rod	suspending a com	mercial sign. The burn the entablature to	ıilding is split		
S. SIGNIFICANT EVENT DATE(S)				The east ha	If of the building ha	as two large single	pane lights. A belt of	course lines the
1.				top of the transom lights. On the west half of the building, aluminum siding hides the bottom façade below large single pane store windows situated one on each side of the door. White moulding surrounds the door, with a lantern located on each side.				
2.				See Continuation Sheet				

437+439 Brandway

2. A. ARCHITECT/BUILDER/DESIGNE	A. ARCHITECT/BUILDER/DESIGNER/ENGINEER										
1.		2.		<i>)</i>	3	3.					
2.b. ARCHITECTURAL STYLE				2.C. V	/ERNACULAR TYPE						
				67 Do	ouble Entry Displa	y Windows					
2.D. CONSTRUCTION DATE	2.E. ALTERATION DATE		***								
(CIRCA) 1930	1.	2.		3.		4.	5.				
2.F. RECONSTRUCTION DATE (CIRCA)	2.G. DATE MOVED	2.H. DESTRUCTION DAT	TE	2.I. OWNER'S NAME & ADDRESS (IF DIFFERENT)							
(CIRCA)				Jessie Jo Bryan							
2.J. HISTORIC FUNCTION											
1. 02 COMMERCE/TRADE	2. 01 1	DOMESTIC	3.			4.		5.			
2.K. HISTORIC SUBFUNCTION											
1. 02F Department Store	2. 01A Single	e Dwelling 3.			4.		5.				
2.L. NO. OF ANCILLARY STRUCTURES 2.M. RESOURCE TYPE 2.N. STORIES											
1	BUILDING	SITE STRUCT	TURE OBJEC	CT .	1. 2.5	2.		3.			
2.O. STRUCTURAL SYSTEMS	2.P. EXTER	IOR WALL MATERIALS		2.0	OTHER MATERIALS	5					
1. CB Concrete block	1. 30 Brick			1.	71 Glass	3.					
2.	2.			2.		4.					
2.R. ROOF SHAPES	2.S. ROOF M	ATERIALS		2.T	. ROOF FEATURES		-				
1. FT Flat	1. 99 Othe	er		1.		4.					
2.	2.			2.		2.U. FOUNDATION MATE	ERIALS	-			
2.	2.					1. 65 Conctrete					
3.	3.			3.		2.					
2.V. PORCHES				•		2.W. PLAN					
1.     2.X. FURTHER DESCRIPTION	2.		3.	PTION (	OF ENVIRONMENT AN	IR Irregular					
EM TONTIER DESCRIPTION			Z.I. DESCRIP	.1011	OF ENATIONISM AN	D COTDOLLDINGS					
2.Z. SOURCES OF INFORMATION	PREPARED BY				ORGANIZATION			DATE			
	Catie Myers a	and Julie Wooldridge			Southeast Misso	uri State University		March 11, 2006			

437+ 439 Brondway

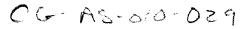
#### MISSOURI HISTORIC BUILDING INVENTORY FORM - CONTINUATION SHEET

PAGE NO.

	C DOLLDING LIVELITION TON		TAGE NO.				
REFERENCE NUMBER	A. HISTORIC NAME	B. COUNTY	C. ADDRESS				
	429 Broadway	031 Cape Girardeau	429 Broadway				
Above the door and windows rests an aluminum awning, which wraps around the west corner of the building. The west elevation h four double hung windows on the second story, and a gable in the center with a double hung window centered below.							
			:				







REFERENCE NUMBER  A. HISTORIC NAME Federal Public Defendan				t Building						
B. COUNTY		C. O	THER NAME (S)							
031 Cape Girard	eau	Dee	veng Real Estate Bui	lding, Farm &	. Home Savings					
D. ADDRESS				E. CITY		F. VICINITY	G. RESTRICTED	H. ACREAGE		
440 Broadway				Cape (	Girardeau			.3		
I. SECTION	J. TOWNSHIP	K. RANGE	L. SPANISH LAND	GRANT	M. QUARTER SECTION	ONS	N. OWNERSHIP			
5	30	14					⊠ PRIVATE □ LOCAL □ :	STATE   FEDERAL		
O. AGENCY(S)										
1.					2.					
P. UTM ZONE	EASTING		NORTHING	US	GGS QUADRANGLE	Q. AR	EA(S) OF SIGNIFICANCE/CON	TEXT(S)		
1.	1 1 1 1 1		1 1 1 1 1			1. 0	30 ARCHITECTURE			
2.	1 1 1 1 1		1 1 1 1 1			2.				
3.	1 1 1 1 1		1 1 1 1 1	,		3.				
4.	1 1 1 1 1		1 1 1 1 1		-	4.				
R. SIGNIFICANT PERSON(S)				T. SIGNIFICAN	ICE					
1.							ne-story brick, rectangul			
2.		main façade faces Middle Street. Located off-center on the building's main façade is a large, gabled entrance. Half of the entrance is comprised of large, fixed windows,								
					it is located off-center o					
3.		The remaini	nder of the roof is	flat. To the le	ft of the entrance, is a c	drive-up window,				
S. SIGNIFICANT EVENT DATE(S)							To the right of the entrojecting bricks. A large,			
• •				windows, each flanked by two columns of projecting bricks. A large, metal cornice tops the two wings of the building.						
2.				☐ See Con	tinuation Sheet					
				☐ See Continuation Sheet						

2. A. ARCHITECT/BUILDER/DESIGNER/	ENCINEED						
2. A. ARCHITECT/BUILDER/DESIGNER/	ENGINEER	•	,				
1.	2.		3.				
2.b. ARCHITECTURAL STYLE		2.C.	VERNACULAR TYPE				
70 MODERN MOVEMENT							
	2.E. ALTERATION DATE						
(CIRCA) 1974	1. 2.	3.	4.	5.			
2.F. RECONSTRUCTION DATE	2.G. DATE MOVED 2.H. DESTRUCT		. OWNER'S NAME & ADDRESS (IF DIFFERENT)	<u> </u>			
(CIRCA)							
			e Heise Family Trust				
2.J. HISTORIC FUNCTION							
1. 02 COMMERCE/TRADE	2.	3.	4.	5.			
2.K. HISTORIC SUBFUNCTION							
O2B Professional	2.	3.	4.	5.			
2.L. NO. OF ANCILLARY STRUCTURES	2.M. RESOURCE TYPE		2.N. STORIES				
	BUILDING □ SITE □	STRUCTURE OBJECT		_			
0 2.0. STRUCTURAL SYSTEMS	2.P. EXTERIOR WALL MATERIA	ALS 2	1. 1 2Q. OTHER MATERIALS	3.			
UD Undetermined	1. 30 BRICK		. 50 METAL 3.				
1. OD ONGCENTIMEG			30 METAL 3.				
2.	2.		2. 4.				
2.R. ROOF SHAPES	2.S. ROOF MATERIALS	2	P.T. ROOF FEATURES				
1. GB Gable	1. 63 Asphalt	1	4.				
2. FT Flat	2.		2.U. FOUNDATION MATE	RIALS			
			1. 65 Concrete				
3.	3.	3	3.	ı			
2.V. PORCHES			2.W. PLAN				
1.	2.	3.	RC Rectangle				
2.X. FURTHER DESCRIPTION		2.Y. DESCRIPTION	N OF ENVIRONMENT AND OUTBUILDINGS				
2.Z. SOURCES OF INFORMATION	PREPARED BY		ORGANIZATION	DATE			
	Michael Bricknell and Diane	Riley	Southeast Missouri State University	April 4, 2006			



CG · AS-010-030

REFERENCE NUMBER			TORIC NAME ey-Greer Mercantile	: Company					
B. COUNTY		с. отн	ER NAME (S)			····			
031 Cape Girard	eau	SEMO	Video						
D. ADDRESS				E. CITY	,	F. VICINITY	Y (	G. RESTRICTED	H. ACREAGE
501 Broadway					Girardeau				
I. SECTION	J. TOWNSHIP	K. RANGE	L. SPANISH LAND	GRANT	M. QUARTER SECT	IONS	N. OW	NERSHIP	
5	30	14					⊠ PRIN	VATE LOCAL S	STATE   FEDERAL
O. AGENCY(S)									
1.					2.				
P. UTM ZONE	EASTING	N	ORTHING	U	SGS QUADRANGLE	Q. A	AREA(S) O	F SIGNIFICANCE/CONT	TEXT(S)
1.	1 1 1 1 1					1.	050 Cor	mmerce	
2.	1 1 1 1 1		1 1 1 1 1			2.	280 Soc	cial History	
3.	1 1 1 1 1		1 1 1 1 1			3.			
4.	1 1 1 1 1		1 1 1 1 1			4.			
R. SIGNIFICANT PERSON(S)				T. SIGNIFICAL	NCE				-
1.								on the right side of	
2.				Storefront was altered and consists of a recessed entrance with display windows. Top floor contains three double hung sash windows. Small arches above the windows with stone lentils beneath. Wide belt course. Apartments on second floor. Flat roof					the windows
3.					entiis beneath, wid himneys. Projected				oor. Flat roof
S. SIGNIFICANT EVENT DATE(S)									
1.						······································			
2.				∐ See Con	tinuation Sheet				

2. A. ARCHITECT/BUILDER/DESIGNER/I	ENGINEER	•					
1.		2.			3.		
2.b. ARCHITECTURAL STYLE			2.C.	VERNACULAR TYPE			
80 Other			64 Si	ngle entry with di	splay windows		
2.D. CONSTRUCTION DATE (CIRCA)	2.E. ALTERATION DAT	Ε					
	1. c.1917	2. c.192	21 3.		4.	5.	
2.F. RECONSTRUCTION DATE (CIRCA)	2.G. DATE MOVED	2.H. DESTRUCTION DA	TE 2.I.	OWNER'S NAME & AL	DDRESS (IF DIFFERENT)		
(CINCA)			Cot	ner, Robert A. Tru	ıst Cape Girardeau, MO		
2.J. HISTORIC FUNCTION							
1. 02 COMMERCE/TRADE	2. 01	DOMESTIC	3.		4.		5.
2.K. HISTORIC SUBFUNCTION							
1. 02B Professional	2. 02E Speci	alty Store 3.		4.		5.	
2.L. NO. OF ANCILLARY STRUCTURES	2.M. RESOURC	E TYPE		2.N. STORIES			
0	BUILDING	SITE STRUCT	TURE OBJECT	1. 2	2.		3.
2.O. STRUCTURAL SYSTEMS	2.P. EXTER	IOR WALL MATERIALS	2.0	Q. OTHER MATERIAL	S		
1. CB Concrete block	1. 30 Brick		1.		3.		
2. LB Load bearing brick	2.		2.		4.		
2.R. ROOF SHAPES	2.S. ROOF M.	ATERIALS	2.	T. ROOF FEATURES			
1. FT Flat	1. 63 Aspl	halt	1.		4.		
2.	2.		2.		2.U. FOUNDATION MATERIA	ALS	
2.	Z.		2.		1. 65 Concrete		
3.	3.		3.		2.		
2.V. PORCHES 1.	2.		3.		2.W. PLAN LS L-shape		
2.X. FURTHER DESCRIPTION				OF ENVIRONMENT AN	<del></del>		
2.Z. SOURCES OF INFORMATION	PREPARED BY			ORGANIZATION			DATE
Tax forms;city directory; sanborr		Emilie Eggemeyer		Southeast Misso	ouri State University		April 4, 2006



CG- ASO/0-031

REFERENCE NUMBER A. HISTORIC NAME				<del></del>	<del></del>				
REPERLINCE NOMBER			er's Furniture and Under	rtaking (	Company				
B. COUNTY		с. отн	IER NAME (S)						<del></del>
031 Cape	er Furniture								
D. ADDRESS				E. CITY		F. VICINITY	r	G. RESTRICTED	H. ACREAGE
502 Broadway				Cape (	Girardeau				
I. SECTION	J. TOWNSHIP	K. RANGE	L. SPANISH LAND GRAN	Т	M. QUARTER SE	CTIONS	N. OWI	NERSHIP	
5	30	14						VATE LOCAL L	STATE   FEDERAL
O. AGENCY(S)									
1.					2.				
P. UTM ZONE	EASTING	N	ORTHING	US	GGS QUADRANGLE	Q. A	AREA(S) O	F SIGNIFICANCE/CON	ITEXT(S)
1.	/ / / /	/	1 1 1 1			1.	050 Cor	nmerce	
2.	1 1 1 1	/	1 1 1 1 1			2.	280 Soc	cial History	
3.	1 1 1 1	,	1 1 1 1 1			3.			
4	1 1 1 1 1	,	1 1 1 1			4.		· · · · · · · · · · · · · · · · · · ·	
R. SIGNIFICANT PERSO	N(S)		T. Si	IGNIFICAN	ICE	<u></u>	*********		· · · · · · · · · · · · · · · · · · ·
<ol> <li>Walther, Bernard A.</li> <li>Walther, Gustav C.</li> <li>S. SIGNIFICANT EVENT DATE(S)</li> </ol>				rn" A.Wa cture that ding faci and floor d for del has the ies and s	of the substitution of the substitution of the substitution of the decoration of the substitution of the substitution of the subplies. In 192	other Gustav C. Street (located I as a furniture st ory structure wa eased, and the s hat extends to t 7 the two busine	Walthe behind to core with as the fusecond the third esses se	s commissioned in r, as an addition the 502 location). In show rooms on the ineral home, with floor for viewing. If floor and was used parated, the furnity	The two story the first and the first floor The south wall ed for moving iture store
2.	<u></u>			See Con	tinuation Sheet				······································

502 Brost in

2. A. ARCHITECT/BUILDER/DESIGNER/	ENGINEER	3				
1. Parlow & Deas/Vogelsang Bros	. Const	2. Reither &	Lindsay	3.	Vogelsang Bros. Const. Co.	
2.b. ARCHITECTURAL STYLE			2.C.	VERNACULAR TYPE		
ОТ			64 Si	ngle Entry with displ	ay windows	•
2.D. CONSTRUCTION DATE (CIRCA)	2.E. ALTERATION DATE					
	1. c. 1916	2. 1930	3.		4. 5.	
2.F. RECONSTRUCTION DATE (CIRCA)	2.G. DATE MOVED	2.H. DESTRUCTION DA	TE 2.I.	OWNER'S NAME & ADDR	RESS (IF DIFFERENT)	
(CIRCA)			Dirr	nberger, Paul R. Trus	st Cape Girardeau, MO	
2.J. HISTORIC FUNCTION						
1. 02 COMMERCE/TRADE	2.		3.		4.	5.
2.K. HISTORIC SUBFUNCTION						
1. 07C Mortuary	2. 02E Specia	alty Store 3.		4.	5.	,
2.L. NO. OF ANCILLARY STRUCTURES	2.M. RESOURC	E TYPE		2.N. STORIES		
0	BUILDING	SITE STRUC		1. 2	2. 3	3.
2.O. STRUCTURAL SYSTEMS	2.P. EXTERI	OR WALL MATERIALS	2.0	Q. OTHER MATERIALS		
1. CB Concrete block	1. 30 Brick		1.		3.	
2. LB Load bearing brick	2.		2.		4.	
2.R. ROOF SHAPES	2.S. ROOF MA	ATERIALS	2.7	T. ROOF FEATURES		
1. FT Flat	1. 50 Meta	al	1.		4.	
2.	2.		2.		2.U. FOUNDATION MATERIALS	
Ζ.	2.		2.		1. 65 Concrete	
3.	3.		3.	2	2.	
2.V. PORCHES				2	2.W. PLAN	
1.     2.X. FURTHER DESCRIPTION	2.		3.  2.Y. DESCRIPTION	OF ENVIRONMENT AND (	IR Irregular DUTBUILDINGS	
2.Z. SOURCES OF INFORMATION	PREPARED BY			ORGANIZATION		DATE
	Ellen Ryan &	Emilie Eggemeyer		Southeast Missouri	State University	April 4, 2006

## MISSOURI HISTORIC BUILDING INVENTORY FORM - CONTINUATION SHEET

PAGE NO.

REFERENCE NUMBER	A. HISTORIC NAME	B. COUNTY	C. ADDRESS
	Walther's Furniture and Undertaking Company	031 Cape Girardeau	502 Broadway

Two story commercial building. Recessed entrance with six glass display windows covering the first floor with tile beneath them. Twelve boarded up windows on the second floor with stone lentils underneath. False façade roofline with moulding. Six vents below cornice line. Belt course below vents. Metal business sign projecting from second story.

Sources of Infornmation:

Walther Collection, Box 1055, Folder 7, Special Collections and Archives, Kent Library, Southeast Missouri State University.

KGMO Radio, Business Histories, Walther Collection, Box 1055 Folder 1, Special Collections and Archives, Kent Library, Southeast Missouri State University.

Interview with Paul Dirnberger, property owner.

Sanborn Fire Insurance Company maps

Polk's City Directories, Cape Girardeau, 1906 - 2004.

Tax forms



CG-AS-010-032

REFERENCE NUMBER			TORIC NAME ey-Greer Mercantile	Company				
B. COUNTY		с. отн	ER NAME (S)					
031 Cape Gi	rardeau	SEMO	Video					
D. ADDRESS				E. CITY		F. VICINITY	G. RESTRICTED	H. ACREAGE
503 Broadway				Cape (	Girardeau			
I. SECTION	J. TOWNSHIP	K. RANGE	L. SPANISH LAND G	RANT	M. QUARTER SECTI	IONS N	. OWNERSHIP	
5	30	14					PRIVATE   LOCAL	STATE   FEDERAL
O. AGENCY(S)								
1.					2.			
P. UTM ZONE	EASTING	N	ORTHING	US	GS QUADRANGLE	Q. ARE	A(S) OF SIGNIFICANCE/CON	ITEXT(S)
1.	1 1 1 1 1	,	1 1 1 1 1			1. 05	0 Commerce	
2.	1 1 1 1 1	,	1 1 1 1 1			2. <b>28</b>	0 Social History	
3.	1 1 1 1 1		1 1 1 1 1			3.		
4.	1 1 1 1 1		1 1 1 1 1			4.		
R. SIGNIFICANT PERSON(S)	)			r. Significan	CE			
1.			-	Two story co	ommercial brick bu	uilding. Entrance	is a wooden door loca	ted on the right
2.				side of the building. Two large display windows are left of the door. Two pairs of double hung sash windows on the second floor. Wide belt course. Metal business				
3.				sign on left :	side of the façade.	Gabled roof. H	at façade projects abov	e rootline.
S. SIGNIFICANT EVENT DAT	TE(S)							
1.								
2.				See Con	tinuation Sheet			

2. A. ARCHITECT/BUILDER/DESIGNER/	NGINEER							
1.		2.				3.		
2.b. ARCHITECTURAL STYLE				2.C.	VERNACULAR TYPE			
80 Other				64 Si	ngle entry with dis	splay windows		
2.D. CONSTRUCTION DATE 2 (CIRCA)	.E. ALTERATION DATE							
	. с. 1917	2. c. 192	21	3.		4.	5.	
2.F. RECONSTRUCTION DATE (CIRCA)	.G. DATE MOVED	2.H. DESTRUCTION DA	TE	2.I.	OWNER'S NAME & AD	DDRESS (IF DIFFERENT)		
(CIRCA)				Cot	ner, Robert A. Tru	ust Cape Girardeau, MO		
2.J. HISTORIC FUNCTION								
1. 02 COMMERCE/TRADE	2. 01 [	OOMESTIC	3.			4.		5.
2.K. HISTORIC SUBFUNCTION			<del></del>					
1. 02B Professional	2. 02E Specia	alty Store 3.			4.		5.	
2.L. NO. OF ANCILLARY STRUCTURES	2.M. RESOURCE	E TYPE			2.N. STORIES			
0	BUILDING	SITE STRUCT	TURE OBJEC	टा	1. 2	2.		3.
2.0. STRUCTURAL SYSTEMS	2.P. EXTERI	OR WALL MATERIALS		2.0	Q. OTHER MATERIALS	5		
1. CB Concrete block	1. 30 Brick			1.		3.		
2. LB Load bearing brick	2.			2.		4.		
2.R. ROOF SHAPES	2.S. ROOF MA	TERIALS		2.1	T. ROOF FEATURES			
1. GB Gable	1. 50 Meta	ıl		1.		4.		
2.	2			Ι,		2.U. FOUNDATION MATERI	ALS	
۷.	2.			2.		1. 65 Concrete		
3.	3.			3.		2.		
2.V. PORCHES	2		3			2.W. PLAN		
1. 2.X. FURTHER DESCRIPTION	2.		3. 2.Y. DESCRIP	TION	OF ENVIRONMENT AN	LS L-shape D OUTBUILDINGS		
2.Z. SOURCES OF INFORMATION	PREPARED BY				ORGANIZATION			DATE
Tax forms; city directory; sandbo	rn   Ellen Ryan &	Emilie Eggemeyer			Southeast Misso	uri State University		April 12, 2006



# CG-AS-010-033 MISSOURI HISTORIC PROPERTY INVENTORY FORM

REFERENCE NUMBER			HISTORIC NAME Iton's Drug Store					
B. COUNTY		C. 0	OTHER NAME (S)					
031 Cape Girard	deau	Сар	e Video					
D. ADDRESS				E. CITY		F. VICINITY	G. RESTRICTED	H. ACREAGE
510-512 Broadway				Cape (	Girardeau			
I. SECTION	J. TOWNSHIP	K. RANGE	E L. SPANISH LAND	GRANT	M. QUARTER SECTION	ONS	N. OWNERSHIP	
5	14	30					⊠ PRIVATE □ LOCAL □ . □ MIXED	STATE   FEDERAL
O. AGENCY(S)								
1.					2.			
P. UTM ZONE	EASTING		NORTHING	US	GS QUADRANGLE	Q. ARI	EA(S) OF SIGNIFICANCE/CON	TEXT(S)
1.	1 1 1 1 1		11111			1. 0!	50 Commerce	
2.	1 1 1 1 1		1 1 1 1 1			2. 2	80 Social History	
3.	1 1 1 1 1		1 1 1 1 1			3. 0	30 Architecture	
4.	1 1 1 1 1		1 1 1 1 1			4.		
R. SIGNIFICANT PERSON(S)		<b>_</b>		T. SIGNIFICAN	ICE			
1. Tarlton, David, dentist				Two story b	rick commercial an	d residential b	uilding. Pitched green ti	le roof with wide
2. Tarlton, Dr. George, ph	nysician			sides retain	the original brick.	First floor has	white glazed ceramic brid four entrances, three re	cessed in the
3.		above. Four	large display wind	lows on the fro	doors have covered tra ont of the building. Centions	al open balcony		
S. SIGNIFICANT EVENT DATE(S)		with white wooden railing on second floor flanked on either side by sets of three double hung windows, with the central ones being six over six and the outer ones being four over four.						
2.		<u></u>		See Con	tinuation Sheet			
۲.				EN DEC CON	andadon sneet			

510.512 Broadway

2. A. ARCHITECT/BUILDER/DESIGNED	R/ENGINEER	5				
1.		2.			3.	
2.b. ARCHITECTURAL STYLE				2.C. VERNACULAR TYPE		
90 Mixed			6	57 Multiple entry with	display windows	_
2.D. CONSTRUCTION DATE (CIRCA)	2.E. ALTERATION DATE					
c.1904	1.	2.		3.	4.	5.
2.F. RECONSTRUCTION DATE (CIRCA)	2.G. DATE MOVED	2.H. DESTRUCTION DAT	E	2.I. OWNER'S NAME & AD	DDRESS (IF DIFFERENT)	
(canoly				Fowler, Ronald & Par	nela, Cape Girardeau,	MO
2.J. HISTORIC FUNCTION						
1. 02 COMMERCE/TRADE	2. 01 D	OMESTIC	3.		4.	5.
2.K. HISTORIC SUBFUNCTION						
1.	2.	3.		4.		5.
2.L. NO. OF ANCILLARY STRUCTURES	2.M. RESOURCE	ТҮРЕ		2.N. STORIES		
0	BUILDING	SITE STRUCT	URE OBJEC	T 1. 2	2.	3.
2.O. STRUCTURAL SYSTEMS	2.P. EXTERIO	OR WALL MATERIALS		2.Q. OTHER MATERIALS	S	
1. CB Concrete block	1. 30 Brick			1.	3.	
2. LB Load bearing brick	2.			2.	4.	
2.R. ROOF SHAPES	2.S. ROOF MA	TERIALS		2.T. ROOF FEATURES		
1. GB Gable	1. 30 Cerar	mic Tile		1.	4.	
2.	2.			2.	2.U. FOUNDATION MAT	ERIALS
<b>L</b> ,	2.			2.	1. 65 Concrete	<del></del>
3.	3.			3.	2.	
2.V. PORCHES 1. AW Awning	2. BA	Balcony	3.	Deeced 4 sts	2.W. PLAN RC Rectangle	<u> </u>
2.X. FURTHER DESCRIPTION				Rececessed - 1 story TION OF ENVIRONMENT AN	ID OUTBUILDINGS	
			detached rea	ar garage and detache	d rear dwelling	

510-512 Broadway

2.Z. SOURCES OF INFORMATION	PREPARED BY	ORGANIZATION	DATE
Tax forms;city directory; sanborn	Ellen Ryan & Emilie Eggemeyer	Southeast Missouri State University	April 4, 2006

Tax forms; city directory;	sanborn	Ellen Ryan & Emilie Eggemeye	er	Southeast Missouri State University		April 4, 2006
MISSOURI HISTOR	C BUILD	DING INVENTORY FORM	1 - CONTINUATION	N SHEET	PAGE NO.	
REFERENCE NUMBER	A. HISTO	ORIC NAME	B. COUNTY	C. ADDRESS		
			031 Cape Girardeau			
Recessed pairs of win below balcony.	idows on	the balcony are double hur	ng sash, six over six	. Two recessed entrances to balco	ony. Busine	ess sign hangs
						!



CG-AS-010-034

REFERENCE NUMB	ER	A. HIST Dwellin	ORIC NAME g			Mark			
B. COUNTY  031	Cape Girardeau	C. OTHE	R NAME (S)				***************************************		· · · · · · · · · · · · · · · · · · ·
D. ADDRESS				E. CITY		F. VICINITY	′ [6	G. RESTRICTED	H. ACREAGE
514-516 Broad	way			Cape (	Girardeau				
I. SECTION	J. TOWNSHIP	K. RANGE	L. SPANISH LAND GRAF	VT	M. QUARTER SECT	TIONS	N. OWN	ERSHIP VATE   LOCAL   S	TATE   FEDERAL
							MIX		TATE TEDERAL
O. AGENCY(S)  1.					2.				
P. UTM ZONE	EASTING	NC	PRTHING	US	GS QUADRANGLE	Q. A	REA(S) OF	SIGNIFICANCE/CONT	TEXT(S)
1.	1 1 1 1 1		1 1 1 1 1			1. (	050 Com	nmerce	
2.	1 1 1 1 1		1 1 1 1 1			2.	280 Soci	ial History	
3.	1 1 1 1 1		1 1 1 1 1			3.			
4.	1 1 1 1	/	1111			4.			
R. SIGNIFICANT P	PERSON(S)		T. S	IGNIFICAN	CE				
1.								Pitched roof with	
2.			one	is wood.	The central woo	oden door is fl	anked by	ances, two of which which which columns. A wo pairs of double	II three have
3.			win	dows tha	t are two over tw	o and two sm	aller win	dows that are two Balcony on rear s	o over two
S. SIGNIFICANT E	EVENT DATE(S)			, <b>,</b>					
2.				See Cont	inuation Sheet		<del></del>		

514.5160 Broadway

2. A. AKCHITECT/BUILDER/DESIGNER	/ENGINEER			-			
1.		2.		3	3.		
2.b. ARCHITECTURAL STYLE			2.C.	VERNACULAR TYPE			
80 Other			59 re	s multfam. w/un	determnd vernacular affinity	/	1
2.D. CONSTRUCTION DATE (CIRCA)	2.E. ALTERATION DATE						
c.1884	1. c.1920	2.	3.		4.	5.	ļ
2.F. RECONSTRUCTION DATE (CIRCA)	2.G. DATE MOVED	2.H. DESTRUCTION DAT	TE 2.I.	OWNER'S NAME & AD	DRESS (IF DIFFERENT)		
(CIRCA)			Wa	rd, Frank & Jacque	eline, Cape Girardeau, MO		
2.J. HISTORIC FUNCTION			-				
1. 01 DOMESTIC	2. 02 (	COMMERCE/TRADE	3.		4.		5.
2.K. HISTORIC SUBFUNCTION							
1.	2.			4.		5.	
2.L. NO. OF ANCILLARY STRUCTURES	2.M. RESOURCE	E TYPE		2.N. STORIES			
0	■ BUILDING	SITE STRUCT	URE OBJECT	1. 2	2.		3.
2.O. STRUCTURAL SYSTEMS	2.P. EXTERI	OR WALL MATERIALS	2.0	Q. OTHER MATERIALS	3		
1. CB Concrete block	1. 30 Brick		1.		3.		
2. LB Load bearing brick	2.		2.		4.		:
2.R. ROOF SHAPES	2.S. ROOF MA	ATERIALS	2.	T. ROOF FEATURES			
1. GB Gable	1. 63 ASph	nalt	1.		4.		
2.	2				2.U. FOUNDATION MATERIALS		
Z.	2.		2.		1. 65 Concrete		
3.	3.		3.		2.		
2.V. PORCHES 1.			2		2.W. PLAN RC Rectangle		
2.X. FURTHER DESCRIPTION	2.		3. 2.Y. DESCRIPTION	OF ENVIRONMENT ANI	<u> </u>		
2.Z. SOURCES OF INFORMATION	PREPARED BY	-		ORGANIZATION			DATE
Tax forms;city directory; sanbor	rn Ellen Ryan &	Emilie Eggemeyer		Southeast Missou	uri State University		April 4, 2006





REFERENCE NUMBER	HISTORIC NAME Jeger Hardware									
B. COUNTY		C. 0	OTHER NAME (S)							
031 Cape Girard	leau	Bot	b's Shoe Service							
D. ADDRESS					E. CITY		F. VICINIT	Y	G. RESTRICTED	H. ACREAGE
515 Broadway -5/7 7	3,001 may				Cape G	irardeau				
I. SECTION	J. TOWNSHIP	K. RANG	E L. SPANISH LAND	GRANT		M. QUARTER SECTION	ONS	N. O	WNERSHIP	
5	30	14							RIVATE LOCAL S	TATE   FEDERAL
O. AGENCY(S)										
1.						2.				
P. UTM ZONE	EASTING		NORTHING	***************************************	US	GS QUADRANGLE	Q. /	AREA(S)	OF SIGNIFICANCE/CONT	EXT(S)
1.	1 1 1 1 1		11111				1.	050 Ca	ommerce	
2.	1 1 1 1 1		11111				2.	280 Sc	ocial History	
3.	1 1 1 1 1		1 1 1 1 1				3.			
4.	1 1 1 1 1		1 1 1 1 1				4.			
R. SIGNIFICANT PERSON(S)				T. SIG	NIFICAN	Œ				
1. Krueger, Louis									es on front façade, cance on the east sid	
2.				apartr	ments a	bove. Four single	paned doub	le hung	g sash windows with acade. Metal busines	stone bases
3.					second	floor. Eastern side	of building	facing	parking lot has thirte pane windows. Seco	en windows
S. SIGNIFICANT EVENT DATE(S)						hung sash windov			parie militario. Seco	ing noor nas
1.										
2.				□ Se	e Cont	inuation Sheet				

515-519 Burning

2. A. ARCHITECT/BUILDER/DESIGNER/I	ENGINEER						
1.		2.			3.		
2.b. ARCHITECTURAL STYLE			2.C.	VERNACULAR TYPE			
62 Commerical			67 M	ultiple entry with	display windows		
2.D. CONSTRUCTION DATE (CIRCA)	2.E. ALTERATION DAT	E					
	1. c. 1950	2.	3.		4.	5.	
2.F. RECONSTRUCTION DATE (CIRCA)	2.G. DATE MOVED	2.H. DESTRUCTION DAT	TE 2.I.	OWNER'S NAME & A	DDRESS (IF DIFFERENT)		
(circa)			Size	emore, Beth A. &	Timothy W., Cape Girard	deau, MO	
2.J. HISTORIC FUNCTION							
1. 02 COMMERCE/TRADE	2. 01	DOMESTIC	3.		4.		5.
2.K. HISTORIC SUBFUNCTION							
1. 02E Specialty Store	2.	3.		4.		5.	
2.L. NO. OF ANCILLARY STRUCTURES	2.M. RESOURC	CE TYPE		2.N. STORIES			
0	BUILDING	SITE STRUCT	URE OBJECT	1. 2	2.		3.
2.O. STRUCTURAL SYSTEMS	2.P. EXTER	IOR WALL MATERIALS	2.0	Q. OTHER MATERIAL	S		
1. CB Concrete block	1. 30 Brick		1.		3.		
2. LB Load bearing brick	2.		2.		4.		
2.R. ROOF SHAPES	2.S. ROOF M	ATERIALS	2.	T. ROOF FEATURES			
1. OT Other	1. 63 Asp	halt	1.		4.		
2.	2. 99 Oth	nor	2.		2.U. FOUNDATION MATER	IALS	
۷.	2. 99 00	ICI	2.		1. 65 Concrete	· · · · · · · · · · · · · · · · · · ·	
3.	3.		3.		2.		
2.V. PORCHES	_		_		2.W. PLAN		
1. 2.X. FURTHER DESCRIPTION	2.		3. 2.Y. DESCRIPTION	OF ENVIRONMENT AN	RC Rectangle		
2.Z. SOURCES OF INFORMATION	PREPARED BY			ORGANIZATION			DATE
Tax forms; city directory; sanbor	n Ellen Ryan &	Emilie Eggemeyer		Southeast Misso	ouri State University		April 4, 2006





CG-A5-010-036

## MISSOURI HISTORIC PROPERTY INVENTORY FORM

REFERENCE NU	MBER		TORIC NAME ann-Bartels Mercanti	le Compan	y				
B. COUNTY		C. OTH	ER NAME (S)						
031	Cape Girardeau	Cathy's	Wig Shop; Antique	Shop					
D. ADDRESS				E. CITY		F. VICINIT	Y	G. RESTRICTED	H. ACREAGE
519-521-523	Broadway			Cape (	Sirardeau				
I. SECTION	J. TOWNSHIP	K. RANGE	L. SPANISH LAND GR	RANT	M. QUARTER SEC	TIONS	N. OV	VNERSHIP	
5	30	14						RIVATE LOCAL S	STATE   FEDERAL
O. AGENCY(S)									
1.					2.				
P. UTM ZONE	EASTING	NO	ORTHING	US	GS QUADRANGLE	Q.	AREA(S)	OF SIGNIFICANCE/CON	TEXT(S)
1.			1 1 1 1 1			1.	050 Cd	ommerce	
2.	1 1 1 1		1 1 1 1 1			2.	280 Sc	ocial History	
3.	1 1 1 1 1		1 1 1 1 1			3.			
4.	1 1 1 1	,	/ / / / /			4.			
R. SIGNIFICAN	T PERSON(S)		T.	SIGNIFICAN	Œ				
1. Bergman	n, W. F.							g. Three recessed e	
2.								Stucco covers the cs with decorative ho	
			a	nd stone le	ntils. Decorative	cornice line w	ith den	tils and brackets. De	
3.			b	rickwork in	entablature. Fla	t roofline with	one ch	imney.	
S. SIGNIFICAN	T EVENT DATE(S)								
1.									
2.				] See Con	inuation Sheet			<del></del>	

MO 780-1257 (5-92) MISSOURI DEPARTMENT OF NATURAL RESOURCES HISTORIC PRESERVATION DEPARTMENT

P.O. BOX 176 JEFFERSON CITY, MO 65102 519-621-523 Broadway

2. A. ARCHITECT/BUILDER/DESIGNER/	ENGINEER							
1.		2.			3	3.		
2.b. ARCHITECTURAL STYLE				2.C. \	VERNACULAR TYPE			
50 Late 19 <sup>th</sup> and early 20 <sup>th</sup> (	century revivals			67 Mı	ultiple entry with o	display windows		
	2.E. ALTERATION DATE							
(CIRCA) 1900	1. c.1902	2. 1983		3.		4.	5.	
	2.G. DATE MOVED	2.H. DESTRUCTION DAT	E	2.I.	OWNER'S NAME & AD	DDRESS (IF DIFFERENT)		
(CIRCA)				Jone	es, John C. Trust,	Jackson, MO		
2.J. HISTORIC FUNCTION								
1. 02 COMMERCE/TRADE	2. 01 [	DOMESTIC	3.			4.		5.
2.K. HISTORIC SUBFUNCTION								
02E Specialty Store	2.	3.			4.		5.	
2.L. NO. OF ANCILLARY STRUCTURES	2.M. RESOURC	E TYPE			2.N. STORIES			
0	BUILDING	SITE STRUCTU	JRE OBJEC	ज	1 2	2.		3.
2.O. STRUCTURAL SYSTEMS	2.P. EXTERI	OR WALL MATERIALS		2.0	OTHER MATERIALS			J.
1. CB Concrete block	1. 30 Brick			1.		3.		
2. LB Load bearing brick	2.			2.		4.		
2.R. ROOF SHAPES	2.S. ROOF MA	ATERIALS		2.1	. ROOF FEATURES			
1. FT Flat	1. 63 Asph	nalt		1.		4.		
2 CD Chad				Τ,		2.U. FOUNDATION MATER	LIALS	
2. SD Shed	2.			2.		1. 65 Concrete		
3.	3.			3.		2.		
2.V. PORCHES						2.W. PLAN		
1.     2.X. FURTHER DESCRIPTION	2.		3.	TTON (	OF ENVIRONMENT AN	RC Rectangle		
Rear porch added 1983			LII. DESCRIP		O. LIVERONILLY AN	2 33 1201221103		
2.Z. SOURCES OF INFORMATION	PREPARED BY				ORGANIZATION			DATE
Tax forms; city directory; sanbor	n Ellen Ryan &	Emilie Eggemeyer			Southeast Misso	uri State University		April 4, 2006



## CG-AS-0/0-037 MISSOURI HISTORIC PROPERTY INVENTORY FORM

REFERENCE NUMBER		A. H	HISTORIC NAME						
B. COUNTY  031 Cape Girard	leau		OTHER NAME (S)  fumes on Broadway						
D. ADDRESS			<del></del>	E. CIT	·	F. VICINITY	G. RESTRICTED	H. ACREAGE	
520 Broadway				Cape	Girardeau				
I. SECTION	J. TOWNSHIP	K. RANGE	E L. SPANISH LAND	GRANT	M. QUARTER SECTION	ONS	N. OWNERSHIP	<u> </u>	
5	30	14					PRIVATE ☐ LOCAL [☐ MIXED	STATE   FEDERAL	
O. AGENCY(S)									
1.	17 ( 7)				2.				
P. UTM ZONE	EASTING		NORTHING	U	SGS QUADRANGLE	Q. Al	REA(S) OF SIGNIFICANCE/C	ONTEXT(S)	
1.	1 1 1 1 1		1 1 1 1 1			1. (	050 Commerce		
2.	1 1 1 1 1		1 1 1 1 1			2. 2	280 Social History		
3.	1 1 1 1 1	ļ				3.			
4.	1 1 1 1 1		1 1 1 1 1			4.			
R. SIGNIFICANT PERSON(S)				T. SIGNIFICA	NCE				
<ol> <li>Walther, Bernard A.</li> <li>Walther, Gustav C.</li> </ol>				first floor. A entry is loca	wning with wooder ated on western fag	n shingle roof cade. Display	building. Façade has ve over recessed central windows flank central lluminum awnings. Eas	front entry. Another entry. Second floor	
3.		has a large	wooden door with	transom light	s and triple double hur	ng sash windows on			
S. SIGNIFICANT EVENT DATE(S)  1.				the first floor. On the second floor of the east side has four double hung sash windows with aluminum awnings. The upper floor of the west side has four double hung sash windows, two with aluminum awnings. Rear of building has an attached two story wood porch that is half enclosed.					
2.				See Cor	ntinuation Sheet	-			

520 Broadway

2. A. ARCHITECT/BUILDER/DESIGNER	R/ENGINEER							
1.		2.			3	3.		
2.b. ARCHITECTURAL STYLE			2.	.C. V	ERNACULAR TYPE			
			67	7 Mu	ltiple Entry with d	lisplay windows		
2.D. CONSTRUCTION DATE (CIRCA)	2.E. ALTERATION DATE							
1884	1. 1920	2.	3.	•		4.	5.	
2.F. RECONSTRUCTION DATE (CIRCA)	2.G. DATE MOVED	2.H. DESTRUCTION DAT	ΓE 2	2.I. C	OWNER'S NAME & ADI	DRESS (IF DIFFERENT)		
(Circa)				Dirnl	berger, Cathy, St.	Charles, MO		
2.J. HISTORIC FUNCTION								
1. 02 COMMERCE/TRADE	2.		3.			4.		5.
2.K. HISTORIC SUBFUNCTION								
1.	2. 02E Speci	· · · · · · · · · · · · · · · · · · ·			4.		5.	
2.L. NO. OF ANCILLARY STRUCTURES	2.M. RESOURC	E TYPE		2	2.N. STORIES			
0	BUILDING	SITE STRUCT	TURE OBJECT		1. 2	2.		3.
2.O. STRUCTURAL SYSTEMS	2.P. EXTER	IOR WALL MATERIALS		2.Q	. OTHER MATERIALS			
1. CB Concrete block	1. 30 Brick			1.		3.		
2. LB Load bearing brick	2.			2.	,	4.		
2.R. ROOF SHAPES	2.S. ROOF M	ATERIALS		2.T.	. ROOF FEATURES			
1. FT Flat	1. OT Oth	er		1.		4.		
2. SD Shed	2			2.		2.U. FOUNDATION MATERIALS		
2. 3D Sileu	2.			<u></u>		1. 65 Concrete		
3.	3.			3.		2.		
2.V. PORCHES 1. AW Awning	2. R	1 Rececessed - 1 stor	ry 3.	•		2.W. PLAN RC Rectangle		
2.X. FURTHER DESCRIPTION			2.Y. DESCRIPTION		of Environment and and carport	D OUTBUILDINGS		
2.Z. SOURCES OF INFORMATION	PREPARED BY				ORGANIZATION			DATE
tax forms; city directory; sanbo	orn Ellen Ryan &	Emilie Eggemeyer			Southeast Misso	uri State University		April 4, 2006

# 525 Broadway MISSOURI HISTORIC BUILDING INVENTORY FORM - CONTINUATION SHEET

PAGE NO.

REFERENCE NUMBER	A. HISTORIC NAME	B. COUNTY	C. ADDRESS
		031 Cape Girardeau	520 Broadway
		OST cape circinated	320 bloadway

Two story commercial building. Recessed entrance with six glass display windows covering the first floor with tile beneath them. Twelve boarded up windows on the second floor with stone lentils underneath. False façade roofline with moulding. Six vents below cornice line. Belt course below vents. Metal business sign projecting from second story.

Sources of Infornmation:

Walther Collection, Box 1055, Folder 7, Special Collections and Archives, Kent Library, Southeast Missouri State University.

KGMO Radio, Business Histories, Walther Collection, Box 1055 Folder 1, Special Collections and Archives, Kent Library, Southeast Missouri State University.

Interview with Paul Dirnberger, property owner.

Sanborn Fire Insurance Company maps

Polk's City Directories, Cape Girardeau, 1906 - 2004.

Tax forms



(G-A5-010-038

REFERENCE NUMBER			TORIC NAME S Home Made Cand	ies					
B. COUNTY		C. OTH	IER NAME (S)		1.5.4.5.4				
031 Cape Girard	leau	Miller	Beauty and Barber						
D. ADDRESS				E. C	IΤΥ	F. VICINITY	G. F	ESTRICTED	H. ACREAGE
525 Broadway				Cap	e Girardeau				
I. SECTION	J. TOWNSHIP	K. RANGE	L. SPANISH LAND	GRANT	M. QUARTER SECT	TONS	N. OWNERS	HIP	
5	30	14						LOCAL S	TATE   FEDERAL
O. AGENCY(S)									
1.				_	2.				
P. UTM ZONE	EASTING	N	IORTHING		USGS QUADRANGLE	Q. A	REA(S) OF SI	GNIFICANCE/CONT	EXT(S)
1.	1 1 1 1 1		1 1 1 1 1			1. (	050 Comme	erce	
						1	JJO COMMIN		
2.						2.	280 Social I	History	
3.	1 1 1 1 1		1 1 1 1 1			3.	·		
4.	1 1 1 1 1		1 1 1 1 1			4.			
R. SIGNIFICANT PERSON(S)				T. SIGNIFI	CANCE				
1.					brick commercial be				
2.				windows bay. Flat	separated by a brick roof.	column. Glass	door with	transom above	e in the western
3.									
S. SIGNIFICANT EVENT DATE(S)	)								
1.									
2.				☐ See C	ontinuation Sheet				

525 Broadway

2. A. ARCHITECT/BUILDER/DESIGNER	/ENGINEER			-					
İ	,	_				_			
1.		2.				3.			
2.b. ARCHITECTURAL STYLE				2.C. VERNACULAR TYPE					
80 Other			6	64 Single entry with display windows					
2.D. CONSTRUCTION DATE	2.E. ALTERATION DATE								
(CIRCA) c. 1910	1.	2.		3.		4.	5.		
2.F. RECONSTRUCTION DATE	2.G. DATE MOVED	2.H. DESTRUCTION DAT	ΤĒ	2.I.	OWNER'S NAME & AD	DDRESS (IF DIFFERENT)			
(CIRCA)					en R. Miller 2570	St. Andrew Jackson, M	10		
2.J. HISTORIC FUNCTION									
1. 02 COMMERCE/TRADE	2.		3.			4.		5.	
2.K. HISTORIC SUBFUNCTION									
1.	2.	3.			4.		5.		
2.L. NO. OF ANCILLARY STRUCTURES	2.M. RESOURC	E TYPE			2.N. STORIES				
0	BUILDING	SITE STRUCT	URE OBJEC	т ]	1. 1	2.		3.	
2.O. STRUCTURAL SYSTEMS	2.P. EXTERI	OR WALL MATERIALS		2.0	OTHER MATERIALS				
1. CB Concrete block	1. 30 Brick			1.		3.			
2. LB Load bearing brick	2.			2.		4.			
2.R. ROOF SHAPES	2.S. ROOF MA	ATERIALS		2.T	. ROOF FEATURES				
1. FT Flat	1. 63 Asph	alt		1.		4.			
						2.U. FOUNDATION MATE	RIALS		
2.	2.			2.		1. 65 Concrete			
3.	3.			3.		2.			
2.V. PORCHES				<del>-1 ::.</del>		2.W. PLAN			
1. 2.X. FURTHER DESCRIPTION	2.		3.	TON	OF ENVIRONMENT AN	RC Rectangle			
2.A. FORTHER DESCRIPTION		:	Z.I. DESCRIPI	TON	DI LINVINOIMMENT AIN	D OO I BOILDINGS			
2.Z. SOURCES OF INFORMATION	PREPARED BY				ORGANIZATION			DATE	
Tax forms; city directory; sanbo	rn Ellen Ryan &				Southeast Missouri State University A				



## CG-AS-010-039

P125500K2 1125101	CLC I ICOI EICI I	2111121110	KI I OKH				<u> </u>	
REFERENCE NUMBER		A. HI	STORIC NAME					
İ								
B. COUNTY	· · · · · · · · · · · · · · · · · · ·	с. от	HER NAME (S)			<del></del>		***************************************
031 Cape Gira	ardonu							
I	ardead							
D. ADDRESS				E. CITY	•	F. VICINITY	G. RESTRICTED	H. ACREAGE
528 Broadway					Girardeau			
I. SECTION	J. TOWNSHIP	K. RANGE	L. SPANISH LAND	GRANT	M. QUARTER SECT	TONS N. (	OWNERSHIP	
5	30	14					PRIVATE   LOCAL	STATE   FEDERAL
O. AGENCY(S)								
1.					2.			
P. UTM ZONE	EASTING	T	NORTHING	U	SGS QUADRANGLE	Q. AREA(S	) OF SIGNIFICANCE/CON	TEXT(S)
	1 / / /	,	/ / / / /	,				
1.						1. 030 /	Architecture	
	1111	,	1 1 1 1 1	,				
2.					***	2. 280 9	Social History	
3.	1111	/	1 1 1 1 1	'		3.		
		,	/ / / / /			4.	,,	
4.	/ / / / /					4.		
R. SIGNIFICANT PERSON(S)				T. SIGNIFICA	NCE			
1.							k work with dentils i	
2.	· · · · · · · · · · · · · · · · · · ·						ngle paned double has wo double has	
							ows. The front door	
3.							the far left upper wire door. The building	
S. SIGNIFICANT EVENT DATE	E(S)			belt coarse,	lentils above the	second floor windo	ws and a concrete w	ater table. The
1.							two on the first floor I double hung sash. <i>I</i>	
					to the rear of the		double hully sasti.	- two story porch
2.				☐ See Con	tinuation Sheet			
<b>L</b> 2.					unuation sneet			
-								

528 Broadway

2. A. ARCHITECT/BUILDER/DESIGNER	R/ENGINEER								
1.		2.			3	J.			
2.b. ARCHITECTURAL STYLE			2.0	C. VERNA	CULAR TYPE				
50 OT Germanl vernacular			59	59 res, multi-fam w/undetermnd vernacular affinity					
2.D. CONSTRUCTION DATE (CIRCA)	2.E. ALTERATION DAT	E							
c.1884	1. c.1920	2.	3.			4.	5.		
2.F. RECONSTRUCTION DATE	2.G. DATE MOVED	2.H. DESTRUCTION DAT	ΓE 2.	.I. OWNE	R'S NAME & AD	DRESS (IF DIFFERENT)			
(CIRCA)			D	irnberge	er, Cathy, St.	Charles, MO			
2.J. HISTORIC FUNCTION									
1. 01 DOMESTIC	2. 02	COMMERCE/TRADE	3.			4.		5.	
2.K. HISTORIC SUBFUNCTION									
1.	2.	3.			4.		5.		
2.L. NO. OF ANCILLARY STRUCTURES	2.M. RESOUR	CE TYPE		2.N. S	STORIES				
0	⊠ BUILDING	SITE STRUCT	URE OBJECT	1.	2	2.		3.	
2.O. STRUCTURAL SYSTEMS	2.P. EXTE	RIOR WALL MATERIALS		2.Q. OTI	HER MATERIALS				
1. LB Load bearing brick	1. 30 Brick			1. 3.					
2. LB Load bearing brick	2.			2. 4.					
2.R. ROOF SHAPES	2.S. ROOF N	MATERIALS		2.T. ROC	OF FEATURES				
1. HP Hipped	1. 63 Asp	halt		1.		4.			
2. SD Shed	2.					2.U. FOUNDATION MATE  1.	ERIALS		
3.	3.			3.		2.			
2.V. PORCHES	•		3			2.W. PLAN RC Rectangle	· · · · · · · · · · · · · · · · · · ·		
2.X. FURTHER DESCRIPTION	2.		3. 2.Y. DESCRIPTIO storage outbuil						
2.Z. SOURCES OF INFORMATION	PREPARED BY		<b>.</b>	ORG	ANIZATION			DATE	
Tax forms; city directory; sanbo	orn Ellen Ryan 8	Ellen Ryan & Emilie Eggemeyer			Southeast Missouri State University			April 4, 2006	



CG-AS-00-040

## MISSOURI HISTORIC PROPERTY INVENTORY FORM

REFERENCE NUMBER			TORIC NAME in Williams Paint a	nd Wallp	aper				
B. COUNTY		с. отн	ER NAME (S)			· · · · · · · · · · · · · · · · · · ·			
031 Cape Girard	deau	Larron	Laboratory						
D. ADDRESS				E.	CITY	F. VICINITY	Y	G. RESTRICTED	H. ACREAGE
529 Broadway					ape Girardeau				
I. SECTION	J. TOWNSHIP	K. RANGE	L. SPANISH LAND	GRANT	M. QUARTER SECT	IONS	N. OV	WNERSHIP	
5	30	14						RIVATE LOCAL S	STATE   FEDERAL
O. AGENCY(S)									
1.					2.				
P. UTM ZONE	EASTING	N	ORTHING		USGS QUADRANGLE	Q. /	AREA(S)	OF SIGNIFICANCE/CONT	TEXT(S)
1.	/ / / / /		1 1 1 1 1			1.	050 Cd	ommerce	
2.	1 1 1 1 1		1 1 1 1 1			2.	280 Sc	ocial History	
3.	1 1 1 1 1		/ / / / /			3.			
4.	1 1 1 1 1		/ / / / /			4.			
R. SIGNIFICANT PERSON(S)				T. SIGNI	FICANCE				
1.					ry brick commercial be				
2.				painted	d entry with large disp brick above the alumi				
3.				tne beit	courses.Flat roofline.				
S. SIGNIFICANT EVENT DATE(S	)								
1.									
2.				☐ See	Continuation Sheet				

MO 780-1257 (5-92) MISSOURI DEPARTMENT OF NATURAL RESOURCES HISTORIC PRESERVATION DEPARTMENT

P.O. BOX 176 JEFFERSON CITY, MO 65102 529 Broadway

2. A. ARCHITECT/BUILDER/DESIGNER	/ENGINEER								
1.		2.				3.			
2.b. ARCHITECTURAL STYLE				2.C. VERNACULAR TYPE					
80 Other			6	64 Single entry with display windows					
2.D. CONSTRUCTION DATE	2.E. ALTERATION DATE								
(CIRCA) c. 1910	1. c. 1945	2.	:	3.		4.	5.		
2.F. RECONSTRUCTION DATE (CIRCA)	2.G. DATE MOVED	2.H. DESTRUCTION DAT	E	2.I.	OWNER'S NAME & AD	DDRESS (IF DIFFERENT)			
(circ-)				Heis	se Family Trust 14	451 Madison, Frederic	ktown,MO		
2.J. HISTORIC FUNCTION									
1. 02 COMMERCE/TRADE	2.		3.			4.		5.	
2.K. HISTORIC SUBFUNCTION									
1.	2.	3.			4.		5.		
2.L. NO. OF ANCILLARY STRUCTURES	2.M. RESOURC	E TYPE			2.N. STORIES				
0	☑ BUILDING	SITE STRUCT	URE OBJECT		1. 1	2.		3.	
2.0. STRUCTURAL SYSTEMS	2.P. EXTERI	OR WALL MATERIALS		2.0	OTHER MATERIAL	S			
1. CB Concrete block	1. 30 Brick			1.		3.			
2. LB Load bearing brick	2.			2.		4.			
2.R. ROOF SHAPES	2.S. ROOF MA	ATERIALS		2.T	. ROOF FEATURES				
1. FT Flat	1. 63 Asph	nalt		1.		4.			
						2.U. FOUNDATION MAT	TERIALS		
2.	2.			2.		1. 65 Concrete			
3.	3.			3.		2.			
2.V. PORCHES				1		2.W. PLAN			
1. 2.X. FURTHER DESCRIPTION	2.	<del></del>	3.	7001	DE ENVIRONMENT AN	RC Rectangle	<u> </u>		
2.A. FURTHER DESCRIPTION			Z.T. DESCRIPT	TON C	OF ENVIRONMENT AN	IN OO I BOTENTING2			
2.Z. SOURCES OF INFORMATION	PREPARED BY				ORGANIZATION			DATE	
Tax forms; city directory; sanbo	rn Ellen Ryan &	Emille Eggemeyer			Southeast Misso	ouri State University	!	April 4, 2006	



## MISSOURI HISTORIC PROPERTY INVENTORY FORM

REFERENCE NUMBER		A. H	ISTORIC NAME					
B. COUNTY		c. o	THER NAME (S)					
031 Cape Girard	leau							
D. ADDRESS				E. (	CITY	F. VICINITY	G. RESTRICTED	H. ACREAGE
530 Broadway					pe Girardeau			
I. SECTION	J. TOWNSHIP	K. RANGE	L. SPANISH LAND	GRANT	M. QUARTER SECT	IONS	N. OWNERSHIP	
5	30	14					PRIVATE □ LOCAL □     MIXED	STATE   FEDERAL
O. AGENCY(S)								
1.					2.			
P. UTM ZONE	EASTING		NORTHING		USGS QUADRANGLE	Q. Af	REA(S) OF SIGNIFICANCE/CON	ITEXT(S)
1.	1 1 1 1 1		1 1 1 1 1			1. 0	050 Commerce	
2.	1 1 1 1 1		1 1 1 1 1	· · · · · · · · · · · · · · · · · · ·		2. 2	280 Social History	
3.	1 1 1 1 1		1 1 1 1 1			3.		
4.	1 1 1 1 1		1 1 1 1 1			4.		
R. SIGNIFICANT PERSON(S)				T. SIGNIF	ICANCE			
1.							er on façade. Three doub	
2.				windows chimneys		r entrance acc	essed from porch. Flat ro	oof with two rear
3.								
S. SIGNIFICANT EVENT DATE(S)								
1.								<del></del>
2.				☐ See (	Continuation Sheet			

MO 780-1257 (5-92) MISSOURI DEPARTMENT OF NATURAL RESOURCES HISTORIC PRESERVATION DEPARTMENT

P.O. BOX 176 JEFFERSON CITY, MO 65102

530 Broadway 2. A. ARCHITECT/BUILDER/DESIGNER/ENGINEER 1. 3. 2. 2.b. ARCHITECTURAL STYLE 2.C. VERNACULAR TYPE 80 Other 49 Res. Single familyw/undetermined vernacular affinity 2.D. CONSTRUCTION DATE 2.E. ALTERATION DATE (CIRCA) c. 1908 1. c. 1923 2. 3. 5. 2.F. RECONSTRUCTION DATE 2.G. DATE MOVED 2.H. DESTRUCTION DATE 2.I. OWNER'S NAME & ADDRESS (IF DIFFERENT) (CIRCA) 2.J. HISTORIC FUNCTION 1. 02 COMMERCE/TRADE 2. 06 RELIGION 5. 3. 4. 2.K. HISTORIC SUBFUNCTION 02D Financial Institution 2. 06A Religious facility 3. 02E Specialty Store 07C Mortuary 2.L. NO. OF ANCILLARY STRUCTURES 2.M. RESOURCE TYPE 2.N. STORIES 2.O. STRUCTURAL SYSTEMS 2.P. EXTERIOR WALL MATERIALS 2.O. OTHER MATERIALS CB Concrete block 1. 61 Stucco 2. LB Load bearing brick 2. 30 Brick 2. 2.R. ROOF SHAPES 2.S. ROOF MATERIALS 2.T. ROOF FEATURES 1. FT Flat 1. 63 Asphalt 1. 2.U. FOUNDATION MATERIALS 2. 2. 2. 1. 65 Concrete 2. 3. 3. 3. 2.V. PORCHES 2.W. PLAN 1. RS Rear Stair RC Rectangle 2.X. FURTHER DESCRIPTION 2.Y. DESCRIPTION OF ENVIRONMENT AND OUTBUILDINGS 2.Z. SOURCES OF INFORMATION PREPARED BY ORGANIZATION DATE tax form; city directory; sanborn Ellen Ryan & Emilie Eggemeyer Southeast Missouri State University April 12, 2006



CG-AS-010-042

REFERENCE NUMBER		Brinkop	A. HISTORIC NAME Brinkopf Funeral Home								
B. COUNTY		C. OTHE	R NAME (S)								
031 Cape Girard	leau	Annie L	aurie's Antique Sh	юр							
D. ADDRESS				E.	. CITY		F. VICINITY	r	G. RESTRICTED	H. ACREAGE	
536 Broadway				(		rardeau					
I. SECTION	J. TOWNSHIP	K. RANGE	L. SPANISH LAND	GRANT		M. QUARTER SECTION	ONS	N. OV	VNERSHIP		
5	30	14							RIVATE   LOCAL   S	STATE   FEDERAL	
O. AGENCY(S)  1.						2.					
P. UTM ZONE	EASTING	NO	RTHING		USG	S QUADRANGLE	Q. A	AREA(S)	OF SIGNIFICANCE/CONT	TEXT(S)	
1.	1 1 1 1 1		/ / / / /	····			1.	050 Cc	ommerce		
2.	1 1 1 1 1	,	/ / / / /				2.	280 Sc	ocial History		
3.	1 1 1 1 1		/ / / / /				3.	030 A	rchitecture		
4.	1 1 1 1 1	/	/ / / /				4.				
R. SIGNIFICANT PERSON(S)				T. SIGN	IFICANC	E					
1. Brinkopf, Albert									was originally a dwe		
2. Philipson, J.B.				into 53	6 Broa				5; in 1922 he moved o's. Since 1998 it ha		
3.				Stu	cco cov	vered two story b			as residential but hats ts under roof line ar		
S. SIGNIFICANT EVENT DATE(S)				chimne	ys. The	e front south faça	ide has five b	oays ac	cross, with four doul	ble hung sash	
1.						windows on each floor, eight over eight on the upper floor; and twelve over twelve o the lower floor with stained glass transom lights. Concrete steps lead to the main door which has side lights and a transom.					
2.				⊠ See	e Conti	nuation Sheet					

2 A ADCUSTECTIONS DED (DECICALED	(EALCTALEED							
2. A. ARCHITECT/BUILDER/DESIGNER/	ENGINEER							
1.		2.			:	3.		
2.b. ARCHITECTURAL STYLE			7	2.C. \	VERNACULAR TYPE			
30 Mid-nineteenth century								
2.D. CONSTRUCTION DATE (CIRCA)	2.E. ALTERATION DATE							
c. 1867	1. c. 1923	2. c. 19	970	3.		4.	5.	
2.F. RECONSTRUCTION DATE (CIRCA)	2.G. DATE MOVED	2.H. DESTRUCTION DA	ATE	2.I.	OWNER'S NAME & AC	DDRESS (IF DIFFERENT)		
(CRCA)				Rob	ertson, Steve & M	1ary, Cape Girardeau,	MO	
2.J. HISTORIC FUNCTION		**						***************************************
1. 01 DOMESTIC	2. 07 1	UNERARY	3. 18	UNK	NOWN	4.		5.
2.K. HISTORIC SUBFUNCTION								
1.	2.	3.			4.		5.	
2.L. NO. OF ANCILLARY STRUCTURES	2.M. RESOURC	E TYPE		П	2.N. STORIES			
0	■ BUILDING	SITE STRUC	CTURE OBJECT	г	1. 2	2.		3.
2.O. STRUCTURAL SYSTEMS	2.P. EXTER	OR WALL MATERIALS		2.0	OTHER MATERIALS			
1. LB Load bearing brick	1. 30 Brick			1.	61 stucco	3.		
2. UD Undetermined	2.			2.		4.		
2.R. ROOF SHAPES	2.S. ROOF M/	ATERIALS		2.1	. ROOF FEATURES			
1. HP Hipped	1. 63 Asph	nalt		1.		4.		
2.	2. 99 Shir	agle		2.		2.U. FOUNDATION MAT	ERIALS	
۷.	2. 99 3111			Ľ.		1.		
3.	3.			3.		2.		
2.V. PORCHES 1. PO Portico	2 A	W Awning	3. \$	T 6	`toon	2.W. PLAN IR Irregular		
2.X. FURTHER DESCRIPTION	2. A	44 VAIIIIA	2.Y. DESCRIPT	ION (	OF ENVIRONMENT AN	<u> </u>		
			carport in rea	er				
2.Z. SOURCES OF INFORMATION	PREPARED BY				ORGANIZATION			DATE
Tax forms; city directory; sanbor	n Ellen Ryan & Emilie Eggemeyer				Southeast Misso	uri State University		April 4, 2006

536 Brondway

#### MISSOURI HISTORIC BUILDING INVENTORY FORM - CONTINUATION SHEET

PAGE NO.

REFERENCE NUMBER	A. HISTORIC NAME	B. COUNTY	C. ADDRESS
		031 Cape Girardeau	

A wood awning supported by iron columns surround the main door. A small balcony with wrought iron railings is on the second floor and is accessed through French doors that are flanked by sidelights.

The west façade on the gabled end has three asymmetrical windows and an entrance. One of the windows is a twelve over twelve double hung sash window with a stained glass transom light; two of the windows are six over six double hung sash windows, of different lengths. The uppermost window has a small fan light above it. The side entrance has an awning, and there are concrete and brick steps with a wrought iron railing leading up to it. Additionally on the west side there are six double hung sash windows on the upper floor, and two double hung windows on the first floor. To the rear of the building there is a carport.

The addition to the east side of the house is a stucco covered concrete building with a concrete foundation and a flat roof. A west facing entrance with concrete steps lead to a small porch with wrought iron columns. Two south facing eight over eight double hung sash windows with aluminum awnings and wrought iron windowsills. A limestone retaining wall surrounds the west and south sides of the property.





#### MISSOURI HISTORIC PROPERTY INVENTORY FORM

REFERENCE NUMBER	STORIC NAME								
B. COUNTY		C. OT	THER NAME (S)						
031 Cape Girard	deau	Shive	elbine's Music Store						
D. ADDRESS				E. CIT	Y	F. VECINITY	G. RESTRUCTED	HL ACREAGE	
537 Broadway				Саре	Girardeau				
I. SECTION	J. TOWNSHEP	K. RANGE	IL. SPANESHI LAND	GRANIT	M. QUARTER SE	CTDONS NL	OWNERSHIP		
5	30	14				×	PRIVATE   LOCAL	STATE FEDERAL	
O. AGENCY(S)									
1.					2.				
P. UTM ZONE	EASTEING		NORTHING		ISGS QUADRANGLE	Q. AREA(	5)) OF SEGNEFECANCE/COM	NTEXT(S)	
1.	<i>                 </i>		#	/		1. 050	1. 050 Commerce		
2.	/ / / / / /		// // // // // // // // // // // // //	<i>y</i>		2. 280	Social History		
3.	/ / / / /	Andropology of the state of	// // // // //	/		3.			
4.		And the state of t				4.			
R. SIGNIFICANT PERSON(S)				T. SEGNEFIC	NCE				
<ol> <li>Wittmore, F.</li> <li>Shivelbine, William</li> </ol>				glass. One	entrance on east	al building. Art Deco tern side with transo oor. Six single paned	m light. Continuous	display windows	
						a belt course betwe			
3.						dentils. Metal rotation			
S. SIGNIFICANT EVENT DATE(S)		the first flo	or. Windows on t	acing Frederick Stree the second and third	floors have been bri	icked up. Mural			
1.		on portion of this side of building. Roofline is gabled on the front portion and stepped in the rear.							
2.				☐ See Co	ntinuation Sheet				

MO 780-1257 (5-92) MISSOURI DEPARTMENT OF NATURAL RESOURCES
HISTORIC PRESERVATION DEPARTMENT

P.O. BOX 176 JEFFERSON CITY, MO 65102

2. A. ARCHETECT/BUILDER/DESIGNE	R/ENGINEER						
1.		2.		:	3.		
2.b. ARCHETECTURAL STYLE			2.C.	VERNIACULAR TYPE			
62 Commercial			64 Si	ingle Entry with Di	splay Windows		
2.D. CONSTRUCTION DATE (CIRCA)	2.E. ALTERATION DATE						
c. 1884	1. c. 1920	2. c. 1940	3.		4.	5.	
2.F. RECONSTRUCTION DATE (CIRCA)	2.G. DATE MOVED	2.H. DESTRUCTION DATE	2.1.	OWNER'S NAME & AD	DORESS (IF DUFFERENT)		
2.3. HISTORIC FUNCTION							
1. 02 COMMERCE/TRADE	2.		3.		4.	5.	
2.K. HISTORIC SUBFUNCTION	· · · · · · · · · · · · · · · · · · ·						
1. 02F Department Store	2. 01B Multip			4.		5.	
2.L. NO. OF ANCILLARY STRUCTURE	5 2.ML RESOURC	E TYPE		2.NL STORMES			
0	<b>⊠</b> BUILDING	SITE STRUCTUR	RE OBJECT	1. 3	<b>2</b> .	3.	
2.Q. STRUCTURAL SYSTEMS	2.P. EXTERI	OR WALL MATERIALS	2.0	Q. OTHER MATERIALS	<b>S</b>		
1. CB Concrete block	1. 30 Brick		1.		3.		
2. LB Load bearing brick	2.		2.		4.		
2.R. ROOF SHAPES	2.S. ROOF MA	ATERIALS	2.	T. ROOF FEATURES			
1. GB Gable	1. 63 Asph	nalt	1.		4.		
2. OT Other	2.		2.		2.U. FOUNDATION MATERI	IALS	
					1. 65 Concrete		
3.	3.		3.		2.		
2.V. PORCHES					2.W. PLAN		
1.     2.X. FURTHER DESCRIPTION	2.		3. 2.Y. DESCRIPTION	OF ENVIRONMENT AN	RC Rectangle  D OUTBUREDINGS		
2.Z. SOURCES OF INFORMATION	PREPARED BY			ORGANIZATION		DATE	
tax form;city directory;sanborr	Ellen Ryan &	Emilie Eggemeyer		Southeast Missouri State University			



CG-AS-010-044

				-	****					
REFERENCE NUMBER			HISTORIC NAME tin Self Service							
B. COUNTY		C. C	OTHER NAME (S)							
031 Cape Girard	eau	Broa	adway Station							
D. ADDRESS				E. CITY		F. VICINITY	G. RESTRICTED	H. ACREAGE		
600 Broadway				Cape Girardeau						
I. SECTION	J. TOWNSHIP	K. RANGE	E L. SPANISH LAND	ND GRANT M. QUARTER SECTIONS N. OWNERSHIP						
5	30	14					RIVATE   LOCAL   S	TATE   FEDERAL		
O. AGENCY(S)										
1.					2.					
P. UTM ZONE	EASTING		NORTHING	US	GGS QUADRANGLE	Q. AREA(S	) OF SIGNIFICANCE/CONT	EXT(S)		
1.	1 1 1 1 1		1 1 1 1	/		1. 030 Architecture				
2.	1 1 1 1 1		1 1 1 1 1	<i>'</i>						
3.	1 1 1 1 1		1111	/						
4.	1 1 1 1 1		1 1 1 1 1			4.				
R. SIGNIFICANT PERSON(S)	····	<u>.</u>	<u> </u>	T. SIGNIFICAN	ICE	<u> </u>				
1.				600 Broadw	ay is a one story co	oncrete block struc	ture with a flat roof.	It has a center		
2.							de. One the left side			
<b>2.</b>							ing eave. On top of of the building is a c			
3.					there is a station sig					
S. SIGNIFICANT EVENT DATE(S)										
1.										
2.				☐ See Continuation Sheet						

2. A. ARCHITECT/BUILDER/DESIGNE	R/ENGINEER								
1.		2.			3.				
2.b. ARCHITECTURAL STYLE			2.0	. VERNAC	ULAR TYPE				
			69	Other ve	rnacular con	nmerical building			
2.D. CONSTRUCTION DATE	2.E. ALTERATION DATE								
(CIRCA) 1920	1. 1930	2.	3.			4.	5.		
2.F. RECONSTRUCTION DATE (CIRCA)	2.G. DATE MOVED	2.H. DESTRUCTION DATE	2.I. OWNER'S NAME & ADDRESS (IF DIFFERENT)						
(CINCA)			A	sif Majee	ed				
2.J. HISTORIC FUNCTION									
1. 02 COMMERCE/TRADE	2.		3.			4.		5.	
2.K. HISTORIC SUBFUNCTION	************								
1.	2.	3.			4.		5.		
2.L. NO. OF ANCILLARY STRUCTURES	2.M. RESOURCE	TYPE		2.N. ST	TORIES				
1	BUILDING	SITE STRUCTU	JRE OBJECT	1.	1	2.		3.	
2.O. STRUCTURAL SYSTEMS	2.P. EXTERIO	R WALL MATERIALS		2.Q. OTHE	ER MATERIALS				
1.	1. 65 Concret	e block		1.		3.			
2.	2.			2.		4.			
2.R. ROOF SHAPES	2.S. ROOF MAT	ERIALS		2.T. ROOF	FEATURES				
1. FT Flat	1. 50 Metal			1.		4.			
2.	2.			2		2.U. FOUNDATION MATE	ERIALS		
Z.	Z.			2.		1. 65 Concrete block	<u>k</u>		
3.	3.			3.		2.			
2.V. PORCHES						2.W. PLAN			
1. 2.X. FURTHER DESCRIPTION	2.	Γ	3. 2.Y. DESCRIPTION	N OF ENLY	DONMENT AND	RC Rectangle	• • • • • • • • • • • • • • • • • • • •		
2.A. FURTHER DESCRIPTION			Z.T. DESCRIPTIO	MI OF ENVI	INOMPLEMENT AND	OOLDUILUINGS			
2.Z. SOURCES OF INFORMATION	PREPARED BY			ORGANIZATION DA			DATE		
	James Quint and Tyler Nowell				Southeast Missouri State University April 18				





#### CG-AS-010-045 MISSOURI HISTORIC PROPERTY INVENTORY FORM REFERENCE NUMBER A. HISTORIC NAME B. COUNTY C. OTHER NAME (S) Cape Girardeau **Broadway Books and Roasting Company** 031 D. ADDRESS E. CITY F. VICINITY G. RESTRICTED H. ACREAGE 605 Broadway Cape Girardeau I. SECTION J. TOWNSHIP K. RANGE M. QUARTER SECTIONS N. OWNERSHIP L. SPANISH LAND GRANT □ PRIVATE □ LOCAL □ STATE □ FEDERAL 5 30 14 MIXED O. AGENCY(S) P. UTM ZONE EASTING NORTHING USGS QUADRANGLE Q. AREA(S) OF SIGNIFICANCE/CONTEXT(S) / / / / / 1 1 1 1 1 1. 1. 030 Architecture / / / / / / / / / 2. 3. 1 1 1 1 1 1 1 1 1 1 3. / / / / / / / / / / 4. R. SIGNIFICANT PERSON(S) T. SIGNIFICANCE 605 Broadway is a two and a half story Queen Anne brick house. The house has 1. been converted to commercial use. The house has a hipped roof with an asymetrical 2. gable on the right side. The main windows are single pane over single pane double hung windows with segmental arches over them. There are two smaller twleve over one pane double hung windows below the clipped gable. The roof has four chimneys with a shed dormer pojecting towards the street. There is a concrete porch with iron

☐ See Continuation Sheet

MO 780-1257 (5-92) MISSOURI DEPARTMENT OF NATURAL RESOURCES HISTORIC PRESERVATION DEPARTMENT

S. SIGNIFICANT EVENT DATE(S)

2.

P.O. BOX 176 JEFFERSON CITY, MO 65102

railings. The porch no longer has any Queen Anne detailings. The house rests on a stone foundation. The outbuilding is a cross gable single story brick structure.

2. A. ARCHITECT/BUILDER/DESIGNER/ENGINEER											
1.		2.			3.						
2.b. ARCHITECTURAL STYLE			2.C.	VERNACULAR TYPE							
45 Queen Anne											
	2.E. ALTERATION DATE										
(CIRCA) 1880	1. 1970	2.	3.		4.	5.					
2.F. RECONSTRUCTION DATE (CIRCA)	2.G. DATE MOVED	2.H. DESTRUCTION DA	TE 2.I.	OWNER'S NAME & AD	DDRESS (IF DIFFERENT)						
(CIRCA)			Jo A	Ann Bohnert and J	lanet Woods						
2.J. HISTORIC FUNCTION											
1. 01 DOMESTIC	2.		3.		4.		5.				
2.K. HISTORIC SUBFUNCTION											
1.	2.	3.		4.		5.					
2.L. NO. OF ANCILLARY STRUCTURES	2.M. RESOURCE	TYPE		2.N. STORIES							
1	■ BUILDING	SITE STRUCT		1. 2	2.		3.				
2.O. STRUCTURAL SYSTEMS	2.P. EXTERIO	OR WALL MATERIALS	2.0	Q. OTHER MATERIALS	5						
1.	1. 30 Brick		1.		3.						
2.	2.		2.		4.						
2.R. ROOF SHAPES	2.S. ROOF MA	TERIALS	2.1	T. ROOF FEATURES							
1. HP Hipped	1. 63 Asph	alt	1.	DR Dormer	4.						
2. GB Gable	2.		2.		2.U. FOUNDATION MATERIA	ALS					
2. GD Gable	<u> </u>		2.		1. 40 Stone						
3.	3.		3.		2.						
2.V. PORCHES					2.W. PLAN		-				
1. AW Awning	2. PA	Patio	3.	OF FANGROOM FAIT AND	IR Irregular						
2.X. FURTHER DESCRIPTION			Z.Y. DESCRIPTION	OF ENVIRONMENT AN	ID OOTBOTFDINGS						
2.Z. SOURCES OF INFORMATION	PREPARED BY		<u> </u>	ORGANIZATION			DATE				
	James Quint and Tyler Nowell			Southeast Missouri State University			April 18, 2006				



# C G ートラーの10 ー 046 MISSOURI HISTORIC PROPERTY INVENTORY FORM

REFERENCE NU	No				A. HISTORIC NAME Nowell's Camera Shop									
B. COUNTY	Cape Girard	deau		THER NAME (S) Shop										
D. ADDRESS					E. CIT	Y Girardeau	F. VICINITY	G. RESTRICTED	H. ACREAGE					
I. SECTION	ч	J. TOWNSHIP	K. RANGE	L. SPANISH LAND		M. QUARTER SECT		N. OWNERSHIP						
5		30	14			, iii Qoran an oad		□ PRIVATE □ LOCAL □     □ MIXED	☐ STATE ☐ FEDERAL					
O. AGENCY(S)  1.						2.								
P. UTM ZONE		EASTING		NORTHING	1	JSGS QUADRANGLE	Q. A	AREA(S) OF SIGNIFICANCE/C	ONTEXT(S)					
1.		1 1 1 1 1 1 1 1			,		1.	030 Architecture						
2.		1 1 1 1 1 1 1 1 1			,		2.							
3.		1 1 1 1 1		1 1 1 1 1	,		3.							
4.		1 1 1 1 1		/ / / / /			4.							
R. SIGNIFICANT PERSON(S)  1.  2.  3.  S. SIGNIFICANT EVENT DATE(S)  1.					T. SIGNIFICANCE  The building is a two story vernacular commercial brick structure. The door is located in the center of the first floor and is flanked by display windows on either side. Below the display windows are white bricks. There is an awning over the display windows. There is another door to the right of the display windows that leads to the second floor. Just above the awning there is a belt course that runs the length of the front façade. On the left side of the front façade there is a hanging sign from the previou store that reads "Nowell's Camera Shop." There are four double hung three over on pane windows on the second story. Each window has a stone sill below it and decorative brickwork above it.									
2.						☐ See Continuation Sheet								

609 Broadway 2. A. ARCHITECT/BUILDER/DESIGNER/ENGINEER 1. 2. 3. 2.b. ARCHITECTURAL STYLE 2.C. VERNACULAR TYPE 64 Single entry with display windows 2.D. CONSTRUCTION DATE 2.E. ALTERATION DATE (CIRCA) 1910 1. 3. 2. 5. 2.F. RECONSTRUCTION DATE 2.G. DATE MOVED 2.H. DESTRUCTION DATE 2.I. OWNER'S NAME & ADDRESS (IF DIFFERENT) (CIRCA) Bohnsack Revocable Living Trust 2.J. HISTORIC FUNCTION 1. 02 COMMERCE/TRADE 2. 5. 3. 4. 2.K. HISTORIC SUBFUNCTION 1. 2.L. NO. OF ANCILLARY STRUCTURES 2.M. RESOURCE TYPE 2.N. STORIES 

 □ BUILDING □ SITE □ STRUCTURE □ OBJECT

 2.O. STRUCTURAL SYSTEMS 2.Q. OTHER MATERIALS 2.P. EXTERIOR WALL MATERIALS 1. 30 Brick 2. 2.R. ROOF SHAPES 2.S. ROOF MATERIALS 2.T. ROOF FEATURES 1. FT Flat 1. 99 Other 2.U. FOUNDATION MATERIALS 2. 2. 2. 1. 65 Concrete 2. 3. 3. 2.V. PORCHES 2.W. PLAN RC Rectangle 2.X. FURTHER DESCRIPTION 2.Y. DESCRIPTION OF ENVIRONMENT AND OUTBUILDINGS 2.Z. SOURCES OF INFORMATION PREPARED BY ORGANIZATION DATE James Quint and Tyler Nowell Southeast Missouri State University April 18, 2006



HILDOOCKI HILDIOKI	CINCI LIVI I		· • · · · ·	<u> </u>								
REFERENCE NUMBER		A.	A. HISTORIC NAME									
B. COUNTY		C. (	OTHER NAM	ME (S)							·	
031 Cape Girard	leau											
D. ADDRESS					E.	E. CITY F. V		F. VIC	INITY	G. RESTRICTED	H. ACREAGE	
611 Broadway						Cape Girardeau						
I. SECTION	J. TOWNSHIP	K. RANG	GE L.	SPANISH LAND		аре С	M. QUARTER SECTIONS			     WNERSHIP		
							-			PRIVATE LOCAL S	TATE   FEDERAL	
5	30	14								MIXED		
O. AGENCY(S)												
1.					_		2.					
P. UTM ZONE	EASTING		NORTHI	NG		US	GS QUADRANGLE		Q. AREA(S	) OF SIGNIFICANCE/CONT	TEXT(S)	
1.	1 1 1 1 1		/ /	/ / / /	1			1. 030 Architecture				
				, , , ,						1 1 1 1 1 1 1 1 1 1 1 1 1 1 1 1 1 1 1		
2.	1 1 1 1 1		' '	/ / / /					2.			
3.	1 1 1 1 1		1 1		1				3.			
4.	1 1 1 1 1		1 1	1 1 1					4.			
R. SIGNIFICANT PERSON(S)			· · · · · · · · · · · · · · · · · · ·		T. SIGNI	FICAN	CE					
1.					The buil	ldina	is a two story ver	nacular o	commerica	al single entry with di	splay window	
					structur	e. T	ne door entry is or	n the left	side of t	he façade and has an	awning over it.	
2.										the door. There are for the contract the con		
3.		and a st	tone	lug sill. Above ead	ch secon	d story w	indow is a grate that	is placed in a				
S. SIGNIFICANT EVENT DATE(S)					rectagnular indentation. A box cornice runs along the front façade. The building is off white with the cornice maroon and green.							
1.												
2.		☐ See Continuation Sheet										

Coll Broadway

2. A. ARCHITECT/BUILDER/DESIGNER/ENGINEER											
1.		2.		3	3.						
2.b. ARCHITECTURAL STYLE			2.C. \	ERNACULAR TYPE							
			64 Sir	ngle entry with dis	splay windows						
2.D. CONSTRUCTION DATE	2.E. ALTERATION DAT	E	I I								
(CIRCA)	1.	2.	3.		4. 5.						
2.F. RECONSTRUCTION DATE (CIRCA)	2.G. DATE MOVED	2.H. DESTRUCTION DAT	E 2.I.	OWNER'S NAME & AD	DRESS (IF DIFFERENT)						
2.J. HISTORIC FUNCTION											
1. 02 COMMERCE/TRADE	2.		3.		4.	5.					
2.K. HISTORIC SUBFUNCTION											
1.	2.	3.		4.		5.					
2.L. NO. OF ANCILLARY STRUCTURES	2.M. RESOURC	CE TYPE		2.N. STORIES							
	BUILDING	SITE STRUCT		1. 2	2.	3.					
2.O. STRUCTURAL SYSTEMS	2.P. EXTER	IOR WALL MATERIALS	2.0	OTHER MATERIALS							
1.	1. 30 Brick		1.		3.	and the second s					
2.	2.		2.		4.						
2.R. ROOF SHAPES	2.S. ROOF M	ATERIALS	2.1	. ROOF FEATURES							
1. FT Flat	1.		1.		4.						
2.	2.		2.		2.U. FOUNDATION MATERIALS						
2.	2.		2.		1. 30 Brick						
3.	3.		3.	!	2.						
2.V. PORCHES	_		_		2.W. PLAN						
1.     2.X. FURTHER DESCRIPTION	2.		3.  2.Y. DESCRIPTION (	OF ENVIRONMENT AN	RC Rectangle D OUTBUILDINGS						
2.Z. SOURCES OF INFORMATION	PREPARED BY			ORGANIZATION DATE							
	James Quint	and Tyler Nowell		Southeast Missouri State University							



CG-AS-010-048

#### **MISSOURI HISTORIC PROPERTY INVENTORY FORM**

REFERENCE NUMBER	1	A. HISTORIC NAME Moo Sul Kwan Institute									
B. COUNTY		C. (	OTHER I	NAME (S)						· · · · · · · · · · · · · · · · · · ·	
031 Cape Girard	leau	Uni	ited Me	ethodist Church							
D. ADDRESS					E. CITY		F. VICINITY G.		G. RESTRICTED	H. ACREAGE	
612 Broadway					Cape						
I. SECTION	J. TOWNSHIP	K. RANG	GE	L. SPANISH LAND	ND GRANT M. QUARTER SECTIONS N. OWNERSHIP						
5					_	IVATE LOCAL S	TATE  FEDERAL				
O. AGENCY(S)											
1.						2.					
P. UTM ZONE	EASTING	<del></del> ,	NORT	HING	U	SGS QUADRANGLE	Q. A	REA(S)	OF SIGNIFICANCE/CONT	EXT(S)	
1.	1 1 1 1 1		/	1 1 1 1			1. 3	30 Arc	hitecture		
2.	1 1 1 1 1 1 1						2.				
3.	1 1 1 1 1		/	1 1 1 1			3.				
4.	1 1 1 1 1		/	/ / / /			4.				
R. SIGNIFICANT PERSON(S)					T. SIGNIFICA	NCE					
1.					612 Broadw	ay is a two story b	rick commerc	ial stru	acture with a flat roo	of. The first	
2.					story has a	recessed double gla	ass door with	a trar	nsom light above it o	on the right side	
۷.									to the left of the do cond story has 3 gro		
3.	j	awning wind	dows. Each groupi	ng of window	s has	two rows with three lintels and sills. The	windows in				
S. SIGNIFICANT EVENT DATE(S)					capstone on the roof line.						
1.											
2.		☐ See Continuation Sheet									

MO 780-1257 (5-92) MISSOURI DEPARTMENT OF NATURAL RESOURCES HISTORIC PRESERVATION DEPARTMENT

P.O. BOX 176 JEFFERSON CITY, MO 65102

1012 Broadway 2. A. ARCHITECT/BUILDER/DESIGNER/ENGINEER 2.b. ARCHITECTURAL STYLE 2.C. VERNACULAR TYPE 64 Commercial single entry with display window 2.D. CONSTRUCTION DATE 2.E. ALTERATION DATE (CIRCA) 1932 3. 2. 5. 2.I. OWNER'S NAME & ADDRESS (IF DIFFERENT) 2.F. RECONSTRUCTION DATE 2.G. DATE MOVED 2.H. DESTRUCTION DATE (CIRCA) Gary W. Rust Trust 2.J. HISTORIC FUNCTION 1. 02 COMMERCE/TRADE 5. 2. 3. 2.K. HISTORIC SUBFUNCTION 1. 2.L. NO. OF ANCILLARY STRUCTURES 2.M. RESOURCE TYPE 2.N. STORIES 2 2.O. STRUCTURAL SYSTEMS 2.P. EXTERIOR WALL MATERIALS 2.Q. OTHER MATERIALS 1. 30 Brick 2. 2.R. ROOF SHAPES 2.S. ROOF MATERIALS 2.T. ROOF FEATURES 1. FT Flat 1. 2.U. FOUNDATION MATERIALS 2. 2. 2. 1. 30 Brick 2. 65 Concrete 3. 3. 2.W. PLAN 2.V. PORCHES RC Rectangle 2.X. FURTHER DESCRIPTION 2.Y. DESCRIPTION OF ENVIRONMENT AND OUTBUILDINGS 2.Z. SOURCES OF INFORMATION PREPARED BY ORGANIZATION DATE Southeast Missouri State University April 18, 2006 James Quint and Tyler Nowell



REFERENCE NUMBER		A. 1	HISTORIC NAME								
B. COUNTY			OTHER NAME (S)					***************************************			
031 Cape Gir	rardeau	Sta	te Beauty Supply								
D. ADDRESS		• • • • • • • • • • • • • • • • • • • •		E. (	CITY	F. VICINITY	G. RESTRICTED	H. ACREAGE			
615 Broadway				Ca	oe Girardeau		-				
I. SECTION	J. TOWNSHIP	K. RANG	E L. SPANISH LAN	ND GRANT	M. QUARTER SEC	TIONS	N. OWNERSHIP				
5	30	14					□ PRIVATE □ LOCAL □     □ MIXED	STATE FEDERAL			
O. AGENCY(S)											
1.					2.						
P. UTM ZONE	EASTING		NORTHING		USGS QUADRANGLE	Q. <i>A</i>	AREA(S) OF SIGNIFICANCE/C	ONTEXT(S)			
1.	1 1 1 1 1	/	1 1 1 1	/	1		1. 030 Architecture				
2.	1 1 1 1	/	1 1 1 1	/		2.					
3.	1 1 1 1 1	1	1 1 1 1	1		3.					
4.	1 1 1 1 1		1 1 1 1	,		4.					
R. SIGNIFICANT PERSON(S)				T. SIGNIF	CANCE						
1.							k structure with a single				
2.		<del></del>		There is	an awning over the	first floor. On	n side of the glass door the second story are th nt facade is painted red	ree twelve by			
3.					twelve horizontal sliding windows. The front façade is painted red with two white stripes above the second floor windows.						
S. SIGNIFICANT EVENT DATE(S)											
1.				Con Combinumbian Chart							
2.				☐ See Continuation Sheet							

MO 780-1257 (5-92) MISSOURI DEPARTMENT OF NATURAL RESOURCES **HISTORIC PRESERVATION DEPARTMENT** 

P.O. BOX 176 JEFFERSON CITY, MO 65102

1015 Broadwas 2. A. ARCHITECT/BUILDER/DESIGNER/ENGINEER 1. 2. 3. 2.b. ARCHITECTURAL STYLE 2.C. VERNACULAR TYPE 64 2.D. CONSTRUCTION DATE 2.E. ALTERATION DATE (CIRCA) 1950 1. 1985 3. 2. 5. 2.H. DESTRUCTION DATE 2.F. RECONSTRUCTION DATE 2.G. DATE MOVED 2.I. OWNER'S NAME & ADDRESS (IF DIFFERENT) (CIRCA) Lysell Emilie J Trust 2.J. HISTORIC FUNCTION 1. 02 COMMERCE/TRADE 2. 3. 4. 5. 2.K. HISTORIC SUBFUNCTION 2. 3. 2.L. NO. OF ANCILLARY STRUCTURES 2.M. RESOURCE TYPE 2.N. STORIES 

 ■ BUILDING 
 □ SITE 
 □ STRUCTURE 
 □ OBJECT
 □

 2.P. EXTERIOR WALL MATERIALS 2.Q. OTHER MATERIALS 2.O. STRUCTURAL SYSTEMS 1. 30 Brick 2. 2.R. ROOF SHAPES 2.S. ROOF MATERIALS 2.T. ROOF FEATURES 1. FT Flat 1. 99 Other 2.U. FOUNDATION MATERIALS 2. 1. 65 Concrete 3. 3. 2. 2.V. PORCHES 2.W. PLAN RC Rectangle 2.X. FURTHER DESCRIPTION 2.Y. DESCRIPTION OF ENVIRONMENT AND OUTBUILDINGS 2.Z. SOURCES OF INFORMATION PREPARED BY ORGANIZATION DATE James Quint and Tyler Nowell Southeast Missouri State University April 18, 2006



CG-AS-010-050

REFERENCE NUMBER	Charter Finance										
B. COUNTY		c. c	OTHER NAME (S)								
031 Cape Girard	eau	You	ung Life								
D. ADDRESS				E. (	CITY	F. VICINITY	G. RESTRICTED	H. ACREAGE			
616 Broadway				Ca	pe Girardeau						
I. SECTION	J. TOWNSHIP	K. RANGE	E L. SPANISH LAN	ID GRANT							
5	30	14					☑ PRIVATE ☐ LOCAL ☐ S ☐ MIXED	TATE  FEDERAL			
O. AGENCY(S)											
1.					2.						
P. UTM ZONE	ZONE EASTING NORTHING				USGS QUADRANGLE	Q. ARE	EA(S) OF SIGNIFICANCE/CONT	EXT(S)			
1.	1 1 1 1 1		1 1 1 1	1		1. 030 Architecture					
2.	1 1 1 1 1		1 1 1 1	/	2.						
3.	1 1 1 1 1		1 1 1 1	1							
4.	1 1 1 1 1		1 1 1 1	/		4.					
R. SIGNIFICANT PERSON(S)				T. SIGNIF	ICANCE	<u> </u>					
1.							structure with a flat ro				
2.				flanked !	by display windows or	n either side. D	ay with a transom light. irectly above the door a oupings of 3 paned hing	nd windows is an			
3.					of windows has two	rows with three	windows in each row.	Below each			
S. SIGNIFICANT EVENT DATE(S)				window is a brick lug sill and inbetween the central and left window is a overhanging display sign that reads "Young Life." There is a capstone on the roof line.							
1.											
2.		☐ See Continuation Sheet									

Colle Broadway

2. A. ARCHITECT/BUILDER/DESIGNER/ENGINEER											
1.		2.			3	3.					
2.b. ARCHITECTURAL STYLE			2.	.C. V	ERNACULAR TYPE						
			64	1 Co	mmercial single e	ntry with display windows					
2.D. CONSTRUCTION DATE (CIRCA)	2.E. ALTERATION DATE							*,			
1932	1.	2.	3.	3. 4. 5.							
2.F. RECONSTRUCTION DATE (CIRCA)	2.G. DATE MOVED	TE 2	2.I. OWNER'S NAME & ADDRESS (IF DIFFERENT)								
(Circa)			C	Gary	/ W Rust Trust						
2.J. HISTORIC FUNCTION											
1. 02 COMMERCE/TRADE	2.		3.			4.		5.			
2.K. HISTORIC SUBFUNCTION											
1.	2.	3.		4. 5.							
2.L. NO. OF ANCILLARY STRUCTURES	2.M. RESOURC	E TYPE		1	2.N. STORIES						
	BUILDING	SITE STRUCT	TURE OBJECT	_	1. 2	2.		3.			
2.O. STRUCTURAL SYSTEMS	2.P. EXTER	OR WALL MATERIALS		2.Q	. OTHER MATERIALS						
1.	1. 30 Brick			1.		3.					
2.	2.			2.		4.					
2.R. ROOF SHAPES	2.S. ROOF M	ATERIALS		2.T	. ROOF FEATURES						
1. FT Flat	1.			1.		4.					
2.	2.			2.		2.U. FOUNDATION MATERIALS					
۷.	۷.			۲.		1. 30 Brick					
3.	3.			3.		2. 65 Concrete					
2.V. PORCHES 1.	•		3.			2.W. PLAN RC Rectangle					
2.X. FURTHER DESCRIPTION	2.			ION C	OF ENVIRONMENT AN						
2.Z. SOURCES OF INFORMATION	FORMATION PREPARED BY				ORGANIZATION DATE			DATE			
	James Quint and Tyler Nowell				Southeast Missouri State University April 18						



**MISSOURI HISTORIC PROPERTY INVENTORY FORM** 

CG-AS-00-051

- 1200001X2 1120101X			<del>VIXI I VIXI I</del>								
REFERENCE NUMBER			A. HISTORIC NAME								
B. COUNTY		C. O	THER NAME (S)								
031 Cape Girard	deau										
D. ADDRESS				E. CITY	E. CITY F. VICINITY		G. R	ESTRICTED	H. ACREAGE		
621 Broadway				Cape	Girardeau						
I. SECTION	J. TOWNSHIP	K. RANGE	L. SPANISH LAND (	GRANT	M. QUARTER SECTI	ONS	N. OWNERS	SHIP	<u> </u>		
5	30	14						LOCAL S	TATE  FEDERAL		
O. AGENCY(S)											
1.					2.						
P. UTM ZONE	EASTING		NORTHING	U	SGS QUADRANGLE	Q. A	REA(S) OF SIG	GNIFICANCE/CONT	EXT(S)		
1.						1. (	030 Archite	cture			
2.	/ / / / /		1 1 1 1 1			2.					
3.	/ / / / /		1 1 1 1 1			3.					
4.	1 1 1 1 1		1 1 1 1 1			4.					
R. SIGNIFICANT PERSON(S)		<u> </u>	<u> </u>	T. SIGNIFICA	NCE						
1.					621 Broadway is a two story brick commercial structure with a flat roof. Along the						
2.		first floor there are three symetrically placed doors. The left and right doors are									
		flanked by display windows and the central door leads to the second floor. The first floor is covered by a wood façade. The second floor has six single pane over single									
3.					rically placed doub						
S. SIGNIFICANT EVENT DATE(S)				sill. Directly above the windows are decorative bricks that run the length of the front façade. There are more decorative bricks running along the cornice line of the buildings.							
1.											
2.					☐ See Continuation Sheet						

MO 780-1257 (5-92) MISSOURI DEPARTMENT OF NATURAL RESOURCES HISTORIC PRESERVATION DEPARTMENT

P.O. BOX 176 JEFFERSON CITY, MO 65102

2. A. ARCHITECT/BUILDER/DESIGNE	R/ENGINEER		3						
1.		2.		3.					
2.b. ARCHITECTURAL STYLE			2.C.	VERNACULAR TYPE					
			67 M	lultiple entry with o	display windows				
2.D. CONSTRUCTION DATE (CIRCA)	2.E. ALTERATION DATE		•						
1940	1.	2.	3.		4.	5.			
2.F. RECONSTRUCTION DATE (CIRCA)	2.G. DATE MOVED	2.H. DESTRUCTION DAT	TE 2.I.	OWNER'S NAME & AD	DDRESS (IF DIFFERENT)				
(cincy)			Edv	ward and Marilyn [	Dodd				
2.J. HISTORIC FUNCTION			•						
1. 02 COMMERCE/TRADE	2.		3.		4.		5.		
2.K. HISTORIC SUBFUNCTION									
1.	2.	3.		4.		5.			
2.L. NO. OF ANCILLARY STRUCTURES	2.M. RESOURC	Е ТҮРЕ		2.N. STORIES					
	BUILDING	SITE STRUCT	URE OBJECT	1. 2	2.		3.		
2.O. STRUCTURAL SYSTEMS	2.P. EXTERI	OR WALL MATERIALS	2.	Q. OTHER MATERIALS	5				
1.	1. 30 Brick		1	. 20 Wood	3.				
2.	2.		2	2. 4.					
2.R. ROOF SHAPES	2.S. ROOF MA	ATERIALS	2.	2.T. ROOF FEATURES					
1. FT Flat	1. 99 Othe	er	1	1. 4.					
2.	2.		2		2.U. FOUNDATION MATERIALS				
۷.	2.			•	1. 65 Concrete				
3.	3.		3		2.				
2.V. PORCHES	<b></b>				2.W. PLAN				
1.     2.X. FURTHER DESCRIPTION	2.		3.	OF ENVIRONMENT AN	RC Rectangle		· · · · · · · · · · · · · · · · · · ·		
Z.A. TORTHER DESCRIPTION			Z.I. DESCRIPTION	O. EHVINOMILIAI AN	0010011011103				
2.Z. SOURCES OF INFORMATION	PREPARED BY			ORGANIZATION		I	DATE		
	James Quint	and Tyler Nowell		Southeast Misso	ouri State University	,	April 18, 2006		



			A. HISTORIC NAME Precision Sound								
B. COUNTY		C. OTHE	ER NAME (S)								
031 Cape Giraro	leau	Unexpe	ected Treasures								
D. ADDRESS				E. CI	H. ACREAGE						
622 Broadway				Cap	e Girardeau						
I. SECTION	J. TOWNSHIP	K. RANGE	L. SPANISH LAND	GRANT	M. QUARTER SECTION	ONS N. O	WNERSHIP				
5	30	14					RIVATE   LOCAL   S	STATE   FEDERAL			
O. AGENCY(S)											
1.					2.						
P. UTM ZONE	EASTING	NC	ORTHING		USGS QUADRANGLE	Q. AREA(S)	OF SIGNIFICANCE/CONT	TEXT(S)			
1.	1 1 1 1 1		1 1 1 1 1			1. 030 A	rchitecture				
	1 1 1 1 1		1 1 1 1 1								
2.						2.					
3.	1 1 1 1 1		1 1 1 1 1			3.					
4.	1 1 1 1 1	,	1 1 1 1 1			4.					
R. SIGNIFICANT PERSON(S)		•		T. SIGNIFIC	ANCE	•					
1.					way is a two story b						
2.					side gable in the rear. On the first floor there is a centrally located glass door. To the left of the door are display windows and a door which leads to the second floor.  To the right of the central door is a brick façade and more display windows. The firs floor has an aluminum slip cover over most of the façade. On the second floor is a centrally located glass block window with an iron railing. This window may have been						
3.											
S. SIGNIFICANT EVENT DATE(S)				a doorway	at some point in the	e past. There are	two single pane dou	ble hung			
1.				windows with shutters on either side of the central window. All of the windows on the second floor have a segmental arch and lug sill. There is a box cornice on the roof line.							
2.				☐ See Continuation Sheet							

2. A. ARCHITECT/BUILDER/DESIGNER/ENGINEER										
1.		2.		3.						
2.b. ARCHITECTURAL STYLE			2.C.	VERNACULAR TYPE						
			64 (	Commercial single e	entry with display windows					
2.D. CONSTRUCTION DATE	2.E. ALTERATION DATE									
(CIRCA) 1920	1. 1950	2.	3.		4.	5.				
2.F. RECONSTRUCTION DATE	2.G. DATE MOVED	2.H. DESTRUCTION DAT	ΓE 2.I	. OWNER'S NAME & AD	DDRESS (IF DIFFERENT)					
(CIRCA)			Je	rry and Margaret F	ord					
2.J. HISTORIC FUNCTION										
1. 02 COMMERCE/TRADE	2.		3.		4.	5.				
2.K. HISTORIC SUBFUNCTION										
1.	2.	3.		4.		5.				
2.L. NO. OF ANCILLARY STRUCTURES	2.M. RESOURC	E TYPE		2.N. STORIES						
	BUILDING	SITE STRUCT	TURE OBJECT	1. 2	2.		3.			
2.O. STRUCTURAL SYSTEMS	2.P. EXTER	OR WALL MATERIALS		Q. OTHER MATERIAL	S					
1.	1. 30 Brick			. 55 Aluminum	3.					
2.	2.			2.	4.					
2.R. ROOF SHAPES	2.S. ROOF M	ATERIALS		2.T. ROOF FEATURES						
1. FT Flat	1. 50 Meta	al		l.	4.					
a CD Cabla					2.U. FOUNDATION MATERIALS					
2. GB Gable	2.		•	2.	1. 65 Concrete					
3.	3.			3.	2.					
		<del></del>								
2.V. PORCHES 1.	2.		3.		2.W. PLAN RC Rectangle					
2.X. FURTHER DESCRIPTION			2.Y. DESCRIPTION	N OF ENVIRONMENT AN						
2.Z. SOURCES OF INFORMATION	PREPARED BY			ORGANIZATION		DA	TE.			
		and Tyler Nowell			ouri State University	Ap	oril 18, 2006			



## CG-AS-010-053

REFERENCE NUMBER			A. HISTORIC NAME							
REFERENCE NUMBER			HISTORIC NAME							
B. COUNTY	4	C. C	OTHER NAME (S)							
031 Cape Girar	deau	Mr.	Ed's Trading Post							
D. ADDRESS		-		E. CITY	(	F. VICINITY	G. RESTRICTED	H. ACREAGE		
625 Broadway				Cape	Girardeau					
I. SECTION	J. TOWNSHIP	K. RANG	E L. SPANISH LAN	D GRANT	M. QUARTER SECTION	ONS	N. OWNERSHIP			
							□ PRIVATE □ LOCAL □ S	STATE   FEDERAL		
5	30	14					MIXED			
O. AGENCY(S)										
1.					2.					
P. UTM ZONE	EASTING		NORTHING	U	SGS QUADRANGLE	Q. Al	REA(S) OF SIGNIFICANCE/CON	TEXT(S)		
	1 1 1 1 1		1 / / /	,						
1.						1. (	30 Architecture			
	1 1 1 1 1			,						
2.	, , , , ,		' ' ' '	,		2.				
3			1 1 1 1	,						
3.	1 1 1 1 1			′		3.				
4.	1 1 1 1 1					4.				
R. SIGNIFICANT PERSON(S)				T. SIGNIFICAL	NCE					
1.				625 Proadway is a two story commercial structure with a flat roof. The first flags has						
1.		625 Broadway is a two story commercial structure with a flat roof. The first floor has on the left side with to display windows to the right of it. There is a second door to								
2.		the right of	the display window	vs that leads t	to the second floor. On the	ne second floor				
3.					over single pane windows					
J.					has an aluminum slip co e line at the roof line.	ver over the				
S. SIGNIFICANT EVENT DATE(S)										
1.										
2.				☐ See Continuation Sheet						
2.										

2. A. ARCHITECT/BUILDER/DESIGNER	R/ENGINEER								
1.		2.		3.					
2.b. ARCHITECTURAL STYLE			2.C.	VERNACULAR TYPE					
			64 Si	ngle entry with dis	splay windows				
2.D. CONSTRUCTION DATE (CIRCA)	2.E. ALTERATION DATE								
1940	1. 1986	2. 1987	3.	1995	4.	5.			
2.F. RECONSTRUCTION DATE (CIRCA)	2.G. DATE MOVED	2.H. DESTRUCTION DAT	ΓE 2.I.	OWNER'S NAME & AD	DDRESS (IF DIFFERENT)				
(Circa)			Edv	vard and Marilyn [	Dodd				
2.J. HISTORIC FUNCTION									
1. 02 COMMERCE/TRADE	2.		3.		4.		5.		
2.K. HISTORIC SUBFUNCTION									
1.	2.	3.		4.		5.			
2.L. NO. OF ANCILLARY STRUCTURES	2.M. RESOURC	E TYPE		2.N. STORIES	• • •				
	⊠ BUILDING	SITE STRUCT		1. 2	2.		3.		
2.O. STRUCTURAL SYSTEMS	2.P. EXTER	OR WALL MATERIALS	2.	Q. OTHER MATERIALS	5				
1.	1. 30 Brick		1.	1. 3.					
2.	2. 55 Alumini			2. 4.					
2.R. ROOF SHAPES	2.S. ROOF MA	ATERIALS	2.	2.T. ROOF FEATURES					
1. FT Flat	1.		1.		4.				
2.	2.		2.		2.U. FOUNDATION MATERIALS				
<b>Z</b> ,	2.		2.		1. 65 Concrete				
3.	3.		3.		2.				
2.V. PORCHES	_				2.W. PLAN				
1. 2.X. FURTHER DESCRIPTION	2.		3.  2.Y. DESCRIPTION	OF ENVIRONMENT AN	RC Rectangle  ID OUTBUILDINGS				
2.Z. SOURCES OF INFORMATION	PREPARED BY			ORGANIZATION			DATE		
	James Quint	and Tyler Nowell		Southeast Missouri State University April 18, 2006					



MISSOURI HISTOR	IC DRODERTY I		CG-HS-010-	05	4						
REFERENCE NUMBER  A. HISTORIC NAME Read Building							V				
B. COUNTY		C.	OTHER NAME (S)				<del></del>		<del></del>		
031 Cape Girardeau											
D. ADDRESS					E. CITY	·	F. VICINI	TY	G. RESTRICTED	H. ACREAGE	
626 Broadway					Cape	Girardeau					
I. SECTION	J. TOWNSHIP	K. RANG	GE L. SPANISH LANI	D GRAN	Т	M. QUARTER SECT	IONS	N. C	OWNERSHIP		
5	30	14							PRIVATE   LOCAL	STATE  FEDERAL	
O. AGENCY(S)											
1.						2.					
P. UTM ZONE	EASTING		NORTHING		U	SGS QUADRANGLE	Q.	AREA(S	S) OF SIGNIFICANCE/CO	NTEXT(S)	
1.	1 1 1 1 1		1 1 1 1	/	1			1. 30 Architecture			
2.	1 1 1 1 1		1 1 1 1	/			2.				
3.	1 1 1 1 1		/ / / /	1 1 1			3.				
4.	1 1 1 1 1		1 1 1 1 1				4.				
R. SIGNIFICANT PERSON(S)				T. SI	GNIFICA	NCE					
1.				626 Broadway is a two story brick structure with a side gabled metal roof and a							
2.					chimney on the left side. On the first floor there is a stone water table close to the base. The door is on the left side with a transom light above it. There is a single						
3.					light on either side of the door with an awning above the door. There are two single pane double hung windows to the right of the door. The windows have a segmental						
S. SIGNIFICANT EVENT DATE(S)				arch and a lug sill. Above the door and windows is a stone belt course. The second floor has three symetrically placed single pane double hung windows. The windows have lug sills and stone lintels. There are dentils directly under the roof line.							
1. 2.					☐ See Continuation Sheet						

2. A. ARCHITECT/BUILDER/DESIGNER/ENGINEER										
1.	2.				3.					
2.b. ARCHITECTURAL STYLE					ERNACULAR TYPE					
			69	Oth	ner vernacular cor	mmercial building				
2.D. CONSTRUCTION DATE (CIRCA)	2.E. ALTERATION DATE	:								
1920	1.	2.	3.	•		4.	5.			
2.F. RECONSTRUCTION DATE (CIRCA)	2.G. DATE MOVED	2.H. DESTRUCTION DAT	TE 2	2.I. C	OWNER'S NAME & AD	DRESS (IF DIFFERENT)				
(Cinory)			C	Orrir	n Read					
2.J. HISTORIC FUNCTION										
1. 02 COMMERCE/TRADE	2.		3.			4.		5.		
2.K. HISTORIC SUBFUNCTION										
1.	2.	3.			4.		5.			
2.L. NO. OF ANCILLARY STRUCTURES	2.M. RESOURC	E TYPE		2	2.N. STORIES					
	BUILDING	SITE STRUCT	TURE OBJECT		1. 2	2.		3.		
2.O. STRUCTURAL SYSTEMS	2.P. EXTERI	OR WALL MATERIALS		2.Q	. OTHER MATERIALS					
1.	1. 30 Brick			1. 40 Stone 3.						
2.	2.			2. 4.						
2.R. ROOF SHAPES	2.S. ROOF MA	ATERIALS		2.T. ROOF FEATURES						
1. GB Gable	1. 50 Meta	al		1.		4.				
2.	2.			2		2.U. FOUNDATION MATERIALS				
2.	2.			2.		1. 65 Concrete				
3.	3.			3.		2.				
2.V. PORCHES 1.	3		3.			2.W. PLAN RC Rectangle				
2.X. FURTHER DESCRIPTION	2.			ON C	OF ENVIRONMENT AN	*				
2.Z. SOURCES OF INFORMATION	PREPARED BY				ORGANIZATION			DATE		
	James Quint	and Tyler Nowell		Southeast Missouri State University April 18, 2006						



## CG-A5-0/0-055 MISSOURI HISTORIC PROPERTY INVENTORY FORM

REFERENCE NUMBER	REFERENCE NUMBER A. HISTORIC NAM										
B. COUNTY		c. c	OTHER NAME (S)								
031 Cape Girar	deau	Nai	I D								
D. ADDRESS				E. CITY			F. VICINITY		G. RESTRICTED	H. ACREAGE	
629 Broadway						Girardeau					
I. SECTION	J. TOWNSHIP	K. RANG	E L. SPANI	ISH LAND GRA	ANT	M. QUARTER SECTION	ONS	N. OV	VNERSHIP		
5	30	14							IVATE LOCAL S	TATE   FEDERAL	
O. AGENCY(S)											
1.						2.					
P. UTM ZONE	EASTING		NORTHING		US	GGS QUADRANGLE	Q. A	REA(S)	OF SIGNIFICANCE/CONT	EXT(S)	
1.			1 1 1	1 1			1.	030 Ar	chitecture		
2.	1 1 1 1 1		/ / /	1 1			2.				
3.	1 1 1 1 1		1 1 1	1 1			3.				
4.	1 1 1 1 1		1 1 1	/ /			4.				
R. SIGNIFICANT PERSON(S)				Т.	SIGNIFICAN	ICE					
1.									commercial structu		
2.				Ar	ound the	display windows ar	nd door is de	corativ	vo display windows re wood paneling. T	he rest of the	
3.					front façade consists of brick. The rest of the building is constructed of conrete blocks that have been painted. The building has a flat roof.						
S. SIGNIFICANT EVENT DATE(S)											
1.											
2.					☐ See Continuation Sheet						

2. A. ARCHITECT/BUILDER/DESIGNER	R/ENGINEER							
1.		2.			3	3.		
2.b. ARCHITECTURAL STYLE			2.0	C. VE	RNACULAR TYPE			
			64	Sing	gle entry with dis	splay windows		
2.D. CONSTRUCTION DATE	2.E. ALTERATION DATE							
(CIRCA) 1930	1. 1987	2. 1995	3.			4.	5.	
2.F. RECONSTRUCTION DATE (CIRCA)	2.G. DATE MOVED	2.H. DESTRUCTION DAT	ΓE 2	2.I. O	WNER'S NAME & AD	DRESS (IF DIFFERENT)		
(CIRCA)			S	Sean	Schmidt			
2.J. HISTORIC FUNCTION								
1. 02 COMMERCE/TRADE	2.		3.			4.		5.
2.K. HISTORIC SUBFUNCTION								
1.	2.	3.	****		4.		5.	
2.L. NO. OF ANCILLARY STRUCTURES	2.M. RESOURC	E TYPE		2.	.N. STORIES			
	BUILDING	SITE STRUCT	TURE OBJECT	1.	. 1	2.		3.
2.O. STRUCTURAL SYSTEMS	2.P. EXTERI	OR WALL MATERIALS		2.Q.	OTHER MATERIALS			
1.	1. 30 Brick			1.	20 Wood	3.		
2.	2. 65 Concret	te Block		2.		4.		
2.R. ROOF SHAPES	2.S. ROOF MA	ATERIALS		2.T.	ROOF FEATURES			
1. FT Flat	1.		ļ	1.		4.		
2.	2.			2.		2.U. FOUNDATION MATE	RIALS	
2.				۷.		1. 65 Concrete		
3.	3.			3.		2.		
2.V. PORCHES	_				·	2.W. PLAN		
1. 2.X. FURTHER DESCRIPTION			3.  2.Y. DESCRIPTION	ON OF	F ENVIRONMENT AN	RC Rectangle		
The Contract Design Trop			Ziii BESCRIFTI	5., 01	ENTROPPENT AN	2 00,001,01100		
2.Z. SOURCES OF INFORMATION	PREPARED BY		·		ORGANIZATION			DATE
	James Quint	and Tyler Nowell			Southeast Misso	uri State University		April 18, 2006



CG-AS-010-056

REFERENCE NUMBER	Broadway Weekend										
B. COUNTY		C. C	OTHER NAME	E (S)							
031 Cape Girard	deau	Tur	rnpike								
D. ADDRESS	in the second of				E. CITY	F. VICINITY	,	G. RESTRICTED	H. ACREAGE		
632 Broadway					Cape Girardeau						
I. SECTION	J. TOWNSHIP	K. RANG	SE L. S	PANISH LAND (	GRANT	M. QUARTER SECTION	ONS	N. O	WNERSHIP		
5	30	14							RIVATE   LOCAL   S	TATE   FEDERAL	
O. AGENCY(S)											
1.						2.					
P. UTM ZONE	EASTING		NORTHING	3	U:	SGS QUADRANGLE	Q. A	REA(S)	OF SIGNIFICANCE/CONT	EXT(S)	
1.	1 1 1 1 1		1 1	1 1 1			1.	30 Arc	chitecture		
2.	1 1 1 1 1		/ /	1 1 1			2.				
3.	1 1 1 1 1		/ /	1 1 1			3.				
4.	1 1 1 1 1		/ /	1 1 1			4.				
R. SIGNIFICANT PERSON(S)					T. SIGNIFICA	NCE					
1.									ercial structure with		
2.		<del>, , , , , , , , , , , , , , , , , , , </del>			doors. The	left door has three	e display wind	lows f	vith two symetrically lanking either side. I the brick. Above th	Above the wood	
3.					there is a si	gn post that no lor	nger has a sig	n on i	t. There are dentils of decorative brick.		
S. SIGNIFICANT EVENT DATE(S)					133. III.S. 7133 SCION GIG 1331 III.S GIGIC IS G 1341 ON GI GCCIGGIVE BITCH						
1.											
2.					☐ See Continuation Sheet						

2. A. ARCHITECT/BUILDER/DESIGNE	R/ENGINEER							
1.		2.			3	3.		
2.b. ARCHITECTURAL STYLE				2.C. V	ERNACULAR TYPE			
				67 Co	mmercial multiple	e entry with display windo	ows	
2.D. CONSTRUCTION DATE (CIRCA)	2.E. ALTERATION DATE							
1920	1.	2.		3.		4.	5.	
2.F. RECONSTRUCTION DATE (CIRCA)	2.G. DATE MOVED	2.H. DESTRUCTION DAT	ΓE	2.I.	OWNER'S NAME & AD	DRESS (IF DIFFERENT)		
(Circa y			Jern	y and Margaret Fo	ord			
2.J. HISTORIC FUNCTION								
1. 02 COMMERCE/TRADE	2.		3.			4.		5.
2.K. HISTORIC SUBFUNCTION								
1.	2.	3.			4.		5.	
2.L. NO. OF ANCILLARY STRUCTURES	S 2.M. RESOURC	E TYPE			2.N. STORIES			
	BUILDING	SITE STRUCT	URE OBJEC	СТ	1. 1.5	2.		3.
2.O. STRUCTURAL SYSTEMS	2.P. EXTER	OR WALL MATERIALS			OTHER MATERIALS			
1.	1. 30 Brick			1.	20 Wood	3.		
2.	2.			2.		4.		
2.R. ROOF SHAPES	2.S. ROOF M	ATERIALS		2.T	. ROOF FEATURES			
1. FT Flat	1.			1.		4.		
2.	2.			2.		2.U. FOUNDATION MATERIA	ALS	
Z.	2.					1. 65 Concrete		
3.	3.			3.		2. 30 Brick		
2.V. PORCHES	· · · · · · · · · · · · · · · · · · ·					2.W. PLAN		
1.     2.X. FURTHER DESCRIPTION	2.		3. 2.Y. DESCRIF	PTION (	OF ENVIRONMENT AN	SQ Square D OUTBUILDINGS		
2.Z. SOURCES OF INFORMATION	PREPARED BY				ORGANIZATION			DATE
	James Quint	and Tyler Nowell		Southeast Missouri State University April 1			April 18, 2006	



CG-AS-010-057

REFERENCE NUMBER		ISTORIC NAME							
B. COUNTY  031 Cape Girard	leau		HER NAME (S) s Attic, Debbie's Caf	fé and End Z	one II				
D. ADDRESS				E. CIT	Y	F. VICINITY	G. RESTRICTED	H. ACREAGE	
635 Broadway				Cape Girardeau					
I. SECTION	J. TOWNSHIP	K. RANGE	L. SPANISH LAND	GRANT	M. QUARTER SEC	TIONS	N. OWNERSHIP		
5	30	14		· · · · · · · · · · · · · · · · · · ·			□ PRIVATE □ LOCAL □     □ MIXED	STATE   FEDERAL	
O. AGENCY(S)									
1.					2.				
P. UTM ZONE	EASTING		NORTHING	U	SGS QUADRANGLE	Q. A	REA(S) OF SIGNIFICANCE/CO	NTEXT(S)	
1.	1 1 1 1 1			'		1. (	030 Architecture		
2.	1 1 1 1 1		1 1 1 1 1			2.			
3.	1 1 1 1 1		1 1 1 1 1	,		3.			
4.	1 1 1 1 1		1 1 1 1 1			4.			
R. SIGNIFICANT PERSON(S)				T. SIGNIFICA	NCE				
1.							ick structure. The struct		
2.				Each has a	single entrance w	ith display win	dows flanking the entra indows on the front faça	nce. On the	
3.				has a stone	lug sill and lintel.	. There are de	ntils along the front faça	ade as well. The	
S. SIGNIFICANT EVENT DATE(S)					ically placed entryways ws to the right of it. Th				
1.				10 double hung windows with stone lug sills. There is another window in the gable above the second story windows. The roof is metal and has a number of chimneys.					
2.		☐ See Continuation Sheet							

2. A. ARCHITECT/BUILDER/DESIGNE	R/ENGINEER							
1.		2.		:	3.			
2.b. ARCHITECTURAL STYLE			2.C.	VERNACULAR TYPE		· · · · · · · · · · · · · · · · · · ·		
			67 M	Iultiple Entry with (	Display Windows			
2.D. CONSTRUCTION DATE	2.E. ALTERATION DATE							
(CIRCA) 1920	1.	2.	3.		4.	5.		
2.F. RECONSTRUCTION DATE	2.G. DATE MOVED	2.H. DESTRUCTION DAT		OWNER'S NAME & AD		J.		
(CIRCA)	EIGI BATETIOVED	Z.III BESTROCTION BA		2.I. OWNER'S NAME & ADDRESS (IF DIFFERENT)				
			Ric	nard and Donna I	hemm 109 Elliott Chaffee	, MO		
2.J. HISTORIC FUNCTION							-	
1. 02 COMMERCE/TRADE	2.		3.		4.		5.	
2.K. HISTORIC SUBFUNCTION								
1.	2.	3.		4.		5.		
2.L. NO. OF ANCILLARY STRUCTURES	2.M. RESOURC	E TYPE		2.N. STORIES				
	BUILDING	SITE STRUCT	URE OBJECT	1. 2	2.		3.	
2.O. STRUCTURAL SYSTEMS	2.P. EXTER	IOR WALL MATERIALS	2.	Q. OTHER MATERIALS				
1.	1. 30 Brick		1		3.			
2.	2.		2		4.			
2.R. ROOF SHAPES	2.S. ROOF M	ATERIALS	2.	T. ROOF FEATURES				
1. GB Gable	1. 50 Meta	al	1	•	4.			
2.	2.		2		2.U. FOUNDATION MATERIA	LS	_	
2.	۷.			•	1. 65 Concrete			
3.	3.		3		2.			
2.V. PORCHES					2.W. PLAN			
1.	2.		3.		US U-shape			
2.X. FURTHER DESCRIPTION	<del></del>		2.Y. DESCRIPTION	OF ENVIRONMENT AN	ID OUTBUILDINGS			
2.Z. SOURCES OF INFORMATION	PREPARED BY		I	ORGANIZATION			DATE	
	James Quint	and Tyler Nowell		Southeast Misso	ouri State University		April 18, 2006	



REFERENCE NUMBER			A. HISTORIC NAME								
B. COUNTY		<del></del>	OTHER NAME (S)		1						
		0. 0	THER NAME (3)								
031 Cape Girar	deau										
D. ADDRESS	-	lock of	>	E	. CITY		F. VICINITY	G. RESTRICTED	H. ACREAGE		
111 S. Sprigg (corner of	Sprigg and Broa	duay)			Cape G	irardeau					
I. SECTION	J. TOWNSHIP	K. RANGI	E L. SPANISH LAND	GRANT		M. QUARTER SECTION	ONS N. O	WNERSHIP	<u> </u>		
06	31	15						RIVATE LOCAL S	STATE   FEDERAL		
O. AGENCY(S)			•								
1.						2.					
P. UTM ZONE	EASTING		NORTHING		US	GS QUADRANGLE	Q. AREA(S)	OF SIGNIFICANCE/CONT	TEXT(S)		
1.	1 1 1 1 1		1 1 1 1 1	<i>'</i>			1.				
2.	1 1 1 1 1			′			2.				
3.	1 1 1 1 1		1 1 1 1 1	1			3.				
4.	1 1 1 1 1		1 1 1 1 1				4.				
R. SIGNIFICANT PERSON(S)	5.77		<u> </u>	T. SIGN	VIFICAN	CE					
1.				Two st	tory br	ick commercial bu	ilding with multiple	e entries and a flat ro	oof. The second		
2.				floor h	nas six	sash windows. O	n the first floor the	ere are three entranc	es, one on the		
2.								the corner also cover entrance. Both visibl			
3.						windows.					
S. SIGNIFICANT EVENT DATE(S)											
1.											
2.					e Cont	inuation Sheet					

	Come	of Soring + 70	00 Block	97	S. Sandania	(1105 19, 9	. }	
2. A. ARCHITECT/BUILDER/DESIGNER	Z/ENGINEER	1 3 3		:7	7		) -	
1.		2.			3			
2.b. ARCHITECTURAL STYLE				2.C. VE	ERNACULAR TYPE			
Commerical				67 Mul	Itiple Entry with [	Display Windows		
2.D. CONSTRUCTION DATE	2.E. ALTERATION DATE				-			
(CIRCA) 1920	1. c.1960	2		2		4	-	
		2.		3.		4.	5.	
2.F. RECONSTRUCTION DATE (CIRCA)	2.G. DATE MOVED	2.H. DESTRUCTION DATE		2.I. C	OWNER'S NAME & AD	DRESS (IF DIFFERENT)		
2.J. HISTORIC FUNCTION				I				
1. 02 COMMERCE/TRADE	2.		3.			4.		5.
2.K. HISTORIC SUBFUNCTION								
1.	2.	3.			4.		5.	
2.L. NO. OF ANCILLARY STRUCTURES	2.M. RESOURCE	TYPE		2	2.N. STORIES			
	BUILDING	SITE STRUCTU	RE OBJEC	т 1	ı <b>.</b>	2.		3.
2.O. STRUCTURAL SYSTEMS	2.P. EXTERI	OR WALL MATERIALS		2.Q.	. OTHER MATERIALS			
1.	1. 8" brick			1.		3.		
2.	2.			2.		4.		
2.R. ROOF SHAPES	2.S. ROOF MA	TERIALS		2.T.	ROOF FEATURES			,,,,,,,,,,,,,,,,,,,,,,,,,,,,,,,,,,,,,,,
1. FT Flat	1.			1.		4.		
						2.U. FOUNDATION MATERIA	ALS	
2.	2.			2.		1. Cont. Wall		
				<u> </u>				
3.	3.			3.		2. Concrete		
2.V. PORCHES						2.W. PLAN		
1.	2.	<u> </u>	3.	TION O	F ENVIRONMENT AN	OUTPUI DINCC		
2.X. FURTHER DESCRIPTION			Z.T. DESCRIP	TION O	F LINVIKONMENT AN	D OO I BUILDINGS		
2.Z. SOURCES OF INFORMATION	PREPARED BY				ORGANIZATION			DATE
	Lauren Miller,	Sam Sampson, Debora	ah Peters		Southeast Misso	uri State University		May 11, 2006





MISSOURI HISTOR	IC PROPERTY I	NVENT	ርር -  ብ TORY FORM	45-0	(0·0	59				
REFERENCE NUMBER		Α.	HISTORIC NAME							
B. COUNTY		C.	OTHER NAME (S)							
031 Cape Gira	rdeau									
D. ADDRESS				E. CITY F. VICI			F. VICINITY	(	G. RESTRICTED	H. ACREAGE
707 Broadway		,				Girardeau				
I. SECTION	J. TOWNSHIP	K. RANG	GE L. SPANISH LANG	D GRAN	Т	M. QUARTER SECTI	ONS	N. OWN	NERSHIP	
06	31	15						⊠ PRI\ 	/ate 🗌 local 🗌 s (ed	TATE  FEDERAL
O. AGENCY(S)								•		
1.						2.				
P. UTM ZONE	EASTING		NORTHING		US	GGS QUADRANGLE	Q. A	AREA(S) O	F SIGNIFICANCE/CONT	EXT(S)
1.			1111	/			1.			
2.	1 1 1 1 1		1 1 1 1	/			2.			
3.	1 1 1 1 1		1 1 1 1	/			3.			
4.	1 1 1 1 1		1 1 1 1 1				4.			
R. SIGNIFICANT PERSON(S)				T. SI	GNIFICAN	ICE				
1.									entries and a gradu	
2.				story	/ has fiv	e one over one wi	ndows. The	first floo	band with dentils. or has a cement fac sed central entry a	gade with two
3.			. ,	larye	recess	ed glass display v	viridows with	a recess	sed central entry a	nd a side door.
S. SIGNIFICANT EVENT DATE(	S)									
1.				<del>  _ ,</del>	San Corr	tinatian Chast				
2.					see Con	tinuation Sheet				

MO 780-1257 (5-92) MISSOURI DEPARTMENT OF NATURAL RESOURCES HISTORIC PRESERVATION DEPARTMENT

P.O. BOX 176 JEFFERSON CITY, MO 65102

2. A. ARCHITECT/BUILDER/DESIGNER	/ENGINEER	-	5				
1.		2.		3	3.		_
2.b. ARCHITECTURAL STYLE			2.C. \	ERNACULAR TYPE			
			67 Mu	ultiple Entry with D	Display Windows		
2.D. CONSTRUCTION DATE	2.E. ALTERATION DATE						
(CIRCA) 1920	1.	2.	3.		4.	5.	
2.F. RECONSTRUCTION DATE (CIRCA)	2.G. DATE MOVED	2.H. DESTRUCTION DAT	E 2.I.	OWNER'S NAME & ADI	DRESS (IF DIFFERENT)	-	
2.J. HISTORIC FUNCTION							
1. 02 COMMERCE/TRADE	2.		3.		4.		5.
2.K. HISTORIC SUBFUNCTION						<del></del>	
1.	2.	3.		4.		5.	
2.L. NO. OF ANCILLARY STRUCTURES	2.M. RESOURCE	TYPE		2.N. STORIES			
	⋈ BUILDING	SITE STRUCTU		1.	2.		3.
2.O. STRUCTURAL SYSTEMS	2.P. EXTERIO	OR WALL MATERIALS		Q. OTHER MATERIALS			<u>J.</u>
1.	1. Brick		1.		3.		
2.	2.		2.		4.		
2.R. ROOF SHAPES	2.S. ROOF MA	TERIALS	2.1	. ROOF FEATURES		<del>-</del>	
1. FT Flat	1.		1.		4.		
2					2.U. FOUNDATION MATERIAL	_S	
2.	2.		2.		1. Concrete		
3.	3.		3.		2.		
2.V. PORCHES			<b></b>		2.W. PLAN		
1. 2.X. FURTHER DESCRIPTION	2.		3.	OF ENVIRONMENT AN	RC Rectangle		
ZIA. TORTHER DESCRIPTION			Z.II. DESCRIPTION	O. LITTINOTHILLIAI AIN			
2.Z. SOURCES OF INFORMATION	PREPARED BY			ORGANIZATION			DATE
	Lauren Miller,	Sam Sampson, Debo	rah Peters	Southeast Misso	uri State University	:	May 11, 2006



## CG-AS-0/0-060 MISSOURI HISTORIC PROPERTY INVENTORY FORM

REFERENCE NUMBER		1	HISTORIC NAME  9 Broadway								
B. COUNTY		C. (	OTHER NAME (S)								
031 Cape Girard	eau	Anı	nie Kates								
D. ADDRESS					E. CITY	TTY F. VI		Y	G. RESTRICTED	H. ACREAGE	
709 Broadway					Cape (	Girardeau					
I. SECTION	J. TOWNSHIP	K. RANG	GE L. SPANISH	H LAND GRAI	ID GRANT M. QUARTER SECTIONS N. OWNERSHIP					<u> </u>	
6	31	14							RIVATE   LOCAL   S	TATE   FEDERAL	
O. AGENCY(S)	· · · · · · · · · · · · · · · · · · ·						<del></del>	1			
1.						2.					
P. UTM ZONE	EASTING		NORTHING		US	GS QUADRANGLE	Q. /	AREA(S)	OF SIGNIFICANCE/CONT	EXT(S)	
1.	1 1 1 1 1		/ / /	/ /			1.	030 A	rchitecture		
2.	/ / / / /		1 1 1	1 1				050.0			
2.		<del></del>					2.	050 C	ommerce		
3.	1 1 1 1 1		/ / /	/ /			3.				
4	1 1 1 1 1		/ / /	/ /			4.				
R. SIGNIFICANT PERSON(S)			<u></u>	T. S	IGNIFICAN	ICE	<u> </u>			· · · · · · · · · · · · · · · · · · ·	
1.					uo stoni	44 × 90 commoveis	al etmietine u	uith fla	t roof and a white pa	ninted bride	
									. First story front is o		
2.				a pa	ainted w	nite pillar, with a gl	lass door on	each s	side of the pillar. An	entrance to the	
3.	The	ere are si	x, boarded up wind	dows painted	d white	e front lower floor o on the front of the	second story				
C. CICAUTICAANT DUTAIT DATE(C)									nay be pressed meta		
S. SIGNIFICANT EVENT DATE(S)					work on the top of the building. The sign is flat and reads Annie Kates - A Consignment-Resale Shop.						
1. 2.					See Continuation Sheet						
۷.		see con	unuauon Sneet								

2. A. ARCHITECT/BUILDER/DESIGNE	R/ENGINEER		9						
1.		2.			3.				
2.b. ARCHITECTURAL STYLE			2.0	. VERNACULAR TYPE					
62 Commercial Style			69	Other vernecular co	ommercial building				
2.D. CONSTRUCTION DATE (CIRCA)	2.E. ALTERATION DATE								
1920	1.	2.	3.		4.	5.			
2.F. RECONSTRUCTION DATE (CIRCA)	2.G. DATE MOVED	2.H. DESTRUCTION DAT	E 2.	.I. OWNER'S NAME & A	DDRESS (IF DIFFERENT)				
(cind)			R	Richard E. Miller-Trust/ Mary Miller					
2.J. HISTORIC FUNCTION									
1. 02 COMMERCE/TRADE	2. 011	DOMESTIC	3.		4.		5.		
2.K. HISTORIC SUBFUNCTION									
1.	2.	3.		4.		5.			
2.L. NO. OF ANCILLARY STRUCTURES				2.N. STORIES					
		SITE STRUCT	URE   OBJECT	1. 2	2.		3.		
2.0. STRUCTURAL SYSTEMS	2.P. EXTER	OR WALL MATERIALS		2.Q. OTHER MATERIAL	S				
1. LB Load bearing brick	1. LB Brick			1. 20 Wood	3.				
2.	2.			2. 71 Glass	4.				
2.R. ROOF SHAPES	2.S. ROOF MA	ATERIALS		2.T. ROOF FEATURES					
1. FT Flat	1. 63 Aspł	nalt		1.	4.				
2.	2.			2.	2.U. FOUNDATION MATER	RIALS			
۷.	۷.			۷.	1. 65 Concrete				
3.	3.			3.	2.				
2.V. PORCHES			_		2.W. PLAN				
RS Rear Stair  2.X. FURTHER DESCRIPTION	2.		3. 2.Y. DESCRIPTION	ON OF ENVIRONMENT A	ND OUTBUILDINGS				
2.Z. SOURCES OF INFORMATION	PREPARED BY			ORGANIZATION			DATE		
	Deborah Pete	ers & Sam Sampson		Southeast Missouri State University			April 1, 2006		



REFERENCE NUMBER		I	TORIC NAME oadway						
D. COUNTY		C OTH	ED NIAME (C)						
B. COUNTY		C. OIH	ER NAME (S)						
031 Cape Girard	leau	Broady	way Prescriptions						
D. ADDRESS				E. CITY		F. VICINITY	G. RESTRICTED	H. ACREAGE	
710 Broadway			Cape Girardeau						
I. SECTION	J. TOWNSHIP	K. RANGE	L. SPANISH LAND	GRANT	M. QUARTER SECTION	ONS N. C	WNERSHIP		
06	31	14					RIVATE   LOCAL   S	STATE   FEDERAL	
O. AGENCY(S)									
1.					2.				
P. UTM ZONE	EASTING	N	ORTHING	US	GS QUADRANGLE	Q. AREA(S	) OF SIGNIFICANCE/CON	TEXT(S)	
1.	1 1 1 1 1		1 1 1 1 1	<i>'</i>		1 050 0	Commerce		
1.						1. 050 0	- Commerce		
2.			1 1 1 1 1	′		2. <b>150</b> H	Health/ Medicine		
3.	1 1 1 1 1		1 1 1 1 1	′		3.			
4.	1 1 1 1 1		1 1 1 1 1			4.			
R. SIGNIFICANT PERSON(S)				T. SIGNIFICAN	CE				
1.				This one-story pharmacy is an L-shape building with white siding. The roof is flat					
2.		with a mansard façade covered with wooden shingles. There are four gabled dormers on the front side of the mansard façade and three along the side. There are							
3.	two bay windows on either side of the entrance. Also on the front side of the building is a double-hung, multi-pane window with shutters. There are three windows covered with shutter along the side of the building.								
S. SIGNIFICANT EVENT DATE(S)				a covered with structed dioring the state of the building.					
1.									
2.				See Cont	tinuation Sheet				

2. A. ARCHITECT/BUILDER/DESIGNER	t/ENGINEER								
1.	2	2.		3					
2.b. ARCHITECTURAL STYLE			2.C. V	/ERNACULAR TYPE					
80 Other			61 Fal	lse Front					
2.D. CONSTRUCTION DATE (CIRCA)	2.E. ALTERATION DATE		<u></u>						
1930	1.	2.	3.		4. 5.				
2.F. RECONSTRUCTION DATE (CIRCA)	2.G. DATE MOVED 2.H.	DESTRUCTION DATE	2.I. (	OWNER'S NAME & ADD	DRESS (IF DIFFERENT)				
2.J. HISTORIC FUNCTION									
1. 02 COMMERCE/TRADE	2. 12 HEALT	TH CARE	3.		4.	5.			
2.K. HISTORIC SUBFUNCTION									
1. 2. 12D Medical Business 3. 4. 5.									
2.L. NO. OF ANCILLARY STRUCTURES	2.M. RESOURCE TYPE			2.N. STORIES					
	⊠ BUILDING □ S	SITE STRUCTURE	ОВЈЕСТ	1.	2.	3.			
2.O. STRUCTURAL SYSTEMS	2.P. EXTERIOR WA	ALL MATERIALS	2.0	Q. OTHER MATERIALS		<u> </u>			
1. UD Undetermined	1. 92 Vinyl		1.	1. 71 Glass 3.					
2.	2. 22 Shingle Deco	prative	2.	2. 4.					
2.R. ROOF SHAPES	2.S. ROOF MATERIA	LS	2.T	. ROOF FEATURES					
1. FT Flat	1.		1.	DR Dormer	4.				
2.	2.		2.		2.U. FOUNDATION MATERIALS  1.				
3.	3.		3.		2.				
2.V. PORCHES 1.	2		3.		2.W. PLAN LS L-shape				
2.X. FURTHER DESCRIPTION	2.	2.Y.		OF ENVIRONMENT AND					
2.Z. SOURCES OF INFORMATION	PREPARED BY			ORGANIZATION		DATE			
Tax Forms	Chelsea Pogorelac	& Amanda Russell		Southeast Missouri State University April 12,					





MISSOURI HISTORIC PROPERTY INVENTORY FORM					Y FORM			CG-AS	-016	5-0	02	:	
REFERENCE NUI			1		RIC NAME								
B. COUNTY			C	C. OTHER	NAME (S)	'	····		<del></del>		····		
031 Cape Girardeau River City Coin & Jewle					y Coin & Jewlery								
D. ADDRESS					E. CITY F. V			/ICINITY	,	G. RESTRICTED	H. ACREAGE		
713 Broadwa	ıy					Ca	pe G	irardeau					
I. SECTION		J. TOWNSHIP	K. RA	NGE	L. SPANISH LAND	GRANT		M. QUARTER SECTI	IONS		N. O	VNERSHIP	
6		31	14								_	RIVATE   LOCAL   :	STATE   FEDERAL
O. AGENCY(S)													
1.								2.					
P. UTM ZONE		EASTING		NOR	THING		US	GS QUADRANGLE		Q. A	REA(S)	OF SIGNIFICANCE/CON	TEXT(S)
1.		/ / / / /	/	,	'				·	1.	030 Aı	chitecture	
2.		1 1 1 1	/	/	1 1 1 1					2.	050 C	ommerce	
3.		/ / / / /	1	,	'					3.			
4.		1 1 1 1 1		/	/ / / /					4.			
R. SIGNIFICAN	T PERSON(S)					T. SIGNIF	ICAN	CE					
1.						A one story, commercial building; front is multicolored brick with a recessed entry.  Glass door entrance on the western most portion of the façade; to the left of the door							
2.					is a large glass display window, two over two. Above the recessed door and window is a band of spindle work that runs horizontally. Above the band on the east and west								
3.				ends of the façade are two ornate vents. Roofline is stepped with modern Spanish ceramic tiles in the center.									
S. SIGNIFICAN	T EVENT DATE(S)						_						
1.							<u> </u>	· · · · · · · · · · · · · · · · · · ·					******
2.						☐ See	Cont	inuation Sheet					

MO 780-1257 (5-92) MISSOURI DEPARTMENT OF NATURAL RESOURCES HISTORIC PRESERVATION DEPARTMENT

P.O. BOX 176 JEFFERSON CITY, MO 65102

713 Broadwa 2. A. ARCHITECT/BUILDER/DESIGNER/ENGINEER 1. 2. 3. 2.b. ARCHITECTURAL STYLE 2.C. VERNACULAR TYPE Commercial 66 Artistic Front 2.D. CONSTRUCTION DATE 2.E. ALTERATION DATE (CIRCA) 1. 1986 1920 3. 2.F. RECONSTRUCTION DATE 2.G. DATE MOVED 2.H. DESTRUCTION DATE 2.I. OWNER'S NAME & ADDRESS (IF DIFFERENT) (CIRCA) Oda W. Jones 2.J. HISTORIC FUNCTION 1. 02 COMMERCE/TRADE 2. 3. 2.K. HISTORIC SUBFUNCTION 2.M. RESOURCE TYPE 2.L. NO. OF ANCILLARY STRUCTURES 2.N. STORIES BUILDING SITE STRUCTURE OBJECT 2.Q. OTHER MATERIALS 2.O. STRUCTURAL SYSTEMS 2.P. EXTERIOR WALL MATERIALS LB Load bearing brick 1. 30 Brick 1. 71 Glass 3. 2. 2. 2. 20 Wood 2.R. ROOF SHAPES 2.S. ROOF MATERIALS 2.T. ROOF FEATURES 1. FT Flat 1. 01 None Listed 1. 2.U. FOUNDATION MATERIALS 2. 2. 2. 1. 65 Concrete 3. 3. 2. 3. 2.V. PORCHES 2.W. PLAN 2.X. FURTHER DESCRIPTION 2.Y. DESCRIPTION OF ENVIRONMENT AND OUTBUILDINGS

ORGANIZATION

Southeast Missouri State University

DATE

April 3, 2006

2.Z. SOURCES OF INFORMATION

Tax Records/Site visit

PREPARED BY

Deborah Peters & Sam Sampson



REFERENCE NUMBER		1	TORIC NAME roadway		t and the second of the second					
B. COUNTY		C. OTH	HER NAME (S)							
031 Cape Gira	irdeau									
D. ADDRESS		E. CITY			TY	G. RESTRICTED	H. ACREAGE			
714 Broadway				Cape	Girardeau					
I. SECTION	J. TOWNSHIP K	. RANGE	NGE L. SPANISH LAND GRAN		M. QUARTER SECTION	ONS	N. OWNERSHIP			
6	31	14						IVATE   LOCAL   S	TATE   FEDERAL	
O. AGENCY(S)  1.					2.		•			
P. UTM ZONE	EASTING	TN	IORTHING	Τυ	SGS QUADRANGLE	l o.	AREA(S)	OF SIGNIFICANCE/CONT	EXT(S)	
1.	1 1 1 1 1		1 1 1 1 1		•			ealth/Medicine	(•)	
2.	1 1 1 1 1		1 1 1 1 1			2.	050 Cc	ommerce		
3.	1 1 1 1 1		1 1 1 1 1			3. 030 Architecture				
4.	1 1 1 1 1		/ / / / /			4.				
R. SIGNIFICANT PERSON(S)			Т.	SIGNIFICA	NCE	-				
1.				This medical office builiding has a Spanish Colonial Revival Façade. The builiding is constructed of red brick, while the façade is light tan. The entrance on the far left						
2.	si	de is flank	ed by two brick pill	lars that ext	tend abo	ove the roofline. The a central portion wi	ere is also a			
3.				indows. T	here is a large sash	n window in	between	n two diamond pane	e windows. The	
S. SIGNIFICANT EVENT DATE(S)				roof is flat, but the façade creates the illusion of a traditional Spanish Colonial Revival roof with the use of terra cotta shingles.						
1.			<u>_</u> _	7 0 0						
2.				☐ See Continuation Sheet						

2. A. ARCHITECT/BUILDER/DESIGNER	R/ENGINEER						·			
1.		2.			3	3.				
2.b. ARCHITECTURAL STYLE				2.C. V	/ERNACULAR TYPE					
55 Spanish Colonial Reviva	al (Front)		6	61 False Front						
2.D. CONSTRUCTION DATE (CIRCA)	2.E. ALTERATION DATE									
1930	1.	2.		3.		4.	5.			
2.F. RECONSTRUCTION DATE (CIRCA)	2.G. DATE MOVED	2.H. DESTRUCTION DAT	TE	2.I. (	OWNER'S NAME & AD	DRESS (IF DIFFERENT)	-			
2.J. HISTORIC FUNCTION						<u> </u>				
1. 12 HEALTH CARE	2. 02	COMMERCE/TRADE	3.			4.		5.		
2.K. HISTORIC SUBFUNCTION										
1. 12D Medical Office	2. 02A Busin	ess 3.		4.		5.				
2.L. NO. OF ANCILLARY STRUCTURES	2.M. RESOURC	E TYPE			2.N. STORIES					
	BUILDING	SITE STRUCT	URE OBJEC		1. 1	2.		3.		
2.O. STRUCTURAL SYSTEMS	2.P. EXTER	IOR WALL MATERIALS			Q. OTHER MATERIALS		······································	J.		
1. UD Undetermined	1. 30 Brick			1. 62 Terra Cotta 3.						
2.	2.			2. 4.						
2.R. ROOF SHAPES	2.S. ROOF M	ATERIALS		2.T	. ROOF FEATURES					
1. FT Flat	1.			1.		4.				
2.	2.			2.		<ol> <li>2.U. FOUNDATION MATERIA</li> <li>65 Concrete</li> </ol>	ALS			
3.	3.			3.		2.				
2.V. PORCHES 1.	3	55.0	3			2.W. PLAN LS L-shape				
2.X. FURTHER DESCRIPTION	2.		3. 2.Y. DESCRIPT	TION C	OF ENVIRONMENT AN	<u> </u>				
2.Z. SOURCES OF INFORMATION	PREPARED BY				ORGANIZATION			DATE		
Tax Forms	Chelsea Pogo	orelac & Amanda Russ	ell		Southeast Misso	uri State University		April 3, 2006		



CG-AS-010-064

PILOSOOKI IIISTOKI	CIIIOI FIXII T	14 A P. 14 I	OKI I OKII				· · · · · · · · · · · · · · · · · · ·				
REFERENCE NUMBER		Α.	HISTORIC NAME								
D. COUNTY			OT 150 11115 (C)								
B. COUNTY		C. C	OTHER NAME (S)								
031 Cape Girard	leau	C.R	R. Wenskay								
D. ADDRESS		E. CIT	Υ	F. VICINITY	G. RESTRICTED	H. ACREAGE					
715 Broadway				Cape	Girardeau						
I. SECTION	J. TOWNSHIP	K. RANG	GE L. SPANISH LAND	GRANT	M. QUARTER SECTI	ONS N	OWNERSHIP				
							PRIVATE LOCAL S	STATE TEDERAL			
06	31	14					] MIXED	· · · · · · · · · · · · · · · · · · ·			
O. AGENCY(S)											
1.					2.						
P. UTM ZONE	EASTING		NORTHING		USGS QUADRANGLE	Q. ARE	(S) OF SIGNIFICANCE/CONT	TEXT(S)			
	/ / / / /			,							
1.						1.					
	/ / / / /			,							
2.	, , , , ,			′		2.					
3.				,							
3.			/ / / /	/		3.					
	/ / / / /		/ / / / /			4					
4.			/ / / / /			4.					
R. SIGNIFICANT PERSON(S)				T. SIGNIFIC	ANCE						
1.				Ttwo story	brick commerical b	uildina built c.19	20. The first story is a	commerical			
				Ttwo story brick commerical building built c.1920. The first story is a commerical store with a two large display windows that cover most of the first story walls, but							
2.					also angle in. In the center of these display windows are recessed doors to each of						
3.					the two businesses that are located within this building. An awnig covers the display windows and recessed entry. Glass door to the left of display window with transom						
S. SIGNIFICANT EVENT DATE(S)					above. On the upper floor there are seven evenly spaced single over single pane windows across the front. The lower portion of the building was updated around						
1.					1970, and the apartment was updated in 1965.						
2.				☐ See Continuation Sheet							
2.											

2 A ADCLUTECT/DUTY DED/DECYCNE	D/FAICTAIRED						
2. A. ARCHITECT/BUILDER/DESIGNER	KENGINEER						
1.	2.		3.				
2.b. ARCHITECTURAL STYLE		2.C. VERNA	ACULAR TYPE				
Commerical							
2.D. CONSTRUCTION DATE (CIRCA)	2.E. ALTERATION DATE	Access of the second se					
1920	1. ~1965 2.	3.	4.	5.			
2.F. RECONSTRUCTION DATE (CIRCA)	2.G. DATE MOVED 2.H. DESTRUCTION DAT	E 2.I. OWN	er's name & address (if different)				
2.J. HISTORIC FUNCTION							
1. 02 COMMERCE/TRADE	2. 01 DOMESTIC	3.	4.	5.			
2.K. HISTORIC SUBFUNCTION							
1.	2. 3.		4.	5.			
2.L. NO. OF ANCILLARY STRUCTURES 2.M. RESOURCE TYPE 2.N. STORIES							
	BUILDING SITE STRUCT	URE OBJECT 1.	2.	3.			
2.O. STRUCTURAL SYSTEMS	2.P. EXTERIOR WALL MATERIALS	2.Q. OT	HER MATERIALS				
1.	1. 8" brick	1.	1. 3.				
2.	2.	2.	2. 4.				
2.R. ROOF SHAPES	2.S. ROOF MATERIALS	2.T. RO	OF FEATURES				
1. FT Flat	1.	1.	4.				
2.	2.	2.	2.U. FOUNDATION MA	TERIALS			
			1. Cont. Wall				
3.	3.	3.	2. Concrete				
2.V. PORCHES 1.	2	3.	2.W. PLAN				
2.X. FURTHER DESCRIPTION	2.		VIRONMENT AND OUTBUILDINGS				
2.Z. SOURCES OF INFORMATION	PREPARED BY	ORG	GANIZATION	DATE			
	Sam Sampson and Deborah Peters	Sou	utheast Missouri State University				



CG-AS-010-045

REFERENCE NUMBER		1	A. HISTORIC NAME 718 Broadway							
B. COUNTY		C. C	OTHER NAME (S)							
031 Cape Girard	leau									
D. ADDRESS				E. CITY	TY F. VICINI		G. RESTRICTED	H. ACREAGE		
718 Broadway				Cape (	Girardeau 🔲					
I. SECTION	J. TOWNSHIP	K. RANGE	E L. SPANISH LAND	GRANT	M. QUARTER SECTION	ONS N.	OWNERSHIP			
6	31	14					PRIVATE LOCAL S	TATE   FEDERAL		
O. AGENCY(S)										
1.					2.					
P. UTM ZONE	EASTING		NORTHING	US	GS QUADRANGLE	Q. AREA(S) OF SIGNIFICANCE/CONTEXT(S)				
1.	1 1 1 1 1		1 1 1 1	/		1. 050	1. 050 Commerce			
2.	1 1 1 1 1		1 1 1 1 1	/		2. 030	Architecture			
3.	1 1 1 1 1		1 1 1 1	/		3.				
4.	1 1 1 1 1		1 1 1 1 1			4.				
R. SIGNIFICANT PERSON(S)				T. SIGNIFICANCE						
1.				This two-story commercial building has two store display fronts. The fronts are						
2.	TYPE	identical with window displays that have recessed entries. The building is brick, but front portion is covered with stucco. There are six double-hung windows across the front that are triple pane above and single pane below and arched at the top. The								
3.				side gabled		eting with a she	d addition to the rear.			
S. SIGNIFICANT EVENT DATE(S)				commercial	on the letter letter	That aparament				
1.										
2.		☐ See Continuation Sheet								

2. A. ARCHITECT/BUILDER/DESIGNER	/ENGINEER								
1.		2.			3.				
2.b. ARCHITECTURAL STYLE			2.C.	2.C. VERNACULAR TYPE					
80 Other			67 M	ultiple Entry with	Display Windows				
2.D. CONSTRUCTION DATE (CIRCA)	2.E. ALTERATION DATE				· · · · · · · · · · · · · · · · · · ·				
1926	1.	2.	3.		4.	5.			
2.F. RECONSTRUCTION DATE (CIRCA)	2.G. DATE MOVED	2.H. DESTRUCTION DA	TE 2.I.	OWNER'S NAME & AD	DDRESS (IF DIFFERENT)				
2.J. HISTORIC FUNCTION		•	•						
1. 02 COMMERCE/TRADE	2. 01 [	DOMESTIC	3.		4.		5.		
2.K. HISTORIC SUBFUNCTION									
1. 02E Speciality Store 2. 01B Multiple Dwellings 3. 4. 5.									
2.L. NO. OF ANCILLARY STRUCTURES	2.M. RESOURC	E TYPE		2.N. STORIES					
	BUILDING	SITE STRUCT	TURE OBJECT	1. 2	2.		3.		
2.O. STRUCTURAL SYSTEMS	2.P. EXTER	IOR WALL MATERIALS		Q. OTHER MATERIALS			<u>J.</u>		
1. UD Undetermined	1. 30 Brick		1.	1. 71 glass 3.					
2.	2. 61 Stucco		2.	2. 4.					
2.R. ROOF SHAPES	2.S. ROOF MA	ATERIALS	2.	2.T. ROOF FEATURES					
1. GB Gable	1. 50 Meta	al	1.		4.				
2. SB Saltbox	2.		2.		2.U. FOUNDATION MATERIALS  1.				
3.	3.		3.		2.				
2.V. PORCHES 1.	2.	<u> </u>	3.		2.W. PLAN RC Rectangle				
2.X. FURTHER DESCRIPTION	۷.			OF ENVIRONMENT AN	<u> </u>				
2.Z. SOURCES OF INFORMATION	PREPARED BY			ORGANIZATION			DATE		
Tax Forms	Chelsea Pogo	orelac & Amanda Russ	ell	Southeast Misso	ouri State University		April 3, 2006		





CG-AS-010-0666

REFERENCE NUMBER	721 Broadway							
B. COUNTY		C. 01	THER NAME (S)		and a second sec			
031 Cape Girard	leau							
D. ADDRESS				E. CITY	•	F. VICINITY	G. RESTRICTED	H. ACREAGE
721 Broadway				Cape	e Girardeau			
I. SECTION	J. TOWNSHIP	K. RANGE	L. SPANISH LAND	GRANT	M. QUARTER SECTION	ONS	N. OWNERSHIP	
6	31	14					PRIVATE LOCAL MIXED	STATE   FEDERAL
O. AGENCY(S)								
1.					2.		W	· · · · · · · · · · · · · · · · · · ·
P. UTM ZONE	EASTING		NORTHING	U	SGS QUADRANGLE	Q. AF	REA(S) OF SIGNIFICANCE/CO	NTEXT(S)
1.				/		1. C	050 Commerce	
2.	1 1 1 1 1		1 1 1 1 1	/				
2.						2.		
3.				/		3.		
4.	/ / / / /		1 1 1 1 1			4.		
R. SIGNIFICANT PERSON(S)				T. SIGNIFICA	NCE			
1.							with blond brick design to bers 1921 centered in b	
2.				parapet top	s the façade. Fron	t bay consist (	of three large display wi west of the doors is ano	indows to the east
3.		display wind	dow. Transom light	s above the de	oors and smaller display from the roofline to just	window.		
S. SIGNIFICANT EVENT DATE(S)		display wind	dows. Vertical pane	eling is betwee	n the plate glass and th	e upper brick East		
1.		side of building is red brick, with four symetrical 3x3 windows that are placed 3/4 way up from the foundation.						
2.				☐ See Con	tinuation Sheet			
				1				

2. A. ARCHITECT/BUILDER/DESIGNER/ENGINEER											
1.		2.		3	3.						
2.b. ARCHITECTURAL STYLE			2.C.	VERNACULAR TYPE							
73 Art Deco			66 Ar	rtistic Front							
2.D. CONSTRUCTION DATE (CIRCA)	2.E. ALTERATION DATE		· · · · · · · · · · · · · · · · · · ·			· · · · · · · · · · · · · · · · · · ·					
	1.	2.	3.		4.	5.					
2.F. RECONSTRUCTION DATE (CIRCA)	2.G. DATE MOVED	2.H. DESTRUCTION DAT	E 2.I.	OWNER'S NAME & AD	DDRESS (IF DIFFERENT)						
(cand)			Em	mett & Marion You	ung / 1513 Sylvan Lane,	/ Cape					
2.J. HISTORIC FUNCTION											
1. 02 COMMERCE/TRADE	2.		3.		4.		5.				
2.K. HISTORIC SUBFUNCTION											
1.	2.	3.		4.		5.					
2.L. NO. OF ANCILLARY STRUCTURES	2.M. RESOURC	E TYPE		2.N. STORIES							
	BUILDING	SITE STRUCT	URE 🗌 OBJECT	1. 1	2.		3.				
2.O. STRUCTURAL SYSTEMS	2.P. EXTERI	OR WALL MATERIALS	2.0	Q. OTHER MATERIALS							
1. LB Load bearing brick	1. 30 Brick		1.	71 Glass	3.						
2.	2.		2.	20 Wood	4.						
2.R. ROOF SHAPES	2.S. ROOF MA	ATERIALS	2.	T. ROOF FEATURES							
1. FT Flat	1. 63 Asph	alt	1.		4.						
2.	2.		2.		2.U. FOUNDATION MATER	RIALS					
					1. 65 Concrete						
3.	3.		3.		2.						
2.V. PORCHES					2.W. PLAN						
2.X. FURTHER DESCRIPTION	2.		3. 2.Y. DESCRIPTION	OF ENVIRONMENT AN	D OUTBUILDINGS						
			27.7 2235147 13017	- mirraren min An							
2.Z. SOURCES OF INFORMATION	PREPARED BY			ORGANIZATION			DATE				
Tax Form/site visit	Deborah Pete	ers & Sam Sampson		Southeast Misson	uri State University		April 3, 2006				



CG-AS-010-067

REFERENCE NUMBER			A. HISTORIC NAME 724 Broadway							
B. COUNTY		C. 0	OTHER NAME (S)							
031 Cape Girard	eau	Dol	Illar General Store							
D. ADDRESS				E. CITY		F. VICINITY	G. RESTRICTED	H. ACREAGE		
724 Broadway				Cape Girardeau						
I. SECTION	J. TOWNSHIP	K. RANG	E L. SPANISH LAND	O GRANT	M. QUARTER SECTION	ONS	N. OWNERSHIP			
6	31	14					□ PRIVATE    □ LOCAL    □ S     □ MIXED	STATE   FEDERAL		
O. AGENCY(S)										
1.					2.					
P. UTM ZONE	NORTHING	US	GS QUADRANGLE	Q. AR	EA(S) OF SIGNIFICANCE/CON	TEXT(S)				
1.	1 1 1 1 1		1111	1		1. 0	50 Commerce			
2.	1 1 1 1 1		/ / / / /	/		2. 0	30 Architecture			
3.	1 1 1 1 1		1 1 1 1	/		3.				
4.	1 1 1 1 1		1 1 1 1 1			4.				
R. SIGNIFICANT PERSON(S)			•	T. SIGNIFICAN	CE	•				
1.							roof. The building is con			
2.				structure. T	here are two glass	doors in the	y window that covers the center of the display wind			
3.		an aluminun	n awning the width	i or the front s	ide.					
S. SIGNIFICANT EVENT DATE(S)										
1.										
2.				☐ See Continuation Sheet						

724 Broadway 2. A. ARCHITECT/BUILDER/DESIGNER/ENGINEER 1. 2. 3. 2.b. ARCHITECTURAL STYLE 2.C. VERNACULAR TYPE 80 Other 64 Single Entry with display windows 2.D. CONSTRUCTION DATE 2.E. ALTERATION DATE (CIRCA) 1940 1. 3. 2. 4. 5. 2.G. DATE MOVED 2.F. RECONSTRUCTION DATE 2.H. DESTRUCTION DATE 2.I. OWNER'S NAME & ADDRESS (IF DIFFERENT) (CIRCA) 2.J. HISTORIC FUNCTION 1. 02 COMMERCE/TRADE 5. 2. 3. 4.

2.K. HISTORIC SUBFUNCTION					
1. 02F Department Store	2. 3.		4.	5	
2.L. NO. OF ANCILLARY STRUCTURES	2.M. RESOURCE TYPE		2.N. STORIES		1.11
	BUILDING □ SITE □ STRUCT		1 1	2.	3.
2.O. STRUCTURAL SYSTEMS	2.P. EXTERIOR WALL MATERIALS	2.0	Q. OTHER MATERIALS		
1. UD Undetermined	1. 30 Brick	1.	71 Glass	3.	
2.	2.	2.	55 Aluminum	4.	
2.R. ROOF SHAPES	2.S. ROOF MATERIALS	2.	T. ROOF FEATURES	-	
1. FT Flat	1.	1.		4.	
2.	2.	2.		<ol> <li>2.U. FOUNDATION MATERIALS</li> <li>65 Concrete</li> </ol>	
3.	3.	3.		2.	
2.V. PORCHES	2		_	2.W. PLAN RC Rectangle	
AW Awning     Z.X. FURTHER DESCRIPTION	2.	3.	OF ENVIRONMENT ANI		· · · · · ·
EM TONTIEN DESCRIPTION		Z DESCRIPTION	O. E.IVINOIREIT AII	00.001201100	
2.Z. SOURCES OF INFORMATION	PREPARED BY		ORGANIZATION		DATE

Southeast Missouri State University

April 3, 2006

Chelsea Pogorelac & Amanda Russel

Tax Forms

# DOLLAR GENERAL





## C G-AS-010-068 MISSOURI HISTORIC PROPERTY INVENTORY FORM

REFERENCE NUMBER			LUCTORIC MANE			······································	····		-			
KEFEKENCE NUMBEK		Α.	HISTORIC NAME									
B. COUNTY		C. (	OTHER NAME (S)									
031 Cape Girard	eau	Nike	colaos Sakarelos									
D. ADDRESS					E. CITY	CITY F. VI			G. RESTRICTED	H. ACREAGE		
729 -731 Broadway					Cape (	Girardeau						
I. SECTION	J. TOWNSHIP	K. RANG	GE L. SPANISH	L. SPANISH LAND GRANT			ONS	N. OV	/NERSHIP			
									IVATE   LOCAL   S	TATE   FEDERAL		
06	31	15							IXED	TATE TEDERAL		
O. AGENCY(S)												
1.						2.						
P. UTM ZONE	EASTING		NORTHING		US	GS QUADRANGLE	Q. A	REA(S)	OF SIGNIFICANCE/CONT	EXT(S)		
	/ / / / /		/ / /	/ /								
1.			<u> </u>	, , 			1.					
	/ / / / /			, ,								
2.	, , , , ,		' ' '	, ,			2.					
			, , ,					. ,		· · · · · · · · · · · · · · · · · · ·		
3.	/ / / / /		/ / /	/ /			3.					
4	1 1 1 1 1		/ / /	/ /			4.					
R. SIGNIFICANT PERSON(S)			<u> </u>	T. S	IGNIFICAN	CE						
							11.31. 1. 11.	. 4004				
1.									). There are two re There is a display w			
2.		-							transom covered in			
									portion of the building			
3.						e west of the other tive gabled awning.						
S. SIGNIFICANT EVENT DATE(S)									n the upper half and			
						the lower.		3	- <b>F</b> F			
2.												
۷.					see con	tinuation Sheet						

729-731 Broadway

2. A. ARCHITECT/BUILDER/DESIGNER/EN	IGINEER			3			
1.		2.		:	3.		
2.b. ARCHITECTURAL STYLE			2.C.	VERNACULAR TYPE			
Commerical							
2.D. CONSTRUCTION DATE 2.E (CIRCA)	. ALTERATION DATE						
1920 1.	c.1960	2.	3.		4.	5.	
2.F. RECONSTRUCTION DATE 2.C (CIRCA)	G. DATE MOVED	2.H. DESTRUCTION DAT	TE 2.I.	OWNER'S NAME & AD	DDRESS (IF DIFFERENT)		
2.J. HISTORIC FUNCTION		1		-	· · · · · · · · · · · · · · · · · · ·	· · · · · · · · · · · · · · · · · · ·	
1. 02 COMMERCE/TRADE	2.		3.		4.		5.
2.K. HISTORIC SUBFUNCTION							
1.	2.	3.		4.		5.	
2.L. NO. OF ANCILLARY STRUCTURES	2.M. RESOURCE	E TYPE		2.N. STORIES			
	BUILDING	SITE STRUCT	TURE   OBJECT	1	2.		3.
2.0. STRUCTURAL SYSTEMS	2.P. EXTERIO	OR WALL MATERIALS	2	.Q. OTHER MATERIALS		···	<u>J.</u>
1.	1. 8" brick		1	•	3.		
2.	2.		2		4.		
2.R. ROOF SHAPES	2.S. ROOF MA	TERIALS	2	.T. ROOF FEATURES			
1. FT Flat	1.		1		4.		
2.	2				2.U. FOUNDATION MATERI	ALS	
. Z.	2.		2	•	1. Cont. Wall		
3.	3.		3		2. Concrete		
2.V. PORCHES			_		2.W. PLAN		
2.X. FURTHER DESCRIPTION	2.		3.  2.Y. DESCRIPTION	OF ENVIRONMENT AN	I OUTBUILDINGS		
2.Z. SOURCES OF INFORMATION	PREPARED BY			ORGANIZATION			DATE
	Ellen Ryan, Sa	am Sampson, Debora	h Peters	Southeast Misso	ouri State University		



CG-AS-010-069

	<u> </u>								
reference number			HISTORIC NAME  3 Broadway						
		/3	o biodattay						
B. COUNTY		C. (	OTHER NAME (S)						
031 Cape Girard	deau								
D. ADDRESS				I E CP		E MICHIEDA	G. RESTRICTED	H. ACREAGE	
				E. CIT		F. VICINITY	G. RESTRICTED	n. ACREAGE	
733 Broadway	T			Cape					
I. SECTION	J. TOWNSHIP	K. RANG	GE L. SPANISH LAND	GRANT	M. QUARTER SECTION		WNERSHIP		
6	31	14				⊠ PI	RIVATE   LOCAL   S 1IXED	TATE  FEDERAL	
O. AGENCY(S)									
1.					2.				
P. UTM ZONE	EASTING		NORTHING	U	SGS QUADRANGLE	Q. AREA(S)	OF SIGNIFICANCE/CONT	EXT(S)	
1.	1 1 1 1 1		11111	,		1.			
			/ / / / /						
2.						2.			
3.	1 1 1 1 1		/ / / / /	,		3.			
	1 1 1 1 1		1 1 1 1 1			4.			
4. R. SIGNIFICANT PERSON(S)				T. SIGNIFICA	NCE				
				One shows h		ildina with flat wast	i and display window	e to west and	
1.							and display window Decorative brickwor		
2.					ows and the rooflin			•	
3.									
S. SIGNIFICANT EVENT DATE(S									
1.									
2.				☐ See Continuation Sheet					
			1						

2. A. ARCHITECT/BUILDER/DESIGNER/	ENGINEER		J					
1.	2.			3	3.			
2.b. ARCHITECTURAL STYLE			2.C. \	VERNACULAR TYPE				
Commercial								
2.D. CONSTRUCTION DATE (CIRCA)	2.E. ALTERATION DATE							
	1. 2.		3.		4. 5			
2.F. RECONSTRUCTION DATE (CIRCA)	2.G. DATE MOVED 2.H. DESTRUC	CTION DATE	2.I. OWNER'S NAME & ADDRESS (IF DIFFERENT)					
1930			Verr	non Landgraf/1865	5 N. Kingshighway/Cape			
2.J. HISTORIC FUNCTION								
1. 02 COMMERCE/TRADE	2.	3.			4.	5.		
2.K. HISTORIC SUBFUNCTION								
1.	2.	3		4.		5.		
2.L. NO. OF ANCILLARY STRUCTURES	2.M. RESOURCE TYPE			2.N. STORIES				
	BUILDING SITE	STRUCTURE OBJECT	СТ	1.	2.	3.		
2.O. STRUCTURAL SYSTEMS	2.P. EXTERIOR WALL MATER	RIALS	2.0	Q. OTHER MATERIALS		<u></u>		
1. LB Load bearing brick	1. 30 Brick		1.	20 Wood	3.			
2.	2. 71 Glass		2.		4.			
2.R. ROOF SHAPES	2.S. ROOF MATERIALS		2.1	r. Roof Features				
1. FT Flat	1. 63 Asphalt		1.		4.			
2.	2.		2.		2.U. FOUNDATION MATERIALS			
۷.	۷.		<u></u>		1. 65 Concrete			
3.	3.		3.		2.			
2.V. PORCHES					2.W. PLAN			
2.X. FURTHER DESCRIPTION	2.	3.	OTTON (	OF ENVIRONMENT AND	D OUTBUILDINGS			
2.A. FURTHER DESCRIPTION		Z.T. DESCRIP	- I TON (	OF CINNTRONMENT AND	D OO LOUILDINGS			
2.Z. SOURCES OF INFORMATION	PREPARED BY			ORGANIZATION		DATE		
	Sam Sampson and Debora	h Peters	Southeast Missouri State University May 11, 2006					



CG. AS-010-070

1120000112 1120101121	011/01 21/11 2	IVV EIV I	OKITOKI	<u> </u>							
REFERENCE NUMBER			HISTORIC NAME 5 Broadway								
		/35	o bioadway								
B. COUNTY		C. (	OTHER NAME (S)								
			011121(11111112 (0)								
031 Cape Girard	eau										
D. ADDRESS		•			E. CITY	TY F. VICINITY		'	G. RESTRICTED	H. ACREAGE	
735 Broadway					Cape (	Girardeau 🔲					
I. SECTION	J. TOWNSHIP	K. RANG	GE L. SPANIS	SH LAND G	AND GRANT M. QUARTER SECTIONS N. OWNERSHIP						
								⊠ pri	VATE LOCAL S	TATE T FEDERAL	
6	31	14							XED		
O. AGENCY(S)											
1.						2.					
P. UTM ZONE	EASTING		NORTHING		US	GS QUADRANGLE	Q. Al	REA(S) C	OF SIGNIFICANCE/CONT	EXT(S)	
	/ / / / /		1 / /	/ /							
1.							1. (	050 Cor	mmerce		
			1 / /	1 1							
2.							2.				
3.	/ / / / /			, ,			3.				
5.	, , , , ,			, ,			3.				
			, , ,								
4.			/ / /	/ /			4.				
R. SIGNIFICANT PERSON(S)				Т	. SIGNIFICAN	ICE					
1.				A	one story.	brick commercial t	building with	stucco	façade and recesse	ed central	
				—— е	ntrance and	d angled glass disp	lay windows.	Flat, d	lecorative roofline v	vith a	
2.									rthwest side of build		
3.									glass block windows southwest end of th		
						sash window.		,,, ,,,,			
S. SIGNIFICANT EVENT DATE(S)											
1.											
2.	· · · · · · · · · · · · · · · · · · ·			[2	See Con	tinuation Sheet					

2. A. ARCHITECT/BUILDER/DESIGNE	A. ARCHITECT/BUILDER/DESIGNER/ENGINEER									
1.		2.			3	3.				
2.b. ARCHITECTURAL STYLE			2.0	. VE	ERNACULAR TYPE	_				
62 Commercial			64	Sing	gle Enry w/displa	y windows				
2.D. CONSTRUCTION DATE (CIRCA)	2.E. ALTERATION DATE									
1948	1.	2.	3.			4.	5.			
2.F. RECONSTRUCTION DATE (CIRCA)	2.G. DATE MOVED	2.H. DESTRUCTION DA	TE 2.	.I. O	OWNER'S NAME & AD	DRESS (IF DIFFERENT)				
(CINCA)			E	.J. 8	& R. Maxine Mitch	nell 2215 Brookwood,	Cape Gir			
2.J. HISTORIC FUNCTION										
1. 02 COMMERCE/TRADE	2.		3.			4.		5.		
2.K. HISTORIC SUBFUNCTION										
1.	2.	3.			4.		5.			
2.L. NO. OF ANCILLARY STRUCTURES	2.M. RESOURC	E TYPE		2.	.N. STORIES					
	⊠ BUILDING	SITE STRUC	TURE OBJECT	1.	<b>1</b>	2.		3.		
2.O. STRUCTURAL SYSTEMS	2.P. EXTER	IOR WALL MATERIALS		2.Q.	OTHER MATERIALS					
1. LB Load bearing brick	1. 61 Stucco	)		1.	71 Glass	3.				
2.	2. 30 Brick			2.		4.				
2.R. ROOF SHAPES	2.S. ROOF M	ATERIALS		2.T.	ROOF FEATURES					
1. FT Flat	1. 63 Aspl	nalt		1.		4.				
2.	2.			2.		2.U. FOUNDATION MATE	ERIALS			
2.	۷.			<u> </u>		1. 65 Concrete				
3.	3.			3.		2.				
2.V. PORCHES						2.W. PLAN				
1. 2.X. FURTHER DESCRIPTION	2.		3.	N OF	F ENVIRONMENT ANI	O OUTBUILDINGS				
E.A. TONTHEN DESCRIPTION			2.11. DESCRIPTIO	/1 <b>1</b> Of	LENTINOMINEM AND	O O O I DOILDINGS				
2.Z. SOURCES OF INFORMATION	PREPARED BY				ORGANIZATION			DATE		
Tax Forms/Site Visit	Deborah Pete	ers & Sam Sampson		!	Southeast Missou	uri State University		April 3, 2006		





MISSOURI HIST	ORIC PROPERTY I	NVEN1	C&・AS	,-010-	071							
REFERENCE NUMBER		1	HISTORIC NAME O Broadway			-						
B. COUNTY	,	C.	OTHER NAME (S)	NAME (S)								
031 Cape (	Girardeau	Do	wntown Sinclair									
D. ADDRESS	· · · · · · · · · · · · · · · · · · ·			E. C	ITY	F. VICINITY	G. RESTRICTED	H. ACREAGE				
740 Broadway				Cap								
I. SECTION	J. TOWNSHIP	K. RANG	GE L. SPANISH LAND	GRANT	M. QUARTER SECT	TIONS	N. OWNERSHIP					
6	31	14					□ PRIVATE □ LOCAL □     ■ MIXED	STATE FEDERAL				
O. AGENCY(S)			***************************************		2.							
P. UTM ZONE	EASTING NORTHING			USGS QUADRANGLE Q.			REA(S) OF SIGNIFICANCE/O	CONTEXT(S)				
1.	1 1 1 1 1				1. 050 Commerc							
2.	1 1 1 1 1		1 1 1 1	1		2.	030 Architecture					
3.	11111		1111	/		3.						
4.	1 1 1 1 1		1 1 1 1 1			4.						
R. SIGNIFICANT PERSON(	(S)			T. SIGNIFI	CANCE							
1.							brick and is an irregul					
2.				of the bu	ilding is newer than	the back porti	corner edge cut away on. The front has a gl white garage doors alo	ass display window				
3.			building.	The third garage d	loor is in the o	lder portions that appe	ars to be at higher					
S. SIGNIFICANT EVENT D.		elevation. The roof is flat, but the front has a mansard roof façade covered with decorative shingles.										
2.			☐ See Continuation Sheet									

MO 780-1257 (5-92) MISSOURI DEPARTMENT OF NATURAL RESOURCES **HISTORIC PRESERVATION DEPARTMENT** 

P.O. BOX 176 JEFFERSON CITY, MO 65102

2. A. ARCHITECT/BUILDER/DESIGNER,	'ENGINEER		3				
1.		2.			3.		
2.b. ARCHITECTURAL STYLE			2.C.	. VERNACULAR TYPE			
80 Other			69 (	Other Vernacular Co	ommercial Building		
2.D. CONSTRUCTION DATE (CIRCA)	2.E. ALTERATION DATE						· · · · · · · · · · · · · · · · · · ·
	1. 1986	2.	3.		4.	5.	
2.F. RECONSTRUCTION DATE (CIRCA)	2.G. DATE MOVED	2.H. DESTRUCTION DA	TE 2.1	I. OWNER'S NAME & AL	DDRESS (IF DIFFERENT)		
2.J. HISTORIC FUNCTION							
1. 02 COMMERCE/TRADE	2.		3.		4.		5.
2.K. HISTORIC SUBFUNCTION							
1.	2.	3.		4.		5.	
2.L. NO. OF ANCILLARY STRUCTURES	2.M. RESOURCE	TYPE		2.N. STORIES			
	BUILDING	SITE STRUCT	URE OBJECT	1. 1	2.		3.
2.O. STRUCTURAL SYSTEMS	2.P. EXTERI	OR WALL MATERIALS	2	2.Q. OTHER MATERIAL			
1. UD Undetermined	1. 30 Brick			1. 71 Glass	3.		
2.	2.			2. 22 Shingle dec	orative 4.		
2.R. ROOF SHAPES	2.S. ROOF MA	TERIALS	[ 2	2.T. ROOF FEATURES			
1. FT Flat	1.			1.	4.		
2.	2.			2.	2.U. FOUNDATION MATERIA	ALS	
۷.	2.		4	<b>~.</b>	1. 65 Concrete		<del></del>
3.	3.		:	3.	2.		
2.V. PORCHES					2.W. PLAN IR Irregular		
1.     2.X. FURTHER DESCRIPTION	2.		3. 2.Y. DESCRIPTION	N OF ENVIRONMENT AN	<u> </u>		
2.Z. SOURCES OF INFORMATION	PREPARED BY			ORGANIZATION			DATE
Tax Forms	Chelsea Pogo	relac & Amanda Russ	ell	Southeast Misso	ouri State University		April 3, 2006



REFERENCE NUMBER  A. HISTORIC NAME SBC Building									
B. COUNTY		с. отн	ER NAME (S)						
031 Cape Girardeau Corner of Broadway a				Ellis St.					
D. ADDRESS				E. CITY	,	F. VICINITY	G. RESTRICTED	H. ACREAGE	
800 Broadway				Cape	Girardeau				
I. SECTION	J. TOWNSHIP	K. RANGE	L. SPANISH LAND	GRANT	M. QUARTER SECTION	ONS	N. OWNERSHIP	<u> </u>	
6	31	14					⊠ PRIVATE □ LOCAL □ □ MIXED	STATE   FEDERAL	
O. AGENCY(S)									
1.					2.				
P. UTM ZONE	EASTING	N	ORTHING	U	SGS QUADRANGLE	Q. AR	REA(S) OF SIGNIFICANCE/CON	ITEXT(S)	
1.	1 1 1 1 1		1 1 1 1 1			1. 0	30 Architecture		
2.	1 1 1 1 1		1 1 1 1 1			2. 0	50 Commerce		
3.	1 1 1 1 1		1 1 1 1 1				060 Communications		
4	1 1 1 1 1		1 1 1 1 1		<u></u>	4.			
R. SIGNIFICANT PERSON(S)		L		T. SIGNIFICA	NCE				
1. 2.				This two-story commercial building is constructed of tan brick. The front of the building is divided into two portions. The portion on the west side has a door on the far left that is recessed. Above the door there are slate panels that extend up to the flat roof. The rest of the wall is brick with vertical stripes between that are slate panels with a single pane window at the first and second floors. There are eight windows across each floor. The portion on the east side of the front is brick with no					
3.									
S. SIGNIFICANT EVENT DATE(S)				windows across each hoor. The portion of the east side of the horizontal railing. The east side of the building has the alternating vertical slate panels and brick sections with a door in the					
1.				center.					
2.				☐ See Continuation Sheet					

800 Brondway

2. A. ARCHITECT/BUILDER/DESIGNER/ENGINEER								
1.		2.		<b>3.</b> •				
2.b. ARCHITECTURAL STYLE				2.C. VERNACULAR TYPE				
62 Commercial Style								
2.D. CONSTRUCTION DATE	2.E. ALTERATION DATE							
(CIRCA) 1960	1. 1970	2. 1980		3.	4.	5.		
2.F. RECONSTRUCTION DATE (CIRCA)	2.G. DATE MOVED	2.H. DESTRUCTION DA	TE	2.I. OWNER'S NAME & AD	DDRESS (IF DIFFERENT)			
(CINCA)								
2.J. HISTORIC FUNCTION	<u> </u>	<u> </u>						
1.	2.		3.		4.	5.		
10 INDUSTRY/PROCESSING/E			J.		т.	J.		
2.K. HISTORIC SUBFUNCTION								
1. 10E Communication Facili	ity2.	3.		4.		5.		
2.L. NO. OF ANCILLARY STRUCTURES	S 2.M. RESOURC	E TYPE		2.N. STORIES				
<b> </b> 	BUILDING	SITE STRUCT	TURE OBJECT	г   1. 2	2.	3.		
2.O. STRUCTURAL SYSTEMS	2.P. EXTER	OR WALL MATERIALS		2.Q. OTHER MATERIALS		J.		
1. UD Undetermined	1. 30 Brick			1. 71 Glass 3.				
						· · · · · · · · · · · · · · · · · · ·		
2. 2.R. ROOF SHAPES	2. 45 Slate	TENTALC		2. 50 Metal 4.				
	2.S. ROOF M/	ATERIALS		2.T. ROOF FEATURES				
1. FT Flat	1.			1.	4.			
2.				2.	2.U. FOUNDATION MATER	IALS		
<b>4</b> .	۲.	Titoria.		2.	1.			
3.	3.			3.	2.			
2.V. PORCHES 2.W. PLAN 1. 2. 3. IR Irregular								
2.X. FURTHER DESCRIPTION				TON OF ENVIRONMENT AN				





## CG-AS-0/0-073 MISSOURI HISTORIC PROPERTY INVENTORY FORM

REFERENCE NUMBER			HISTORIC NAME adway Theatre							
			adway Theade							
B. COUNTY			OTHER NAME (S)							
S. C.			STITER NAME (5)							
031 Cape Girardeau										
D. ADDRESS				E. CITY			F. VICINITY		G. RESTRICTED	H. ACREAGE
807 Broadway					ape Gira	ardeau				
I. SECTION	J. TOWNSHIP	K. RANGE	E L. SPANISH LAND	GRANT	M	. QUARTER SECTION	ONS	N. OW	VNERSHIP	
									IVATE LOCAL S	TATE T EEDEDAL
06	31	14							IXED	TATE TIEDERAL
O. AGENCY(S)										
1.					2	•				
P. UTM ZONE	EASTING		NORTHING		USGS	QUADRANGLE	Q. A	REA(S)	OF SIGNIFICANCE/CONT	EXT(S)
	1 1 1 1 1		1							
1.							1.	120 - E	Intertainmet\Recrea	tion
	1 1 1 1 1									
2.	, , , , ,		' ' ' ' '				2.			
								*		
3.	/ / / / /						3.			
			, , , , ,							
4.	/ / / / /						4.			
R. SIGNIFICANT PERSON(S)				T. SIGNI	FICANCE					
1				This two story theatre, with a projected front and auditorium in the rear, is separated						
1.				into three sections with brick piers under a slip cover between each section. The						
2.				center of the building on the first floor has three double door entrances into the building with single pane transom above each door. Above the doors is a marquee that says "The Broadway Theatre". Above the marquee is vertical metal siding						
3.										
J.									side of the building	
S. SIGNIFICANT EVENT DATE(S)			glass do	or ente	erting into the b	uilding with a	glass	display window now	boarded up.	
1.				Above the door and window is vertical metal siding stretching to the roof line.						
2.				⊠ See	Continu	uation Sheet				
									_	

MO 780-1257 (5-92) MISSOURI DEPARTMENT OF NATURAL RESOURCES HISTORIC PRESERVATION DEPARTMENT

P.O. BOX 176 JEFFERSON CITY, MO 65102

867 Broadway 2. A. ARCHITECT/BUILDER/DESIGNER/ENGINEER 1. 2. 3. 2.b. ARCHITECTURAL STYLE 2.C. VERNACULAR TYPE 80 - Mixed 2.D. CONSTRUCTION DATE 2.E. ALTERATION DATE (CIRCA) 1920 1. 1960 1970 3. 5. 2.F. RECONSTRUCTION DATE 2.G. DATE MOVED 2.H. DESTRUCTION DATE 2.I. OWNER'S NAME & ADDRESS (IF DIFFERENT) (CIRCA) 2.J. HISTORIC FUNCTION 1. 08 RECREATION AND CULTURE 2. 3. 4. 5. 2.K. HISTORIC SUBFUNCTION 08A - Theatre 2.L. NO. OF ANCILLARY STRUCTURES 2.M. RESOURCE TYPE 2.N. STORIES 


 □
 □
 □
 □
 □
 □
 □
 □
 □
 □
 □
 □
 □
 □
 □
 □
 □
 □
 □
 □
 □
 □
 □
 □
 □
 □
 □
 □
 □
 □
 □
 □
 □
 □
 □
 □
 □
 □
 □
 □
 □
 □
 □
 □
 □
 □
 □
 □
 □
 □
 □
 □
 □
 □
 □
 □
 □
 □
 □
 □
 □
 □
 □
 □
 □
 □
 □
 □
 □
 □
 □
 □
 □
 □
 □
 □
 □
 □
 □
 □
 □
 □
 □
 □
 □
 □
 □
 □
 □
 □
 □
 □
 □
 □
 □
 □
 □
 □
 □
 □
 □
 □
 □
 □
 □
 □
 □
 □
 □
 □
 □
 □
 □
 □
 □
 □
 □
 □
 □
 □
 □
 □
 □
 □
 □
 □
 □
 □
 □
 □
 □
 □
 □
 □
 □
 □
 □
 □
 □
 □
 □
 □
 □
 □
 □
 □
 □
 □
 □
 □
 □
 □
 □
 □
 □
 □
 □
 □
 □
 □
 □
 □
 □
 □
 □
 □
 □
 □
 □
 □
 □
 □
 □
 □
 □
 □
 □
 □
 □
 □
 □
 □
 □
 □
 □
 □
 □
 □
 □
 □
 □
 □
 □
 □
 □
 □
 □
 □
 □
 □
 □
 □
 □
 □
 □
 □
 □
 □
 □
 □
 □
 □
 □
 □
 □
 □
 □
 □
 □
 □
 □
 □
 □
 □
 □
 □
 □
 □
 □
 □
 □
 □
 □
 □
 □
 □
 □
 □
 □
 □
 □
 □
 □
 □
 □
 □
 □
 □
 □
 □
 □
 □
 □
 □
 □
 □
 □
 □
 □
 □
 □
 □
 □
 □
 □
 □
 □
 □
 □
 □
 □
 □
 □
 □
 □
 □
 □
 □
 □
 □
 □
 □
 □
 □
 □
 □
 □
 □
 □
 □
 □
 □
 □
 □
 □
 □
 □
 □
 □
 □
 □
 □
 □
 □
 □
 □
 □
 □
 □
 □
 □
 □
 □
 □
 □
 □
 □
 □
 □
 □
 □
 □
 □
 □
 □
 □
 □
 □
 □
 □
 □
 □
 □
 □
 □
 □
 □
 □
 □
 □
 □
 □
 □
 □
 □
 □
 □
 2.Q. OTHER MATERIALS 2.O. STRUCTURAL SYSTEMS 2.P. EXTERIOR WALL MATERIALS 1. 1. 30 - Brick 1. Metal 2. 2. 2.R. ROOF SHAPES 2.S. ROOF MATERIALS 2.T. ROOF FEATURES 1. FT Flat 1. 2.U. FOUNDATION MATERIALS 2. SD Shed 2. 2. 1. 65 - Concrete 3. OT Other 3. 2. 3. 2.V. PORCHES 2.W. PLAN RC Rectangle 2.X. FURTHER DESCRIPTION 2.Y. DESCRIPTION OF ENVIRONMENT AND OUTBUILDINGS 2.Z. SOURCES OF INFORMATION **ORGANIZATION** PREPARED BY DATE Scottie Groff, Lauren Miller, and Liz Murphy Southeast Missouri State University 04-18-06

## MISSOURI HISTORIC BUILDING INVENTORY FORM - CONTINUATION SHEET

PAGE NO.

REFERENCE NUMBER	A. HISTORIC NAME	B. COUNTY	C. ADDRESS
	Broadway Theatre	031 Cape Girardeau	807 Broadway

On the first story of the east side are two small rectangular horizontal windows separated by wooden trim. Directly above the windows is the vertical metal siding stretching to the roof line of the building. The east elevation is visible from the street and is nothin but a brick walls. Toward the north end of the east elevation an outlined of what used to be a building is visible. The west elevation shows the theatre has a stepped roof as well as a shed type roof.





REFERENCE NUMBER	ERENCE NUMBER A. HISTORIC NAME							
B. COUNTY		C. OTHE	R NAME (S)	****				
031 Cape Girardeau 811-813 Broadway								
D. ADDRESS				E. CIT	Y	F. VICINITY	G. RESTRICTED	H. ACREAGE
811 Broadway				Саре	Girardeau			
I. SECTION	J. TOWNSHIP	K. RANGE	L. SPANISH LAND	GRANT	M. QUARTER SEC	TIONS	N. OWNERSHIP	
06	31	14					PRIVATE LOCAL C	STATE FEDERAL
O. AGENCY(S)								
1.					2.			
P. UTM ZONE	EASTING	NC	ORTHING		ISGS QUADRANGLE	Q. A	REA(S) OF SIGNIFICANCE/CO	NTEXT(S)
1.	1 1 1 1 1		1 1 1 1 1			1. (	050 - Commerce	
2.	1 1 1 1 1		/ / / / /			2.		
3.	1 1 1 1 1		1 1 1 1 1			3.		
4.	1 1 1 1 1		'			4.		
R. SIGNIFICANT PERSON(S)				T. SIGNIFICA	INCE			-
1.				A two story rectangular brick building with flat roof. The first floor is sparated into two shops. On the west side is a recessed pink paneled entry door with large display window with a blue sofit with pink trim. The east side of the building has a smaller display window with a blue sofit and pink trim and a brick foundation. The east side of the building has two glass entry doors with metal trim. To the west side of the doors are two large recessed display windows with a trim between. The second story				
2.								
3.								
S. SIGNIFICANT EVENT DATE(S)				has four ed	ually spaced 1/1	double hung wi	indows with a brick segn	nental arch.
1.				Above the windows are four equally spaced recessed brick rectangles with a vent in the center.				
2.				☐ See Co	ntinuation Sheet			

2. A. ARCHITECT/BUILDER/DESIGNE	R/ENGINEER							
1.	2.			3.				
2.b. ARCHITECTURAL STYLE				2.C. VERNACULAR TYPE				
			67 - 1	Multiple entry with	n Display Windows			
2.D. CONSTRUCTION DATE	2.E. ALTERATION DATE							
(CIRCA) 1930	1.	2.	3.		4.	5.		
2.F. RECONSTRUCTION DATE (CIRCA)	2.G. DATE MOVED	2.H. DESTRUCTION DATE	2.I.	OWNER'S NAME & AD	DDRESS (IF DIFFERENT)			
2.J. HISTORIC FUNCTION	<u> </u>					***************************************		
1. 02 COMMERCE/TRADE	2.		3.		4.		5.	
2.K. HISTORIC SUBFUNCTION								
1.	2.	3.		4.		5.		
2.L. NO. OF ANCILLARY STRUCTURES	2.M. RESOURCE	TYPE		2.N. STORIES			· -	
	⋈ BUILDING	SITE STRUCTUR	RE 🗌 OBJECT	1. 2	2.		3.	
2.O. STRUCTURAL SYSTEMS	2.P. EXTERIO	R WALL MATERIALS		Q. OTHER MATERIALS			J.	
1.	1. 30 - Brick		1.		3.			
2.	2.		2.		4.			
2.R. ROOF SHAPES	2.S. ROOF MAT	ERIALS	2.	T. ROOF FEATURES				
1. FT Flat	1.		1.	1. 4.				
2.	2.			2.U. FOUNDATION MATERIALS 2. 1. 65 - Concrete				
3.	3.		3.		2.			
2.V. PORCHES	3		3		2.W. PLAN RC Rectangle			
				3. RC Rectangle DESCRIPTION OF ENVIRONMENT AND OUTBUILDINGS				
2.Z. SOURCES OF INFORMATION	PREPARED BY			ORGANIZATION DA			DATE	
	Scottle Groff, Lauren Miller, and Liz Murhpy			Southeast Missouri State University April			April 18, 2006	



#### MISSOURI HISTORIC PROPERTY INVENTORY FORM REFERENCE NUMBER A. HISTORIC NAME B. COUNTY C. OTHER NAME (S) 031 Cape Girardeau 815-817 Broadway D. ADDRESS E. CITY F. VICINITY G. RESTRICTED H. ACREAGE 817 Broadway Cape Girardeau I. SECTION J. TOWNSHIP K. RANGE L. SPANISH LAND GRANT M. QUARTER SECTIONS N. OWNERSHIP □ PRIVATE □ LOCAL □ STATE □ FEDERAL 06 31 14 O. AGENCY(S) 1. 2. P. UTM ZONE **EASTING** NORTHING USGS OUADRANGLE Q. AREA(S) OF SIGNIFICANCE/CONTEXT(S) 1 1 1 1 1 1 1 1 1 1 1. 050 - Commerce 1. 2. 3. 3. 1 1 1 1 1 1 1 1 1 1 4. R. SIGNIFICANT PERSON(S) T. SIGNIFICANCE 1. A rectangular two story brick building with parapet roof with caps and a false front. First story is separated into two stores. West side of first story has a single door 2. entrance with side lights and three display windows with brick foundations on each side. East side of the first story has a single display window on the west side of the 3. entry door which has shigle awning. Second story has five equally spaced 1/1 double hung windows with a brick segmental arch on the top. Above the windows are five S. SIGNIFICANT EVENT DATE(S) equally spaced recessed brick rectangles with a small vent in the center. In the parapet roof are three equally spaced recessed brick rectangles with a small cut out

MO 780-1257 (5-92) MISSOURI DEPARTMENT OF NATURAL RESOURCES HISTORIC PRESERVATION DEPARTMENT

1. 2.

> P.O. BOX 176 JEFFERSON CITY, MO 65102

2. A. ARCHITECT/BUILDER/DESIGNER/ENGINEER								
1.	2.			3.				
2.b. ARCHITECTURAL STYLE				2.C. VERNACULAR TYPE				
			61					
2.D. CONSTRUCTION DATE	2.E. ALTERATION DAT	<b>E</b>						
(CIRCA)		<del>-</del>						
1930	1.	2.	3.		4.	5.		
2.F. RECONSTRUCTION DATE (CIRCA)	2.G. DATE MOVED	2.H. DESTRUCTION DA	TE 2.I.	OWNER'S NAME & AD	DDRESS (IF DIFFERENT)			
(and )								
2.J. HISTORIC FUNCTION		<u> </u>						
1. 02 COMMERCE/TRADE	2.		3.		4.	5.		
2.K. HISTORIC SUBFUNCTION								
1.	2.	3.		4.		5.		
2.L. NO. OF ANCILLARY STRUCTURES	2.M. RESOURC	E TYPE		2.N. STORIES				
	BUILDING	SITE STRUCT	TURE OBJECT	1. 2	2.	3.		
2.O. STRUCTURAL SYSTEMS	2.P. EXTER	IOR WALL MATERIALS		Q. OTHER MATERIALS		J.		
1.	1. 30 - Brick	ζ	1.	1. 3.				
2.	2.		2.	2. 4.				
2.R. ROOF SHAPES	2.S. ROOF M	ATERIALS	2.	T. ROOF FEATURES				
1. PR Parapet	1.		1.		4.			
					2.U. FOUNDATION MATERIALS			
2.			2.		1. 65 - Concrete			
3.	3.		3.		2.			
	J.,							
2.V. PORCHES  1. AW Awning	2.		3.		2.W. PLAN RC Rectangle			
				2.Y. DESCRIPTION OF ENVIRONMENT AND OUTBUILDINGS				
2.Z. SOURCES OF INFORMATION	PREPARED BY			ORGANIZATION	DATE			
Scottie Groff, Lauren Miller, and Liz Murphy			z Murphy	Southeast Missouri State University April 18, 2006				

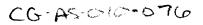
## MISSOURI HISTORIC BUILDING INVENTORY FORM - CONTINUATION SHEET

PAGE NO.

REFERENCE NUMBER	A. HISTORIC NAME	B. COUNTY	C. ADDRESS				
		031 Cape Girardeau					
in the center. The west elevation is two stories tall with three brick chimneysFirst story has an entrance door now boarded up on the north end of the elevation followed by a string of windows. Second story of the elevation has 1/1 double hung windows with stone sills stretching down the length of the building.							







REFERENCE NUMBER	HISTORIC NAME ber Whirpool							
B. COUNTY		c. c	OTHER NAME (S)					
031 Cape Girard	leau	Gra	ce Cafe					
D. ADDRESS				E. CI	TY	F. VICINITY	G. RESTRICTED	H. ACREAGE
818 Broadway				Сар	e Girardeau			n/a
I. SECTION	J. TOWNSHIP	K. RANGE	E L. SPANISH LAND	D GRANT	M. QUARTER SECTI	ONS N. C	OWNERSHIP	
6	31	14					PRIVATE LOCAL S	STATE   FEDERAL
O. AGENCY(S)		34						
1. n/a			2. n/a					
P. UTM ZONE	EASTING		NORTHING		USGS QUADRANGLE	Q. AREA(S	) OF SIGNIFICANCE/CONT	TEXT(S)
1.						1. 050 (	Commerce	
2.	1 1 1 1 1		1111	/		2. 030 /	Architecture	
3.	1 1 1 1 1		1 1 1 1	/		3.		
4.	1 1 1 1 1		1 1 1 1 1			4.		
R. SIGNIFICANT PERSON(S)				T. SIGNIFIC	CANCE			
1.				A one-sto	ry brick structure. Ha	as a parapet exten	ding above a flat roof	fline. There is a
2.		windows.	Recessed entryway	with display windo	und the entryway and ws on both sides. En	tryway has		
3.		- transom II	gnts and side lights.	Above the store r	ame is a square cera	mic tile.		
S. SIGNIFICANT EVENT DATE(S)		1						
1.								
2.								

818 Broadway 2. A. ARCHITECT/BUILDER/DESIGNER/ENGINEER 1. 2. 3. 2.b. ARCHITECTURAL STYLE 2.C. VERNACULAR TYPE 12 Spanish Revival 64 single entry with displaly windows 2.D. CONSTRUCTION DATE 2.E. ALTERATION DATE (CIRCA) 1930 1. 3. 2. 4. 5. 2.F. RECONSTRUCTION DATE 2.G. DATE MOVED 2.H. DESTRUCTION DATE 2.I. OWNER'S NAME & ADDRESS (IF DIFFERENT) (CIRCA) 2.J. HISTORIC FUNCTION 1. 02 COMMERCE/TRADE 2. 3. 4. 5. 2.K. HISTORIC SUBFUNCTION 02G restaurant 2.L. NO. OF ANCILLARY STRUCTURES 2.M. RESOURCE TYPE 2.N. STORIES 

 □
 BUILDING
 □
 SITE
 □
 STRUCTURE
 □
 OBJECT
 □
 OBJECT
 □
 □
 □
 □
 □
 □
 □
 □
 □
 □
 □
 □
 □
 □
 □
 □
 □
 □
 □
 □
 □
 □
 □
 □
 □
 □
 □
 □
 □
 □
 □
 □
 □
 □
 □
 □
 □
 □
 □
 □
 □
 □
 □
 □
 □
 □
 □
 □
 □
 □
 □
 □
 □
 □
 □
 □
 □
 □
 □
 □
 □
 □
 □
 □
 □
 □
 □
 □
 □
 □
 □
 □
 □
 □
 □
 □
 □
 □
 □
 □
 □
 □
 □
 □
 □
 □
 □
 □
 □
 □
 □
 □
 □
 □
 □
 □
 □
 □
 □
 □
 □
 □
 □
 □
 □
 □
 □
 □
 □
 □
 □
 □
 □
 □
 □
 □
 □
 □
 □
 □
 □
 □
 □
 □
 □
 □
 □
 □
 □
 □
 □
 □
 □
 □
 □
 □
 □
 □
 □
 □
 □
 □
 □
 □
 □
 □
 □
 □
 □
 □
 □
 □
 □
 □
 □
 □
 □
 □
 □
 □
 □
 □
 □
 □
 □
 □
 □
 □
 □
 □
 □
 □
 □
 □
 □
 □
 □
 □
 □
 □
 □
 □
 □
 □
 □
 □
 □
 □
 □
 □
 □
 □
 □
 □
 □
 □
 □
 □
 □
 □
 □
 □
 □
 □
 □
 □
 □
 □
 □
 □
 □
 □
 □
 □
 □
 □
 □
 □
 □
 □
 □
 □
 □
 □
 □
 □
 □
 □
 □
 □
 □
 □
 □
 □
 □
 □
 □
 □
 □
 □
 □
 □
 □
 □
 □
 □
 □
 □
 □
 □
 □
 □
 □
 □
 □
 □
 □
 □
 □
 □
 □
 □
 □
 □
 □
 □
 □
 □
 □
 □
 □
 □
 □
 □
 □
 □
 □
 □
 □
 □
 □
 □
 □
 □
 □
 □
 □
 □
 □
 □
 □
 □
 □
 □
 □
 □
 □
 □
 □
 □
 □
 □
 □
 □
 □
 □
 □
 □
 □
 □
 □
 □
 □
 □
 □
 □
 □
 □
 □
 □
 □
 □
 □
 □
 □
 □
 □
 □
 □
 □
 2.O. STRUCTURAL SYSTEMS 2.O. OTHER MATERIALS 2.P. EXTERIOR WALL MATERIALS **UD** Undetermined 1. 30 brick 1. 71 glass 2. 2. 2.R. ROOF SHAPES 2.S. ROOF MATERIALS 2.T. ROOF FEATURES 1. FT Flat 1. 2.U. FOUNDATION MATERIALS 2. 2. 2. 3. 3. 3. 2. 2.V. PORCHES 2.W. PLAN RC Rectangle 1. 2.Y. DESCRIPTION OF ENVIRONMENT AND OUTBUILDINGS 2.X. FURTHER DESCRIPTION 2.Z. SOURCES OF INFORMATION PREPARED BY ORGANIZATION DATE Amanda Russell and Cheslea Pogorelac Southeast Missouri State University April 18, 2006 tax forms



CG AS-010-077

#### **MISSOURI HISTORIC PROPERTY INVENTORY FORM** REFERENCE NUMBER A. HISTORIC NAME C. OTHER NAME (S) B. COUNTY Cape Girardeau 031 D. ADDRESS E. CITY F. VICINITY G. RESTRICTED H. ACREAGE 821 A, B, C, D Broadway Cape Girardeau I. SECTION J. TOWNSHIP K. RANGE L. SPANISH LAND GRANT M. QUARTER SECTIONS N. OWNERSHIP ☑ PRIVATE ☐ LOCAL ☐ STATE ☐ FEDERAL 06 31 14 O. AGENCY(S) 1. P. UTM ZONE **EASTING** NORTHING USGS QUADRANGLE Q. AREA(S) OF SIGNIFICANCE/CONTEXT(S) 1 1 1 1 1 1 1 1 1 1 1. 030 Architecture 1. 2. 3. 1 1 1 1 1 1 1 1 1 1 3. 1 1 1 1 1 1 1 1 1 1 4. R. SIGNIFICANT PERSON(S) T. SIGNIFICANCE The one story commercial building has a ceramic tiled cross gabled roof with two 1. prominent front facing gables. Each front gable is covered in vinyl siding and there is one rectangular window framed by shutters. The lower section is largely glass divided into individual spaces with brick columns. S. SIGNIFICANT EVENT DATE(S) 1. 2. ☐ See Continuation Sheet

MO 780-1257 (5-92) MISSOURI DEPARTMENT OF NATURAL RESOURCES HISTORIC PRESERVATION DEPARTMENT

2. A. ARCHITECT/BUILDER/DESIGNER	V/ENGINEER						
1.		2.			3.		
2.b. ARCHITECTURAL STYLE			2.C.	VERNACULAR TYPE			
			67 M	lultiple Entry with	Display Windows		
2.D. CONSTRUCTION DATE	2.E. ALTERATION DATE						
(CIRCA) 1950	1. 2004	2.	3.		4.	5.	
2.F. RECONSTRUCTION DATE (CIRCA)	2.G. DATE MOVED	2.H. DESTRUCTION DAT	E 2.I.	OWNER'S NAME & AD	DDRESS (IF DIFFERENT)		
2.J. HISTORIC FUNCTION		-					
1. 02 COMMERCE/TRADE	2.		3.		4.		5.
2.K. HISTORIC SUBFUNCTION			<u></u>				
1.	2.	3.		4.		5.	
2.L. NO. OF ANCILLARY STRUCTURES	2.M. RESOURCE	TYPE		2.N. STORIES			
	BUILDING	SITE STRUCT	URE 🗌 OBJECT	1 1	2.		3.
2.O. STRUCTURAL SYSTEMS	2.P. EXTERI	OR WALL MATERIALS	2	Q. OTHER MATERIALS			J.
1.	1. 30 Brick		1		3.		
2.	2. 92 Vinyl		2	•	4.		
2.R. ROOF SHAPES	2.S. ROOF MA	TERIALS	2.	T. ROOF FEATURES			
1. GB Gable	1. 70 Cera	mic Tile	1	•	4.		
2	1,		2		2.U. FOUNDATION MATERIA	LS	
2.	2.				1. 65 Concrete		
3.	3.		3		2.		
2.V. PORCHES 1.	· · · · · · · · · · · · · · · · · · ·		3.		2.W. PLAN RC Rectangle		
2.X. FURTHER DESCRIPTION	2.			OF ENVIRONMENT AN			
2.Z. SOURCES OF INFORMATION	PREPARED BY			ORGANIZATION			DATE
	Scottle Groff,	Lauren Miller, and Liz	Murphy	Southeast Misso	ouri State University		April 18, 2006



CG AS-010-078

#### MISSOURI HISTORIC PROPERTY INVENTORY FORM REFERENCE NUMBER A. HISTORIC NAME C. OTHER NAME (S) B. COUNTY Cape Girardeau 031 D. ADDRESS E. CITY F. VICINITY G. RESTRICTED H. ACREAGE Cape Girardeau 823 Broadway I. SECTION J. TOWNSHIP K. RANGE L. SPANISH LAND GRANT M. QUARTER SECTIONS N. OWNERSHIP ☑ PRIVATE ☐ LOCAL ☐ STATE ☐ FEDERAL 06 31 14 O. AGENCY(S) 1. P. UTM ZONE **EASTING** NORTHING USGS QUADRANGLE Q. AREA(S) OF SIGNIFICANCE/CONTEXT(S) 1 1 1 1 1 1 1 1 1 1 1. 030 Architecture 1. 2. 3. 3. 1 1 1 1 1 1 1 1 1 1 4. R. SIGNIFICANT PERSON(S) T. SIGNIFICANCE The two story commercial building is composed of brick and is rectangular in shape. 1. The building is capped by a flat roof. The second story has a large rectangular 2. window with five smaller panes framing the larger opening. The second story also has patterned brick work covering what appears to be former window openings. The 3. first story includes a glass store front capped by a line of vertical bricks. S. SIGNIFICANT EVENT DATE(S) 2. ☐ See Continuation Sheet

MO 780-1257 (5-92) MISSOURI DEPARTMENT OF NATURAL RESOURCES HISTORIC PRESERVATION DEPARTMENT

2. A. ARCHITECT/BUILDER/DESIGNE	R/ENGINEER						
1.		2.			3.		
2.b. ARCHITECTURAL STYLE			2.C.	VERNACULAR TYPE			
			67 M	ultiple Entry with	Display Windows		
2.D. CONSTRUCTION DATE (CIRCA)	2.E. ALTERATION DATE						
1960	1.	2.	3.		4.	5.	
2.F. RECONSTRUCTION DATE (CIRCA)	2.G. DATE MOVED	2.H. DESTRUCTION DAT	E 2.I.	OWNER'S NAME & AL	DDRESS (IF DIFFERENT)		
2.J. HISTORIC FUNCTION							
1. 02 COMMERCE/TRADE	2.		3.		4.		5.
2.K. HISTORIC SUBFUNCTION							
1.	2.	3.		4.		5.	
2.L. NO. OF ANCILLARY STRUCTURES	2.M. RESOURC	E TYPE		2.N. STORIES			
	BUILDING	SITE STRUCT	URE OBJECT	1. 2	2.		3.
2.O. STRUCTURAL SYSTEMS	2.P. EXTERI	OR WALL MATERIALS	2.	Q. OTHER MATERIAL			<u>J.</u>
1.	1. 30 Brick		1.		3.		
2.	2.		2.		4.		
2.R. ROOF SHAPES	2.S. ROOF MA	ATERIALS	2.	T. ROOF FEATURES			
1. FT Flat	1.		1.		4.		
2.	2.		2.		2.U. FOUNDATION MATER:  1. 65 Concrete	IALS	
3.	3.		3.		2.		
2.V. PORCHES 1.	2		2		2.W. PLAN RC Rectangle		
2.X. FURTHER DESCRIPTION	2.		3. 2.Y. DESCRIPTION	OF ENVIRONMENT AN			
2.Z. SOURCES OF INFORMATION	PREPARED BY			ORGANIZATION			DATE
	Scottie Groff,	Lauren Miller, and Liz	Murphy	Southeast Misso	ouri State University		April 18, 2006



REFERENCE NUMBER	Esquire Theaterl								
B. COUNTY		c. c	OTHER NAME (S)						
031 Cape Girard	leau	The	e Gospel Connection						
D. ADDRESS				E. CI	TY	F. VICINITY	G. RESTRICTED	H. ACREAGE	
824 Broadway				Cap	e Girardeau			n/a	
I. SECTION	J. TOWNSHIP	K. RANG	E L. SPANISH LAND	GRANT	M. QUARTER SECT	IONS N	OWNERSHIP		
6	31	14					PRIVATE LOCAL S	STATE   FEDERAL	
O. AGENCY(S)									
1. n/a					2. n/a				
P. UTM ZONE	EASTING		NORTHING		USGS QUADRANGLE	Q. ARE	A(S) OF SIGNIFICANCE/CON	TEXT(S)	
1.				1. 230 Performing Arts					
2.	1 1 1 1 1		1 1 1 1 1			2. 03	O Architecture		
3.	1 1 1 1 1		11111			3.			
4.	1 1 1 1 1		1 1 1 1 1			4.			
R. SIGNIFICANT PERSON(S)				T. SIGNIFIC	ANCE				
1. 2. 3.				recessed of lead glass blank space	entryway with three windows. Along the	sets of double g front of the bui s. Above the ma	uilding that housed a ti lass doors that are flan Iding under the curved rqee is a large aluminu	ked by curved marque are	
S. SIGNIFICANT EVENT DATE(S)  1.									
2.				☐ See Continuation Sheet					

		82	4 Bion	tway			
2. A. ARCHITECT/BUILDER/DESIGNER	/ENGINEER			-5			
1.		2.		3	3.		
2.b. ARCHITECTURAL STYLE			2.C. \	VERNACULAR TYPE			
70 Modern Movement							
2.D. CONSTRUCTION DATE	2.E. ALTERATION DATE						
(CIRCA) 1946	1.	2.	3.		4.	5.	
2.F. RECONSTRUCTION DATE	2.G. DATE MOVED	2.H. DESTRUCTION DATE		OWNED'S NAME & AD	DDRESS (IF DIFFERENT)	Э.	
(CIRCA)	Z.G. DATE MOVED	Z.M. DESTRUCTION DATE	2.1.	OWNERS NAME & AD	DIFFERENT)		
2.J. HISTORIC FUNCTION						<u> </u>	
1. 08 RECREATION AND CULT	URE 2.		3.		4.		5.
2.K. HISTORIC SUBFUNCTION							
1. 08A theater	2.	3.		4.		5.	
2.L. NO. OF ANCILLARY STRUCTURES	2.M. RESOURC	E TYPE		2.N. STORIES			
	■ BUILDING	SITE STRUCTUR		1. 2	2.		3.
2.O. STRUCTURAL SYSTEMS	2.P. EXTERI	OR WALL MATERIALS	2.0	Q. OTHER MATERIALS	5		
1. UD Undetermined	1. 50 metal		1.	71 glass	3.		
2.	2.		2.		4.		
2.R. ROOF SHAPES	2.S. ROOF MA	ATERIALS	2.1	T. ROOF FEATURES			
1. OT Other	1.		1.	. Alexandra de la companya de la com	4.		
2.	2.		2.		2.U. FOUNDATION MATERI	IALS	
<b>4.</b>	2.		۷.		1.		
3.	3.		3.		2.		
2.V. PORCHES					2.W. PLAN		
1.	2.	T.	3.	OF ENVIRONMENT AND	RC Rectangle		
2.X. FURTHER DESCRIPTION			Z.T. DESCRIPTION	OF ENVIRONMENT AN	ID OO I BUILDINGS		
2.Z. SOURCES OF INFORMATION	PREPARED BY			ORGANIZATION			DATE
tax forms	Amanda Russ	sell		Southeast Misso	uri State University		April 18, 2006



CG-A5-010-080

# **MISSOURI HISTORIC PROPERTY INVENTORY FORM**

REFERENCE NUMBER  A. HISTORIC NAME								
B. COUNTY		C. OTH	ER NAME (S)				<del></del>	
031 Cape Girard	9311		.,					
D. ADDRESS				E. CIT	v	F. VICINITY	G. RESTRICTED	H. ACREAGE
						F. VICINITY	G. RESTRICTED	n. ACREAGE
825 Broadway  I. SECTION	J. TOWNSHIP	K. RANGE	L. SPANISH LAND		Girardeau  M. QUARTER SECT.		. OWNERSHIP	<u> </u>
06	31	14			<b>4</b>		PRIVATE LOCAL :	STATE   FEDERAL
O. AGENCY(S)		·		<u> </u>				
1.					2.			
P. UTM ZONE E	ASTING	NO	ORTHING		ISGS QUADRANGLE	Q. ARE	A(S) OF SIGNIFICANCE/CON	TEXT(S)
1.	1 1 1 1 1		1 1 1 1 1			1. 03	0 Architecture	
2	1 1 1 1 1		1 1 1 1 1					
2.						2.		
3.			<i>                                     </i>			3.		
4.	1 1 1 1 1	,	/ / / / /			4.		
R. SIGNIFICANT PERSON(S)				T. SIGNIFICA	NCE			
1.							ed of brick and is rectangely glass, with various	
2.				two glass of		. THE HOHE IS Ide	rgery glass, with various	s divisions and
3.								
S. SIGNIFICANT EVENT DATE(S)								
1.					·			
2.				See Co	ntinuation Sheet			

MO 780-1257 (5-92) MISSOURI DEPARTMENT OF NATURAL RESOURCES HISTORIC PRESERVATION DEPARTMENT

2. A. ARCHITECT/BUILDER/DESIGNER	R/ENGINEER						
1.		2.		;	3.		
2.b. ARCHITECTURAL STYLE			2.C.	VERNACULAR TYPE			
			67 M	ultiple Entry with i	Display Windows		
2.D. CONSTRUCTION DATE	2.E. ALTERATION DATE						
(CIRCA) 1960	1.	2.	3.		4.	5.	
2.F. RECONSTRUCTION DATE (CIRCA)	2.G. DATE MOVED	2.H. DESTRUCTION DATE	2.I.	OWNER'S NAME & AD	DDRESS (IF DIFFERENT)		
2.J. HISTORIC FUNCTION							
1. 02 COMMERCE/TRADE	2.		3.		4.		5.
2.K. HISTORIC SUBFUNCTION							
1.	2.	3.		4.		5.	
2.L. NO. OF ANCILLARY STRUCTURES	2.M. RESOURCE	TYPE		2.N. STORIES			
	■ BUILDING	SITE STRUCTU	RE OBJECT	1 1	2.		3.
2.O. STRUCTURAL SYSTEMS	2.P. EXTERIO	OR WALL MATERIALS	2.0	Q. OTHER MATERIALS			<u>J.</u>
1.	1. 30 Brick		1.		3.		
2.	2.		2.		4.		
2.R. ROOF SHAPES	2.S. ROOF MA	TERIALS	2.	T. ROOF FEATURES			
1. FT Flat	1.		1.		4.		
					2.U. FOUNDATION MATERI	ALS	
2.	2.		2.		1. 65 Concrete		
3.	3.		3.		2.		
2.V. PORCHES 1.	2.		3.		2.W. PLAN RC Rectangle		
2.X. FURTHER DESCRIPTION	۷.			OF ENVIRONMENT AN		<del></del>	
2.Z. SOURCES OF INFORMATION	PREPARED BY			ORGANIZATION			DATE
	Scottie Groff,	Lauren Miller, and Liz	Murphy	Southeast Misso	uri State University		April 18, 2006





REFERENCE NUMBER	HISTORIC NAME hion Boutique and P	etals & Bows	Ltd.						
B. COUNTY		c. c	OTHER NAME (S)	-					
031 Cape Girard	leau	Car	olyn's						
D. ADDRESS				E. CIT	Y	F. VICINITY	G. RESTRICTED	H. ACREAGE	
826-828 Broadway				Cape	Girardeau			n/a	
I. SECTION	J. TOWNSHIP	K. RANGI	E L. SPANISH LAN	ND GRANT M. QUARTER SECTIONS N. OWNERSHIP					
6	31	14		_			PRIVATE LOCAL S	STATE   FEDERAL	
O. AGENCY(S)									
1. n/a					2. n/a				
P. UTM ZONE	EASTING		NORTHING	l	ISGS QUADRANGLE	Q. AREA	(S) OF SIGNIFICANCE/CONT	TEXT(S)	
1.	1 1 1 1 1 1 1					1. 050	Commerce		
2.	1 1 1 1 1		1 1 1 1	/		2.			
3.	1 1 1 1 1		1 1 1 1	/	, , , , , , , , , , , , , , , , , , , ,	3.			
4.	1 1 1 1 1	4, 499	1 1 1 1 1	/		4.			
R. SIGNIFICANT PERSON(S)				T. SIGNIFICA	NCE				
1.							lipcover with a large e		
2.		of a single	door entrance that	has a transom li	le pane display windov ght. The right section flanked by two display	is inset with			
3.			ht above that door			WIIIUUWS. A			
S. SIGNIFICANT EVENT DATE(S)									
1.									
2.				☐ See Co	ntinuation Sheet				

826-828 Brooders 2. A. ARCHITECT/BUILDER/DESIGNER/ENGINEER 1. 2. 3. 2.b. ARCHITECTURAL STYLE 2.C. VERNACULAR TYPE 80 Other 67 multiple entry with display windows. 2.D. CONSTRUCTION DATE 2.E. ALTERATION DATE (CIRCA) 1946 3. 2. 4. 5. 2.F. RECONSTRUCTION DATE 2.G. DATE MOVED 2.H. DESTRUCTION DATE 2.I. OWNER'S NAME & ADDRESS (IF DIFFERENT) (CIRCA) 2.J. HISTORIC FUNCTION 1. 02 COMMERCE/TRADE 5. 2. 3. 4. 2.K. HISTORIC SUBFUNCTION 02E speciality store 2.L. NO. OF ANCILLARY STRUCTURES 2.M. RESOURCE TYPE 2.N. STORIES 1 2.Q. OTHER MATERIALS 2.O. STRUCTURAL SYSTEMS 2.P. EXTERIOR WALL MATERIALS 1. 20 wood **UD** Undetermined 1. 30 brick 2. 2.R. ROOF SHAPES 2.S. ROOF MATERIALS 2.T. ROOF FEATURES SD Shed 1. 1. 4. 2.U. FOUNDATION MATERIALS 2. 2. 2. 3. 3. 2. 3. 2.V. PORCHES 2.W. PLAN RC Rectangle 1. 2.X. FURTHER DESCRIPTION 2.Y. DESCRIPTION OF ENVIRONMENT AND OUTBUILDINGS 2.Z. SOURCES OF INFORMATION PREPARED BY ORGANIZATION DATE Amanda Russell and Chelsea Pogorelac Southeast Missouri State University April 18, 2006 tax forms



CG-AS-010-082

REFERENCE NUMBER	TORIC PROPERTY	TORIC NAME							
		915 B	roadway						
B. COUNTY		C. OTH	IER NAME (S)						
031 Cape	Girardeau								
D. ADDRESS				E. CIT	Y	F. VICINITY	F. VICINITY G. RESTRICTED H. ACR		
834 Broadway				Cape	Girardeau				
I. SECTION	J. TOWNSHIP	K. RANGE	L. SPANISH LAND	GRANT	M. QUARTER SEC	TIONS	N. OWNERSHIP		
6	31	14					PRIVATE LOCAL MIXED	STATE FEDERAL	
O. AGENCY(S)									
1.					2.				
P. UTM ZONE	EASTING	N	ORTHING	U	ISGS QUADRANGLE	Q. A	AREA(S) OF SIGNIFICANCE/CO	ONTEXT(S)	
1.	1 1 1 1	1	/ / / / /	'		1.	050 Commerce		
2.	1 1 1 1 1	<i>'</i>	1 1 1 1 1	,		2.			
3.	1 1 1 1 1	,	1 1 1 1	,		3.			
4.	1 1 1 1 1		1 1 1 1 1			4.			
R. SIGNIFICANT PERSO	N(S)			T. SIGNIFICA	NCE				
1.  2.  3.  S. SIGNIFICANT EVENT DATE(S)  1.				This auto garage is constructed of white metal paneling and has a concrete foundation. The building has a rectangular floor plan and a flat roof. The side facing Broadway has two single pane windows that are recessed on the left side. One the right there is a metal panel door with two large vents above and an overhang across the entire side. The side facing Pacific Street is the longer that is divided into two sections. The south section holds the office portion and has a glass display window with a door in the center. The north section is the garage portion with three large multi-pane glass garage doors. There is an overhang over the entire side. Dividing					
			.,	the sections is a huge sign made of metal paneling that extends up from the roof.					
2.			See Coi	ntinuation Sheet					

834 Broodway

2. A. ARCHITECT/BUILDER/DESIGNER	R/ENGINEER			J			
1.		2.			3.		
2.b. ARCHITECTURAL STYLE			2.C. \	/ERNACULAR TYPE			
80 Other							
2.D. CONSTRUCTION DATE	2.E. ALTERATION DAT	E			**************************************		
(CIRCA) 1930	1.	2	3.		4	r	
	2.C. DATE MOVED	2. 2.H. DESTRUCTION DATE		OWNEDIC MANAGO AG	4.	5.	
2.F. RECONSTRUCTION DATE (CIRCA)	2.G. DATE MOVED	2.H. DESTRUCTION DATE	2.1.	OWNER'S NAME & AL	DDRESS (IF DIFFERENT)		
2.J. HISTORIC FUNCTION			<u>-</u>				
1. 02 COMMERCE/TRADE	2.		3.		4.		5.
2.K. HISTORIC SUBFUNCTION							······································
1.	2.	3.		4.		5.	
2.L. NO. OF ANCILLARY STRUCTURES	2.M. RESOURC	CE TYPE		2.N. STORIES			
	BUILDING	SITE STRUCTU	JRE OBJECT				
2.O. STRUCTURAL SYSTEMS	2.D. EVTED	IOR WALL MATERIALS		1. Q. OTHER MATERIALS	2.		3.
	Z.P. EXTER	TOR WALL MATERIALS		Z. OTHER MATERIAL			
1.	1.		1.		3.		
2.	2.		2.		4.		
2.R. ROOF SHAPES	2.S. ROOF M	ATERIALS	2.T	. ROOF FEATURES			
1.	1.		1.		4.		
					2.U. FOUNDATION MATER	IALS	······································
2.	2.		2.		1.		
			-				
3.	3.		3.		2.		
2.V. PORCHES			<u> </u>		2.W. PLAN		
2.X. FURTHER DESCRIPTION	2.		3. 2.Y. DESCRIPTION (	OE ENIVEDONIMENT AN	ID OUTPUT DINCS		
2.A. FURTHER DESCRIPTION			Z.I. DESCRIPTION	OL FINATKOMMEMI AL	AD OUI BUILDIINGS		
2.Z. SOURCES OF INFORMATION	PREPARED BY			ORGANIZATION			DATE
	Chelsea Pog	orelac		Southeast Misso	ouri State University		





REFERENCE NUMBER  A. HISTORIC NAME								
B. COUNTY  031 Cape Girard	leau	с. отн	ER NAME (S)					
D. ADDRESS 835 Broadway				E. CIT	Y Girardeau	F. VICINITY	G. RESTRICTED	H. ACREAGE
I. SECTION	J. TOWNSHIP	K. RANGE	L. SPANISH LAND		M. QUARTER SE		N. OWNERSHIP	
06	31	14	2. 31/11/25/12/14/2		The Qoractication		□ PRIVATE  LOCAL       □ MIXED	STATE   FEDERAL
O. AGENCY(S)								
1.					2.			
P. UTM ZONE	EASTING	N	ORTHING	1	JSGS QUADRANGLE	Q. A	REA(S) OF SIGNIFICANCE/CO	ONTEXT(S)
1.	1 1 1 1 1		1 1 1 1 1		-	1. (	030 Architecture	
2.	1 1 1 1 1		1 1 1 1 1			2.		
3.	/ / / / /		/ / / / /			3.		
4.	1 1 1 1 1		/ / / / /			4.		
R. SIGNIFICANT PERSON(S)		****		T. SIGNIFICA	NCE			
1.  2.  3.  S. SIGNIFICANT EVENT DATE(S)  1.				The two story commercial building has a one story rear section with a gradual stepped flat roof. The roof line has decorative stone trim topped with two decorative urns on the two front corners. The second story is brick and has six windows on the front façade with keystones and decorative ironwork covering the bottom of the windows. Smaller grates are located above, alternating between square and rectangular shapes. The second story also has stone quoins at the corners spanning the length of the floor. The first floor is capped by a decorative trim with a contrasting overhang covering the glass store front. On the corner a recessed entry is covered and supported by two columns.				
2.		See Co     Co	ntinuation Sheet					

MO 780-1257 (5-92) MISSOURI DEPARTMENT OF NATURAL RESOURCES HISTORIC PRESERVATION DEPARTMENT

835 Braining

2. A. ARCHITECT/BUILDER/DESIGNED	R/ENGINEER						
1.		2.			3.		
2.b. ARCHITECTURAL STYLE			2.C.	VERNACULAR TYPE			
			67 M	luitiple Entry with	Display Windows		
2.D. CONSTRUCTION DATE	2.E. ALTERATION DATE						
(CIRCA) 1925	1.	2.	3.		4.	5.	
2.F. RECONSTRUCTION DATE (CIRCA)	2.G. DATE MOVED	2.H. DESTRUCTION DATE	2.I.	OWNER'S NAME & AL	DDRESS (IF DIFFERENT)		
2.J. HISTORIC FUNCTION	<u> </u>					<del> </del>	
1. 02 COMMERCE/TRADE	2.		3.		4.		5.
2.K. HISTORIC SUBFUNCTION							
1.	2.	3.		4.		5.	
2.L. NO. OF ANCILLARY STRUCTURES	2.M. RESOURCE	TYPE		2.N. STORIES			
	⋈ BUILDING	SITE STRUCTU	JRE 🗌 OBJECT	1. 2	2.		3.
2.O. STRUCTURAL SYSTEMS	2.P. EXTERIO	R WALL MATERIALS	2.	Q. OTHER MATERIAL			
1.	1. 30 Brick		1.	. 40 Stone	3.		
2.	2.		2.		4.		
2.R. ROOF SHAPES	2.S. ROOF MAT	ERIALS	2.	T. ROOF FEATURES			
1. FT Flat	1.		1.		4.		
2.	2.		2.		2.U. FOUNDATION MATERIA     1. 65 Concrete	ALS	
3.	3.		3.	•	2.		
2.V. PORCHES 1.	3		3.		2.W. PLAN RC Rectangle		
2.X. FURTHER DESCRIPTION	2.			OF ENVIRONMENT AN	_ <del></del>		
1							
2.Z. SOURCES OF INFORMATION	PREPARED BY			ORGANIZATION			DATE
	Scottie Groff, I	auren Miller, and Liz	Murphy	Southeast Misso	ouri State University		April 18, 2006

# MISSOURI HISTORIC BUILDING INVENTORY FORM - CONTINUATION SHEET

PAGE NO.

REFERENCE NUMBER	A. HISTORIC NAME	B. COUNTY	C. ADDRESS							
		031 Cape Girardeau								
The side of the building is all brick with ten arched windows on the second floor and three glass block windows on the first floor.										
			i							





REFERENCE NUMBER	1	A. HISTORIC NAME Howards									
B. COUNTY		C. C	OTHER NAME (S)								
031 Cape Girardeau n/a											
D. ADDRESS					E. CITY		F. VICINITY	G.	. RESTRICTED	H. ACREAGE	
900 Broadway			Car			e Girardeau [				n/a	
I. SECTION	J. TOWNSHIP	K. RANGI	RANGE L. SPANISH LAND GRANT			M. QUARTER SECTIONS			ERSHIP		
6	31	14						⊠ PRIVA	ATE LOCAL S	TATE   FEDERAL	
O. AGENCY(S)											
1. n/a						2. n/a					
P. UTM ZONE	EASTING NORTHING				US	USGS QUADRANGLE Q. AREA(S) OF SIGNIFICANCE/O			SIGNIFICANCE/CONT	EXT(S)	
1.	1 1 1 1 1		1 1 1	1 1			1. (	050 Com	merce		
2.	1 1 1 1 1		1 1 1	/ /			2.				
3.	1 1 1 1 1		1 1 1	/ /			3.				
4.	1 1 1 1 1		1 1 1	/ /			4.				
R. SIGNIFICANT PERSON(S)				T.	T. SIGNIFICANCE						
1. 2. 3. S. SIGNIFICANT EVENT DATE(S)					A two-story brick commercial building. There are display windows on the first floor.  Along the upper eastern façade is comprised of several arched bricked over windows with stone sils. The bottom level has a double door centrally placed, which is flanked by two brciked over arched windows. Along the front there is a wood shingle awning, with the store's name in white letters above. Orginally on the second story were five segmental arched windows with stone sills, three are now bricked over. A stepped parapet extends above the flat roofline.						
· ·				[ '							
1.       2.					☐ See Continuation Sheet						

2. A. ARCHITECT/BUILDER/DESIGNER/ENGINEER								
1.		2.			3	3.		
2.b. ARCHITECTURAL STYLE			2	2.C. V	/ERNACULAR TYPE			
62 Commercial style								
	2.E. ALTERATION DATE						<del></del> _	
(CIRCA) 1935	1. 1960	2.	3	3.		4.	5.	
2.F. RECONSTRUCTION DATE (CIRCA)	2.G. DATE MOVED	2.H. DESTRUCTION DAT	TE	2.I.	OWNER'S NAME & AD	DRESS (IF DIFFERENT)		
2.J. HISTORIC FUNCTION								
1. 02 COMMERCE/TRADE	2.		3.			4.		5.
2.K. HISTORIC SUBFUNCTION								
1. 02E speciality store	2	3.			4.		5.	
2.L. NO. OF ANCILLARY STRUCTURES	2.M. RESOURCE	TYPE			2.N. STORIES			
	BUILDING	SITE STRUCT	TURE OBJECT		1. 2	2.		3.
2.0. STRUCTURAL SYSTEMS	2.P. EXTERI	OR WALL MATERIALS			Q. OTHER MATERIALS			
1. UD Undetermined	1. 30 brick			1. 3.				
2.	2.			2. 4.				
2.R. ROOF SHAPES	2.S. ROOF MA	TERIALS		2.T. ROOF FEATURES				
1. FT Flat	1. sheet m	etal		1.		4.		
2.	2.			2.		2.U. FOUNDATION MATERIA 1.	ALS	
3.	3.			3.		2.		
2.V. PORCHES 1.	2		3			2.W. PLAN RC Rectangle		
2.X. FURTHER DESCRIPTION	2.		3. 2.Y. DESCRIPT	ION (	OF ENVIRONMENT ANI	<u> </u>		
2.Z. SOURCES OF INFORMATION	PREPARED BY		<u> </u>		ORGANIZATION			DATE
tax forms	Amanda Russell and Chelsea Pogorelac			Southeast Missouri State University April				April 18, 2006



REFERENCE NUMBER		A. HISTORIC NAME Cape Beauty School									
B. COUNTY	OTHER NAME (S)			····							
031 Cape Girard	leau	SEN	MO Hairstyling Acade	emy							
D. ADDRESS		E. CIT	Y	F. VICINITY	G. RESTRICTED	H. ACREAGE					
904 Broadway				Cape	Girardeau			n/a			
I. SECTION	J. TOWNSHIP	K. RANG	GE L. SPANISH LAN	ID GRANT	M. QUARTER SECTION	ONS N. O	WNERSHIP				
6	31	14				□ P	RIVATE   LOCAL   S	STATE   FEDERAL			
O. AGENCY(S)											
1. SEMO					2. n/a						
P. UTM ZONE	EASTING	7 11 1	NORTHING	U	ISGS QUADRANGLE	Q. AREA(S	OF SIGNIFICANCE/CONT	TEXT(S)			
1.	1 1 1 1 1		1 1 1 1	1		1. 100 Education					
2.	1 1 1 1 1		1 1 1 1	/		2.					
3.	1 1 1 1 1		1 1 1 1	1		3.					
4.	1 1 1 1 1		1 1 1 1	′		4.					
R. SIGNIFICANT PERSON(S)				T. SIGNIFICA	NCE	• • • • • • • • • • • • • • • • • • • •					
1.				A one-story brick building. There are five brick belt courses running the length of the							
2.		upper section of the façade. The projecting entryway has a single door flanked by									
		large display windows. There is an anwing above the entryway. There are five casement windows on each side of the entrance with anwings above. The trim below									
3.		the windows is mirrored in the cornice line. The building has a stepped flat roof.									
S. SIGNIFICANT EVENT DATE(S)		-									
1.											
2.				☐ See Cor	ntinuation Sheet						

2. A. ARCHITECT/BUILDER/DESIGNER/E	ENGINEER			)				
1.	2.			3	3.			
2.b. ARCHITECTURAL STYLE			2.C. '	VERNACULAR TYPE				
62 Commercial style			64 si	ingle entryway wit	h display windows.			
2.D. CONSTRUCTION DATE (CIRCA)	2.E. ALTERATION DATE							
	1. 1960	2.	3.		4.	5.		
2.F. RECONSTRUCTION DATE (CIRCA)	2.G. DATE MOVED 2.H. [	ESTRUCTION DATE	2.I.	OWNER'S NAME & AD	DRESS (IF DIFFERENT)			
2.J. HISTORIC FUNCTION								
1. 05 EDUCATION	2.	3			4.		5.	
2.K. HISTORIC SUBFUNCTION								
1. 05A school	2.	3.		4.		5.		
2.L. NO. OF ANCILLARY STRUCTURES	2.M. RESOURCE TYPE			2.N. STORIES	···			
	BUILDING SI	TE STRUCTURE	OBJECT	1. 1	2.		3.	
2.O. STRUCTURAL SYSTEMS	2.P. EXTERIOR WAL	MATERIALS		Q. OTHER MATERIALS			<u> </u>	
1. UD Undetermined	1. 30 brick		1.	71 glass	3.			
2.	2.		2.		4.			
2.R. ROOF SHAPES	2.S. ROOF MATERIALS		2.7	T. ROOF FEATURES				
1. SD Shed	1.	_	1.		4.			
2.	2.		2.		2.U. FOUNDATION MATERI 1.	ALS		
3.	3.		3.		2.			
2.V. PORCHES 1.	2.		3.		2.W. PLAN SQ Square			
2.X. FURTHER DESCRIPTION		2.Y. DE	SCRIPTION	OF ENVIRONMENT AN	D OUTBUILDINGS			
2.Z. SOURCES OF INFORMATION	PREPARED BY			ORGANIZATION	······································		DATE	
tax forms	forms Amanda Russell and Chelsea Pogorelac			Southeast Missouri State University April 18, 2006				





CG-AS-010-086

REFERENCE NUMBER  A. HISTORIC NA 909 Broadway											
B. COUNTY	OTHER NAME (S)		· -								
031 Cape Girardeau Burrito Ville									_		
D. ADDRESS					E. CITY		F. VICINITY	G. RESTRICTED	H. ACREAGE		
909 Broadway					Cape C	Girardeau					
I. SECTION	J. TOWNSHIP	K. RANG	RANGE L. SPANISH LAND GRANT			M. QUARTER SECTION	ONS	N. OWNERSHIP			
6	31	14						☑ PRIVATE ☐ LOCAL ☐ : ☐ MIXED	STATE   FEDERAL		
O. AGENCY(S)  1.						2.					
P. UTM ZONE	EASTING	NORTHING	NORTHING		SGS QUADRANGLE Q. /		AREA(S) OF SIGNIFICANCE/CONTEXT(S)				
1.	1 1 1 1 1		1 1 1	1 1			1. (	050 Commerce			
2.	1 1 1 1 1						2. 030 Architecture				
3.	1 1 1 1 1		/ / / /	′ /			3.				
4.	1 1 1 1 1		1 1 1 1	1	4.						
R. SIGNIFICANT PERSON(S)				T. S	IGNIFICAN	CE					
1.					This one-story fast food restaurant is constructed of brick. The building has a square floor plan with a projected entrance on the east side and a drive-thru on the west.						
2.					The front has a glass and aluminum display and a door on the right side that wraps						
3.					arounds the corner. There is also four single pane windows on the left. The roof is flat with a mansard façade that over hangs.						
S. SIGNIFICANT EVENT DATE(S)											
2.				-+	See Continuation Sheet						

2. A. ARCHITECT/BUILDER/DESIGNER	. A. ARCHITECT/BUILDER/DESIGNER/ENGINEER										
1.		2.			3	3.					
2.b. ARCHITECTURAL STYLE				2.C. \	VERNACULAR TYPE	· · · · · · · · · · · · · · · · · · ·	**				
				69							
2.D. CONSTRUCTION DATE	2.E. ALTERATION DATE	E									
(CIRCA) 1965	1.	2.		3.		4.	5.				
2.F. RECONSTRUCTION DATE (CIRCA)	2.G. DATE MOVED	2.H. DESTRUCTION DAT	TE	2.I.	OWNER'S NAME & ADI	DRESS (IF DIFFERENT)					
2.J. HISTORIC FUNCTION											
1. 02 COMMERCE/TRADE	2.		3.			4.		5.			
2.K. HISTORIC SUBFUNCTION											
1. 02G Restaurant	2.	3.			4.		5.				
2.L. NO. OF ANCILLARY STRUCTURES	2.M. RESOURC	E TYPE			2.N. STORIES						
	BUILDING	SITE STRUCT	rure 🗌 obje		1. 1	2.		3.			
2.O. STRUCTURAL SYSTEMS	2.P. EXTER	IOR WALL MATERIALS		2.0	Q. OTHER MATERIALS						
1. UD Undetermined	1. 30 Brick			1.	71 Glass	3.					
2.	2. 90 Synthe			2.		4.					
2.R. ROOF SHAPES	2.S. ROOF M	ATERIALS		2.1	T. ROOF FEATURES						
1. FT Flat	1.			1.		4.					
2.	2.			2.		<ul><li>2.U. FOUNDATION MATERIAL</li><li>1. 65 concrete</li></ul>	.S				
3.	3.			3.		2.					
2.V. PORCHES 1.	2		3.			2.W. PLAN SQ Square					
2.X. FURTHER DESCRIPTION	2			IPTION (	OF ENVIRONMENT ANI	<u> </u>					
2.Z. SOURCES OF INFORMATION	PREPARED BY				ORGANIZATION			DATE			
Tax Forms	Chelsea Pogo	orelac & Amanda Russ	sell		Southeast Misson	uri State University		April 3, 2004			





CG-AS-010-001

# MISSOURI HISTORIC PROPERTY INVENTORY FORM

REFERENCE NUMBER	HISTORIC NAME 5 Broadway							
B. COUNTY		C. C	OTHER NAME (S)			-		
031 Cape Girard	leau							
D. ADDRESS				E. C	ITY	F. VICINITY	G. RESTRICTED	H. ACREAGE
915 Broadway				Сар	e Girardeau			
I. SECTION	J. TOWNSHIP	K. RANGI	E L. SPANISH LAN	ID GRANT	M. QUARTER SECTI	ONS N.	OWNERSHIP	
6	31	14					PRIVATE LOCAL S	STATE   FEDERAL
O. AGENCY(S)								
1.					2.			
P. UTM ZONE	EASTING		NORTHING		USGS QUADRANGLE	Q. AREA	(S) OF SIGNIFICANCE/CON	TEXT(S)
1.	1 1 1 1 1		1 1 1 1	1		1. 050	Commerce	
2.	1 1 1 1 1		1 1 1 1	1		2.		
3.	1 1 1 1 1		1 1 1 1	1		3.		
4.	1 1 1 1 1		1 1 1 1	/		4.		
R. SIGNIFICANT PERSON(S)				T. SIGNIFIC	CANCE			
1.							oderne style is a garag	
2.				There is a			de and two garage doo w which are placed lov	
3.				uoors on	the western lacade.			
S. SIGNIFICANT EVENT DATE(S)								
1.				Co- C	Sankin akina Chart			
2.				□ See C	Continuation Sheet			

MO 780-1257 (5-92) MISSOURI DEPARTMENT OF NATURAL RESOURCES HISTORIC PRESERVATION DEPARTMENT

2. A. ARCHITECT/BUILDER/DESIGNER	/ENGINEER						
1.		2.			3.		
2.b. ARCHITECTURAL STYLE			2.C.	VERNACULAR TYPE			
80 Other			69 (	Other Vernacular C	Commercial Building		
2.D. CONSTRUCTION DATE	2.E. ALTERATION DATE					•	
(CIRCA) 1930	1.	2.	3.		4.	5.	
2.F. RECONSTRUCTION DATE (CIRCA)	2.G. DATE MOVED	2.H. DESTRUCTION DAT	E 2.I	. OWNER'S NAME & A	DDRESS (IF DIFFERENT)		
2.J. HISTORIC FUNCTION							
1. 19 VACANT/NOT IN USE	2.		3.		4.		5.
2.K. HISTORIC SUBFUNCTION							
1.	2.	3		4.		5.	
2.L. NO. OF ANCILLARY STRUCTURES	2.M. RESOURCE	TYPE		2.N. STORIES			
2	BUILDING	SITE STRUCTO	URE OBJECT	1. 1	2.		3.
2.O. STRUCTURAL SYSTEMS	2.P. EXTERIO	OR WALL MATERIALS	2	Q. OTHER MATERIAL	S		
1. UD Undetermined	1. 30 Brick		1	l. 71 glass	3.		
2.	2.			2.	4.		
2.R. ROOF SHAPES	2.S. ROOF MA	TERIALS	2	2.T. ROOF FEATURES			
1. FT Flat	1.			l	4.		
2.	2.		2	2.	<ul><li>2.u. FOUNDATION MATERIA</li><li>1. 30 Brick</li></ul>	ALS	
3.	3.		3	3.	2.		
2.V. PORCHES 1.	2		3		2.W. PLAN RC Rectangle		
2.X. FURTHER DESCRIPTION	2.		3. 2.Y. DESCRIPTION	OF ENVIRONMENT A			
2.Z. SOURCES OF INFORMATION	PREPARED BY	· · · · · · · · · · · · · · · · · · ·		ORGANIZATION		· · · · · · · · · · · · · · · · · · ·	DATE
Tax Form	Chelsea Pogoi	elac & Amanda Russe	ell	Southeast Miss	ouri State University		April 3, 2006



CG-AS-010-088

#### MISSOURI HISTORIC PROPERTY INVENTORY FORM

REFERENCE NUMBER	STORIC NAME								
B. COUNTY		C. OT	THER NAME (S)	<del></del>					
	0211		•						
031 Cape Girard	eau 	L				T =	T		
D. ADDRESS				E. CITY		F. VICINITY	G. RESTRICTED	H. ACREAGE	
920 Broadway					Girardeau				
I. SECTION	J. TOWNSHIP	K. RANGE	L. SPANISH LAND	GRANT	M. QUARTER SECTION	ONS	N. OWNERSHIP		
06	31	14					☐ PRIVATE ☐ LOCAL ☒ ☐ MIXED	STATE   FEDERAL	
O. AGENCY(S)									
1.					2.				
P. UTM ZONE	EASTING		NORTHING	U	SGS QUADRANGLE	Q. AF	REA(S) OF SIGNIFICANCE/CO	NTEXT(S)	
1.	1 1 1 1 1					1. 0	30 Architecture		
2	1 1 1 1 1		1 1 1 1 1	,					
2.						2.	744-W		
3.	1 1 1 1 1		1 1 1 1 1	'		3.			
4	1 1 1 1 1		1 1 1 1 1			4.			
R. SIGNIFICANT PERSON(S)				T. SIGNIFICA	NCE				
1. 2. 3. S. SIGNIFICANT EVENT DATE(S) 1.					A modern three story rectangular building with a projecting metal 1 story entrance with large glass windows, rounded edges with recessed double glass door and metal roof with overhanging edges. The upper façade is divided into 3 vertical sections. On the West, 5 rows of 4 large raised brick rectangles are followed in the central section by 2 rows of 3 smooth concrete rectangles. The top row has 3 side by side windows that resemble transom lights. The eastern section is smooth brick and is separated into 2 sections; the top is concrete and the bottom is brick. The bottom section has 3 evenly spaced side by side windows, an entryway, 4 equally spaced windows and ended by a smaller window.				
2.					tinuation Sheet		4.0		

920 Brooding

2. A. ARCHITECT/BUILDER/DESIGNER/	ENGINEER						
1.	2.			3	3.		
2.b. ARCHITECTURAL STYLE		****	2.C. \	VERNACULAR TYPE			
70 Modern Movement							
2.D. CONSTRUCTION DATE (CIRCA)	2.E. ALTERATION DATE						
	1.	2.	3.		4.	5.	
2.F. RECONSTRUCTION DATE (CIRCA)	2.G. DATE MOVED 2.H.	DESTRUCTION DATE	2.I.	OWNER'S NAME & ADD	DRESS (IF DIFFERENT)		
2.J. HISTORIC FUNCTION			<del></del>		····		
1. 18 UNKNOWN	2.	3.			4.		5.
2.K. HISTORIC SUBFUNCTION							
1.	2.	3.		4.		5.	
2.L. NO. OF ANCILLARY STRUCTURES	2.M. RESOURCE TYPE			2.N. STORIES			
	⊠ BUILDING □ S	TTE STRUCTURE (	ОВЈЕСТ	1. 2	2.		3.
2.O. STRUCTURAL SYSTEMS	2.P. EXTERIOR WAI	L MATERIALS	2.0	Q. OTHER MATERIALS			
1.	1. 30 Brick		1.		3		
2.	2. 65 Concrete		2.		4.		
2.R. ROOF SHAPES	2.S. ROOF MATERIAL	S	2.7	T. ROOF FEATURES			
1. FT Flat	1.		1.		4.		
2.	2.		2.		<ol> <li>2.U. FOUNDATION MATERIA</li> <li>65 - concrete</li> </ol>	ALS	
3.	3.		3.		2.		
2.V. PORCHES 1.	2.		3.		2.W. PLAN RC Rectangle		
2.X. FURTHER DESCRIPTION		2.Y. DE		OF ENVIRONMENT AND	<u> </u>		
2.Z. SOURCES OF INFORMATION	PREPARED BY		-	ORGANIZATION			DATE
	Scottie Groff, Laure	n Miller, and Liz Murphy		Southeast Missou	uri State University		


# 92年 号のこせいとり MISSOURI HISTORIC BUILDING INVENTORY FORM - CONTINUATION SHEET

PAGE NO.

REFERENCE NUMBER	A. HISTORIC NAME	B. COUNTY	C. ADDRESS
		031 Cape Girardeau	
		031 Cape Girardeau	

Above the brick, there are 2 rows of 2 single side by side windows split in the middle by 5 groups of side by side windows, all with metal bases. The western façade mimics the eastern. On the North side of the western façade there is a continuation of the front brick section that contains 6 narrow vertical panes creating a tower effect; 5 glass and 1 metal. The rest of the is broken into 2 sections, brick and concrete. The lower brick section, starting with the North side, has a tripart window followed by a metal door with a side by side window on the South side. Continuing South, there is a large metal door followed by a side by side window. There are 2 double hung 1/1 sash windows. Towards the rear of the , there is a covered entryway. Above the brick section, 6 side by side windows with metal bases followed by 2 small square openings and another side by side window are present. The top level has 7 side by side windows with metal bases with 2 small square openings folloed by 2 side by side windows and a metal vent. The West side also has a brick chimney towards the rear and on the second story, a covered suspended walkway of brick and glass connecting to the main level of the Church.





CG AS-010-089

## MISSOURI HISTORIC PROPERTY INVENTORY FORM

REFERENCE NUMBER		A. HIST	ORIC NAME					
B. COUNTY		C. OTHE	R NAME (S)					
031 Cape Girar	deau							
D. ADDRESS				E. CITY		F. VICINITY	G. RESTRICTED	H. ACREAGE
926 Broadway					Sirardeau			
I. SECTION	J. TOWNSHIP	K. RANGE	L. SPANISH LAND	GRANT	M. QUARTER SECTION	ONS N. C	WNERSHIP	
6	31	14					PRIVATE LOCAL MIXED	STATE   FEDERAL
O. AGENCY(S)								<del></del>
1. Southeast Missouri State					2.			
P. UTM ZONE	EASTING	NC	ORTHING	US	GS QUADRANGLE	Q. AREA(S	) OF SIGNIFICANCE/COM	ITEXT(S)
1.	1 1 1 1 1		1 1 1 1 1			1. 030 A	Architecture	
2.	1 1 1 1 1		/ / / / /					
2.						2.		
3.			1 1 1 1 1			3.		
4	1 1 1 1 1	/	'			4.		
R. SIGNIFICANT PERSON(S)				T. SIGNIFICAN	Œ	<u> </u>	·····	
1.				Two story re	ctangular church b	ouilding with attic	and basement. The	attic story has a
				brick belt co	urse encircling the	entire building. B	elow that lies a thic	ker stone belt
2.							and wraps around es on around the str	
3.				belt course i	made of stone lies	below and wraps	around to connect to	the front
S. SIGNIFICANT EVENT DATE(S					ding. A fourth stone el. The base of 4 mi			
·	•			on this last l	elt course and stre	etch the length of	the western façade.	On the front
1.			e is a projecting from 4 Ionic coumns.	ont portico with tri	angular pediment a	nd entablature		
2.				See Con	tinuation Sheet		***************************************	

926 Brandway

2. A. ARCHITECT/BUILDER/DESIGNE	R/ENGINEER						
1.		2.			3.		
2.b. ARCHITECTURAL STYLE			2.C.	VERNACULAR TYPE		<del></del>	
52 Classical Revival							
2.D. CONSTRUCTION DATE (CIRCA)	2.E. ALTERATION DATE						
1920	1.	2.	3.		4.	5.	
2.F. RECONSTRUCTION DATE (CIRCA)	2.G. DATE MOVED	2.H. DESTRUCTION DATE	2.I.	OWNER'S NAME & AD	DDRESS (IF DIFFERENT)		
2.J. HISTORIC FUNCTION	<u> </u>						
1. 06 RELIGION	2.		3.		4.		5.
2.K. HISTORIC SUBFUNCTION							
1. 06A Religious Facility	2.	3.		4.		5.	
2.L. NO. OF ANCILLARY STRUCTURES	2.M. RESOURCE	TYPE		2.N. STORIES			
	⋈ BUILDING	SITE STRUCTU	IRE 🗌 OBJECT	1. 2	2.		3.
2.O. STRUCTURAL SYSTEMS	2.P. EXTERIO	R WALL MATERIALS	2.	Q. OTHER MATERIALS			
1.	1. 30 Brick		1.	40 Stone	3.		
2.	2.		2.		4.		
2.R. ROOF SHAPES	2.S. ROOF MAT	ERIALS	2.	T. ROOF FEATURES			
1. FT Flat	1. 63 Aspha	ılt	1.		4.		
2.	2. 50 Meta	I	2.		FOUNDATION MATERIA     SECONDATION MATERIA	ALS	
3.	3.		3.		2.		
2.V. PORCHES 1. R1 Rececessed - 1 story	2.		3.		2.W. PLAN RC Rectangle		
2.X. FURTHER DESCRIPTION				OF ENVIRONMENT AN			
2.Z. SOURCES OF INFORMATION	PREPARED BY			ORGANIZATION			DATE
	Scottie Groff, I	Lauren Miller, and Liz	Murphy	Southeast Misso	uri State University		April 18, 2006

#### MISSOURI HISTORIC BUILDING INVENTORY FORM - CONTINUATION SHEET

PAGE NO.

REFERENCE NUMBER	A. HISTORIC NAME	B. COUNTY	C. ADDRESS
		031 Cape Girardeau	

Under the portico there are 3 evently spaced double doors with 3 rectangular 2/2 stained glass transom lights surrounded by trim. Both sides of the building have a large setback section with 5 arched stained glass windows separated by brick pilasters that extend from the basement line of trim to the entablature trim. The windows each have stone keys. Located directly underneath the lowest belt course lie 5 multi-light windows which coincide with the 5 arched windows. Both façades have 2 projecting elements, one to the North and one on the South. The North projecting element contains 1 trabeated 1/1 square window and 1 double entry door with stained glass transom lights. The South projection matches the North, with an additional window in the attic story. On the Western façade, the rear section extends from the main footprint of the building and the North façade of the extension contains 2 6/6 double hung sash windows on each of the 3 story sections. The rear extionsion projects further from the footprint. The attic level has 5 6/6 double hung sash windows. The main level has 5 windows alternating in size. One set, 6 intotal, is casement while the other, 4 in total, are 6/6 double hung sash windows. On the Eastern façade, there is a suspended covered walkway composed of metal and glass that connects the church to another building.







# MISSOURI HISTORIC PROPERTY INVENTORY FORM

REFERENCE NUMBER  A. HISTORIC NAME  Cape Medical Arts B										
B. COUNTY		C. C	OTHER NAME (S)							
031 Cape Girard	leau	n/a							_	
D. ADDRESS					E. CITY		F. VICINITY		G. RESTRICTED	H. ACREAGE
937 Broadway					Cape (	Sirardeau				n/a
I. SECTION	J. TOWNSHIP	K. RANG	E L. SPANISH	LAND GRAN	T	M. QUARTER SECTION	ONS	N. OV	VNERSHIP	
6	31	14							IVATE LOCAL S	TATE  FEDERAL
O. AGENCY(S)	-									
1. n/a						2. n/a				
P. UTM ZONE	EASTING		NORTHING		US	GS QUADRANGLE	Q. A	REA(S)	OF SIGNIFICANCE/CONT	EXT(S)
1.	1 1 1 1 1		1 1 1	/ /			1.	150 He	ealth/Medicine	
2.	1 1 1 1 1		/ / /	/ /			2.			
3.	1 1 1 1 1		1 1 1 1			3,700	3.			
4.	1 1 1 1 1		1 1 1 1	1			4.			
R. SIGNIFICANT PERSON(S)				T. S	IGNIFICAN	CE		, .	<u> </u>	
1.				—— proj	ecting co	ornice line. Entryw	vay has two c	olumn	entrance way with s supporting a flat p	rojecting porch
2.									ce way is flanked by multi light casement	
3.					recessed wings. Each section has five horizontal multi light casement windows with plain stone sils along both the first and second levels. The far western section which is further recessed has one window on each level.					
S. SIGNIFICANT EVENT DATE(S)										
1.										
2.	-				See Con	inuation Sheet				

MO 780-1257 (5-92) MISSOURI DEPARTMENT OF NATURAL RESOURCES HISTORIC PRESERVATION DEPARTMENT

937 Brondway

2. A. ARCHITECT/BUILDER/DESIGNER/E	ENGINEER			7			
1.		2.			3.		
2.b. ARCHITECTURAL STYLE			2.C.	VERNACULAR TYPE			
60 Late 19 <sup>th</sup> & Early 20 <sup>th</sup> Cer	ntury American Mov	vements					
2.D. CONSTRUCTION DATE 2 (CIRCA)	2.E. ALTERATION DATE						
	1. 1953	2.	3.		4.	5.	
2.F. RECONSTRUCTION DATE (CIRCA)	2.G. DATE MOVED	2.H. DESTRUCTION DAT	TE 2.1	. OWNER'S NAME & A	ADDRESS (IF DIFFERENT)		
2.J. HISTORIC FUNCTION					<del>.</del>		
1. 12 HEALTH CARE	2.		3.		4.		5.
2.K. HISTORIC SUBFUNCTION	<del> = 11</del>						
12D medical business	2.	3.		4.		5.	
2.L. NO. OF ANCILLARY STRUCTURES	2.M. RESOURC	E TYPE		2.N. STORIES			
	BUILDING	SITE STRUCT	URE OBJECT	1. 2	2.		3.
2.O. STRUCTURAL SYSTEMS	2.P. EXTERI	OR WALL MATERIALS	- 2	2.Q. OTHER MATERIA			
1. UD Undetermined	1. 30 brick		1	ı. 71 glass	3.		
2.	2.			2.	4.		
2.R. ROOF SHAPES	2.S. ROOF MA	ATERIALS	-	2.T. ROOF FEATURES	-		
1. FT Flat	1.		:	ι.	4.		
2.	2.			2.	2.U. FOUNDATION MATER  1.	RIALS	
3.	3.			3.	2.		
2.V. PORCHES	2		2		2.W. PLAN RC Rectangle	· · · · · ·	
1.     2.X. FURTHER DESCRIPTION	2.		3. 2.Y. DESCRIPTION	N OF ENVIRONMENT A			
2.Z. SOURCES OF INFORMATION	PREPARED BY		·	ORGANIZATION			DATE
tax forms	Amanda Russ	sell and Chelsea Pogoi	relac	Southeast Miss	souri State University		April 18, 2006



CG-AS-010-091

### MISSOURI HISTORIC PROPERTY INVENTORY FORM

REFERENCE NUMBER	HISTORIC NAME rner Brothers Standa	rd Station							
B. COUNTY		C. C	OTHER NAME (S)						
031 Cape Girard	eau	Blim	npie Subs and Salads						
D. ADDRESS				E. CIT	1	F. VICINITY	G. RESTRICTED	H. ACREAGE	
1001 Broadway		Cape	Girardeau						
I. SECTION	J. TOWNSHIP	K. RANGE	E L. SPANISH LAND	GRANT	M. QUARTER SECTION	ONS	N. OWNERSHIP		
	31	14					□ PRIVATE □ LOCAL □ S     □ MIXED	STATE   FEDERAL	
O. AGENCY(S)									
1.					2.				
P. UTM ZONE	EASTING		NORTHING	U	SGS QUADRANGLE	Q. Al	REA(S) OF SIGNIFICANCE/CON	TEXT(S)	
1.	1 1 1 1 1		1111	,		1. (	1. 050 Commerce		
2.	1 1 1 1 1		1 1 1 1 1	,	•	2.			
3.	1 1 1 1 1		1111	,		3.			
4.	/ / / / /		1 1 1 1 1			4.			
R. SIGNIFICANT PERSON(S)				T. SIGNIFICA	NCE				
1. N/A							ith metal siding accents. st corner. Very substantia	llv	
2.				modified sir	nce originally constr	ructed. Southe	east facing facade with wo nine window bays wit		
3.				awing roofs	. One additional er	ntry door on f	acade and one to north.  Ornamental metal mansar	Aluminum	
S. SIGNIFICANT EVENT DATE(S)	_						drive-up window on west		
1. N/A				side. Formerly a filling station.					
2.				☐ See Continuation Sheet					

MO 780-1257 (5-92) MISSOURI DEPARTMENT OF NATURAL RESOURCES HISTORIC PRESERVATION DEPARTMENT

1001 Trondway

2. A. ARCHITECT/BUILDER/DESIGNER/ENGINEER										
1. Unknown		2.			;	3.				
2.b. ARCHITECTURAL STYLE				2.C. \	VERNACULAR TYPE					
N/A			6	69 Other Vernacular Commercial Building						
2.D. CONSTRUCTION DATE (CIRCA)	2.E. ALTERATION DATE									
c1930	1. 1983	2.	:	3.		4.	5.			
2.F. RECONSTRUCTION DATE (CIRCA)	2.G. DATE MOVED	2.H. DESTRUCTION DAT	ΤE	2.I.	OWNER'S NAME & AD	DRESS (IF DIFFERENT)				
N/A	N/A	N/A		Sua	nn Enterprises, In	c.				
2.J. HISTORIC FUNCTION										
1. 02 COMMERCE/TRADE	2.		3.			4.		5.		
2.K. HISTORIC SUBFUNCTION										
1. Filling Station	2.	3.			4.		5.			
2.L. NO. OF ANCILLARY STRUCTURES	2.M. RESOURCE	TYPE			2.N. STORIES	<u> </u>				
0	■ BUILDING	SITE STRUCT	URE OBJECT		1. 1	2.		3.		
2.O. STRUCTURAL SYSTEMS	2.P. EXTERI	OR WALL MATERIALS		2.0	Q. OTHER MATERIALS	5				
1. LB Load bearing brick	1. 30 Brick			1.	50 Metal	3.				
2.	2. 55 Aluminu			2.		4.				
2.R. ROOF SHAPES	2.S. ROOF MA	TERIALS		2.7	F. ROOF FEATURES					
1. FT Flat	1.			1.		4.				
2.	2.			Ι,		2.U. FOUNDATION MATERIA	ALS			
	Ζ.			2.		1. 65 Concrete				
3.	3.			3.		2.				
2.V. PORCHES 1. OB Other Bay				_		2.W. PLAN				
2.X. FURTHER DESCRIPTION	2.		3. 2.Y. DESCRIPT	ION (	OF ENVIRONMENT AN	RC Rectangle D OUTBUILDINGS				
See Section T			Urban Setting		- Service of the Control of the Cont					
2.Z. SOURCES OF INFORMATION	PREPARED BY				ORGANIZATION			DATE		
Tax Records and Site Visit	Richard Young	g and Elizabeth Ayers			Southeast Misso	uri State University		3-30-06		



MISSOURI HIS	STORIC PROPERTY	INVE	NTOR	CG-AS-OF	10-0	92				
REFERENCE NUMBER				ORIC NAME						
B. COUNTY			C. OTHE	R NAME (S)	· · · · · · · · · · · · · · · · · · ·					
031 Cape	e Girardeau		Shiloh,	LCC						
D. ADDRESS		L			E. CIT	Υ	F. VICINITY	G. RESTRICTED	H. ACREAGE	
1018 Broadway					Саре	Girardeau				
I. SECTION	J. TOWNSHIP	K. R	ANGE	L. SPANISH LAND G	RANT	M. QUARTER SECT	TONS	N. OWNERSHIP		
6	31	1.	4					□ PRIVATE □ LOCAL □     ■ MIXED	STATE FEDERAL	
O. AGENCY(S)  1.						2.				
P. UTM ZONE	EASTING		NC	RTHING		JSGS QUADRANGLE	Q. A	AREA(S) OF SIGNIFICANCE/C	ONTEXT(S)	
1.	1 1 1 1	1		1 1 1 1 1			1.	030 Architecture		
2.	1 1 1 1	1		1 1 1 1 1			2.			
3.	1 1 1 1	/		1 1 1 1 1			3.			
4.	1 1 1 1	/	/	1 1 1 1			4.			
R. SIGNIFICANT PERSO	DN(S)			Т	. SIGNIFIC	ANCE		· · · · · · · · · · · · · · · · · · ·		
1.								hipped roof and a cent		
2.					compositio	n is symmetrical w	ith a centralize	t in place of a window. ed open air porch on fa the west. The eastern	cade. The door is	
3.					nas 3 mult	i-light over single p	ane windows	. Above the porch are t I. The façade is brick wi	two sets single pane	
S. SIGNIFICANT EVENT DATE(S)					oundation	. The eastern faça	de has 5 1/1	pane windows, 2 on the	e lower floor and 3	
1.					on the upper. A one story brick structure has been added on to the back of building. This structure has 3 1/1 double hung sash windows even placed, with a hipped roof.					
2.					☐ See Co	ntinuation Sheet				

2. A. ARCHITECT/BUILDER/DESIGNER/ENGINEER											
1.		2.		3	3.						
2.b. ARCHITECTURAL STYLE			2.C. \	/ERNACULAR TYPE							
80 Other			01 An	nerican Four Squa	re						
2.D. CONSTRUCTION DATE	2.E. ALTERATION DATE										
(CIRCA) 1920	1.	2.	3.		4.	5.					
2.F. RECONSTRUCTION DATE (CIRCA)	2.G. DATE MOVED	2.H. DESTRUCTION DAT	E 2.I.	OWNER'S NAME & AD	DRESS (IF DIFFERENT)						
2.1. HVGTODYO FINIGTYON											
2.J. HISTORIC FUNCTION											
1. 01 DOMESTIC	2.		3.		4.	5.					
2.K. HISTORIC SUBFUNCTION											
1.	2.	3.		4.		5.					
2.L. NO. OF ANCILLARY STRUCTURES	2.M. RESOURC	E TYPE		2.N. STORIES							
	BUILDING	SITE STRUCT	URE OBJECT	1. 2	2.	3.					
2.O. STRUCTURAL SYSTEMS	2.P. EXTER	OR WALL MATERIALS	2.0	Q. OTHER MATERIALS	The state of the s	J					
1. LB Load bearing brick	1. 30 Brick		1.		3.						
2.	2.		2.		4.						
2.R. ROOF SHAPES	2.S. ROOF MA	ATERIALS	2.7	. ROOF FEATURES							
1. HP Hipped	1. 63 Aspł	nalt	1.	DR Dormer	4.						
2.	2.		2.		2.U. FOUNDATION MATERIALS						
2.	۷.		2.		1. 65 Concrete	***************************************					
3.	3.		3.		2.						
2.V. PORCHES	2				2.W. PLAN						
R1 Rececessed - 1 story     XX. FURTHER DESCRIPTION	2.		3.  2.Y. DESCRIPTION (	OF ENVIRONMENT AN	SQ Square D OUTBUILDINGS						
2.Z. SOURCES OF INFORMATION	PREPARED BY			ORGANIZATION		DATE					
	Scottie Groff,	Lauren Miller, and Liz	Murphy	Southeast Misso	uri State University	April 18, 2006					



# CG-A5-0/0-093 MISSOURI HISTORIC PROPERTY INVENTORY FORM

REFERENCE NUMBER	ORIC NAME							
B. COUNTY  031 Cape Girard	deau		R NAME (S)	Linda UX				
D. ADDRESS				E. CIT	<u> </u>	F. VICINITY	G. RESTRICTED	H. ACREAGE
1022 Broadway				Cape	Girardeau			
I. SECTION	J. TOWNSHIP	K. RANGE	L. SPANISH LAND		M. QUARTER SECTI	ONS N. O	WNERSHIP	
6	31	14					RIVATE   LOCAL   !	STATE   FEDERAL
O. AGENCY(S)  1.					2.	-		
P. UTM ZONE	EASTING	NC	ORTHING	U	SGS QUADRANGLE	Q. AREA(S)	OF SIGNIFICANCE/CON	TEXT(S)
1.	1 1 1 1 1		1 1 1 1 1			1. 030 A	rchitecture	
2.	1 1 1 1 1		1 1 1 1 1			2.		
3.	1 1 1 1 1		1 1 1 1 1			3.		
4.	1 1 1 1 1	,	' / / / /			4.		
R. SIGNIFICANT PERSON(S)				T. SIGNIFICA	NCE	•		
1.							de gabbled roof with rojecting rafters. The	
2.				domer has	four ribbon window	s double hung each	th containing three li	ghts. The full
3.		each side.	The door is recesse	d from the porch a	is supported by four and is flanked by 3 d pane on the east an	ouble hung sash		
S. SIGNIFICANT EVENT DATE(S)		hung sash v	window containing	six lights over a sir	ngle pane. Vinyl sidi	ing covers the		
1.	structure half way up the eastern façade. There is one ancillary structure located to the rear of the builing which is not visible from the street. The façade is brick and the foundation is concrete.							
2.			0	☐ See Cor	ntinuation Sheet			
				1				

2. A. ARCHITECT/BUILDER/DESIGNER	A. ARCHITECT/BUILDER/DESIGNER/ENGINEER										
1.		2.		:	3.						
2.b. ARCHITECTURAL STYLE			2.C. '	VERNACULAR TYPE							
65 Bungalow/ Craftsman											
2.D. CONSTRUCTION DATE	2.E. ALTERATION DATE			1 111							
(CIRCA) 1920	1.	2.	3.		4.	5.					
2.F. RECONSTRUCTION DATE (CIRCA)	2.G. DATE MOVED	2.H. DESTRUCTION DA	TE 2.I.	OWNER'S NAME & AD	DRESS (IF DIFFERENT)						
2.J. HISTORIC FUNCTION				<u> </u>							
1. 01 DOMESTIC	2.		3.		4.	5.					
2.K. HISTORIC SUBFUNCTION											
1.	2.	3.		4.		5					
2.L. NO. OF ANCILLARY STRUCTURES	2.M. RESOURCE	TYPE		2.N. STORIES							
1	BUILDING	SITE STRUC		1. 1.5	2.	3.					
2.O. STRUCTURAL SYSTEMS	2.P. EXTERIO	OR WALL MATERIALS	2.0	Q. OTHER MATERIALS	5						
1.	1. 30 Brick		1.		3.						
2.	2. 92 Vinyl		2.		4.						
2.R. ROOF SHAPES	2.S. ROOF MA	TERIALS	2.	T. ROOF FEATURES	-						
1. GB Gable	1. 63 Asph	alt	1.	DR Dormer	4.						
2.	2. 64 Asbe	estos	2.		FOUNDATION MATERIALS     Oncrete						
3.	3.		3.		2.						
2.V. PORCHES	-	· · · · · · · · · · · · · · · · · · ·			2.W. PLAN						
R1 Rececessed - 1 story     XX. FURTHER DESCRIPTION	2.		3.	OF ENVIRONMENT AN	RC Rectangle						
E.S. FORTHER DESCRIPTION			Z.I. DESCRIPTION	OF ERVINORMENT AN	D GOTDOLDINGS						
2.Z. SOURCES OF INFORMATION	PREPARED BY			ORGANIZATION		DATE					
	Scottie Groff,	Lauren Miller, and L	iz Murphy	Southeast Misso	ouri State University	April 18, 2006					



CG. AS -010-094

# MISSOURI HISTORIC PROPERTY INVENTORY FORM

REFERENCE NUMBER		1	STORIC NAME ock's Market					
		Diayio	JCK 5 Market					
B. COUNTY		C. OT	HER NAME (S)					
031 Cape Girard	leau	KZYM	Radio Building					
D. ADDRESS		<u>-</u>		E. CIT	(	F. VICINITY	G. RESTRICTED	H. ACREAGE
1025 Broadway					Girardeau			
I. SECTION	J. TOWNSHIP	K. RANGE	L. SPANISH LAND	GRANT	M. QUARTER SECTI	ONS N	N. OWNERSHIP	
	31	14					X PRIVATE ☐ LOCAL ☐ ☐ MIXED	STATE   FEDERAL
O. AGENCY(S)								
1.					2.			
P. UTM ZONE	EASTING		NORTHING		SGS QUADRANGLE	Q. ARE	EA(S) OF SIGNIFICANCE/CON	NTEXT(S)
1.	1 1 1 1 1			′		1. 05	0 Commerce	
2.	/ / / / /		/ / / / /			2.		
3.	1 1 1 1 1		1 1 1 1 1	,		3.		
4.	1 1 1 1 1		1 1 1 1 1			4.		
R. SIGNIFICANT PERSON(S)				T. SIGNIFICA	NCE			
1. N/A							sandstone veneer and ctangular plan and sho	+
2.				facade foot	orint. Flat roof with	three step par	apet to sides. Ceramic atry door at street level	
3.				northeast fa	cade. Second story	y facade has on	ne aluminum frame three building has four alumi	e pane
S. SIGNIFICANT EVENT DATE(S)		windows on	the second story.	West elevation	has one sealed window	v and an entry		
1. N/A		door on the first floor and a steel fire escape accessing the second story. Second story door and four aluminum framed sliding windows.						
2.		***		☐ See Cor	tinuation Sheet			

MO 780-1257 (5-92) MISSOURI DEPARTMENT OF NATURAL RESOURCES HISTORIC PRESERVATION DEPARTMENT

		1025 F	scoades	311		-
2. A. ARCHITECT/BUILDER/DESIGNER	R/ENGINEER			7		
1. Unknown		2.		;	3.	
2.b. ARCHITECTURAL STYLE			2.C.	VERNACULAR TYPE		
N/A			69 0	Other Vernacular Co	ommercial Building	
2.D. CONSTRUCTION DATE	2.E. ALTERATION DATE					
(CIRCA) c1920	1. c1970	2.	3.		4.	5.
2.F. RECONSTRUCTION DATE (CIRCA)	2.G. DATE MOVED	2.H. DESTRUCTION DAT	TE 2.I.	. OWNER'S NAME & AD	DDRESS (IF DIFFERENT)	
N/A	N/A	N/A	Du	uff, Ronald E. and J	ю В.	
2.J. HISTORIC FUNCTION						
1. 02 COMMERCE/TRADE	2.		3.		4.	5.
2.K. HISTORIC SUBFUNCTION						
1. Industry/Processing	2.	3.		4.		5.
2.L. NO. OF ANCILLARY STRUCTURES	2.M. RESOURCE	TYPE		2.N. STORIES		
0	BUILDING	SITE STRUCT	URE OBJECT	1. 2	2.	3.
2.O. STRUCTURAL SYSTEMS	2.P. EXTERI	OR WALL MATERIALS	2	Q. OTHER MATERIALS	5	
1. LB Load bearing brick	1. 40 Stone		1	l. N/A	3.	
2.	2. 65 Concret	e	2	2.	4.	
2.R. ROOF SHAPES	2.S. ROOF MA	TERIALS	2	2.T. ROOF FEATURES		
1. FT Flat	1.		1	l.	4.	
2.	2.		2	•	2.U. FOUNDATION MATERIALS	
	۷.			•	1. 65 Concrete	
3.	3.		3	3.	2.	
2.V. PORCHES 1.	2.		3.		2.W. PLAN RC Rectangle	
2.X. FURTHER DESCRIPTION See Section T				N OF ENVIRONMENT AN		
2.Z. SOURCES OF INFORMATION	PREPARED BY			ORGANIZATION		DATE
Tax Records and Site Visit	Richard Young	g and Elizabeth Ayers		Southeast Misso	uri State University	March 30, 2006



#### MISSOURI HISTORIC PROPERTY INVENTORY FORM

1412200KI 111210K	AC PROPERTY	TIAA FIAT	OKI I OKII					
REFERENCE NUMBER			HISTORIC NAME v-Way Garment Clea	aners				
B. COUNTY		c. o	THER NAME (S)					
031 Cape Gira	ardeau	The	Church of SEMO					
D. ADDRESS		<b>1</b>		E. CIT	Υ	F. VICINITY	G. RESTRICTED	H. ACREAGE
1027 Broadway				Cape	Girardeau			
I. SECTION	J. TOWNSHIP	K. RANGE	L. SPANISH LAN	D GRANT	M. QUARTER SECT	IONS	N. OWNERSHIP	
	31	14					⊠ PRIVATE □ LOCAL □ □ MIXED	STATE   FEDERAL
O. AGENCY(S)						<del>-</del> -		
1.					2.			
P. UTM ZONE	EASTING		NORTHING	T	JSGS QUADRANGLE	Q. ARI	EA(S) OF SIGNIFICANCE/CO	NTEXT(S)
1.	1 1 1 1 1	'	1 1 1 1	1		1. 05	50 Commerce	
2.	1 1 1 1 1	,	1 1 1 1	/		2.		
3.	1 1 1 1 1		1 1 1 1	1		3.		
4.	1 1 1 1 1		1 1 1 1 1	1		4.		
R. SIGNIFICANT PERSON(S)				T. SIGNIFICA	ANCE			
1. N/A 2.				- rectangulai		ade. Stretcher	bond brick with flat roo	
Z.							ides. Glazed ceramic til nked by large aluminui	
3.		•		framed pla	te glass display win	dows extending	g almost to the ends of bove windows. Above	f facade. Wood
S. SIGNIFICANT EVENT DATE		rectangula	r section of tan brid	k contrast with	the facade's red brick.	·		
1. N/A		Equally spaced decorative brick corbels extend from the facade just below the roof line. Four single pane aluminum framed windows and loading dock on east side. Concrete foundation.						
2.				☐ See Co	ntinuation Sheet			

2. A. ARCHITECT/BUILDER/DESIGNER/ENGINEER									
1. Unknown		2.			3	3.			
2.b. ARCHITECTURAL STYLE				2.C. \	/ERNACULAR TYPE				
N/A				64 Sir	ngle Entry with Dis	splay Windows			
2.D. CONSTRUCTION DATE	2.E. ALTERATION DATE								
(CIRCA) c1920	1.	2.		3.		4.	5.		
2.F. RECONSTRUCTION DATE	2.G. DATE MOVED	2.H. DESTRUCTION DAT	TE	2.I.	OWNER'S NAME & AD	DDRESS (IF DIFFERENT)			
(CIRCA) N/A	N/A	N/A		Juda	ah Investments, L	LC			
2.J. HISTORIC FUNCTION									
1. 02 COMMERCE/TRADE	2.		3.			4.		5.	
2.K. HISTORIC SUBFUNCTION									
O2E Specialty Store	2.	3.			4.		5.		
2.L. NO. OF ANCILLARY STRUCTURES	2.M. RESOURC	E TYPE			2.N. STORIES				
0	BUILDING	SITE STRUCT	TURE OBJEC		1. 1	2.		3.	
2.O. STRUCTURAL SYSTEMS	2.P. EXTERI	OR WALL MATERIALS		2.0	Q. OTHER MATERIALS	5			
1. LB Load bearing brick	1. 30 Brick			1.	N/A	3.			
2.	2.			2.		4.			
2.R. ROOF SHAPES	2.S. ROOF MA	ATERIALS		2.T	r. Roof Features				
1. FT Flat	1.			1.		4.			
						2.U. FOUNDATION MATER	IALS		
2.	2.			2.		1. 65 Concrete			
3.	3.			3.		2.			
2.V. PORCHES					Tamar III	2.W. PLAN			
1.     2.X. FURTHER DESCRIPTION	2.		3. 2.Y. DESCRIF	PTION (	OF ENVIRONMENT AN	RC Rectangle  ID OUTBUILDINGS			
Currently Vacant-Briefly Churc			Urban Setti						
2.Z. SOURCES OF INFORMATION	PREPARED BY				ORGANIZATION			DATE	
Tax Records and Site Visit	Richard Your	ng and Elizabeth Ayers	5		Southeast Misso	ouri State University		March 30, 2006	

The CHURCHESEMO Marguerite!
Bourique

MISSOURI HISTORI	C PROPERTY I	NVENTO	RY FORM	0	5-AS-0/C	0-094	Þ			
REFERENCE NUMBER			STORIC NAME er Bakery							
B. COUNTY		С. ОТІ	HER NAME (S)							
031 Cape Girard	deau	Print :	It Press							
D. ADDRESS			E. CITY F.			r G	. RESTRICTED	H. ACREAGE		
1029 Broadway		Cape (	Girardeau							
I. SECTION	J. TOWNSHIP	K. RANGE	L. SPANISH LAND GRAN	T	M. QUARTER SECTI	ONS	N. OWN	ERSHIP		
	31	14					⊠ PRIV	ATE LOCAL :	STATE   FEDERAL	
O. AGENCY(S)										
1.					2.					
P. UTM ZONE	EASTING	ı	NORTHING	US	GS QUADRANGLE	Q. A	AREA(S) OF	SIGNIFICANCE/CON	TEXT(S)	
1.	1 1 1 1 1		1 1 1 1 1			1.	050 Com	nmerce		
2.	1 1 1 1 1		1 1 1 1 1			2.				
3.	1 1 1 1 1		1 1 1 1 1			3.				
4.	1 1 1 1 1		1 1 1 1 1			4.				
R. SIGNIFICANT PERSON(S)			T. SI	GNIFICAN	ICE					
1. N/A					ernacular commerc					
2.	with	glazed	ceramic tile caps. Substitute the confidence of	Shallow deco	rative bri	ick corbels extend				
3.	widt	h alumir	num framed plate	glass display	windows	. The first vertica	al			
S. SIGNIFICANT EVENT DATE(S)			riginal brick facade			indicing accp for				
1. N/A										
2.				See Con	tinuation Sheet					

MO 780-1257 (5-92) MISSOURI DEPARTMENT OF NATURAL RESOURCES HISTORIC PRESERVATION DEPARTMENT

2. A. ARCHITECT/BUILDER/DESIGNER/ENGINEER										
1. Unknown		2.			3	3.				
2.b. ARCHITECTURAL STYLE			2	2.C. VERNACULAR TYPE						
N/A			64	64 Single Entry with Display Windows						
2.D. CONSTRUCTION DATE (CIRCA)	2.E. ALTERATION DATE									
c1930	1. 1980	2.	3	3.		4.	5.			
2.F. RECONSTRUCTION DATE (CIRCA)	2.G. DATE MOVED	2.H. DESTRUCTION DA	TE	2.I.	OWNER'S NAME & AD	DRESS (IF DIFFERENT)				
N/A	N/A	N/A		Stro	p, Doyle W. and E	Brenda K.				
2.J. HISTORIC FUNCTION										
1. 02 COMMERCE/TRADE	2.		3.			4.		5.		
2.K. HISTORIC SUBFUNCTION										
1. Unkown	2.	3.			4.		5.			
2.L. NO. OF ANCILLARY STRUCTURES	2.M. RESOURCE	TYPE			2.N. STORIES					
0	BUILDING	SITE STRUCT	TURE OBJECT		1. 1	2.		3.		
2.0. STRUCTURAL SYSTEMS	2.P. EXTERI	OR WALL MATERIALS		2.Q	OTHER MATERIALS					
1. LB Load bearing brick	1. 30 Brick			1.		3.				
2.	2. 55 Aluminu			2. 4.						
2.R. ROOF SHAPES	2.S. ROOF MA	TERIALS		2.T	. ROOF FEATURES					
1. FT Flat	1.			1.		4.				
2.	2.			2.		2.U. FOUNDATION MATERIALS	S			
<b>4.</b>	۷.			<u> </u>		1. 65 Concrete		····		
3.	3.			3.		2.				
2.V. PORCHES 1.				<u></u>		2.W. PLAN				
2.X. FURTHER DESCRIPTION	2.	***************************************	3. 2.Y. DESCRIPTI	ION C	OF ENVIRONMENT ANI	RC Rectangle D OUTBUILDINGS				
See Section T			Urban Setting		. ITTEROTER AND					
2.Z. SOURCES OF INFORMATION	PREPARED BY				ORGANIZATION			DATE		
Tax Records and Site Visit	Richard Young	g and Elizabeth Ayers	;		Southeast Missou	uri State University		March 30, 2006		



CG-AS-010-097

### MISSOURI HISTORIC PROPERTY INVENTORY FORM

REFERENCE NUMBER		A. H	HISTORIC NAME	<del>-</del>					
B. COUNTY			OTHER NAME (S)						
031 Cape Girard	eau ————————————————————————————————————	51111	oh, LCC			¥		<b>-</b>	
D. ADDRESS				E. CIT	(	F. VICINITY	G. RESTRICTED	H. ACREAGE	
1030 Broadway					Girardeau				
I. SECTION	J. TOWNSHIP	K. RANGE	E L. SPANISH LAND	GRANT	M. QUARTER SECTION	ONS N	N. OWNERSHIP		
6	31	14			□ PRIVATE □ LOCAL □ ST.     □ MIXED				
O. AGENCY(S)									
1.					2.				
P. UTM ZONE	EASTING		NORTHING	U	SGS QUADRANGLE	Q. ARE	A(S) OF SIGNIFICANCE/CONT	EXT(S)	
1.	1 1 1 1 1		11111	,		1. 03	30 Architecture	,	
2.	1 1 1 1 1		1 1 1 1 1			2.			
3.	1 1 1 1 1		1 1 1 1 1	,		3.			
4.	1 1 1 1 1		1 1 1 1 1			4.			
R. SIGNIFICANT PERSON(S)			******	T. SIGNIFICA	NCE				
1.			AA				ipped roof and a centrall in place of a window. T		
2.							eate a small comic shop.		
3.		addition an	d the building share	e wide overhan	1/1 large display windov ing eaves. Above the pr rindows. The façade is b	otrution are two			
S. SIGNIFICANT EVENT DATE(S)		concrete fo			5 5 1/1 pane windows, 2				
2.									
۷.				☐ See Continuation Sheet					

MO 780-1257 (5-92) MISSOURI DEPARTMENT OF NATURAL RESOURCES HISTORIC PRESERVATION DEPARTMENT

P.O. BOX 176 JEFFERSON CITY, MO 65102

1030 Broadway 2. A. ARCHITECT/BUILDER/DESIGNER/ENGINEER 1. 2. 3. 2.b. ARCHITECTURAL STYLE 2.C. VERNACULAR TYPE 80 Other 01 American Four Square 2.D. CONSTRUCTION DATE 2.E. ALTERATION DATE (CIRCA) 1920 2. 3. 5. 4. 2.I. OWNER'S NAME & ADDRESS (IF DIFFERENT) 2.F. RECONSTRUCTION DATE 2.G. DATE MOVED 2.H. DESTRUCTION DATE (CIRCA) 2.J. HISTORIC FUNCTION 1. 01 DOMESTIC 2. 3. 4. 5. 2.K. HISTORIC SUBFUNCTION 2.M. RESOURCE TYPE 2.L. NO. OF ANCILLARY STRUCTURES 2.N. STORIES 

 □ BUILDING 
 □ SITE 
 □ STRUCTURE 
 □ OBJECT

 2.O. OTHER MATERIALS 2.O. STRUCTURAL SYSTEMS 2.P. EXTERIOR WALL MATERIALS 1. LB Load bearing brick 1. 30 Brick 1. 3. 2. 92 Vinyl 2. 2.R. ROOF SHAPES 2.S. ROOF MATERIALS 2.T. ROOF FEATURES 1. HP Hipped 1. 63 Asphalt 1. DR Dormer 2.U. FOUNDATION MATERIALS 2. 2. 2. 1. 65 Concrete 3. 3. 3. 2. 2.V. PORCHES 2.W. PLAN RC Rectangle 2.X. FURTHER DESCRIPTION 2.Y. DESCRIPTION OF ENVIRONMENT AND OUTBUILDINGS

ORGANIZATION

Southeast Missouri State University

DATE

April 18, 2006

2.Z. SOURCES OF INFORMATION

PREPARED BY

Scottie Groff, Lauren Miller, and Liz Murphy



### CG-AS-C/2・0 ? 8 MISSOURI HISTORIC PROPERTY INVENTORY FORM

REFERENCE NUMBER  A. HISTORIC NAME Campus Book Sto  B. COUNTY  C. OTHER NAME (S)									
B. COUNTY		C. 01	THER NAME (S)						
031 Cape Girard	leau	SEM	10 Human Performai	nce Center					
D. ADDRESS				E. CITY	,	F. VICINITY	G. RESTRICTED	H. ACREAGE	
1031 and 1031A				Cape	Girardeau				
I. SECTION	J. TOWNSHIP	K. RANGE	L. SPANISH LAND	GRANT	M. QUARTER SECTION	ONS	N. OWNERSHIP		
	31	14					□ PRIVATE □ LOCAL □     □ MIXED	STATE FEDERAL	
O. AGENCY(S)									
1.					2.				
P. UTM ZONE	EASTING		NORTHING	U	SGS QUADRANGLE	Q. A	REA(S) OF SIGNIFICANCE/CO	NTEXT(S)	
1.			1 1 1 1 1			1. (	050 Commerce		
2.	1 1 1 1 1 1 1					2.			
3.	1 1 1 1 1		1 1 1 1 1			3.			
4.	1 1 1 1 1		1 1 1 1 1			4.			
R. SIGNIFICANT PERSON(S)				T. SIGNIFICAN	NCE				
1. N/A							rith rectangular plan and on. Stretcher bond brick		
2.				Horizontally	parapetted facade	with five step	pped parapet on west si inum framed doors on f	ide.	
3.				with eastern	most flanked by a	luminum fram	ned display windows. Two	vo aluminum	
S. SIGNIFICANT EVENT DATE(S)		The vertical	ly grooved aluminu	ım siding evid	lent on 1029 Broadway	covers the			
1. N/A		street level facade of this structure. Two aluminum framed windows and three sealed doors on exposed western elevation.							
2.				☐ See Continuation Sheet					

1031-1031A Broadway

2. A. ARCHITECT/BUILDER/DESIGNE	R/ENGINEER			7		
1. Unknown		2.			3.	
2.b. ARCHITECTURAL STYLE			2.	C. VERNACUL	AR TYPE	
N/A			67	' Multiple Er	ntry with Display Windows	
2.D. CONSTRUCTION DATE (CIRCA)	2.E. ALTERATION DATE					
c1930	1. 1980	2.	3.		4.	5.
2.F. RECONSTRUCTION DATE (CIRCA)	2.G. DATE MOVED	2.H. DESTRUCTION DAT	TE 2	2.I. OWNER'S	NAME & ADDRESS (IF DIFFERENT)	
N/A	N/A	N/A	S	Strop, Doyle	W. and Brenda K.	
2.J. HISTORIC FUNCTION						
1. 02 COMMERCE/TRADE	2.		3.		4.	5.
2.K. HISTORIC SUBFUNCTION						
1. Unknown	2.	3.			4.	5.
2.L. NO. OF ANCILLARY STRUCTURES	2.M. RESOURC	E TYPE		2.N. STO	RIES	
0	BUILDING	SITE STRUCT	URE OBJECT	1. 2	2.	3.
2.O. STRUCTURAL SYSTEMS	2.P. EXTERI	OR WALL MATERIALS		2.Q. OTHER		
1. LB Load bearing brick	1. 30 Brick			1.	3.	
2.	2. 55 Aluminu	ım		2.	4.	
2.R. ROOF SHAPES	2.S. ROOF MA	ATERIALS		2.T. ROOF F	EATURES	
1. FT Flat	1.			1.	4.	
2.	2.			2.	<ol> <li>2.u. FOUNDATION MATE</li> <li>65 Concrete</li> </ol>	RIALS
3.	3.			3.	2.	
2.V. PORCHES 1.	2		2		2.W. PLAN RC Rectangle	
2.X. FURTHER DESCRIPTION	2.		3. 2.Y. DESCRIPTION	ON OF ENVIRO	DIMENT AND OUTBUILDINGS	
2.Z. SOURCES OF INFORMATION	PREPARED BY			ORGANI	ZATION	DATE
Tax Records and Site Visit	Richard Youn	g and Elizabeth Ayers		Southe	ast Missouri State University	March 30, 2006



## CG-AS-010-099 MISSOURI HISTORIC PROPERTY INVENTORY FORM

REFERENCE NUMBER		A. H	HISTORIC NAME									
B. COUNTY		c. c	OTHER NAME (S)									
031 Cape Girar	deau	Shile	oh, LCC									
D. ADDRESS				E. CITY	,	F. VICINITY	G. RESTRICTED	H. ACREAGE				
1032 Broadway				Cape	Girardeau							
I. SECTION	J. TOWNSHIP	K. RANGE	E L. SPANISH LAN	D GRANT	M. QUARTER SECTI	ONS	N. OWNERSHIP					
6	31	14					☐ PRIVATE ☐ LOCAL ☐ : ☐ MIXED	STATE   FEDERAL				
O. AGENCY(S)								A4.00				
1.					2.							
P. UTM ZONE	EASTING		NORTHING	U	SGS QUADRANGLE	Q. AF	REA(S) OF SIGNIFICANCE/CON	TEXT(S)				
1.	1 1 1 1 1		1 1 1 1	1	,	1. 030 Architecture						
2.	1 1 1 1 1		1 1 1 1	1		2.						
3.	1 1 1 1 1		1 1 1 1	1		3.						
4.	1 1 1 1 1		1 1 1 1	1		4.						
R. SIGNIFICANT PERSON(S)				T. SIGNIFICA	NCE							
1.							glow. It is front gabbled entrally placed is the dom					
2.				feature. Ba	re rafters expose o	ceadershake p	lants with a centrally place	ced window in				
3.							slopes down to reviel tweed in. These bays are ma					
		with two sla	bs of faux ashlar o	cut stone. Eac	ch slab contains small tra	nsom lights. A						
S. SIGNIFICANT EVENT DATE(S		dominant cross gable protrues from the east elevation and houses a band of three horizontal double hung windows.										
1.						☐ See Continuation Sheet						
2.				See Cor	iunuation Sheet							

2. A. ARCHITECT/BUILDER/DESIGNER/EN	IGINEER						
1.		2.		;	3.		
2.b. ARCHITECTURAL STYLE			2.C.	VERNACULAR TYPE			
80 Vernacular Bungalow							
2.D. CONSTRUCTION DATE 2.E (CIRCA)	E. ALTERATION DATE		<u> </u>				
1920		2.	3.		4.	5.	
2.F. RECONSTRUCTION DATE 2.0 (CIRCA)	G. DATE MOVED	2.H. DESTRUCTION DAT	TE 2.I.	OWNER'S NAME & AD	DDRESS (IF DIFFERENT)		
2.J. HISTORIC FUNCTION							
1. 01 DOMESTIC	2.		3.		4.		5.
2.K. HISTORIC SUBFUNCTION	100						
1.	2.	3		4.		5.	
2.L. NO. OF ANCILLARY STRUCTURES	2.M. RESOURCE	TYPE		2.N. STORIES			2
	BUILDING	SITE STRUCT	URE OBJECT	1. 2	2.		3.
2.O. STRUCTURAL SYSTEMS	2.P. EXTERIO	OR WALL MATERIALS	2.	Q. OTHER MATERIALS			<u>J.</u>
1.	1. 30 Brick		1.		3.		
2.	2. 21 Weather	board	2.		4.		
2.R. ROOF SHAPES	2.S. ROOF MA	TERIALS	2.	T. ROOF FEATURES			<u> </u>
1. GB Gable	1. 64 Asbe	stos	1.		4.		
	_		_		2.U. FOUNDATION MATE	RIALS	
2.	2.		2.		1. 65 Concrete		
3.	3.		3.		2.		
2.V. PORCHES					2.W. PLAN		
1. 2.X. FURTHER DESCRIPTION	2.		3.	OF ENVIRONMENT AN	RC Rectangle		
2.A. TORTHER DESCRIPTION			2.1. DESCRIPTION	OF FRATKOMHEM AN	40 COLDOILDINGS		
2.Z. SOURCES OF INFORMATION	PREPARED BY		<u> </u>	ORGANIZATION			DATE
	Scottie Groff,	Lauren Miller, and Li	z Murphy	Southeast Misso	ouri State University	:	April 18, 2006



(G-AS-010-100

#### MISSOURI HISTORIC PROPERTY INVENTORY FORM

REFERENCE NUMBER  A. HISTORIC NAME  B. COUNTY  C. OTHER NAME (S)								
B. COMMITY  031 Cape Gira	rdeau	С. ОТН	er name (S)					
D. ADDRESS				E. CITTY		F. VICINITY	G. RESTRUCTED	HL ACREAGE
1034 Broadway				Cape G	iirardeau			
1. SECTION	JI. TOWNSHIP	IK. RANGE	L. SPANISH LAND GR	ANT	M. QUARTER SECTI	ons nlo	MINERSHIP	
06	31	14				1	RIVATE   LOCAL   S	TATE FEDERAL
O. AGENCY(S)  1.					2.			
P. UTIM ZONE	EASTING	N	DRITHING	us	GS QUIADRANIGLE	Q. AREA(S)	OF SIGNIFICANCE/CONT	IEXT(S)
1.		,	/ / / / /			1. 050 -	Commerce	
2.						2.		
3.			/ / / / / /			3.		
4.	# # # # #					4.		
R. SIGNIIFICANT PERSON(S)			T.	SIGNIFICAN	Œ			
1. 2.			is wi	one story with awnings	with brick base an and a single entr	d aluminum cornic ance door facing t	otruding front. The e. Front façade has ne west elevation. T ge windows with awi	two windows he west
3.	•		m	oulding. M	lain section of buil	lding has a front fa	cing gable that attac	hes to the
S. SIGNIFICANT EVENT DATE(	se se tri	gmented a cond story	rches and stone s where the roof m	ills. The west elev leets the house. T	Front façade has wi ation has three wind ne first floor of west sash windows all with	ows on the elevation has a		
2.	2.							

1034 Broadway 2. A. ARCHITECT/BUILDER/DESIGNER/ENGINEER 2. 3. 2.b. ARCHITECTURAL STYLE 2.C. VERNACULAR TYPE 07 - Gabled Ell 2.D. CONSTRUCTION DATE 2.E. ALTERATION DATE (CERCA) 1960 3. 2. 5. 2.F. RECONSTRUCTION DATE 2.G. DATE MOVED 2.H. DESTRUCTION DATE 2.1. OWNER'S NAME & ADDRESS (OF DOFFERENT) (CIRCA) 2.1. HISTORIC FUNCTION 1. 01 DOMESTIC 2. 02 COMMERCE/TRADE 5. 2.K. HISTORIC SUBFUNCTION 2.M. RESOURCE TYPE 2.L. NO. OF ANCILLARY STRUCTURES 2.NL STORGES BUILDING SITE STRUCTURE OBJECT 2.Q. OTHER MATERIALS 2.0. STRUCTURAL SYSTEMS 2.P. EXTERBOR WALL MATERIALS 1. 30 - Brick 2. 2.R. ROOF SHAPES 2.S. ROOF MATERIALS 2.T. ROOF FEATURES 1. GB Gable 1. 63 - Asphalt 2.UL FOUNDATION MATERIALS 2. 2. FT Flat 1. 65 - Concrete 3. 3. 2.V. PORCHES 2.W. PLAN 2.X. FURTHER DESCRIPTION 2.Y. DESCRIPTION OF ENVIRONMENT AND OUTBUILDINGS

**ORGANIZATION** 

Southeast Missouri State University

DATE

04-18-06

2.Z. SOURCES OF INFORMATION

PREPARED BY

Lauren Miller, Scottie Groff, Liz Murphy





#### MISSOURI HISTORIC PROPERTY INVENTORY FORM

CG. AS-010-101

REFERENCE NUMBER A. HISTORIC NAME Rhea Optical  B. COUNTY C. OTHER NAME (S)			Optical					
B. COUNTY		C. OT	HER NAME (S)					
031 Cape Girar	deau	Unkn	own					
D. ADDRESS		<b>!</b>		E. CI	ΓY	F. VICINITY	G. RESTRICTED	H. ACREAGE
1105 Broadway				Саре	e Girardeau			
I. SECTION	J. TOWNSHIP	K. RANGE	L. SPANISH LAND	GRANT	M. QUARTER SECTION	ONS N. C	WNERSHIP	
	31	14					RIVATE   LOCAL   S MIXED	STATE   FEDERAL
O. AGENCY(S)								
1.					2.			
P. UTM ZONE	EASTING		NORTHING		USGS QUADRANGLE	Q. AREA(S	) OF SIGNIFICANCE/CONT	rext(s)
1.	1 1 1 1 1			'		1. 030 A	rchitecture	
2.	1 1 1 1 1		1 1 1 1 1			2.		
3.	1 1 1 1 1		1 1 1 1 1	,		3.		
4.	1 1 1 1 1		1 1 1 1 1			4.		
R. SIGNIFICANT PERSON(S)				T. SIGNIFIC	ANCE			
1. N/A					front facade with ro		d asymmetrical one flat roof and cement	
2.				parapet ca	ips. Art Moderne sty	le. Stretcher bond	tan brick. Ground levent flanked by 14 (see	vel
3.				each side)	aluminum framed p	late glass window	s wrapping around rong facade. Two glass	ounded
S. SIGNIFICANT EVENT DATE(S)				and two 6	/ 3 steel frame wind	ows on east side o	of two story section. I	Large
1. N/A				with shed	roof extends length	of one story east	de. Open concrete p elevation. Multiple s n corrugated texture.	teel framed
2.				☐ See Co	ontinuation Sheet			

2. A. ARCHITECT/BUILDER/DESIGNER	/ENGINEER			$\mathcal{J}$			
1. Unknown		2.		<u> </u>	3.		
2.b. ARCHITECTURAL STYLE			2.C.	VERNACULAR TYPE			
71							
2.D. CONSTRUCTION DATE (CIRCA)	2.E. ALTERATION DATE						
c1958	1.	2.	3.		4. 5.		
2.F. RECONSTRUCTION DATE (CIRCA)	2.G. DATE MOVED	2.H. DESTRUCTION DAT	E 2.I.	OWNER'S NAME & AD	DRESS (IF DIFFERENT)		
(Circu)			Rh	ea Optical Co			
2.J. HISTORIC FUNCTION							
1. 02 COMMERCE/TRADE	2.		3.		4.	5.	
2.K. HISTORIC SUBFUNCTION							
1.	2.	3.		4.	5	,	
2.L. NO. OF ANCILLARY STRUCTURES	2.M. RESOURC	E TYPE		2.N. STORIES			
0	BUILDING	SITE STRUCT	URE OBJECT	1. 2	2.	3.	
2.O. STRUCTURAL SYSTEMS	2.P. EXTERI	OR WALL MATERIALS	2	.Q. OTHER MATERIALS	5		
1. UD Undetermined	1. 65 Concre	ete	1	•	3.		
2.	2. 30 Brick		2	2. 4.			
2.R. ROOF SHAPES	2.S. ROOF MA	ATERIALS	2	T. ROOF FEATURES			
1. FT Flat	1.		1		4.		
					2.U. FOUNDATION MATERIALS		
2.	2.		2	•	1. 65 Concrete		
3.	3.		3		2.		
	J.			·			
2.V. PORCHES  1. AW Awning	2.		3.		2.W. PLAN LS L-shape		
2.X. FURTHER DESCRIPTION	۷.		2.Y. DESCRIPTION	OF ENVIRONMENT AN			
			Urban Setting				
2.Z. SOURCES OF INFORMATION	PREPARED BY			ORGANIZATION		DATE	
Tax Records and Site Visit	Richard Youn	g and Elizabeth Ayers		Southeast Misso	uri State University	June 3, 2006	



#### MISSOURI HISTORIC PROPERTY INVENTORY FORM

REFERENCE NUMBER			STORIC NAME tesy Cleaners							
B. COUNTY		C. OT	HER NAME (S)							
031 Cape Girar	deau									
D. ADDRESS				E. CIT	Υ	F. VICINITY	G. RESTRICTED	H. ACREAGE		
1107 Broadway				Cape	Girardeau					
I. SECTION	J. TOWNSHIP	K. RANGE	L. SPANISH LAND	GRANT	M. QUARTER SECTION	ONS N. O	WNERSHIP			
	31	14					RIVATE   LOCAL   S MIXED	STATE   FEDERAL		
O. AGENCY(S)										
1.					2.					
P. UTM ZONE	EASTING		NORTHING		JSGS QUADRANGLE	Q. AREA(S)	OF SIGNIFICANCE/CON	TEXT(S)		
1.	1 1 1 1 1		1 1 1 1 1			1. 030 A	rchitecture			
2.	1 1 1 1 1	,	1 1 1 1 1			2.				
						2.				
3.	11111		1 1 1 1 1			3.				
4.	1 1 1 1 1		1 1 1 1 1			4.				
R. SIGNIFICANT PERSON(S)	· · · · · · · · · · · · · · · · · · ·	· · · · · · · · · · · · · · · · · · ·		T. SIGNIFIC	ANCE	<u> </u>				
1. N/A					front facade with ro to rear. Shallow L s					
2.				parapet ca	ps. Art Moderne styl	le. Stretcher bond	tan brick. Ground flo ed on by five alumin			
3.				framed dis		ner side. This wind	ow placement is rep			
S. SIGNIFICANT EVENT DATE(S)				Drive-up w	indow and 15 steel	casement windows	s on west elevation.			
1. N/A				face. Conc	latform porch with s rete foundation with 1 to 1105 Broadway.	corrugated textur	ength of one story e e. Architectural	ast		
2.				☐ See Continuation Sheet						
				See Continuation Sheet						

1107 Brandway

2. A. ARCHITECT/BUILDER/DESIGNER	A. ARCHITECT/BUILDER/DESIGNER/ENGINEER										
1. Unknown		2.		:	3.						
2.b. ARCHITECTURAL STYLE			2.C.	VERNACULAR TYPE							
71											
2.D. CONSTRUCTION DATE (CIRCA)	2.E. ALTERATION DATE										
c1958	1.	2.	3.		4.	5.					
2.F. RECONSTRUCTION DATE (CIRCA)	2.G. DATE MOVED	2.H. DESTRUCTION DAT	TE 2.I.	OWNER'S NAME & AD	DDRESS (IF DIFFERENT)						
(CINOA)			Rhe	ea Optical Co Etal							
2.J. HISTORIC FUNCTION			-								
1. 02 COMMERCE/TRADE	2.		3.		4.		5.				
2.K. HISTORIC SUBFUNCTION											
1.	2.	3.		4.		5.					
2.L. NO. OF ANCILLARY STRUCTURES	2.M. RESOURC	E TYPE		2.N. STORIES							
0	Building	SITE STRUCT	TURE OBJECT	1. 2	2.		3.				
2.O. STRUCTURAL SYSTEMS	2.P. EXTER	OR WALL MATERIALS	2.	Q. OTHER MATERIALS	S						
1. UD Undetermined	1. 65 Concre	ete	1.	•	3.						
2.	2. 30 Brick		2.	•	4.						
2.R. ROOF SHAPES	2.S. ROOF M	ATERIALS	2.	T. ROOF FEATURES							
1. FT Flat	1.		1.		4.						
					2.U. FOUNDATION MATER	IALS					
2.	2.		2	-	1. 65 Concrete						
3.	3.		3		2.						
2.V. PORCHES					2.W. PLAN						
1. AW Awning	2.		3.	OF ENVIRONMENT AN	LS L-shape						
2.X. FURTHER DESCRIPTION			Urban Setting	OF ENVIKONMENT AN	NO OO I BOILDINGS						
2.Z. SOURCES OF INFORMATION	PREPARED BY			ORGANIZATION			DATE				
Tax Records and Site Visit	Richard Your	ng and Elizabeth Ayers	5	Southeast Misso	ouri State University		April 3, 2006				



# MISSOURI HISTORIC PROPERTY INVENTORY FORM

REFERENCE NUMBER			HISTORIC I ter's Hair								
B. COUNTY	•	C. C	OTHER NAM	1E (S)						*	
031 Cape Girard	leau										
D. ADDRESS					E. CIT	Υ	F. VICINITY	,	G. RESTRICTED	H. ACREAGE	
1115 and 1117 Broadway					Cape	Cape Girardeau					
I. SECTION	J. TOWNSHIP	K. RANG	E L.	SPANISH LAND	GRANT	M. QUARTER SECTI	TONS N. OWNERSHIP				
5	31	14							RIVATE 🗌 LOCAL 🔲 S NIXED	TATE   FEDERAL	
O. AGENCY(S)											
1.						2.					
P. UTM ZONE	UTM ZONE EASTING NORTHING					JSGS QUADRANGLE	Q. A	REA(S)	OF SIGNIFICANCE/CONT	EXT(S)	
1.	1 1 1 1 1		/ /	'			1.	050 C	ommerce		
2.	1 1 1 1 1		/ /	'			2.				
3.	1 1 1 1 1		/ /	'			3.				
4.	1 1 1 1 1		1 1	1 1 1			4.				
R. SIGNIFICANT PERSON(S)			•		T. SIGNIFIC	ANCE					
1.					1115 BRO	ADWAY:					
2.						commercial one sto					
۷.									ment block with full width shed canopy s	shelters façade.	
3.					Wooden sh	nakes cover canopy	. Asymmetric	ally pl	aced entry door at v	vest end of	
S. SIGNIFICANT EVENT DATE(S)						and shares façade.	uminum tram	iea ais	play windows. Conj	OINS 1117	
1.											
2.					⊠ See Continuation Sheet						


1115 + 1117 Broadway

2. A. ARCHITECT/BUILDER/DESIGNER	/ENGINEER				<del></del>			
1.		2.			3	3.		
2.b. ARCHITECTURAL STYLE			2.0	C. VERI	NACULAR TYPE			
			67	Multip	ole Entry with D	Display Windows		
2.D. CONSTRUCTION DATE (CIRCA)	2.E. ALTERATION DATE							
	1.	2.	3.			4.	5.	
2.F. RECONSTRUCTION DATE (CIRCA)	2.G. DATE MOVED	2.H. DESTRUCTION DAT	ΓE 2.	2.I. OWNER'S NAME & ADDRESS (IF DIFFERENT)				
(Circly)			Jı	udah 1	Investments, L	LC		
2.J. HISTORIC FUNCTION		-			<del></del>			
1. 02 COMMERCE/TRADE	2.		3.			4.		5.
2.K. HISTORIC SUBFUNCTION								
1.	2.	3.	= =		4.		5.	
2.L. NO. OF ANCILLARY STRUCTURES	2.M. RESOURC	E TYPE		2.N.	STORIES	-		-
	BUILDING	SITE STRUCT	URE OBJECT	1.	2	2.		3.
2.O. STRUCTURAL SYSTEMS	2.P. EXTERI	OR WALL MATERIALS		_	THER MATERIALS		<del></del>	
1. CB Concrete block	1. 21 Weath	erboard		1. 2	2 Shingle	3.		
2.	2.			2.		4.		
2.R. ROOF SHAPES	2.S. ROOF MA	ATERIALS		2.T. R	OOF FEATURES			
1. FT Flat	1.			1.		4.		
2.	2.			2.		2.U. FOUNDATION MATERIA	NLS	
<b>L</b> .	۲.					1. 65 Concrete		
3.	3.			3.		2.		
2.V. PORCHES						2.W. PLAN		
2.X. FURTHER DESCRIPTION	2.		3.	ON OF F	ENVIRONMENT ANI	RC Rectangle		
						2010012011100		
2.Z. SOURCES OF INFORMATION	PREPARED BY			OI	RGANIZATION			DATE
	Richard Youn	g and Elizabeth Ayers		Sc	outheast Missor	uri State University		March 30, 2006

MISSOURI HISTORIC BUILDING INVENTORY FORM - CONTINUATION SHEET

PAGE NO

1115500K1 111510K1	C DOLLDLING LIVELINION: I ON			1762 116.
REFERENCE NUMBER	A. HISTORIC NAME	B. COUNTY	C. ADDRESS	
		031 Cape Girardeau		
Vernacular commercia rectangular plan and s with full width wooder shelters facade. Wood asymmetrically at east	TTERS HAIR AND NAIL SALON: all one story building with flat roof, short facade and horizontal parapet in siding facade. Wooden frame full len shakes cover canopy. Entry doo to end of facade with aluminum fram Conjoins 1115 Broadway and shares	with shed canopy or placed ned display		



CG. AS-010-104

### MISSOURI HISTORIC PROPERTY INVENTORY FORM

REFERENCE NUMBER	HISTORIC NAME rsity Barber Shop										
		Vai	sity barber shop								
B. COUNTY		c. c	OTHER NAME (S)								
031 Cape Gir	ardeau	Nor	ne								
D. ADDRESS		E. CITY F. VICIN			G. RESTRICTED	H. ACREAGE					
1125 Broadway			Girardeau								
I. SECTION	J. TOWNSHIP	K. RANG	E L. SPANISH LAND	) GRANT	M. QUARTER SECTI	ONS N	. OWNERSHIP				
	31	14		W.P.	□ PRIVATE □ LOCAL □ STATE □     □ MIXED						
O. AGENCY(S)											
1.					2.						
P. UTM ZONE	EASTING		NORTHING	U	SGS QUADRANGLE	Q. ARE	EXT(S)				
1.	1 1 1 1 1		1 1 1 1 1	1		1. 050 Commerce					
2.	1 1 1 1 1		1 1 1 1 1	,		2.					
3.	1 1 1 1 1		1 1 1 1 1	,		3.					
4.	1 1 1 1 1		1 1 1 1 1		4.						
R. SIGNIFICANT PERSON(S)				T. SIGNIFICA	NCE						
1. N/A				Vernacular commercial one story building with flat roof.  Rectangular plan and short facade with orange Flemish bond brick.							
2.		Asymmetric	cally placed entry de	oor in eastern e	e Flemish bond brick. nd of facade flanked by Brick facade with vertic						
3.					st above door and windo						
S. SIGNIFICANT EVENT DATI											
1. N/A											
2.				☐ See Continuation Sheet							

MO 780-1257 (5-92) MISSOURI DEPARTMENT OF NATURAL RESOURCES HISTORIC PRESERVATION DEPARTMENT

P.O. BOX 176 JEFFERSON CITY, MO 65102

2. A. ARCHITECT/BUILDER/DESIGNER/ENGINEER										
1. Unknown		2.		3.						
2.b. ARCHITECTURAL STYLE				2.C. VERNACULAR TYPE						
N/A			6	64 Sir	ngle Entry with Dis	splay Windows				
2.D. CONSTRUCTION DATE (CIRCA)	2.E. ALTERATION DATE									
c1940	1.	2.		3. 4. 5.						
2.F. RECONSTRUCTION DATE (CIRCA)	2.G. DATE MOVED	2.G. DATE MOVED 2.H. DESTRUCTION DATE				DRESS (IF DIFFERENT)	-			
N/A	N/A	N/A		Mat	ouce, Fred D. and	Cherly A.				
2.J. HISTORIC FUNCTION			· · · · · · ·		<del></del>					
1. 02 COMMERCE/TRADE 2. 3.						4.		5.		
2.K. HISTORIC SUBFUNCTION										
. None 2. 3.					4. 5.					
2.L. NO. OF ANCILLARY STRUCTURES	2.M. RESOURCE			2.N. STORIES	<del>.</del>					
0	BUILDING	SITE STRUCT	TURE OBJECT	Т	1. 1	2.		3.		
2.O. STRUCTURAL SYSTEMS	2.P. EXTERI	OR WALL MATERIALS		2.Q. OTHER MATERIALS						
1. CB Concrete block	1. 21 Weath	er Board		1. 3.						
2.	2.			2. 4.						
2.R. ROOF SHAPES	2.S. ROOF MA	TERIALS		2.T. ROOF FEATURES						
1. FT Flat	1.			1.		4.				
2.	2.			2.			.U. FOUNDATION MATERIALS			
						1. 65 Concrete				
3.						2.				
2.V. PORCHES 1.	2.		3.			2.W. PLAN RC Rectangle		<del> </del>		
2.X. FURTHER DESCRIPTION See Section T				ΓΙΟΝ (	OF ENVIRONMENT AN					
2.Z. SOURCES OF INFORMATION	PREPARED BY		•	ORGANIZATION DATE				DATE		
Tax Records and Site Visit	Ricshard You	ng and Elizabeth Ayer	rs	Southeast Missouri State University March 30, 20				March 30, 2006		



## CG-AS-010-105 MISSOURI HISTORIC PROPERTY INVENTORY FORM

REFERENCE NUMBER  A. HISTORIC NAME D' Ladiums Sports Bar										
B. COUNTY		C. OT	THER NAME (S)							
031 Cape Girardeau The Pladium										
D. ADDRESS					ITY	F. VICINITY	G. RESTRICTED	H. ACREAGE		
1127 Broadway				Сар	e Girardeau			N/A		
I. SECTION	J. TOWNSHIP	K. RANGE	L. SPANISH LAND	GRANT	M. QUARTER SECTION	ONS N. O	WNERSHIP			
	31	14					RIVATE   LOCAL   S	STATE   FEDERAL		
O. AGENCY(S)		-	-							
1.					2.					
P. UTM ZONE	EASTING		NORTHING		USGS QUADRANGLE	Q. AREA(S	) OF SIGNIFICANCE/CON	TEXT(S)		
1.	1 1 1 1 1		1 1 1 1 1	,	1. 030 Architecture					
2.	1 1 1 1 1		1 1 1 1 1	,		2.				
3.	1 1 1 1 1		1 1 1 1 1							
4.	1 1 1 1 1		1 1 1 1 1			4.				
R. SIGNIFICANT PERSON(S)				T. SIGNIFI	CANCE					
1. N/A				One story Spanish Colonial Revival style building with rectangular  – plan and short facade. Side gable roof with small asymmetrically placed						
2.				street fac	ing cross gable. Gabl	ed roof covered wi	th red terra cotta til	e.		
3.				Parapette	cher bond brick. Side ed chimney stacks wit rically placed deeply	h tall chimney pot	s at side gable ends.			
S. SIGNIFICANT EVENT DATE(S)					ramic tiles on vestibu	ile walls. Flanked b	y aluminum framed	windows.		
1. N/A				Green glazed tiles below facade windows. Cast concrete decorative elements balance facade. Blocked door on west end of facade with curvilinear arch, cast concrete label hood molding and crest.						
2.					⊠ See Continuation Sheet					

2. A. ARCHITECT/BUILDER/DESIGNE	R/ENGINEER				J				
1. Unknown		2.			3				
2.b. ARCHITECTURAL STYLE			2.	2.C. VERNACULAR TYPE					
55 Spanish Revival									
2.D. CONSTRUCTION DATE (CIRCA)	2.E. ALTERATION DATE								
c1930	1.	2.	3.			4.	5.		
2.F. RECONSTRUCTION DATE (CIRCA)	2.G. DATE MOVED	G. DATE MOVED 2.H. DESTRUCTION DATE				DRESS (IF DIFFERENT)			
N/A	N/A	N/A N/A				С			
2.J. HISTORIC FUNCTION			•				· · · · · · · · · · · · · · · · · · ·		
1. 02 COMMERCE/TRADE	2.		3.			4.		5.	
2.K. HISTORIC SUBFUNCTION									
1. N/A	2.	3.			4.		5.		
2.L. NO. OF ANCILLARY STRUCTURES	2.M. RESOURC		1	2.N. STORIES					
0	BUILDING	SITE STRUCT	TURE OBJECT		1. 1	2.		3.	
2.O. STRUCTURAL SYSTEMS	2.P. EXTERI	OR WALL MATERIALS		2.Q. OTHER MATERIALS					
1. LB Load bearing brick	1. 30 Brick			1. 62 Terra Cotta 3. 70 Ceramic Tile					
2.	2.			2. 65 Concrete 4.					
2.R. ROOF SHAPES	2.S. ROOF MA	ATERIALS		2.T. ROOF FEATURES					
1. FT Flat	1. B.U./T8	ιG		1.		4.			
	2					2.U. FOUNDATION MATERIA	ALS		
2.	2.			2.		1. 65 Concrete			
3.	3.			3.		2.			
2.V. PORCHES						2.W. PLAN		·-	
1.     2.X. FURTHER DESCRIPTION	2.		3.	ON C	OF ENVIRONMENT AN	O OUTRUIT DINGS			
See Section T			Urban Setting		O. ERVINOMPLEM AN	O CO I DOLLDINGS			
2.Z. SOURCES OF INFORMATION	PREPARED BY				ORGANIZATION			DATE	
Tax Records and Site Visit	Richard Youn	g and Elizabeth Ayers	5	Southeast Missouri State University March 30, 2006				March 30, 2006	



PAGE NO.

REFERENCE NUMBER	A. HISTORIC NAME	B. COUNTY	C. ADDRESS
	D'Ladiums Sports Bar	031 Cape Girardeau	1127 Broadway Cape Girardeau, MO
Cast iron floral design	above facade's door and display wi	indows. Steel framed	d advertising sign projects from above the entry door.



## CG-AS-0/0 - /06 MISSOURI HISTORIC PROPERTY INVENTORY FORM

REFERENCE NUMBER	TORIC NAME 's Pizza and Pasta									
B. COUNTY		C. OTH	ER NAME (S)							
031 Cape Girar	deau	same								
D. ADDRESS				E. CITY F. VICINITY G. RESTRICTE			G. RESTRICTED	H. ACREAGE		
1129 Broadway				Cape	Girardeau					
I. SECTION	J. TOWNSHIP	K. RANGE	L. SPANISH LAND	GRANT	WNERSHIP					
	31	14		_			RIVATE   LOCAL   S	TATE   FEDERAL		
O. AGENCY(S)	-									
1.					2.					
P. UTM ZONE	EASTING	N	ORTHING	US	GGS QUADRANGLE	Q. AREA(S)	OF SIGNIFICANCE/CON	EXT(S)		
1.	1 1 1 1 1					1. 050 C	ommerce			
2.	1 1 1 1 1		1 1 1 1 1			2.				
3.	1 1 1 1 1		/ / / / /			3.				
4.	1 1 1 1 1		1 1 1 1 1			4.				
R. SIGNIFICANT PERSON(S)				T. SIGNIFICAN	ICE					
1. N/A					rick vernacular con		rith rectangular d parapets on sides a	and		
2.				horizontal p	arapetted facade. (	Ceramic tile parape	et caps. Random ash entry door on west			
3.				side of faca	de and six aluminu	m framed plate gla	ss windows on grou low groups. The cen			
S. SIGNIFICANT EVENT DATE(S		window is c	overed by plywood	l, and its two flanki	ng lights consist of					
1. N/A				groups of three 1/1 aluminum framed sash windows. Eight decorative brick insets also occur on the second story facade. Three side chimney stacks on east elevation and two on west. All with cement caps.						
2.										

2. A. ARCHITECT/BUILDER/DESIGNER/ENGINEER									
1. Unknown		2.		3.					
2.b. ARCHITECTURAL STYLE			2.	2.C. VERNACULAR TYPE					
N/A			64	4 Sin	gle Entry with Dis	play Windows			
2.D. CONSTRUCTION DATE (CIRCA)	2.E. ALTERATION DATE	E							
c1920	1.	2.	3	3.		4.	5.		
2.F. RECONSTRUCTION DATE (CIRCA)	2.G. DATE MOVED	2.H. DESTRUCTION DAT	TE 2	2.I. (	OWNER'S NAME & ADI	DRESS (IF DIFFERENT)			
N/A	N/A	N/A		R &	U Enterprises, Inc				
2.J. HISTORIC FUNCTION			· · · · · · · · · · · · · · · · · · ·						
1. 02 COMMERCE/TRADE	2.		3.			4.		5.	
2.K. HISTORIC SUBFUNCTION									
1. N/A	2.	3.			4.		5.		
2.L. NO. OF ANCILLARY STRUCTURES 2.M. RESOURCE TYPE					2.N. STORIES				
0	BUILDING	SITE STRUCT	URE OBJECT		1. 2	2.		3.	
2.O. STRUCTURAL SYSTEMS	2.P. EXTER	IOR WALL MATERIALS		2.Q. OTHER MATERIALS					
1. LB Load bearing brick	1. 30 Brick			1. N/A 3. N/A					
2.	2. 40 Stone			2. 4.					
2.R. ROOF SHAPES	2.S. ROOF M	ATERIALS		2.T. ROOF FEATURES					
1. FT Flat	1.			1.		4.			
2.	2			2.		2.U. FOUNDATION MATERIALS	S		
2.	2.	Wall-activation (1997)		۷.		1. 65 Concrete			
3.	3.			3. 2.					
2.V. PORCHES	<u> </u>			<u> </u>		2.W. PLAN			
1.     2.X. FURTHER DESCRIPTION	2.	3.	1001	OF ENVIRONMENT AND	RC Rectangle				
2.A. FURTHER DESCRIPTION			Urban Setting		OF ENVIKONMENT AND	OOTBUILDINGS			
2.Z. SOURCES OF INFORMATION	PREPARED BY		•		ORGANIZATION		-	DATE	
Site Visit, Tax Records	Richard Your	ng and Elizabeth Ayers	<b>3</b>	Southeast Missouri State University March 30, 200				March 30, 2006	

# 1/29 Broadway MISSOURI HISTORIC BUILDING INVENTORY FORM - CONTINUATION SHEET

PAGE NO.

REFERENCE NUMBER	A. HISTORIC NAME	B. COUNTY	C. ADDRESS					
	Pagliai's Pizza and Pasta	031 Cape Girardeau	1129 Broadway Cape Girardeau, MO					
	_		, , ,					
Fight aluminum frame	d 1/ 1 sash windows on second sto	rv's west side. Four	short windows flanked by					
tue tell windows	d 1/ 1 sash whitaons on second sec	iy s west side. I odi	Short Williams Harikea by					
two tall windows.								
	•							



### CG - A3-010-107

#### MISSOURI HISTORIC PROPERTY INVENTORY FORM

REFERENCE NUMBER  A. HISTORIC NAME Imo's Pizzeria											
B. COUNTY		OTHER NAME (S)									
031 Cape Girar	oadway Diner										
D. ADDRESS					E. CITY F.			TY	G. RESTRICTED	H. ACREAGE	
1201 Broadway					Cape G	irardeau					
I. SECTION	J. TOWNSHIP	K. RANG	E L. SPANISH LAND	GRANT		M. QUARTER SECTI	ONS	N. O	WNERSHIP		
6	31	14							RIVATE LOCAL :	STATE   FEDERAL	
O. AGENCY(S)											
1.						2.					
P. UTM ZONE	EASTING	IG NORTHING			US	GS QUADRANGLE	NGLE Q. AREA(S) OF SIGN		) of Significance/con	SIGNIFICANCE/CONTEXT(S)	
1.	1 1 1 1 1		1 1 1 1 1	/			1. 050 Commerce				
2.	1 1 1 1 1		1 1 1 1			2.					
3.	/ / / / /		1 1 1 1 1	/			3.				
4.	/ / / / /		1 1 1 1 1				4.				
R. SIGNIFICANT PERSON(S)				T. SIGNIFICANCE							
1.				1201 Broadway is a one story, running bond, brick building. There is a cinder block							
2.					addition to the west. A large bay display window is in the middle of the northern façade. To the east of the bay window are two single pane windows with a door in between. The roof is steeply pitched almost mansard in appearance, red and white						
3.						ch window has a			to the roofline. The		
S. SIGNIFICANT EVENT DATE(S)											
1.											
2.				☐ See Continuation Sheet							

MO 780-1257 (5-92) MISSOURI DEPARTMENT OF NATURAL RESOURCES HISTORIC PRESERVATION DEPARTMENT

P.O. BOX 176 JEFFERSON CITY, MO 65102 1201 Broadway

2. A. ARCHITECT/BUILDER/DESIGNER/	. A. ARCHITECT/BUILDER/DESIGNER/ENGINEER									
1.		2.			3.					
2.b. ARCHITECTURAL STYLE			2.C.	. VERNACULAR TYPE						
80 Other			64 5	Single entry with di	splay windows					
	2.E. ALTERATION DATE									
(CIRCA) 1920	1. 1990	2.	3.		4. 5.					
2.F. RECONSTRUCTION DATE	2.G. DATE MOVED	2.H. DESTRUCTION DAT		OWNED'S NAME & AF	DDRESS (IF DIFFERENT)					
(CIRCA)	Z.G. DATE MOVED	Z.H. DESTRUCTION DAT								
			In	no, Edward and Ma	irgaret					
2.J. HISTORIC FUNCTION			•							
1. 02 COMMERCE/TRADE	2.		3.		4.	5.				
2.K. HISTORIC SUBFUNCTION										
1.	2.	3.		4.		5.				
2.L. NO. OF ANCILLARY STRUCTURES	2.M. RESOURCE	TYPE		2.N. STORIES						
	BUILDING	SITE STRUCT	TURE OBJECT	1. 1	2.	3.				
2.O. STRUCTURAL SYSTEMS	2.P. EXTERI	OR WALL MATERIALS		2.Q. OTHER MATERIAL	S					
1. UD Undetermined	1. 30 Brick			1.	3.					
2.	2.			2.	4.					
2.R. ROOF SHAPES	2.S. ROOF MA	TERIALS		2.T. ROOF FEATURES						
1. HP Hipped	1. 22 decre	oative shingle		1.	4.					
2					2.U. FOUNDATION MATERIALS					
2.	2.			2.	1. 65 concrete					
3.	3.		1	3.	2.					
2.V. PORCHES					2.W. PLAN					
Substitution  2.X. FURTHER DESCRIPTION	2.		3. 2.Y. DESCRIPTION	N OF ENVIRONMENT AN	RC Rectangle					
200 TORTHER DESCRIPTION			2.1. DESCRIPTION	TO ENTROPHICAL MI	io oo bolebings					
2.Z. SOURCES OF INFORMATION	PREPARED BY			ORGANIZATION		DATE				
tax form	Adam Cashler			Southeast Missouri State University April 3, 2006						



#### C G - AS-のゆー10名 MISSOURI HISTORIC PROPERTY INVENTORY FORM

REFERENCE NUMBER		A. HISTORIC NAME Tattoo Spot								
B. COUNTY		C. (	OTHER NAME (S)							
031 Cape Girard	deau									
D. ADDRESS					E. CITY		F. VICI	NITY	G. RESTRICTED	H. ACREAGE
1209 Broadway					Cape (	Girardeau				
I. SECTION	J. TOWNSHIP	K. RANG	GE L. SPANISH LAN	D GRAN	Т	M. QUARTER SECTION	ONS	N. O	WNERSHIP	
6	31	14							RIVATE LOCAL S	TATE   FEDERAL
O. AGENCY(S)										
1.						2.				
P. UTM ZONE	EASTING		NORTHING		US	GS QUADRANGLE	(	Q. AREA(S)	OF SIGNIFICANCE/CONT	EXT(S)
1.								ı. 050 C	ommerce	
2.	/ / / / /		1 1 1 1	/				2.		
3.	1 1 1 1 1		1 1 1 1	/				3.		
4.	/ / / / /		1 1 1 1 1	,			4	1.		
R. SIGNIFICANT PERSON(S)				T. SI	GNIFICAN	CE				
1.									s building. There are wo smaller single pa	
2.					g the ea	stern facade. The	windows	in the fro	ont are two different tangle that is roughly	sizes one is a
3.					e is also	a double belt line	that runs	the leng	th of the eastern fag te stairs lead up to th	ade. The
S. SIGNIFICANT EVENT DATE(S)				with a cast metal railing. The bottom level has the same cocrete stairs leading down to the plate glass door with two, full length, side lights. Concrete foundation.						rs leading down
1.							·			
2.				☐ See Continuation Sheet						

MO 780-1257 (5-92) MISSOURI DEPARTMENT OF NATURAL RESOURCES HISTORIC PRESERVATION DEPARTMENT

P.O. BOX 176 JEFFERSON CITY, MO 65102

2. A. ARCHITECT/BUILDER/DESIGNER/ENGINEER 1. 2. 3. 2.b. ARCHITECTURAL STYLE 2.C. VERNACULAR TYPE 80 Other 69 Other vernacular commercial building 2.D. CONSTRUCTION DATE 2.E. ALTERATION DATE (CIRCA) 1950 1. 2. 5. 2.F. RECONSTRUCTION DATE 2.G. DATE MOVED 2.H. DESTRUCTION DATE 2.I. OWNER'S NAME & ADDRESS (IF DIFFERENT) (CIRCA) 2.J. HISTORIC FUNCTION 1. 02 COMMERCE/TRADE 2. 3. 4. 5. 2.K. HISTORIC SUBFUNCTION 2.M. RESOURCE TYPE 2.L. NO. OF ANCILLARY STRUCTURES 2.N. STORIES BUILDING ☐ SITE ☐ STRUCTURE ☐ OBJECT 1.5 2.Q. OTHER MATERIALS 2.O. STRUCTURAL SYSTEMS 2.P. EXTERIOR WALL MATERIALS 1. UD Undetermined 1. 30 Brick 3. 2. 2.R. ROOF SHAPES 2.S. ROOF MATERIALS 2.T. ROOF FEATURES 1. FT Flat 2.U. FOUNDATION MATERIALS 2. 2. 1. 65 Concrete 3. 3. 3. 2.V. PORCHES 2.W. PLAN IR Irregular 2.X. FURTHER DESCRIPTION 2.Y. DESCRIPTION OF ENVIRONMENT AND OUTBUILDINGS



# MISSOURI HISTORIC PROPERTY INVENTORY FORM

REFERENCE NUMBER			IISTORIC NAME e's Bakery						
B. COUNTY		C. 0	THER NAME (S)						
031 Cape Girard	deau	Patri	ick's Cleaners						
D. ADDRESS				E. CITY	,	F. VICINITY	G. RESTRICTED	H. ACREAGE	
1215 Broadway				Cape	Girardeau				
I. SECTION	J. TOWNSHIP	K. RANGE	L. SPANISH LAND	GRANT	M. QUARTER SECTI	IONS I	N. OWNERSHIP		
6	31	14					⊠ PRIVATE □ LOCAL □	STATE  FEDERAL	
O. AGENCY(S)				,,,,,,,,,,,,,,,,,,,,,,,,,,,,,,,,,,,,,,,					
1.					2.				
P. UTM ZONE	EASTING		NORTHING	U:	SGS QUADRANGLE	Q. ARI	EA(S) OF SIGNIFICANCE/CON	TEXT(S)	
1.						1. 05	50 Commerce		
2.	1 1 1 1		/ / / / /			2.			
3.	/ / / / /		/ / / / /						
4.	/ / / / /		/ / / / /			4.			
R. SIGNIFICANT PERSON(S)				T. SIGNIFICA	NCE				
1.							ouilding with a single en		
2.				a cement ro	of with aluminum	edging and wid	ntake up almost the ent le over hanging eaves. <sup>-</sup> Below the large overhar	There is a large	
3.	24.00				nd two back entrances.	ig is another			
S. SIGNIFICANT EVENT DATE(S)									
1.									
2.		☐ See Continuation Sheet							

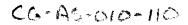
MO 780-1257 (5-92) MISSOURI DEPARTMENT OF NATURAL RESOURCES HISTORIC PRESERVATION DEPARTMENT

P.O. BOX 176 JEFFERSON CITY, MO 65102

1215 Broadway 2. A. ARCHITECT/BUILDER/DESIGNER/ENGINEER 1. 2. 3. 2.b. ARCHITECTURAL STYLE 2.C. VERNACULAR TYPE 80 Other 64 Single Entry with Display Window 2.D. CONSTRUCTION DATE 2.E. ALTERATION DATE (CIRCA) 1969 1. 2. 3. 5. 2.F. RECONSTRUCTION DATE 2.G. DATE MOVED 2.H. DESTRUCTION DATE 2.I. OWNER'S NAME & ADDRESS (IF DIFFERENT) (CIRCA) Wille, Ralph and Evelyn 2.J. HISTORIC FUNCTION 1. 02 COMMERCE/TRADE 2. 3. 5. 2.K. HISTORIC SUBFUNCTION 2.L. NO. OF ANCILLARY STRUCTURES 2.M. RESOURCE TYPE 2.N. STORIES 

 □
 □
 □
 □
 □
 □
 □
 □
 □
 □
 □
 □
 □
 □
 □
 □
 □
 □
 □
 □
 □
 □
 □
 □
 □
 □
 □
 □
 □
 □
 □
 □
 □
 □
 □
 □
 □
 □
 □
 □
 □
 □
 □
 □
 □
 □
 □
 □
 □
 □
 □
 □
 □
 □
 □
 □
 □
 □
 □
 □
 □
 □
 □
 □
 □
 □
 □
 □
 □
 □
 □
 □
 □
 □
 □
 □
 □
 □
 □
 □
 □
 □
 □
 □
 □
 □
 □
 □
 □
 □
 □
 □
 □
 □
 □
 □
 □
 □
 □
 □
 □
 □
 □
 □
 □
 □
 □
 □
 □
 □
 □
 □
 □
 □
 □
 □
 □
 □
 □
 □
 □
 □
 □
 □
 □
 □
 □
 □
 □
 □
 □
 □
 □
 □
 □
 □
 □
 □
 □
 □
 □
 □
 □
 □
 □
 □
 □
 □
 □
 □
 □
 □
 □
 □
 □
 □
 □
 □
 □
 □
 □
 □
 □
 □
 □
 □
 □
 □
 □
 □
 □
 □
 □
 □
 □
 □
 □
 □
 □
 □
 □
 □
 □
 □
 □
 □
 □
 □
 □
 □
 □
 □
 □
 □
 □
 □
 □
 □
 □
 □
 □
 □
 □
 □
 □
 □
 □
 □
 □
 □
 □
 □
 □
 □
 □
 □
 □
 □
 □
 □
 □
 □
 □
 □
 □
 □
 □
 □
 □
 □
 □
 □
 □
 □
 □
 □
 □
 □
 □
 □
 □
 □
 □
 □
 □
 □
 □
 □
 □
 □
 □
 □
 □
 □
 □
 □
 □
 □
 □
 □
 □
 □
 □
 □
 □
 □
 □
 □
 □
 □
 □
 □
 □
 □
 □
 □
 □
 □
 □
 □
 □
 □
 □
 □
 □
 □
 □
 □
 □
 □
 □
 □
 □
 □
 □
 □
 □
 □
 □
 □
 □
 □
 □
 □
 □
 □
 □
 □
 □
 □
 □
 □
 □
 □
 □
 □
 □
 □
 □
 □
 □
 □
 □
 □
 □
 □
 □
 □
 □
 □
 □
 □
 □
 □
 □
 □
 □
 □
 □
 □
 □
 □
 □
 □
 □
 □
 □
 2.Q. OTHER MATERIALS 2.O. STRUCTURAL SYSTEMS 2.P. EXTERIOR WALL MATERIALS 1. UD Undetermined 1. 30 Brick 3. 2. 2. 2.R. ROOF SHAPES 2.S. ROOF MATERIALS 2.T. ROOF FEATURES 1. FT Flat 1. 65 Concrete 1. 2.U. FOUNDATION MATERIALS 2. 2. 2. 1. 65 Concrete 3. 3. 3. 2. 2.V. PORCHES 2.W. PLAN RC Rectangle 2.X. FURTHER DESCRIPTION 2.Y. DESCRIPTION OF ENVIRONMENT AND OUTBUILDINGS 2.Z. SOURCES OF INFORMATION PREPARED BY ORGANIZATION DATE tax form Adam Cashler Southeast Missouri State University April 6, 2006





#### MISSOURI HISTORIC PROPERTY INVENTORY FORM

REFERENCE NUMBER	A. H	A. HISTORIC NAME								
B. COUNTY		c. c	OTHER NAME (S)							
031 Cape Girard	leau									
D. ADDRESS				E. CITY		F. VICINITY	G. RESTRICTED	H. ACREAGE		
1216 Broadway				Cape (	Girardeau			1/10		
I. SECTION	J. TOWNSHIP	K. RANGE	E L. SPANISH LAND	GRANT	M. QUARTER SECTION	ONS N.	OWNERSHIP			
6	31	14					PRIVATE LOCAL S	TATE   FEDERAL		
O. AGENCY(S)										
1.					2.					
P. UTM ZONE	EASTING		NORTHING	US	GS QUADRANGLE	Q. AREA	S) OF SIGNIFICANCE/CONT	TEXT(S)		
1.	1 1 1 1 1 1 1					1. 30 A	Architecture			
2.	1 1 1 1 1		1 1 1 1 1			2.				
3.	1 1 1 1 1		1 1 1 1 1							
4.	1 1 1 1 1		1 1 1 1 1			4.				
R. SIGNIFICANT PERSON(S)				T. SIGNIFICAN	CE					
1.				elevations. V	Vestern addition ha	as second entry.	n-to addition on the wo Side facing gable roof Imposed of three bays	. Entire building		
							wo-part three over one			
3.		west. To the east, there is a double door with a small balcony, enclosed in cast metal realling. On the first floor, there is an offset entryway with a braketed roof above. To								
S. SIGNIFICANT EVENT DATE(S)				the east, there is a tri-part three over one double hung window. To the west, there is a bay addition with a two-part four over one double hung window.						
2.				☐ See Continuation Sheet						
۷.		☐ See Continuation Sneet								

1216 Brondway 2. A. ARCHITECT/BUILDER/DESIGNER/ENGINE 1. 2. 3. 2.b. ARCHITECTURAL STYLE 2.C. VERNACULAR TYPE 51. Colonial Revival/Georgian 2.D. CONSTRUCTION DATE 2.E. ALTERATION DATE (CIRCA) c. 1930 3. 5. 2. 4. 2.H. DESTRUCTION DATE 2.I. OWNER'S NAME & ADDRESS (IF DIFFERENT) 2.F. RECONSTRUCTION DATE 2.G. DATE MOVED (CIRCA) 2.J. HISTORIC FUNCTION 1. 01 DOMESTIC 2. 3. 4. 5. 2.K. HISTORIC SUBFUNCTION 01A Single Dwelling 2.L. NO. OF ANCILLARY STRUCTURES 2.M. RESOURCE TYPE 2.N. STORIES 
 ☒ BUILDING
 ☐ SITE
 ☐ STRUCTURE
 ☐ OBJECT
 2 0 2.Q. OTHER MATERIALS 2.O. STRUCTURAL SYSTEMS 2.P. EXTERIOR WALL MATERIALS 1. BF Balloon Frame 1. 92. Vinyl 3. 2. 2. 2.S. ROOF MATERIALS 2.T. ROOF FEATURES 2.R. ROOF SHAPES 1. GB Gable 1. 63. Asphalt 1. 2.U. FOUNDATION MATERIALS 2. 2. 2. 1. 65. Concrete 3. 2. 3. 3. 2.V. PORCHES 2.W. PLAN RC Rectangle 1. BA Balcony 3. 2.X. FURTHER DESCRIPTION 2.Y. DESCRIPTION OF ENVIRONMENT AND OUTBUILDINGS 2.Z. SOURCES OF INFORMATION PREPARED BY **ORGANIZATION** DATE Southeast Missouri State University April 18, 2006 Alan Higgins



MISSOURI HISTORIC PROPERTY INVENTORY FORM

$\sim$	^		Λ	ć,		£	Ė	100	wit	¥	ì	١	
ريني		**	**		**	C	5	-	****	•	ι	Į	

REFERENCE NU	REFERENCE NUMBER  A. HISTORIC NAME						-			
B. COUNTY 031	Cape Girard	eau	C. 0	THER NAME (S)						
D. ADDRESS	<i>v</i> av		I		E. CT	Y e Girardeau	F. VICINITY	Y G. RESTRICTED	H. ACREAGE	
I. SECTION	1	J. TOWNSHIP	K. RANGE	L. SPANISH LAN		M. QUARTER SEC	TIONS	N. OWNERSHIP		
6		31	14					□ PRIVATE □ LOCAL     □ MIXED	STATE FEDERAL	
O. AGENCY(S)										
1.						2.				
P. UTM ZONE	E	ASTING		NORTHING		USGS QUADRANGLE	Q. /	AREA(S) OF SIGNIFICANCE/	CONTEXT(S)	
1.		/ / / / /		/ / / /	/		1.	050 Commerce		
2.		/ / / / /		/ / / /	/		2.			
3.		1 1 1 1 1		1 1 1 1	/		3.			
4.		/ / / / /					4.			
R. SIGNIFICAN	T PERSON(S)				T. SIGNIFIC	ANCE				
1. 2. 3. S. SIGNIFICANT EVENT DATE(S) 1.					1227 Broadway is a two story brick building. The first floor has two large plate windows on either side of the double door. The door is wooden framed with glass block lights. The door is sourrounded by glass blocks. Around these there, are slanted wooden siding. The second floor has three sets of windows. The ones on either end are three windows connected with three over one sash windows. The center window is a five over one sash window. All the windows are plain slip silled. The foundation is concrete. There is also a brick beltline of patterned brick halfway between the windows and roof. The western edge of the building is a glass brick window with thirty-six cubes that was originally another entry way.					
2.	2.				☐ See Continuation Sheet					

1227 Broadway 2. A. ARCHITECT/BUILDER/DESIGNER/ENGINEER 1. 2. 3. 2.b. ARCHITECTURAL STYLE 2.C. VERNACULAR TYPE 80 Other 64 Single Entry with Display Windows 2.D. CONSTRUCTION DATE 2.E. ALTERATION DATE (CIRCA) 1900 1. 2. 3. 5. 2.F. RECONSTRUCTION DATE 2.G. DATE MOVED 2.H. DESTRUCTION DATE 2.I. OWNER'S NAME & ADDRESS (IF DIFFERENT) (CIRCA) Lewis, Jon K. 1231 Broadway 2.J. HISTORIC FUNCTION 1. 02 COMMERCE/TRADE 5. 2. 3. 2.K. HISTORIC SUBFUNCTION 01B Multiple Dwelling 2. 2.L. NO. OF ANCILLARY STRUCTURES 2.M. RESOURCE TYPE 2.N. STORIES 

 ■ BUILDING 
 □ SITE 
 □ STRUCTURE 
 □ OBJECT

 2.O. STRUCTURAL SYSTEMS 2.P. EXTERIOR WALL MATERIALS 2.Q. OTHER MATERIALS 1. UD Undetermined 1. 30 Brick 3. 2. 2. 2.R. ROOF SHAPES 2.S. ROOF MATERIALS 2.T. ROOF FEATURES 1. FT Flat 1. 99 Other 1. 2.U. FOUNDATION MATERIALS 2. SD Shed 2. 2. 1. 65 Concrete 3. 3. 3. 2.V. PORCHES 2.W. PLAN RC Rectangle 2. 2.X. FURTHER DESCRIPTION 2.Y. DESCRIPTION OF ENVIRONMENT AND OUTBUILDINGS 2.Z. SOURCES OF INFORMATION PREPARED BY ORGANIZATION DATE Tax Form Southeast Missouri State University April 3, 2006 Adam Cashler



#### MISSOURI HISTORIC PROPERTY INVENTORY FORM

REFERENCE NUMBER	REFERENCE NUMBER A. HISTORIC NAME										
B. COUNTY		C. C	OTHER NAME (S)								
031 Cape Girard	leau										
D. ADDRESS				E. CITY	,	F. VICINITY	G. RESTRICTED	H. ACREAGE			
1231 Broadway				Cape	Girardeau						
I. SECTION	J. TOWNSHIP	K. RANG	E L. SPANISH LAND	GRANT	M. QUARTER SECT	IONS N.	OWNERSHIP				
6	31	14					PRIVATE LOCAL .	STATE  FEDERAL			
O. AGENCY(S)				•							
1.					2.						
P. UTM ZONE	EASTING		NORTHING .	U	SGS QUADRANGLE	Q. AREA	(S) OF SIGNIFICANCE/CON	TEXT(S)			
1.	1 1 1 1 1	/		1. 050	Commerce						
2.	/ / / / /		1 1 1 1 1	/		2.					
3.	1 1 1 1 1		1 1 1 1 1	/		3.					
4.	1 1 1 1 1		/ / / / /			4.					
R. SIGNIFICANT PERSON(S)				T. SIGNIFICAN	NCE						
1.			- Control of the Cont	entrances.	The one to the we	est is between thr	building. The first flo	s and is			
Ζ.							ing. The eastern door				
3.				over one sash windows with plain lug sills. Above the windows, is a darker brick word band and brick dentils. The building has a concrete foundation.							
S. SIGNIFICANT EVENT DATE(S)											
1.					Linuxian Chart						
2.						☐ See Continuation Sheet					

MO 780-1257 (5-92) MISSOURI DEPARTMENT OF NATURAL RESOURCES HISTORIC PRESERVATION DEPARTMENT

P.O. BOX 176 JEFFERSON CITY, MO 65102

1231 Broadway 2. A. ARCHITECT/BUILDER/DESIGNER/ENGINEER 1. 3. 2.b. ARCHITECTURAL STYLE 2.C. VERNACULAR TYPE 80 Other 64 Single Entry with Display Window 2.D. CONSTRUCTION DATE 2.E. ALTERATION DATE (CIRCA) 1920 1. 1984 2. 5. 2.F. RECONSTRUCTION DATE 2.G. DATE MOVED 2.H. DESTRUCTION DATE 2.I. OWNER'S NAME & ADDRESS (IF DIFFERENT) (CIRCA) Jones, Eleanor L. 1403 Luce 2.J. HISTORIC FUNCTION 1. 02 COMMERCE/TRADE 2. 3. 4. 5. 2.K. HISTORIC SUBFUNCTION 01B Multilple Dwelling 2.M. RESOURCE TYPE 2.L. NO. OF ANCILLARY STRUCTURES 2.N. STORIES BUILDING ☐ SITE ☐ STRUCTURE ☐ OBJECT 2.O. OTHER MATERIALS 2.O. STRUCTURAL SYSTEMS 2.P. EXTERIOR WALL MATERIALS 1. UD Undetermined 1. 30 Brick 3. 2. 2. 2. 2.R. ROOF SHAPES 2.S. ROOF MATERIALS 2.T. ROOF FEATURES 1. FT Flat 1. 99 Other 2.U. FOUNDATION MATERIALS 2. SD Shed 2. 2. 1. 65 Concrete 3. 3. 3. 2. 2.V. PORCHES 2.W. PLAN RC Rectangle 2.X. FURTHER DESCRIPTION 2.Y. DESCRIPTION OF ENVIRONMENT AND OUTBUILDINGS 2.Z. SOURCES OF INFORMATION PREPARED BY ORGANIZATION DATE Tax Form Adam Cashler Southeast Missouri State University April 3, 2006



## CG- A5-010-113 MISSOURI HISTORIC PROPERTY INVENTORY FORM

REFERENCE NUMBER	STORIC NAME							
B. COUNTY		C. OTI	HER NAME (S)					
			, ,					
031 Cape Girard	leau	Globa	al Trading					
D. ADDRESS		-		E. CITY	,	F. VICINITY	G. RESTRICTED	H. ACREAGE
1304 Broadway				Cape	Girardeau		ļ	1/10
I. SECTION	J. TOWNSHIP	K. RANGE	L. SPANISH LAND	GRANT	M. QUARTER SECTI	IONS N. O	WNERSHIP	
31	31	14					RIVATE   LOCAL	STATE   FEDERAL
O. AGENCY(S)								
1.					2.			
P. UTM ZONE	EASTING	ı	NORTHING	U	SGS QUADRANGLE	Q. AREA(S	OF SIGNIFICANCE/CON	TEXT(S)
	1 1 1 1 1	,						
1.				1. 30 Ar	chitecture			
	1 1 1 1 1	,						
2.						2.		
3.	1 1 1 1 1		1 1 1 1 1	'		3.		
4.	1 1 1 1 1		1 1 1 1 1			4.		
R. SIGNIFICANT PERSON(S)				T. SIGNIFICAN	NCE	<u> </u>		
1.							wood frame with bri	
2.				Two interior	chimneys to the v	west. On the secon	d story, a centered s a pair of double hur	six over one
3.		windows. A	store sign is offset	t to the east. A sep	arate roof covers an n façade and part of	added, partial		
S. SIGNIFICANT EVENT DATE(S)		first level. T	he porch has brick	that matches the	rest of the building.	Triple single-		
1.				pane windows to the west. A double single-pane window in the center and the same to the east. Raised foundation, covered in stucco, has a water table and casement window to the west. A square with hipped roof, two story garage to the west.				
				☐ See Continuation Sheet				
2.				∟ See Con	unuation Sheet			

1304 Brondway 2. A. ARCHITECT/BUILDER/DESIGNER/ENGINEER 1. 2. 3. 2.b. ARCHITECTURAL STYLE 2.C. VERNACULAR TYPE 60. Late 19<sup>th</sup> and Early 20<sup>th</sup> Century American Movement 01 American Four Square 2.D. CONSTRUCTION DATE 2.E. ALTERATION DATE (CIRCA) 1. 1988 c. 1925 2. 3. 5. 2.F. RECONSTRUCTION DATE 2.G. DATE MOVED 2.H. DESTRUCTION DATE 2.I. OWNER'S NAME & ADDRESS (IF DIFFERENT) (CIRCA) 2.J. HISTORIC FUNCTION 1. 01 DOMESTIC 5. 2. 3. 2.K. HISTORIC SUBFUNCTION 1. 01A Single Dwelling 2.L. NO. OF ANCILLARY STRUCTURES 2.M. RESOURCE TYPE 2.N. STORIES 

 □
 BUILDING
 □
 SITE
 □
 STRUCTURE
 □
 OBJECT
 □
 OBJECT
 □
 □
 □
 □
 □
 □
 □
 □
 □
 □
 □
 □
 □
 □
 □
 □
 □
 □
 □
 □
 □
 □
 □
 □
 □
 □
 □
 □
 □
 □
 □
 □
 □
 □
 □
 □
 □
 □
 □
 □
 □
 □
 □
 □
 □
 □
 □
 □
 □
 □
 □
 □
 □
 □
 □
 □
 □
 □
 □
 □
 □
 □
 □
 □
 □
 □
 □
 □
 □
 □
 □
 □
 □
 □
 □
 □
 □
 □
 □
 □
 □
 □
 □
 □
 □
 □
 □
 □
 □
 □
 □
 □
 □
 □
 □
 □
 □
 □
 □
 □
 □
 □
 □
 □
 □
 □
 □
 □
 □
 □
 □
 □
 □
 □
 □
 □
 □
 □
 □
 □
 □
 □
 □
 □
 □
 □
 □
 □
 □
 □
 □
 □
 □
 □
 □
 □
 □
 □
 □
 □
 □
 □
 □
 □
 □
 □
 □
 □
 □
 □
 □
 □
 □
 □
 □
 □
 □
 □
 □
 □
 □
 □
 □
 □
 □
 □
 □
 □
 □
 □
 □
 □
 □
 □
 □
 □
 □
 □
 □
 □
 □
 □
 □
 □
 □
 □
 □
 □
 □
 □
 □
 □
 □
 □
 □
 □
 □
 □
 □
 □
 □
 □
 □
 □
 □
 □
 □
 □
 □
 □
 □
 □
 □
 □
 □
 □
 □
 □
 □
 □
 □
 □
 □
 □
 □
 □
 □
 □
 □
 □
 □
 □
 □
 □
 □
 □
 □
 □
 □
 □
 □
 □
 □
 □
 □
 □
 □
 □
 □
 □
 □
 □
 □
 □
 □
 □
 □
 □
 □
 □
 □
 □
 □
 □
 □
 □
 □
 □
 □
 □
 □
 □
 □
 □
 □
 □
 □
 □
 □
 □
 □
 □
 □
 □
 □
 □
 □
 □
 □
 □
 □
 □
 □
 □
 □
 □
 □
 □
 □
 □
 □
 □
 □
 □
 □
 □
 □
 □
 □
 □
 □
 □
 □
 □
 □
 □
 □
 □
 □
 □
 □
 □
 □
 □
 □
 □
 □
 □
 □
 □
 2.O. OTHER MATERIALS 2.O. STRUCTURAL SYSTEMS 2.P. EXTERIOR WALL MATERIALS 1. BF Balloon Frame 1. 30. Brick 2. 61. Stucco 2.R. ROOF SHAPES 2.S. ROOF MATERIALS 2.T. ROOF FEATURES 1. HP Hipped 1. 63. Asphalt 1. 2.U. FOUNDATION MATERIALS 2. 2. 2. 1. 65. Concrete 3. 2. 3. 3. 2.V. PORCHES 2.W. PLAN 1. WA Wrap-Around IR Irregular 2.X. FURTHER DESCRIPTION 2.Y. DESCRIPTION OF ENVIRONMENT AND OUTBUILDINGS 2.Z. SOURCES OF INFORMATION PREPARED BY **ORGANIZATION** DATE Alan Higgins Southeast Missouri State University April 18, 2006



## CG- AS-010-114 MISSOURI HISTORIC PROPERTY INVENTORY FORM

REFERENCE NUMBER		A. H	A. HISTORIC NAME										
B. COUNTY  031 Cape Girard	eau	C. OT	C. OTHER NAME (S)										
D. ADDRESS		1	<del></del>	E. CITY	,	F. VICINITY	G. RI	ESTRICTED	H. ACREAGE				
1305 Broadway				Cape	Girardeau				1/10				
I. SECTION	J. TOWNSHIP	K. RANGE	L. SPANISH LAND	GRANT	M. QUARTER SECTION	ONS	N. OWNERS	N. OWNERSHIP					
6	31	14				_		LOCAL S	TATE  FEDERAL				
O. AGENCY(S)													
1.				_	2.								
P. UTM ZONE	EASTING		NORTHING	U	SGS QUADRANGLE	Q. A	REA(S) OF SIG	GNIFICANCE/CONT	EXT(S)				
1.	1 1 1 1 1			1.	30 Architect	ure							
2.						2.							
3.	1 1 1 1 1		1 1 1 1 1			3.			-				
4.	1 1 1 1 1		1 1 1 1 1			4.							
R. SIGNIFICANT PERSON(S)				T. SIGNIFICA	NCE								
2.				elevation. T	four square plan, a he house has a hip the south and east	ped roof, bro	ken for a ce	entral chimney	and hipped				
3.		hung windo similar to th	ws with shutters. Coose in the dormers	Closed, overhades are on the s	anging eave econd story	es. Two centere v. East elevation	ed windows n is similar. On						
S. SIGNIFICANT EVENT DATE(S)  1.		the first level, there is a wraparound porch with simple, classical columns. A wood paneled door is flanked by a six over one window with shutters to the east. The east elevation features two entries toward the north with two double hung one over one windows with shutters toward the south. Entire building covered in vinyl siding.											
2.		☐ See Cor	ntinuation Sheet		د								

1305 Broadway

2. A. ARCHITECT/BUILDER/DESIGNER/ENG	. A. ARCHITECT/BUILDER/DESIGNER/ENGINEER										
1.		2.			3	3.					
2.b. ARCHITECTURAL STYLE			2.	.C. V	/ERNACULAR TYPE						
60. Late 19 <sup>th</sup> and Early 20 <sup>th</sup> Cer	ntury American M	Movement	01	1. Ar	merican Foursqua	re					
2.D. CONSTRUCTION DATE 2.E. (CIRCA)	ALTERATION DATE										
c. 1930 1.		2.	3	3.		4.	5.				
2.F. RECONSTRUCTION DATE 2.G. (CIRCA)	DATE MOVED	2.H. DESTRUCTION DA	TE	2.I. (	OWNER'S NAME & AD	DRESS (IF DIFFERENT)					
2.J. HISTORIC FUNCTION		<u> </u>									
1. 01 DOMESTIC	2.		3.			4.		5.			
2.K. HISTORIC SUBFUNCTION											
1. 01A	4.		5.								
2.L. NO. OF ANCILLARY STRUCTURES	2.M. RESOURC	E TYPE		T	2.N. STORIES	-					
0	BUILDING	SITE STRUCT	TURE OBJECT		1. 2.5	2.		3.			
2.O. STRUCTURAL SYSTEMS	2.P. EXTERI	OR WALL MATERIALS		2.Q	OTHER MATERIALS	3					
1. BF Balloon Frame	1. 92. Vinyl			1.		3.					
2.	2.			2.		4.					
2.R. ROOF SHAPES	2.S. ROOF MA	TERIALS		2.T	. ROOF FEATURES						
1. HP Hipped	1. 63. Asp	halt		1.	DR Dormer	4.					
2.	2.			2.		<ol> <li>2.U. FOUNDATION MATER</li> <li>65. Concrete</li> </ol>	IALS				
3.	3.			3.		2.					
2.V. PORCHES 1. WA Wrap-Around	2.		3.			2.W. PLAN SQ Square					
2.X. FURTHER DESCRIPTION				ION C	OF ENVIRONMENT AN	<u> </u>					
2.Z. SOURCES OF INFORMATION	PREPARED BY				ORGANIZATION			DATE			
	Alan Higgins			Southeast Missouri State University							



CG-AS-010-115
MISSOURI HISTORIC PROPERTY INVENTORY FORM

REFERENCE NUMBER	REFERENCE NUMBER  A. HISTORIC NAME									
B. COUNTY		C. (	OTHER NAME (S)							
031 Cape Girard	deau	Nav	vy, Army, Air Force, &	k Marine	es					
D. ADDRESS		•		E	. CITY		F. VICINITY	(	G. RESTRICTED	H. ACREAGE
1307/1315 Broadway				(	Cape G	irardeau				1/10
I. SECTION	J. TOWNSHIP	K. RANG	E L. SPANISH LAND	GRANT		M. QUARTER SECTION	ONS	N. OW	NERSHIP	
6	31	14						⊠ PRIV	vate  Local s Ked	TATE   FEDERAL
O. AGENCY(S)										
1.						2.				
P. UTM ZONE	EASTING		NORTHING		US	GS QUADRANGLE	Q. AF	REA(S) O	F SIGNIFICANCE/CONT	EXT(S)
1.				/			1.			
2.	1 1 1 1 1		1 1 1 1 1	<i>'</i>			2.			
3.	1 1 1 1 1		/ / / / /	/ 3.						
4.	1 1 1 1 1		1 1 1 1 1				4.			
R. SIGNIFICANT PERSON(S)				T. SIGN	VIFICAN	CE				
1.				multip	le entr	ies. Starting on th	e east, there	are fou	lar commercial buil or glass and metal contraction	doors, each
3.					door has a transom above. Toward the west of the main façade, there is a double door entry flanked by a series of three large picture windows to the east. The entire building is housed under a flat roof with a full-size, green metal awning projecting					
S. SIGNIFICANT EVENT DATE(S)  1.				outward from the façade.						
1. 2.				☐ See Continuation Sheet						

1301/1315 Broadway

2. A. ARCHITECT/BUILDER/DESIGNER,	A. ARCHITECT/BUILDER/DESIGNER/ENGINEER										
1.		2.			3	3.					
2.b. ARCHITECTURAL STYLE			2	.C. V	ERNACULAR TYPE						
80. Other			69	9. Ot	ther vernacular co	ommercial buildings					
2.D. CONSTRUCTION DATE (CIRCA)	2.E. ALTERATION DATE										
	1.	2.	3	3.		4.	5.				
2.F. RECONSTRUCTION DATE (CIRCA)	2.G. DATE MOVED	2.H. DESTRUCTION DAT	E	2.I. (	OWNER'S NAME & AD	DRESS (IF DIFFERENT)					
2.J. HISTORIC FUNCTION	<u> </u>							·····			
1. 02 COMMERCE/TRADE	2.		3.			4.		5.			
2.K. HISTORIC SUBFUNCTION											
1.	2.	3.			4.		5.				
2.L. NO. OF ANCILLARY STRUCTURES	ICTURES 2.M. RESOURCE TYPE 2.N. STORIES										
0	BUILDING	SITE STRUCTO	JRE OBJECT	·	1. 1	2.		3.			
2.O. STRUCTURAL SYSTEMS	2.P. EXTERIO	OR WALL MATERIALS		2.Q	OTHER MATERIALS						
1. ST Steel	1. 30. Brick			1.		3.					
2. BF Balloon Frame	2.			2.		4.					
2.R. ROOF SHAPES	2.S. ROOF MAT	TERIALS		2.T.	. ROOF FEATURES						
1. FT Flat	1. 50. Meta	I		1.		4.					
2.	2.			2.		<ol> <li>2.U. FOUNDATION MATER</li> <li>65. Concrete</li> </ol>	IALS				
3.	3.			3.		2.					
2.V. PORCHES	2		2			2.W. PLAN RC Rectangle					
Substitution  2.X. FURTHER DESCRIPTION	2.		3. 2.Y. DESCRIPT	ION C	OF ENVIRONMENT AN	<u> </u>					
2.Z. SOURCES OF INFORMATION	PREPARED BY		·		ORGANIZATION			DATE			
	Alan Higgins		Southeast Missouri State University Apr				April 18, 2006				



# CG-A5-0/0 - //6 MISSOURI HISTORIC PROPERTY INVENTORY FORM

REFERENCE NUMBER		1 ^ 4	A. HISTORIC NAME									
REFERENCE NUMBER		^. ''	A. HISTORIC NAME									
B. COUNTY			C. OTHER NAME (S)									
031 Cape Girard	eau	Kidd	Kidd's									
D. ADDRESS				E. CIT	1	F. VICINITY	G. RESTF	RICTED	H. ACREAGE			
1325 Broadway				Cape	Girardeau				1/10			
I. SECTION J. TOWNSHIP K.			L. SPANISH LAND	GRANT	M. QUARTER SECTI	ONS	N. OWNERSHIP					
6	31	14	14			□ PRIVATE □ LOCAL □ STATE □ FEDERA     □ MIXED						
O. AGENCY(S)												
1.					2.							
P. UTM ZONE	EASTING		NORTHING		SGS QUADRANGLE	REA(S) OF SIGNIF	ICANCE/CONT	EXT(S)				
1.						1.						
	/ / / / /		1 1 1 1									
2.	1 1 1 1 1					2.						
_												
3.	1 1 1 1 1			·		3.						
4.	1 1 1 1 1		1 1 1 1 1			4.						
R. SIGNIFICANT PERSON(S)	T. SIGNIFICA	NCE										
1.			This is a commerical brick building which functions as a convenience store. The									
	building features a flat roof with a pair of false, overlapping gable ends on the main façade. A shed roof extends over a drive-thru window on the west elevation. Closed,											
2.												
3.	wide overhanging eaves. In the gable end, painted white wood sheathing has been laid vertically. Under the smaller gable, the eastern portion of the building features a											
3.					pair of glass doors flanked by a pair of large single pane windows to the east. There							
S. SIGNIFICANT EVENT DATE(S)					are three similar windows to the west of the entrance. The western portion of the							
1.	main façade is a simple brick mass with no openings. In front of the building is a											
	metal canopy which houses a pair of gas tanks.											
2.				☐ See Continuation Sheet								

2. A. ARCHITECT/BUILDER/DESIGNER/ENGINEER 1. 2. 3. 2.b. ARCHITECTURAL STYLE 2.C. VERNACULAR TYPE 80. Other 69. Other vernacular commercial buildings 2.D. CONSTRUCTION DATE 2.E. ALTERATION DATE (CIRCA) 1. c. 1984 c. 1975 3. 2. 4. 5. 2.F. RECONSTRUCTION DATE 2.I. OWNER'S NAME & ADDRESS (IF DIFFERENT) 2.G. DATE MOVED 2.H. DESTRUCTION DATE (CIRCA) 2.J. HISTORIC FUNCTION 1. 02 COMMERCE/TRADE 3. 4. 5. 2. 2.K. HISTORIC SUBFUNCTION 2.L. NO. OF ANCILLARY STRUCTURES 2.M. RESOURCE TYPE 2.N. STORIES BUILDING SITE STRUCTURE OBJECT 2.O. STRUCTURAL SYSTEMS 2.P. EXTERIOR WALL MATERIALS 2.O. OTHER MATERIALS 1. 71. Glass 1. ST Steel 1. 30. Brick 2. 20. Wood 2. 65. Concrete 2.S. ROOF MATERIALS 2.T. ROOF FEATURES 2.R. ROOF SHAPES 1. FT Flat 1. 50. Metal 1. 2.U. FOUNDATION MATERIALS 2. 2. 2. 1. 65. Concrete 3. 3. 2. 3. 2.V. PORCHES 2.W. PLAN RC Rectangle 2.X. FURTHER DESCRIPTION 2.Y. DESCRIPTION OF ENVIRONMENT AND OUTBUILDINGS 2.Z. SOURCES OF INFORMATION ORGANIZATION DATE PREPARED BY Alan Higgins Southeast Missouri State University



#### CG-AS-010-117

#### MISSOURI HISTORIC PROPERTY INVENTORY FORM

1413300KI 111310KI	CINOI LIVII I					· · · · · · · · · · · · · · · · · · ·					
REFERENCE NUMBER		A. 1	A. HISTORIC NAME								
B. COUNTY			C. OTHER NAME (S)								
031 Cape Girardeau			Hardee's								
D. ADDRESS						E. CITY F. VICINITY		. 1	G. RESTRICTED	H. ACREAGE	
					}			G. RESTRICTED			
1330 Broadway  I. SECTION	K. RANGI	RANGE L. SPANISH LAND GRAN			Cape Girardeau  M. QUARTER SECTION		N OV	VNERSHIP	1/10		
i. Section	J. TOWNSHIP	10,10	JE E. SPANISH LAND GRAN		M. QUARTER SECTIONS		JN3 .				
31	31	14							IVATE  LOCAL S IXED	TATE   FEDERAL	
O. AGENCY(S)											
1.					2.						
P. UTM ZONE	EASTING		NORTHING		USGS QUADRANGLE Q. AREA(S) OF SIGNIFICANO				OF SIGNIFICANCE/CONT	EXT(S)	
1.	1 1 1 1 1		1 1 1 1 1				1.				
			1 1 1 1								
2.							2.				
3.			/ / / /	'			3.				
4.	1 1 1 1 1	!	1 1 1 1 1	1			4.				
R. SIGNIFICANT PERSON(S)				T. SI	GNIFICAN	CE					
1.					A modern commercial restatuarant. A steel framed building with painted white brick on wood on the eastern portion of the main façade as well as across other elevations. Inset in the brick on the main façade are two pairs of large single pane windows. A series of floor-to-ceiling, metal frame single pane windows surround the two door entryway on the western half of the main façade. A rigid bar joist roof covers the						
2.											
3.											
S. SIGNIFICANT EVENT DATE(S)					building. This roof is made of hipped, dual-pitched mansard-like metal awnings that slant outward from the roofline on all elevations. The extended awning is cut away						
1.				above the entrances. A large, electric company sign is offset toward the west on the							
<u>.</u>				roof awning. A drive-thru window is on the west elevation.							
2.				☐ See Continuation Sheet							
			1								

1330 Broadway

2. A. ARCHITECT/BUILDER/DESIGNER/EN	GINEER	~	<u> </u>	· · · · · · · · · · · · · · · · · · ·						
1.		2.		3.						
2.b. ARCHITECTURAL STYLE	2.C.	2.C. VERNACULAR TYPE								
80. Other										
2.D. CONSTRUCTION DATE 2.E. ALTERATION DATE (CIRCA)										
c. 1980 1.	1. <sub>2.</sub>				4.	5.				
2.F. RECONSTRUCTION DATE 2.G (CIRCA)	G. DATE MOVED	2.H. DESTRUCTION DA	ON DATE 2.I. OWNER'S NAME 8		DDRESS (IF DIFFERENT)					
2.J. HISTORIC FUNCTION	******									
1. 02 COMMERCE/TRADE				4.			5.			
2.K. HISTORIC SUBFUNCTION										
1. 02G	2.	3.		4. 5.						
2.L. NO. OF ANCILLARY STRUCTURES	2.M. RESOURC	E TYPE		2.N. STORIES						
0	URE OBJECT	1. 1	2.		3.					
2.O. STRUCTURAL SYSTEMS 2.P. EXTERIOR WALL MATERIALS				2.Q. OTHER MATERIALS						
1. ST Steel 1. 30. Brick			1	1. 71. Glass 3.						
2.	2.			2. 4.						
2.R. ROOF SHAPES	2.S. ROOF MA	ATERIALS	2.	2.T. ROOF FEATURES						
1. OT Other	1. 50. Met	al	1	1. 4.						
2. 2.			2	2.U. FOUNDATION MATERIALS 2. 1. 65. Concrete						
3.	3.				2.					
2.V. PORCHES 2.W. PLAN RC Rectangle										
2.X. FURTHER DESCRIPTION		IPTION OF ENVIRONMENT AND OUTBUILDINGS								
2.Z. SOURCES OF INFORMATION PREPARED BY  Alan Higgins				ORGANIZATION						
				Southeast Misso						

