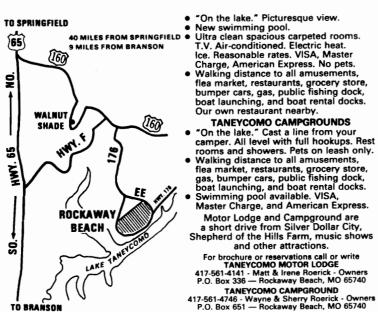


"THE PRETTY PLACE TO STAY IN THE OZARKS"


TANEYCOMO MOTOR LODGE AND CAMPGROUND ON LAKE TANEYCOMO - ROCKAWAY BEACH, MISSOURI



TO BRANSON

LETTER RATE **POSTAGE** REQUIRED 95276-D

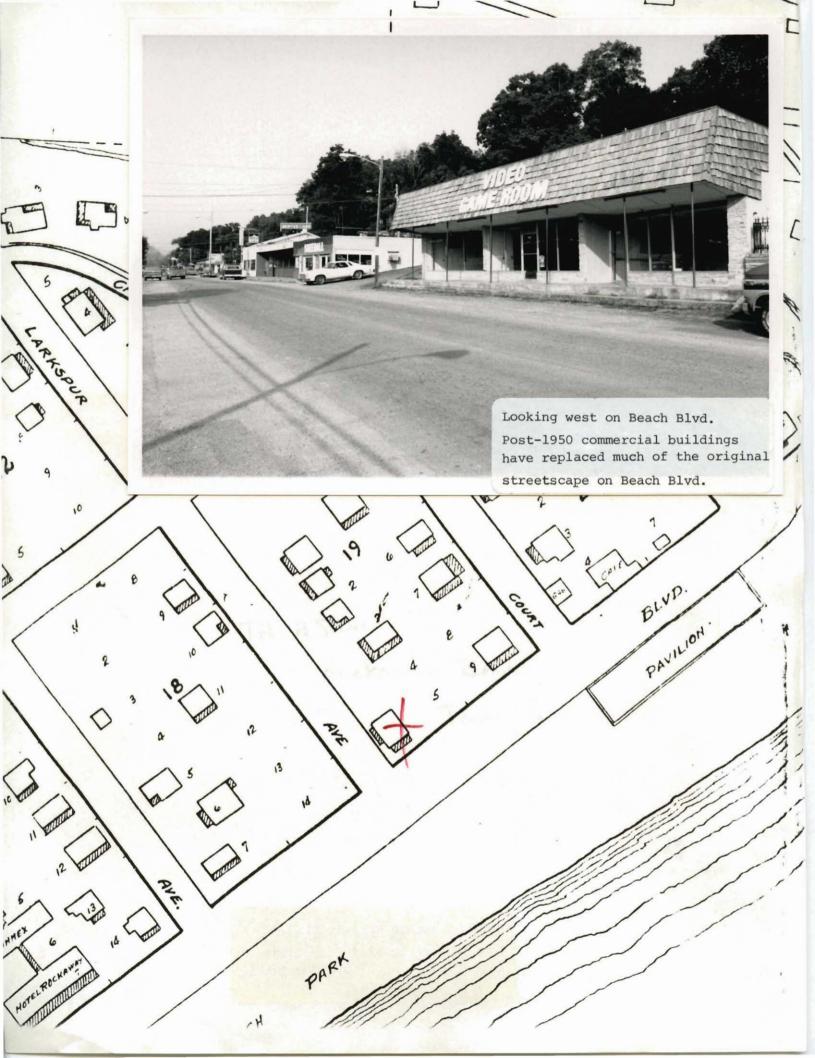
Postcard





post-1950 cabin sites often begin with small trailers and expand into frame buildings.



Steve Burton's Depression-era cottage on Recreation Avenue. Many such sites have been extensively altered & remodeled.








Looking east on Merriam Blvd.


This general area is the center commercial area of "old Rockaway".







Many hillside streets have native stone rip rap to solve erosion on the steep grades.









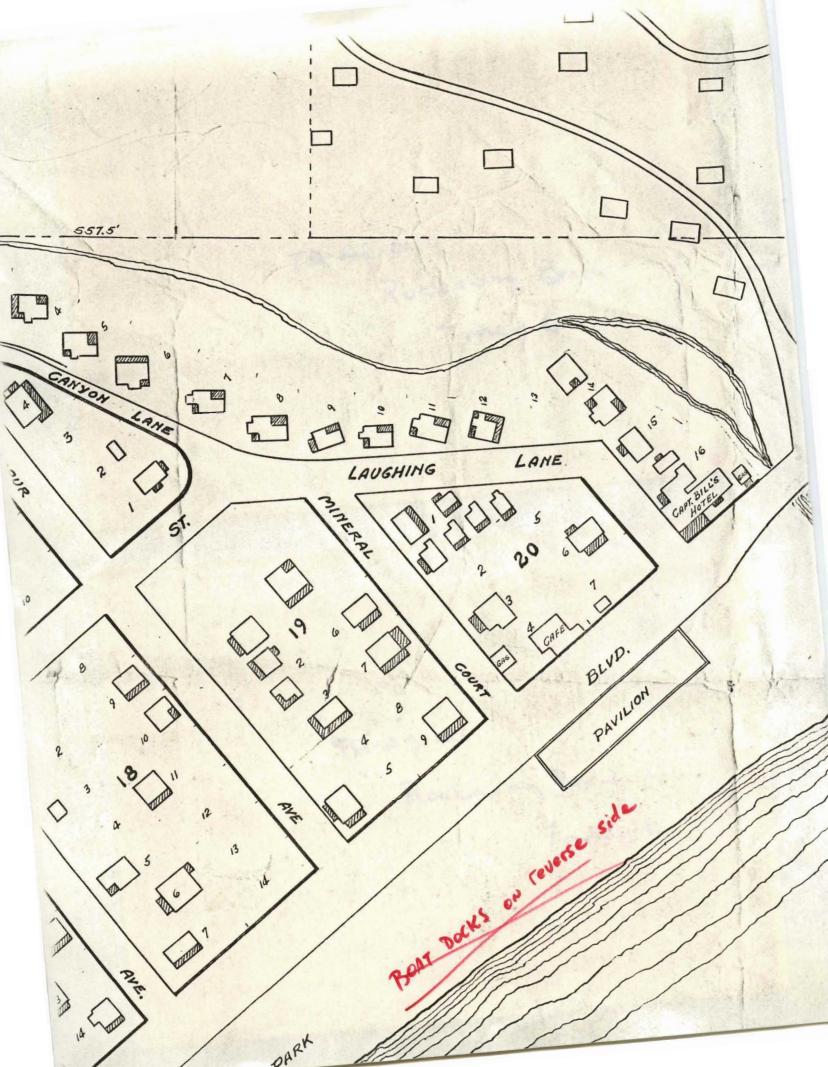


Rockaway Beach Dock

Since Rockaway is on the bank of Lake Taneycomo where water sports, boating and fishing all were important, one of the first structures built in the new town must have been a dock. This early postcard of Rockaway Beach was made by Blake Photos.







MISSOURI OFFICE OF HISTORIC **PRESERVATION** ARCHITECTURAL/HISTORIC INVENTORY SURVEY FORM TA-AS-011-120 i. No. LOCAL NAME(S) OR DESIGNATION(S) Gott's Landing 4 PRESENT ₹ 2. county laney 5. OTHER NAME(S) 3. LOCATION OF Whylaway, Merrywood: Coughenour NEGATIVES 6. SPECIFIC LEGAL LOCATION THEMATIC CATEGORY 28. NO. OF STORIES tourism/resort TOWNSHIP_ RANGE SECTION YES (X) 29. BASEMENT? COUNTY IF CITY OR TOWN, STREET ADDRESS NO (17. DATE(S) OR PERIOD Hwy. 176 1920-21 30. FOUNDATION MATERIAL 7. CITY OR TOWN IF RURAL, VICINITY concrete IS. STYLE OR DESIGN 31. WALL CONSTRUCTION Rockaway Beach vernacular ARCHITECT OR ENGINEER 8. DESCRIPTION OF LOCATION 32. ROOF TYPE AND MATERIAL hip/asphalt Frank Phillips (K.C.) 20. CONTRACTOR OR BUILDER Bldg. is situated between Hwy. 33. NO. OF BAYS 176 and Lake Taneycomo on a FRONT SIDE 21. ORIGINAL USE, IF APPARENT PRESENT LOCAL NAME(S) gentle eastern slope at the mouth home 34. WALL TREATMENT of Bull Creek. fieldstone/wood 22. PRESENT USE 35. PLAN SHAPErect residence 23. OWNERSHIP PUBLIC() CHANGES (EXPLAIN IN ADDITION (XX) PRIVATE(X) ALTERED (NO. 42) 24. OWNER'S NAME AND ADDRESS MOVED (IF KNOWN 37. CONDITION INTERIOR. 9. COORDINATES UTM Mrs. James L. Gott EXTERIOR_ LAT Rockaway Reach good LONG YES (25. OPEN TO PUBLIC? PRESERVATION UNDERWAY ? YES (DESIGNATION(S) NO(X) NO (X) SITE () STRUCTURE (10 BUILDING (🕹) OBJECT (26. LOCAL CONTACT PERSON OR ORGANIZATION 39. ENDANGERED? YES (YES () 12. YES (X) ON NATIONAL IS IT NO (X REGISTER ? NO (X) NO (27. OTHER SURVEYS IN WHICH INCLUDED YES (X) DISTRICT YES (X) POTENTIAL? NO() VISIBLE FROM YES (13. PART OF ESTAB. HIST. DISTRICT? PUBLIC ROAD ? NO (x) NO (15. NAME OF ESTABLISHED DISTRICT DISTANCE FROM AND FRONTAGE ON ROAD 751 42. FURTHER DESCRIPTION OF IMPORTANT FEATURES **PHOTO** Lower story and basement walls covered with rough fieldstone. MUST Deck on south side. Rock and concrete landscaping on the east. BE PROVIDED 43. HISTORY AND SIGNIFICANCE The bldg. was the home of Willard and Anna Merriam original owners and developer of Rockaway Beach. It is the most pretentious structure in the area. James Fagan was the primary mason. (See attached documents). 6. TOWNSHIP 44. DESCRIPTION OF ENVIRONMENT AND OUTBUILDINGS lake front property with backup of water on the east. 46. PREPARED BY LM-P and LM 45. SOURCES OF INFORMATION on site inspection 47. ORGANIZATION Kalen & Morrow RETURN THIS FORM WHEN COMPLETED TO: OFFICE OF HISTORIC PRESERVATION 48. DATE 49. REVISION DATE(S) P.O. BOX 176

11-89


Sketch		af 1	-	•i~~
SKUTCH	mæ	OT (CCI	tion

Site No.

·	N				
Indicate part of section included in sketch map.					
W					

Notes:

S



















Lake Taneycomo Was 'The Place to Go'

Word of mouth and attractive mailing pieces did much to make Rockaway Beach "the place to go" for a pleasant summer vacation. People came by automobile to Rockaway Beach or by train from Springfield to the Branson area. From this point they came by "bus," "hack," or "boat" to Rockaway Beach, Ozark Beach or Forsyth.


Dancing was a popular pastime aboard the excursion boats as well as at the resort sites in the 1920s, and musical aggregations changed places to add interest and romance to the summer outings.

The Merriam's Summer Home

Next to fishing, swimming, waterskiing, etc., favorite pastime of the early tourists was to send postcards, brochures, booklets, and the like to the folks back home. Scenes from two of the favorites are shown on this page.

Whylaway (above) built in 1920-21 was the summer residence of Willard and Anna Merriam. The unique flaring, pagoda type roof, made eave troughs and down spouts unnecessary.

The property today, as appealing and attractive as ever, is known as Gotts Landing.



REST and PLAY at ROCKAWAY

Rockaway Beach is one of the outstanding resorts of the entire Ozark Mountain region. Every night delightfully cool and no mosquitoes. Swimming, fishing, canoeing, and speed-boat racing, horseback riding, tenmis, miniature, golf and dancing on the largest floor in the Ozarks. Also, golf on a sporty course.



TWO MODERN HOTELS

HOTEL TANEYCOMO

Running water, electric lights, private shower baths and toilets in every room. Excellent home-cooked meals. Poultry, fresh milk and pure cream supplied from our own farm. Surprisingly low American-plan rates. Open June 20th to Sept. 14th.

HOTEL ROCKAWAY

Open throughout the year; American plan. A number of rooms in this hotel have private tub baths, some rooms with detached toilets and bath. Electricity. The same splendid, home-cooked meals as the other hotel.

35 HOUSEKEEPING BUNGALOWS

Completely furnished with private shower baths and tollets, electricity; these delightful bungalows are rented by week or season.

Write for Illustrated Booklet and Rates

THE MERRIAM COMPANY

TANEYCOMO, MO.

58 Miles South of Springfield, Mo.


(85

1931

July 157

Merriam Company's Major Role at Rockaway Beach

The most concentrated and diversified strictly resort community in the Ozarks is Rockaway Beach on Lake Taneycomo. Here, stretched about a mile along the shore and reaching back into the surrounding hills, are accomoda-



Rockaway Beach, oldest among the many Ozarks' lake resorts.

tions to care for five thousand tourists, with every thing to provide for their entertainment. Here there is intense activity during a seven months' season, and a "ghost" town of around 150 permanent residents during the remaining five. Rockaway's existence and sole subsistence comes from its resorts. Visitors seem to love the environment because they come in increasing numbers every year, notwithstanding other competing resort areas that have come into being since it was started some forty years ago.

Lake Taneycomo, of course, is the reason for Rockaway. This was the first large man-made lake in the Ozarks, completed in 1914. Resorts along its shores sprang up immediately. They flocked together at Rockaway, thus making

Willard Merriam and his wife,

It into a real community, the only one of its size and kind in the Ozarks.

It is not the purpose of this article to give any general description of Rockaway and all that it has to offer to the vacationist, particularly the family group. Thousands of people have visited this attractive spot that, while still

fairly young in years, has learned by experience how to care for them; and many articles have been written about it. Rather, we will talk about the man and wife who founded and are responsible for the present Rockaway and whose descendants still are carrying on.

The man was Willard Merriam. The time was shortly after the lake was formed. The place, the old Kenshaw farm that for years had stood on the bend of the White River near where Bull Shoals Creek empties in. Its productive crop land had been inundated by the lake waters, leaving beautiful but rough hills and a long shore line. Merriam was a successful real estate operator in Kansas City, Kans. Hearing of the new lake he came for an inspection and wound up buying 4600 acres, including the farm.

He platted a real estate development, his primary plan being to sell cottage sites to the tired business man of the city who could find here complete rest and re-



Anna, developers of Rockaway.

laxation; and this he did, including the immediate construction of two cottages for commercial use and a summer home for his family. Lots were sold to others who built rental vacation cottages, and two (the Crist brothers), constructed the Rockaway Hotel, the grand and glorious pioneer in resort accommodations.

July, 1957

The Ozarks Mour

ntaineer

He engaged in an intensive promotion campaign covering the entire middle west, urging the health restoring qualities of the setting to that tired business man, and did so in such glowing terms that they have not been equalled since. (An extract from one of his brochures is printed on this page).

Merriam died iln 1923 after the hard job of getting the development started had been done. His wife, Anna, a far-sighted woman of business ability, then took over. She modified his plan of development by deciding that the major family activity should be the operation of resort hotels rather than the sale of real-estate. She accordingly (in the mid-twenties) built the Hotel Taneycomo and cottages, and before they were completed bought the Hotel Rockaway and operated them in the name of Merriam Company, a family affair. When she died in 1927 the hotels were started on their successful career as the leading resort hotels of the Ozarks.

Family management continued on after her death. A son-in-law, R. S. Coughenour took over the reins that today are shared with his son, R. M. Coughenour, and the two are carrying on in the tradition set by Mrs. Merriam.

The Taneycomo and Rockaway enjoy a "city" clientele. Guests, many of whom have been repeating for years, come principally from St. Louis, Kansas City, Tulsa, Oklahoma City, Wichita and Memphis. They stand out for the excellence of their service and cuisine, and today are recognized as the oldst in the Ozarks to be under one continuous family own-

(cotinued on page 16

Merriam Company's Major Role at Rockaway Beach



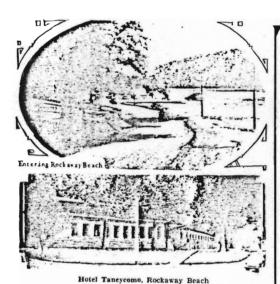
Commodious, rustic lobby of hospitable Hotel Taneycomo.

(continued from page 15) ership and operation. The three generations of the Merriam family are responsible for raising the standards of Ozarks resort accommodations and to place them on a par with the best to be found anywhere.

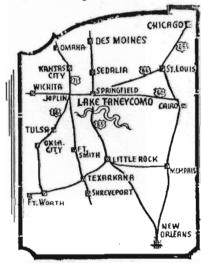
The Merriams of course have not been alone in Rockaway's development. Other people came in at an early date to make their own substantial contribution. Some of them were show people who, strange to say, came here to engage in the resort business when Vaudeville was dying a lingering death on the nation's

boards. Among them, (principally man and wife teams) were the Steve Burtons (still a cottage operator), Homan Nestells, George Halls, Ralph Prestons, Dave Roberts, Jack Waids and, later Hal Fontinelles. They became the only "colony" of troupers that the Ozarks ever have had, and a special feature some of these days will be written about them.

(Staff Note: "Taneycomo" was the original name given to Rockaway, but this later was changed by Mrs. Merriam to Rockaway Beach, copied from a New York resort that she had visited, thus avoiding the confusion that had resulted from bearing the name of the lake).




Quickly Accessible to




HIGHWAYS from EVERYWHERE Lead to Lake Taneycomo

All roads bring you to this unspoiled vacationiand. On another page will be found a table of highway distances from a number of cities in the Middle West to the Lake Taneycomo and White river country. Paved highways connect these and intermediate cities with U. S. Highway 65, the main artery of motor travel into this region. Highway 65 extends from Canada to the Gulf of Mexico and each year sees a mounting volume of automobile traffic as it becomes better known over the nation as the scenic route through the Missouri and Arkansas Ozarks.

Continued on Pote Ozar Pater Pa







Romantic Rendezvous of LAKE TANEYCOMO

HOTEL -featuring-

HOTEL

TANEYCOMO RODecoration Day to Labor OF Day. Completely modern.

ROCKAWAY OPEN ALL YEAR. Every Modern Feature.



and

35 MODERN COTTÁGES

Completely equipped, running water, electric lights, electric hot plates, shower baths, toilets.

A FULL PROGRAM OF HEALTH-BUILDING SPORTS

You will enjoy every minute of your vacation at Rockaway Beach with days chock-full of health building sports—boating, swimming, tennis, golf, horseback riding, hiking and exploring, and dancing at night to the music of an outstanding college band. And after your full day of sport, cool nights to bring refreshing sleep.

FAMED FOR TEMPTING FOODS

Both the Taneycome and Rockaway Hotels are known for the finest of food, temptingly cooked. Always a wide selection. And you will be pleased with the decidedly popular prices.

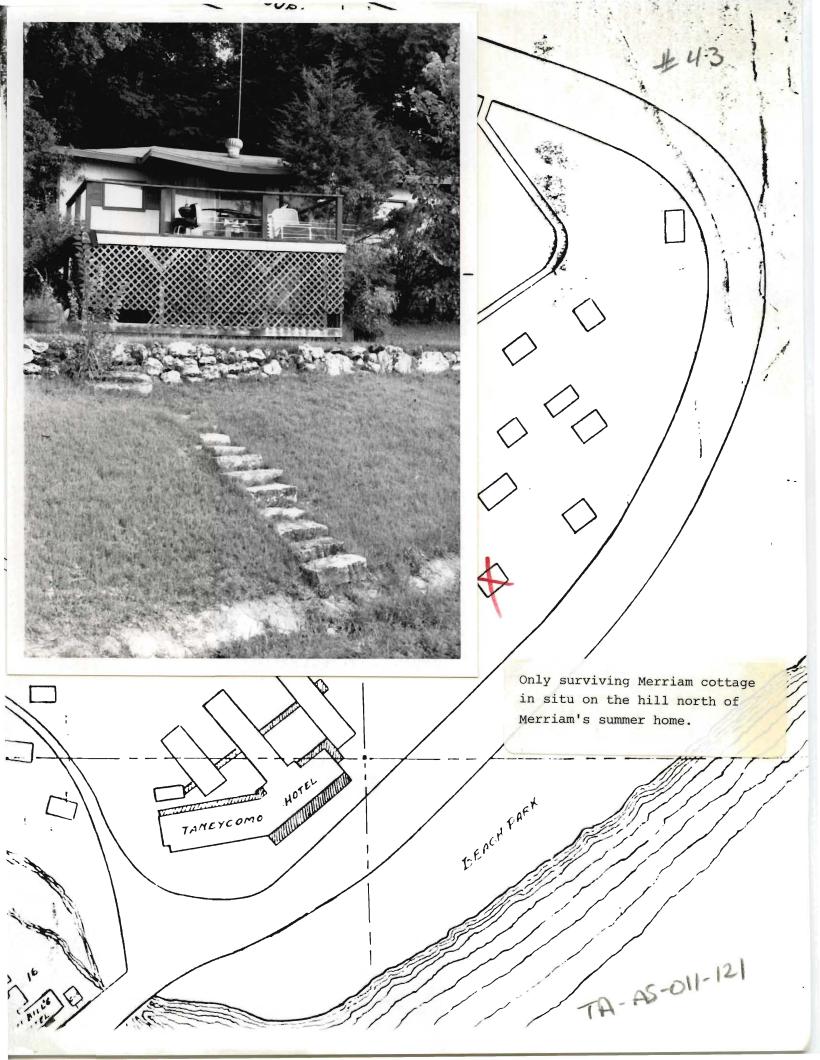
WRITE TODAY-

For the descriptive, pictorial literature giving complete, surprisingly low rates for all types of accommodations, including an ALL-EXPENSE vacation.


> THE MERRIAM CO., BOX 911 ROCKAWAY BEACH, MO.

ERRIAM COMPANY

nage







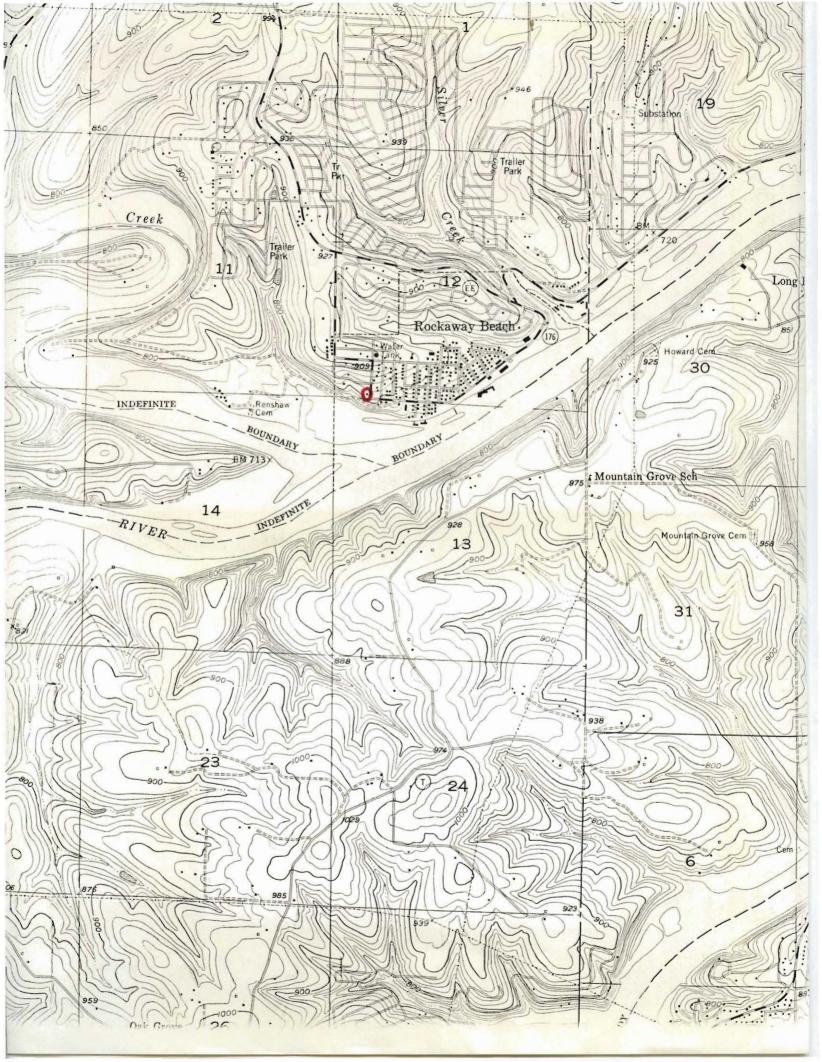


42	4. PRESENT LOCAL NAME(S) OR DESIGNATION(S) Taneywood	1Q-A5-011-123
county Taney	5. OTHER NAME(S)	
LOCATION OF COS	Olendorf; Coughenour; Alkire	
SPECIFIC LEGAL LOCATION	I.E. THEMATIC CATEGORY	28. NO. OF STORIES 1.5
TOWNSHIP RANGE SECTION IF CITY OR TOWN, STREET ADDRESS	tourism	29. BASEMENT? YES () NO (X)
Highway 176	17. DATE(S) OR PERIOD 1926	30. FOUNDATION MATERIAL
ITY OR TOWN IF RURAL, VICINITY	IS. STYLE OR DESIGN	concrete
Rockaway Beach	vernacular 19. ARCHITECT OR ENGINEER	31. WALL CONSTRUCTION frame
DESCRIPTION OF LOCATION	19. ARCHITECT OR ENGINEER	32. ROOF TYPE AND MATERIAL
on bluff above mouth Bull Cr		gable/asphalt 33. NO. OF BAYS
house faces south.	W. Johnson? 21. ORIGINAL USE, IF APPARENT	FRONT SIDE
	summer home	34. WALL TREATMENT wood/stucco
	22. PRESENT USE residence	35. PLAN SHAPE rect
	23. OWNERSHIP PUBLIC () 36. CHANGES ADDITION()
	PRIVATE (24. OWNER'S NAME AND ADDRESS	NO. 42) ALTERED ()
	IF KNOWN Mr. & Mrs. William Alkire	37. CONDITION
COORDINATES UTM	Rockaway Beach MO	INTERIOR
LAT LONG	25. OPEN TO PUBLIC? YES(
SITE () STRUCTU	RE() NO(y	
	CT() 26. LOCAL CONTACT PERSON OR ORGANIZATIO	AV WHAT A
DECISTED 9 77 1 SI ICIDIE 9	ES($\frac{1}{\sqrt{2}}$ NO() 27. OTHER SURVEYS IN WHICH INCLUDED	BY WHAT? NO(X)
	ES(X). NO()	40. VISIBLE FROM YES (X) PUBLIC ROAD ? NO ()
NAME OF ESTABLISHED DISTRICT	,,,,,,,,,,,,,,,,,,,,,,,,,,,,,,,,,,,,,	41. DISTANCE FROM AND
		FRONTAGE ON ROAD
FURTHER DESCRIPTION OF IMPORTANT	FEATURES	
	intained frame and stone bldgs. A mo	РНОТО
	for the entire Taneycomo District.	MUST
	· · · · · · · · · · · · · · · · · · ·	BE
		PROVIDED
HISTORY AND SIGNIFICANCE		
	e Olendorf built the complex. Gov. el . Merriam's son-in-law Ralph Coughen	
	in. In 1982, the Alkire's became the	
areas most prominent resort	properties.	•
DESCRIPTION OF ENVIRONMENT AND	DUTBUILDINGS	
	atch each other structurally and aest	hetically on this 5
acre estate.		
. SOURCES OF INFORMATION		46 PREPARED BY LM-P and LM
on site inspection		47. ORGANIZATION

	Sketch map of location	Site No.	
			•
Section	Township	Range	·


Indicate the chief topographical features, such as streams and elevations. Also indicate houses and roads. Indicate the site local by enclosing the site area with dotted line. Note scale of map and portion of section included in sketch map. Include drawings, photographic, etc. on additional pages.

	_	1	<u> </u>	
Indicate part of section included in sketch map.				
W				E
				J










Taneywood













INSIDE

SMSU Lady Bears Are Ready p. 5

The Gift of Volunteering p. 12

How to Relieve Holiday Stress p. 14

Ozark Mountain Christmas Magic p. 9

Local Women's Club Branches Out .. p. 7

SPECIAL!

Holiday Issue

Todays Woman Journal

December 1989


Volume 3, No. 11



"The Portrait Lady of the Ozarks"

by Julie Harmon, Assoc. Editor Today's Woman Journal

There lies an historic estate in Taney County where it is said that President Harry Truman "shot craps" while attending a party. Built by a Springfield politician in the early twenties, it is nestled in the dense forests near Rockaway Beach and has earned the



CANADIAN SERVICE SERVICE CONTRACTOR CONTRACT

Such quiet surroundings make the perfect place for creating, so it's no wonder artist Betty Jo Alkire chose this serene haven over a more fast-paced life.

"Some people talk about having a raunchy little place in the country that they escape to," chuckles Betty Jo. "Bill and I decided to make this our permanent residence."

But in reality, Betty Jo and husband Bill spend much of their time on the road. Each season brings a different need for Betty Jo's talent at capturing the best of people. Whether it's in her successful freelance business as a portrait artist or her talent for passing on what she has learned to other artists.

In the spring and summer, Betty Jo is busy operating the Portrait Artist's Concession at Kansas City's Worlds of Fun.

In the fall, she participates in the National Festival of Craftsmen at Silver Dollar City as the only portrait artist allowed into the prestigious show since 1971.

The months in between are filled with drawing. Betty Jo estimates she recreates 5,000 heads each year in her freelance work and in working promotions for

(Continued on page 3)

Subscribe to TWJ!

Call 831-4903

BULK RATE
U.S. Postage
PAID
Bolivat, Mo.
No. 148

MISSOURI OFFICE OF HISTORIC PRESERVATION ARCHITECTURAL/HISTORIC INVENTORY SURVEY FORM TA-AS-011-124 4 PRESENT LOCAL NAME(S) OR DESIGNATION(S) I. NO. 2 ₹ 2. COUNTY Tanev 5 OTHER NAME (S) 3. LOCATION OF NEGATIVES COS 16. THEMATIC CATEGORY tourism/resort 6. SPECIFIC LEGAL LOCATION 28. NO. OF STORIES TOWNSHIP _ RANGE. SECTION 29. BASEMENT ? YES (COUNTY IF CITY OR TOWN, STREET ADDRESS NO (X) 17. DATE(S) OR PERIOD Beach Blvd. 1918 30. FOUNDATION MATERIAL concrete n if RURAL, VICINITY Rockaway Beach 7 CITY OR TOWN IS. STYLE OR DESIGN vernacular 31. WALL CONSTRUCTION 19. ARCHITECT OR ENGINEER frame 8. DESCRIPTION OF LOCATION 32. ROOF TYPE AND MATERIAL hip/asphalt Bldg. faces south 20. CONTRACTOR OR BUILDER 33. NO. OF BAYS FRONT SIDE 21. ORIGINAL USE, IF APPARENT PRESENT LOCAL 34. WALL TREATMENT stucco/rock 22. PRESENT USE commercial 35. PLAN SHAPE 36. CHANGES (EXPLAIN IN 23. OWNERSHIP PUBLIC (ADDITION (PRIVATE(X) ALTERED (X) NO. 42) MOVED (24. OWNER'S NAME AND ADDRESS NAME(S) IF KNOWN 37. CONDITION INTERIOR 9. COORDINATES UTM good EXTERIOR. LAT 엹 LONG 25. OPEN TO PUBLIC? YES (38. PRESERVATION UNDERWAY ? YES (DESIGNATION(S) NO(X) 10. SITE () STRUCTURE (NO (y) BUILDING (X) OBJECT (26. LOCAL CONTACT PERSON OR ORGANIZATION YES (39. ENDANGERED? BY WHAT ? 12. IS IT ELIGIBLE? NO (X) II. ON NATIONAL YES () YES(X) REGISTER ? NO (27. OTHER SURVEYS IN WHICH INCLUDED 14. DISTRICT YES() POTENTIAL? NO(X) 40. VISIBLE FROM PUBLIC ROAD 2 YES (X) 13. PART OF ESTAB. YES (HIST. DISTRICT ? NO (X) NO (41. DISTANCE FROM AND FRONTAGE ON ROAD 15. NAME OF ESTABLISHED DISTRICT 5 1 42. FURTHER DESCRIPTION OF IMPORTANT FEATURES **PHOTO** MUST major addition to front facade and rear portion has had modern remodeling too--apparently a lot done in 1950 when front lower story was built. RF PROVIDED 43 HISTORY AND SIGNIFICANCE reputedly one of the oldest bldgs. in Rockaway Beach 6. TOWNSHIP 44 DESCRIPTION OF ENVIRONMENT AND OUTBUILDINGS adjacent lots have mid-20th century commercial bldgs. site is across the street from the famous dance pavilion. 46. PREPARED BY 45. SOURCES OF INFORMATION on site inspection LM - P47. ORGANIZATION

RETURN THIS FORM WHEN COMPLETED TO: OFFICE OF HISTORIC PRESERVATION

P.O. BOX 176

ECTION

Kalen & Morrow

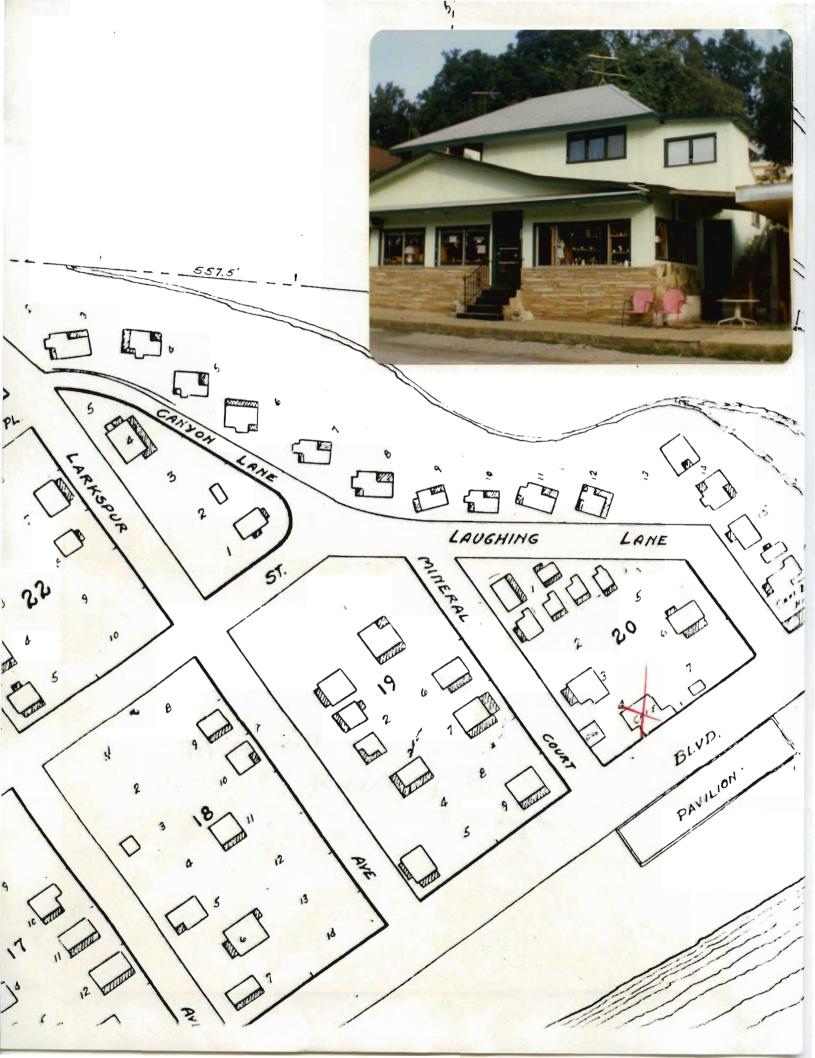
11-89

48. DATE 49. REVISION DATE(S)

	Sketch map of location	Site No.		-
Section	Township	Range	•	
	1044161115			_

Indicate the chief topographical features, such as streams and elevations. Also indicate houses and roads. Indicate the site location by enclosing the site area with dotted line. Note scale of map and portion of section included in sketch map. Include drawings, photographs, etc. on additional pages.

	 ı	 	_
Indicate part of section included in sketch map.			
**			E
	 	 	-





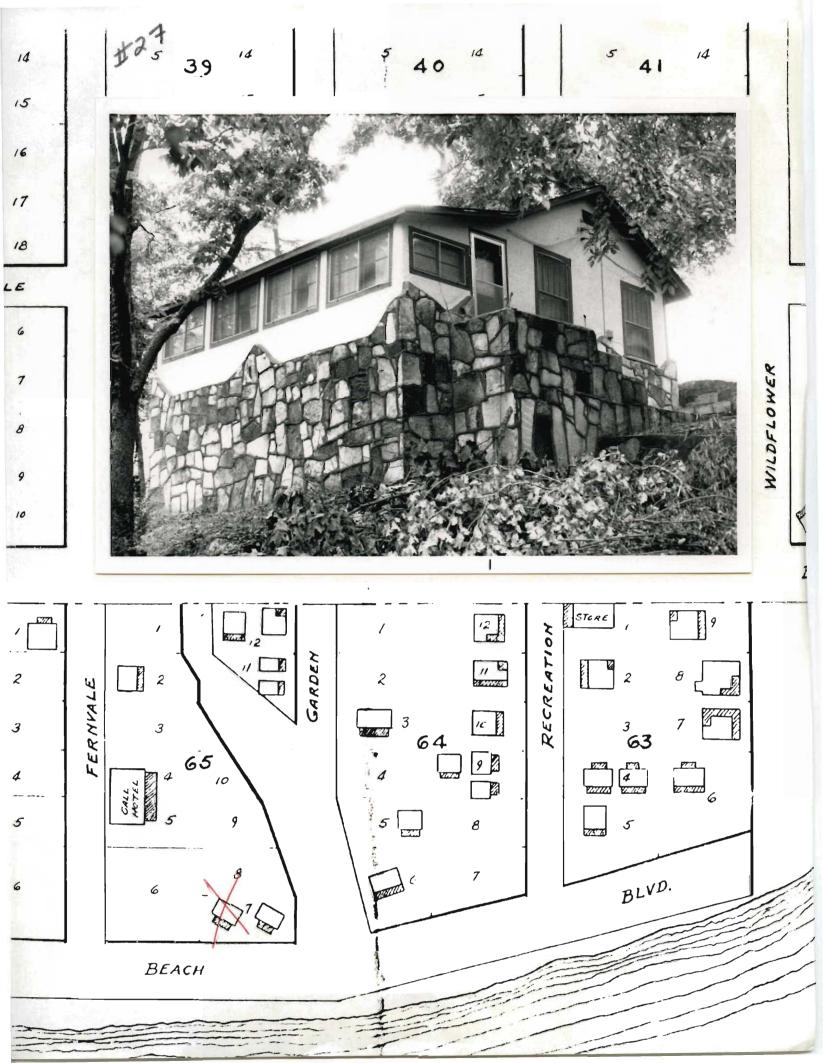


MISSOURI OFFICE OF HISTORIC PRESERVATION TA-AS-011-125 ARCHITECTURAL/HISTORIC INVENTORY SURVEY 4. PRESENT LOCAL NAME(S) OR DESIGNATION(S) I. NO. 27 ₹ 2. COUNTY Taney 5. OTHER NAME(S) 3. LOCATION OF NEGATIVES COS 6. SPECIFIC LEGAL LOCATION 16. THEMATIC CATEGORY 28. NO. OF STORIES TOWNSHIP_ _ RANGE SECTION tourism/resort 29. BASEMENT ? YES (X COUNTY IF CITY OR TOWN, STREET ADDRESS cellar space IT. DATE(S) OR PERIOD NO() <u>c.194</u>0's? 30. FOUNDATION MATERIAL **Beach Blyd** IF RURAL, VICINITY 18. STYLE OR DESIGN concrete 7. CITY OR TOWN 31. WALL CONSTRUCTION Rockaway Reach vernacular 19. ARCHITECT OR ENGINEER 8. DESCRIPTION OF LOCATION frame 32. ROOF TYPE AND MATERIAL gable/asphalt 20. CONTRACTOR OR BUILDER 33. NO. OF BAYS House faces south; entrance SIDE FRONT on east. 21. ORIGINAL USE, IF APPARENT PRESENT LOCAL 34. WALL TREATMENT summer home stucco 22. PRESENT USE 35. PLAN SHAPE rect <u>residence</u> 23. OWNERSHIP PUBLIC (36. CHANGES ADDITION ((EXPLAIN IN PRIVATE(Y) ALTERED (NO. 42) MOVED (NAME (S) 24. OWNER'S NAME AND ADDRESS IF KNOWN 37. CONDITION INTERIOR 9. COORDINATES UTM EXTERIOR good LAT LONG 25. OPEN TO PUBLIC? YES! 36. PRESERVATION UNDERWAY ? YES (DESIGNATION(S NO () NO (X SITE () STRUCTURE (BUILDING (χ) OBJECT (26. LOCAL CONTACT PERSON OR ORGANIZATION YES (39. ENDANGERED? BY WHAT ? IS IT ELIGIBLE? YES () 12. NO (X) II. ON NATIONAL REGISTER ? NO (Y) NO (27. OTHER SURVEYS IN WHICH INCLUDED VISIBLE FROM PUBLIC ROAD? DISTRICT YES (X) 14. YES (YES () POTENTIAL? NO(V) HIST. DISTRICT ? NO (. NO (DISTRICT 41. DISTANCE FROM AND 15. NAME OF ESTABLISHED FRONTAGE ON ROAD 42. FURTHER DESCRIPTION OF IMPORTANT FEATURES **PHOTO** Foundation has squared fieldstone veneer or rock skirt which MUST features decorative, symmetrical pattern at top and beaded mortar. Foundation veneer continues around entry steps. BE Resort-style porch on south side; cellar entry on west. PROVIDED 43. HISTORY AND SIGNIFICANCE A fine example of decorative, rustic masonry on a substantial lakeside cabin. 44. DESCRIPTION OF ENVIRONMENT AND OUTBUILDINGS Rock retaining wall on north has beaded mortar like foundation veneer. 46. PREPARED BY 45. SOURCES OF INFORMATION LM-P 47 ORGANIZATION Kalen & Morrow on site inspection RETURN THIS FORM WHEN COMPLETED TO: OFFICE OF HISTORIC PRESERVATION 48. DATE 49. REVISION DATE(S) P.O. BOX 176

	Sketch map of location	Site No.	
			•
.		The second secon	
Section	Township	Rance	

Indicate the chief topographical features, such as streams and elevations. Also indicate houses and roads. Indicate the site location by enclosing the site area with dotted line. Note scale of map and portion of section included in sketch map. Include drawings, photographs, etc. on additional pages.

	 	N .		_
Indicate part of section included in sketch map.	•			
			-	
W				
-				
•				•









MISSOURI OFFICE OF HISTORIC PRESERVATION TA-AS-011-126 ARCHITECTURAL/HISTORIC INVENTORY SURVEY FORM 4. PRESENT LOCAL NAME(S) OR DESIGNATION(S) I. NO. Capt. Ed's Flea Mkt./Wild Goose Gifts 3 2. COUNTY Taney 5. OTHER NAME(S) 3. LOCATION OF NEGATIVES COS Pavilion 16. THEMATIC CATEGORY tourism/resort 28. NO. OF STORIES 6. SPECIFIC LEGAL LOCATION back TOWNSHIP_ _ RANGE. SECTION 29. BASEMENT ? YES (COUNTY IF CITY OR TOWN, STREET ADDRESS NO (X) IT. DATE(S) OR PERIOD 30. FOUNDATION MATERIAL 1919 or 1926 Beach Blvd. pier/underpinned 7. CITY OR TOWN IF RURAL, VICINITY IS. STYLE OR DESIGN 31. WALL CONSTRUCTION Rockaway Beach vernacular frame 19. ARCHITECT OR ENGINEER 8. DESCRIPTION OF LOCATION 32, ROOF, TYPE AND MATERIAL hip/asphalt Frank Phillips & Sons Bldg. faces north 20. CONTRACTOR OR BUILDER 33. NO. OF BAYS FRONT SIDE 21. ORIGINAL USE, IF APPARENT dance pavilion PRESENT LOCAL 34. WALL TREATMENT wood 22. PRESENT USE 35. PLAN SHAPE rect. stores 23. OWNERSHIP PUBLIC() CHANGES (EXPLAIN IN ADDITION (PRIVATE(X) ALTERED (X) NO. 42) MOVED (NAME (S) 24. OWNER'S NAME AND ADDRESS IF KNOWN 37. CONDITION INTERIOR. COORDINATES UTM EXTERIOR Fai LAT 8 LONG 25. OPEN TO PUBLIC? YES(36. PRESERVATION UNDERWAY ? YES (DESIGNATION(S) NO(X) NO (X) SITE () STRUCTURE (10. BUILDING (X) OBJECT () 26. LOCAL CONTACT PERSON OR ORGANIZATION 39. ENDANGERED? YES() YES () 12. IS IT YES (BY WHAT ? YES (X) NO (X) ON NATIONAL REGISTER ? 27. OTHER SURVEYS IN WHICH INCLUDED 14. DISTRICT YES ()
POTENTIAL? NO (X) 40. VISIBLE FROM PUBLIC ROAD ? YES (X) 13. PART OF ESTAB. YES () HIST. DISTRICT ? NO (X) NO (41. DISTANCE FROM AND FRONTAGE ON ROAD 15. NAME OF ESTABLISHED DISTRICT 10 42. FURTHER DESCRIPTION OF IMPORTANT FEATURES has flaring Japanesque eves; rear additions **PHOTO** OTHER Roof and bldg. enclosed circa 1975. MUST AF PROVIDED 43. HISTORY AND SIGNIFICANCE Dance pavilion built only 5 yrs.(?) after Rockaway Beach was plotted. Orchested from outside the Ozarks provided live entertainment. Built perhaps by Merriams. Managed by Capt. Bill Roberts. One of areas biggest attractions for cosmopolitan entertainment. Reputedly the 2nd pavilion built (1st one on island). 44. DESCRIPTION OF ENVIRONMENT AND OUTBUILDINGS oldest commercial bldg. in Rockaway that is literally lakeside 46. PREPARED BY 45. SOURCES OF INFORMATION

on site inspection

RETURN THIS FORM WHEN COMPLETED TO: OFFICE OF HISTORIC PRESERVATION

P.O. BOX 176 ..

LM-P

Kalen & Morrow

48. DATE 49. REVISION DATE(S)

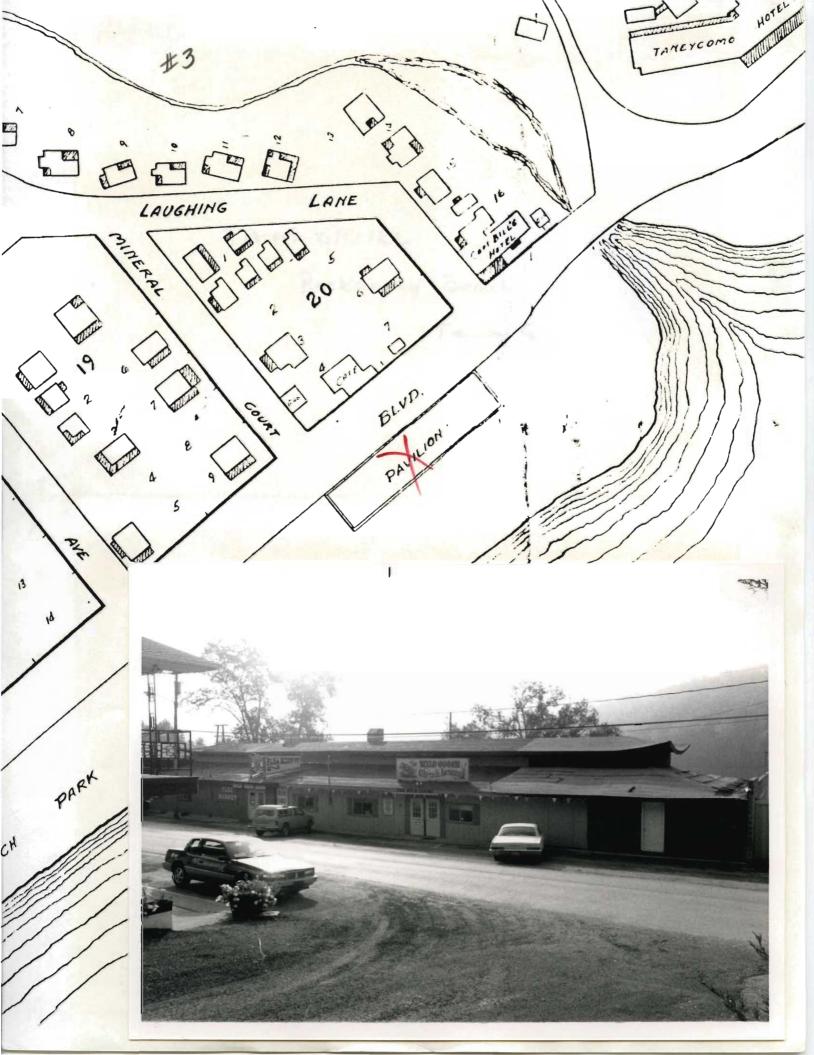
47. ORGANIZATION

11-89

	Sketch map of location	Site No.	
		•	1
Section	Township	Range	

Indicate the chief topographical features, such as streams and elevations. Also indicate houses and roads. Indicate the site location by enclosing the site area with dotted line. Note scale of map and portion of section included in sketch map. Include drawings, photographs, etc. on additional pages.


	 1	Ν .		_
Indicate part of section included in sketch map.	-			
W				E
-				
			-	











IT WASN'T ALL mountain music in the Missouri Ozarks. In the early 1920s, the above orchestra from Kansas City was typical of

those which vacationed in the hill country. Note the musical instruments — the Sousaphone, saxophone, clarinet, trombone, banjo,

accordion, etc. There's no doubt about it, this was the era of "swing." Photo courtesy of Jerry Gideon.

MISSOURI OFFICE OF HISTORIC PRESERVATION ARCHITECTURAL/HISTORIC INVENTORY TA-AS-011-127 SURVEY **FORM** I. NO. 8 4. PRESENT LOCAL NAME(S) OR DESIGNATION(S) 8 Eden Rock Motel 2. COUNTY 5. OTHER NAME(S) Taney 3. LOCATION OF NEGATIVES COS "Wholeaway" 6. SPECIFIC LEGAL LOCATION 16. THEMATIC CATEGORY 28. NO. OF STORIES SECTION TOWNSHIP RANGE tourism/resort 29. BASEMENT? YES (COUNTY IF CITY OR TOWN, STREET ADDRESS NO (Y IT. DATE(S) OR PERIOD Beach Blvd. 916 30. FOUNDATION MATERIAL IF RURAL , VICINITY 7. CITY OR TOWN IB. STYLE OR DESIGN concrete? 31. WALL CONSTRUCTION Rockaway Beach vernacular frame 19. ARCHITECT OR ENGINEER B. DESCRIPTION OF LOCATION 32, ROOF TYPE AND MATERIAL Bldg. faces south, entrance on hip/asphalt 20. CONTRACTOR OR BUILDER south. Merriam 33. NO. OF BAYS FRONT SIDE 21. ORIGINAL USE, IF APPARENT PRESENT summer home 34. WALL TREATMENT 22. PRESENT USE stone/stucco 35. PLAN SHAPE square motel office / residence 36. CHANGES (EXPLAIN IN 23. OWNERSHIP ADDITION (X PUBLIC (PRIVATE(y) ALTERED (NO. 42) MOVED (24. OWNER'S NAME(S) NAME AND ADDRESS IF KNOWN 37 CONDITION INTERIOR COORDINATES UTM EXTERIOR_BOOD LAT LONG 25. OPEN TO PUBLIC? YES! 36. PRESERVATION UNDERWAY ? YES (DESIGNATION (S SITE () STRUCTURE (NO(X) NO (X 10. BUILDING (X) OBJECT (26. LOCAL CONTACT PERSON OR YES (ORGANIZATION 39. ENDANGERED? BY WHAT ? YES (X) ON NATIONAL YES (NO (X) 12. IS IT) REGISTER ? NO (X) NO (27. OTHER SURVEYS IN WHICH INCLUDED YES (X) 3. PART OF ESTAB. 14. DISTRICT YES (X) 40. VISIBLE FROM YES ! POTENTIAL? NO (PUBLIC ROAD ? HIST. DISTRICT ? NO () NO (41. DISTANCE FROM AND 15. NAME OF ESTABLISHED DISTRICT FRONTAGE ON ROAD 30' 42. FURTHER DESCRIPTION OF IMPORTANT FEATURES **PHOTO** Enclosed resort style proch on south. Second-story wood deck on MUST west end of front. Bldg. veneered with thinly cut flagstone laid horizontally in ashlar pattern. Motel units PROVIDED 43. HISTORY AND SIGNIFICANCE Willard Merriam built his first summer home here c. 1916 which is the co**r**e of the central building. It was later occupied by Geo. Hall and Margaret Lilly(Weaver vaudeville) Lilly then married Chappie Chapman. 44. DESCRIPTION OF ENVIRONMENT AND OUTBUILDINGS

surrounding ground terraced with cut stome retaining walls laid in random ashlor pattern on east, south. Numerous post WWII additions.

45. SOURCES	OF INFORMATION	
on site	inspection	

1.0, 000	RETURN	THIS	FORM	WHEN	COMPLETED		OFFICE P.O. BO			PRESERVATION
----------	--------	------	------	------	-----------	--	-------------------	--	--	--------------

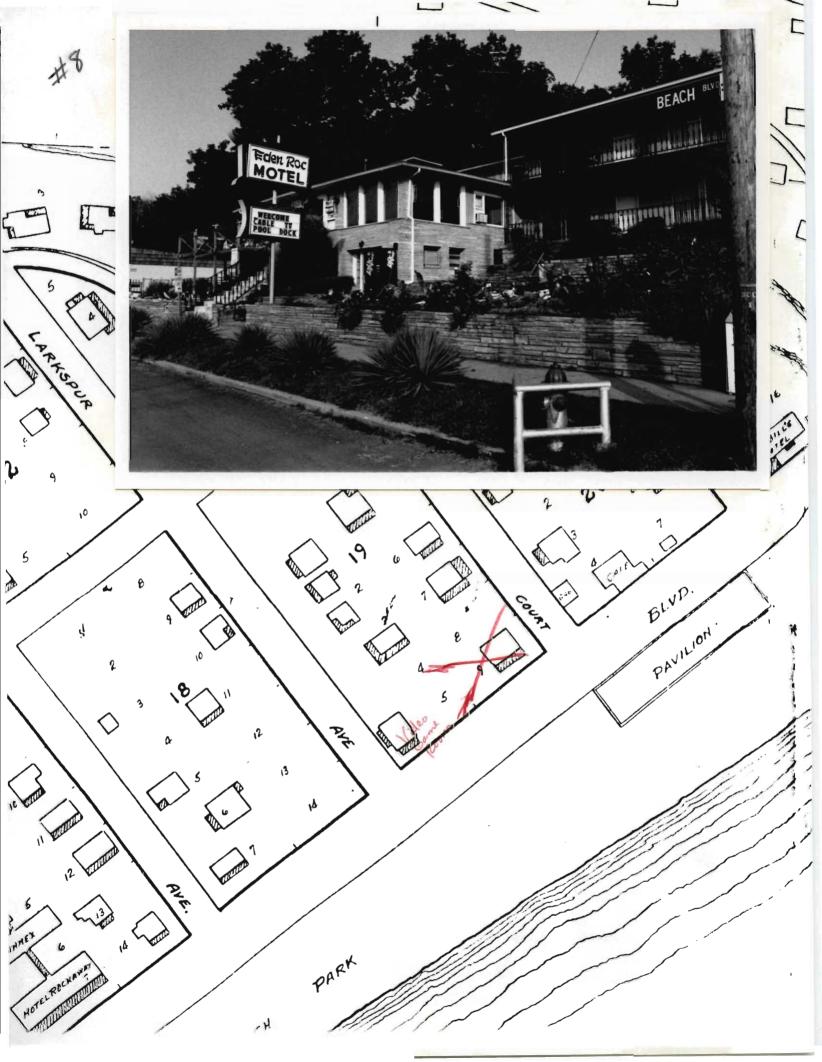
11**-**89

Section	т	ownship	Range		
Indicate the chief to enclosing the site area with on additional pages.	pographical features, such as dotted line. Note scale of ma	streams and elevations. Also ap and portion of section in	ncluded in sketch map. Incl	s. Indicate the site location by ude drawings, photographs, e	y tc.
Indicate part of section included in sketch map.					E

Sketch map of location

Notes:

S













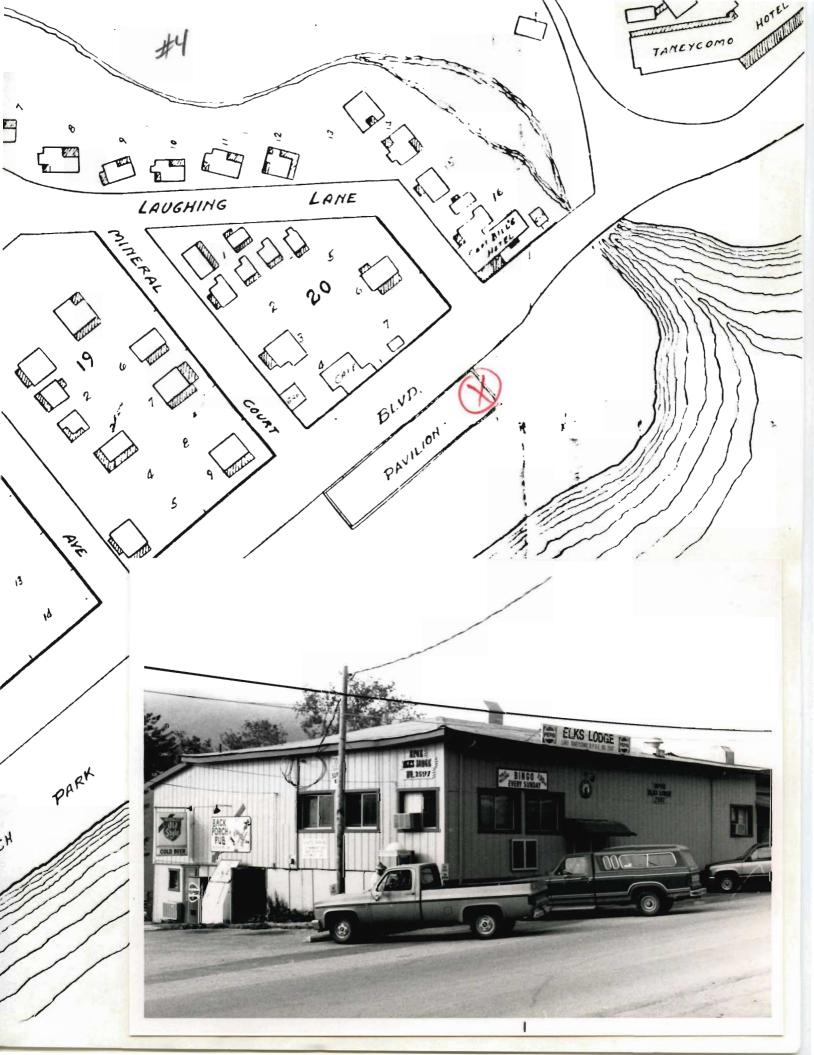
MISSOURI OFFICE OF HISTORIC PRESERVATION ARCHITECTURAL/HISTORIC INVENTORY SURVEY FORM TA-AS-011-128 4. PRESENT LOCAL NAME(S) OR DESIGNATION(S) I. NO. 8 Elks Lodge 2. COUNTY Taney 5. OTHER NAME(S) 3. LOCATION OF COS The Inn 16. THEMATIC CATEGORY 6. SPECIFIC LEGAL LOCATION 28. NO. OF STORIES tourism/resort TOWNSHIP_ _ RANGE SECTION YES(X) 29. BASEMENT? COUNT IF CITY OR TOWN, STREET ADDRESS T. DATE(S) OR PERIOD Beach Blvd. c. 1925 30. FOUNDATION MATERIAL pier/underpinned IF RURAL , VICINITY 7. CITY OR TOWN IS. STYLE OR DESIGN 31. WALL CONSTRUCTION vernacular 19. ARCHITECT OR ENGINEER frame 8. DESCRIPTION OF LOCATION 32. ROOF TYPE AND MATERIAL hip/asphalt Bldg. faces south; entrance 20. CONTRACTOR OR BUILDER on north 33. NO. OF BAYS SIDE FRONT 21. ORIGINAL USE, IF APPARENT PRESENT LOCAL commercial 34. WALL TREATMENT 22. PRESENT USE wood Elks Lodge Bldg. 35. PLAN SHAPE rect 23. OWNERSHIP PUBLIC (36. CHANGES (EXPLAIN IN ADDITION (X)) PRIVATE(X) ALTERED (NO. 42) 24. OWNER'S NAME AND ADDRESS MOVED (NAME(S) IF KNOWN 37. CONDITION 9. COORDINATES UTM EXTERIOR good LAT LONG 25. OPEN TO PUBLIC? 36. PRESERVATION UNDERWAY ? YES (NO(X) SITE () STRUCTURE (NO (v 10 BUILDING (X) OBJECT (26. LOCAL CONTACT PERSON OR ORGANIZATION 39. ENDANGERED? YES (BY WHAT ? YES () 12. IS IT YES (X) NO (X) II. ON NATIONAL REGISTER ? NO (X) 27. OTHER SURVEYS IN WHICH INCLUDED 14. DISTRICT YES() POTENTIAL? NO(X) 40. VISIBLE FROM PUBLIC ROAD? YES (X) 13. PART OF ESTAB. YES (HIST. DISTRICT ? NO (X NO (15. NAME OF ESTABLISHED DISTRICT 41. DISTANCE FROM AND FRONTAGE ON ROAD 10' 42. FURTHER DESCRIPTION OF IMPORTANT FEATURES **PHOTO** Roof has flaring Japanesque eves. Lodge may have been MUST added to dance pavilion; if so it was an early addition (See historic picture on sheet #3). BE PROVIDED 43, HISTORY AND SIGNIFICANCE Merriams built "The Inn" adjacent to the pavilion and Capt. Bill Roberts was proprietor of this first cafe for the town and dance pavilion in west; location later for main bar and commissary for dance pavilion. 44. DESCRIPTION OF ENVIRONMENT AND OUTBUILDINGS dance pavilion adjacent to west; Back Porch Pub is an addition to Elks Lodge structure. 46. PREPARED BY 45. SOURCES OF INFORMATION LM-P on site inspection 47. ORGANIZATION RETURN THIS FORM WHEN COMPLETED TO: OFFICE OF HISTORIC PRESERVATION Kalen & Morrow P.O. BOX 176 48. DATE 49. REVISION DATE(S)

	Sketch map of location	Site No.	
			1
Section	Township	Rance	

Indicate the chief topographical features, such as streams and elevations. Also indicate houses and roads. Indicate the site location by enclosing the site area with dotted line. Note scale of map and portion of section included in sketch map. Include drawings, photographs, etc. on additional pages.

	 1	N		_
Indicate part of section included in sketch map.	•			
			,	
W			•	E
-		- -		

Notes:





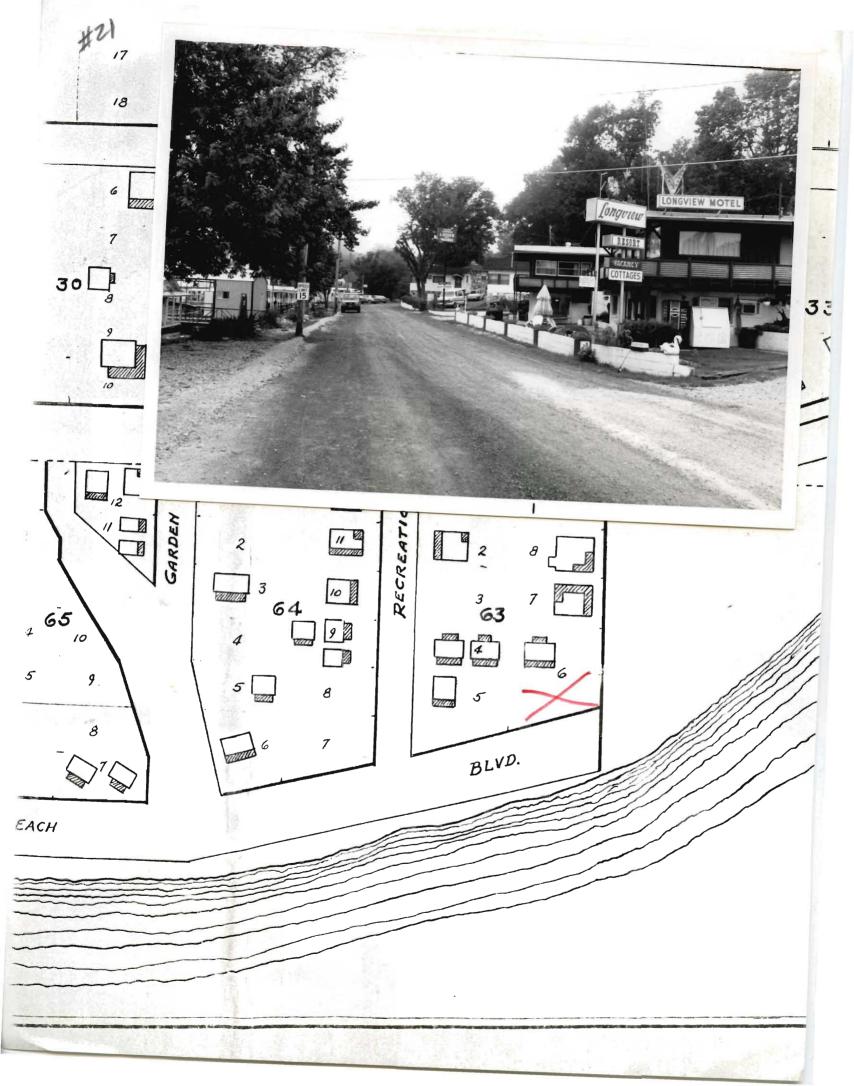
MISSOURI OFFICE OF HISTORIC PRESERVATION ARCHITECTURAL/HISTORIC INVENTORY TA-AS-011-129 SURVEY FORM 4. PRESENT LOCAL NAME(S) OR DESIGNATION(S) I. NO. ₹ 21 Longview Motel 2. COUNTY 5. OTHER NAME(S) Tanev LOCATION OF COS NEGATIVES 28. NO. OF STORIES 6. SPECIFIC LEGAL LOCATION 16. THEMATIC CATEGORY SECTION TOWNSHIP__ _____ RANGE_ COUNTY 29. BASEMENT? YES (ourism/resort IF CITY OR TOWN, STREET ADDRESS NO(X) IT. DATE(S) OR PERIOD c1960's Beach Blvd. 30. FOUNDATION MATERIAL concrete 7. CITY OR TOWN IF RURAL, VICINITY IS. STYLE OR DESIGN Rockaway Beach vernacular 31. WALL CONSTRUCTION frame 19. ARCHITECT OR ENGINEER 8. DESCRIPTION OF LOCATION 32. ROOF TYPE AND MATERIAL lakefront gable/asphalt 20. CONTRACTOR OR BUILDER 33. NO. OF BAYS SIDE FRONT 21. ORIGINAL USE, IF APPARENT PRESENT resort 34. WALL TREATMENT panel 22. PRESENT USE resort 35. PLAN SHAPE irreg 23. OWNERSHIP PUBLIC() CHANGES ADDITION ((EXPLAIN IN PRIVATE(X) ALTERED (NO. 42) MOVED (NAME (S) 24. OWNER'S NAME AND ADDRESS IF KNOWN 37. CONDITION INTERIOR 9. COORDINATES UTM EXTERIOR_good LAT S LONG 38. PRESERVATION UNDERWAY ? 25. OPEN TO PUBLIC? YES(X) YES (DESIGNATION(S) NO (SITE () NO (Y) 10. STRUCTURE (BUILDING (Y) OBJECT (26. LOCAL CONTACT PERSON OR ORGANIZATION YES() 39. ENDANGERED? BY WHAT ? II. ON NATIONAL REGISTER ? YES () IS IT YES(:) 12. NO (X) NO (X) NO(X)27. OTHER SURVEYS IN WHICH INCLUDED 14. DISTRICT YES() POTENTIAL? NO(X) 40. VISIBLE FROM PUBLIC ROAD? YES (X) YES () 13. PART OF ESTAB. HIST. DISTRICT ? NO (X) NO (15. NAME OF ESTABLISHED DISTRICT 41. DISTANCE FROM AND FRONTAGE ON ROAD 30**'** 42. FURTHER DESCRIPTION OF IMPORTANT FEATURES **PHOTO** one of newer resortsusing decks and balcony as a feature. MUST BE PROVIDED 43. HISTORY AND SIGNIFICANCE one of the complexes whose history in recreation has been with a cold water lake; customer are largely fisherman. 44. DESCRIPTION OF ENVIRONMENT AND OUTBUILDINGS docks directly across lane 46. PREPARED BY 45. SOURCES OF INFORMATION on site inspection 47. ORGANIZATION Kalen & Morrow RETURN THIS FORM WHEN COMPLETED TO: OFFICE OF HISTORIC PRESERVATION 48. DATE 49. REVISION DATE(S) P.O. BOX 176 1-10-90

	Sketch map of location	Site No.	
Section	Township	Range	•
	features, such as streams and elevations. Also indi-		

enclosing the site area with do on additional pages.

	 	N		_
Indicate part of section included in sketch map.	_		·	
			·	
W				E
-				

Notes:







4. PRESENT LOCAL NAME(S) OR DESIGNATION(S) The Light House / George's General Store					
Taney	5. OTHER NAME(S)	:			
LOCATION OF COS	Jacob Mueller's Store and Post Offic	e			
SPECIFIC LEGAL LOCATION	16. THEMATIC CATEGORY tourism/resort	28. NO. OF STORIES 1.5			
TOWNSHIP RANGE SECTION SECTION STREET ADDRESS	17. DATE(\$) OR PERIOD	29. BASEMENT? YES (X) NO ()			
109 Beach Blvd.	1919	30. FOUNDATION MATERIAL			
CITY OR TOWN IF RURAL, VICINITY Rockaway Beach	is. STYLE OR DESIGN vernacular	concrete 31. WALL CONSTRUCTION			
DESCRIPTION OF LOCATION	19. ARCHITECT OR ENGINEER	31. WALL CONSTRUCTION frame			
	20. CONTRACTOR OR BUILDER	32. ROOF TYPE AND MATERIAL			
Bldg. faces south	Mueller	gable/asphalt 33. NO. OF DAYS			
	21. ORIGINAL USE, IF APPARENT store and post office	FRONT SIDE 34. WALL TREATMENT			
	22. PRESENT USE	wood			
	restaurant / lounge	35. PLAN SHAPE irreg			
	23. OWNERSHIP PUBLIC () PRIVATE(X	36. CHANGES ADDITION() (EXPLAIN IN NO. 42) ALTERED(X)			
	24. OWNER'S NAME AND ADDRESS	MOVED()			
COORDINATES UTM	IF KNOWN	37. CONDITION *			
LAT		exterior good			
LONG	25. OPEN TO PUBLIC? YES()	1415 6 541444 6			
site () structured by the structure (X) structured by (X)	ECT () 26. LOCAL CONTACT PERSON OR ORGANIZATION				
ON NATIONAL YES () 12. IS IT REGISTER?	YES(X) NO() 27 OTHER SURVEYS IN WHICH INCLUDED	BY WHAT? NO(X)			
PART OF ESTAB. YES () 14. DISTRICT	YES (X)	40. VISIBLE FROM YES (X)			
HIST. DISTRICT ? NO (XX) POTENTIAL	NO()	PUBLIC ROAD ? NO ()			
NAME OF ESTABLISHED DISTRICT		41. DISTANCE FROM AND FRONTAGE 10N ROAD			
		10 10'			
2. FURTHER DESCRIPTION OF IMPORTANT	e across front surrounded by rustic,	РНОТО			
	anda roof was supported by rustic cedar	MUST			
posts. Veranda probably re	sted on piers; a decorativ e adirondack	\perp			
stick-style lattice work con	ncealed piers. By the 1950's veranda ha concealing piers was gone. Subsequently,	PROVIDED			
	end underpinned and area enclosed.	PROVIDED			
S HISTORY AND SIGNIFICANCE					
42. confront, supported by triangu	ont. First floor j a tted over basement o	on southwest end of			
1. one, supported by or foligu					
	ey from K.C. at Merriam's invitation. E	Eldg. housed a store			
and town's first post offic	e, designated in 1919.				

45. SOURCES OF INFORMATION

on site inspection

RETURN THIS FORM WHEN COMPLETED TO: OFFICE OF HISTORIC PRESERVATION
P.O. BOX 176

46. PREPARED BY
LM-P & LM

47. ORGANIZATION
Kalen & Morrow
48. DATE | 49. REVISION DATE(S)

SECTIO

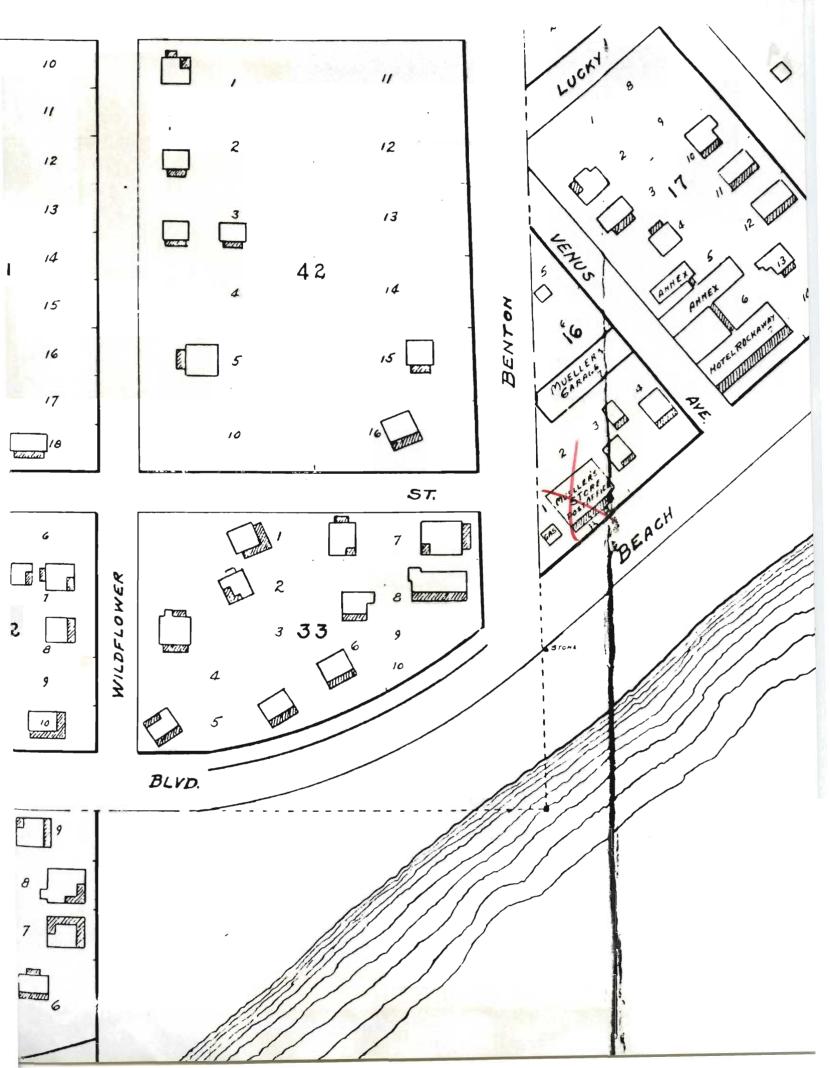
Sketch	man	of I	ocation
OW ALC:	111	U1 1	COLUCIA

Site No.

_	N	
cate part of on included in ch map.	_	·
W		


Notes:

S










A 50's beach scene at busy Rockaway Beach.



ROCKAWAY'S POST OFFICE in January, 1919, was designated "Taneycomo, Mo." Fearing it might be duplicated or otherwise

cause confusion, Jacob Mueller, first postmaster, changed the name from Taneycomo to Rockaway Beach. The first post office was

located in the Mueller store (above) on Beach Street where the Light House building now stands.



They Danced All the Way to Branson

In an article titled "The Origin and Growth of Rockaway Beach," by Stephen Burton, which appeared in the Spring, 1963, Anniversary issue of the White River Valley Historical Quarterly, we learn a few things about Rockaway Beach and "Captain" Bill Roberts (left).

When Captain Bill established the ever popular Sportsmen's Hotel and Restaurant (below), he gave Rockaway the first cafe on the Beach. "Captain Bill," Mr. Burton explained, even before establishing his own business, was manager of the dance pavilion "and with a good band established the first all-summer public dance in the entire area.

... We all had fun exchanging dance bands and people two nights each week with Branson. Rockaway's band and dancers would board a dance boat operated by the Sammy Lane Dock, dance all the way to Branson, get off and enjoy an evening at the pavilion, and then dance home to Rockaway on the boat. The next night it was vice versa."

In the course of his article on Rockaway Beach, Mr. Burton proudly noted that: "The popularity and the business of a new thriving resort called for the building of a school. The Merriam Company donated the land, and after a special vote, the rural district school was moved to Rockaway Beach..."



MISSOURI OFFICE OF HISTORIC PRESERVATION ARCHITECTURAL/HISTORIC INVENTORY SURVEY FORM TA-AS-011-131 4. PRESENT LOCAL NAME(S) OR DESIGNATION(S) Venice on the Lake 중 2. COUNTY Tanev 5. OTHER NAME(S) 3. LOCATION OF Capt. Bill's Hotel NEGATIVES COS 6. SPECIFIC LEGAL LOCATION 16. THEMATIC CATEGORY 28. NO. OF STORIES TOWNSHIP_ RANGE SECTION YES (29. BASEMENT ? COUNTY tourism/resort IF CITY OR TOWN, STREET ADDRESS NO (X) IT. DATE(S) OR PERIOD 30. FOUNDATION MATERIAL Beach Blvd. 1925 concrete? 7. CITY OR TOWN IF RURAL, VICINITY IS. STYLE OR DESIGN 31. WALL CONSTRUCTION Rockaway Beach vernacular frame 19. ARCHITECT OR ENGINEER 8. DESCRIPTION OF LOCATION 32. ROOF TYPE AND MATERIAL Bldg. faces south; primary hip /asphalt 20. CONTRACTOR OR BUILDER historic entrance on west 33, NO. OF BAYS SIDE FRONT 21. ORIGINAL USE, IF APPARENT PRESENT LOCAL NAME(S) 34. WALL TREATMENT hotel 22. PRESENT USE nativo 35. PLAN SHAPE rect multiple commercial 36. CHANGES 23. OWNERSHIP PUBLIC (ADDITION (PRIVATE (ALTERED (NO. 42) 24. OWNER'S NAME AND ADDRESS MOVED (IF KNOWN 37. CONDITION INTERIOR_ COORDINATES UTM EXTERIOR_good LAT ဓ္က LONG 25. OPEN TO PUBLIC? YES() 36. PRESERVATION UNDERWAY ? YES (DESIGNATION(S) NO(X) NO (X) SITE () STRUCTURE (10. BUILDING (X) OBJECT (26. LOCAL CONTACT PERSON OR ORGANIZATION 39. ENDANGERED? YES (BY WHAT ? YES () 12. IS IT ELIGIBLE? ON NATIONAL YES (X) NO (X REGISTER ? NO (X) 27. OTHER SURVEYS IN WHICH INCLUDED 14. DISTRICT YES (POTENTIAL? NO (YES(X 40. VISIBLE FROM PUBLIC ROAD? YES (X) 13. PART OF ESTAB. HIST, DISTRICT? YES () NO (NO (15. NAME OF ESTABLISHED DISTRICT DISTANCE FROM AND FRONTAGE ON ROAD 42. FURTHER DESCRIPTION OF IMPORTANT FEATURES OTHER **PHOTO** a long, low commercial bldg. that housed numerous MUST businesses over time; the native rock is a veneer added sometime past 1925. BE PROVIDED 43. HISTORY AND SIGNIFICANCE Hotel constructed in 1925, the town's third and final hotel- subsequent resorts were motor courts. Hotel contained B&R Dining room. Capt. Bill was local chairman in Ozarks Playground Association in mid-1920's. 44. DESCRIPTION OF ENVIRONMENT AND OUTBUILDINGS on prominent corner lot in oldest part of town; rear multiple door bldg. (see pic) may be pre-1926. 46, PREPARED BY 45. SOURCES OF INFORMATION LM-P & LM on site inspection 47. ORGANIZATION Kalen & Morrow RETURN THIS FORM WHEN COMPLETED TO: OFFICE OF HISTORIC PRESERVATION 48. DATE 49. REVISION DATE(S) P.O. BOX 176

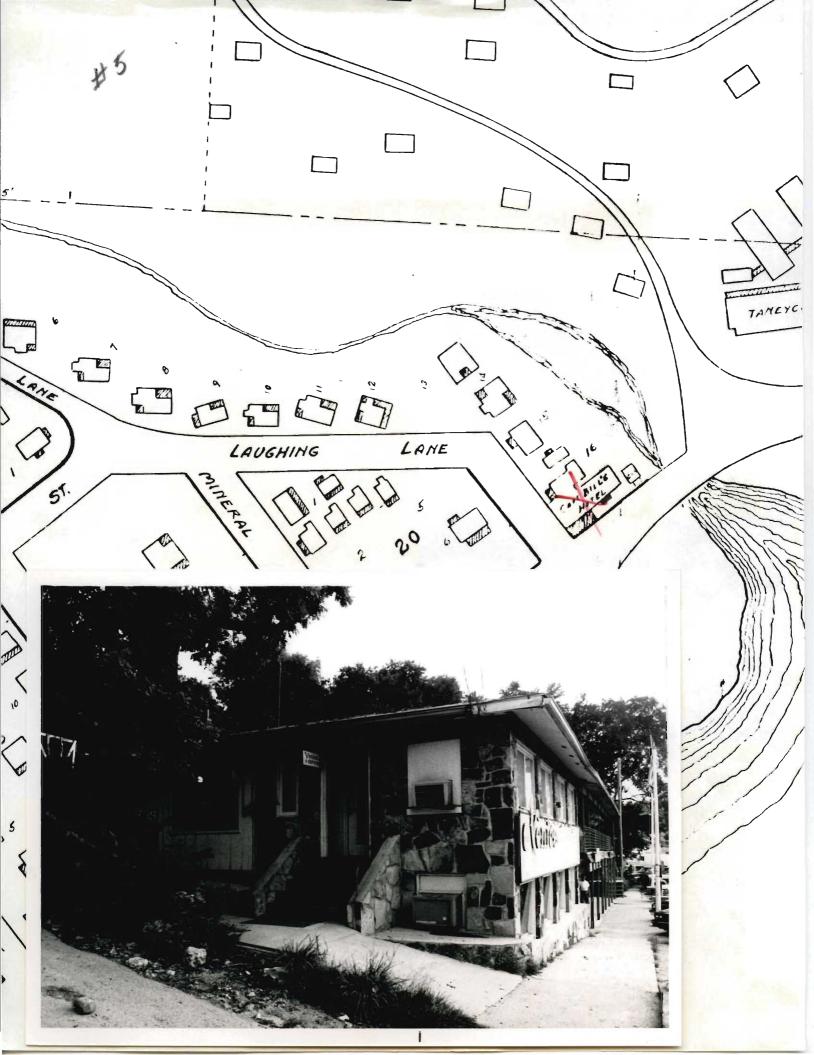
1-89

	Sketch map of location	Site No.	
		_	
Section	Township	Panne	

Indicate the chief topographical features, such as streams and elevations. Also indicate houses and roads. Indicate the site location by enclosing the site area with dotted line. Note scale of map and portion of section included in sketch map. Include drawings, photographs, etc. on additional pages.

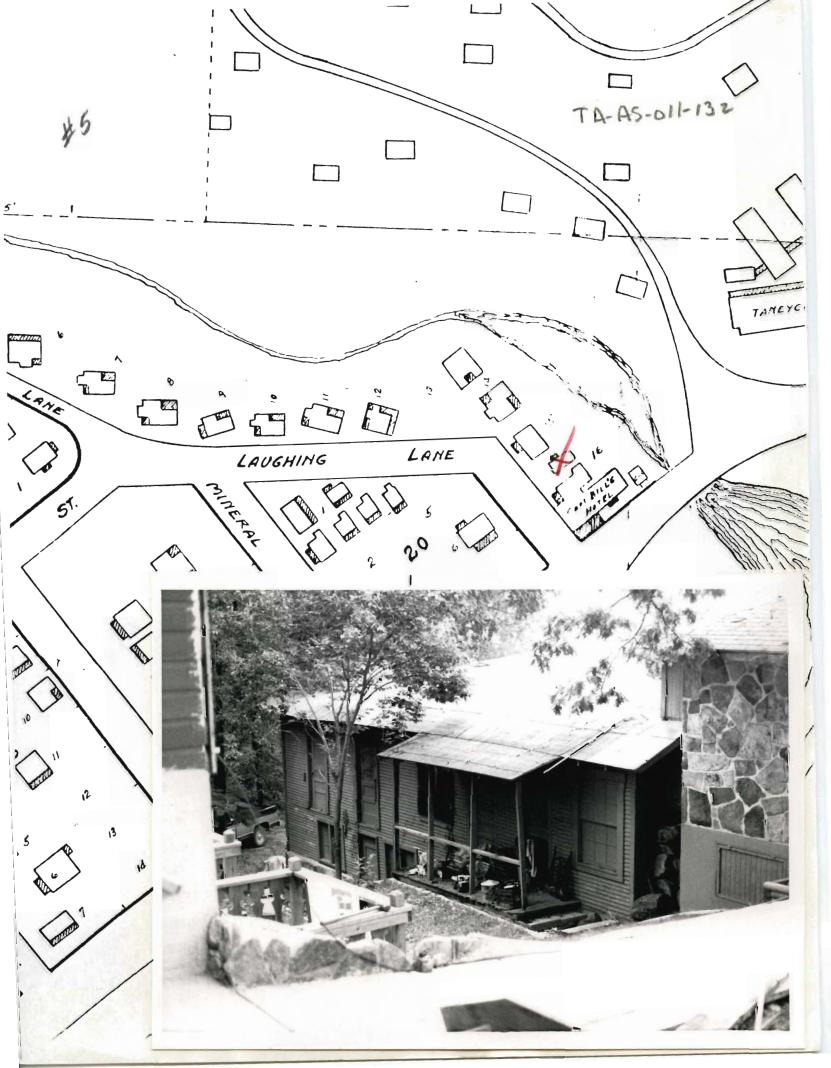
	 1	· _	
Indicate part of section included in sketch map.	•		
w .			E
		5	

Notes:















FISHERMAN'S REST

AT YOUR SERVICE

Cap'n Bill's Hotel

Rockaway Beach

To whom it may concern:-

This hotel is situated on the center of Lake Taneycome, midway between Bull Creek and the Sunken Forest

OPEN ALL THE YEAR AROUND—CATERING TO SPRING AND FALL FISHING AND HUNTING

The hotel is operated on the European plan during the months of June, July and August, thereafter, American.

The largest and most completely equipped cafe on the lake (Open at all hours).

Also largest dancing pavilion. 160x60 feet, with one of Missouri's most popular orchestra's playing this season.

Bierig & Roberts, Props.

1926

CAPTAIN BILL'S RESORT, Taney Co., Mo.—P. O., Taneycomo. On Lake Taneycomo at Rockaway Beach. Hotel accommodations at Captain Bill's Fishing Lodge, 14 rooms, rates (European in June, July and August) \$2.00; (American remainder of year) \$3.00 each for 2 in room, \$4.00 for one. Caters to fishermen and hunters all year round. Will furnish instructions for casting and fly-fishing. Guides, boats, minnows available and sall seasons. Captain Bill's salt-water experiences give a background to an engaging personality which adds seet to the pleasure of the fisherman who wants to leave dull care behind with his business and enjoy a few days where the outdoor environment is brought in-a-doors. If the urge has hit you, better write or wire Captain Bill (Roberts) for reservations. He has a sympathetic understanding and virtuous patience for those afflicted with fishing fever.

1931



SHOP CAPI BILLS HOTEL BOCKAWAY BEACH, LAKE TANEYCOMO MO

OPEN ALL YEAR

Greatly Enlarged and Better Prepared than ever to serve you during your stay at this popular resort.

BEAUTIFUL COFFEE SHOP

Finest Foods at Popular Prices Special Chicken and Steak Dinners

WE CATER TO FISHERMEN AND HUNTERS

I mingle with my guests, join in their activities . . making you glad you came, sorry to leave.



Largest dance pa-vision in the Ozarks . Best Collegiate Orchestras. Be with us this year . share our fun.



WRITE W. R. ROBERTS

Host

Rockaway Beach, Mo.

Located in the heart of the Missouri Ozarks, and containing the most beautiful subterranean scenery of any cave in the Central United States.

We maintain day and night service and furnish trained guides, which adds to the pleasure and safety of a tour through this unusual marvel of Nature's own making.

You have not seen the Missouri Ozarks until you have visited Fairy Cave.

Trip \$1.00

FOR INFORMATION ADDRESS

WALDO POWELL Reed's Spring, Missouri Capt. Bill's Hotel, Rockaway Beach The Romantic

Shepherdof the HILLS Country

Among the many things to see and do, once you are settled for a glorious vacation, is the trip through the romantic Shepherd of the Hills region, easily ac-cessible from any of our resorts and an enjoyable adventure for every member of the family

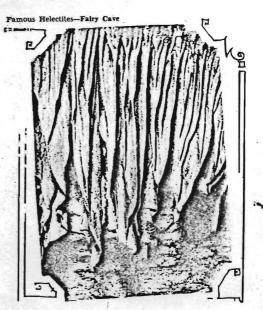
It was to this region that Harold Bell Wright came a number of years ago, broken in health but strong in spirit and faith. Here in a land where then were only trails, when strangers seldom passed that way, he lived for months among the simple folks of the hills, finally emerging from his seclusion, strong again in body and mind, and giving to us the lovable characters destined to endear themselves to millions who have read his novel, "The Shepherd of the Hills."

One walks along the "trail nobody knows how old," visits Sammy's Lookout, Mutton Hollow, Dewey Bald, Old Matt's Cabin, Uncle Ike's Postoffice, the caves all pretty much the same as when the famous novelist gave to a world-wide circle of readers this simple love

Story of the hills.
You will want to tour the Shepherd of the Hills Country as one of the high lights of your vacation!

ATTRACTIONS

SWIMMING-Swimming appeals to every member of the family and the natural beaches on the shores of Lake Taneycomo and on the banks of the clear tributary streams lure the vacationist for a dip almost as soon as he arrives. For the experienced swimmer and diver there is plenty of depth for his aquatic exwater more to his liking. Even the tots are safe under the eyes of their guardians, for descent into the deep-er water at these free beaches is very gradual. Some of the individual resorts maintain private swimming pools for the use of their guests.



page 12

MISSOURI OFFICE OF HISTORIC PRESERVATION TA-AS-011-134 ARCHITECTURAL/HISTORIC INVENTORY SURVEY FORM 4. PRESENT LOCAL NAME(S) OR DESIGNATION(S) I. NO. 8 Schneikart**s** 2. COUNTY 5. OTHER NAME(S) Taney 3. LOCATION OF COS NEGATIVES 28. NO. OF STORIES SPECIFIC LEGAL LOCATION 16. THEMATIC CATEGORY rear TOWNSHIP_ SECTION . RANGE tourism/resort YES (X 29. BASEMENT? COUNTY IF CITY OR TOWN, STREET ADDRESS NO (IT. DATE(S) OR PERIOD 30. FOUNDATION MATERIAL 301 Beach Blvd. c. 1930+ concrete? 7. CITY OR TOWN IF RURAL, VICINITY IB. STYLE OR DESIGN 31. WALL CONSTRUCTION vernacular Rockaway Beach frame 19. ARCHITECT OR ENGINEER 8. DESCRIPTION OF LOCATION 32. ROOF TYPE AND MATERIAL 20. CONTRACTOR OR BUILDER gable/asphalt 33. NO. OF BAYS Bldg. faces south on corner lot; SIDE FRONT 21. ORIGINAL USE, IF APPARENT primary entrance on southeast. 34. WALL TREATMENT summer home wood 22. PRESENT USE 35. PLAN SHAPE irreg residence/apt. 23. OWNERSHIP PUBLIC() CHANGES ADDITION (X) (EXPLAIN IN PRIVATE(X) ALTERED (NO. 42) MOVED (24. OWNER'S NAME AND ADDRESS NAME (S) IF KNOWN 37. CONDITION INTERIOR 9. COORDINATES UTM Hazel Schneikart EXTERIOR. LAT Rockaway Reach LONG 25. OPEN TO PUBLIC P YES(36. PRESERVATION YES (UNDERWAY ? NO (X) NO(X) SITE () STRUCTURE (10. BUILDING (X) OBJECT (26. LOCAL CONTACT PERSON OR ORGANIZATION 39. ENDANGERED? YES (BY WHAT ? II. ON NATIONAL REGISTER ? YES () YES (X) 12. IS IT NO (X NO (X) NO (27. OTHER SURVEYS IN WHICH INCLUDED YES (X) 14. DISTRICT VISIBLE FROM PUBLIC ROAD ? YES (X) 13. PART OF ESTAB. YES () POTENTIAL? NO (HIST. DISTRICT ? NO (X) NO (15. NAME OF ESTABLISHED DISTRICT DISTANCE FROM AND FRONTAGE ON ROAD 10' 42. FURTHER DESCRIPTION OF IMPORTANT FEATURES **PHOTO** One car garage with deck above and carport (attached) added on to MUST south; second story added . Rock veneer on basement walls. BE PROVIDED 43. HISTORY AND SIGNIFICANCE representative example of local historic site that has had major remodeling & additions. 44. DESCRIPTION OF ENVIRONMENT AND OUTBUILDINGS House boundaried by rock retaining wall on north, second story entry off alley on north side.

45. SOURCES OF INFORMATION

on site inspection

RETURN THIS FORM WHEN COMPLETED TO: OFFICE OF HISTORIC PRESERVATION P.O. BOX 176

46. PREPARED BY

IM _P

47. ORGANIZATION

Kalen & Morrow

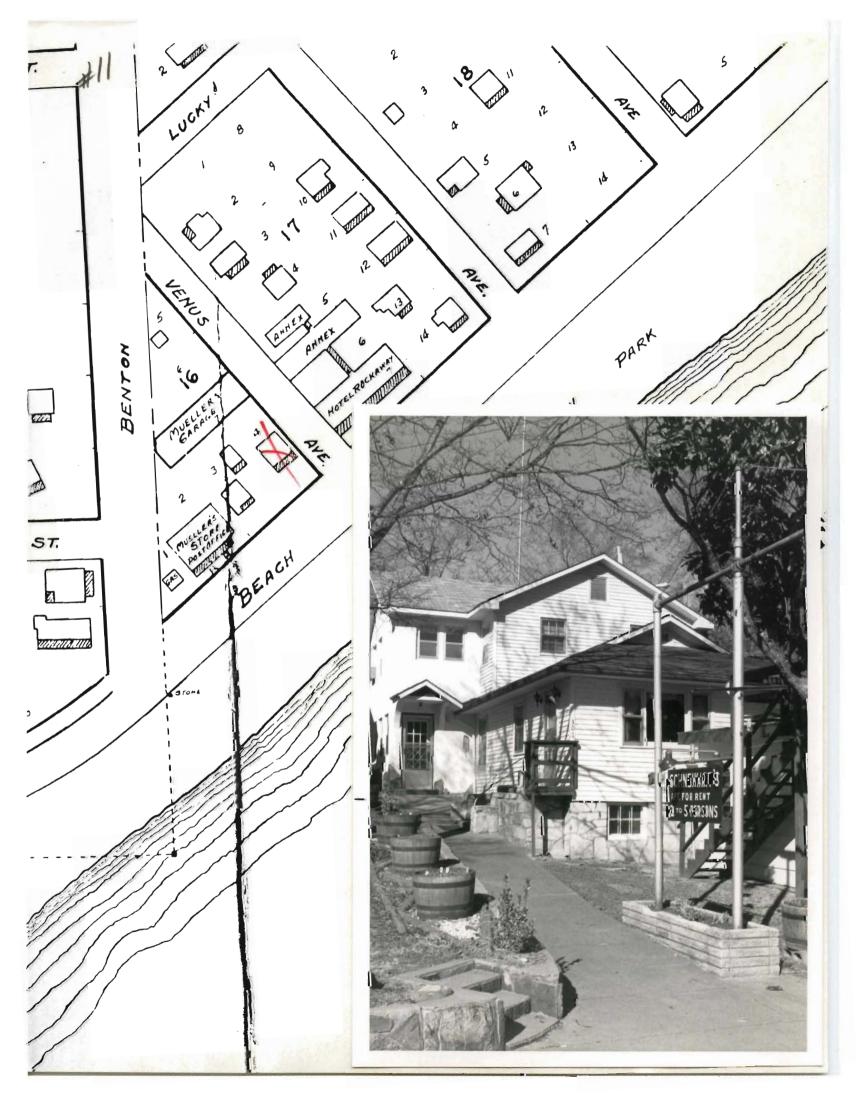
48. DATE 49. REVISION DATE(S)

11-89

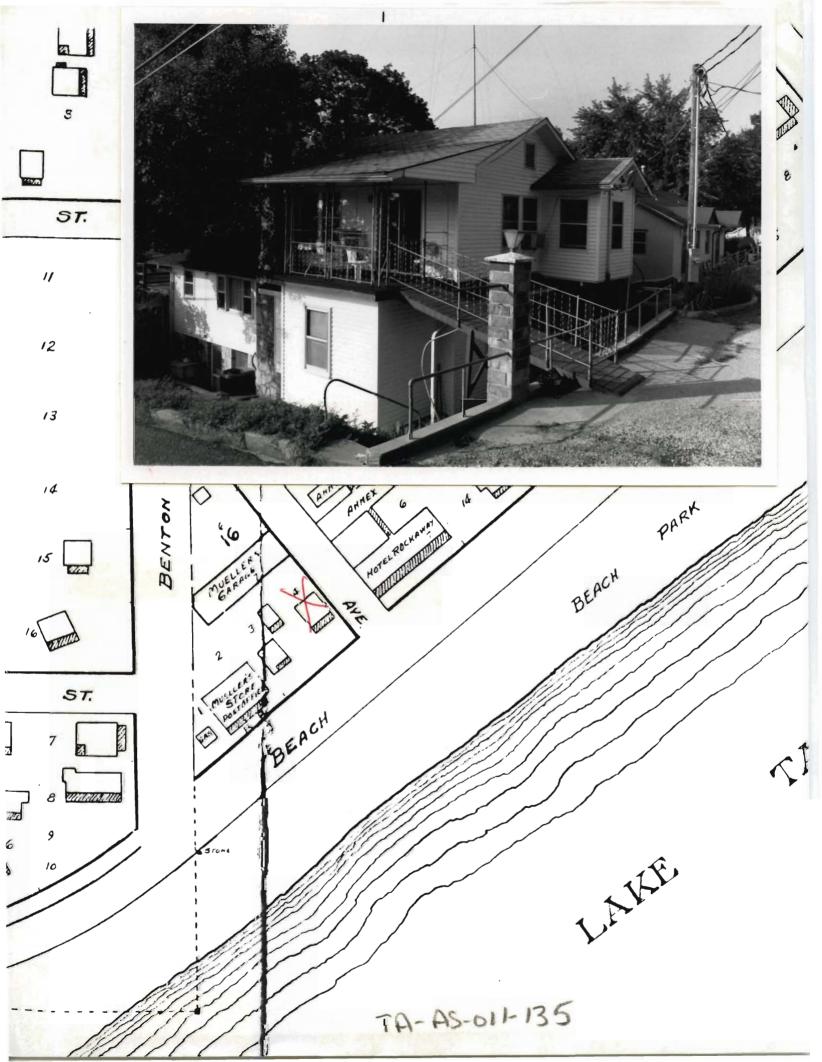
	Sketch map of location	Site No	
			•
Section	Township	Range	

Indicate the chief topographical features, such as streams and elevations. Also indicate houses and roads. Indicate the site location by enclosing the site area with dotted line. Note scale of map and portion of section included in sketch map. Include drawings, photographs, etc. on additional pages.

	_	1	N	 _
Indicate part of section included in sketch map.				
W				E
		i		
-				











. NO . 46	4. PRESENT LOCAL NAME(S) OR DESIGNATION(S)		- - 80
r. county Taney	5. OTHER NAME(S)		٠
. LOCATION OF			
NEGATIVES COS	cabin 16. THEMATIC CATEGORY	1	Ņ
TOWNSHIP RANGE SECTION	tourism/resort	28. NO. OF STORIES f 29. BASEMENT? YES ()	
IF CITY OR TOWN, STREET ADDRESS Benton Ave	IT. DATE(S) OR PERIOD	NO (X)	007
	c.1930's?	30. FOUNDATION MATERIAL	=
Rockaway Beach	18. STYLE OR DESIGN	concrete 31. WALL CONSTRUCTION	
DESCRIPTION OF LOCATION	vernacular 19. ARCHITECT OR ENGINEER	frame	
		32. ROOF TYPE AND MATERIAL	
Bldg. faces east	20. CONTRACTOR OR SUILDER	gable/asphalt 33. NO. OF BAYS	_
riag. reces cost	21. ORIGINAL USE, IF APPARENT	FRONT SIDE	•
	summer cabin	34. WALL TREATMENT	ĶES
	22. PRESENT USE	stucco	PRESENT
	vacant 23. OWNERSHIP PUBLIC (35. PLAN SHAPE rect 36. CHANGES ADDITION ()	5
	PRIVATE(V	APYON AIN IAI	-
	24. OWNER'S NAME AND ADDRESS	MOVED (X)	
	IF KNOWN	37. CONDITION INTERIOR	7776
COORDINATES UTM		EXTERIOR fair	
LONG	25. OPEN TO PUBLIC? YES() 38. PRESERVATION YES ()	S
). SITE () STRUCT			5
ON NATIONAL YES () 12. IS IT Y	ZET () 26. LOCAL CONTACT PERSON OR ORGANIZATION ZES (X) NO() 27. OTHER SURVEYS IN WHICH INCLUDED	39. ENDANGERED? YES() BY WHAT? neglect NO(X)	
PART OF FETAR VES /) IA DISTRICT)	(F\$ (Y)	40. VISIBLE FROM YES (X)	à
HIST. DISTRICT? NO () POTENTIAL?	NO()	PUBLIC ROAD ? NO ()	
		FRONTAGE ON ROAD	
2. FURTHER DESCRIPTION OF IMPORTANT	FEATURES		
bldg. may have been moved to	o site; foundation has nature rock	РНОТО	2
veneer or skirt rock; small	extension in back houses hot water	MUST	7
heater. Bldg. appears to be	e undergoing work.		3
		PROVIDED	NAME (S)
		I PROVIDED	۶
3. HISTORY AND SIGNIFICANCE			
	don fiching/gorant aching in i		
resort-type bldgs, to the we	der fishing/resort cabins in immediate est indicate that this may have been a	area; two larger older	
business between the two wor	rld wars.	· ·	
4. DESCRIPTION OF ENVIRONMENT AND			
All 3 structures face east.	Double wide mobile home moved in to e	east, fall 1989.	1
5. SOURCES OF INFORMATION		46. PREPARED BY	_
			-
on site inspection	ED TO: OFFICE OF HISTORIC PRESERVATION	46. PREPARED BY 47. ORGANIZATION K&M	

Section	Township	F	Range
Indicate the chief topographic nclosing the site area with dotted line additional pages.	cal features, such as streams and elevine. Note scale of map and portion of	section included in sketch ma	d roads. Indicate the site location by p. Include drawings, photographs, et
· 		N .	
ndicate part of ection included in ketch map.			
w			
		S	

Sketch map of location

Site No.

#4Le

2 51

.

AVE

52 2

3


57.

46

Archel's 4

47







BENTON







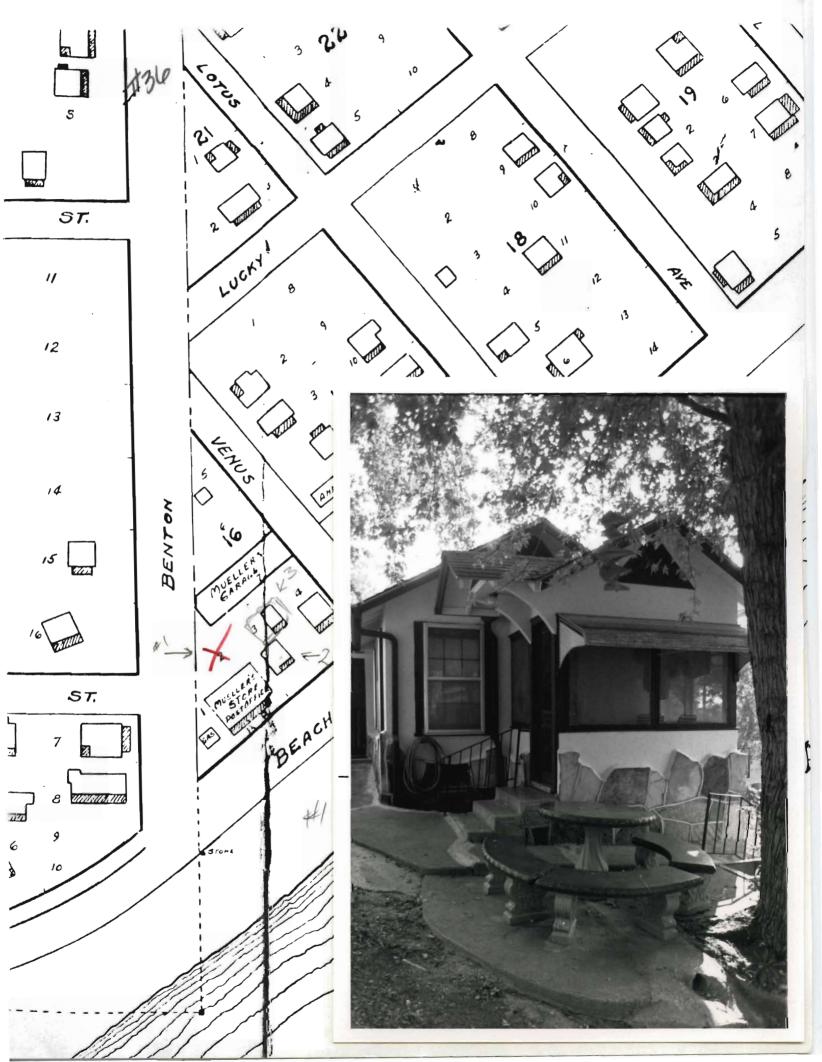
MISSOURI OFFICE OF HISTORIC PRESERVATION TA- AS-011-137 ARCHITECTURAL/HISTORIC INVENTORY SURVEY FORM I. NO 36 4. PRESENT LOCAL NAME(S) OR DESIGNATION(S) ₹ 2. COUNTY 5. OTHER NAME(S) Tanev 3. LOCATION OF NEGATIVES THEMATIC CATEGORY tourism/resort 6. SPECIFIC LEGAL LOCATION 28. NO. OF STORIES TOWNSHIP_ RANGE SECTION 29. BASEMENT? YES (COUNTY NO (X IF CITY OR TOWN, STREET ADDRESS IT. DATE(S) OR PERIOD Benton Ave. c.1940 30. FOUNDATION MATERIAL concrete IF RURAL, VICINITY 7. CITY OR TOWN IB. STYLE OR DESIGN Rockaway Beach vernacular 31. WALL CONSTRUCTION frame 19. ARCHITECT OR ENGINEER 8. DESCRIPTION OF LOCATION Bldg. faces west 32. ROOF TYPE AND MATERIAL gable/asphalt 20. CONTRACTOR OR BUILDER 33. NO. OF BAYS FRONT SIDE 21. ORIGINAL USE, IF APPARENT PRESENT LOCAL NAME(S) 34. WALL TREATMENT summer home 22. PRESENT USE stucco resort 35. PLAN SHAPE rect 23. OWNERSHIP 36. CHANGES ADDITION (PUBLIC() PRIVATE(X) ALTERED (NO. 42) 24. OWNER'S MOVED (NAME AND ADDRESS IF KNOWN 37. CONDITION INTERIOR COORDINATES UTM EXTERIOR good LONG 25. OPEN TO PUBLIC? YES(PRESERVATION UNDERWAY ? YES (NO (X NO (STRUCTURE (10. SITE () BUILDING (X) OBJECT (YES () 26. LOCAL CONTACT PERSON OR ORGANIZATION 39. ENDANGERED? BY WHAT ? ON NATIONAL REGISTER ? YES () YES (·X) 12. IS IT NO (X) MQ (v) NO (27. OTHER SURVEYS IN WHICH INCLUDED 14. DISTRICT YES (POTENTIAL? NO (40. VISIBLE FROM PUBLIC ROAD? YES (X) YES (13. PART OF ESTAB. HIST. DISTRICT? YES (NO (X NO (DISTANCE FROM AND 15. NAME OF ESTABLISHED DISTRICT FRONTAGE ON ROAD 42. FURTHER DESCRIPTION OF IMPORTANT FEATURES **PHOTO** OTHER Bldg. has flagstone rock skirting with beaded mortar; summer MUST porch on west. Bldg. is cabin duplex with one unit east and one on west. Eastern wall is against back wall of Mueller's garage. BE PROVIDED 43. HISTORY AND SIGNIFICANCE this newer building is between the older Mueller properties (see map). 44 DESCRIPTION OF ENVIRONMENT AND OUTBUILDINGS other units attached to Mueller's garage building. 46. PREPARED BY 45. SOURCES OF INFORMATION site inspection 47. ORGANIZATION Kalen & Morrow RETURN THIS FORM WHEN COMPLETED TO: OFFICE OF HISTORIC PRESERVATION 48. DATE 49. REVISION DATE(S) P.O. BOX 176

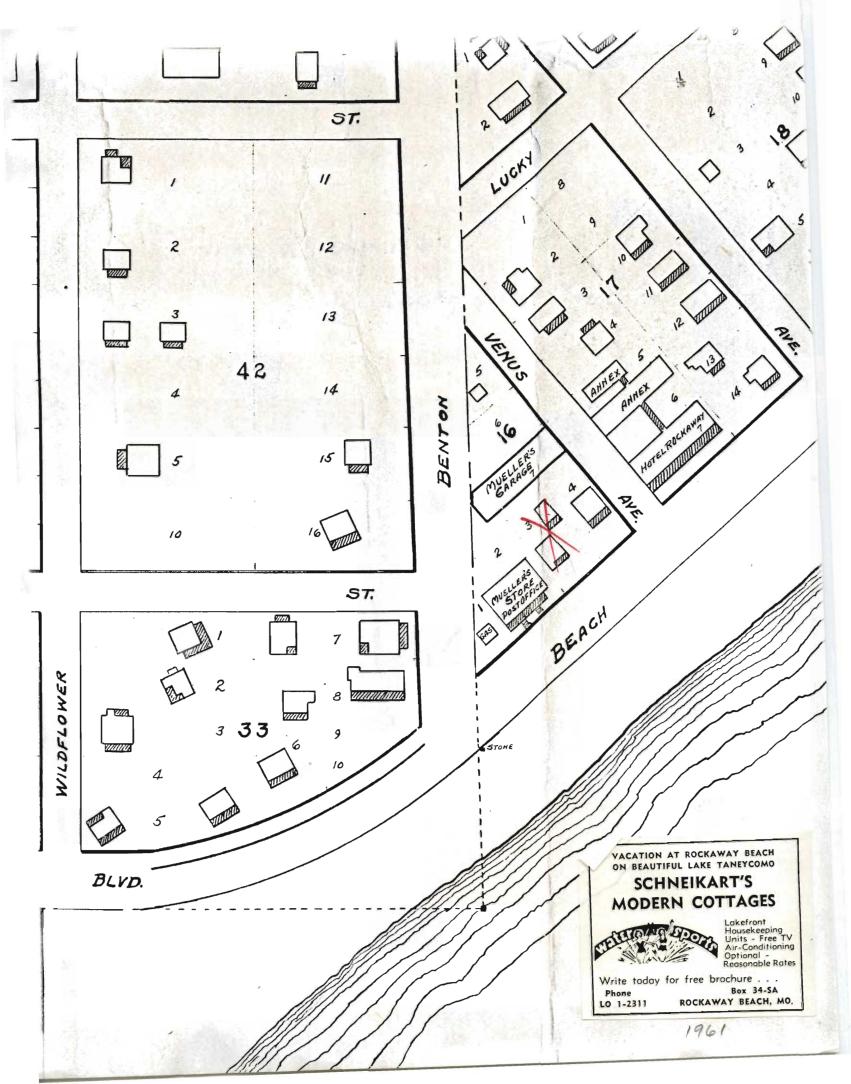
11-89

Indicate the chief to enclosing the site area with on additional pages.	pographical features, such as dotted line. Note scale of m	ap and portion of section i	so indicate houses and road ncluded in sketch map. Incl	s. Indicate the site location ude drawings, photographs,	by , etc.
Indicate part of section included in sketch map.		·			
w					E
**					
•					

S

Sketch map of location











MISSOURI OFFICE OF **HISTORIC** PRESERVATION TA-AS-011-139 ARCHITECTURAL/HISTORIC INVENTORY SURVEY FORM i. No. 32 4. PRESENT LOCAL NAME(S) OR DESIGNATION(S) Shady-Acre Court ₹ 2. COUNTY Taney 5. OTHER NAME(S) 3, LOCATION OF NEGATIVES 6. SPECIFIC LEGAL LOCATION 16. THEMATIC CATEGORY 28. NO. OF STORIES SECTION _ RANGE_ tourism/resort TOWNSHIP__ 29. BASEMENT? YES (IF CITY OR TOWN, STREET ADDRESS IT. DATE(S) OR PERIOD NO(X) 30. FOUNDATION MATERIAL c. 1940? Benton IF RURAL, VICINITY <u>pier/underpinned</u> 7. CITY OR TOWN IS. STYLE OR DESIGN 31. WALL CONSTRUCTION Rockaway Reach vernacular frame 19. ARCHITECT OR ENGINEER 8. DESCRIPTION OF LOCATION 32. ROOF TYPE AND MATERIAL gable/asphalt 20. CONTRACTOR OR BUILDER on large corner lot at Lake 33. NO. OF BAYS SIDE FRONT & Benton 21. ORIGINAL USE, IF APPARENT 34. WALL TREATMENT resort wood 22. PRESENT USE 35. PLAN SHAPE tourist court 36. CHANGES (EXPLAIN IN 23. OWNERSHIP PUBLIC() ADDITION (PRIVATE (X) ALTERED (NO. 42) 24. OWNER'S NAME AND ADDRESS MOVED (NAME(S) IF KNOWN 37. CONDITION INTERIOR. 9. COORDINATES UTM EXTERIOR good LAT LONG PRESERVATION UNDERWAY ? 25. OPEN TO PUBLIC? YES(YES (DESIGNATION(S) NO (X NO(X) SITE () 10. STRUCTURE (BUILDING (X) OBJECT () 26. LOCAL CONTACT PERSON OR ORGANIZATION 39. ENDANGERED? YES (BY WHAT ? YES () 12. IS IT ELIGIBLE? II. ON NATIONAL YES (X) NO (X REGISTER ? 27. OTHER SURVEYS IN WHICH INCLUDED 14. DISTRICT YES()
POTENTIAL? NO(X) YES (X) 40. VISIBLE FROM PUBLIC ROAD? 13. PART OF ESTAB YES () HIST. DISTRICT ? NO (v) NO (41. DISTANCE FROM AND FRONTAGE ON ROAD IS. NAME OF ESTABLISHED DISTRICT 42. FURTHER DESCRIPTION OF IMPORTANT FEATURES **PHOTO** plain bungaloid house surrounded by superior cottage-cabins for MUST integrity of plan and appearance. BE PROVIDED 43. HISTORY AND SIGNIFICANCE 44. DESCRIPTION OF ENVIRONMENT AND OUTBUILDINGS on south sloping lots with circle motor court drive between cottages. 46. PREPARED BY 45. SOURCES OF INFORMATION I.M-P 47. ORGANIZATION on site inspection Kalen & Morrow RETURN THIS FORM WHEN COMPLETED TO: OFFICE OF HISTORIC PRESERVATION 48. DATE 49. REVISION DATE(S) P.O. BOX 176 11-89

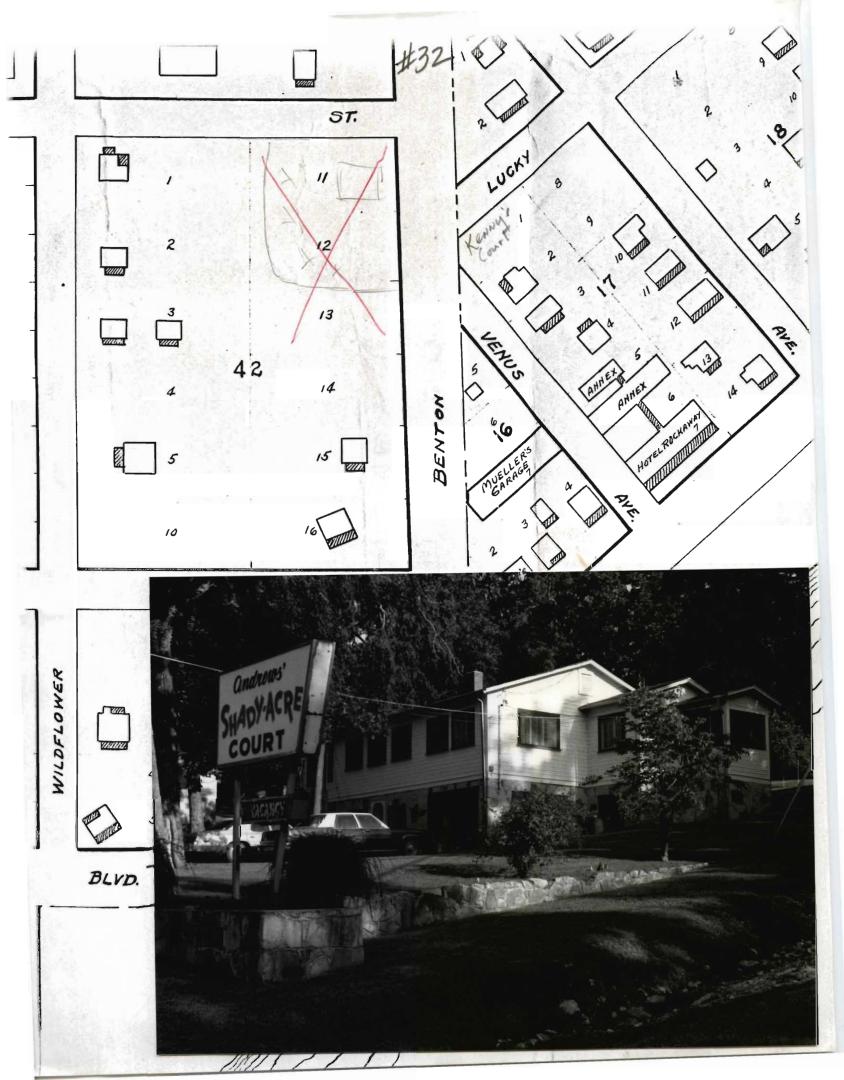
Sketch	mæ	of I	ocation

Site No.	

Section	Township	 Range	
	•	•	

Indicate the chief topographical features, such as streams and elevations. Also indicate houses and roads. Indicate the site location by enclosing the site area with dotted line. Note scale of map and portion of section included in sketch map. Include drawings, photographs, etc. on additional pages.

	 1	N .		
Indicate part of section included in sketch map.				
			·	
W			·•	F
-				













MISSOURI OFFICE OF HISTORIC PRESERVATION

i. NO. 6	4. PRESENT LOCAL NAME(S) OR DESIGNATION(S)	
2. COUNTY		
Taney	5. OTHER NAME(S)	
3. LOCATION OF COS	Brookside Bungalows	
6. SPECIFIC LEGAL LOCATION	IS. THEMATIC CATEGORY	28. NO. OF STORIES
TOWNSHIP RANGE SECTI IF CITY OR TOWN, STREET ADDRESS	COULTSIII/ LESOL C	29. BASEMENT? YES () NO (X)
Canyon Lane/Laughing Lane	17. DATE(S) OR PERIOD C1920	30. FOUNDATION MATERIAL
7. CITY OR TOWN IF RURAL . VICINITY		pier
Rockaway Beach	vernacular	31. WALL CONSTRUCTION
8. DESCRIPTION OF LOCATION	19. ARCHITECT OR ENGINEER	frame
	Frank Phillips & Sons	32. ROOF TYPE AND MATERIAL hip/asphalt
Bldgs. on north side of Ca	v ■ Warriam 7	33. NO. OF BAYS
Lane/Laughing Lane, above	21. ORIGINAL USE, IF APPARENT	FRONT SIDE
slough.	tourist cabins	34. WALL TREATMENT
	22. PRESENT USE	wood/stucco
	residences	35. PLAN SHAPE rect/square
	23. OWNERSHIP PUBLIC PRIVATE	(EYDLAIN IN
	24. OWNER'S NAME AND ADDRESS	NO. 42) ALTERED ()
	IF KNOWN	37. CONDITION
9. COORDINATES UTM		INTERIOR
LAT		EXTERMOR fair-poor
LONG	•	() 36. PRESERVATION YES () UNDERWAY?
IO. SITE () STI	RUCTURE() NO OBJECT() 26. LOCAL CONTACT PERSON OR ORGANIZA	(A)
II. ON NATIONAL YES () IZ. IS IT	YES(X)	TION 39. ENDANGERED? YES(A) BY WHAT? NO()
REGISTER ? NO (X) ELIGIBL	E? NO() 27. OTHER SURVEYS IN WHICH INCLUDED	
13. PART OF ESTAB. YES () 14. DISTRIC	YES(X)	40. VISIBLE FROM YES (X)
	TAL? NO()	PUBLIC ROAD ? NO ()
15. NAME OF ESTABLISHED DISTRICT		141. DISTANCE FROM AND Frontage on Road
	•	10' - 30'
42. FURTHER DESCRIPTION OF IMPORT	ANT FEATURES	
		РНОТО
	panesque eaves; most have substantial	MUST
remodeling but retain hist	coric profiles.	\perp
•	•	BE
		PROVIDED
-		
43. HISTORY AND SIGNIFICANCE	•	
	built by Merriam family, and sold after	
death in 1923; Harold Smit	th was long-time operator of the bungalo	ws (see attached ads).
		i
44. DESCRIPTION OF ENVIRONMENT A	ND OUTBUILDINGS	
cottogog built or	one of a small dustiness that flavor data	Loke Tenevicens
cottages built on west slo	ope of a small drainage that flows into	Lake laneycomo.
		AA BREDIEGO DY
45. SOURCES OF INFORMATION		46. PREPARED BY LM-P

	Sketch map of location	Site No.	-	
•			÷	
Section	Township	Range		_

Indicate the chief topographical features, such as streams and elevations. Also indicate houses and roads. Indicate the site location by enclosing the site area with dotted line. Note scale of map and portion of section included in sketch map. Include drawings, photographs, etc. on additional pages.

	 l	V	
Indicate part of section included in sketch map.	-		
W		-	 E

For information not found in this book, write to the Secretary of The Lake Taneycomo Chamber of Commerce, Branson, Mo.

Brookside Bungalows at Rockaway Beach

Modern housekeeping bungalows at reasonable rates. Running water, electric lights and hot plates. Modern toilet conveniences and shower bath in each cottage. Bathing, boating and other water sports. Dancing every night except Sunday.

HAROLD A. SMITH Taneycomo, Mo.

1926

BROOKSIDE BUNGALOWS ROCKAWAY BEACH


Your choice should be one of these 25 clean, modern housekeeping cottages in shady locations, within four city blocks of all the resort activities. Each cottage has private shower, toilet and sleeping porch. Innerspring mattresses and gas for cooking.


Dancing nightly. College Band. Tennis, Golf, Bathing, Boating, Fishing, Horses, etc., Cool Nights.

Free folder quoting Moderate Rates.




page 1

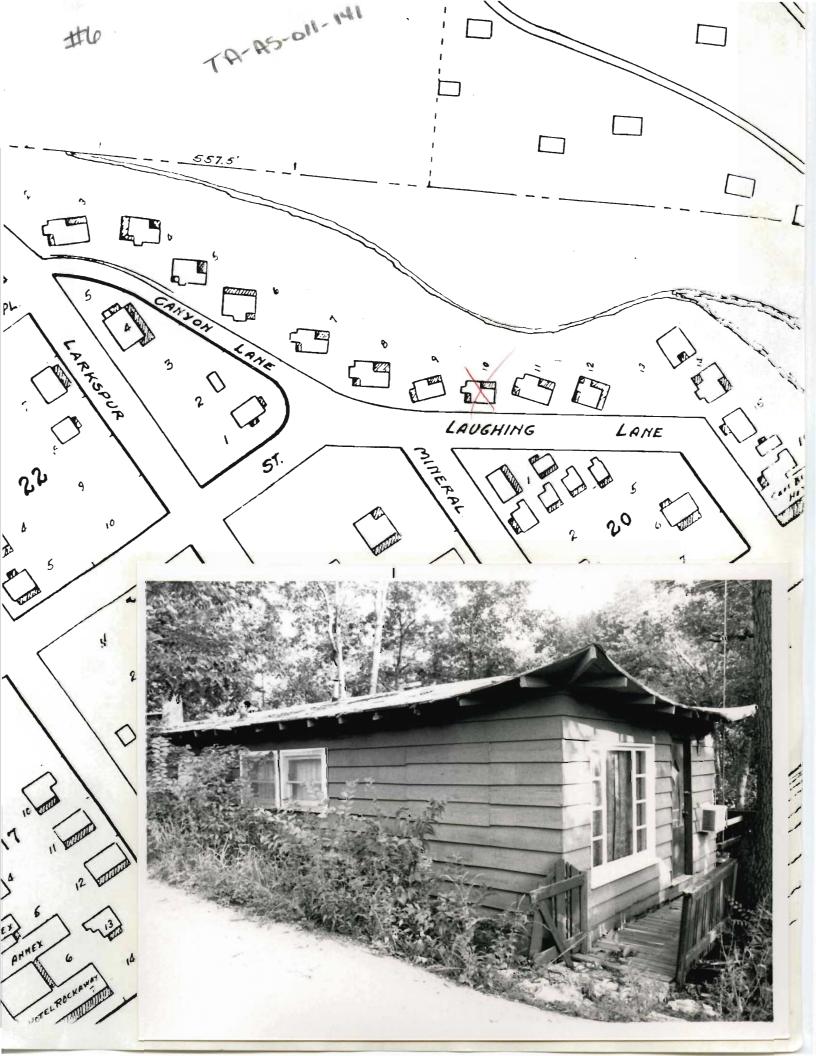














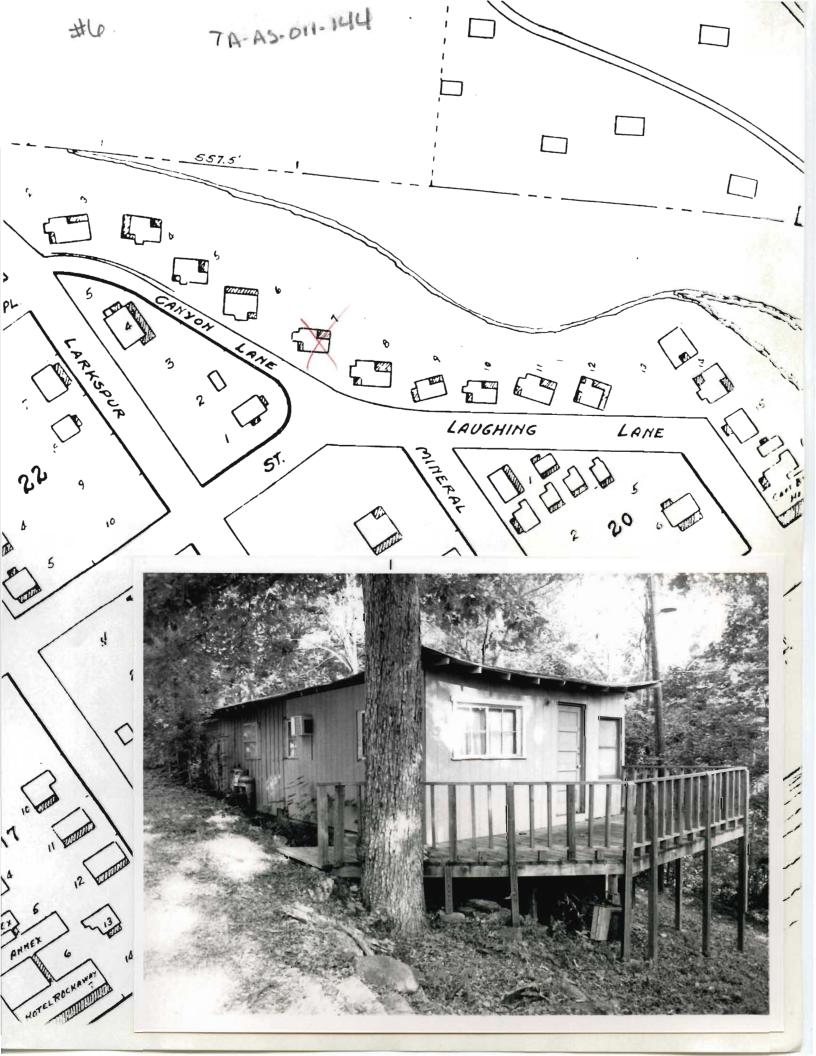









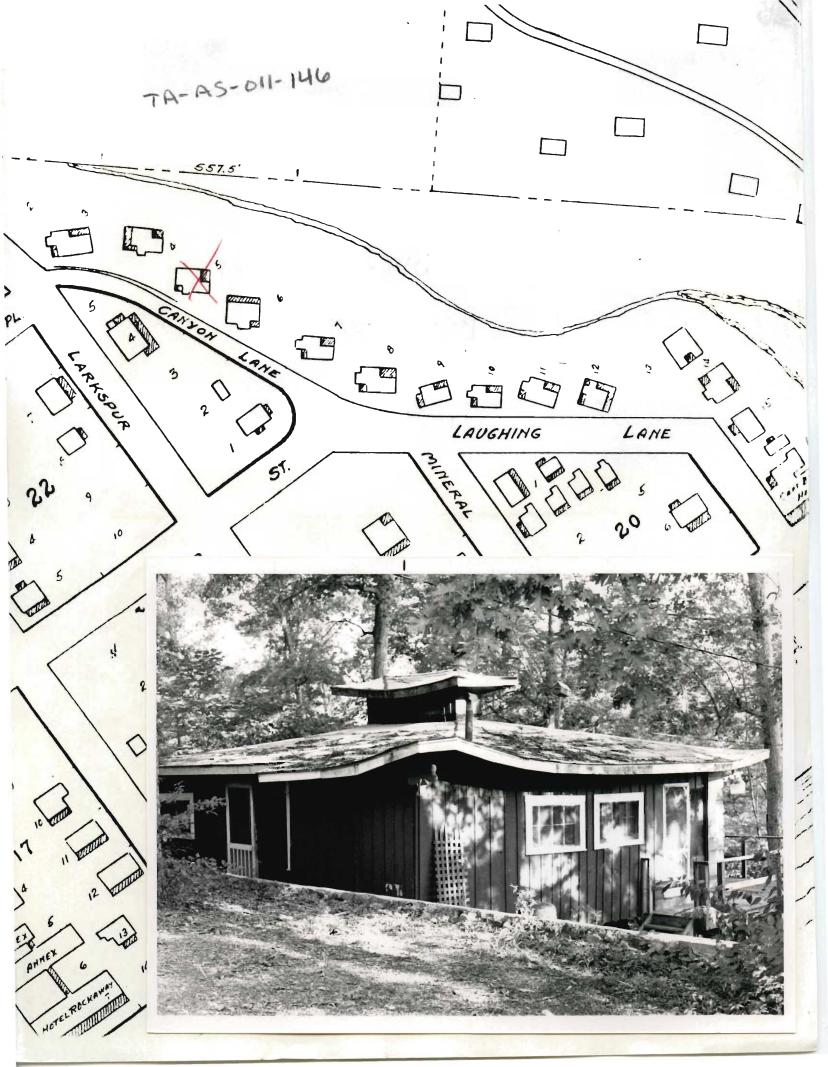












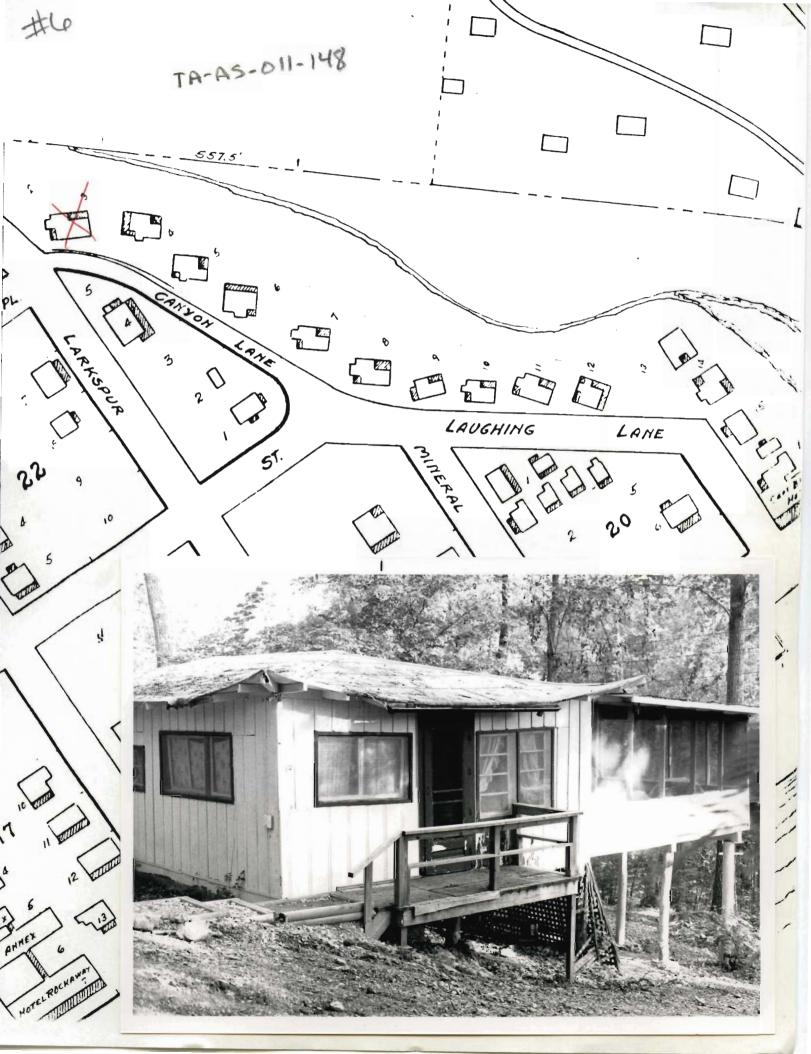







#10 TA-AS-011- 147 LAUGHING




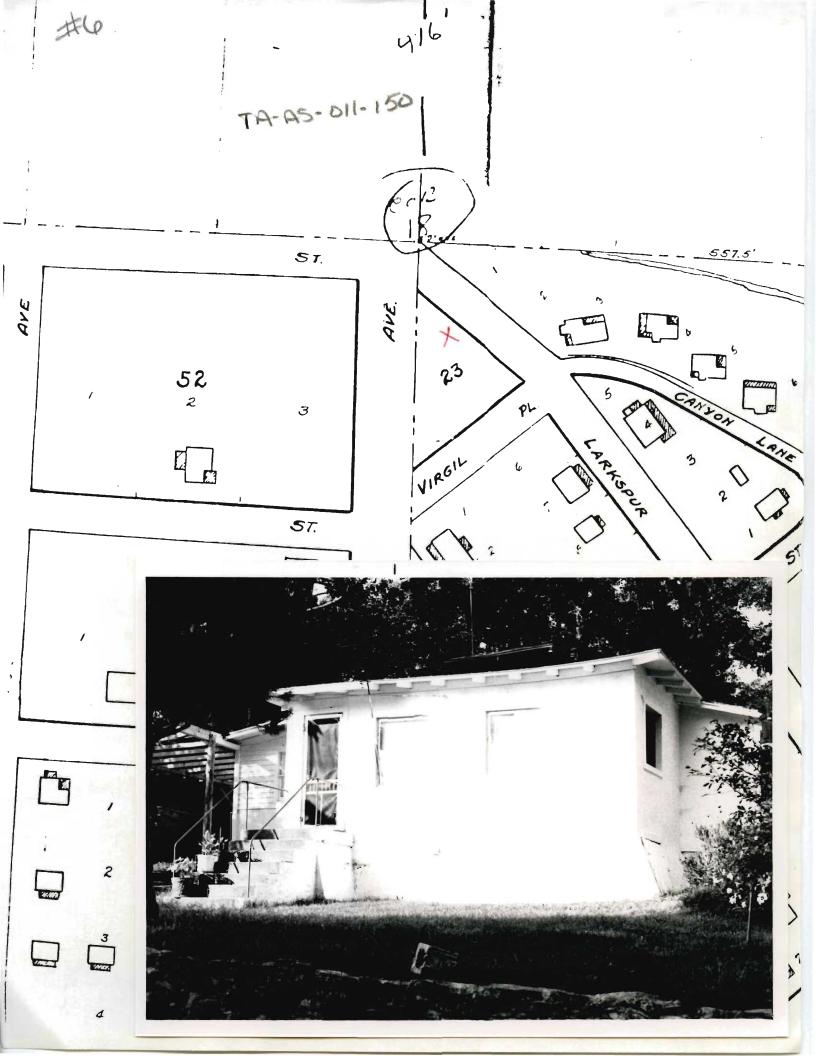














MISSOURI OFFICE OF HISTORIC PRESERVATION ARCHITECTURAL/HISTORIC INVENTORY TA-AS-011-151 SURVEY FORM 4. PRESENT LOCAL NAME(S) OR DESIGNATION(S) I. NO. 50 2. COUNTY 5. OTHER NAME(S) Taney 3. LOCATION OF NEGATIVES cabin-plus COS 16. THEMATIC CATEGORY 28. NO. OF STORIES 6. SPECIFIC LEGAL LOCATION TOWNSHIP_ _ RANGE_ SECTION 29. BASEMENT ? YES (COUNTY tourism/resort IF CITY OR TOWN, STREET ADDRESS IT. DATE(S) OR PERIOD NO(X) 30. FOUNDATION MATERIAL c.1930 113 Cave Ave cement block 7. CITY OR TOWN IF RURAL, VICINITY IS. STYLE OR DESIGN 31. WALL CONSTRUCTION vernacular Rockaway Reach frame 19. ARCHITECT OR ENGINEER 8. DESCRIPTION OF LOCATION 32. ROOF TYPE AND MATERIAL gable/asphalt east side of highway on south 20. CONTRACTOR OR BUILDER 33. NO. OF BAYS sloping lot FRONT SIDE 21. ORIGINAL USE, IF APPARENT PRESENT LOCAL NAME(S) 34. WALL TREATMENT clapboard summer cabin 22. PRESENT USE residence 35. PLAN SHAPE rect CHANGES (EXPLAIN IN 23. OWNERSHIP ADDITION (X) PUBLIC (36. PRIVATE (ALTERED (NO. 42) MOVED (24. OWNER'S NAME AND ADDRESS IF KNOWN 37. CONDITION INTERIOR 9. COORDINATES UTM good EXTERIOR_ LAT LONG YES(25. OPEN TO PUBLIC? 38. PRESERVATION YES (DESIGNATION(S) NO(X) NO (X) STRUCTURE (SITE () BUILDING (X) OBJECT (YES (26. LOCAL CONTACT PERSON OR ORGANIZATION 39. ENDANGERED? BY WHAT ? ON NATIONAL REGISTER ? NO (X) YES () IS IT YES (·) NO (X) NO (27. OTHER SURVEYS IN WHICH INCLUDED 14. DISTRICT YES (x) POTENTIAL? NO () VISIBLE FROM PUBLIC ROAD ? YES (X) 13. PART OF ESTAB. YES () HIST. DISTRICT ? NO (X) NO (15. NAME OF ESTABLISHED DISTRICT 41. DISTANCE FROM AND FRONTAGE ON ROAD 42. FURTHER DESCRIPTION OF IMPORTANT FEATURES **PHOTO** bungaloid core with circa 1950's flat roofed addition on west MUST joined to house by stud roofed, enclosed breezeway. BE PROVIDED SIGNIFICANCE 43. HISTORY AND 44. DESCRIPTION OF ENVIRONMENT AND OUTBUILDINGS 2 outbldgs. on east 46. PREPARED BY 45. SOURCES OF INFORMATION I.M-P 47. ORGANIZATION on site inspection RETURN THIS FORM WHEN COMPLETED TO: OFFICE OF HISTORIC PRESERVATION 48. DATE 49. REVISION DATE(S) P.O. BOX 176


11-89

	Sketch map of location	Site No	
Section	Township	Range	

Indicate the chief topographical features, such as streams and elevations. Also indicate houses and roads. Indicate the site location by enclosing the site area with dotted line. Note scale of map and portion of section included in sketch map. Include drawings, photographs, etc. on additional pages.

		·	
Indicate part of section included in sketch map.			
W			E

Notes:





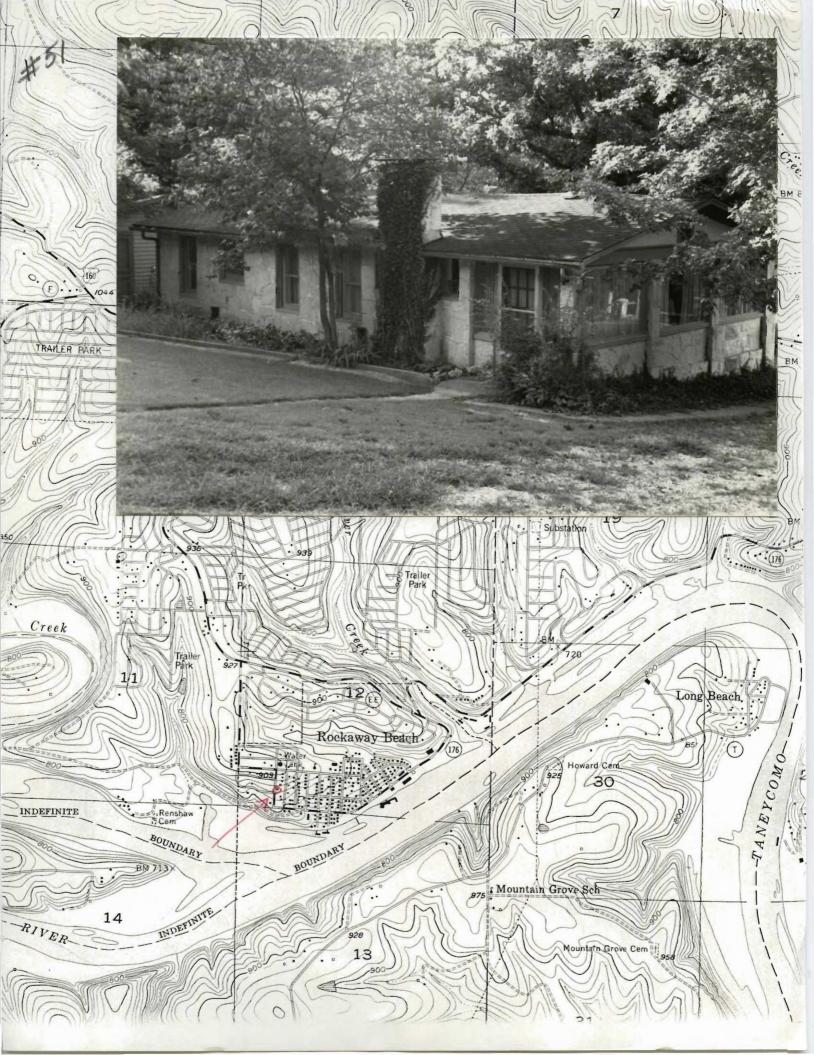
. COUNT Taney . LOCATION OF COS SPECIFIC LEGAL LOCATION TOWNSHIP RANGE SECTION IF CITY OR TOWN, STREET ADDRESS	5. OTHER NAME(\$) stone bungalow 16. THEMATIC CATEGORY tourism/resort		Š
LOCATION OF COS SPECIFIC LEGAL LOCATION TOWNSHIP RANGE SECTION	stone bungalow		
SPECIFIC LEGAL LOCATION TOWNSHIP RANGE SECTION			
TOWNSHIP RANGE SECTION	16. THEMATIC CATEGORY tourism/resort		
IE CITY OR TOWN STREET ARRESS		f 28. NO. OF STORIES 1 YES (X)	5 . C
Cave Ave.	17. DATE(S) OR PERIOD C.1930	cellar NO(^)	COUNTY
. CITY OR TOWN IF RURAL, VICINITY Rockaway Beach	is. STYLE OR DESIGN vernacular	concrete 31. WALL CONSTRUCTION	
. DESCRIPTION OF LOCATION	19. ARCHITECT OR ENGINEER	frame 32. ROOF TYPE AND MATERIAL	
onat aide of hum an anath	20. CONTRACTOR OR BUILDER	gable/asphalt	
east side of hwy. on sout sloping lot	21. ORIGINAL USE, IF APPARENT Summer home	FRONT SIDE	. PR
	22. PRESENT USE	nature rock veneer	PRESENT
	residence 23. OWNERSHIP PUBLIC (35. PLAN SHAPE rect	
	23. OWNERSHIP PUBLIC (PRIVATE (X	4	LOCAL
	24. OWNER'S NAME AND ADDRESS IF KNOWN	MOVED ()	NAME (S)
). COORDINATES UTM		INTERIOR	E(S)
LAT LONG	25. OPEN TO PUBLIC? YES	EXTERIOR	9
O. SITE() STRUCTU	· · · · · · · · · · · · · · · · · · ·		DES
	CT() 26. LOCAL CONTACT PERSON OR ORGANIZATION $ES(X)$	OV WILLY O	GN A
REGISTER ? NO (X) ELIGIBLE ?	NO() 27. OTHER SURVEYS IN WHICH INCLUDED	BA MHYL S NO (X)	DESIGNATION(S)
3. PART OF ESTAB. YES () 14. DISTRICT Y POTENTIAL?	ES(X) NO()	40. VISIBLE FROM YES(X) PUBLIC ROAD? NO()	(S)
5. NAME OF ESTABLISHED DISTRICT	-	41. DISTANCE FROM AND FRONTAGE ON ROAD	
42. FURTHER DESCRIPTION OF IMPORTANT	FEATURES		Ģ.
foundation has native rock bldg. plan is a traditional along	veneer like that on exterior walls; al 1930's resort plan with sun porch	PHOTO MUST BE PROVIDED	OTHER NAME(S)
43. HISTORY AND SIGNIFICANCE			
	de it one of the more substantial bldgs	s. in Rockaway	
zeech, it it also one of t	the rew rock blugs.		<u> </u>
		·	6. TOWNSHIP
			HSE.
			٦
	DUTBUILDINGS		RANGE
2 outbldgs. on east; no bl Ave. and Merriam Blvd. to	dgs. or developments between structure south.	e and corner of Cave	6 E
45. SOURCES OF INFORMATION	() 441 (4 149)	46. PREPARED BY LM-P	
on site inspection	. Jr.	47. ORGANIZATION	SECTION
RETURN THIS FORM WHEN COMPLET	ED TO: OFFICE OF HISTORIC PRESERVATION P.O. BOX 176	K&M 48. DATE 49. REVISION DATE(S)	Š

	Sketch map of location	Site No.	
Section	Township	Pance	•

Indicate the chief topographical features, such as streams and elevations. Also indicate houses and roads. Indicate the site location by enclosing the site area with dotted line. Note scale of map and portion of section included in sketch map. Include drawings, photographs, etc. on additional pages.

	_	. 1	 	_
Indicate part of section included in sketch map.		•		
W				E
		·		
				•

Notes:






NO.	4. PRESENT LOCAL NAME(S) OR DESIGNATION(S)	TA-AS-011-153
40	B&J Cabins	
COUNTY Taney	5. OTHER NAME(S)	
LOCATION OF	o. o	:
SPECIFIC LEGAL LOCATION	IS. THEMATIC CATEGORY	28. NO. OF STORIES
TOWNSHIP RANGESECTION	tourism/resort	29. BASEMENT? YES ()
IF CITY OR TOWN, STREET ADDRESS	IT. DATE(S) OR PERIOD	No (X)
114 Fernvale Ave. CITY OR TOWN IF RURAL, VICINITY	c. 1950's	30. FOUNDATION MATERIAL
Rockaway Beach	vernacular	concrete 31. WALL CONSTRUCTION
DESCRIPTION OF LOCATION	19. ARCHITECT OR ENGINEER	concrete block
Bldg. faces east	20. CONTRACTOR OR BUILDER	32. ROOF TYPE AND MATERIAL hip/asphalt
2230 2002 0000	20. CONTRACTOR OR BUILDER	33. NO. OF BAYS
	21. ORIGINAL USE, IF APPARENT	FRONT SIDE
	tourist cabins 22. PRESENT USE	34. WALL TREATMENT concrete block
	tourist cabins	35. PLAN SHAPE square
	23. OWNERSHIP PUBLIC () PRIVATE (X)	36. CHANGES ADDITION ()
	PRIVATE (A)	NO. 42) ALTERED() MOVED()
	IF KNOWN	37. CONDITION 4
COORDINATES UTM		INTERIOR
LAT LONG	25. OPEN TO PUBLIC? YES()	EXTERIOR_good 38. PRESERVATION YES ()
SITE () STRUCTUR		IMPERIMANA
- At	T() 26. LOCAL CONTACT PERSON OR ORGANIZATION	
SECURTED A CLUCIOLES	S(X)	BY WHAT? NO(X)
PART OF PETAR VEC () IA DISTRICT VE	18 (y)	40. VISIBLE FROM YES (X)
HIST. DISTRICT? NO (X) POTENTIAL?	io ([^])	PUBLIC ROAD ? NO ()
NAME OF ESTABLISHED DISTRICT		41. DISTANCE FROM AND FRONTAGE ON ROAD
		120'
FURTHER DESCRIPTION OF IMPORTANT	EATURES	РНОТО
row of concrete block cabin	S	MUST
·	$\mathcal{L}_{\mathcal{A}}(\mathcal{A},\mathcal{A}) = \mathcal{L}_{\mathcal{A}}(\mathcal{A},\mathcal{A}) + \mathcal{L}_{\mathcal{A}}(\mathcal{A},\mathcal{A}) + \mathcal{L}_{\mathcal{A}}(\mathcal{A},\mathcal{A}) + \mathcal{L}_{\mathcal{A}}(\mathcal{A},\mathcal{A})$	BE
		PROVIDED
HISTORY AND SIGNIFICANCE	LUITT	
small resort enterprise in	post-wwil era	
		}
		•
		,
. DESCRIPTION OF ENVIRONMENT AND O	JTBUILDINGS	
small circle drive in rathe	r spacious frontage	
<u>-</u>		
. SOURCES OF INFORMATION		46. PREPARED BY
S. SOURCES OF INFORMATION on site inspection		46. PREPARED BY

	Sketch map of location	Site No.	
			•
Section	Township	Rance	•

Indicate the chief topographical features, such as streams and elevations. Also indicate houses and roads. Indicate the site location by enclosing the site area with dotted line. Note scale of map and portion of section included in sketch map. Include drawings, photographs, etc. on additional pages.

	 	N		
Indicate part of section included in sketch map.				
W			,	E
	_			

Notes:






. NO.	PRESENT LOCAL NAME(S) OR DESIGNATION(S) Krebs	TA-AS-011-154
R. COUNTY	D. OTHER NAME(S)	· · ·
S. SPECIFIC LEGAL LOCATION TOWNSHIP RANGE SECTION IF CITY OR TOWN, STREET ADDRESS Fernvale Ave. 7. CITY OR TOWN IF RURAL, VICINITY Rockaway Beach 8. DESCRIPTION OF LOCATION Bldg. faces east	16. THEMATIC CATEGORY tourism/resort 17. DATE(S) OR PERIOD 18. STYLE OR DESIGN vernacular 19. ARCHITECT OR ENGINEER 20. CONTRACTOR OR BUILDER 21. ORIGINAL USE, IF APPARENT summer cabin 22. PRESENT USE residence 23. OWNERSHIP PUBLIC() PRIVATE(X) 24. OWNER'S NAME AND ADDRESS IF KNOWN	(EXPLAIN IN ALTERED () MOVED ()
DEGISTED 2	25. OPEN TO PUBLIC? YES() NO(X) 26. LOCAL CONTACT PERSON OR ORGANIZATION (X) 27. OTHER SURVEYS IN WHICH INCLUDED	UNDERWAY ? NO (x)
	eatures of resort-style cabins, faces east; rock underpinning between piers.	PHOTO MUST BE PROVIDED
		·
44. DESCRIPTION OF ENVIRONMENT AND OU	TBUILDINGS id concrete retaining wall	
45. SOURCES OF INFORMATION on site inspection		46. PREPARED BY LM-P 47. ORGANIZATION

	Sketch map of location	Site No	
Section	Township	Banne .	

	 1	<u> </u>	_
Indicate part of section included in sketch map.			
W			E





MISSOURI OFFICE OF HISTORIC **PRESERVATION** TA-AS-011-155 ARCHITECTURAL/HISTORIC INVENTORY SURVEY FORM I. NO. 4. PRESENT LOCAL NAME(S) OR DESIGNATION(S) 58 2. COUNTY Taney 5. OTHER NAME(S) 3. LOCATION OF NEGATIVES cabin 6. THEMATIC CATEGORY 6. SPECIFIC LEGAL LOCATION 28. NO. OF STORIES TOWNSHIP _ RANGE_ SECTION YES (X) tourism/resort 29. BASEMENT? COUNTY IF CITY OR TOWN, STREET ADDRESS NO (T. DATE(S) OR PERIOD <u>c.1</u>945? 30. FOUNDATION MATERIAL concrete ie. STYLE OR DESIGN vernacular 7. CITY OR TOWN Garden Ave. IF RURAL, VICINITY 31. WALL CONSTRUCTION frame 9. ARCHITECT OR ENGINEER 8. DESCRIPTION OF LOCATION 32. ROOF TYPE AND MATERIAL house faces west gable/asphalt 20. CONTRACTOR OR BUILDER 33. NO. OF BAYS FRONT SIDE 21. ORIGINAL USE, IF APPARENT PRESENT 34. WALL TREATMENT summer cabin boow 22. PRESENT USE 35. PLAN SHAPE rect residence 23. OWNERSHIP PURI IC (36. CHANGES (EXPLAIN IN ADDITION (PRIVATE (ALTERED (NO. 42) 24. OWNER'S NAME AND ADDRESS MOVED (IF KNOWN 37. CONDITION INTERIOR. 9. COORDINATES UTM EXTERIOR good LAT LONG 25. OPEN TO PUBLIC? YES(38. PRESERVATION UNDERWAY ? YES (NO(X) 10. SITE () STRUCTURE (NO (X BUILDING (X) OBJECT (26. LOCAL CONTACT PERSON OR ORGANIZATION 39. ENDANGERED? YES (BY WHAT ? II. ON NATIONAL REGISTER ? YES () IS IT 12. YES(X) NO (X) NO (x) NO (27. OTHER SURVEYS IN WHICH INCLUDED 14. DISTRICT YES(X)
POTENTIAL? NO() VISIBLE FROM PUBLIC ROAD ? YES (X YES () IS. PART OF ESTAB. HIST. DISTRICT ? NO (NO (41. DISTANCE FROM AND ON ROAD 30 15. NAME OF ESTABLISHED DISTRICT 42. FURTHER DESCRIPTION OF IMPORTANT FEATURES **PHOTO** cellar storage space entered from east; small rear porch stoop; MUST narrow vertical clapboard siding; flagstone foundation veneer and chimney BE PROVIDED 43. HISTORY AND SIGNIFICANCE 44. DESCRIPTION OF ENVIRONMENT AND OUTBUILDINGS located on a narrow town lot 46. PREPARED BY 45. SOURCES OF INFORMATION LM-P on site inspecion 47. ORGANIZATION K&MRETURN THIS FORM WHEN COMPLETED TO: OFFICE OF HISTORIC PRESERVATION 48. DATE 49. REVISION DATE(S) P.O. BOX 176 11-89

Sketch	map	of	location
--------	-----	----	----------

Site No. _____

Section	Township	Range	

Indicate the chief topographical features, such as streams and elevations. Also indicate houses and roads. Indicate the site location by enclosing the site area with dotted line. Note scale of map and portion of section included in sketch map. Include drawings, photographs, etc. on additional pages.

		ľ	V		
Indicate part of section included in sketch map.					
W					E
	ļ				
				,	

S






i. NO.	4. PRESENT LOCAL NAME(S) OR DESIGNATION(S)	TA-A5-011- 154	- NO
2. county Taney	5. OTHER NAME(S)		ŗ
3. LOCATION OF COS	rock house	·	
6. SPECIFIC LEGAL LOCATION TOWNSHIP RANGE SECTION	16. THEMATIC CATEGORY tourism/resort	28. NO. OF STORIES	Ņ
IF CITY OR TOWN, STREET ADDRESS Garden Ave.	IT. DATE(S) OR PERIOD	29. BASEMENT? YES (X) cellar NO()	COUNTY
7, CITY OR TOWN IF RURAL, VICINITY	IS. STYLE OR DESIGN	30. FOUNDATION MATERIAL concrete?	7
Rockaway Beach 8. DESCRIPTION OF LOCATION	vernacular 19. ARCHITECT OR ENGINEER	31. WALL CONSTRUCTION frame	
Eldg. faces east on corner lo south sloping lot.	20. CONTRACTOR OR BUILDER	32. ROOF TYPE AND MATERIAL gable/asphalt	
20000 220p2.10 2000		33. NO. OF BAYS FRONT SIDE	•
	21. ORIGINAL USE, IF APPARENT summer home	34. WALL TREATMENT	PRESENT
	22. PRESENT USE residence	rock veneer 35. PLAN SHAPE rect	
	23. OWNERSHIP PUBLIC() PRIVATE(X)	36. CHANGES ADDITION (X) (EXPLAIN IN	LOCAL NAME(S)
	24. OWNER'S NAME AND ADDRESS IF KNOWN	MOVED ()	Z A
9. COORDINATES UTM	TF KNOWN	37. CONDITION INTERIOR	NE(S)
LAT Long	25. OPEN TO PUBLIC? YES()	EXTERIOR good	9
10. SITE () STRUCTUR	•	38. PRESERVATION YES () UNDERWAY ? NO (X)	DES
BUILDING () OBJECT	T() 26. LOCAL CONTACT PERSON OR ORGANIZATION $\mathbf{S}\left(\mathbf{x}\right)$	39. ENDANGERED? YES() BY WHAT? NO (X)	DESIGNATION(S
IN PART OF FETAR VES /) IA DISTRICT VE	0() 27. OTHER SURVEYS IN WHICH INCLUDED $S(x)$	40. VISIBLE FROM YES (x)	S) NOI
HIST. DISTRICT ? NO (X) POTENTIAL ? N	o (^X)	PUBLIC ROAD ? NO ()	z
15. NAME OF ESTABLISHED DISTRICT		41. DISTANCE FROM AND FRONTAGE ON ROAD	
42. FURTHER DESCRIPTION OF IMPORTANT F	EATURES	РНОТО	0
	field stone. Large addition on west	MUST	OTHER
	one-car concrete block garage on its atop cellar storage. One large		
SOURCE SOURCE FOUR DUUT DID SI		BE _	S .
almost floor to ceiling caser		PROVIDED	NAME (S)
almost floor to ceiling caser ceiling window lead from enc		PROVIDED	E(S)
almost floor to ceiling caser		PROVIDED	E(S)
almost floor to ceiling caser ceiling window lead from enc		PROVIDED	
almost floor to ceiling caser ceiling window lead from enc		PROVIDED	
almost floor to ceiling caser ceiling window lead from enc		PROVIDED	
almost floor to ceiling caser ceiling window lead from enc		PROVIDED	
almost floor to ceiling caser ceiling window lead from enc. 43. HISTORY AND SIGNIFICANCE 44. DESCRIPTION OF ENVIRONMENT AND OR	losed porch into house.		6. TOWNSHIP
almost floor to ceiling caser ceiling window lead from enc. 43. HISTORY AND SIGNIFICANCE 44. DESCRIPTION OF ENVIRONMENT AND OR	losed porch into house.		6. TOWNSHIP
almost floor to ceiling caser ceiling window lead from enc. 43. HISTORY AND SIGNIFICANCE 44. DESCRIPTION OF ENVIRONMENT AND OR	losed porch into house.	46. PREPARED BY	G. TOWNSHIP RANGE
almost floor to ceiling caser ceiling window lead from enc. 43. HISTORY AND SIGNIFICANCE 44. DESCRIPTION OF ENVIRONMENT AND OLD large rock pillar porch is on	losed porch into house.	ase	6. TOWNSHIP

	Sketch map of location	Site No.	
			•
Section	Township	Range	•

	-	l	<u> </u>	 _
Indicate part of section included in sketch map.		•		
W				E





. no. 65	4. PRESENT LOCAL NAME(S) OR DESIGNATION(S)	TA-AS-011-157	:
Taney	5. OTHER NAME(S)		:
LOCATION OF NEGATIVES	house	i	
B. SPECIFIC LEGAL LOCATION TOWNSHIP RANGE SECTION IF CITY OR TOWN, STREET ADDRESS Garden Ave. CITY OR TOWN IF RURAL, VICINITY Rockaway Beach D. DESCRIPTION OF LOCATION Bldg. faces norht on colot; primary entrance of	I6. THEMATIC CATEGORY tourism/resort I7. DATE(S) OR PERIOD c.1925 I8. STYLE OR DESIGN vernacular I9. ARCHITECT OR ENGINEER 20. CONTRACTOR OR BUILDER	28. NO. OF STORIES 29. BASEMENT? YES () NO (X) 30. FOUNDATION MATERIAL CONCRETE 31. WALL CONSTRUCTION frame 32. ROOF TYPE AND MATERIAL gable/asphalt 33. NO. OF BAYS FRONT SIDE 34. WALL TREATMENT	
). COORDINATES UTM	22. PRESENT USE residence 23. OWNERSHIP PRIVATE(X) 24. OWNER'S NAME AND ADDRESS IF KNOWN	A	
LONG	25. OPEN TO PUBLIC? YES	36. PRESERVATION YES ()	
	YES (X) 26. LOCAL CONTACT PERSON OR ORGANIZATION YES (X) NO() 27. OTHER SURVEYS IN WHICH INCLUDED YES (X)	NO (A 1	
fairly new wood siding	flagstone veneer. Deck added onto south	MUST BE PROVIDED	
	káway's finest historic properties.		
44. DESCRIPTION OF ENVIRONMENT AND squared rock gate posts			
45. SOURCES OF INFORMATION		46. PREPARED BY LM-P	
on site inspection RETURN THIS FORM WHEN COMPLET	TED TO: OFFICE OF HISTORIC PRESERVATION P.O. BOX 176	47. ORGANIZATION K&M 48. DATE 49. REVISION DATE(S)	


Sketch	man	of	location
OW OF COLU		v	

Site No. _____

			1
Section	Township	Range	

Indicate the chief topographical features, such as streams and elevations. Also indicate houses and roads. Indicate the site location by enclosing the site area with dotted line. Note scale of map and portion of section included in sketch map. Include drawings, photographs, etc. on additional pages.

	 ľ	<u> </u>		
Indicate part of section included in sketch map.				
			·	
W			·	E






ARCHITECTURAL/HISTORIC	C INVENTORY SURVEY FORM	TA-AS-011-158	
i. no. 57	4. PRESENT LOCAL NAME(S) OR DESIGNATION(S)		- NO
2. COUNTY	Wallace		°
Taney 3. LOCATION OF NEGATIVES COS	5. OTHER NAME(\$)		
NEGATIVES COS 6. SPECIFIC LEGAL LOCATION	IG. THEMATIC CATEGORY	28. NO. OF STORIES	12
TOWNSHIP RANGE SECTIO	Jour Isin, reserv	29. BASEMENT? YES(X) cellar NO()	6
Garden Ave.	i7. DATE(S) OR PERIOD c1935?	30. FOUNDATION MATERIAL	COUNTY
7. CITY OR TOWN IF RURAL, VICINITY ROCKAWAY Beach	ia. STYLE OR DESIGN vernacular	concrete 31. WALL CONSTRUCTION	
8. DESCRIPTION OF LOCATION	19. ARCHITECT OR ENGINEER	frame	
	20. CONTRACTOR OR BUILDER	32. ROOF TYPE AND MATERIAL gable/asphalt	
Bldg. faces west		33. NO. OF BAYS	*
	21. ORIGINAL USE, IF APPARENT summer home	FRONT SIDE	PRE
	22. PRESENT USE	flagstone	PRESENT
	residence 23. OWNERSHIP PUBLIC()	35. PLAN SHAPErect	5
	23. OWNERSHIP PUBLIC() PRIVATE(X)		LOCAL NAME(S)
	24. OWNER'S NAME AND ADDRESS IF KNOWN	MOVED()	Z
9. COORDINATES UTM		37. CONDITION INTERIOR	AE (S
LAT		EXTERIOR good	9
LONG 10. SITE () STRU	25. OPEN TO PUBLIC? YES() UCTURE()	38. PRESERVATION YES () UNDERWAY ? NO (X)	
	DBJECT () 26. LOCAL CONTACT PERSON OR ORGANIZATION		:3161
II. ON NATIONAL YES () 12. IS IT REGISTER ?	YES (X)	BY WHAT? NO(X)	TAT
IN OUT OF FETAR MEE /) IA DISTRICT	YES ()	40. VISIBLE FROM YES (X)	DESIGNATION(S)
HIST. DISTRICT ? NO () POTENTIA	AL? NO()	PUBLIC ROAD ? NO ()	
io. NAME OF ESTABLISHED SIGNA		FRONTAGE ON ROAD	ĺ
42. FURTHER DESCRIPTION OF IMPORTAL	NT FEATURES		è
resort-style porch on we	est; addition on east, southern stoop	PHOTO MUST	OTHER
leads to cellar space		l mosi	
		BE	NAME (S)
		PROVIDED	E (S)
43. HISTORY AND SIGNIFICANCE	galow-one of area's best using the flat, i	flagstone aesthetic.	
excertenc ribgstone bung	Solow-one of blob s bobb abing one from	. 10Become econociat	
			•
		·	₩ 07
			6. TOWNSHIP
			٦
44. DESCRIPTION OF ENVIRONMENT AND	O OUTBUILDINGS		RANGE
Rock retaining walls bo with flagstones set into	rder yard on north, west, and south. Drivo ground.	veway partially paved	GR
45. SOURCES OF INFORMATION		46. PREPARED BY	
on site inspection	·	47. ORGANIZATION	SECTION
	ETED TO: OFFICE OF HISTORIC PRESERVATION	K&M	401
•	PO. BOX 176	48. DATE 49. REVISION DATE(S)	. ~

Indicate the chief topographical features, such as streams and elevations. Also indicate houses and roads. Indicate the site location by enclosing the site area with dotted line. Note scale of map and portion of section included in sketch map. Include drawings, photographs, etc. on additional pages.

	 1	N .	_
Indicate part of section included in sketch map.			
W			E





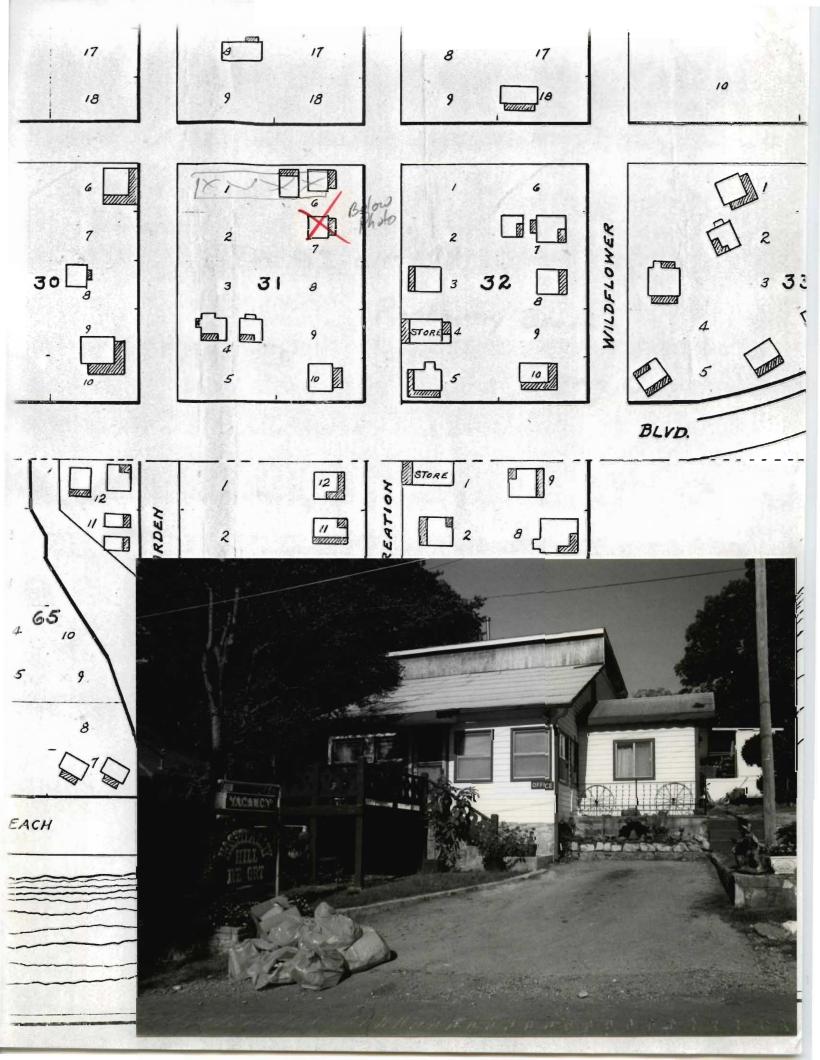


MISSOURI OFFICE OF HISTORIC PRESERVATION ARCHITECTURAL/HISTORIC TAAS-011-159 INVENTORY SURVEY FORM I. NO. 4. PRESENT LOCAL NAME(S) OR DESIGNATION(S) 37 ₹ Hospitality Hill cabins 2. COUNTY Tanev 5. OTHER NAME(S) LOCATION OF NEGATIVES 6. SPECIFIC LEGAL LOCATION 16. THEMATIC CATEGORY 28. NO. OF STORIES TOWNSHIP RANGE SECTION 29. BASEMENT? YES (COUNTY ourism/resort IF CITY OR TOWN, STREET ADDRESS NO(X) IT. DATE(S) OR PERIOD Glendale c.1930's 30. FOUNDATION MATERIAL concrete 7. CITY OR TOWN IF RURAL , VICINITY IS. STYLE OR DESIGN Rockaway Beach 31. WALL CONSTRUCTION vernacular 19. ARCHITECT OR ENGINEER frame 8. DESCRIPTION OF LOCATION 32 ROOF TYPE AND MATERIAL Glendale street cabins face 20. CONTRACTOR OR BUILDER gable/asphalt north 33. NO. OF BAYS SIDE FRONT 21. ORIGINAL USE, IF APPARENT PRESENT LOCAL NAME(S) 34. WALL TREATMENT resort wood 22. PRESENT USE 35. PLAN SHAPE recort 23. OWNERSHIP PUBLIC() 36. CHANGES (EXPLAIN IN ADDITION (PRIVATE (X ALTERED (NO. 42) MOVED (24. OWNER'S NAME AND ADDRESS IF KNOWN 37. CONDITION INTERIOR COORDINATES UTM good EXTERIOR LAT ဓ္က LONG 25. OPEN TO PUBLIC? PRESERVATION UNDERWAY ? YES (YES (38. DESIGNATION(S) NO (SITE () STRUCTURE (NO (v) 10. BUILDING (X) OBJECT (26. LOCAL CONTACT PERSON OR ORGANIZATION 39. ENDANGERED? YES (BY WHAT ? YES () 12. IS IT ELIGIBLE? II. ON NATIONAL YES (X NO (X) REGISTER ? NO (v) 27. OTHER SURVEYS IN WHICH INCLUDED 14. DISTRICT YES (POTENTIAL? NO (40. VISIBLE FROM PUBLIC ROAD ? YES (X) YES () IS. PART OF ESTAB. HIST, DISTRICT? NO (NO (15. NAME OF ESTABLISHED DISTRICT DISTANCE FROM AND FRONTAGE ON ROAD 30' 42. FURTHER DESCRIPTION OF IMPORTANT FEATURES **PHOTO** small efficiency cabins MUST BE PROVIDED 43. HISTORY AND SIGNIFICANCE 44. DESCRIPTION OF ENVIRONMENT AND OUTBUILDINGS complex clustered along Glendale, but turns down Recreation street. 46. PREPARED BY 45. SOURCES OF INFORMATION on site inspection 47. ORGANIZATION Kalen & Morrow RETURN THIS FORM WHEN COMPLETED TO: OFFICE OF HISTORIC PRESERVATION 48. DATE 49. REVISION DATE(S) P.O. BOX 176

11 -89

	Sketch map of location	216 IAO. '		 .
				•
		•		
Section	Township	Range	·——	

	_	1	N .	 _
Indicate part of section included in sketch map.			, 1	
<u> </u>				
w			·	E
,				












I. NO.	4. PRESENT LOCAL NAME(S) OR DESIGNATION(S)	A-AS-011-161
47 2. COUNTY Taney 3. LOCATION OF	5. OTHER NAME(S)	
NEGATIVES COS	bungaloid stucco	28. NO. OF STORIES 1
TOWNSHIP RANGE SECTION SIFE CITY OR TOWN, STREET ADDRESS	tourism/resort 17. DATE(3) OR PERIOD	29. BASEMENT? YES (XX) NO() 30. FOUNDATION MATERIAL
Highland St. CITY OR TOWN IF RURAL, VICINITY Rockaway Beach	is. STYLE OR DESIGN vernacular	concrete 31. WALL CONSTRUCTION
DESCRIPTION OF LOCATION Bldg. faces north	19. ARCHITECT OR ENGINEER	frame 32. ROOF TYPE AND MATERIAL
	20. CONTRACTOR OR BUILDER	gable/asphalt 33. No. OF DAYS
	21. ORIGINAL USE, IF APPARENT residence	FRONT SIDE 34. WALL TREATMENT stucco
	22. PRESENT USE Vacant 23. OWNERSHIP PUBLIC()	35. PLAN SHAPErect
	PRIVATE(X) 24. OWNER'S NAME AND ADDRESS IF KNOWN	(m)(m) 4 141 141
D. COORDINATES UTM		INTERIOR
LONG O. SITE() STRUCTU	25. OPEN TO PUBLIC? YES() NO(X)	
I. ON NATIONAL YES () 12, IS IT	ES(X) 26. LOCAL CONTACT PERSON OR ORGANIZATION	39. ENDANGERED? YES(X) BY WHAT? NO()
MO (A)	NO() 27, OTHER SURVEYS IN WHICH INCLUDED (ES(X))	40. VISIBLE FROM YES (X) PUBLIC ROAD ? NO ()
5. NAME OF ESTABLISHED DISTRICT		41. DISTANCE FROM AND FRONTAGE ON ROAD
porch is obviously in poore	FEATURES may have been added or enclosed later; r condition than house. Basement e veneer structure in need of extensive	PHOTO MUST BE PROVIDED
44. DESCRIPTION OF ENVIRONMENT AND	OUTBUILDINGS	
some of most spacious yard	area in town	
45. SOURCES OF INFORMATION		46. PREPARED BY LM-P 47. OR ANIZATION
	ED TO: OFFICE OF HISTORIC PRESERVATION P.O. BOX 176	K & M 48. DATE 49. REVISION DATE(S) 11-89

	Sketch map of location	Site No.	
•			
Passian	Towarkin	D	

	 . 1	N .	 _
Indicate part of section included in sketch map.			
W			E

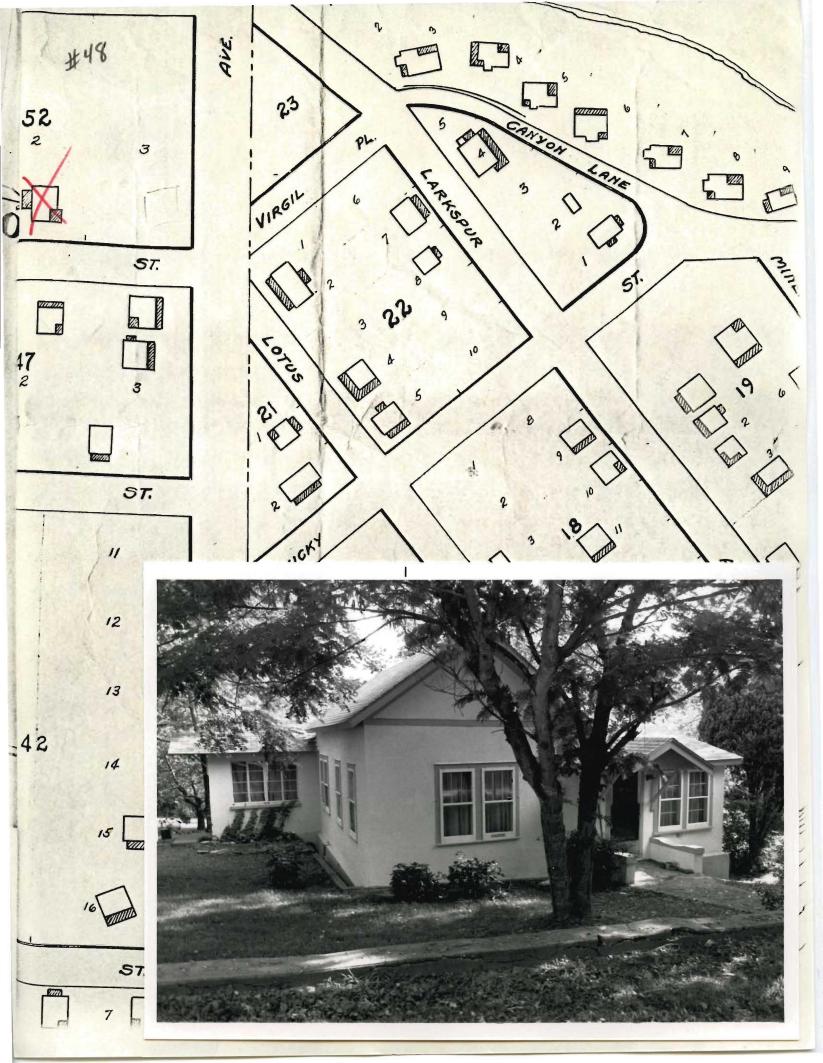




	4. PRESENT LOCAL NAME(S) OR DESIGNATION(S)	•	
. county Taney	5. OTHER NAME(S)		•
LOCATION OF COS	house		
SPECIFIC LEGAL LOCATION TOWNSHIP RANGE SECTION IF CITY OR TOWN, STREET ADDRESS	COULTSIII/ I COOL O	28. NO. OF STORIES 1 29. BASEMENT? YES ()	2.
Highland st.	IT. DATE(\$) OR PERIOD	NO (X)	COOMIT
Rockaway Beach	ia. STYLE OR DESIGN vernacular	concrete 31. WALL CONSTRUCTION	
DESCRIPTION OF LOCATION	19. ARCHITECT OR ENGINEER	frame 32 ROOF TYPE AND MATERIAL	
hlda facea acuth	20. CONTRACTOR OR BUILDER	gable/asphalt	
bldg. faces south	21. ORIGINAL USE, IF APPARENT residence	FRONT SIDE	
	22. PRESENT USE	stucco	PRESENT LOCAL
	residence 23. OWNERSHIP PUBLIC		Ş
	PRIVATE 24. OWNER'S NAME AND ADDRESS	E(X) (EXPLAIN IN ALTERED () NO. 42) MOVED ()	
	IF KNOWN	37. CONDITION	NAME (S)
). COORDINATES UTM Lat		EXTERIOR_GOOD	\$
LONG O. SITE() STRUC	25. OPEN TO PUBLIC? YES	S() 38. PRESERVATION YES() O(X) NO(X)	
BUILDING (X) OF	YES (X)	ATION 39. ENDANGERED? YES()	9
REGISTER ? NO (X) ELIGIBLE ?	NO() 27. OTHER SURVEYS IN WHICH INCLUDED		DEGIGNA TORKS
3. PART OF ESTAB. YES () 14. DISTRICT POTENTIAL	YES (X) .? NO()	40. VISIBLE FROM YES(X) PUBLIC ROAD? NO()	١
5. NAME OF ESTABLISHED DISTRICT	-	41. DISTANCE FROM AND FRONTAGE ON ROAD 50 !	
note: large number of so	T FEATURES outh facing windows light house.	РНОТО	9
	•	MUST	7
		BE	
		PROVIDED	1
43. HISTORY AND SIGNIFICANCE			
bldg. retains much of it in town.	s historic integrity, remaining one o	f the better properties	
LA DESCRIPTION DE PROPONERT AND		et. native stone. [186]	
44. DESCRIPTION OF ENVIRONMENT AND	concrete recaining watt borders stre	co, moure sooner linea	
storage out bldg. on NE; driveway; rip-rap street	gutter		1
storage out bldg. on NE;	gutter		
storage out bldg. on NE; driveway; rip-rap street	gutter		-

	Sketch map of location	Site No.	
	Tarrest !-	D	
ection	Township	Rance	

	_	. 1		
Indicate part of section included in sketch map.		•		
				,
W				E
			<u> </u>	






NO . 49	4. PRESENT LOCAL NAME(S) OR DESIGNATION(S)	TA-AS-011-	- - 8
Taney Location of	5. OTHER NAME(S) cabin		Ģ
IFIC LEGAL LOCATION WINSHIP RANGE SECTION F CITY OR TOWN, STREET ADDRESS 205 Highland St. ITY OR TOWN IF RURAL, VICINITY Rockaway Reach DESCRIPTION OF LOCATION bldg. situated on corner 1 facing Highland ST.	16. THEMATIC CATEGORY tourism/resort 17. DATE(3) OR PERIOD c. 1940's? 18. STYLE OR DESIGN vernacular 19. ARCHITECT OR ENGINEER 20. CONTRACTOR OR BUILDER	(EXPLAIN IN NO. 42) ALTERED () MOVED ()	2. COUNTY 4. PRESENT LOCAL NAME(S)
REGISTER? NO(x) S. PART OF ESTAB. YES() HIST. DISTRICT? NO(X) 15. NAME OF ESTABLISHED DISTRICT 42. FURTHER DESCRIPTION OF IMPORTANT bldg. plan features typica	ES (X) NO () ES (X) NO () ES (X) NO ()	39. ENDANGERED? YES() BY WHAT? NO(X) 40. VISIBLE FROM YES(X) PUBLIC ROAD? NO() 41. DISTANCE FROM AND FRONTAGE ON ROAD 40!	(S) OR DESIGNATION(S) 5. OTHER NAME(S)
		·	6. TOWNSHIP
	rders street; rip-rap street gutters		RANGE
45. SOURCES OF INFORMATION on site inspection RETURN THIS FORM WHEN COMPLETE	18 T 1 1 1 1 1 1 1 1 1 1 1 1 1 1 1 1 1 1	46. PREPARED BY IM-P 47. ORGANIZATION K&M	SECTION

	Sketch map of location	Site No.	
		_	
Castian	Towarbin	D	

	 ì	N	_
Indicate part of section included in sketch map.	•		
W			F
		2	 J





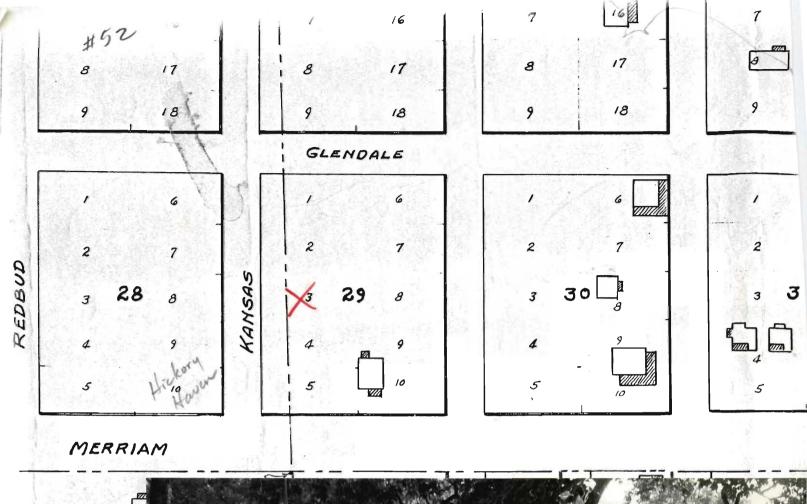
no. 52	4. PRESENT LOCAL NAME(S) OR DESIGNATION(S)	TA-AS-011-164
COUNTY	Hewitt house	
Taney LOCATION OF	5. OTHER NAME(\$)	
NEGATIVES COS		
SPECIFIC LEGAL LOCATION TOWNSHIP RANGE SECTION	16. THEMATIC CATEGORY tourism/resort	28. NO. OF S HES 1 29. BASEMENT? YES (X)
IF CITY OR TOWN, STREET ADDRESS	IT. DATE(S) OR PERIOD	NO()
203 Kansas Ave	c.1970?	30. FOUNDATION MATERIAL concrete block
city or town IF RURAL, VICINITY Rockaway Beach	ia. Style or design vernacular	31. WALL CONSTRUCTION
DESCRIPTION OF LOCATION	19. ARCHITECT OR ENGINEER	frame
	20. CONTRACTOR OR BUILDER	32. ROOF TYPE AND MATERIAL gable/asphalt
bldg. faces west	20. CONTRACTOR OR BUILDER	33. NO. OF BAYS
	21. ORIGINAL USE, IF APPARENT summer cabin	FRONT SIDE 34. WALL TREATMENT
	22. PRESENT USE	board & batten
	residence	35. PLAN SHAPErect
	23. OWNERSHIP PUBLIC () PRIVATE (X	(EXPLAIN IN ALTERED /)
	24. OWNER'S NAME AND ADDRESS	NO. 42) ALTERED ()
	IF KNOWN	37. CONDITION
COORDINATES UTM		EXTERIOR fair
LONG	25. OPEN TO PUBLIC? YES(
SITE() STRUCT Building (X) Obj	URE() NO(X) ECT() 26. LOCAL CONTACT PERSON OR ORGANIZATION	, MO (/
ON NATIONAL YES () 12. IS IT	YES(·)	BY WHAT? NO (X)
REGISTER ? NO (X) ELIGIBLE ? PART OF ESTAB. YES () 14. DISTRICT	NO(X) 27, OTHER SURVEYS IN WHICH INCLUDED	40. VISIBLE FROM YES (X)
PART OF ESTAB. YES () 14. DISTRICT POTENTIAL?	NO(X)	PUBLIC ROAD ? NO ()
NAME OF ESTABLISHED DISTRICT		41. DISTANCE FROM AND FRONTAGE ON ROAD
	• •	30 '
. FURTHER DESCRIPTION OF IMPORTANT	FEATURES	РНОТО
		MUST
	de; partial basement under east side,	
small addition on north sid	de; partial basement under east side,	BE
	de; partial basement under east side,	\mid \times
made of cement block	de; partial basement under east side,	BE
made of cement block . HISTORY AND SIGNIFICANCE		BE PROVIDED
made of cement block . HISTORY AND SIGNIFICANCE	de; partial basement under east side,	BE PROVIDED
made of cement block . HISTORY AND SIGNIFICANCE In the fast 25 years, small		BE PROVIDED
made of cement block . HISTORY AND SIGNIFICANCE In the fast 25 years, small		BE PROVIDED
made of cement block HISTORY AND SIGNIFICANCE In the fast 25 years, small		BE PROVIDED
made of cement block HISTORY AND SIGNIFICANCE In the fast 25 years, small		BE PROVIDED
made of cement block HISTORY AND SIGNIFICANCE In the fast 25 years, small type or similar ones.	ler minimal bldgs. erected on small lot	BE PROVIDED
made of cement block HISTORY AND SIGNIFICANCE In the fast 25 years, small type or similar ones. DESCRIPTION OF ENVIRONMENT AND	ler minimal bldgs. erected on small lot	BE PROVIDED s have been of this
made of cement block HISTORY AND SIGNIFICANCE In the fast 25 years, small type or similar ones. DESCRIPTION OF ENVIRONMENT AND	ler minimal bldgs. erected on small lot	BE PROVIDED s have been of this
made of cement block HISTORY AND SIGNIFICANCE In the fast 25 years, small type or similar ones. DESCRIPTION OF ENVIRONMENT AND no bldgs. to north; site is	ler minimal bldgs. erected on small lot	BE PROVIDED s have been of this
made of cement block . HISTORY AND SIGNIFICANCE In the fast 25 years, small type or similar ones. . DESCRIPTION OF ENVIRONMENT AND	ler minimal bldgs. erected on small lot	BE PROVIDED s have been of this


Sketch map of location

Site No.		

	 r	1	
Indicate part of section included in sketch map.	•		
W			E

S








. NO. 41	4. PRESENT LOCAL NAME(S) OR DESIGNATION(S) Hickory Haven Court	TA-AS-011-145	. 80
Taney S. Location of NEGATIVES COS	5. OTHER NAME(S)	·	
B. SPECIFIC LEGAL LOCATION TOWNSHIPRANGESECTION_ IF CITY OR TOWN, STREET ADDRESS Kansas	16. THEMATIC CATEGORY tourism/resort 17. DATE(S) OR PERIOD c.1940	28. NO. OF STORIES 1 29. BASEMENT? YES() NO(X) 30. FOUNDATION MATERIAL	2. COUNTY
7. CITY OR TOWN IF RURAL, VICINITY Rockaway Beach	is. STYLE OR DESIGN vernacular	concrete 31. WALL CONSTRUCTION	4
B. DESCRIPTION OF LOCATION	19. ARCHITECT OR ENGINEER	frame 32. ROOF TYPE AND MATERIAL	
large corner lot facing Merriam and Kansas.	20. CONTRACTOR OR BUILDER 21. ORIGINAL USE, IF APPARENT	gable/asphalt 33. NO. OF BAYS FRONT SIDE	
	tourist cabins 22. PRESENT USE tourist cabins	34. WALL TREATMENT frame 35. PLAN SHAPE rect	PRESENT L
	23. OWNERSHIP PUBLIC (PRIVATE (X 24. OWNER'S NAME AND ADDRESS IF KNOWN	(EXPLAIN IN NO. 42) NO. 42) ALTERED () MOVED () 37. CONDITION INTERIOR	LOCAL NAME(S)
9. COORDINATES UTM LAT LONG	25. OPEN TO PUBLIC? YES(EXTERIOR GOOD 38. PRESERVATION YES ()	2
II. ON NATIONAL YES () 12. IS IT	URE() NO(X) ECT() 26. LOCAL CONTACT PERSON OR ORGANIZATION YES (X)	ONDERWAY P NO (X)	DESIGNATION (S)
	NO() 27, OTHER SURVEYS IN WHICH INCLUDED YES (X) NO()	40. VISIBLE FROM YES(X) PUBLIC ROAD? NO()	ON(S)
IS. NAME OF ESTABLISHED DISTRICT	-	41. DISTANCE FROM AND FRONTAGE ON ROAD 401	l
42. FURTHER DESCRIPTION OF IMPORTANT native stone foundation wo of common irregular, rusti	ork laid with level top course instead c skirt rock.	PHOTO MUST BE PROVIDED	6. OTHER NAME(S)
43. HISTORY AND SIGNIFICANCE appears 6° ₩€ former resor	rt cabins incorporated into the larger c	omple % of Hickory Haven	
\ ,		·	6. TOWNSHIP
44. DESCRIPTION OF ENVIRONMENT AND	OUTBUILDINGS		KANGE
courtyard is paved in asph corner lot facing SE.	alt with grass in yard to the east; sit	ed on rather high	
45. SOURCES OF INFORMATION		46. PREPARED BY	a
on site inspection RETURN THIS FORM WHEN COMPLET	ED TO: OFFICE OF HISTORIC PRESERVATION P.O. BOX 176	47. ORGANIZATION Kalen & Morrow 48. DATE 49. REVISION DATE(S)	SECTION

	Sketch map of location	Site No.	
Section	Township	Range	i


	 I	N .	
Indicate part of section included in sketch map.			
W		: .	E











HICKOVALLE COURT REMODELED KITCHENETTE'S "CABLE - TY" EDAILY - WEEKLY



. NO. 45	RESENT LOCAL NAME(S) OR DESIGNATION(S)	
Taney 5. or	THER NAME(S)	
	26. LOCAL CONTACT PERSON OR ORGANIZATION 27. OTHER SURVEYS IN WHICH INCLUDED 19. OTHER SURVEYS IN WHICH INCLUDED 19. OTHER SURVEYS IN WHICH INCLUDED 27. OTHER SURVEYS IN WHICH INCLUDED 28. LOCAL CONTACT PERSON OR ORGANIZATION 29. OTHER SURVEYS IN WHICH INCLUDED 29. OTHER SURVEYS IN WHICH INCLUDED	(EXPLAIN IN NO. 42) MOVED () 37. CONDITION INTERIOR EXTERIOR GOOD 38. PRESERVATION YES () UNDERWAY? NO (X)
44. DESCRIPTION OF ENVIRONMENT AND OUTBUT		
a spacious lot compared to many 45. SOURCES OF INFORMATION		46, PREPARED BY
TO SOURCES OF INFORMATION		LM-P

MISSOURI OFFICE OF HISTORIC PLESERVATION

	Sketch map of location	Site No.	
Section	Township	Range	

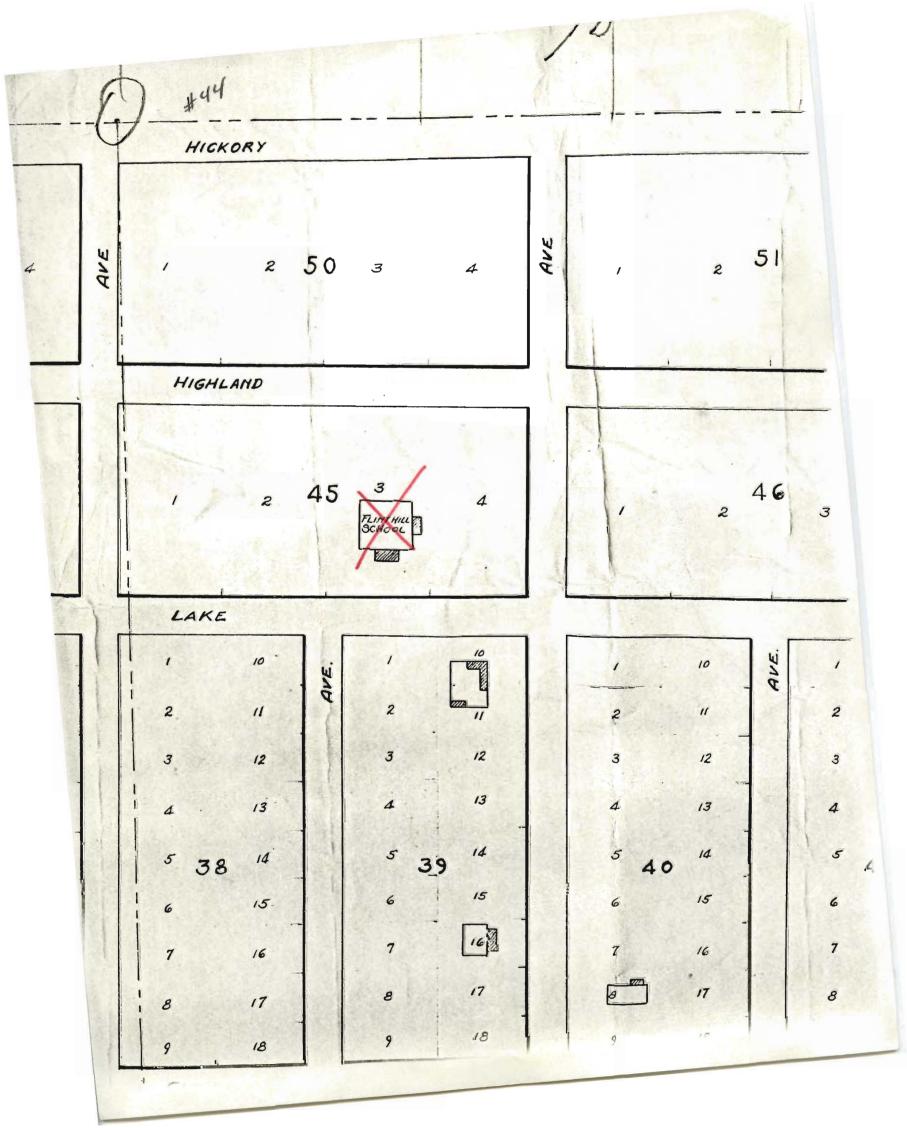
	ı	·	
Indicate part of section included in sketch map.	•		
W			E
•			



4. F	RESENT LOCAL NAME(S) OR DESIGNATION(S)	TA-A5-011-168	 8
COUNTY Taney	THER NAME(S)		٥
3. LOCATION OF NEGATIVES COS	Community Bldg.	·	
6. SPECIFIC LEGAL LOCATION TOWNSHIP RANGE SECTION	16. THEMATIC CATEGORY education	28. NO. OF STORIES 2	'n
IF CITY OR TOWN, STREET ADDRESS	IT. DATE(S) OR PERIOD	29. BASEMENT? YES () NO (χ)	COUNTY
Lake Street 7. CITY OR TOWN IF RURAL, VICINITY	1926	30. FOUNDATION MATERIAL concrete	7
Rockaway Beach	vernacular	31. WALL CONSTRUCTION	
8. DESCRIPTION OF LOCATION	19. ARCHITECT OR ENGINEER	concrete block 32. ROOF TYPE AND MATERIAL	
bldg. faces south	20. CONTRACTOR OR BUILDER	hip/asphalt	
orage rocco bodon	21. ORIGINAL USE, IF APPARENT	33. NO. OF BAYS FRONT SIDE	D
	school/community bldg. 22. PRESENT USE	34. WALL TREATMENT concrete block	RESE
	church	35. PLAN SHAPE irreg	- A
	23. OWNERSHIP PUBLIC () PRIVATE ($_{ m X}$)	36. CHANGES (EXPLAIN IN ALTERED ()	PRESENT LOCAL NAME(S)
	24. OWNER'S NAME AND ADDRESS IF KNOWN	MOVED()	Z
9. COORDINATES UTM	- IF KNOWN	37. CONDITION INTERIOR	NE (S)
LAT		exterior good	
LONG 10. SITE () STRUCTURE (25. OPEN TO PUBLIC? YES() NO(X)	36. PRESERVATION YES () UNDERWAY ? NO (X)	OR DESIGNATION(S)
BUILDING (X) OBJECT (DY WHAT 2	SIGNA
II. ON NATIONAL YES () I2. IS IT YES (X NO (X)) 27. OTHER SURVEYS IN WHICH INCLUDED	NO(X)	TION
I3. PART OF ESTAB. YES () I4. DISTRICT YES (POTENTIAL? NO ($_{\rm X}$) J	40. VISIBLE FROM YES(X) PUBLIC ROAD? NO()	(S)
15. NAME OF ESTABLISHED DISTRICT		41. DISTANCE FROM AND FRONTAGE ON ROAD	
42. FURTHER DESCRIPTION OF IMPORTANT FEAT additions on south and west; s		PHOTO MUST BE PROVIDED	5. OTHER NAME(S)
Flint Hill school and comm. bl	dg. was built 1926.		
	48. HOS SUITS 1/20.		
			6. TOWNSHIP
			NSH
			,
	<u> </u>		
44. DESCRIPTION OF ENVIRONMENT AND OUTB		oonootionol oquinment	RANGE
to east; well and storage shed	ude in Rockaway Beach; children's r in rear.	ecreational edaibment	Ä
45. SOURCES OF INFORMATION	 	46. PREPARED BY	
TO SUUNCES OF INFORMATION	in .	LM	
on site inspection		47. ORGANIZATION	SECTION

	Sketch map of location	Site No.
		•
Section	Township	Range

	-	· I	·	_
Indicate part of section included in sketch map.		•		
W				E








i. NO. 61	4. PRESENT LOCAL NAME(S) OR DESIGNATION(S)		
2. COUNTY Taney	5, OTHER NAME(S)	i	:
S. LOCATION OF COS	rock house		
8. SPECIFIC LEGAL LOCATION TOWNSHIP RANGE SECTIO IF CITY OR TOWN, STREET ADDRESS Lake street 7. CITY OR TOWN IF RURAL, VICINITY ROCKAWAY Beach 8. DESCRIPTION OF LOCATION	I6. THEMATIC CATEGORY tourism/resort I7. DATE(S) OR PERIOD c.1940 I8. STYLE OR DESIGN vernacualr I9. ARCHITECT OR ENGINEER	28. NO. OF STORIES 1 29. BASEMENT? YES(X) NO() 30. FOUNDATION MATERIAL concrete 31. WALL CONSTRUCTION frame 32. ROOF TYPE AND MATERIAL	
Bldg. faces north on cor	21. ORIGINAL USE, IF APPARENT residence 22. PRESENT USE	gable/asphalt 33. NO. OF BAYS FRONT SIDE 34. WALL TREATMENT flagstone 35. PLAN SHAPE rect	
9. COORDINATES UTM	residence 23. OWNERSHIP PUBLIC (PRIVATE (X) 24. OWNER'S NAME AND ADDRESS IF KNOWN	36. CHANGES ADDITION(X)	LOCAL NAME(a)
LAT LONG IO. SITE () STRICT BUILDING (X) (II. ON NATIONAL YES () IZ. IS IT REGISTER ? NO (X) IA DISTRICT	27. OTHER SURVEYS IN WHICH INCLUDED	EXTERIOR good 38. PRESERVATION YES () UNDERWAY ? NO (X)	
42. FURTHER DESCRIPTION OF IMPORTAL Back porch addition; mort	NT FEATURES ar joints have rope beading	PHOTO MUST BE PROVIDED	
Site has high integrity	as native stone structure expecially with ntirely finished; see picture).	n its rope beading	
44. DESCRIPTION OF ENVIRONMENT AND	OUTBUILDINGS		-
guest house to south app dependencies to east	pears to have been built at same time. To	wo portable storage	
45. SOURCES OF INFORMATION		46. PREPARED BY LM-P	
on site inspection	·	47. ORGANIZATION	
PETURN THIS FORM WHEN COMPI	ETED TO: OFFICE OF HISTORIC PRESERVATION	K&M 48. DATE 49. REVISION DATE(S)	

	Sketch map of location	Ditte 140	
			1
Section	Township	Range	

	 1			
Indicate part of section included in sketch map.	•			
W			•	E
		,		









MISSOURI OFFICE OF HISTORIC PRESERVATION ARCHITECTURAL/HISTORIC INVENTORY SURVEY FORM TA-AS-011-170 4. PRESENT LOCAL NAME(S) OR DESIGNATION(S) I. NO. ₹ Harrison's Hillside Court 2. COUNTY 5. OTHER NAME(S) 3. LOCATION OF NEGATIVES COS 6. SPECIFIC LEGAL LOCATION 16. THEMATIC CATEGORY 28. NO. OF STORIES tourism/resort TOWNSHIP ' RANGE SECTION 29. BASEMENT ? YES (COUNTY IF CITY OR TOWN, STREET ADDRESS NO (17. DATE(S) OR PERIOD c. 1940 30. FOUNDATION MATERIAL Lake concrete 7. CITY OR TOWN IF RURAL , VICINITY IS. STYLE OR DESIGN 31. WALL CONSTRUCTION Rockaway Beach vernacular frame IS. ARCHITECT OR ENGINEER 8. DESCRIPTION OF LOCATION 32 ROOF TYPE AND MATERIAL on large corner lot gable/asphalt 20. CONTRACTOR OR BUILDER 33. NO. OF BAYS SIDE FRONT 21. ORIGINAL USE, IF APPARENT tourist cabins PRESENT LOCAL NAME(S) 34. WALL TREATMENT stucco 22. PRESENT USE 35. PLAN SHAPE Irreg tourist cabins 36. CHANGES 23. OWNERSHIP PUBLIC() ADDITION ((EXPLAIN IN PRIVATE(X) ALTERED (NO. 42) 24. OWNER'S MOVED (NAME AND ADDRESS IF KNOWN 37. CONDITION INTERIOR. COORDINATES UTM excellent EXTERIOR LAT 8 LONG 25. OPEN TO PUBLIC? YES (PRESERVATION UNDERWAY ? YES (DESIGNATION(S) NO (V NO () SITE () STRUCTURE (10. BUILDING (X) OBJECT (26. LOCAL CONTACT PERSON OR ORGANIZATION 39. ENDANGERED? YES (BY WHAT ? II. ON NATIONAL YES () 12. IS IT YES (X) NO (X REGISTER ? ELIGIBLE ? NO (NO (27. OTHER SURVEYS IN WHICH INCLUDED DISTRICT YES (YES (X YES (X 40. VISIBLE FROM PUBLIC ROAD? 13. PART OF ESTAB YES (14. HIST. DISTRICT ? NO (X) NO (15. NAME OF ESTABLISHED DISTRICT DISTANCE FROM AND FRONTAGE ON ROAD 40' 42. FURTHER DESCRIPTION OF IMPORTANT FEATURES **PHOTO** the stucco cabin with screen porch is good example of c. late MUST 1930's-40's gable entry cabins with skirt rock foundation. BE PROVIDED 43. HISTORY AND SIGNIFICANCE 44. DESCRIPTION OF ENVIRONMENT AND OUTBUILDINGS small circle drive in front of cabins 46. PREPARED BY 45. SOURCES OF INFORMATION LM-P 47. ORGANIZATION Kalen & Morrow on site inspection RETURN THIS FORM WHEN COMPLETED TO: OFFICE OF HISTORIC PRESERVATION 48. DATE 49. REVISION DATE(S)

P.O. BOX 176

11-89

Sketch	mao	of	location
On o to !!		σ.	

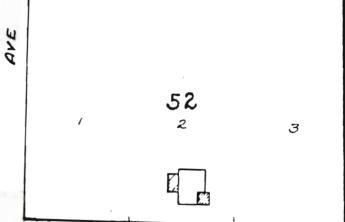
Site No. _____

Section	Township _	Ra	ange	

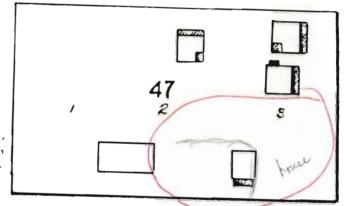
Indicate the chief topographical features, such as streams and elevations. Also indicate houses and roads. Indicate the site location by enclosing the site area with dotted line. Note scale of map and portion of section included in sketch map. Include drawings, photographs, etc. on additional pages.

			_
Indicate part of section included in sketch map.			
W			F
^			
]

#33



7.





BENTON










No. ₅₄	PRESENT LOCAL NAME(S) OR DESIGNATION(S) Hodges	TA-AS-011-171
COUNTY Taney	OTHER NAME(\$)	
LOCATION OF	THE BALLOY	
SPECIFIC LEGAL LOCATION	IG. THEMATIC CATEGORY	28. NO. OF STORIES
TOWNSHIP RANGE SECTION IF CITY OR TOWN, STREET ADDRESS	tourism/resort	29. BASEMENT? YES () NO(x)
Lake St.	i7. DATE(S) OR PERIOD C 1945	30. FOUNDATION MATERIAL
CITY OR TOWN IF RURAL, VICINITY	18. STYLE OR DESIGN vernacuar	concrete?
Rockaway Beach		31. WALL CONSTRUCTION frame
DESCRIPTION OF LOCATION	19. ARCHITECT OR ENGINEER	32. ROOF TYPE AND MATERIAL
situated on corner lot facing	20. CONTRACTOR OR BUILDER	gable/asphalt
east	21. ORIGINAL USE, IF APPARENT	33. NO. OF BAYS Front Side
	summer home	34. WALL TREATMENT
	22. PRESENT USE	rock veneer 35. PLAN SHAPE rect
	residence 23. OWNERSHIP PUBLIC()	36. CHANGES ADDITION()
	PRIVATE(_Y)	NU. 42)
	24. OWNER'S NAME AND ADDRESS IF KNOWN	MOVED ()
COORDINATES UTM		INTERIOR
LAT Long		EXTERIOR_GOOD
. SITE () STRUCTURE	25. OPEN TO PUBLIC? YES() NO(X)	
BUILDING (X) OBJECT		
ON NATIONAL YES () 12. IS IT YES REGISTER? NO (x) ELIGIBLE? NO		BY WHAT? NO()
PART OF ESTAB. YES () 14. DISTRICT YES HIST. DISTRICT? NO (,)	(v)	40. VISIBLE FROM YES (X) PUBLIC ROAD? NO()
NAME OF ESTABLISHED DISTRICT	-	41. DISTANCE FROM AND FRONTAGE ON ROAD
2. FURTHER DESCRIPTION OF IMPORTANT FE	ATURES	
attached garage on back extend	ding beyond house extending past	РНОТО
house on north. Concrete rock	x-veneered, low retaining walls	MUST
outline driveway on east and p	property lines on east and south.	
		PROVIDED
S. HISTORY AND SIGNIFICANCE		
Rock veneer makes this appear	one of the more substantial houses	in town: it is one of
	neer appears to have been applied la	*
• •	sed in nlaces (see photo)	
• •	sed in places. (see photo)	
the few rock houses. Rock ver	sed in places. (See photo)	
the few rock houses. Rock ver		
the few rock houses. Rock ver	sed in places. (See photo)	
the few rock houses. Rock ver clapboard which is still expo		
the few rock houses. Rock ver clapboard which is still expo	BUILDINGS	
the few rock houses. Rock ver clapboard which is still expo	BUILDINGS	
the few rock houses. Rock ver clapboard which is still exposed. 4. DESCRIPTION OF ENVIRONMENT AND OUT mature trees and well maintain	BUILDINGS	46. PREPARED BY
the few rock houses. Rock ver clapboard which is still exposed. 4. DESCRIPTION OF ENVIRONMENT AND OUT mature trees and well maintain the still exposed to t	BUILDINGS	LM-P
the few rock houses. Rock ver clapboard which is still exposed. 4. DESCRIPTION OF ENVIRONMENT AND OUT mature trees and well maintain the still exposed. 5. Sources OF INFORMATION on site inspection	BUILDINGS	

Sketch map of location

Site No.			

Section	Township	 Range	

		N	 _
Indicate part of section included in sketch map.			
		·	
•			
w	,		E












MISSOURI OFFICE OF HISTORIC PRESERVATION ARCHITECTURAL/HISTORIC INVENTORY SURVEY FORM 7A-AS-011-172 4. PRESENT LOCAL NAME(S) OR DESIGNATION(S) I. NO. 8 29 2. COUNTY 5. OTHER NAME(S) Tanev 3. LOCATION OF COS NEGATIVES 28. NO. OF STORIES 6. SPECIFIC LEGAL LOCATION 16. THEMATIC CATEGORY tourism/resort TOWNSHIP_ RANGE SECTION 29. BASEMENT ? YES (COUNTY NO (X IF CITY OR TOWN, STREET ADDRESS IT. DATE(S) OR PERIOD c1925? 30. FOUNDATION MATERIAL Larkspur pier 7. CITY OR TOWN IF RURAL, VICINITY IS. STYLE OR DESIGN vernacular 31. WALL CONSTRUCTION Rockaway Beach frame 19. ARCHITECT OR ENGINEER 8. DESCRIPTION OF LOCATION 32, ROOF TYPE AND MATERIAL gable/asphalt 20. CONTRACTOR OR BUILDER 33. NO. OF BAYS on south facing slope SIDE FRONT 21. ORIGINAL USE, IF APPARENT PRESENT LOCAL resort 34. WALL TREATMENT 22. PRESENT USE 35. PLAN SHAPE Square vacant 23. OWNERSHIP PUBLIC (36. CHANGES (EXPLAIN IN ADDITION () PRIVATE(X) ALTERED (X) NO. 42) MOVED (NAME(S) 24. OWNER'S NAME AND ADDRESS IF KNOWN 37. CONDITION INTERIOR. UTM 9. COORDINATES fair EXTERIOR, LAT LONG 25. OPEN TO PUBLIC? YES (36. PRESERVATION UNDERWAY ? YES (DESIGNATION(S) NO (X NO (X SITE () STRUCTURE (10. BUILDING (X) OBJECT (YES (X 26. LOCAL CONTACT PERSON OR ORGANIZATION 39. ENDANGERED? 12. IS IT YES (ELIGIBLE? NO (BY WHAT ? YES (X) II. ON NATIONAL REGISTER ? YES () NO (neglect NO (X) 27. OTHER SURVEYS IN WHICH INCLUDED 14. DISTRICT YES() POTENTIAL? NO(X) YES (X YES (VISIBLE FROM PUBLIC ROAD ? 13. PART OF ESTAB. HIST. DISTRICT ? NO (X) NO (15. NAME OF ESTABLISHED DISTRICT 41. DISTANCE FROM AND FRONTAGE ON ROAD 30' 42. FURTHER DESCRIPTION OF IMPORTANT FEATURES pier foundations underpinned **PHOTO** MUST BE PROVIDED 43. HISTORY AND SIGNIFICANCE 44. DESCRIPTION OF ENVIRONMENT AND OUTBUILDINGS complex of bldgs. has porches facing south to lake. 46. PREPARED 45. SOURCES OF INFORMATION on site inspection 47. ORGANIZATION Kalen & Morrow RETURN THIS FORM WHEN COMPLETED TO: OFFICE OF HISTORIC PRESERVATION 48. DATE 49. REVISION DATE(S) P.O. BOX 176


	Sketch map of location	Site No.	
Section	Township	Range	

•	 1	N .	_
Indicate part of section included in sketch map.			
W			E
-			

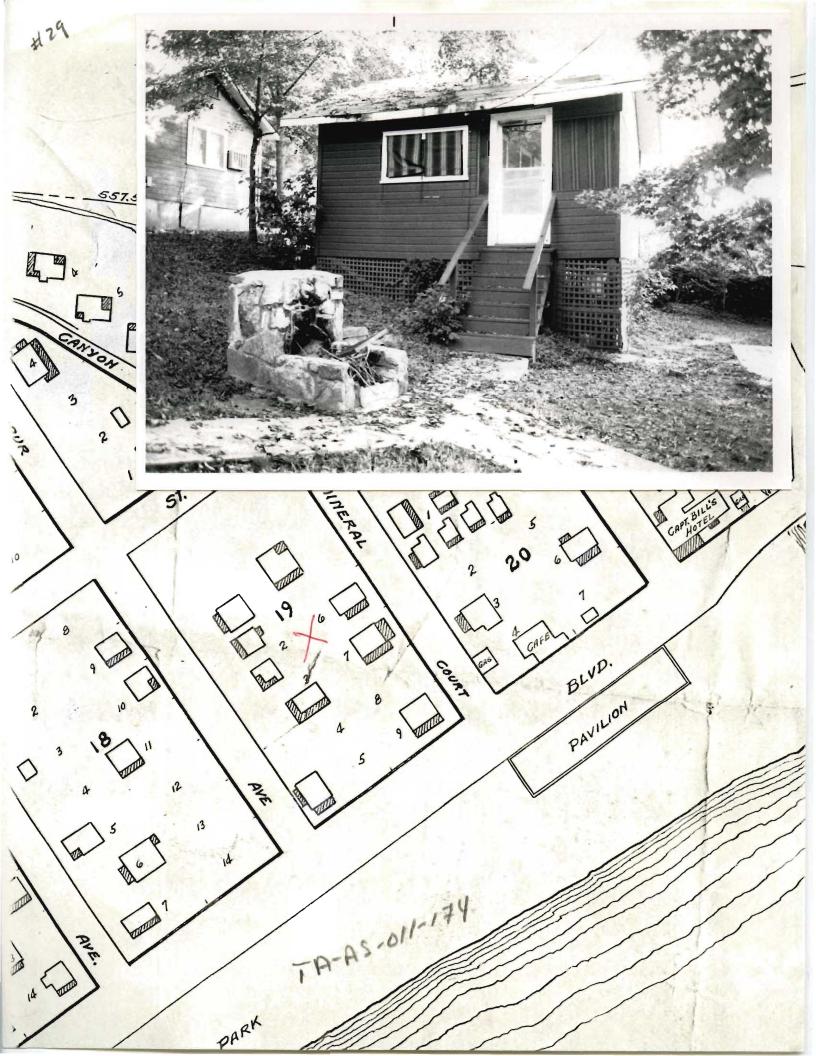










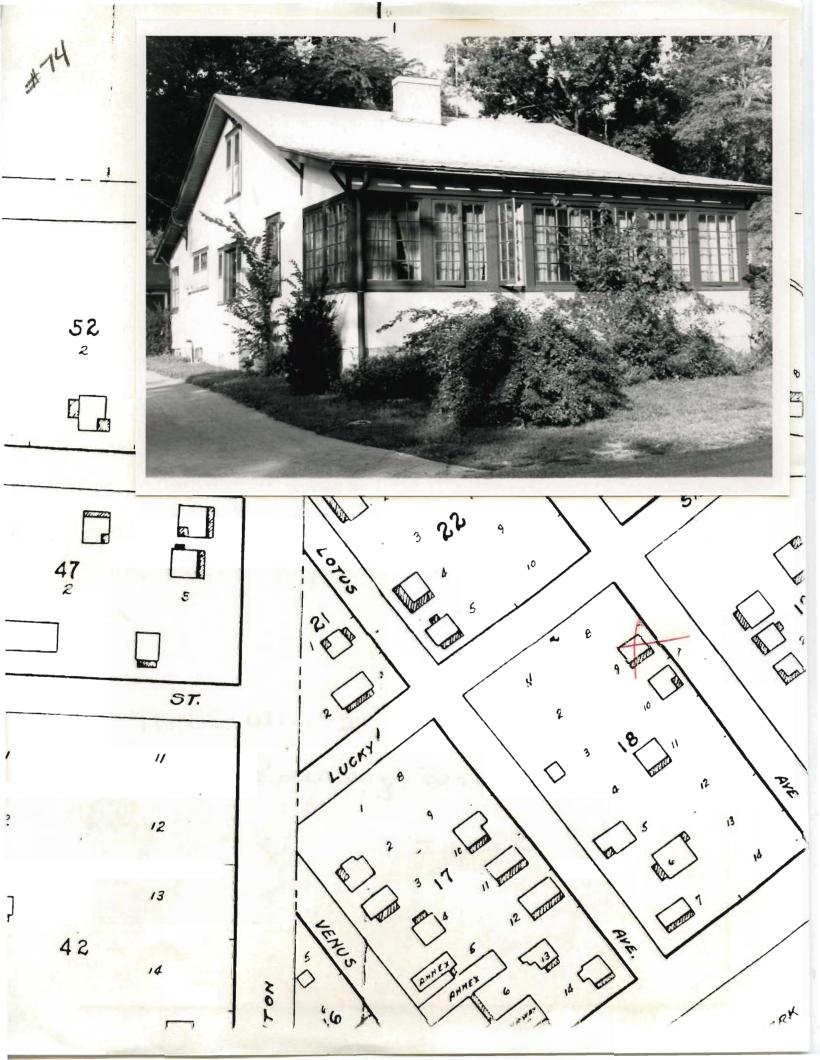





Larkspur Ave. CITY OR TOWN STREET ADDRESS 17. DATE(\$) OR PERIOD 30. POUNDATION MATERIAL CONCINCT. CONCINCT. 18. STYLE OR DESIGN 19. ARCHIVETO OR ENGINEER 31. ORDITOR 32. ORDITOR 32. ORDITOR 32. ORDITOR 32. ORDITOR 32. ORDITOR 33. NO. OF BAYS 34. ORDITOR 34. ORDITOR 34. ORDITOR 34. ORDITOR 34. ORDITOR 35. ORDITOR 35. ORDITOR 36. CHARGES ADDITOR 36. CHARGES ADDITO	NO. 74	4. PRESENT LOCAL NAME(S) OR DESIGNATION(S)	
RESCRIPTION OF ENVIRONMENT AND SUSTRICT NO STORIES PROCEDURATES LETKS DUT AVE. OF STORIES 10. ARCHITECT OR ENGINEER 22. FOR PERIOD 10. ARCHITECT OR ENGINEER 22. CONTRACTOR SUILDER 23. OWNERSHIP PUBLIC DESCRIPTION OF ENVIRONMENT AND OUTBUILDINGS RESCRIPTION OF ENVIRONMENT AND OUTBUI		5. OTHER NAME(S)	
TOWNSHIP AVE. Larkspur Ave. Larksp		resort cabin/house	
22. PRESENT UBE 22. OWNERSHIP PUBLIC PRIVATE () SE. CHANGES (EPRAIN IN MATERIOR MOVED) 24. OWNER'S NAME AND ADDRESS ST. CONDITION (INTERIOR MOVED) 25. OPEN TO PUBLIC? YES() ST. CONDITION (INTERIOR MOVED) 26. LOCAL CONTACT PERSON OR ORGANIZATION PUBLIC PROMISENS (EPRAIN IN MOVED MOVED) 27. CONDITION (INTERIOR MOVED) 28. LOCAL CONTACT PERSON OR ORGANIZATION PUBLIC PROMISES (EPRAIN IN MOVED MOVED) 29. OPEN TO PUBLIC? YES() SE. ST. CONDITION (INTERIOR MOVED) 20. OPEN TO PUBLIC PROMISE PROMISE PROMISES (EPRAIN IN MOVED MOVED) 21. OPEN TO PUBLIC PROMISE PROMISES PROMISES PROMISE PROMISE PROMISE PROMISE PROMISES PROMISE PROMISE PROMISE PROMISE PROMISES PROMISE PR	TOWNSHIP RANGE SECT IF CITY OR TOWN, STREET ADDRESS Larkspur Ave. CITY OR TOWN IF RURAL, VICINITY ROCKAWAY Beach DESCRIPTION OF LOCATION Bldg. faces east, entr	tourism/resort 17. DATE(\$) OR PERIOD 18. STYLE OR DESIGN vernacular 19. ARCHITECT OR ENGINEER 20. CONTRACTOR OR BUILDER	29. BASEMENT? YES () NO (x) 30. FOUNDATION MATERIAL CONCRETE 31. WALL CONSTRUCTION frame 32. ROOF TYPE AND MATERIAL gable/asphalt 33. NO. OF BAYS FRONT SIDE
EXTERIOR EGOD SITE () STRUCTURE () BUILDING () OBJECT () 28. LOCAL CONTACT PERSON OR ORGANIZATION NATIONAL YES () 12. IS IT YES () 27. OTHER SURVEYS IN WHICH INCLUDED PART OF ESTAB. YES () 14. DISTRICT YES () POTENTAL 7 NO (X) NAME OF ESTABLISHED DISTRICT Resort Style porch across south features casement windows; triangular brackets under eaves. PHOTO MUST AND SIGNIFICANCE Fine, large, well-preserved structure that represents one of area's best resort properties. DESCRIPTION OF ENVIRONMENT AND OUTBUILDINGS Garage on SW appears to be contemporary of bldg. concrete sidewalk on north and west. 46. PREPARED BY		22. PRESENT USE YESIdence 23. OWNERSHIP PUBLIC(PRIVATE(,) 24. OWNER'S NAME AND ADDRESS	stucco 35. PLAN SHAPErect 36. CHANGES ADDITION() (EXPLAIN IN NO. 42) MOVED() 37. CONDITION
Resort style porch across south features casement windows; triangular brackets under eaves. 3. HISTORY AND SIGNIFICANCE Fine, large, well-preserved structure that represents one of area's best resort properties. 4. DESCRIPTION OF ENVIRONMENT AND OUTBUILDINGS Garage on SW appears to be contemporary of bldg. concrete sidewalk on north and west. 5. SOURCES OF INFORMATION 46. PREPARED BY	LAT LONG D. SITE () ST BUILDING () ON NATIONAL YES () 12. IS IT REGISTER ? NO () HIST. DISTRICT ? NO () 14. DISTRICT	RUCTURE() NO() OBJECT() 26. LOCAL CONTACT PERSON OR ORGANIZATION YES(X) LE? NO() 27. OTHER SURVEYS IN WHICH INCLUDED	EXTERIOR
4. DESCRIPTION OF ENVIRONMENT AND OUTBUILDINGS Garage on SW appears to be contemporary of bldg. concrete sidewalk on north and west. 3. SOURCES OF INFORMATION 46. PREPARED BY	Resort style porch acr triangular brackets un	oss south features casement windows; der eaves.	MUST BE PROVIDED
5. SOURCES OF INFORMATION 46. PREPARED BY	,	ND OUTBUILDINGS	
to analiars at the aumulian	Garage on SW appears t	o be contemporary of bldg. concrete sidew	əlk on north ənd west.
on site inspection 47. ORGANIZATION			LM-P

	Sketch map of location	Site No.	
			1
Section	Township	Rance	

	1	N .		
Indicate part of section included in sketch map.			-	
			·	
W			•	E
l		3		








MISSOURI OFFICE OF HISTORIC PRESERVATION TA-AS-011-176 ARCHITECTURAL/HISTORIC INVENTORY SURVEY FORM 4. PRESENT LOCAL NAME(S) OR DESIGNATION(S) I. NO. ₹ Holiday Court 2. COUNTY Taney 5. OTHER NAME(S) 3. LOCATION OF NEGATIVES COS 6. SPECIFIC LEGAL LOCATION 16. THEMATIC CATEGORY 28. NO. OF STORIES 2 TOWNSHIP_ _ RANGE_ SECTION YES K tourism/resort 29. BASEMENT ? IF CITY OR TOWN, STREET ADDRESS NO (IT. DATE(S) OR PERIOD 30. FOUNDATION MATERIAL <u>Larkspur Ave</u> c.1950 7. CITY OR TOWN IF RURAL Rockaway Beach IF RURAL , VICINITY IS. STYLE OR DESIGN vernacular 31. WALL CONSTRUCTION frame 19. ARCHITECT OR ENGINEER 8. DESCRIPTION OF LOCATION 32. ROOF TYPE AND MATERIAL hip/asphalt 20. CONTRACTOR OR BUILDER Bldg. faces east: entrance 33. NO. OF BAYS FRONT SIDE on east. 21. ORIGINAL USE, IF APPARENT PRESENT LOCAL NAME(S) 34. WALL TREATMENT summer home stucco 22. PRESENT USE motel office/residence 35. PLAN SHAPE CHANGES 23. OWNERSHIP PUBLIC (ADDITION (X) (EXPLAIN IN PRIVATE(X) ALTERED (NO. 42) MOVED (24. OWNER'S NAME AND ADDRESS IF KNOWN 37. CONDITION INTERIOR 9. COORDINATES UTM EXTERIOR_GOOD LAT LONG 25. OPEN TO PUBLIC? YES(36. PRESERVATION UNDERWAY ? YES (DESIGNATION(S) NO(X) SITE () STRUCTURE (NO (Y) 10. BUILDING (X) OBJECT (26. LOCAL CONTACT PERSON OR ORGANIZATION YES() 39. ENDANGERED? BY WHAT ? IZ. IS IT ELIGIBLE? II. ON NATIONAL REGISTER ? YES () NO (X) YES (X) NO (_Y) NO (27. OTHER SURVEYS IN WHICH INCLUDED 14. DISTRICT YES (40. VISIBLE FROM YES (X) IS. PART OF ESTAB. YES (POTENTIAL? NO(X) NO (X) PUBLIC ROAD ? NO (15. NAME OF ESTABLISHED DISTRICT 41. DISTANCE FROM AND FRONTAGE ON ROAD 70' 42. FURTHER DESCRIPTION OF IMPORTANT FEATURES **PHOTO** Resort-style sun porch with windows on east, south and west, MUST now partially obscured by chimney on south. West entrance has rock ornamentation surrounding entry steps. Addition on BE north possible on south. PROVIDED 43. HISTORY AND SIGNIFICANCE 44. DESCRIPTION OF ENVIRONMENT AND OUTBUILDINGS Detached 2-car garage to south; motel units to east, attached by breezeway 46. PREPARED BY 45. SOURCES OF INFORMATION on site inspection 47. ORGANIZATION Kalen & Morrow RETURN THIS FORM WHEN COMPLETED TO: OFFICE OF HISTORIC PRESERVATION 48. DATE 49. REVISION DATE(S) P.O. BOX 176 11-89

Sketch map of location	Site No.

Section	Township	Range	

N					_
Indicate part of section included in sketch map.		-			
			·		
W					E
-				į	

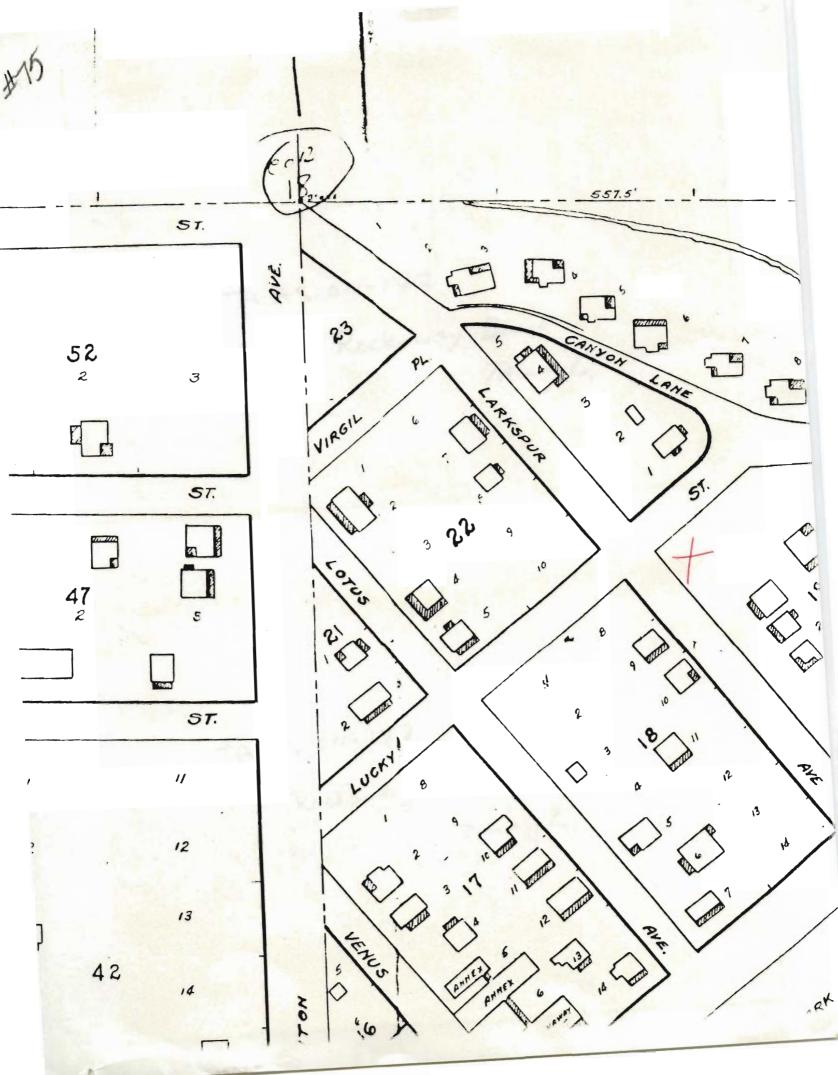




1. NO. 75	4. PRESENT LOCAL NAME(S) OR DESIGNATION(S)		- - 8
2. COUNTY Taney	Reynolds Roost		٥
3. LOCATION OF	5. OTHER NAME(S)		
NEGATIVES COS 8. SPECIFIC LEGAL LOCATION	IS. THEMATIC CATEGORY	28. NO. OF STORIES	- 2
TOWNSHIP RANGE SECTION_	tourism/resort	29. BASEMENT? YES ()	
IF CITY OR TOWN, STREET ADDRESS Larkspur Ave.	17. DATE(\$) OR PERIOD C.1940's	NO (X)	COUNT
7. CITY OR TOWN BEACH VICINITY	IB. STYLE OR DESIGN Vernacular		ngs 🕽
8. DESCRIPTION OF LOCATION	19. ARCHITECT OR ENGINEER	frame 32.ROOF TYPE AND MATERIAL	Į
Fldg. faces south on corn	20. CONTRACTOR OR BUILDER	gable & hip/asphalt	<u>_</u>
lot; entrance to west	21. ORIGINAL USE, IF APPARENT	FRONT SIDE	
	summer cabin	34. WALL TREATMENT WOOD	RESE
	22. PRESENT USE residence	35. PLAN SHAPE PECT	3
	23. OWNERSHIP PUBLIC () PRIVATE (X)	(EXPLAIN IN NO. 42)	PRESENT LOCAL NAME(S)
	24. OWNER'S NAME AND ADDRESS IF KNOWN	MOVED ()	Ž Ž
9. COORDINATES UTM		INTERIOR	E(S) OR
LONG	25. OPEN TO PUBLIC? YES() NO(X)		
	DECT () 26. LOCAL CONTACT PERSON OR ORGANIZATION YES (X)		DESIGNATION(S)
REGISTER ? NO (X) ELIGIBLE ?	NO() 27. OTHER SURVEYS IN WHICH INCLUDED	neglect	Ş
13. PART OF ESTAB. YES () 14. DISTRICT POTENTIAL 1	YES(X) MO()	40. VISIBLE FROM YES (X) PUBLIC ROAD ? NO ()	9
IS. NAME OF ESTABLISHED DISTRICT	<u>-</u>	41. DISTANCE FROM AND FRONTAGE ON ROAD	
42. FURTHER DESCRIPTION OF IMPORTANT	FEATURES		٥
Hip roof portion features Foundation pilings concea	flaring, Japanesque-style eaves.	PHOTO MUST	ОТНЕЯ
			3
		PROVIDED	NAME (S)
43. HISTORY AND SIGNIFICANCE			
			i
			-
			. TOWNSHIP
			3
			•
			┢──
44. DESCRIPTION OF ENVIRONMENT AND			RANGE
Wand had a second	rustic wood pole fence		*
Yard bordered on north by			
Yard bordered on north by 45. Sources of Information		46. PREPARED BY	<u> </u>
	· · · · · · · · · · · · · · · · · · ·	46. PREPARED BY LM-P 47. ORGANIZATION K&M	SECTION

	Sketch map of location	Site No	
		_	
Section	Township	Range	

N					_
Indicate part of section included in sketch map.		•			
	;				
W				.,	E
			3		







MISSOURI OFFICE OF HISTORIC **PRESERVATION** ARCHITECTURAL/HISTORIC INVENTORY SURVEY FORM TA. AS-011-178 4. PRESENT LOCAL NAME(S) OR DESIGNATION(S) I. NO. 73 중 2. countyney 5 OTHER NAME(S) 3. LOCATION OF COS house NEGATIVES 16. THEMATIC CATEGORY tourism/resort 6. SPECIFIC LEGAL LOCATION 28. NO. OF STORIES TOWNSHIP_ RANGE SECTION YES (X) 29. BASEMENT ? COUNTY IF CITY OR TOWN, STREET ADDRESS 7. DATE(S) OR PERIOD NO() Lotus Ave. c.1925 30. FOUNDATION MATERIAL 7. CITY OR TOWN IF RURAL, VICINITY IS. STYLE OR DESIGN concrete? Rockaway Beach 31. WALL CONSTRUCTION vernacular 19. ARCHITECT OR ENGINEER frame 8. DESCRIPTION OF LOCATION 32. ROOF TYPE AND MATERIAL saltbox/asphalt 20. CONTRACTOR OR BUILDER Bldg. faces south: entrance 33. NO. OF BAYS on west. FRONT SIDE 21. ORIGINAL USE, IF APPARENT PRESENT LOCAL summer home 34. WALL TREATMENT rock/wood 22. PRESENT USE 35. PLAN SHAPE rect residence CHANGES (EXPLAIN IN 23. OWNERSHIP PUBLIC () 36. ADDITION (X) PRIVATE (X) ALTERED () NO. 42) MOVED (24. OWNER'S NAME AND ADDRESS IF KNOWN 37. CONDITION INTERIOR 9. COORDINATES UTM good EXTERIOR LAT LONG 36. PRESERVATION 25. OPEN TO PUBLIC? YES(YES (DESIGNATION(S) NO (X) NO(X) SITE () STRUCTURE (BUILDING (X) OBJECT () 26. LOCAL CONTACT PERSON OR ORGANIZATION YES (39. ENDANGERED? BY WHAT ? IZ. IS IT NO (X ON NATIONAL YES () YES (X) REGISTER ? NO (X) NO (27. OTHER SURVEYS IN WHICH INCLUDED DISTRICT YES (X)
POTENTIAL ? NO () VISIBLE FROM PUBLIC ROAD ? YES (X) YES (PART OF ESTAB. HIST. DISTRICT ? NO (X) NO (15. NAME OF ESTABLISHED DISTRICT 41. DISTANCE FROM AND FRONTAGE ON ROAD 50' 42. FURTHER DESCRIPTION OF IMPORTANT FEATURES **PHOTO** Additions: second story, with exterior fireplace extended upward MUST entry steps and deck on west; structural addition on north. RF PROVIDED 43. HISTORY AND SIGNIFICANCE Original rockwork remains on exterior basement walls, worked in random ashlar pattern of squared stone with flat arches above windows. 44. DESCRIPTION OF ENVIRONMENT AND OUTBUILDINGS

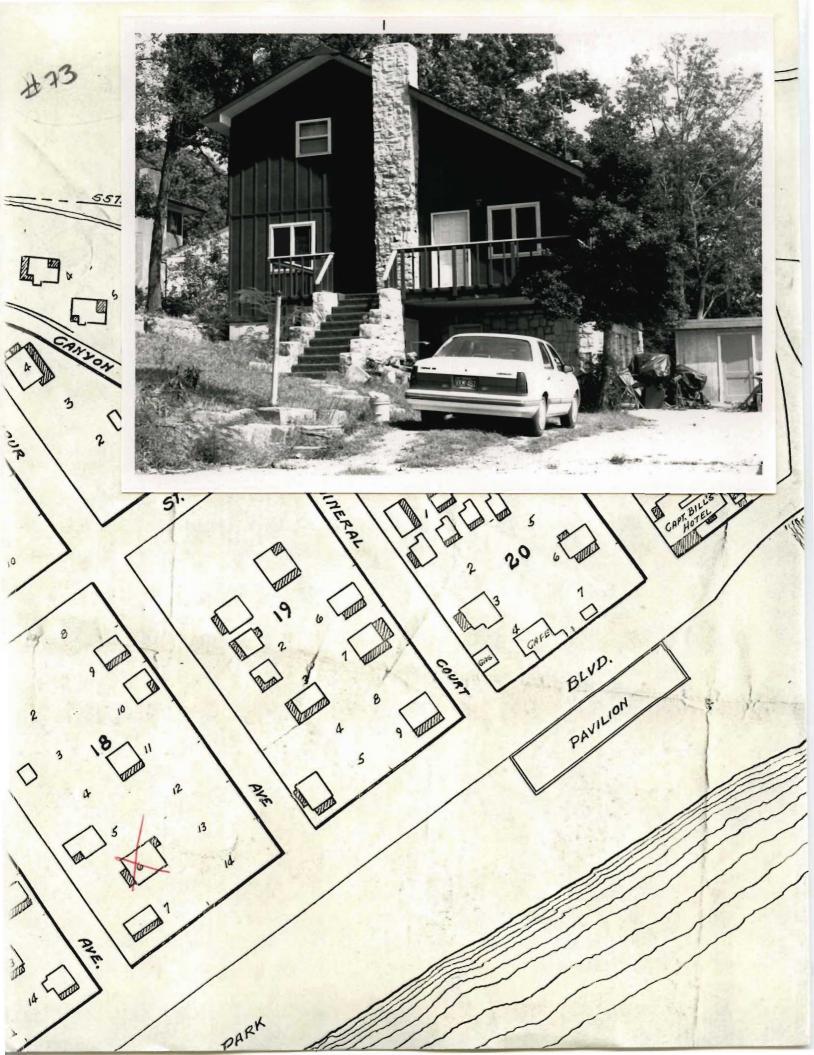
Lot bordered by rock retaining walls on north and south; driveway outlined with rock wall. Storage bldg. on south. 46. PREPARED BY 45. SOURCES OF INFORMATION I.M-Pon site inspection 47. ORGANIZATION K&M RETURN THIS FORM WHEN COMPLETED TO: OFFICE OF HISTORIC PRESERVATION 48. DATE 49. REVISION DATE(S) P.O. BOX 176 ..

Sketch map of location	etch m	ap of I	location
------------------------	--------	---------	----------

Rite	Al-		

		•	1
Section	Township	Range	

]	N		_
		·	
		·	F
		N	





AISSOURI OFFICE OF HISTORIC PRESERVATION

7A-AS-011-179 RCHITECTURAL/HISTORIC INVENTORY SURVEY FORM 4. PRESENT LOCAL NAME(S) OR DESIGNATION(S) 70 8 COUNTY Taney 5. OTHER NAME(S) LOCATION OF COS stene cabin NEGATIVES 16. THEMATIC CATEGORY tourism/resort 28. NO. OF STORIES SPECIFIC LEGAL LOCATION TOWNSHIP_ RANGE SECTION 29. BASEMENT? YES (X) COUNTY IF CITY OR TOWN, STREET ADDRESS NO () DATE(S) OR PERIOD Lotus Ave. c.1930 30. FOUNDATION MATERIAL concrete? IF RURAL, VICINITY CITY OR TOWN IS. STYLE OR DESIGN vernacular 31. WALL CONSTRUCTION frame 19. ARCHITECT OR ENGINEER . DESCRIPTION OF LOCATION 32. ROOF TYPE AND MATERIAL 20. CONTRACTOR OR BUILDER hip/asphalt Bldg. faces south; entrance 33. NO. OF BAYS on west FRONT SIDE 21. ORIGINAL USE, IF APPARENT SUMMER home PRESENT LOCAL 34. WALL TREATMENT flagstone 22. PRESENT USE appears vacant 35. PLAN SHAPE rect 23. OWNERSHIP PUBLIC (36. CHANGES ADDITION (X (EXPLAIN IN PRIVATE(X) ALTERED (NO. 42) MOVED (NAME(S) 24. OWNER'S NAME AND ADDRESS IF KNOWN 37. CONDITION INTERIOR 9. COORDINATES UTM EXTERIOR __poor LAT 8 LONG 25. OPEN TO PUBLIC? YES (38. PRESERVATION UNDERWAY ? YES (DESIGNATION(S) NO (... NO (SITE () STRUCTURE (10. YES (X) BUILDING (X) OBJECT () 26. LOCAL CONTACT PERSON OR ORGANIZATION 39. ENDANGERED? BY WHAT ? II. ON NATIONAL YES () 12. IS IT YES (X) NO (REGISTER ? neglect NO (X) NO () 27. OTHER SURVEYS IN WHICH INCLUDED 40. VISIBLE FROM PUBLIC ROAD ? YES (XC) 14. DISTRICT YES (X) YES () 13. PART OF ESTAB. POTENTIAL? NO (HIST. DISTRICT ? NO (x) NO (DISTANCE FROM AND FRONTAGE ON ROAD 15. NAME OF ESTABLISHED DISTRICT 10' 42. FURTHER DESCRIPTION OF IMPORTANT FEATURES **PHOTO** OTHER Resort-style porch on south. Screened-in porch added to east MUST subsequent to construction; that addition adorned with lattice board. BE PROVIDED 43. HISTORY AND SIGNIFICANCE Depth of windows gives rock veneer the appearance of having been applied subsequent to construction. TOWNSHIP 44. DESCRIPTION OF ENVIRONMENT AND OUTBUILDINGS Portable storage bldg. on east. 46. PREPARED BY 45. SOURCES OF INFORMATION LM-P 47. ORGANIZATION K&M on site inspection

RETURN THIS FORM WHEN COMPLETED TO: OFFICE OF HISTORIC PRESERVATION

P.O. BOX 176

48. DATE 49. REVISION DATE(S) 11-89

	Sketch map of location	Site No.	
Section	. Township	Range	

on section 2 poseti		7	V		
Indicate part of section included in sketch map.					
W				÷	·
-	;		-		
l		5			•



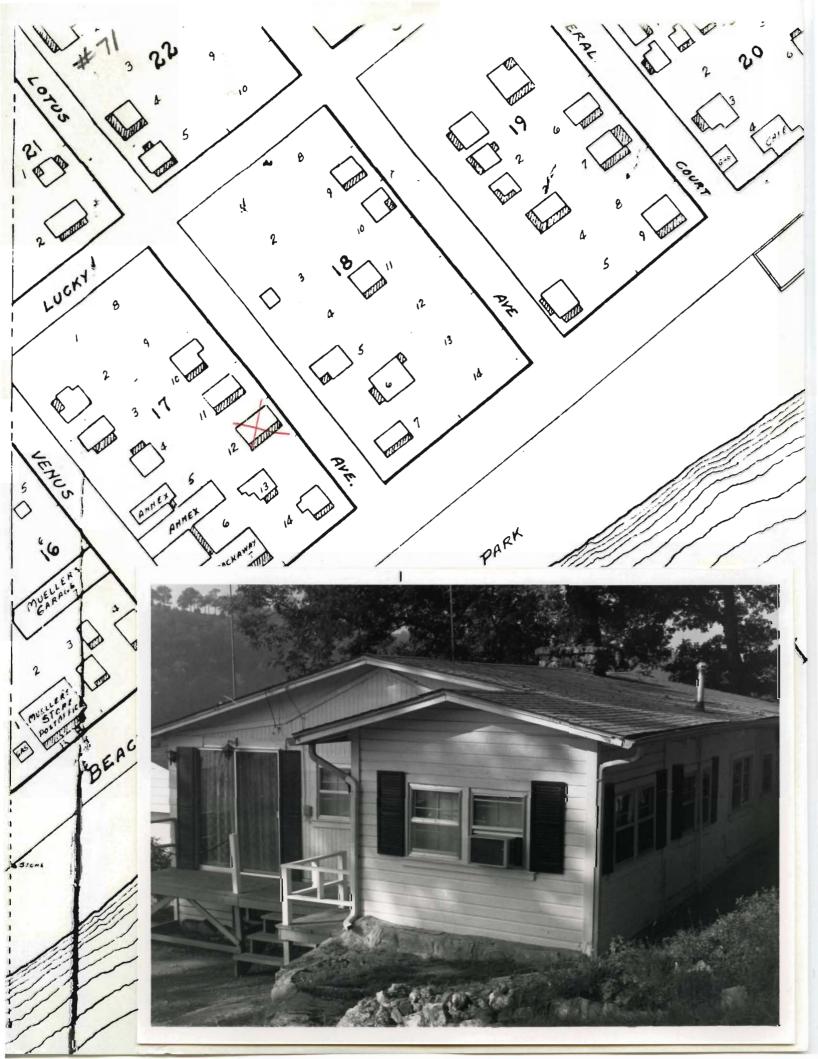




No. 71	4. PRESENT LOCAL NAME(S) OR DESIGNATION(S)		
. county Taney	5. OTHER NAME(S)		Ģ
LOCATION OF		i .	
NEGATIVES COS	cabin/house	28. NO. OF STORIES	<u>,,</u>
TOWNSHIP RANGE SECTION IF CITY OR TOWN, STREET ADDRESS	tourism/resort	29. BASEMENT? YES () NO (x)	င်
108 Lotus Ave.	17. DATE(\$) OR PERIOD c.1930	30. FOUNDATION MATERIAL	COUNTY
CITY OR TOWN IF RURAL, VICINITY	IS. STYLE OR DESIGN	concrete?	
Rockaway Beach DESCRIPTION OF LOCATION	vernacular 19. ARCHITECT OR ENGINEER	31. WALL CONSTRUCTION frame	
. DESCRIPTION OF EUCATION		32. ROOF TYPE AND MATERIAL gable/asphalt	
	20. CONTRACTOR OR BUILDER	33. NO. OF BAYS	_
Bldg. faces south with pri	Eli olloniae oce, il all'alle	FRONT SIDE	, . P
entrance on east	summer home	34. WALL TREATMENT wood	RESE
	residence	35. PLAN SHAPE rect	7
	23. OWNERSHIP PUBLIC() PRIVATE(x)	(EXPLAIN IN	PRESENT LOCAL
	24. OWNER'S NAME AND ADDRESS	NO. 42) ALTERED () MOVED ()	5
<u> </u>	IF KNOWN	37. CONDITION *	NAME (S)
COORDINATES UTM	·	EXTERIOR good	
LONG	25. OPEN TO PUBLIC? YES()	36. PRESERVATION YES ()	8
D. SITE() STRUCTU Building() OBJE	RE() NO(X))E3IG
I. ON NATIONAL YES () IZ. IS IT Y	ES (X)	39. ENDANGERED? YES() BY WHAT? NO(X)	DESIGNATION(S)
	NO() 27. OTHER SURVEYS IN WHICH INCLUDED	to Maio S Spott MEG (W	NO NO
B. PART OF ESTAB. YES () 14. DISTRICT NOTES. NO ($_{ m X}$) 14. DISTRICT NOTES.	MO()	40. VISIBLE FROM YES (X) PUBLIC ROAD ? NO ()	
5. NAME OF ESTABLISHED DISTRICT		41. DISTANCE FROM AND FRONTAGE ON ROAD	
2. FURTHER DESCRIPTION OF IMPORTANT	FEATURES	10'	9
Addition on west and east		PHOTO	OTHER
Addition on west and east		MUST	5
	(x,y) = (x,y) + (x,y	BE	NAME (S)
		PROVIDED	(8)
43. HISTORY AND SIGNIFICANCE	Co Company was not as being		
appears to be expansion of	a former resort cabin		
		·	HENMOT
			į
		i	v
4. DESCRIPTION OF ENVIRONMENT AND	DUTBUILDINGS		RANGE
Property bordered on south	and east by rock retaining wall, terra	aced with two others	Ã
	ng.		
extending east from buildi			
extending east from buildi		46. PREPARED BY LM-P	
			SECTION

	Skatch just of jocation	Office 140.	-
		•	
		i	
Section	Township	Range	

	 1	N	_
Indicate part of section included in sketch map.	-		
W		·	E
Į.		<u> </u>	



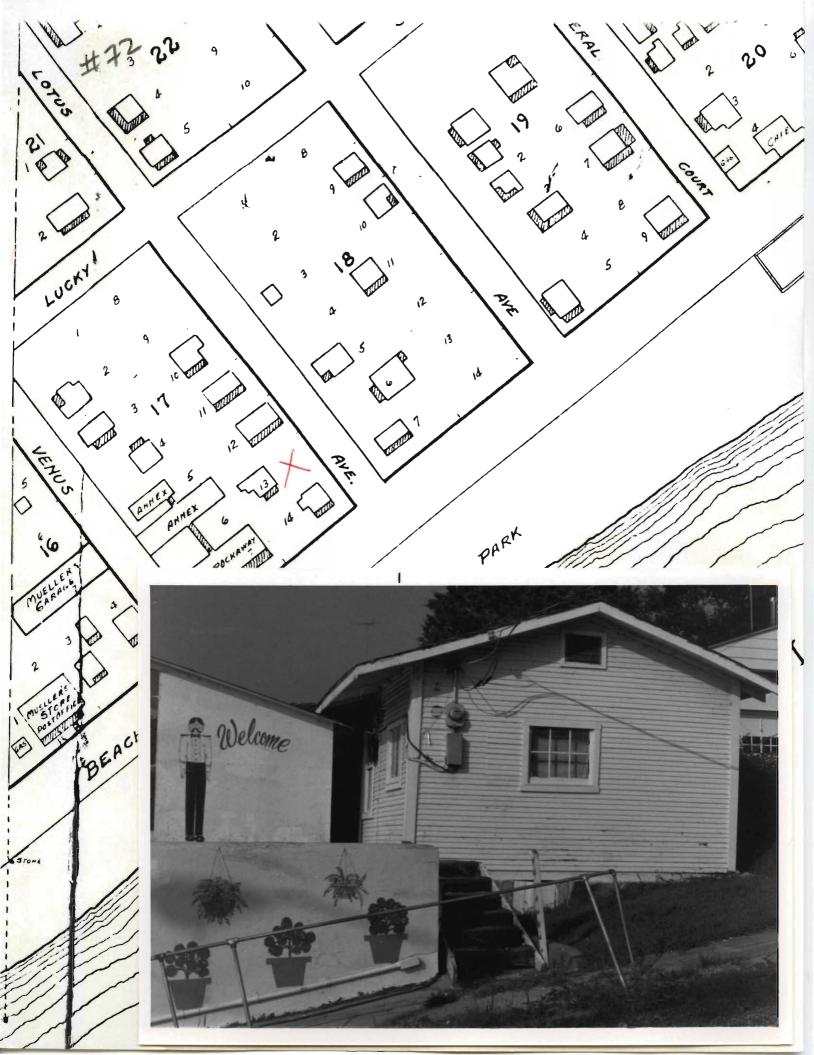


. NO.	4. PRESENT LOCAL NAME(S) OR DESIGNATION(S)	
. COUNTY		
Taney	5. OTHER NAME(S)	·
. LOCATION OF NEGATIVES	W.L. Barde's Cottages	
SPECIFIC LEGAL LOCATION TOWNSHIP RANGE SECTION	I6. THEMATIC CATEGORY tourism/resort	28. NO. OF STORIES
IF CITY OR TOWN, STREET ADDRESS Lotus Ave.	i7. DATE(\$) OR PERIOD late 1930's	29. BASEMENT ? YES () NO(X) 30. FOUNDATION MATERIAL
CITY OR TOWN IF RURAL, VICINITY Rockaway Beach	is. STYLE OR DESIGN vernacular	concrete 31. WALL CONSTRUCTION frame
DESCRIPTION OF LOCATION	19. ARCHITECT OR ENGINEER	32. ROOF TYPE AND MATERIAL
	20. CONTRACTOR OR SUILDER	gable/asphalt
Bldg. faces south; primar	21. ORIGINAL USE, IF APPARENT	33. NO. OF BAYS FRONT SIDE
entrance is on south but	oummon ooffore	34. WALL TREATMENT
only usable entrance is o	n west 22. PRESENT USE storage	wood 35. PLAN SHAPE rect
	23. OWNERSHIP PUBLIC (PRIVATE () 36. CHANGES ADDITION ()
	24. OWNER'S NAME AND ADDRESS	MOVED()
COORDINATES UTM	Millie Willis 110 Lotus Ave	IN LEWION
LAT		EXTERIOR_fair
LONG SITE () STRUCT	25. OPEN TO PUBLIC? YES(AMINE CHILLY A
	ECT () 26. LOCAL CONTACT PERSON OR ORGANIZATIO	ON 39. ENDANGERED? YES()
ON NATIONAL YES () 12. IS IT REGISTER?	YES(X) NO() 27. OTHER SURVEYS IN WHICH INCLUDED	BY WHAT? NO (X)
	YES (X)	40. VISIBLE FROM YES (X) PUBLIC ROAD ?
NAME OF ESTABLISHED DISTRICT		41. DISTANCE FROM AND FRONTAGE ON ROAD
	·	10'
2. FURTHER DESCRIPTION OF IMPORTANT	FEATURES	РНОТО
Narrow, horizontal wood s	iding. Foundation covered with stone	MUST
veneer.		
·		PROVIDED
		PROVIDED
3. HISTORY AND SIGNIFICANCE		
	Pards. Purchases circa 1054 along w	ith two adjoining bldgs
Bldg. originally owned by	zorace raremobes circo 1994, brong w.	TON OWO DU OTHING DIUGO.
Bldg. originally owned by by Millie Willis and her n	now deceased husband. They used it as	a rental; it has been
Bldg. originally owned by by Millie Willis and her n	now deceased husband. They used it as ox. 20 years. Barde began resort busin	a rental; it has been
Bldg. originally owned by by Millie Willis and her n	now deceased husband. They used it as	a rental; it has been
Bldg. originally owned by by Millie Willis and her n	now deceased husband. They used it as	a rental; it has been
Bldg. originally owned by by Millie Willis and her n	now deceased husband. They used it as	a rental; it has been
Bldg. originally owned by by Millie Willis and her a used for storage for appropriate the storage for approximately approximatel	now deceased husband. They used it as ox. 20 years. Barde began resort busin	a rental; it has been ness here c. 1928.
Bldg. originally owned by by Millie Willis and her was used for storage for approved the storage	now deceased husband. They used it as ox. 20 years. Barde began resort busing outpullings a gift shop, was extended north to with	a rental; it has been ness here c. 1928.
Bldg. originally owned by by Millie Willis and her used for storage for approused for storage for approused. 4. DESCRIPTION OF ENVIRONMENT AND Bldg. to south originally	now deceased husband. They used it as ox. 20 years. Barde began resort busin	a rental; it has been ness here c. 1928.
Bldg. originally owned by by Millie Willis and her used for storage for approused for storage for approused. 4. DESCRIPTION OF ENVIRONMENT AND Bldg. to south originally	now deceased husband. They used it as ox. 20 years. Barde began resort busing outpullings a gift shop, was extended north to with	thin a few feet of
Bldg. originally owned by by Millie Willis and her mused for storage for approach. 4. DESCRIPTION OF ENVIRONMENT AND Bldg. to south originally cottage front by the William	now deceased husband. They used it as ox. 20 years. Barde began resort busing outpullings a gift shop, was extended north to with	a rental; it has been ness here c. 1928.

	Sketch map of location	Site No.	
Section	Township	Range	
Indicate the chief topographicsing the site area with dotted lidditional pages.	cal features, such as streams and elevations. A ne. Note scale of map and portion of section	included in sketch map. Inc	ls. Indicate the site location b lude drawings, photographs, e
		N ·	
ate part of on included in h map.			
			·
w			
		. :	
-			

Notes:

S





MISSOURI OFFICE OF HISTORIC PRESERVATION ARCHITECTURAL/HISTORIC INVENTORY SURVEY FORM TA-AS-011-182 4. PRESENT LOCAL NAME(S) OR DESIGNATION(S) I. NO. 30 Va-Ka-Shun Resort 중 2. COUNTY Taney 5. OTHER NAME(S) 3. LOCATION OF NEGATIVES COS 28. NO. OF STORIES 6. SPECIFIC LEGAL LOCATION 16. THEMATIC CATEGORY TOWNSHIP RANGE SECTION tourism/resort 29. BASEMENT? YES (COUNTY IF CITY OR TOWN, STREET ADDRESS NO(X) 7. DATE(S) OR PERIOD 30 FOUNDATION MATERIAL Lotus Street c.1950's 7. CITY OR TOWN IF RURAL , VICINITY IS. STYLE OR DESIGN concrete 31. WALL CONSTRUCTION Rockaway Beach vernacular cement block 19. ARCHITECT OR ENGINEER 8. DESCRIPTION OF LOCATION 32, ROOF TYPE AND MATERIAL 20. CONTRACTOR OR BUILDER stairsten/asphalt Bldg. faces west 33. NO. OF BAYS SIDE FRONT 21. ORIGINAL USE, IF APPARENT motel 34. WALL TREATMENT 22. PRESENT USE none 35. PLAN SHAPE rect motel LOC AL 23. OWNERSHIP PUBLIC (36. CHANGES (EXPLAIN IN ADDITION (PRIVATE(X) ALTERED (NO. 42) MOVED (NAME(S) 24. OWNER'S NAME AND ADDRESS IF KNOWN 37. CONDITION INTERIOR. COORDINATES UTM EXTERIOR good LAT LONG 25. OPEN TO PUBLIC? YES (36. PRESERVATION UNDERWAY ? YES (DESIGNATION(S) NO(X) NO (X) 10 SITE (STRUCTURE (BUILDING (X) OBJECT (26. LOCAL CONTACT PERSON OR ORGANIZATION 39. ENDANGERED? YES (BY WHAT ? YES () YES (X) ON NATIONAL NO (X) 12. IS IT ELIGIBLE? REGISTER ? NO (X) NO (27. OTHER SURVEYS IN WHICH INCLUDED YES (X) 14. DISTRICT YES() POTENTIAL? NO(X) 40. VISIBLE FROM PUBLIC ROAD? 13. PART OF ESTAB. YES (1 HIST. DISTRICT ? NO (NO (41. DISTANCE FROM AND 15 NAME OF ESTABLISHED DISTRICT FRONTAGE ON ROAD 60' 42 FURTHER DESCRIPTION OF IMPORTANT FEATURES **PHOTO** MUST BE PROVIDED 43, HISTORY AND SIGNIFICANCE apparently a long time open space prior to construction of the motel.

44. DESCRIPTION OF ENVIRONMENT AND OUTBUILDINGS

swimming pool at SW corner of lot that slopes south toward the lake; driveway enters from two streets.

P.O. BOX 176

45. SOURCES OF INFORMATION

on site inspection

RETURN THIS FORM WHEN COMPLETED TO: OFFICE OF HISTORIC PRESERVATION

46. PREPARED BY

LM-P

47. ORGANIZATION

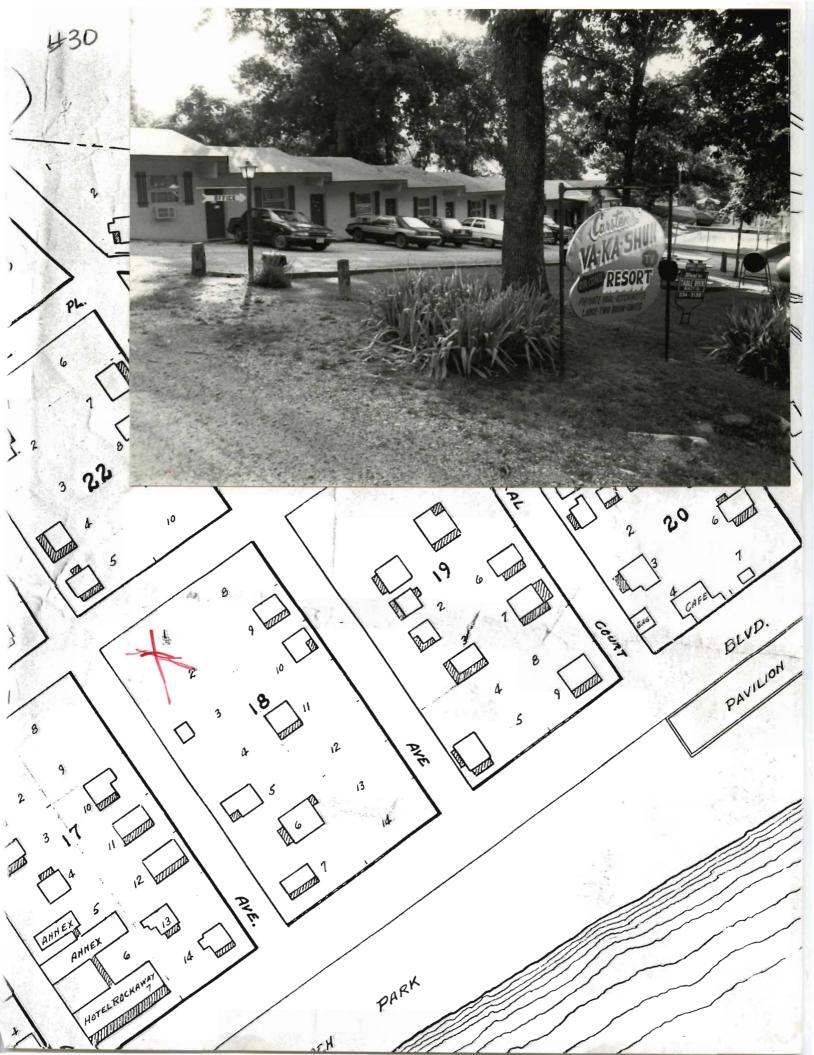
Kalen & Morrow

48. DATE | 49. REVISION DATE(S)

	Sketch map of location	Site No.		
Section	Township	Range		
Indicate the chief topographic enclosing the site area with dotted lin on additional pages.	al features, such as streams and elevations. A se. Note scale of map and portion of section	included in sketch map. Inc	ls. Indicate the site location lude drawings, photographs) by i, etc.
		N		_
Indicate part of section included in sketch map.				
		·		
w		<u>ļ</u>		E

Notes:

S





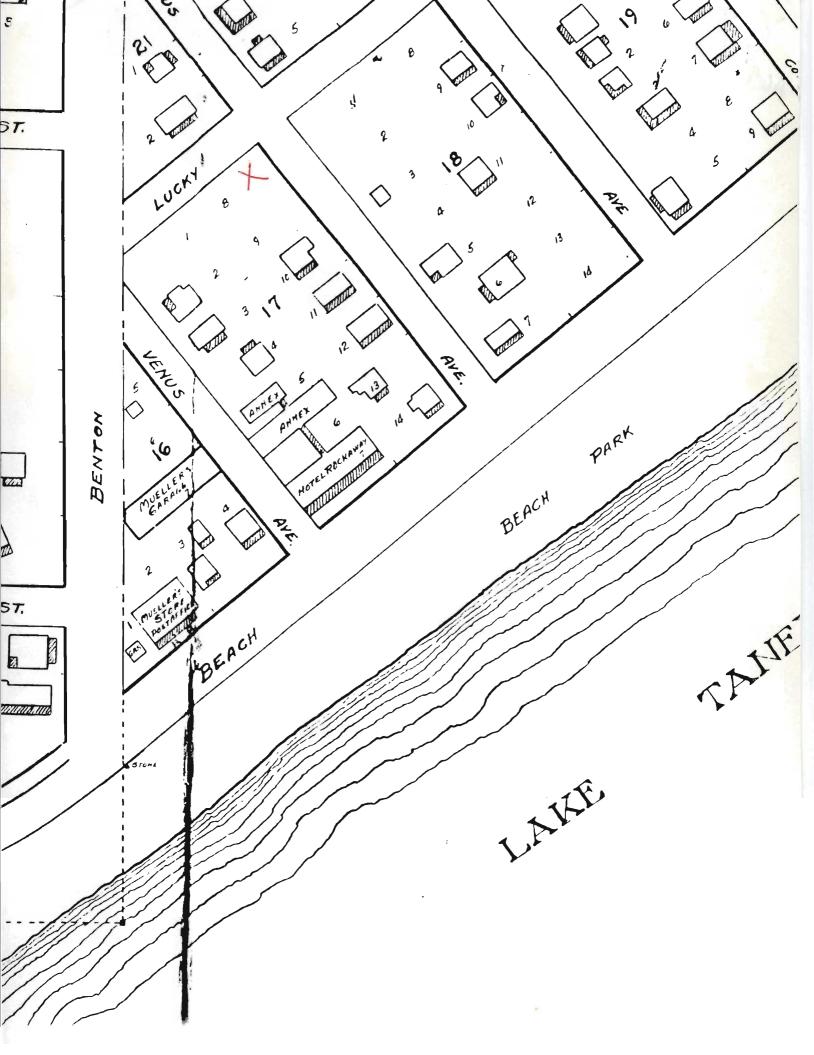
MISSOURI OFFICE OF HISTORIC PRESERVATION TA-AS-011-183 ARCHITECTURAL/HISTORIC INVENTORY SURVEY FORM 4. PRESENT LOCAL NAME(S) OR DESIGNATION(S) I. NO. 69 ₹ Long 2. COUNTY Tanev 5. OTHER NAME(S) 3. LOCATION OF COS NEGATIVES 6. SPECIFIC LEGAL LOCATION 16. THEMATIC CATEGORY 28. NO. OF STORIES TOWNSHIP_ _ RANGE. SECTION t<u>ourism/resort</u> 29. BASEMENT ? YES (IF CITY OR TOWN, STREET ADDRESS NO(X) IT. DATE(S) OR PERIOD 302 Lucky St. c.1945? 30. FOUNDATION MATERIAL 7. CITY OR TOWN IF RU Rockaway Beach concrete IF RURAL, VICINITY 18. STYLE OR DESIGN vern**e**cular 31. WALL CONSTRUCTION frame 19. ARCHITECT OR ENGINEER 8. DESCRIPTION OF LOCATION 32. ROOF TYPE AND MATERIAL gable/asphalt 20. CONTRACTOR OR BUILDER Bldg. faces north on corner lot. 33. NO. OF BAYS FRONT SIDE 21. ORIGINAL USE, IF APPARENT summer cabin PRESENT LOCAL NAME(S) 34. WALL TREATMENT wood 22. PRESENT USE residence 35. PLAN SHAPE rect 23. OWNERSHIP PUBLIC (36. CHANGES ADDITION ((EXPLAIN IN PRIVATE(X) ALTERED (NO. 42) MOVED (24. OWNER'S NAME AND ADDRESS IF KNOWN 37. CONDITION INTERIOR 9. COORDINATES UTM good LAT EXTERIOR. ဓ္က LONG 38. PRESERVATION UNDERWAY ? 25. OPEN TO PUBLIC? YES(YES (DESIGNATION(S) NO(X) NO (X) SITE () STRUCTURE (10. BUILDING (X) OBJECT (26. LOCAL CONTACT PERSON OR ORGANIZATION 39. ENDANGERED? YES() BY WHAT ? NO (X) II. ON NATIONAL REGISTER 7 YES () 12. IS IT YES (x) NO (X) NO (27. OTHER SURVEYS IN WHICH INCLUDED YES (X 40. VISIBLE FROM PUBLIC ROAD? 14. DISTRICT YES (X) 13. PART OF ESTAB. YES (POTENTIAL? NO (HIST. DISTRICT ? NO (X) NO (15. NAME OF ESTABLISHED DISTRICT 41. DISTANCE FROM AND FRONTAGE ON ROAD 10' 42. FURTHER DESCRIPTION OF IMPORTANT FEATURES D110-0 North entrance steps bordered by low, stepped, rock walls: found-MUST ation has fieldstone veneer. Resort-style porch on south: fieldstone bordered entry steps on west and north. BE PROVIDED 43. HISTORY AND SIGNIFICANCE 44. DESCRIPTION OF ENVIRONMENT AND OUTBUILDINGS Portable storage bldg. on south; low rock retaining wall borders street on north.

46. PREPARED BY 45. SOURCES OF INFORMATION LM-P on site inspection 47. ORGANIZATION K&M RETURN THIS FORM WHEN COMPLETED TO: OFFICE OF HISTORIC PRESERVATION P.O. BOX 176

48. DATE 49. REVISION DATE(S)

	Sketch map of location	Site No	
Section	Township	Range	

	 1	N	
Indicate part of section included in sketch map.	-		
W			E
-			





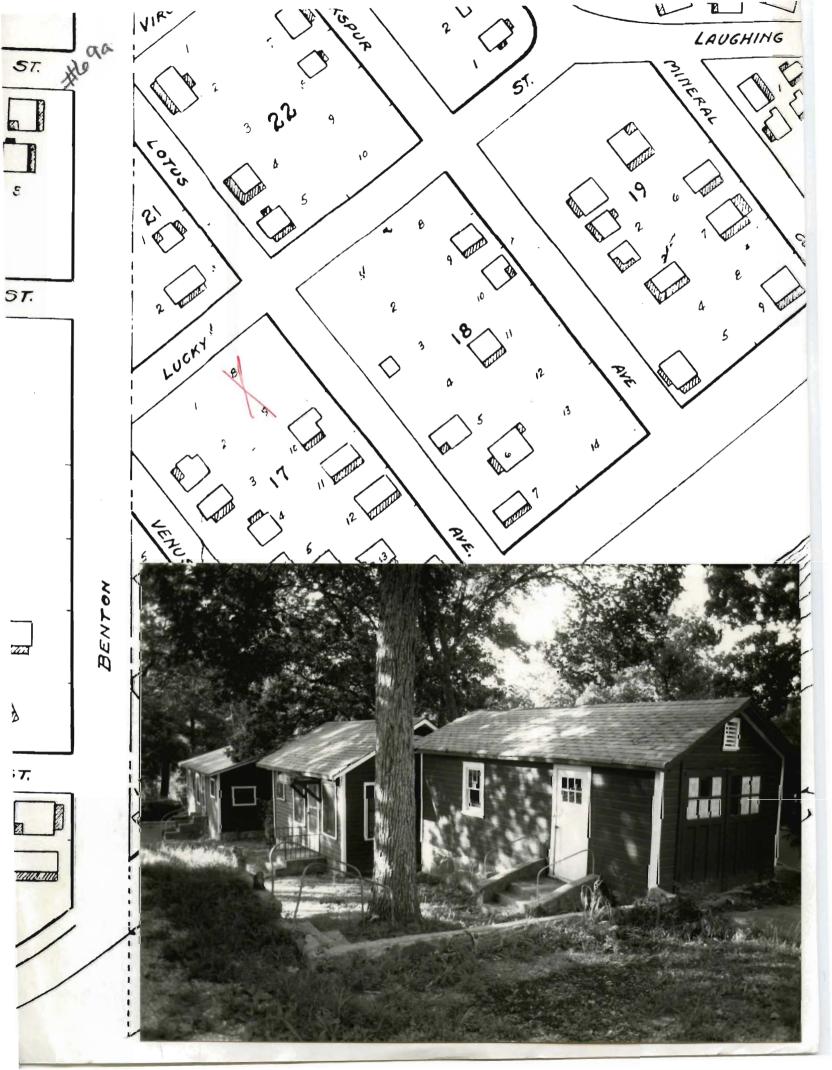


COUNTY Taney LOCATION OF COS SPECIFIC LEGAL LOCATION TOWNSHIP RANGE SECTION IF CITY OR TOWN, STREET ADDRESS	5. OT	HER NAME(S)		₩0.
LOCATION OF COS SPECIFIC LEGAL LOCATION TOWNSHIP RANGE SECTION IF CITY OR TOWN, STREET ADDRESS	3. 01	HER MAME(3)		
SPECIFIC LEGAL LOCATION TOWNSHIP RANGE SECTION IF CITY OR TOWN, STREET ADDRESS		garage/cabins	•	
TOWNSHIP RANGE SECTION				2.
		16. THEMATIC CATEGORY tourism/resort	28. NO. OF STORIES 1 29. BASEMENT? YES()	
Lucky St.		17. DATE(S) OR PERIOD	NO(X)	COUNTY
·		18. STYLE OR DESIGN	30. FOUNDATION MATERIAL concrete	7
city or town if RURAL, VICINITY Rockaway Beach		vernacular	31. WALL CONSTRUCTION	
. DESCRIPTION OF LOCATION		19. ARCHITECT OR ENGINEER	frame 32.ROOF TYPE AND MATERIAL	
		20. CONTRACTOR OR BUILDER	gable/ a sphalt	
Bldg. faces north; p	rimary		33. NO. OF BAYS FRONT SIDE	*
entrance on east.		21. ORIGINAL USE, IF APPARENT garage	34. WALL TREATMENT	PRE
		22. PRESENT USE	wood	SENI
		garage 23. OWNERSHIP PUBLIC()	35. PLAN SHAPE rect 36. CHANGES ADDITION()	ا د دو
		PRIVATE (X)	(EXPLAIN IN NO. 42) ALTERED ()	ÇĄL
		24. OWNER'S NAME AND ADDRESS IF KNOWN	MOVED()	N A
9. COORDINATES UTM		T KNOWN	37. CONDITION	PRESENT LOCAL NAME(S)
LAT			EXTERIOR good	OR
LONG	TUDE ()	25. OPEN TO PUBLIC? YES() NO($_{ m X}$)	38. PRESERVATION YES () UNDERWAY? NO (X)	
	TURE()	26. LOCAL CONTACT PERSON OR ORGANIZATION	39. ENDANGERED? YES()	DESIGNATION(S)
II. ON NATIONAL YES () 12. IS IT REGISTER?	YES (·X)		BY WHAT? NO(X)	lAT!
TO (X)	YES (V)		40. VISIBLE FROM YES (X)	ON (9
HIST. DISTRICT? NO (X)	? NO ()		PUBLIC ROAD ? NO ()	٦
15. NAME OF ESTABLISHED DISTRICT			41. DISTANCE FROM AND FRONTAGE ON ROAD	
		<u>, </u>	10'	
42. FURTHER DESCRIPTION OF IMPORTANT			РНОТО	9
Rock veneer on found	ation a	and low walls boredering steps.	MUST	OTHER
			I	
•			BE	NAME (S)
			PROVIDED	9
43. HISTORY AND SIGNIFICANCE				
Double doors on north appearance of a one-		ing onto concrete ramp to street gi	ive this bldg. the	
oppositing of a one-	CO1 801	. 050.		6. TOWNSHIP
				¥ X X
				=
44. DESCRIPTION OF ENVIRONMENT AND	OUTBUI	LDINGS		20
Rock retaining wall	extends	coings s from northeast corner of bldg. ea . Steps allow access from this wal	est. outlining a level sm	ace §
)
entrance. Two cabins 45. Sources of Information	s to th	ne south appear to have been part o	of same structure group.	
			LM-P	×
on site inspection			47. ORGANIZATION	SECTION
RETURN THIS FORM WHEN COMPLE	TED TO	D: OFFICE OF HISTORIC PRESERVATION P.O. BOX 176	48. DATE 49. REVISION DATE(S)	ž

	 N	
icate part of tion included in tch map.		
w		

Sketch map of location

Site No.





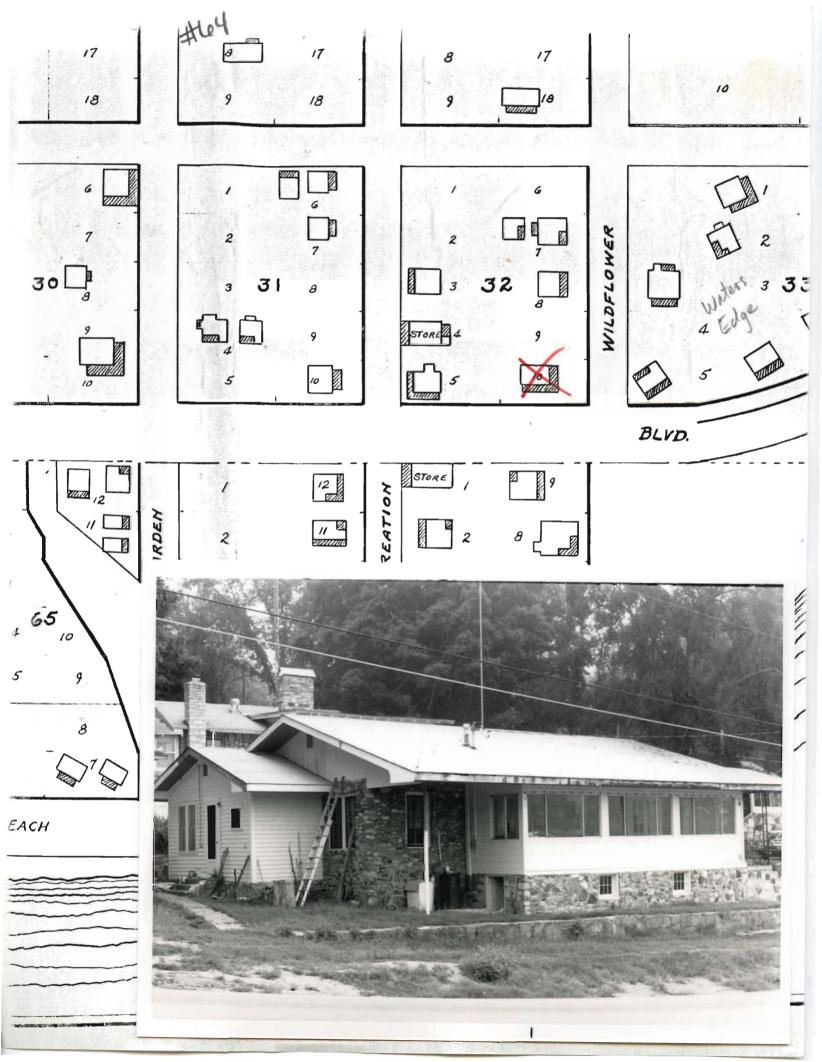
. NO. 64	4. PRESENT LOCAL NAME(S) OR DESIGNATION(S)	TA-AS-011-185
Taney COS	5. OTHER NAME(S)	
NEGATIVES B. SPECIFIC LEGAL LOCATION TOWNSHIP RANGE SECTION IF CITY OR TOWN, STREET ADDRESS Merriam Blvd. C. CITY OR TOWN IF RURAL, VICINITY Rockaway Beach B. DESCRIPTION OF LOCATION Bldg. faces south on colot; entrance on east	17. DATE(S) OR PERIOD c.1930 18. STYLE OR DESIGN vernacu}ar 19. ARCHITECT OR ENGINEER 20. CONTRACTOR OR BUILDER	28. NO. OF STORIES 29. BASEMENT? YES (X) NO () 30. FOUNDATION MATERIAL CONCRETE 31. WALL CONSTRUCTION frame 32. ROOF TYPE AND MATERIAL gable/asphalt 33. NO. OF BAYS FRONT SIDE 34. WALL TREATMENT
9. COORDINATES UTM LAT LONG 10. SITE () STRUC	22. PRESENT USE residence 23. OWNERSHIP PUBLIC(PRIVATE(X) 24. OWNER'S NAME AND ADDRESS IF KNOWN 25. OPEN TO PUBLIC? YES(NO(X)	(EXPLAIN IN NO. 42) MOVED () 37. CONDITION
II. ON NATIONAL YES () 12, IS IT REGISTER ? NO (X) ELIGIBLE !	27, OTHER SURVEYS IN WHICH INCLUDED	39. ENDANGERED? BY WHAT? 40. VISIBLE FROM PUBLIC ROAD? 41. DISTANCE FROM AND FRONTAGE ON ROAD 20'
on west. 43. HISTORY AND SIGNIFICANCE An example of an older	south side. Addition on norht; addition structure/site that has received consident throughout the Rockaway resort sites.	PHOTO MUST BE PROVIDED erable remodeling and/or
,		
44. DESCRIPTION OF ENVIRONMENT AND		
Rock retaining wall on	south	

•	Sketch map of location	Site No.		_
Section	 Township	Range	-	
Indicate the chief top enclosing the site area with don additional pages.	nap and portion of section i	so indicate houses and road netuded in sketch map. Incl N		
Indicate part of section included in sketch map.	•			
			·	

E

Notes:

S

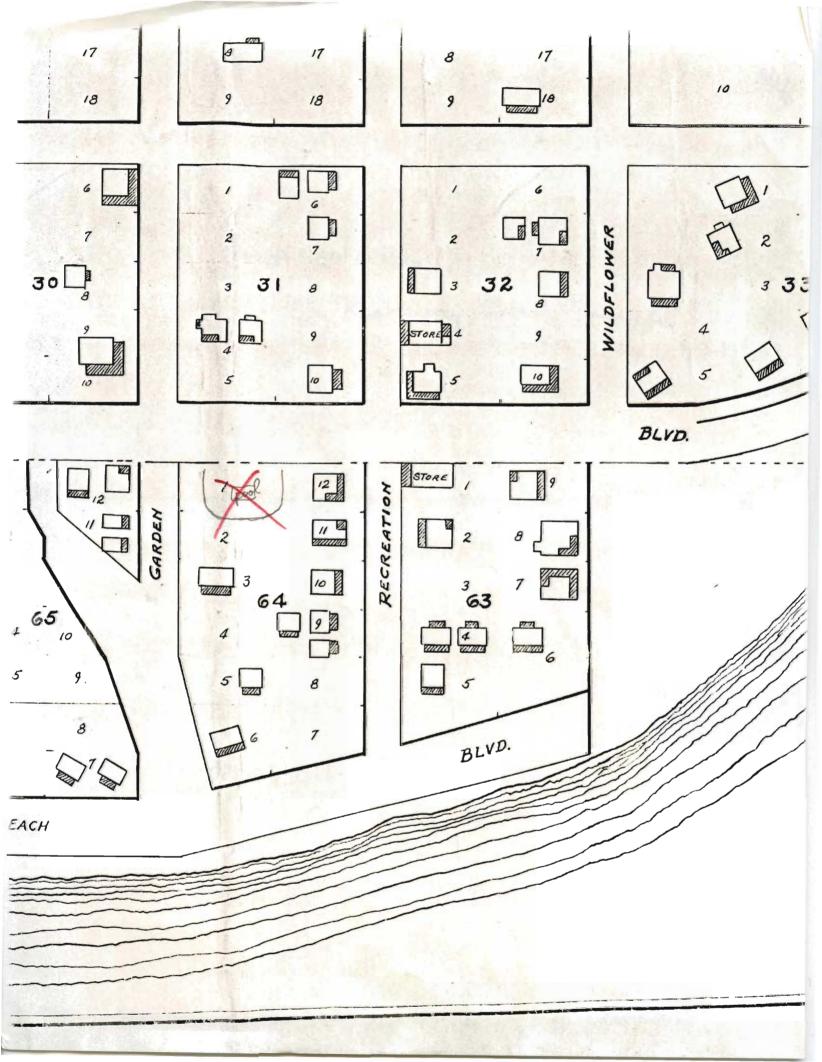




I. NO. 4.	PRESENT LOCAL NAME(S) OR DESIGNATION(S)	
16	Duck Harbor Cottages	
2. COUNTY	OTHER NAME(\$)	
3. LOCATION OF		•
NEGATIVES COS	Delux Camp #2	
6. SPECIFIC LEGAL LOCATION TOWNSHIP RANGE SECTION	tourism/resort	28. NO. OF STORIES 1 29. RASEMENT? YES ()
IF CITY OR TOWN, STREET ADDRESS	IT. DATE(S) OR PERIOD	NO (X)
Merriam Blvd.	c. 1938	30. FOUNDATION MATERIAL concrete
7. CITY OR TOWN IF RURAL, VICINITY Rockaway Beach	is. STYLE OR DESIGN English cottage	31. WALL CONSTRUCTION
8. DESCRIPTION OF LOCATION	19. ARCHITECT OR ENGINEER	frame
complex faces north.	20. CONTRACTOR OR BUILDER	32. ROOF TYPE AND MATERIAL gable/asphalt
	20. CONTRACTOR OR SOLEDER	33. NO. OF BAYS
	21. ORIGINAL USE, IF APPARENT tourist court	FRONT SIDE 34. WALL TREATMENT
	22. PRESENT USE	wood panel
		35. PLAN SHAPE
	23. OWNERSHIP PUBLIC () PRIVATE (X)	(EXPLAIN IN ALTERED /)
	24. OWNER'S NAME AND ADDRESS	NO. 42) ALTERED () MOVED ()
	IF KNOWN	37. CONDITION #
9. COORDINATES UTM		EXTERIOR good
LONG	25. OPEN TO PUBLIC? YES()	IMPERMAY 6
10. SITE () STRUCTURE (BUILDING (X) OBJECT () NO ($^{ m X}$) 26. LOCAL CONTACT PERSON OR ORGANIZATION	, NO (/
II. ON NATIONAL YES () 12. IS IT YES (BY WHAT? NO()
REGISTER ? NO (X) ELIGIBLE? NO (27. 0111211 00111210 111 11111011 111020929	
IS. PART OF ESTAB. YES () HIST. DISTRICT YES (POTENTIAL? NO (X)))	40. VISIBLE FROM YES (X) PUBLIC ROAD ? NO ()
15. NAME OF ESTABLISHED DISTRICT		41. DISTANCE FROM AND
		FRONTAGE ON ROAD
42. FURTHER DESCRIPTION OF IMPORTANT FEAT	TURES	
These cabins have had remodelin	g that has removed aspects of planne	PHOTO MUST
	inally) that was more visible in	
its sister court in Branson (se	e pic.).	BE
	•	PROVIDED
43. HISTORY AND SIGNIFICANCE	·	n an Barah middh
One of three travel courts buil	t c. 1938-40 in SpfdBranson- Rock	kaway Beach with
	and layout.	kaway Beach with
One of three travel courts buil similar architectural features	and layout.	kaway Beach with
One of three travel courts buil similar architectural features	and layout.	kaway Beach with
One of three travel courts buil similar architectural features	and layout.	kaway Beach with
One of three travel courts buil similar architectural features	and layout.	kaway Beach with
One of three travel courts buil similar architectural features	and layout. on Recreation street.	kaway Beach with
One of three travel courts buil similar architectural features Part of Duck Harbor ownership of the court of Duck Harbor ownership ownership of Duck Harbor ownership ow	and layout. on Recreation street.	kaway Beach with
One of three travel courts buil similar architectural features Part of Duck Harbor ownership o	and layout. on Recreation street.	kaway Beach with
One of three travel courts buil similar architectural features Part of Duck Harbor ownership of the court of Duck Harbor ownership ownership of Duck Harbor ownership ow	and layout. on Recreation street.	46. PREPARED BY
One of three travel courts buil similar architectural features Part of Duck Harbor ownership of the court of Duck Harbor ownership own	and layout. on Recreation street.	

	sketch map or location	Ditte 140	
			:
Section	Township	Range	

 1	N .		
•			
		,	F
		N	N











Let this be Your Home in the OZARKS

22 STRICTLY MODERN COTTAGES

LAKE TANEYCOMO Center of All Points of Interest

- 1. SAND BEACH 2. SADDLE HORSES
- 3. BOATING 4. FISHING
- 5. GOLF
- 6. SHUFFLE BOARD
- 7. TENNIS 8. DANCING
- 9. SCENIC DRIVES
- 10. SHADED GROUNDS

Address Box 948

BRANSON, MO.

Mrs. P. A. Thornhill - Mrs. B. G. Madry Owners and Operators



NO. 2

Rockaway Beach, Missouri

The De Luxe Camp at Rockaway Beach offers you cool, airy cottages in summer and warm Superfex heated cottages in winter,

Cottages modern in every way, including hot and cold running water, individual radios, Simmons Beds and Beauty Rest Mattresses. . . . Private Toilet and Bath

COMPLETE FOR HOUSEKEEPING

De Luxe Camp No. 1 on highway 66 a short distance East of Springfield and DeLuxe Camp No. 3 on U. S. Highway 66 at Erick, Ok. offer the same luxurious accommodations.

DE LUXE CAMP NO. 2


Address

Rockaway Beach, Mo.


DE LUXE CAMP NO. 1

Air-conditioned cottages by refrigeration. Springfield, Missouri Floyd M. Pamplin, Prop.






Anchor Travel Village



XIC



Anchor Travel Village

MISSOURI OFFICE OF HISTORIC **PRESERVATION** ARCHITECTURAL/HISTORIC INVENTORY SURVEY FORM TA-AS-011-187 4. PRESENT LOCAL NAME(S) OR DESIGNATION(S) I. NO. 2. COUNTY <u>Green Mountain Lodge</u> Tanev 5. OTHER NAME(S) 3. LOCATION OF COS Call Hotel site NEGATIVES 16. THEMATIC CATEGORY resort/tourism 6. SPECIFIC LEGAL LOCATION 28. NO. OF STORIES TOWNSHIP_ _ RANGE SECTION 29. BASEMENT? YES (COUNTY IF CITY OR TOWN, STREET ADDRESS NO(Y) IT. DATE(S) OR PERIOD Merriam Blvd. c.1925 30. FOUNDATION MATERIAL 7, CITY OR TOWN IF RURAL, VICINITY IS. STYLE OR DESIGN pier Rockaway Beach 31. WALL CONSTRUCTION vernacular frame 19. ARCHITECT OR ENGINEER 8. DESCRIPTION OF LOCATION 32, ROOF TYPE AND MATERIAL gable/asphalt 20. CONTRACTOR OR BUILDER on south side of street 33. NO. OF BAYS FRONT SIDE 21. ORIGINAL USE, IF APPARENT PRESENT LOCAL NAME(S) resort 34. WALL TREATMENT vinyl sided 22. PRESENT USE resort 35. PLAN SHAPE rect 23. OWNERSHIP PUBLIC (CHANGES (EXPLAIN IN ADDITION (1 36. PRIVATE(X_) ALTERED (NO. 42) 24. OWNER'S NAME AND ADDRESS MOVED (IF KNOWN 37. CONDITION INTERIOR UTM COORDINATES Good EXTERIOR LAT LONG 25. OPEN TO PUBLIC? YES(X) PRESERVATION UNDERWAY ? YES (DESIGNATION(S) STRUCTURE (NO (NO (X) SITE () 10. BUILDING (X) OBJECT (YES() 26. LOCAL CONTACT PERSON **ORGANIZATION** 39. ENDANGERED? BY WHAT? YES () ON NATIONAL REGISTER ? IS IT NO (X) 12. YES (X) NO (y) NO (27. OTHER SURVEYS IN WHICH INCLUDED 14. DISTRICT YES (X POTENTIAL? NO (40. VISIBLE FROM PUBLIC ROAD? YES (X YES (X) 13. PART OF ESTAB. YES (HIST. DISTRICT? NO (X) NO (41. DISTANCE FROM AND 15. NAME OF ESTABLISHED DISTRICT FRONTAGE ON ROAD 42. FURTHER DESCRIPTION OF IMPORTANT FEATURES **PHOTO** rear cottage built in "resort fashion" with sun porch to south MUST and main entry on north end. Pier foundation now underpinned. BE PROVIDED 43. HISTORY AND SIGNIFICANCE appears that several detached sites have been incorporated into one complex as done at Water's Edge. 6. TOWNSHIP 44. DESCRIPTION OF ENVIRONMENT AND OUTBUILDINGS Bldgs. and motel are arranged in a court-like setting. 46. PREPARED BY 45. SOURCES OF INFORMATION

on site inspection

RETURN THIS FORM WHEN COMPLETED TO: OFFICE OF HISTORIC PRESERVATION

P.O. BOX 176

1-10-90

LM

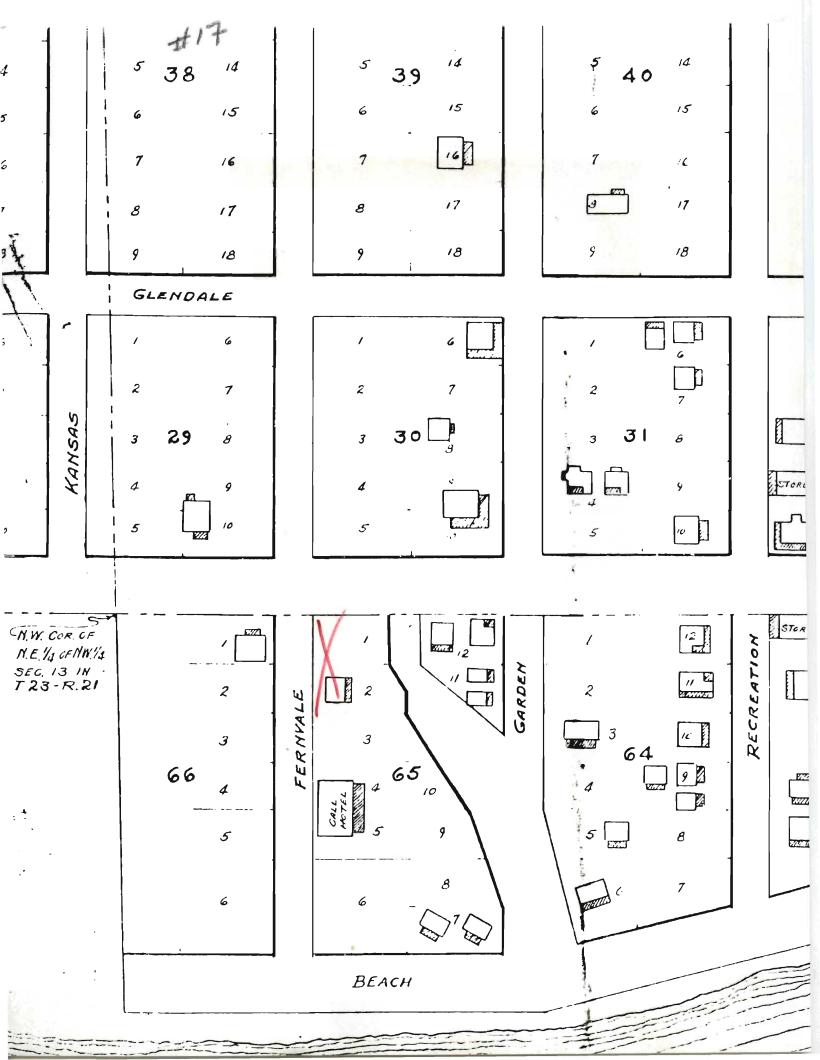
Kalen & Morrow

48. DATE 49. REVISION DATE(S)

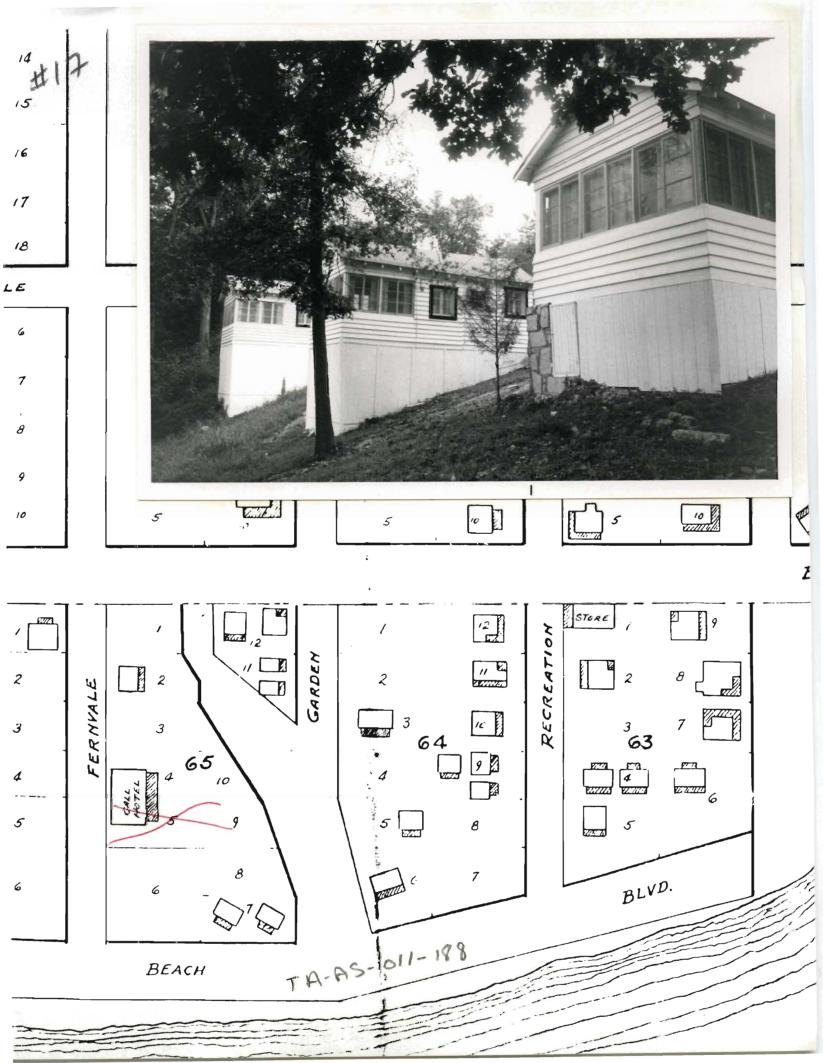
47. ORGANIZATION

	Sketch map of location	OIG 140	
Section	Township	Rance	

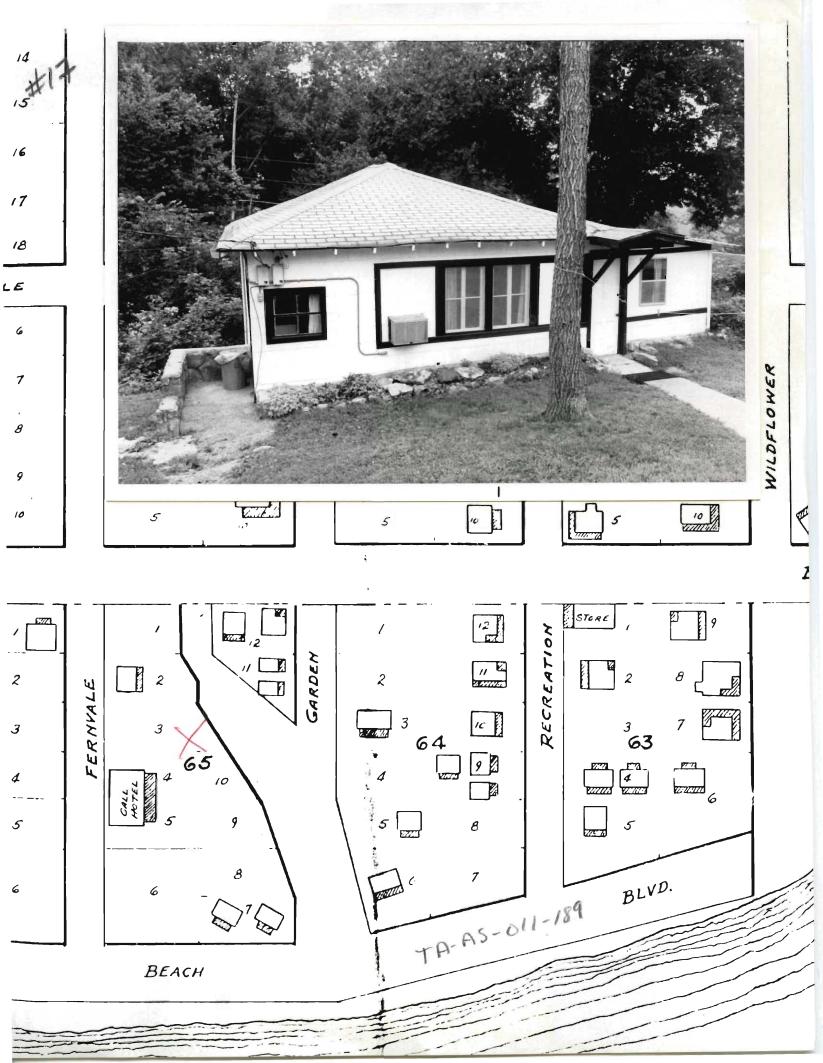
,	 	N .		_
Indicate part of section included in sketch map.				
			,	
W				E














MISSOURI OFFICE OF **HISTORIC** PRESERVATION ARCHITECTURAL/HISTORIC INVENTORY TA-AS-611-190 SURVEY **FORM** I. NO. 4. PRESENT LOCAL NAME(S) OR DESIGNATION(S) 8 53 J.R. Trammell 2. COUNTY 5. OTHER NAME (S) Tanev 3. LOCATION OF NEGATIVES COS store 16. THEMATIC CATEGORY 6 SPECIFIC LEGAL LOCATION 28. NO. OF STORIES TOWNSHIP SECTION RANGE commercial 29. BASEMENT ? YES (X) COUNTY IF CITY OR TOWN, STREET ADDRESS NO (IT. DATE(S) OR PERIOD 30. FOUNDATION MATERIAL MErriam Blvd. c1930 cement 7. CITY OR TOWN Beach VICINITY is. STYLE OR DESIGN 31. WALL CONSTRUCTION frame 19. ARCHITECT OR ENGINEER 8. DESCRIPTION OF LOCATION 32. ROOF TYPE AND MATERIAL gable/asphalt 20. CONTRACTOR OR BUILDER bldg. faces south on large corne 33. NO. OF BAYS FRONT 21. ORIGINAL USE, IF APPARENT 34. WALL TREATMENT clapboard 22. PRESENT USE 35. PLAN SHAPE rect ADDITION (23. OWNERSHIP PUBLIC() 36. CHANGES (EXPLAIN IN PRIVATE(.,) ALTERED (NO. 42) MOVED (NAME(S) 24. OWNER'S NAME AND ADDRESS IF KNOWN 37 CONDITION INTERIOR COORDINATES UTM good EXTERIOR. 9 LAT LONG PRESERVATION UNDERWAY ? 25. OPEN TO PUBLIC? YES(YES (DESIGNATION(S) NO (SITE () STRUCTURE (NO (x 10. BUILDING (X) OBJECT () 39. ENDANGERED? 26. LOCAL CONTACT PERSON OR ORGANIZATION YES (BY WHAT ? YES () 12. IS IT ON NATIONAL REGISTER ? YES (·X) NO (X) MO (X) 27. OTHER SURVEYS IN WHICH INCLUDED YES (X) 40. VISIBLE FROM PUBLIC ROAD? DISTRICT YES (X) 13. PART OF ESTAB. HIST. DISTRICT? 14. YES () POTENTIAL? NO() NO(X) NO (DISTANCE FROM AND FRONTAGE ON ROAD 15. NAME OF ESTABLISHED DISTRICT 601 42. FURTHER DESCRIPTION OF IMPORTANT FEATURES **PHOTO** basement has drive-thru doors on south side; part of basement walls MUST are covered with rock veneer. Deck on nor $i \nmid i$ and east. BE PROVIDED 43. HISTORY AND SIGNIFICANCE bldg. was originally used as a store, now is park office for Rockaway Beach R.V. Park and Campground (located south across stree; from structure). Eastern part of bldg. appears to have been added after 1933, due to difference in foundation and difference in bldg. shape and windows. 44. DESCRIPTION OF ENVIRONMENT AND OUTBUILDINGS a lot of open space east and nor no of the bldg.. 46. PREPARED BY 45. SOURCES OF INFORMATION LM-P & LM 47 ORGANIZATION on site inspection RETURN THIS FORM WHEN COMPLETED TO: OFFICE OF HISTORIC PRESERVATION 48. DATE 49. REVISION DATE(S) P.O. BOX 176

	Sketch map of location	Site No.	
Section	Township	Range	

	1		_
Indicate part of section included in sketch map.	-		
W			E



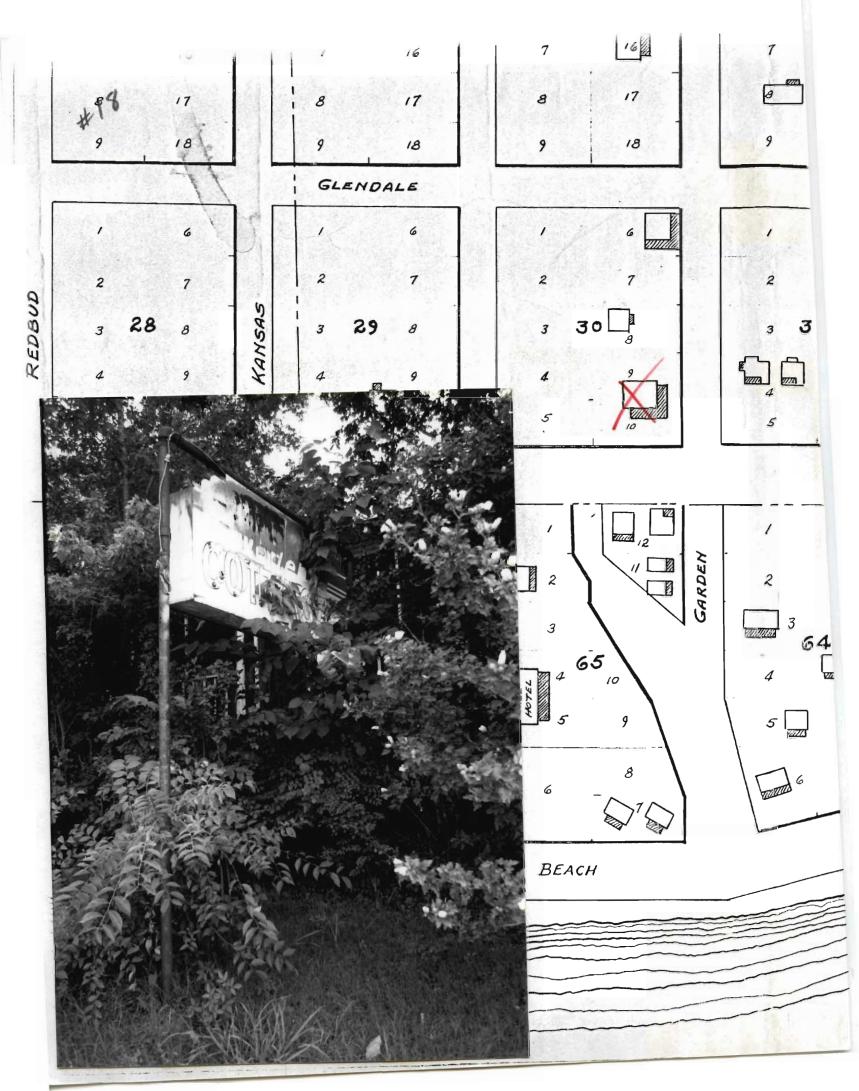


. NO. 18	4. PRESENT LOCAL NAME(S) OR DESIGNATION(S)		:
2. COUNTY Taney	5. OTHER NAME(S)		
B. LOCATION OF COS	Modern Cottages		
B. SPECIFIC LEGAL LOCATION TOWNSHIP RANGESECTION IF CITY OR TOWN, STREET ADDRESS	16. THEMATIC CATEGORY tourism/resort	28. NO. OF STORIES 29. BASEMENT? YES ()	
201 Merriam Blvd.	c1925?	NO (X)	
Rockaway Beach	is. STYLE OR DESIGN vernacular	stone 31. WALL CONSTRUCTION	
. DESCRIPTION OF LOCATION	19. ARCHITECT OR ENGINEER	frame 32. ROOF TYPE AND MATERIAL	
Bldg. faces south on corr	ner 20. CONTRACTOR OR BUILDER	gable/asphalt 33. NO. OF BAYS	
lot.	21. ORIGINAL USE, IF APPARENT summer home	FRONT SIDE	:
	22. PRESENT USE	clapboard	
	vacant 23. OWNERSHIP PUBLIC (35. PLAN SHAPE irreg 36. CHANGES ADDITION(X)	
	PRIVATE(X		
	IF KNOWN	37. CONDITION *	
). COORDINATES UTM Lat	<u> </u>	EXTERIOR_POOT	
LONG O. SITE () STRUCTU	25. OPEN TO PUBLIC? YES(
BUILDING (X) OBJE	CT() 26. LOCAL CONTACT PERSON OR ORGANIZATION	39. ENDANGERED? YES(X)	
REGISTER ? NO (X) ELIGIBLE ?	ES(X) NO() 27. OTHER SURVEYS IN WHICH INCLUDED	NEGLECT ***	
3. PART OF ESTAB. YES () 14. DISTRICT Y POTENTIAL?	YES (X) NO()	40. VISIBLE FROM YES (X) PUBLIC ROAD? NO (_)	:
5. NAME OF ESTABLISHED DISTRICT	-	41. DISTANCE FROM AND FRONTAGE ON ROAD	
42. FURTHER DESCRIPTION OF IMPORTANT	FEATURES		
additions on nor th and we	est; rock underpinning probably	PHOTO MUST	
	t addition. Rock is square cut, ustic cedar post screened-in porch	\perp	
wraps around south and ea		PROVIDED	
		PROVIDED	
43. HISTORY AND SIGNIFICANCE	· · · · · · · · · · · · · · · · · · ·		
	-		
44. DESCRIPTION OF ENVIRONMENT AND C	DUTBUILDINGS		
concrete retaining walls			
concrete retaining walls		46. PREPARED BY	
		46. PREPARED BY LM-P 47. ORGANIZATION	


	Sketch map of location	Site No.	
		·	
Section	Township	Range	

·	1		
Indicate part of section included in sketch map.			
w			E
		 .,	

S









OFFICE OF ARCHITECTURAL/HISTORIC INVENTORY SURVEY FORM 7A-AS-011-192 I. NO. 4. PRESENT LOCAL NAME(S) OR DESIGNATION(S) 77 ₹ 2. COUNTY Taney 5. OTHER NAME(S) LOCATION OF NEGATIVES rock house 6. SPECIFIC LEGAL LOCATION 16. THEMATIC CATEGORY 28. NO. OF STORIES SECTION TOWNSHIP__ _ RANGE. tourism/resort 29. BASEMENT ? YFS (IF CITY OR TOWN, STREET ADDRESS NO(X) IT. DATE(S) OR PERIOD 30. FOUNDATION MATERIAL 205 Mineral Court c.1925 concrete is. STYLE OR DESIGN vernacular 7. CITY OR TOWN IF RURAL, VICINITY Rockaway Beach 31. WALL CONSTRUCTION frame 19. ARCHITECT OR ENGINEER 8. DESCRIPTION OF LOCATION 32. ROOF TYPE AND MATERIAL hip/asphalt 20. CONTRACTOR OR BUILDER Bldg. faces west on southern 33. NO. OF BAYS SIDE FRONT sloping lot 21. ORIGINAL USE, IF APPARENT PRESENT LOCAL 34. WALL TREATMENT summer cabin 22. PRESENT USE stucco/rock 35. PLAN SHAPE irreg residence 23. OWNERSHIP PUBLIC() 36. CHANGES (EXPLAIN IN ADDITION (X) PRIVATE(X) ALTERED (NO. 42) 24. OWNER'S NAME AND ADDRESS MOVED (NAME(S) IF KNOWN 37 CONDITION INTERIOR. COORDINATES UTM fair LAT EXTERIOR LONG PRESERVATION UNDERWAY ? 25. OPEN TO PUBLIC? YES(YES (DESIGNATION SITE () STRUCTURE (NO (X NO (X) 10. BUILDING (X) OBJECT () 26. LOCAL CONTACT PERSON OR ORGANIZATION 39. ENDANGERED? YES (BY WHAT? YES () 12. IS IT ON NATIONAL YES (-X) NO (X REGISTER ? ELIGIBLE ? NO (x) NO (27. OTHER SURVEYS IN WHICH INCLUDED DISTRICT YES () POTENTIAL? NO (X) 40. VISIBLE FROM YES (X) 13. PART OF ESTAB. YES (NO (X) PUBLIC ROAD ? HIST. DISTRICT ? NO (41. DISTANCE FROM AND FRONTAGE ON ROAD 15. NAME OF ESTABLISHED DISTRICT 201 42. FURTHER DESCRIPTION OF IMPORTANT FEATURES **PHOTO** Stucco addition on north added subsequent to 1933. Original part veneered in rough field stone--beading probably intended, but MUST never added. BE PROVIDED 43. HISTORY AND SIGNIFICANCE Carport appears to have been enclosed with concrete block walls subsequent to construction; probably one of the oldest nativ rock bldgs. in town. 44. DESCRIPTION OF ENVIRONMENT AND OUTBUILDINGS sited on steeply sloping south lot 46. PREPARED BY 45. SOURCES OF INFORMATION LM-P 47. ORGANIZATION on site inspection RETURN THIS FORM WHEN COMPLETED TO: OFFICE OF HISTORIC PRESERVATION 48. DATE 49. REVISION DATE(S) P.O. BOX 176

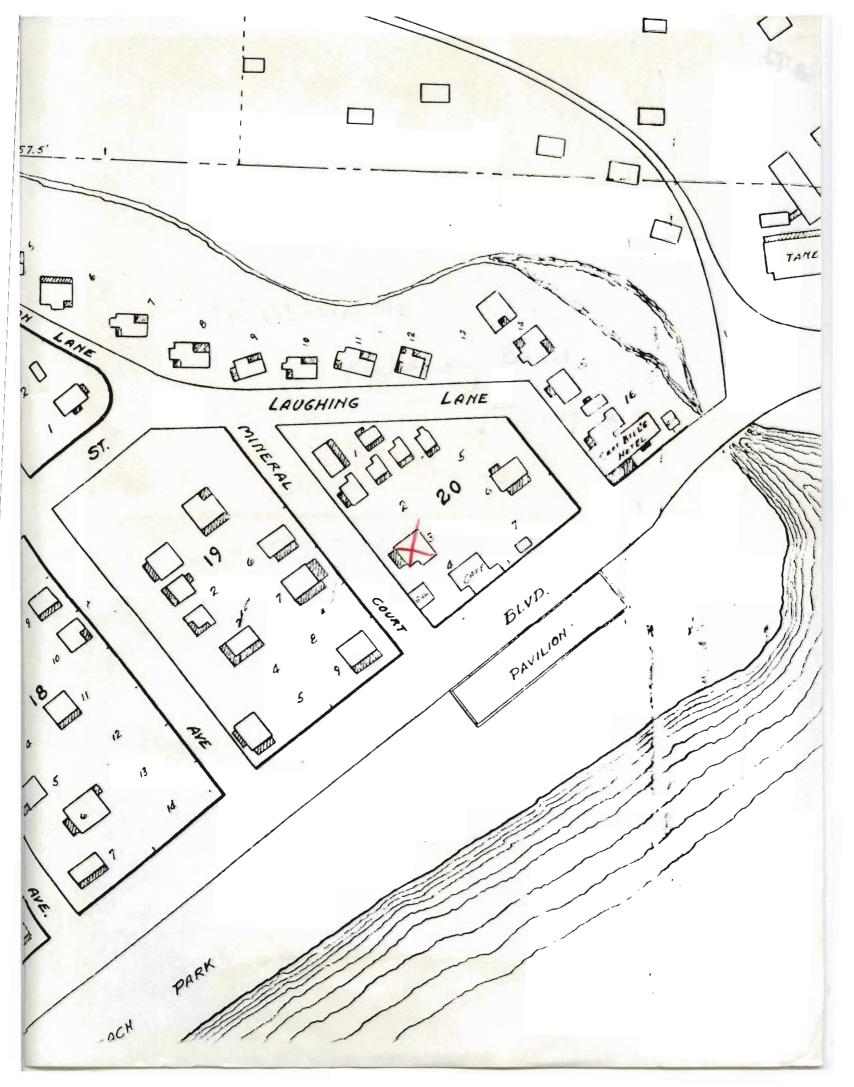
HISTORIC

PRESERVATION

MISSOURI

	Sketch map of location	DITE NO.	
Section	Township	Range	

	 1	N .	 _
Indicate part of section included in sketch map.		,	
			,
w			E
-			







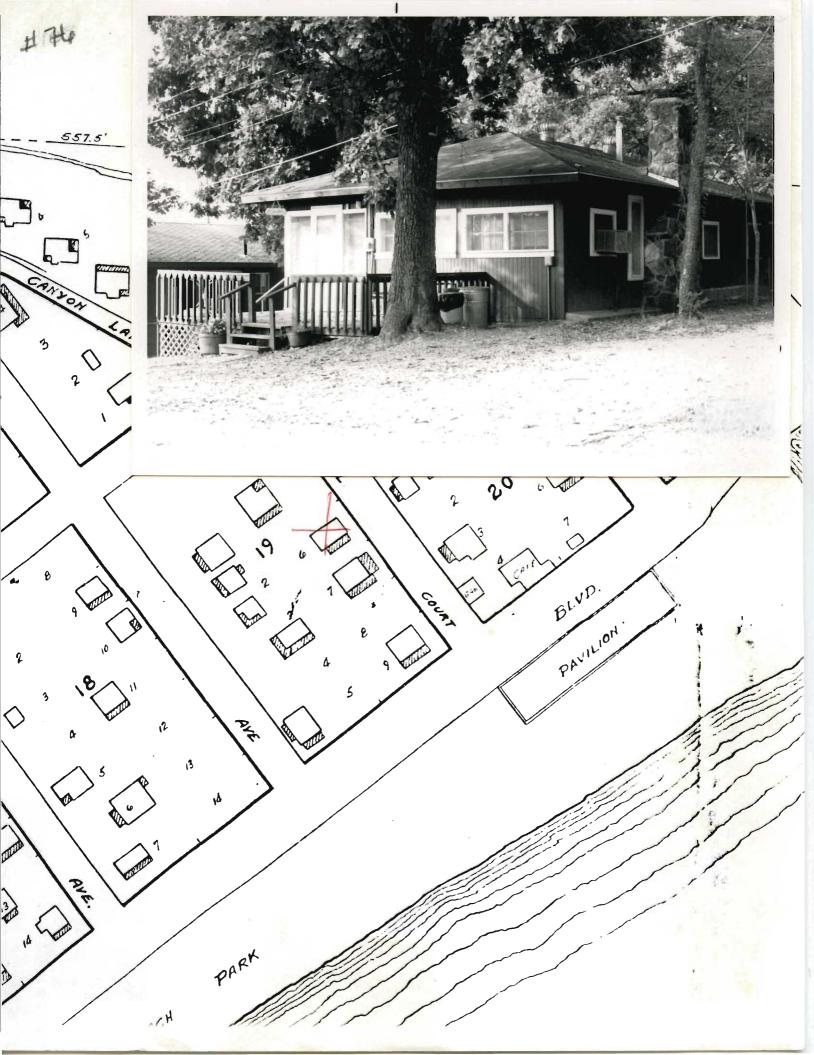
OFFICE **PRESERVATION** TA- AS 011-193 ARCHITECTURAL/HISTORIC INVENTORY SURVEY FORM I. NO. 4. PRESENT LOCAL NAME(S) OR DESIGNATION(S) 76 Woelful 2. COUNTY 5. OTHER NAME(S) Taney LOCATION OF COS NEGATIVES 6. SPECIFIC LEGAL LOCATION 16. THEMATIC CATEGORY 28. NO. OF STORIES SECTION TOWNSHIP_ _ RANGE_ tourism/resort 29. BASEMENT? YES (IF CITY OR TOWN, STREET ADDRESS NO (X) IT. DATE(S) OR PERIOD 108 MIneral Court c. 1930's 30. FOUNDATION MATERIAL concrete? 7. CITY OR TOWN IF RURAL, VICINITY IS. STYLE OR DESIGN 31. WALL CONSTRUCTION Rockaway Beach vernacular frame 19. ARCHITECT OR ENGINEER 8. DESCRIPTION OF LOCATION 32. ROOF TYPE AND MATERIAL hip/asphalt 20. CONTRACTOR OR BUILDER Bldg. faces south; entrance on 33. NO. OF BAYS east SIDE FRONT 21. ORIGINAL USE, IF APPARENT PRESENT LOCAL 34. WALL TREATMENT wood 22. PRESENT USE 35. PLAN SHAPE residence 23. OWNERSHIP PUBLIC() 36. CHANGES (EXPLAIN IN ADDITION (PRIVATE(_X) ALTERED (NO. 42) 24. OWNER'S NAME AND ADDRESS MOVED (IF KNOWN 37. CONDITION INTERIOR. 9. COORDINATES UTM good LAT EXTERIOR. LONG PRESERVATION UNDERWAY ? 25. OPEN TO PUBLIC? YES(YES (DESIGNATION NO(X) SITE () STRUCTURE (NO (X) 10. BUILDING (3) OBJECT () 26. LOCAL CONTACT PERSON OR ORGANIZATION 39. ENDANGERED? YES (BY WHAT ? 12. IS IT YES(X) II. ON NATIONAL YES () NO (X ELIGIBLE ? REGISTER ? NO (27. OTHER SURVEYS IN WHICH INCLUDED DISTRICT YES (X)
POTENTIAL ? NO () 40. VISIBLE FROM PUBLIC ROAD? IS. PART OF ESTAB. HIST. DISTRICT? YES (X) YES (X) YES () NO (NO (IS. NAME OF ESTABLISHED DISTRICT 41. DISTANCE FROM AND FRONTAGE PN ROAD 42. FURTHER DESCRIPTION OF IMPORTANT FEATURES **PHOTO** OTHER Decks added onto east and south MUST BE PROVIDED 43. HISTORY AND SIGNIFICANCE Appears to be an expanded resort property. 44. DESCRIPTION OF ENVIRONMENT AND OUTBUILDINGS sited at top of crest overlooking town and lake. 46. PREPARED BY 45. SOURCES OF INFORMATION LM-P SECTION on site inspection 47. ORGANIZATION RETURN THIS FORM WHEN COMPLETED TO: OFFICE OF HISTORIC PRESERVATION P.O. BOX 176 48. DATE 49. REVISION DATE(S) 11-89

HISTORIC

MISSOURI

	Sketch map of location	Site No	-
			•
Section	Township	Range	

	~	. 1		-
Indicate part of section included in sketch map.		•		
			·	
W				E
-				
•			 	•

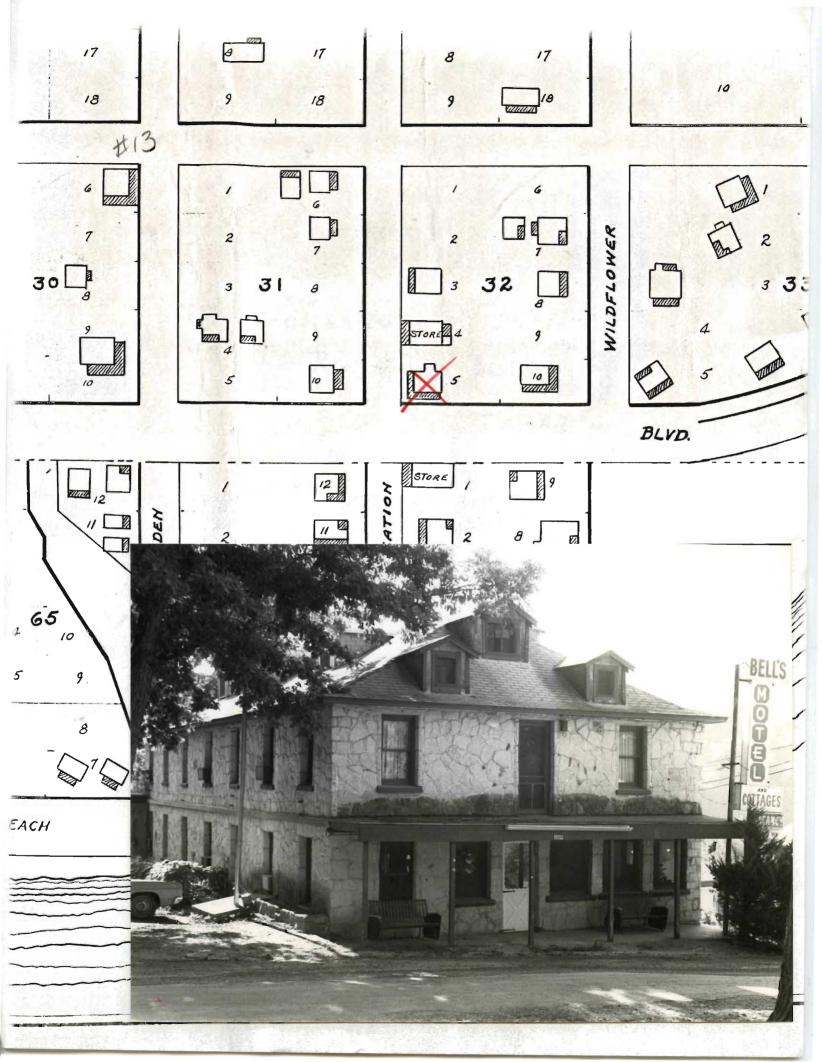




NO.	4. PRESENT LOCAL NAME(S) OR DESIGNATION(S)	Services
. COUNTY and motivated and area duril access	Bell's Motel	
Taney Maddistrond growth studed	5. OTHER INAME (S) gires to not son total gam to stop such	
NEGATIVES COS	1	- Page of the Activities and
SPECIFIC LEGAL LOCATION TOWNSHIP RANGE SECTION	16. THEMATIC CATEGORY tourism/resort	28. NO. OF STORIES 2.5 29. BASEMENT? YES (y)
IF CITY OR TOWN, STREET ADDRESS	17. DATE(S) OR PERIOD	NO(^)
209 Recreation Avenue ITY OR TOWN IF RURAL, VICINITY	c. 1930's	30. FOUNDATION MATERIAL concrete
Rockaway Beach	vernacular	31. WALL CONSTRUCTION
DESCRIPTION OF LOCATION Bldg. faces west on corner 1	19. ARCHITECT OR ENGINEER	frame 32. ROOF TYPE AND MATERIAL
entrance on west.	20. CONTRACTOR OR BUILDER	hip/asphalt
	21. ORIGINAL USE, IF APPARENT	33. NO. OF BAYS FRONT SIDE
	commercial	34. WALL TREATMENT flagstone
	22. PRESENT USE motel	35. PLAN SHAPE rect
	23. OWNERSHIP PUBLIC () PRIVATE (X)	36. CHANGES ADDITION () (EXPLAIN IN ALTERED (X)
	24. OWNER'S NAME AND ADDRESS	MOVED()
COORDINATES UTM	IF KNOWN	37. CONDITION #
LAT		EXTERIOR good
LONG SITE () STRUCT	25. OPEN TO PUBLIC? YES() NO(X)	38. PRESERVATION YES () UNDERWAY ? NO (X)
	JECT () 26. LOCAL CONTACT PERSON OR ORGANIZATION	39. ENDANGERED? YES() BY WHAT?
ON NATIONAL YES () 12. IS IT REGISTER? NO (X) ELIGIBLE?	YES(X) NO() 27, OTHER SURVEYS IN WHICH INCLUDED	NO (X)
PART OF ESTAB. YES () 14. DISTRICT POTENTIAL	YES (X)	40. VISIBLE FROM YES (X) PUBLIC ROAD ? NO ()
NAME OF ESTABLISHED DISTRICT		41. DISTANCE FROM AND FRONTAGE ON ROAD
2. FURTHER DESCRIPTION OF IMPORTANT	SE ATUBES	15'
		РНОТО
	th, and south; eastern part houses gift 33 porch on south side removed. Additio	MUST
		BE
		PROVIDED
		- 4
	flagstone veneer was added subsequent to	construction.
	flagstone veneer was added subsequent to	construction.
	flagstone veneer was added subsequent to	construction.
	flagstone veneer was added subsequent to	construction.
	flagstone veneer was added subsequent to	construction.
	flagstone veneer was added subsequent to	construction.
		construction.
Depth of windows indicates		
. DESCRIPTION OF ENVIRONMENT AND	OUTBUILDINGS	

	Sketch map of location	Site No.	
			•
			:
Section	Township	Range	

	N				
Indicate part of section included in sketch map.		-			
				·	
W					E
		5			











MISSOURI OFFICE OF HISTORIC PRESERVATION ARCHITECTURAL/HISTORIC INVENTORY SURVEY FORM TA-AS-011-195 I. NO. 4. PRESENT LOCAL NAME(S) OR DESIGNATION(S) 38 ₹ Burton's Cottages 2. COUNTY 5. OTHER NAME(S) Tanev 3. LOCATION OF NEGATIVES 16. THEMATIC CATEGORY tourism/resort & SPECIFIC LEGAL LOCATION 28. NO. OF STORIES TOWNSHIP RANGE SECTION YES (29. BASEMENT ? COUNTY IF CITY OR TOWN, STREET ADDRESS NO (X 17. DATE(S) OR PERIOD mid 1930's Recreation Ave. 30. FOUNDATION MATERIAL concrete 7. CITY OR TOWN IF RURAL, VICINITY IS. STYLE OR DESIGN Rockaway Beach 31. WALL CONSTRUCTION vernacular frame 19. ARCHITECT OR ENGINEER 8. DESCRIPTION OF LOCATION 32. ROOF TYPE AND MATERIAL gable/asphalt 20. CONTRACTOR OR BUILDER 33. NO. OF BAYS bldg. faces west on small, <u>Steve Burton</u> FRONT SIDE narrow lot. 21. ORIGINAL USE, IF APPARENT PRESENT LOCAL NAME(S) 34. WALL TREATMENT resort cabin clapboard 22. PRESENT USE 35. PLAN SHAPE rect ummer cabir 23. OWNERSHIP PUBLIC() 36. CHANGES ADDITION ((EXPLAIN IN PRIVATE(X) ALTERED (NO. 421 24. OWNER'S NAME AND ADDRESS MOVED (IF KNOWN 37 CONDITION INTERIOR_ 9. COORDINATES UTM fair EXTERIOR LAT 8 LONG 25. OPEN TO PUBLIC? YES(38. PRESERVATION YES (DESIGNATION(S) 10. SITE () STRUCTURE (NO(Y) NO (X BUILDING (Y) OBJECT (26. LOCAL CONTACT PERSON OR ORGANIZATION 39. ENDANGERED? YES (BY WHAT ? YES (·X) II. ON NATIONAL YES () 12. IS IT ELIGIBLE? NO (X REGISTER ? NO (v) NO (27. OTHER SURVEYS IN WHICH INCLUDED 14. DISTRICT YES 40. VISIBLE FROM PUBLIC ROAD? YES (YES (13. PART OF ESTAB. HIST. DISTRICT ? NO (X) NO (15. NAME OF ESTABLISHED DISTRICT DISTANCE FROM AND FRONTAGE ON ROAD 42. FURTHER DESCRIPTION OF IMPORTANT FEATURES PHOTO vinyl siding on corner cabin MUST BE PROVIDED 43. HISTORY AND SIGNIFICANCE small typical resort cabin. Steve Burton, an early twentieth-century vaudevillian, was one of the first show business people to invest in Rockaway Beach. Burton's Cottages motor court was built by Burton's family. The Burton's retired here in 1936. They had toured with the Nestell Vaudeville Troupe. TOWNSHIP 44. DESCRIPTION OF ENVIRONMENT AND OUTBUILDINGS cement retaining wall on north and south. Wall on south curves northward, leading into entrance of building on east as though both were part of same resort. 46. PREPARED BY 45. SOURCES OF INFORMATION IM-P

47. ORGANIZATION
Kalen & Morrow

48. DATE 49. REVISION DATE(S)

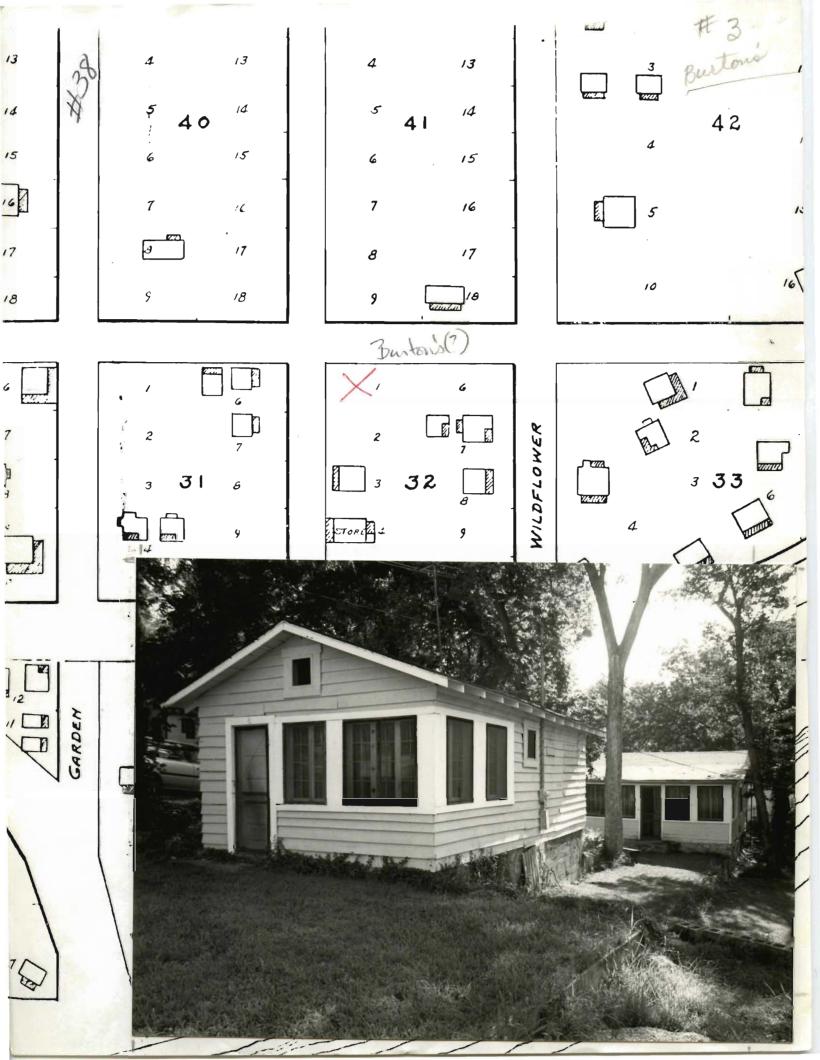
on site inspection

RETURN THIS FORM WHEN COMPLETED TO: OFFICE OF HISTORIC PRESERVATION

P.O. BOX 176

	Sketch	map or location Site No.	
			•
		•	i
Section	Township	Rang	
			-

	 1		_
Indicate part of section included in sketch map.			
w			E
;			
			J








ARCHITECTURAL/HISTORIC INVENTORY SURVEY FORM TA-AS-011-196 4. PRESENT LOCAL NAME(S) OR DESIGNATION(S) I. NO. 15 Duck Harbor Lodge 2. COUNTY 5. OTHER NAME(S) Taney 3. LOCATION OF COS NEGATIVES 16. THEMATIC CATEGORY 6. SPECIFIC LEGAL LOCATION 28. NO. OF STORIES SECTION tourism/resort TOWNSHIP_ RANGE 29. BASEMENT ? YES (IF CITY OR TOWN, STREET ADDRESS NO (X) IT. DATE(S) OR PERIOD c1930 30. FOUNDATION MATERIAL Recreation Ave. concrete 7. CITY OR TOWN IF RURAL, VICINITY IB. STYLE OR DESIGN 31. WALL CONSTRUCTION Rockaway Beach vernacular frame 19. ARCHITECT OR ENGINEER 8. DESCRIPTION OF LOCATION 32. ROOF TYPE AND MATERIAL Bldgs. all face south on south 20. CONTRACTOR OR BUILDER sloping, triangular lot. 33. NO. OF BAYS Entrances on east and west. FRONT SIDE 21. ORIGINAL USE, IF APPARENT PRESENT LOCAL NAME(S) 34. WALL TREATMENT summer cabins stucco 22. PRESENT USE resort cabins 35. PLAN SHAPE rect CHANGES 23. OWNERSHIP PUBLIC() ADDITION ((EXPLAIN IN PRIVATE(X) ALTERED (NO. 42) MOVED (24. OWNER'S NAME AND ADDRESS IF KNOWN 37. CONDITION INTERIOR. 9. COORDINATES UTM good EXTERIOR LAT LONG 36. PRESERVATION UNDERWAY ? 25. OPEN TO PUBLIC? YES(YES (DESIGNATION(S) NO (X NO (y) SITE () STRUCTURE() 10. BUILDING () OBJECT () 26. LOCAL CONTACT PERSON OR ORGANIZATION 39. ENDANGERED? YES() 12. IS IT YES (BY WHAT? NO (X II. ON NATIONAL REGISTER ? YES () YES (X) NO (X) 27, OTHER SURVEYS IN WHICH INCLUDED YES () 14. DISTRICT YES () POTENTIAL? NO () YES (X) 40. VISIBLE FROM PUBLIC ROAD ? 13. PART OF ESTAB. HIST. DISTRICT ? NO (X) NO (41. DISTANCE FROM AND FRONTAGE ON ROAD 15. NAME OF ESTABLISHED DISTRICT 20' 42. FURTHER DESCRIPTION OF IMPORTANT FEATURES **PHOTO** All bldgs. have flagstone veneer or skirting on foundation and MUST resort style enclosed proches on south side. Although porch windows are now glassed, they are of the style which was usually screened BE and hung with canvas shades when built. PROVIDED 43. HISTORY AND SIGNIFICANCE classic Depression-era cottages 44. DESCRIPTION OF ENVIRONMENT AND OUTBUILDINGS Bldgs. are on the southermost town street, across the street from Lake Taneycomo. end not the 137 porters 46. PREPARED BY 45. SOURCES OF INFORMATION I.M-P on site inspection 47. ORGANIZATION Kalen & Morrow RETURN THIS FORM WHEN COMPLETED TO: OFFICE OF HISTORIC PRESERVATION 48. DATE 49. REVISION DATE(S) P.O. BOX 176

11-89

MISSOURI OFFICE OF HISTORIC PRESERVATION

	Skatcu with or location	Site 140	
			1
Section	Township	Ranne	

	 1	N .	
Indicate part of section included in sketch map.			
W			 É
• •			
			 1













MISSOURI OFFICE OF HISTORIC PRESERVATION ARCHITECTURAL/HISTORIC INVENTORY SURVEY FORM TA-AS-611-197 4. PRESENT LOCAL NAME(S) OR DESIGNATION(S) I. NO. 20 중 Gladstone Cottages 2. COUNTY Taney 5. OTHER NAME(S) 3. LOCATION OF COS NEGATIVES 6. SPECIFIC LEGAL LOCATION 16. THEMATIC CATEGORY tourism/resort 28. NO. OF STORIES _ RANGE_ TOWNSHIP_ SECTION 29. BASEMENT ? YES (X) COUNTY IF CITY OR TOWN, STREET ADDRESS NO (IT. DATE(S) OR PERIOD 312 Recreation Avenue c.1940? 30. FOUNDATION MATERIAL concrete IF RURAL, VICINITY IS. STYLE OR DESIGN 7. CITY OR TOWN Rockaway Beach vernacular 31. WALL CONSTRUCTION frame 19. ARCHITECT OR ENGINEER 8. DESCRIPTION OF LOCATION 32. ROOF TYPE AND MATERIAL hip/asphalt 20. CONTRACTOR OR BUILDER 33. NO. OF BAYS Bldg. face south on south-FRONT SIDE 21. ORIGINAL USE, IF APPARENT summer homes sloping corner lot. PRESENT LOCAL NAME(S) 34. WALL TREATMENT rock/wood 22. PRESENT USE resort cabins 35. PLAN SHAPE rect 23. OWNERSHIP PUBLIC (36. CHANGES ADDITION (X (EXPLAIN IN PRIVATE (X) ALTERED (NO. 42) MOVED (24. OWNER'S NAME AND ADDRESS IF KNOWN 37. CONDITION INTERIOR 9. COORDINATES UTM LAT EXTERIOR good LONG 25. OPEN TO PUBLIC? YES (36. PRESERVATION UNDERWAY ? YES (DESIGNATION(S) NO(Y) SITE () STRUCTURE (NO (X BUILDING (X) OBJECT (26. LOCAL CONTACT PERSON OR ORGANIZATION 39. ENDANGERED? YES! 12. IS IT BY WHAT? II. ON NATIONAL YES () YES (X) NO (X REGISTER ? NO (X) NO (27. OTHER SURVEYS IN WHICH INCLUDED 14. DISTRICT VISIBLE FROM YES (X YES (X) YES (POTENTIAL? NO PUBLIC ROAD ? HIST. DISTRICT ? NO (X) NO (41. DISTANCE FROM AND 15, NAME OF ESTABLISHED DISTRICT FRONTAGE ON ROAD 40' 42. FURTHER DESCRIPTION OF IMPORTANT FEATURES **PHOTO** Both bldgs. have resort style enclosed porch on south. Both MUST have rock veneer on basement and first-story walls. Eastern bldg. has walk-in basement level addition on south. BE **PROVIDED** 43. HISTORY AND SIGNIFICANCE Bldgs. are on town's southernmost street, across the street from and facing Lake Taneycomo. 44. DESCRIPTION OF ENVIRONMENT AND OUTBUILDINGS Concrete steps with rock-veneered risers lead from property down to street level on south and east are small, circular concrete patios with rock-veneered walls. 46. PREPARED 45. SOURCES OF INFORMATION on site inspection

RETURN THIS FORM WHEN COMPLETED TO: OFFICE OF HISTORIC PRESERVATION

P.O. BOX 176

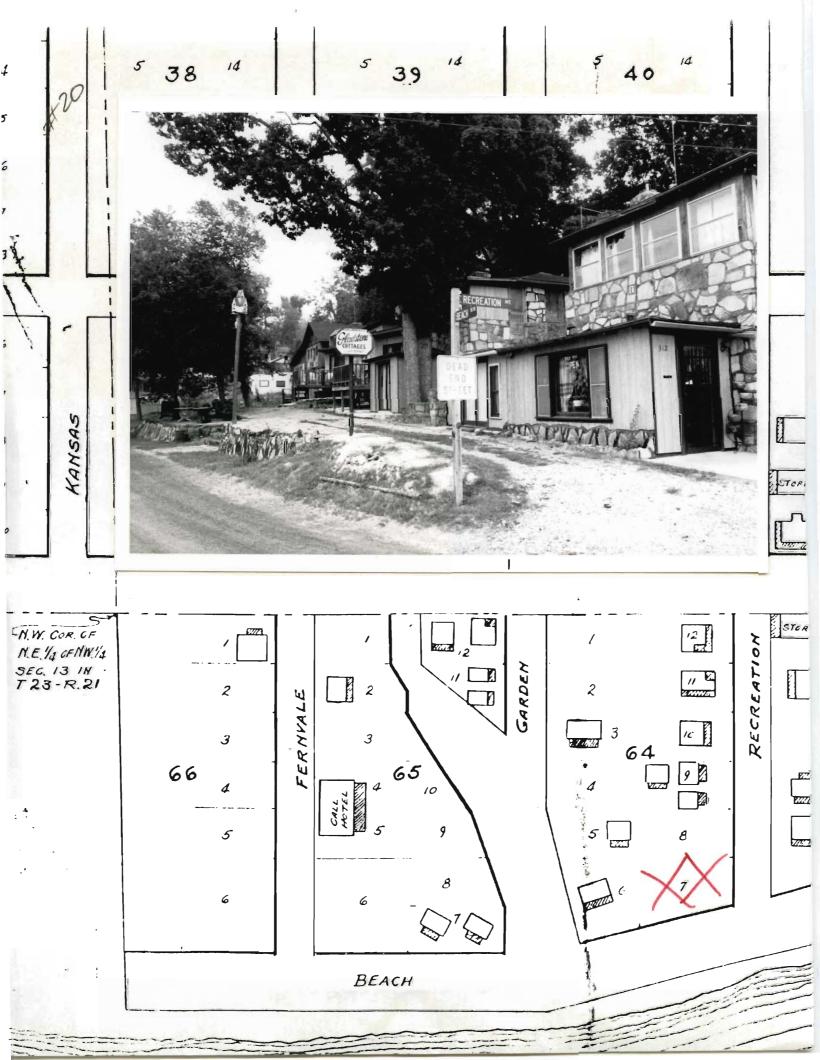
11-89

47. ORGANIZATIONKalen & Morrow


48. DATE 49. REVISION DATE(S)

	Sketch map of location	91(E 140	
Section	Township	Range	

	 1	<u> </u>	
Indicate part of section included in sketch map.	•		
W			E
		2	







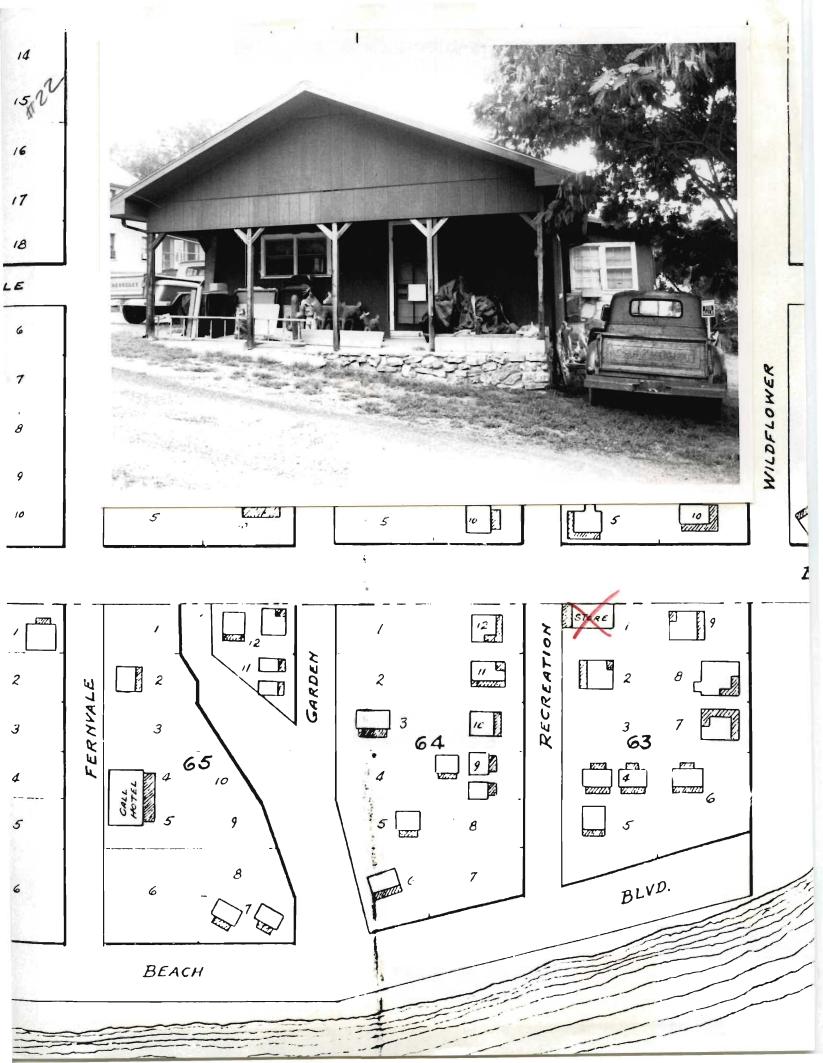


MISSOURI OFFICE OF HISTORIC **PRESERVATION** ARCHITECTURAL/HISTORIC INVENTORY SURVEY TA- AS-011-198 **FORM** 4. PRESENT LOCAL NAME(S) OR DESIGNATION(S) 1. NO. 22 8 Maxine's Gift Shop and Flea Mkt. 2. COUNTY Taney 5. OTHER NAME(S) 3. LOCATION OF COS store NEGATIVES THEMATIC CATEGORY tourism/resort 6. SPECIFIC LEGAL LOCATION 28. NO. OF STORIES TOWNSHIP_ RANGE SECTION 29. BASEMENT ? YES (COUNTY NO (X) IF CITY OR TOWN, STREET ADDRESS IT. DATE(S) OR PERIOD 301 Recreation Ave. c.1930 30. FOUNDATION MATERIAL concrete IF RURAL , VICINITY 7. CITY OR TOWN IS. STYLE OR DESIGN Rockaway Beach 31. WALL CONSTRUCTION vernacular frame 19. ARCHITECT OR ENGINEER 8. DESCRIPTION OF LOCATION 32. ROOF TYPE AND MATERIAL Bldg. faces west on corner 20. CONTRACTOR OR BUILDER gable/asphalt lot; entrance on west 33. NO. OF BAYS FRONT SIDE 21. ORIGINAL USE, IF APPARENT PRESENT LOCAL 34. WALL TREATMENT are wood 22. PRESENT USE residence 35. PLAN SHAPE rect 36. CHANGES (EXPLAIN IN 23. OWNERSHIP PUBLIC () ADDITION (X) PRIVATE(X) ALTERED (NO. 42) MOVED (24. OWNER'S NAME AND ADDRESS NAME(S) IF KNOWN 37. CONDITION INTERIOR Mr./Mrs. McIntosh 9. COORDINATES UTM EXTERIOR_good LAT Rockaway Beach. LONG 38. PRESERVATION UNDERWAY ? 25. OPEN TO PUBLIC? YES! YES (DESIGNATION(S) NO(Y) 10. SITE () STRUCTURE (NO (X) BUILDING (Y) OBJECT () YES (26. LOCAL CONTACT PERSON OR ORGANIZATION 39. ENDANGERED? BY WHAT? YES () 12. IS IT ELIGIBLE? YES (X) ON NATIONAL H. NO (X REGISTER ? NO (27. OTHER SURVEYS IN WHICH INCLUDED DISTRICT YES (POTENTIAL ? NO (YES (X) VISIBLE FROM PUBLIC ROAD ? YES (YES (X) HIST. DISTRICT ? NO (X) NO (15. NAME OF ESTABLISHED DISTRICT DISTANCE FROM AND FRONTAGE ON ROAD 10' 42. FURTHER DESCRIPTION OF IMPORTANT FEATURES **PHOTO** Addition on south after 1933; veranda across west; foundation MUST has rock veneer. AF PROVIDED 43. HISTORY AND SIGNIFICANCE One of numerous older bldgs. in area greatly remodeled; this one now deals in "fashionable" yard ornaments and "tourist crafts." 44. DESCRIPTION OF ENVIRONMENT AND OUTBUILDINGS the structure as currently used is a housestore. Commercial exhibit space at NE and work space at east and south lot. 46. PREPARED BY 45. SOURCES OF INFORMATION on site inspection 47. ORGANIZATION Kalen & Morrow RETURN THIS FORM WHEN COMPLETED TO: OFFICE OF HISTORIC PRESERVATION 48. DATE 49. REVISION DATE(S) P.O. BOX 176 ..

11-89

	Sketch map of location	Site No	
	•		
Section	Township	Range	•
36CT1001	I OWNSNID	nange	

,	_	ľ	 	_
Indicate part of section included in sketch map.		•		
				_
W				E





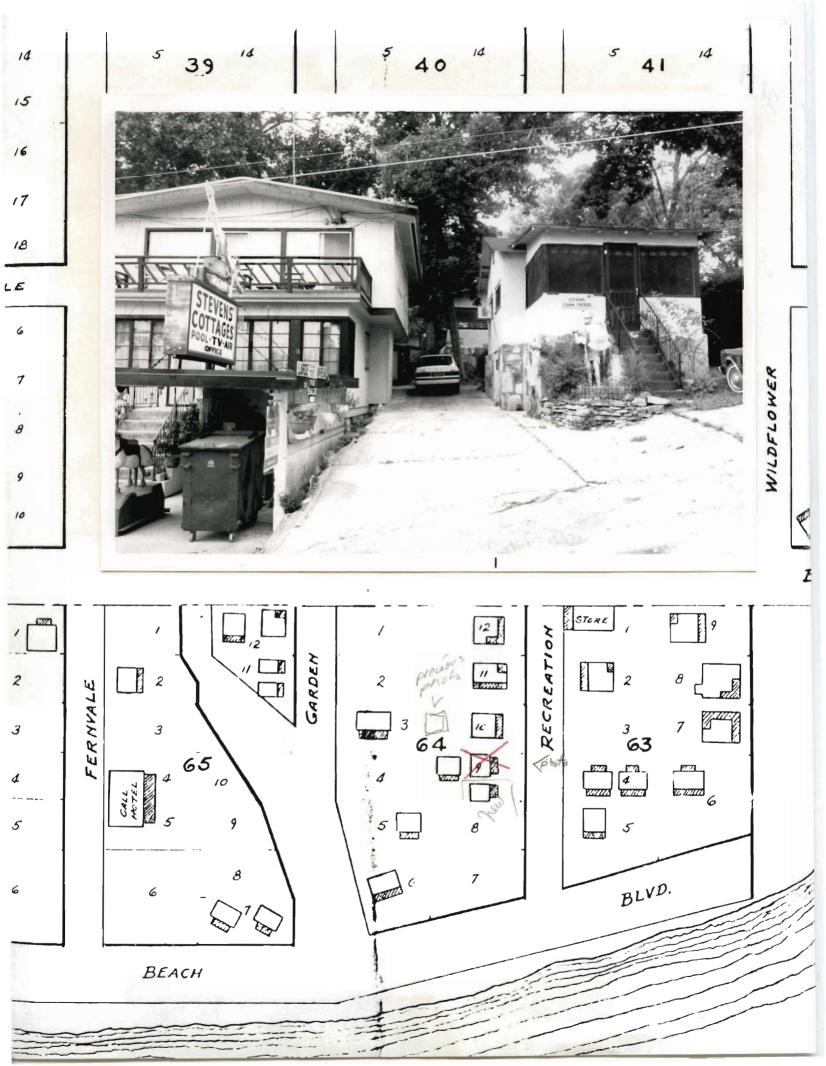


MISSOURI OFFICE OF HISTORIC **PRESERVATION** ARCHITECTURAL/HISTORIC INVENTORY TA- AS-011-199 SURVEY FORM 4. PRESENT LOCAL NAME(S) OR DESIGNATION(S) I. NO. 19 ₹ Stevens Cottages 2. COUNTY Taney 5. OTHER NAME(S) 3. LOCATION OF COS NEGATIVES 6. SPECIFIC LEGAL LOCATION 16. THEMATIC CATEGORY 28. NO. OF STORIES 1 TOWNSHIP_ RANGE SECTION YES (X 29. BASEMENT ? COUNTY ourism/resort IF CITY OR TOWN, STREET ADDRESS Recreation Avenue cellar space IT. DATE(S) OR PERIOD NO (c.1920's 30. FOUNDATION MATERIAL concrete 7. CITY OR TOWN IF RURAL, VICINITY IS. STYLE OR DESIGN vernacular 31. WALL CONSTRUCTION Rockaway Beach frame 19. ARCHITECT OR ENGINEER 8. DESCRIPTION OF LOCATION 32. ROOF TYPE AND MAJERIAL gable/hip/asphalt Bldgs. face east on south-20. CONTRACTOR OR BUILDER 33. NO. OF BAYS sloping lots, with entrances FRONT SIDE 21. ORIGINAL USE, IF APPARENT summer cabin on east. 34. WALL TREATMENT stucco/wood 22. PRESENT USE resort cabin 35. PLAN SHAPE square 23. OWNERSHIP PUBLIC () 36 CHANGES (EXPLAIN IN ADDITION (PRIVATE(X) ALTERED (NO. 42) MOVED (24. OWNER'S NAME AND ADDRESS NAME(S) IF KNOWN 37. CONDITION INTERIOR. UTM COORDINATES EXTERIOR BOOD LAT 윷 LONG 25. OPEN TO PUBLIC? YES(36. PRESERVATION UNDERWAY ? YES (DESIGNATION(S) NO (X) SITE (STRUCTURE (NO (X) 10. BUILDING (X) OBJECT (YES (26. LOCAL CONTACT PERSON OR ORGANIZATION 39. ENDANGERED? BY WHAT ? IS IT ELIGIBLE? ON NATIONAL REGISTER 7 YES (X) NO (X) YES () 12. MO (X) NO (27. OTHER SURVEYS IN WHICH INCLUDED DISTRICT YES (X) POTENTIAL? NO () YES (X) 13. PART OF ESTAB. VISIBLE FROM PUBLIC ROAD ? YES (NO (NO (X) 15. NAME OF ESTABLISHED DISTRICT DISTANCE FROM AND FRONTAGE ON ROAD 30' 42. FURTHER DESCRIPTION OF IMPORTANT FEATURES **PHOTO** Both bldgs. have small screened entry porches and rock veneer MUST or skirting on foundation. Both have rock-veneered walls bordering entry steps. Nothernmost cabin has narrow, horizontal RF wood siding. PROVIDED 43. HISTORY AND SIGNIFICANCE appears that former single site cottages have been consolidated into a complex 44. DESCRIPTION OF ENVIRONMENT AND OUTBUILDINGS located on a steep south slope 46. PREPARED BY 45. SOURCES OF INFORMATION on site inspection 47. ORGANIZATION Kalen & Morrow RETURN THIS FORM WHEN COMPLETED TO: OFFICE OF HISTORIC PRESERVATION 48. DATE 49. REVISION DATE(S) P.O. BOX 176

11**-**89

•	Sketch map of location	Site No.	
			•
Section To	ownship	Range	-


	 1	N	_
Indicate part of section included in sketch map.	-		
W .			E
•			









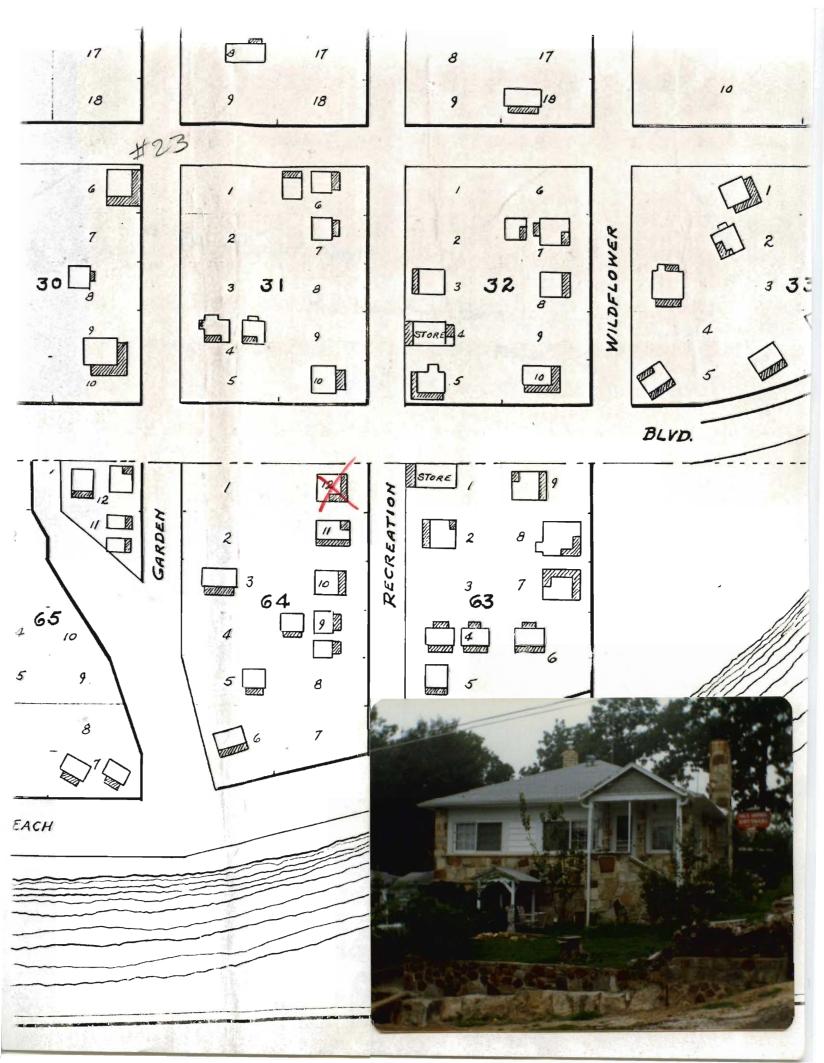




MISSOURI OFFICE OF HISTORIC **PRESERVATION** ARCHITECTURAL/HISTORIC INVENTORY SURVEY FORM TA-AS-011-201 4. PRESENT LOCAL NAME(S) OR DESIGNATION(S) I. NO. 23 2. COUNTY 5. OTHER NAME(S) Tanev B. LOCATION OF COS NEGATIVES 28. NO. OF STORIES 16. THEMATIC CATEGORY 6. SPECIFIC LEGAL LOCATION TOWNSHIP_ RANGE SECTION tourism/resort YES (X) 29. BASEMENT ? IF CITY OR TOWN, STREET ADDRESS NO (IT. DATE(S) OR PERIOD 30. FOUNDATION MATERIAL c.1920's 300 Recreation Ave. concrete 7. CITY OR TOWN IF RURAL, VICINITY IS. STYLE OR DESIGN 31. WALL CONSTRUCTION Rockaway Beach vernacular frame 19. ARCHITECT OR ENGINEER 8. DESCRIPTION OF LOCATION 32, ROOF TYPE AND MATERIAL Bldg. faces east on corner <u>hip/asphalt</u> 20. CONTRACTOR OR BUILDER lot; entrance on east 33. NO. OF BAYS FRONT SIDE 21. ORIGINAL USE, IF APPARENT PRESENT LOCAL 34. WALL TREATMENT summer home flagstone 22. PRESENT USE square 35. PLAN SHAPE residence 23. OWNERSHIP PUBLIC (36. CHANGES (EXPLAIN IN ADDITION () PRIVATE(X) ALTERED (NO. 42) MOVED (NAME(S) 24. OWNER'S NAME AND ADDRESS IF KNOWN 37. CONDITION INTERIOR 9. COORDINATES UTM good EXTERIOR LAT Ş LONG 38. PRESERVATION UNDERWAY ? 25. OPEN TO PUBLIC? YES(YES (DESIGNATION(S) NO(X) SITE () STRUCTURE (NO (χ) 10. BUILDING (X) OBJECT () 39. ENDANGERED? YES() 26. LOCAL CONTACT PERSON OR ORGANIZATION BY WHAT ? YES () 12. IS IT ELIGIBLE? ON NATIONAL REGISTER ? YES (X) NO (X) NO (X) NO (27. OTHER SURVEYS IN WHICH INCLUDED DISTRICT YES (X POTENTIAL? NO (YES (X) YES () 40. VISIBLE FROM PUBLIC ROAD ? YES (X) 13. PART OF ESTAB. HIST. DISTRICT ? NO (X) NO (15. NAME OF ESTABLISHED DISTRICT 41. DISTANCE FROM AND FRONTAGE ON ROAD 30' 42. FURTHER DESCRIPTION OF IMPORTANT FEATURES Multiple-pane windows and vinyl siding where rock veneer does **PHOTO** not appear. MUST BE PROVIDED 43. HISTORY AND SIGNIFICANCE house was originally an all wood exterior, but local masons applied the rock veneer one of the more substantial former summer homes. 44. DESCRIPTION OF ENVIRONMENT AND OUTBUILDINGS concrete and rock retaining walls on north and east 46. PREPARED BY 45. SOURCES OF INFORMATION I.M-Psite inspection 47. ORGANIZATION on Kalen & Morrow RETURN THIS FORM WHEN COMPLETED TO: OFFICE OF HISTORIC PRESERVATION 48. DATE 49. REVISION DATE(S) P.O. BOX 176 11-89

	Sketch map of location	Site No	
	•		•
Section	Township	Rance	

	 1	N .		
Indicate part of section included in sketch map.	•			
W			<i>,</i>	E







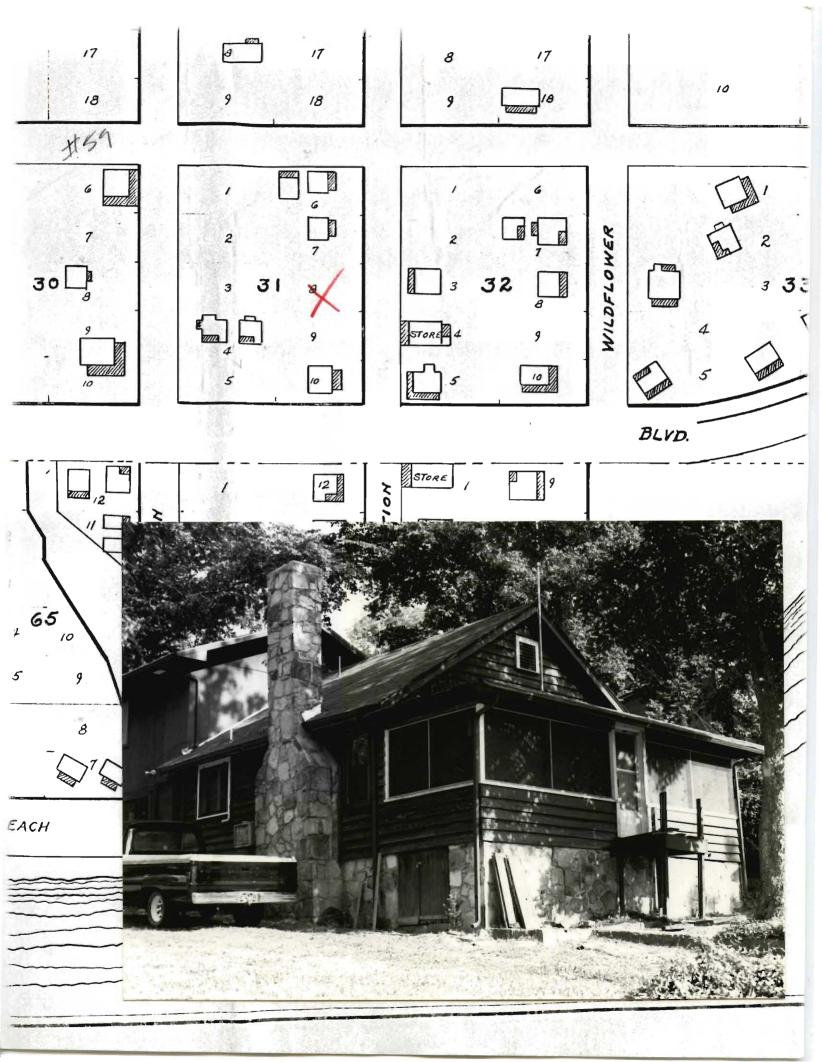
MISSOURI OFFICE OF **HISTORIC PRESERVATION** ARCHITECTURAL/HISTORIC INVENTORY SURVEY FORM TA-AS-011-202 4. PRESENT LOCAL NAME(S) OR DESIGNATION(S) I. NO. 59 ₹ 2. COUNTY Taney 5. OTHER NAME(S) 3. LOCATION OF NEGATIVES COS Seligman? cabin/house 16. THEMATIC CATEGORY 6. SPECIFIC LEGAL LOCATION 28. NO. OF STORIES TOWNSHIP_____ RANGE_ SECTION tourism/resort YES (X) 29. BASEMENT ? IF CITY OR TOWN, STREET ADDRESS NO (IT. DATE(S) OR PERIOD cellar 30. FOUNDATION MATERIAL 206 Recreation Ave. c. 1945 7. CITY OR TOWN IF RURAL, VICINITY IS. STYLE OR DESIGN 31. WALL CONSTRUCTION 19. ARCHITECT OR ENGINEER frame 8. DESCRIPTION OF LOCATION 32. ROOF TYPE AND MATERIAL gable/asphalt 20. CONTRACTOR OR BUILDER bldg. faces east 33. NO. OF BAYS FRONT SIDE 21. ORIGINAL USE, IF APPARENT summer cabin 34. WALL TREATMENT wood 22. PRESENT USE 35. PLAN SHAPE rect residence 23. OWNERSHIP PUBLIC (CHANGES (EXPLAIN IN) 36. ADDITION (X) PRIVATE(X) ALTERED () NO. 42) MOVED (24. OWNER'S NAME AND ADDRESS IF KNOWN 37. CONDITION INTERIOR 9. COORDINATES UTM good EXTERIOR LAT LONG 25. OPEN TO PUBLIC? YES(PRESERVATION UNDERWAY ? YES (DESIGNATION NOX(X) NO (X) SITE () STRUCTURE (BUILDING (X) OBJECT (26. LOCAL CONTACT PERSON OR ORGANIZATION YES() 39. ENDANGERED? BY WHAT? II. ON NATIONAL REGISTER ? YES () 12. IS IT YES (:X) NO (X) NO (X) NO (27. OTHER SURVEYS IN WHICH INCLUDED DISTRICT YES (X POTENTIAL? NO (40. VISIBLE FROM PUBLIC ROAD? YES (X) YES (X) 13. PART OF ESTAB. YES () HIST DISTRICT P NO (v.) NO (15. NAME OF ESTABLISHED DISTRICT 41. DISTANCE FROM AND FRONTAGE ON ROAD 30' 42. FURTHER DESCRIPTION OF IMPORTANT FEATURES **PHOTO** large west addition; cellar storage space entered from south; MUST resort-style porch on east, flagstone foundation veneer and chimney BE **PROVIDED** 43. HISTORY AND SIGNIFICANCE built by a Spfd. lumberman, Mr. Seligman? right after WWII. 44. DESCRIPTION OF ENVIRONMENT AND OUTBUILDINGS rock pillar and retaining wall on east 46. PREPARED BY 45. SOURCES OF INFORMATION LM-P on site inspection 47. ORGANIZATION RETURN THIS FORM WHEN COMPLETED TO: OFFICE OF HISTORIC PRESERVATION 48. DATE 49. REVISION DATE(S) P.O. BOX 176 11-89

Sketch map of location	Site No.	
	_	

	 ľ		_
Indicate part of section included in sketch map.	•	e e	
W		-	, _
W			E

Notes:

Section .






MISSOURI OFFICE OF HISTORIC **PRESERVATION** ARCHITECTURAL/HISTORIC INVENTORY SURVEY TA-AS-011-203 4. PRESENT LOCAL NAME(S) OR DESIGNATION(S) I. NO. 60 š Luke HOlman 2. COUNTY Taney 5. OTHER NAME(S) 3. LOCATION OF NEGATIVES COS Elsie; Biddle 16. THEMATIC CATEGORY SPECIFIC LEGAL LOCATION 28. NO. OF STORIES TOWNSHIP_ RANGE SECTION tourism/resort YES (COUNTY 29. BASEMENT? IF CITY OR TOWN, STREET ADDRESS NO(X) IT. DATE(S) OR PERIOD 1938 116 Recreation Ave 30. FOUNDATION MATERIAL cement 7. CITY OR TOWN IF RURAL, VICINITY IS. STYLE OR DESIGN 31. WALL CONSTRUCTION vernacular frame 19. ARCHITECT OR ENGINEER R DESCRIPTION OF LOCATION 32. ROOF TYPE AND MATERIAL gable/asphalt house faces south, entrance 20. CONTRACTOR OR BUILDER on east 33. NO. OF BAYS SIDE FRONT 21. ORIGINAL USE, IF APPARENT PRESENT LOCAL NAME(S) summer home 34. WALL TREATMENT flagstone rock 22. PRESENT USE second residence 35. PLAN SHAPErect 23. OWNERSHIP PUBLIC (CHANGES ADDITIONXX) (FXPLAIN IN PRIVATE(X) ALTERED (NO. 42) 24. OWNER'S NAME AND ADDRESS MOVED (IF KNOWN 37. CONDITION INTERIOR UTM COORDINATES Luke Holman EXTERIORSOOD LAT LONG 25. OPEN TO PUBLIC? YES(38. PRESERVATION YES (DESIGNATION(S NO (X STRUCTURE (NO(X) SITE () 10. BUILDING (X) OBJECT (26. LOCAL CONTACT PERSON OR ORGANIZATION 39. ENDANGERED? YES (BY WHAT ? II. ON NATIONAL YES () IS IT YES (X) NO (X) 12. REGISTER ? NO (X) NO (27. OTHER SURVEYS IN WHICH INCLUDED 14. DISTRICT YES (POTENTIAL? NO (40. VISIBLE FROM PUBLIC ROAD? YES (X 13. PART OF ESTAB. YES () HIST. DISTRICT ? NO (y) NO (15, NAME OF ESTABLISHED DISTRICT 41. DISTANCE FROM AND FRONTAGE ON ROAD 42. FURTHER DESCRIPTION OF IMPORTANT FEATURES **PHOTO** MUST overhanging sun porch on south. HOlmans made extensive west additions. BE PROVIDED 43. HISTORY AND SIGNIFICANCE Holmans bought property 1972; apparently builder signed his work "C.H." on facade. 44. DESCRIPTION OF ENVIRONMENT AND OUTBUILDINGS storage dependency on west 45. SOURCES OF INFORMATION 46. PREPARED 84 LM-P on site inspection 47. ORGANIZATION K&M RETURN THIS FORM WHEN COMPLETED TO: OFFICE OF HISTORIC PRESERVATION P.O. BOX 176 .. 48. DATE 49. REVISION 11-89

	Sketch map of location	Oute 140.	
		•	4
Section	_ Township	Range	

•	 1	·		_
Indicate part of section included in sketch map.	•			
W			.,	









TA-AS-011-204 ARCHITECTURAL/HISTORIC INVENTORY SURVEY FORM 4. PRESENT LOCAL NAME(S) OR DESIGNATION(S) I. NO. 24 ₹ 2. COUNTY Taney 5. OTHER NAME(S) 3. LOCATION OF NEGATIVES 6. SPECIFIC LEGAL LOCATION 16. THEMATIC CATEGORY 28. NO. OF STORIES 1 ___ RANGE_ SECTION TOWNSHIP ____ YES (29. BASEMENT ? COUNTY tourism/resort No (X) IF CITY OR TOWN, STREET ADDRESS IT. DATE(S) OR PERIOD 30. FOUNDATION MATERIAL Recreation Ave. c.1930 concrete 7. CITY OR TOWN IF RURAL, VICINITY IS. STYLE OR DESIGN Rockaway Beach vernacular 31. WALL CONSTRUCTION frame 19. ARCHITECT OR ENGINEER 8. DESCRIPTION OF LOCATION 32. ROOF TYPE AND MATERIAL hip/asphalt 20. CONTRACTOR OR BUILDER Bldg. faces east 33. NO. OF BAYS FRONT 21. ORIGINAL USE, IF APPARENT PRESENT LOCAL NAME(S) 34. WALL TREATMENT summer cabin wood 22. PRESENT USE residence 35. PLAN SHAPE Square PUBLIC () ADDITION (23 OWNERSHIP 36. CHANGES (EXPLAIN IN PRIVATE(X) ALTERED (X) NO. 42) MOVED (24. OWNER'S NAME AND ADDRESS IF KNOWN 37. CONDITION INTERIOR_ 9. COORDINATES UTM LAT EXTERIOR. good LONG 25. OPEN TO PUBLIC? YES(PRESERVATION UNDERWAY ? YES (DESIGNATION(S) STRUCTURE (NO(Y) NO (X 10. SITE () SUILDING (X) OBJECT () 26. LOCAL CONTACT PERSON OR ORGANIZATION YES (39. ENDANGERED? BY WHAT? ON NATIONAL 12. IS IT ELIGIBLE? YES () NO (X REGISTER ? NO (27. OTHER SURVEYS IN WHICH INCLUDED 14. DISTRICT YES (X 40. VISIBLE FROM PUBLIC ROAD? YES ($^{ m X}$) IS. PART OF ESTAB. HIST, DISTRICT? YES () POTENTIAL ? NO (NO (X) NO (15. NAME OF ESTABLISHED DISTRICT 41. DISTANCE FROM AND FRONTAGE ON ROAD 30' 42. FURTHER DESCRIPTION OF IMPORTANT FEATURES **PHOTO** foundation has rough rock veneer; rock walls on either side MUST of entry steps; low rock border on path to street; foundation flares outward as it nears ground. Modern siding; vinyl and BE deck. **PROVIDED** 43. HISTORY AND SIGNIFICANCE 44. DESCRIPTION OF ENVIRONMENT AND OUTBUILDINGS additional cabins in rear 46. PREPARED BY 45. SOURCES OF INFORMATION on site inspection 47. ORGANIZATION Kalen & Morrow RETURN THIS FORM WHEN COMPLETED TO: OFFICE OF HISTORIC PRESERVATION 48. DATE 49. REVISION DATE(S) P.O. BOX 176 11-89

PRESERVATION

MISSOURI OFFICE OF HISTORIC

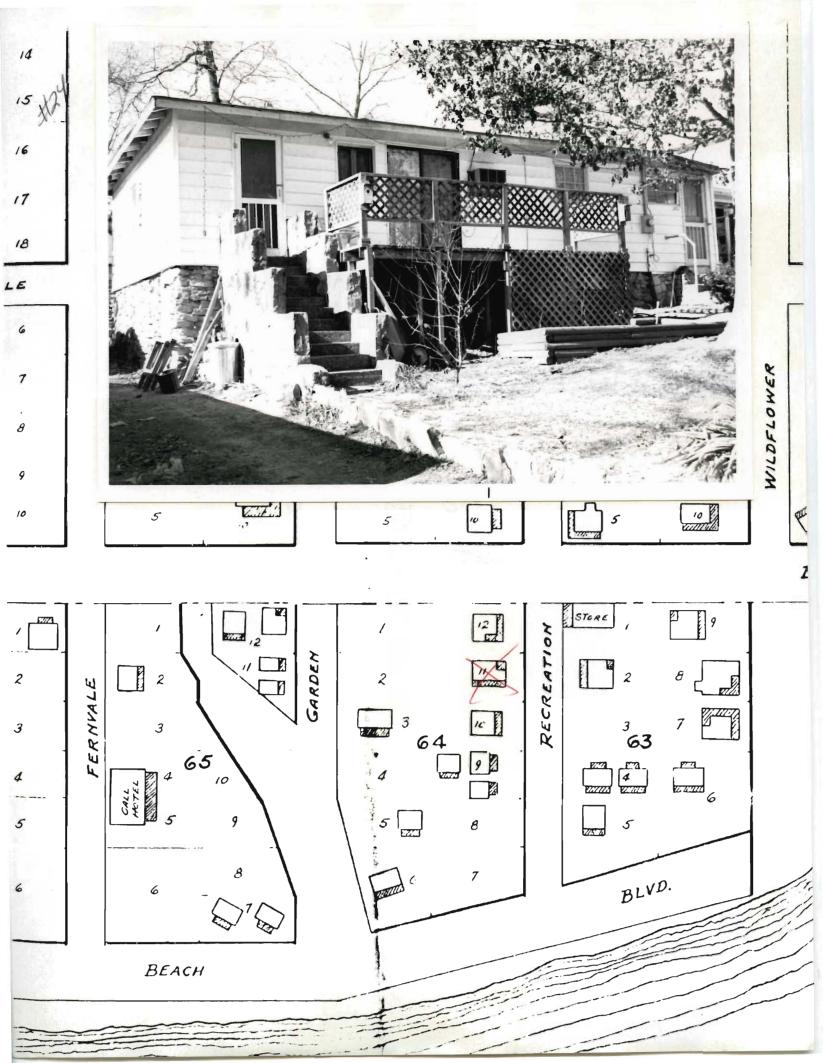
Sketch	map	of	location

Site No. _____

			1
Section	Township	Rang	•
364(101)	Township	narry	·

Indicate the chief topographical features, such as streams and elevations. Also indicate houses and roads. Indicate the site location by enclosing the site area with dotted line. Note scale of map and portion of section included in sketch map. Include drawings, photographs, etc. on additional pages.

·		N	
Indicate part of section included in sketch map.	•		
W		·	E
-	·		
•		<u> </u>	 ,







TA-AS-011-205 ARCHITECTURAL/HISTORIC INVENTORY SURVEY FORM 4. PRESENT LOCAL NAME(S) OR DESIGNATION(S) I. NO. 62 2. COUNTY Taney 5. OTHER NAME(S) 3. LOCATION OF NEGATIVES COS house IS. THEMATIC CATEGORY 6. SPECIFIC LEGAL LOCATION 28. NO. OF STORIES TOWNSHIP_ _ RANGE. SECTION tourism/resort 29. BASEMENT ? YES (COUNTY IF CITY OR TOWN, STREET ADDRESS NO(X) 17. DATE(S) OR PERIOD 30. FOUNDATION MATERIAL c. 1950? Recreation Ave. concrete 7. CITY OR TOWN IF RURAL, VICINITY IS. STYLE OR DESIGN 31. WALL CONSTRUCTION frame Rockaway Beach vernacular 19. ARCHITECT OR ENGINEER 8. DESCRIPTION OF LOCATION 32. ROOF TYPE AND MATERIAL gable/asphalt 20. CONTRACTOR OR BUILDER Bldg. faces east on corner lot 33. NO. OF BAYS FRONT SIDE 21. ORIGINAL USE, IF APPARENT PRESENT LOCAL 34. WALL TREATMENT wood 22. PRESENT USE residence 35. PLAN SHAPE rect 23. OWNERSHIP CHANGES (EXPLAIN IN PUBLIC (36. ADDITION (PRIVATE(X) ALTERED (NO. 42) MOVED (NAME(S) 24. OWNER'S NAME AND ADDRESS IF KNOWN 37. CONDITION INTERIOR UTM 9. COORDINATES good EXTERIOR LAT 36. PRESERVATION UNDERWAY ? LONG 25. OPEN TO PUBLIC? YES (DESIGNATION(S) NO (X) NO(X) SITE () STRUCTURE (10. BUILDING (X) OBJECT () 26. LOCAL CONTACT PERSON OR ORGANIZATION 39. ENDANGERED? YES (BY WHAT ? II. ON NATIONAL REGISTER ? YES () I2. IS IT ELIGIBLE? YES (X) NO (_X) NO (x) NO () 27. OTHER SURVEYS IN WHICH INCLUDED 14. DISTRICT YES (X) POTENTIAL? NO () VISIBLE FROM PUBLIC ROAD ? YES (X) YES () 13. PART OF ESTAB. HIST. DISTRICT ? NO (NO(X) 41. DISTANCE FROM AND 15. NAME OF ESTABLISHED DISTRICT FRONTAGE ON ROAD 42. FURTHER DESCRIPTION OF IMPORTANT FEATURES **PHOTO** Flagstone chimney on west; apparently a former door enclosed at MUST SE corner. BE PROVIDED 43. HISTORY AND SIGNIFICANCE 44. DESCRIPTION OF ENVIRONMENT AND OUTBUILDINGS well kept lot 46. PREPARED BY 45. SOURCES OF INFORMATION on site inspection 47. ORGANIZATION RETURN THIS FORM WHEN COMPLETED TO: OFFICE OF HISTORIC PRESERVATION 48. DATE 49. REVISION DATE(S) P.O. BOX 176


PRESERVATION

MISSOURI OFFICE OF HISTORIC

Sketch	~	of I	 +iaa
SK GICII			 LIVII

Site No.

·	 1	<u> </u>	
Indicate part of section included in sketch map.	•		
W			,



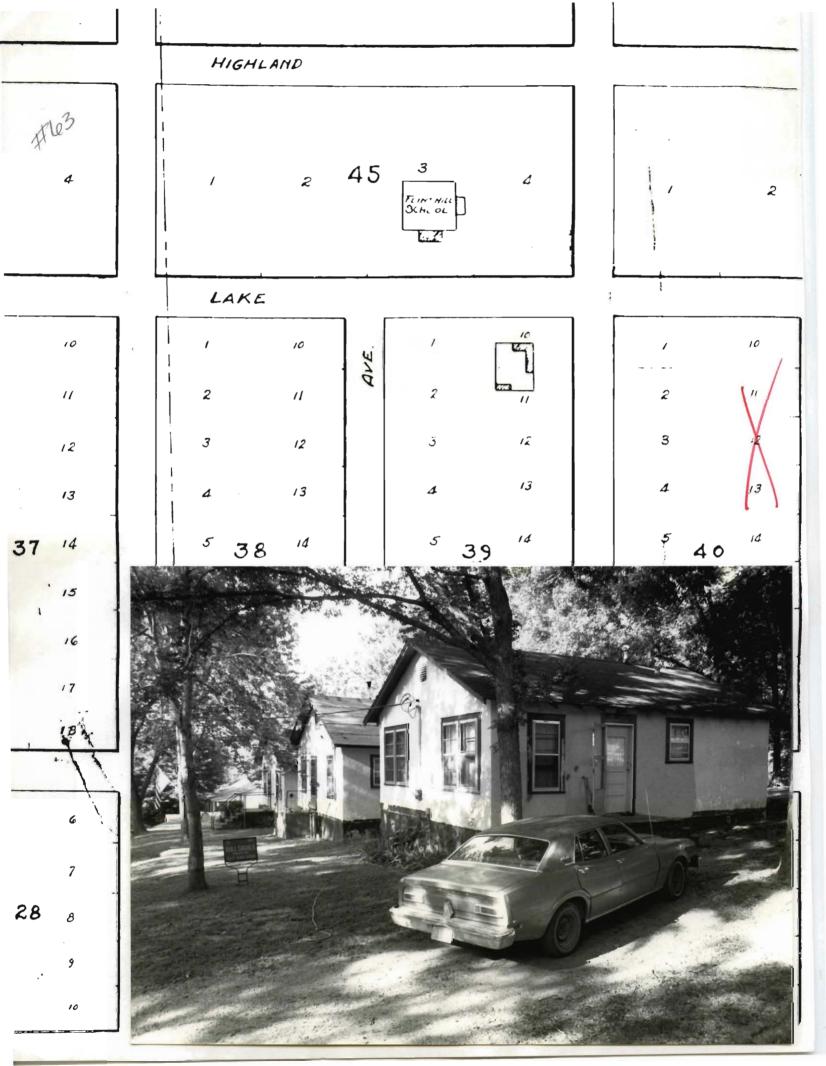


MISSOURI OFFICE OF HISTORIC PRESERVATION TA-AS-011-206 ARCHITECTURAL/HISTORIC INVENTORY SURVEY **FORM** 4. PRESENT LOCAL NAME(S) OR DESIGNATION(S) I. NO. 63 ₹ 2. COUNTY 5. OTHER NAME(S) Tanev 3. LOCATION OF NEGATIVES cabin/house 16. THEMATIC CATEGORY 28. NO. OF STORIES 6. SPECIFIC LEGAL LOCATION _ RANGE. SECTION TOWNSHIP YES (29. BASEMENT ? tourism/resort IF CITY OR TOWN, STREET ADDRESS NO(X) IT. DATE(S) OR PERIOD Recreation Ave. c. 1950? 30 FOUNDATION MATERIAL concrete 7. CITY OR TOWN IF RURAL, VICINITY IS. STYLE OR DESIGN 31. WALL CONSTRUCTION Rockaway Beach vernacular frame 19. ARCHITECT OR ENGINEER 8. DESCRIPTION OF LOCATION 32 ROOF TYPE AND MATERIAL gable/asphalt 20 CONTRACTOR OR BUILDER 33. NO. OF BAYS bldg. faces north SIDE FRONT 21. ORIGINAL USE, IF APPARENT PRESENT LOCAL NAME(S) 34. WALL TREATMENT resort cabin stucco 22. PRESENT USE 35. PLAN SHAPE rect residence 23. OWNERSHIP PUBLIC (CHANGES ADDITION ((EXPLAIN IN PRIVATE(X) ALTERED (NO. 421 24. OWNER'S NAME AND ADDRESS MOVED (IF KNOWN 37. CONDITION INTERIOR 9. COORDINATES UTM EXTERIOR_ fair LAT LONG 25. OPEN TO PUBLIC? 36. PRESERVATION UNDERWAY ? YES (DESIGNATION(S) NO(v.) NO (x) STRUCTURE() SITE () OBJECT (BUILDING (v) 26. LOCAL CONTACT PERSON OR ORGANIZATION 39. ENDANGERED? YES (BY WHAT? NO (X) II. ON NATIONAL REGISTER ? YES (12. IS IT ELIGIBLE?) YES (X) NO (NO (27. OTHER SURVEYS IN WHICH INCLUDED 14. DISTRICT YES (YES (X 13. PART OF ESTAB. 40. VISIBLE FROM YES () PUBLIC ROAD ? HIST. DISTRICT ? NO (X) NO (DISTANCE FROM AND 15. NAME OF ESTABLISHED DISTRICT FRONTAGE ON ROAD 201 42. FURTHER DESCRIPTION OF IMPORTANT FEATURES **PHOTO** Painted rock veneer on foundation MUST BE PROVIDED 43. HISTORY AND SIGNIFICANCE appears to be one of the small resort ventures in the area that followed WWII. HENMOT 44. DESCRIPTION OF ENVIRONMENT AND OUTBUILDINGS The 2 cabins to the south appear to have been part of the same commercial property, but appear to have been built later- they; re sited differently and have unadorned concret 45. SOURCES OF INFORMATION 46. PREPARED BY LM-P on site inspection 47. ORGANIZATION K&M RETURN THIS FORM WHEN COMPLETED TO: OFFICE OF HISTORIC PRESERVATION 48. DATE 49. REVISION DATE(S) P.O. BOX 176

11-89

	Sketch map of location	Site No	
			\$
Section	Township	Range	

	 1	N -	 _
Indicate part of section included in sketch map.	•		
W			 E
•	- -		





ARCHITECTURAL/HISTORIC	INVENTORY SURVEY FORM	TA-AS-011-207
i. No. 10	4. PRESENT LOCAL NAME(S) OR DESIGNATION	• • • • • • • • • • • • • • • • • • • •
2. COUNTY	Rockaway Fire Dept.	
Taney	5. OTHER NAME(S)	
B. LOCATION OF COS	Mueller's Garage	
6. SPECIFIC LEGAL LOCATION TOWNSHIP RANGE SECTION	16. THEMATIC CATEGORY COMMErcial	28. NO. OF STORIES 1 29. BASEMENT? YES (X)
IF CITY OR TOWN, STREET ADDRESS	IT. DATE(\$) OR PERIOD	NO()
Veneer Avenue		30. FOUNDATION MATERIAL concrete
7. CITY OR TOWN IF RURAL, VICINITY Rockaway Beach	is. STYLE OR DESIGN vernacular	31. WALL CONSTRUCTION
8. DESCRIPTION OF LOCATION	19. ARCHITECT OR ENGINEER	frame 32 ROOF TYPE AND MATERIAL
	20. CONTRACTOR OR BUILDER	gable/corrugated meta.
Bldg. faces south; main entr		33. NO. OF BAYS FRONT SIDE
on east. Sited on steep sout sloping lot.	nern 21. ORIGINAL USE, IF APPARENT commercial garage	34. WALL TREATMENT
21001116 1000	22. PRESENT USE city fire dept.	wood/metal 35. PLAN SHAPE rect
		PUBLIC () 36. CHANGES ADDITION (X)
		NO. 42/
	24. OWNER'S NAME AND ADDRESS IF KNOWN	37. CONDITION fair
9. COORDINATES UTM	•	
LAT Long	25. OPEN TO PUBLIC?	YES() 36, PRESERVATION YES()
IO. SITE () STRUCT		NO(X) UNDERWAY ? NO(X)
	ES (X)	BY WHAT? NO (X)
NO (V)	NO() 27, OTHER SURVEYS IN WHICH INCI ES() NO(X)	40. VISIBLE FROM YES () PUBLIC ROAD ? NO (X)
15. NAME OF ESTABLISHED DISTRICT	·	41. DISTANCE FROM AND FRONTAGE ON ROAD
covered with pressed tin sid joined by beaded mortar. Gr divided into tourist rental Mechanics grease pit has been on east, dug into earth slop two parallel I beams resting	PEATURES exterior and all of northern ext ing which resembles rusticated be ound floor on southern side of be units as part of Reed's Roost Co n added onto northern side of bu e. This addition has rock walls atop the walls for cars to driv cont. A Reeds Roost tourist cot	plock building bttages. BE provided re into.
	-	
44. DESCRIPTION OF ENVIRONMENT AND	UTBUILDINGS	
45. SOURCES OF INFORMATION		46. PREPARED BY
on site inspection		LM-P 47. ORGANIZATION
RETURN THIS FORM WHEN COMPLET	D TO: OFFICE OF HISTORIC PRESERVA	Valon & Monnou

MISSOURI OFFICE OF HISTORIC PRESERVATION

	Sketch map of location	Site No.	
			•
Section	Township	Range	

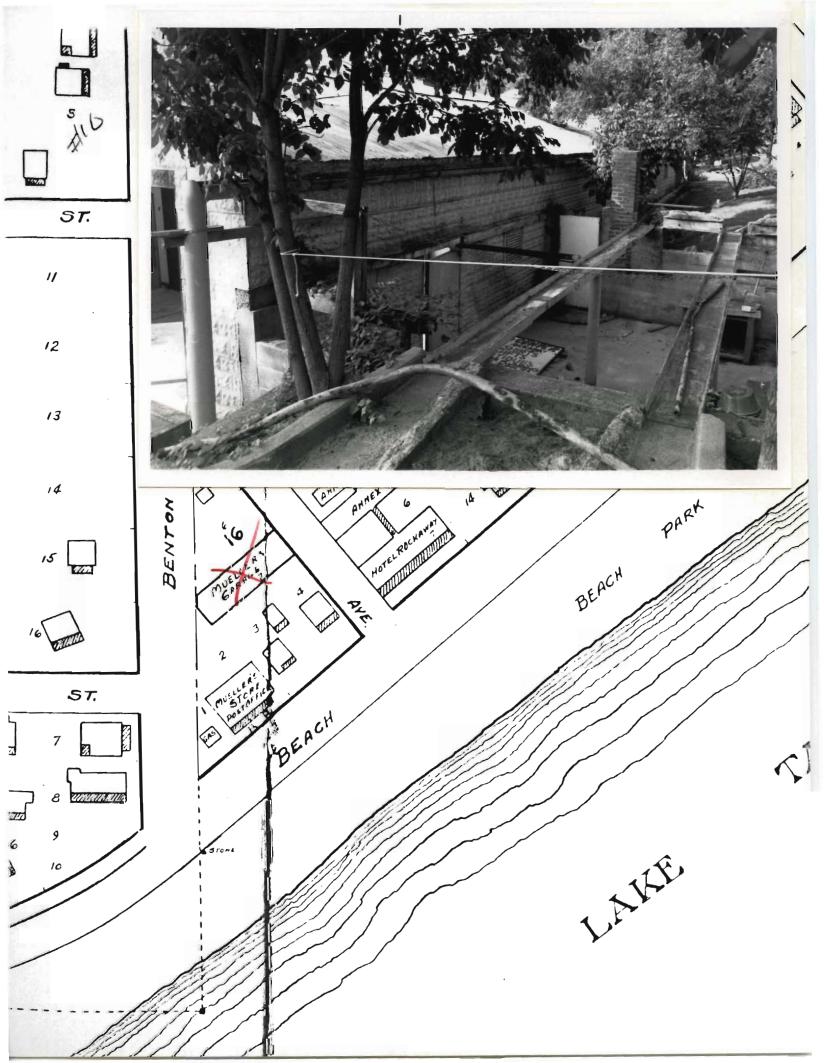
	1	N .		_
Indicate part of section included in sketch map.	-			
w				E
			• •	

Section	То	wnship	Range	
Indicate the chief topogrosing the site area with dotted dditional pages.	aphical features, such as st ed line. Note scale of map	treams and elevations. All and portion of section i	iso indicate houses and road notuded in sketch map. Inc	ls. Indicate the site location l lude drawings, photographs,
·		1	N .	
cate part of ion included in ch map.	,			
w				
-				
_			<u> </u>	

Sketch map of location

Site No.

MISSOURI OFFICE OF HISTORIC PRESERVATION ARCHITECTURAL/HISTORIC INVENTORY SURVEY FORM I. NO. 4. PRESENT LOCAL NAME(S) OR DESIGNATION(S) 2. COUNTY 5. OTHER NAME(S) 3. LOCATION OF NEGATIVES Taraa 6. SPECIFIC LEGAL LOCATION 6. THEMATIC CATEGORY 28. NO. OF STORIES TOWNSHIP RANGE SECTION MANADOLA 29. BASEMENT ? COUNTY IF CITY OR TOWN, STREET ADDRESS NO (IT. DATE(S) OR PERIOD 30. FOUNDATION MATERIAL M 7, CITY OR TOWN IF RURAL , VICINITY IS. STYLE OR DESIGN MINLOU CONSTRUCTION 31. WALL Mane 19. ARCHITECT OR ENGINEER 8. DESCRIPTION OF LOCATION 32. ROOF TYPE AND MATERIAL MAHUDAT Bulding Josep South 20. CONTRACTOR OR BUILDER 33. NO. OF BAYS . ain entrance FRONT SIDE 21. ORIGINAL USE, IF APPARENT PRESENT LOCAL NAME(S) 34. WALL TREATMENT 22. PRESENT USE 35. PLAN SHAPE 23. OWNERSHIP PUBLIC (36. CHANGES ADDITION (X) PRIVATE() ALTERED (NO. 42) 24. OWNER'S NAME AND ADDRESS MOVED (IF KNOWN 37. CONDITION INTERIOR. COORDINATES EXTERIOR. LAT 엻 LONG 25. OPEN TO PUBLIC 2 YES (PRESERVATION YES (DESIGNATION(S NO () NO (STRUCTURE (10. SITE (BUILDING (X) OBJECT (26. LOCAL CONTACT PERSON OR ORGANIZATION 39. ENDANGERED? YES (BY WHAT ? II. ON NATIONAL YES (12, IS IT ELIGIBLE? YES (V) NO () REGISTER ? NO (NO (27. OTHER SURVEYS IN WHICH INCLUDED 14. DISTRICT YES () POTENTIAL ? NO () 40. VISIBLE FROM PUBLIC ROAD ? 13. PART OF ESTAB. YES (YES (HIST. DISTRICT ? NO (NO (X) 15. NAME OF ESTABLISHED DISTRICT 41. DISTANCE FROM AND FRONTAGE ON ROAD 42. FURTHER DESCRIPTION OF IMPORTANT FEATURES eastern and southern exterist and all o **PHOTO** MUST exterest covered with steered tin resembly Kusticated Hock PROVIDED on routhern 43. HISTORY AND SIGNIFICANCE (47 rental units as part of Rudo Rood Colloger. The chance great pit has been added onto it walls and two parallel I beams rese druce outo. a Buda to It variust the 44. DESCRIPTION OF ENVIRONMENT AND OUTBUILDINGS 46. PREPARED BY 45. SOURCES OF INFORMATION 47. ORGANIZATION RETURN THIS FORM WHEN COMPLETED TO: OFFICE OF HISTORIC PRESERVATION 49. REVISION DATE(S) BOX 176





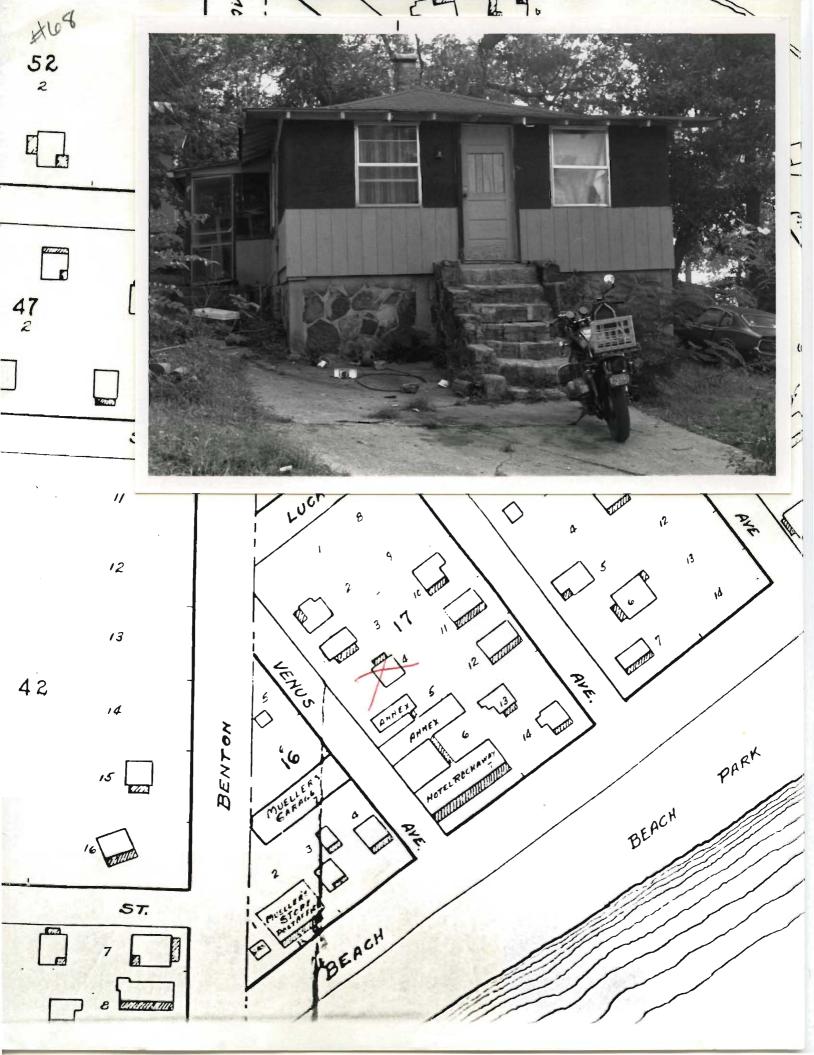
MISSOURI OFFICE OF HISTORIC PRESERVATION TA-AS-011-208 ARCHITECTURAL/HISTORIC INVENTORY SURVEY FORM I. NO. 4. PRESENT LOCAL NAME(S) OR DESIGNATION(S) ₹ 2. COUNTY Taney 5. OTHER NAME(S) 3. LOCATION OF NEGATIVES COS cabin/house 6. SPECIFIC LEGAL LOCATION 16. THEMATIC CATEGORY 28. NO. OF STORIES TOWNSHIP RANGE SECTION 29. BASEMENT? YES (COUNTY tourism/resort IF CITY OR TOWN, STREET ADDRESS NO (X) 17. DATE(S) OR PERIOD C.1925 Venus Ave 30. FOUNDATION MATERIAL pier/concrete IF RURAL, VICINITY IS. STYLE OR DESIGN 7. CITY OR TOWN IF RUE Rockaway Beach vernacular 31. WALL CONSTRUCTION frame 19. ARCHITECT OR ENGINEER 8. DESCRIPTION OF LOCATION 32. ROOF TYPE AND MATERIAL hip/asphalt 20. CONTRACTOR OR BUILDER 33, NO. OF BAYS FRONT SIDE 21. ORIGINAL USE, IF APPARENT SUMMER Cabin Bldg. faces west on south PRESENT LOCAL 34. WALL TREATMENT sloping lot. wood 22. PRESENT USE square 35. PLAN SHAPE residence 23 OWNERSHIP PUBLIC (36. CHANGES ADDITION ((EXPLAIN IN PRIVATE (X) ALTERED (NO. 42) 24. OWNER'S MOVED (NAME(S) NAME AND ADDRESS IF KNOWN 37. CONDITION INTERIOR COORDINATES UTM EXTERIOR fair LAT LONG 25. OPEN TO PUBLIC? YES(38. PRESERVATION UNDERWAY ? YES (DESIGNATION(S) NO (X STRUCTURE() NO (v) SITE () 10 BUILDING (X) OBJECT () 26. LOCAL CONTACT PERSON OR ORGANIZATION 39. ENDANGERED? YES (X) BY WHAT ? ON NATIONAL YES () 12. IT 15 YES(X) NO (REGISTER ? ELIGIBLE ? neglect NO (X) MO (27. OTHER SURVEYS IN WHICH INCLUDED 40. VISIBLE FROM PUBLIC ROAD ? YES (X 14. DISTRICT YES (IS PART OF ESTAB. YES (• POTENTIAL? NO(X) HIST. DISTRICT ? NO (NO (DISTANCE FROM AND FRONTAGE ON ROAD IS. NAME OF ESTABLISHED DISTRICT 401 42. FURTHER DESCRIPTION OF IMPORTANT FEATURES **PHOTO** Hip roof features flaring Japanesque-style eaves; fieldstone MUST entrance steps are bordered by low, stepped, fieldstone wall. BE PROVIDED 43. HISTORY AND SIGNIFICANCE one of the older resort cabins with its pier foundation underpinned later, new siding applied, and is now year round housing. 44. DESCRIPTION OF ENVIRONMENT AND OUTBUILDINGS narrow unkept lot 46. PREPARED BY 45. SOURCES OF INFORMATION LM-P 47. ORGANIZATION on site inspection RETURN THIS FORM WHEN COMPLETED TO: OFFICE OF HISTORIC PRESERVATION

P.O. BOX 176

48. DATE 49. REVISION DATE(S)

	Sketch map of location	3/te 140	
			•
			1
Section	Township	Range	

	N				
Indicate part of section included in sketch map.		•		·	
		·			
W				•	
-					
•					,





MISSOURI OFFICE OF HISTORIC **PRESERVATION** TA-AS-011-209 ARCHITECTURAL/HISTORIC INVENTORY SURVEY FORM I. NO. 4. PRESENT LOCAL NAME(S) OR DESIGNATION(S) 67 ₹ 2. COUNTY Taney 5. OTHER NAME(S) LOCATION OF NEGATIVES 6. SPECIFIC LEGAL LOCATION 16. THEMATIC CATEGORY tourism/resort 28. NO. OF STORIES TOWNSHIP RANGE SECTION YES (X) 29. BASEMENT 9 IF CITY OR TOWN, STREET ADDRESS cellar space NO (IT. DATE(S) OR PERIOD Wildflower Ave c.1930's 30. FOUNDATION MATERIAL concrete? 7. CITY OR TOWN IF RURAL , VICINITY IS. STYLE OR DESIGN Rockaway Beach 31. WALL CONSTRUCTION vernacular frame 19. ARCHITECT OR ENGINEER 8. DESCRIPTION OF LOCATION 32. ROOF TYPE AND MATERIAL Bldg. faces east 20. CONTRACTOR OR BUILDER gable/asphalt 33. NO. OF BAYS SIDE FRONT 21. ORIGINAL USE, IF APPARENT summer cabin PRESENT LOCAL NAME(S) 34. WALL TREATMENT stucco 22. PRESENT USE residence 35. PLAN SHAPE Square 23. OWNERSHIP PUBLIC (CHANGES ADDITION (EXPLAIN IN PRIVATE(X) ALTERED (NO. 42) 24. OWNER'S NAME AND ADDRESS MOVED (IF KNOWN 37. CONDITION INTERIOR COORDINATES UTM LAT EXTERIOR_good LONG 25. OPEN TO PUBLIC? YES(36. PRESERVATION UNDERWAY ? YES (DESIGNATION(S NO(X) SITE () STRUCTURE (NO (X 10 BUILDING (X) OBJECT (YES (26. LOCAL CONTACT PERSON OR ORGANIZATION 39. ENDANGERED? BY WHAT ? ON NATIONAL REGISTER ? YES () IS IT YES(X) NO (X) 12. NO (X) NO (27. OTHER SURVEYS IN WHICH INCLUDED 14. DISTRICT YES (-YES (X) VISIBLE FROM PUBLIC ROAD ? YES (X) YES (13. PART OF ESTAB. HIST. DISTRICT ? NO (X) NO (DISTANCE FROM AND 15. NAME OF ESTABLISHED DISTRICT FRONTAGE ON ROAD 201 42. FURTHER DESCRIPTION OF IMPORTANT FEATURES **PHOTO** enclosed porch on southeast corner features fieldstone corner MUST post extending up from ground; entrance steps bordered by low fieldstone walls. Crawl space entry on SE. Foundation has BE fieldstone veneer. PROVIDED 43. HISTORY AND SIGNIFICANCE one of the many area seasonal properties that have become year-around housing; one is an excellent representative type. 44. DESCRIPTION OF ENVIRONMENT AND OUTBUILDINGS spacious corner lot that is well-maintained PREPARED BY 45. SOURCES OF INFORMATION LM-P on site inspection 47. ORGANIZATION K&M RETURN THIS FORM WHEN COMPLETED TO: OFFICE OF HISTORIC PRESERVATION

P.O. BOX 176


48. DATE 49. REVISION

DATE(S)

Sketch map of location	Site I	٠	

		:	
Section	Township	Range	

		1	N		
Indicate part of section included in sketch map.		•			
				·	
W					E
-					
•	_		<u> </u>		





MISSOURI OFFICE OF HISTORIC **PRESERVATION** ARCHITECTURAL/HISTORIC INVENTORY SURVEY FORM TA-AS-611-210 4. PRESENT LOCAL NAME(S) OR DESIGNATION(S) I. NO. 25 ₹ 2. county Taney 5. OTHER NAME(S) LOCATION OF COS NEGATIVES 6. SPECIFIC LEGAL LOCATION IS. THEMATIC CATEGORY 28. NO. OF STORIES TOWNSHIP___ SECTION tourism/resort RANGE YES (COUNTY 29. BASEMENT ? IF CITY OR TOWN, STREET ADDRESS NO(X) IT. DATE(S) OR PERIOD Wildflower Ave. c.1930 30. FOUNDATION MATERIAL concrete 7. CITY OR TOWN IF RURAL, VICINITY IS. STYLE OR DESIGN Rockaway Beach vernacular 31. WALL CONSTRUCTION frame 19. ARCHITECT OR ENGINEER 8. DESCRIPTION OF LOCATION 32. ROOF TYPE AND MATERIAL gable/asphalt 20. CONTRACTOR OR BUILDER 33. NO. OF BAYS Bldg. faces east SIDE FRONT 21. ORIGINAL USE, IF APPARENT summer cottage PRESENT LOCAL NAME(S) 34. WALL TREATMENT wood 22. PRESENT USE residence 35. PLAN SHAPE square 23. OWNERSHIP PUBLIC (ADDITION (X) 36. CHANGES (EXPLAIN IN PRIVATE(X) ALTERED (NO. 42) MOVED (24. OWNER'S NAME AND ADDRESS IF KNOWN 37. CONDITION INTERIOR 9. COORDINATES UTM good EXTERIOR. LAT LONG 25. OPEN TO PUBLIC? YFS! PRESERVATION UNDERWAY ? YES (DESIGNATION(S) NO for NO (v SITE () STRUCTURE (BUILDING (X) OBJECT (26. LOCAL CONTACT PERSON OR ORGANIZATION 39. ENDANGERED? YES (YES () 12. IS IT ELIGIBLE? BY WHAT ? II. ON NATIONAL REGISTER ? NO (X) NO (X) NO (27. OTHER SURVEYS IN WHICH INCLUDED 14. DISTRICT YES (X) VISIBLE FROM YES! YES (POTENTIAL? NO(X) PUBLIC ROAD ? HIST, DISTRICT ? NO (X) NO (15. NAME OF ESTABLISHED DISTRICT 41. DISTANCE FROM AND FRONTAGE ON ROAD 70' 42. FURTHER DESCRIPTION OF IMPORTANT FEATURES **PHOTO** Rock veneer on entryway steps and bottom story wall near entry MUST Addition appears to have been built onto east side, north of entry, subsequent to 1933. BE PROVIDED 43. HISTORY AND SIGNIFICANCE 44. DESCRIPTION OF ENVIRONMENT AND OUTBUILDINGS Rock retaining walls on east and north 46. PREPARED BY 45. SOURCES OF INFORMATION on site inspection 47. ORGANIZATION Kalen & Morrow

48. DATE 49. REVISION DATE(S)

RETURN THIS FORM WHEN COMPLETED TO: OFFICE OF HISTORIC PRESERVATION

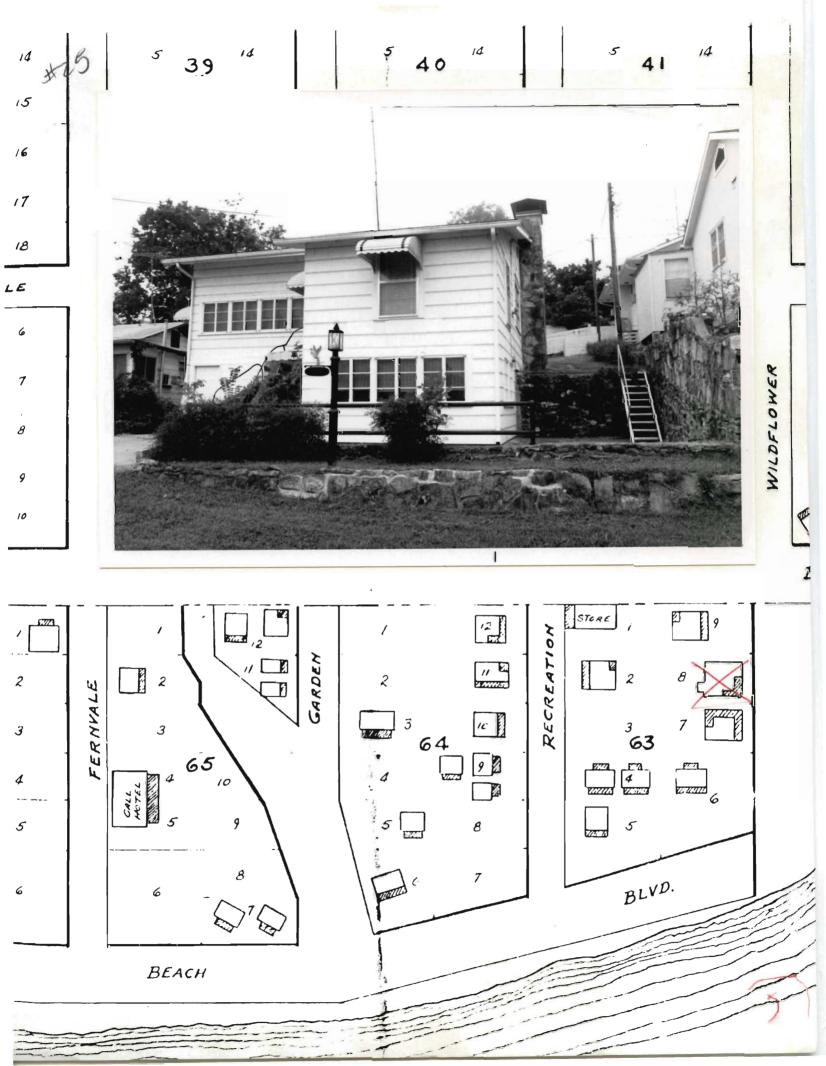
P.O. BOX 176

Section		Township	Range		—
Indicate the chief to enclosing the site area with on additional pages.	pographical features, such a dotted line. Note scale of m	nap and portion of section i		s. Indicate the site location ude drawings, photographs	by , etc.
		1	N .		
Indicate part of section included in sketch map.				·	
w					E
				•	
-					

Sketch map of location

Notes:

S

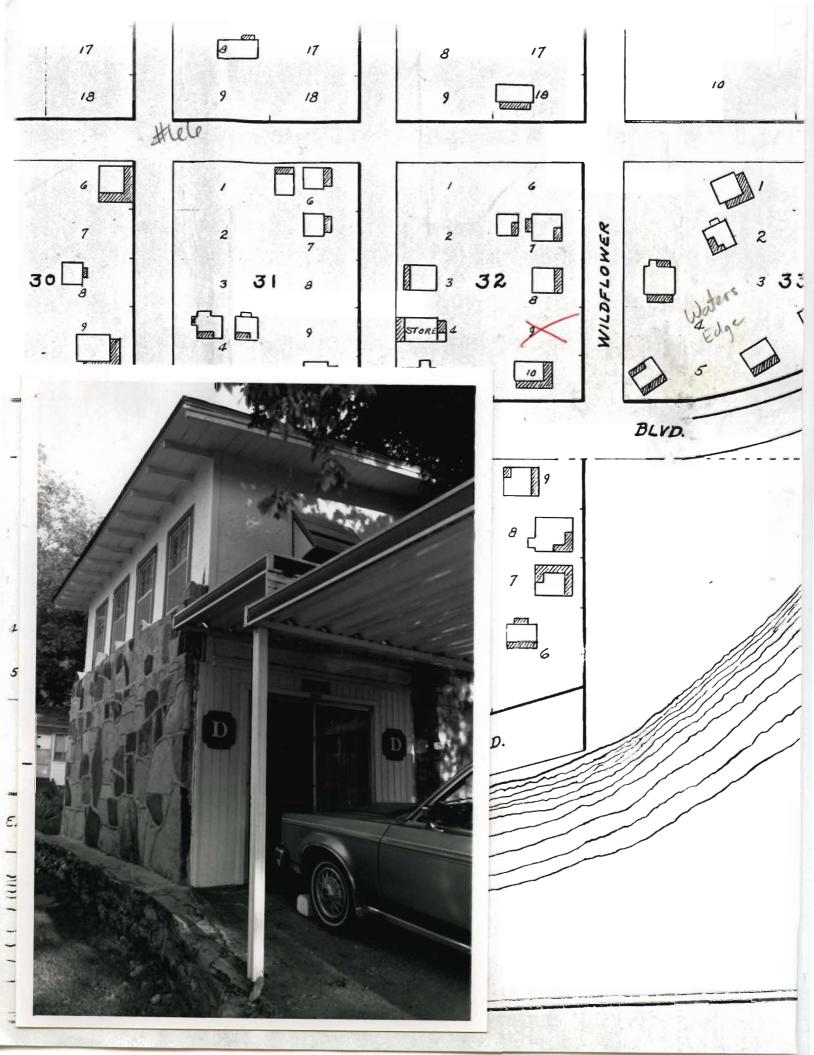




NO.	4. PRESENT LOCAL NAME(S) OR DESIGNATION(S)		
66	Dietz house/"Voilan"		
COUNTY	5. OTHER NAME(S)		
LOCATION OF NEGATIVES			
SPECIFIC LEGAL LOCATION	IG. THEMATIC CATEGORY	28. NO. OF STORIES	!
TOWNSHIP RANGE SECTION IF CITY OR TOWN, STREET ADDRESS	tourism/resort 17. DATE(\$) OR PERIOD	29. BASEMENT? YES () NO $(\chi$)	
Wildflower Ave.	II. BATELS ON PERIOD	30. FOUNDATION MATERIAL	
CITY OR TOWN IF RURAL, VICINITY	IS. STYLE OR DESIGN	concrete 31. WALL CONSTRUCTION	
Rockaway Beach DESCRIPTION OF LOCATION	vernacular 19. ARCHITECT OR ENGINEER	frame	
		32. ROOF TYPE AND MATERIAL gable/asphalt	
Bldg. faces south; entranc	e 20. CONTRACTOR OR BUILDER	33. NO. OF BAYS	
on east.	21. ORIGINAL USE, IF APPARENT summer home	FRONT SIDE 34. WALL TREATMENT	3
	22. PRESENT USE	stucco/wood	
	residence	35. PLAN SHAPE rect	
	23. OWNERSHIP PUBLIC (PRIVATE (X	CEVEN AIN IN	1
	24. OWNER'S NAME AND ADDRESS IF KNOWN	MOVED()	į
COORDINATES UTM		37. CONDITION 4	(e) Surrou
LAT		exterior good	ş
LONG SITE () STRUCTU	25. OPEN TO PUBLIC? YES(INIDERWAY	
	/RE()=	, a (2.)	į
	CT() 26. LOCAL CONTACT PERSON OR ORGANIZATION	N 39. ENDANGERED? YES()	2016
ON NATIONAL YES () 12. IS IT Y	26. LOCAL CONTACT PERSON OR ORGANIZATION		
ON NATIONAL YES () 12, 15 IT Y REGISTER ? NO (X) ELIGIBLE ?	26. LOCAL CONTACT PERSON OR ORGANIZATION (ES (X) NO () 27. OTHER SURVEYS IN WHICH INCLUDED	39. ENDANGERED? YES() BY WHAT? NO(X) 40. VISIBLE FROM YES(X)	reienzi (Arte)
ON NATIONAL YES () 12. IS IT YES () ELIGIBLE? PART OF ESTAB. YES () 14. DISTRICT YES () POTENTIAL?	26. LOCAL CONTACT PERSON OR ORGANIZATION (ES (X) NO () 27. OTHER SURVEYS IN WHICH INCLUDED	39. ENDANGERED? YES() BY WHAT? NO(X) 40. VISIBLE FROM YES(X) PUBLIC ROAD? NO()	reigna i Ca (e)
ON NATIONAL YES () 12. IS IT YES () ELIGIBLE? PART OF ESTAB. YES () 14. DISTRICT YES () POTENTIAL?	26. LOCAL CONTACT PERSON OR ORGANIZATION (ES (X) NO () 27. OTHER SURVEYS IN WHICH INCLUDED	39. ENDANGERED? YES() BY WHAT? NO(X) 40. VISIBLE FROM YES(X)	
ON NATIONAL YES () REGISTER ? NO (X) PART OF ESTAB. YES () HIST. DISTRICT ? NO (X) NAME OF ESTABLISHED DISTRICT	26. LOCAL CONTACT PERSON OR ORGANIZATION (ES(X) NO()) 27. OTHER SURVEYS IN WHICH INCLUDED (100)	39. ENDANGERED? BY WHAT? 40. VISIBLE FROM YES(X) PUBLIC ROAD? 41. DISTANCE FROM AND FRONTAGE ON ROAD 20!	Ģ
ON NATIONAL YES () 12. IS IT YES () ELIGIBLE? PART OF ESTAB. YES () 14. DISTRICT YES () POTENTIAL? NAME OF ESTABLISHED DISTRICT POTENTIAL?	26. LOCAL CONTACT PERSON OR ORGANIZATION (ES (X) (NO ())	39. ENDANGERED? YES() BY WHAT? YES() 40. VISIBLE FROM YES(X) PUBLIC ROAD? NO() 41. DISTANCE FROM AND FRONTAGE ON ROAD 20'	Ģ
ON NATIONAL YES () 12. IS IT YES () 12. IS IT YES () 14. DISTRICT YES () 15. DISTRICT YES () 16. DISTRICT YES () 16. DISTRICT YES () 17. DISTRICT YES () 18. DISTRICT YES () 19. DISTRICT YES	26. LOCAL CONTACT PERSON OR ORGANIZATION (ES(X)) NO() 27. OTHER SURVEYS IN WHICH INCLUDED (ES(X)) NO() FEATURES ared with flagstone on south and east; north. Rock work on east shows that	39. ENDANGERED? BY WHAT? 40. VISIBLE FROM YES(X) PUBLIC ROAD? 41. DISTANCE FROM AND FRONTAGE ON ROAD 20!	
ON NATIONAL YES () 12. IS IT YES () 12. IS IT YES () 14. DISTRICT YES () 14. DISTRICT YES () 15. DISTRICT YES () 16. DISTRICT YES () 16. DISTRICT YES () 17. DISTRICT YES () 18. DISTRICT YES () 19. DISTRICT YES	26. LOCAL CONTACT PERSON OR ORGANIZATION (ES(X)) NO() 27. OTHER SURVEYS IN WHICH INCLUDED (ES(X)) NO() FEATURES Pred with flagstone on south and east; north. Rock work on east shows that expinned with flagstone. Resort style	39. ENDANGERED? YES() BY WHAT? YES() 40. VISIBLE FROM YES(X) PUBLIC ROAD? NO() 41. DISTANCE FROM AND FRONTAGE ON ROAD 20'	
ON NATIONAL YES () 12. IS IT YES () NO (X) PART OF ESTAB. YES () 14. DISTRICT YES () NO (X) NAME OF ESTABLISHED DISTRICT POTENTIAL? LOWER STORY ON HOUSE VENCE both levels flagstoned on	26. LOCAL CONTACT PERSON OR ORGANIZATION (ES(X)) NO() 27. OTHER SURVEYS IN WHICH INCLUDED (ES(X)) NO() FEATURES Pred with flagstone on south and east; north. Rock work on east shows that expinned with flagstone. Resort style	39. ENDANGERED? BY WHAT? 40. VISIBLE FROM YES(X) PUBLIC ROAD? 41. DISTANCE FROM AND FRONTAGE ON ROAD 20' PHOTO MUST	0.00
PART OF ESTAB. YES () HIST. DISTRICT YES () HIST. DISTRICT? NO () NO	26. LOCAL CONTACT PERSON OR ORGANIZATION (ES(X)) NO() 27. OTHER SURVEYS IN WHICH INCLUDED (ES(X)) NO() FEATURES Pred with flagstone on south and east; north. Rock work on east shows that expinned with flagstone. Resort style	39. ENDANGERED? BY WHAT? 40. VISIBLE FROM YES(X) PUBLIC ROAD? 41. DISTANCE FROM AND FRONTAGE ON ROAD 20' PHOTO MUST BE	
ON NATIONAL YES () 12. IS IT YEGISTER? PART OF ESTAB. YES () 14. DISTRICT YEST. DISTRICT? NAME OF ESTABLISHED DISTRICT POTENTIAL? LOWER STABLISHED DISTRICT LOWER STABLISHED DISTRICT LOWER STABLISHED DISTRICT LOWER STABLISHED DISTRICT AND SIGNIFICANCE	26. LOCAL CONTACT PERSON OR ORGANIZATION (25(X)) NO() 27. OTHER SURVEYS IN WHICH INCLUDED (25(X)) NO() FEATURES Pred with flagstone on south and east; north. Rock work on east shows that expinned with flagstone. Resort style at sides.	39. ENDANGERED? BY WHAT? 40. VISIBLE FROM YES (X) PUBLIC ROAD? 41. DISTANCE FROM AND FRONTAGE ON ROAD 20 ' PHOTO MUST BE PROVIDED	
ON NATIONAL YES () 12. IS IT YEGISTER? PART OF ESTAB. YES () 14. DISTRICT YEST. DISTRICT? NAME OF ESTABLISHED DISTRICT POTENTIAL? LOWER STABLISHED DISTRICT LOWER STABLISHED DISTRICT LOWER STABLISHED DISTRICT LOWER STABLISHED DISTRICT AND SIGNIFICANCE	26. LOCAL CONTACT PERSON OR ORGANIZATION (ES(X)) NO() 27. OTHER SURVEYS IN WHICH INCLUDED (ES(X)) NO() FEATURES Pred with flagstone on south and east; north. Rock work on east shows that expinned with flagstone. Resort style	39. ENDANGERED? BY WHAT? 40. VISIBLE FROM YES (X) PUBLIC ROAD? 41. DISTANCE FROM AND FRONTAGE ON ROAD 20 ' PHOTO MUST BE PROVIDED	
ON NATIONAL YES () 12. IS IT YES () NO (X) PART OF ESTAB. YES () 14. DISTRICT YES () NO (X) NAME OF ESTABLISHED DISTRICT 2. FURTHER DESCRIPTION OF IMPORTANT Lower story on house venee both levels flagstoned on rock piers were later unde sun porch on south and eas 3. HISTORY AND SIGNIFICANCE a rather extraordinary examples of the sun porch of the sun	26. LOCAL CONTACT PERSON OR ORGANIZATION (25(X)) NO() 27. OTHER SURVEYS IN WHICH INCLUDED (25(X)) NO() FEATURES Pred with flagstone on south and east; north. Rock work on east shows that expinned with flagstone. Resort style at sides.	39. ENDANGERED? BY WHAT? 40. VISIBLE FROM YES (X) PUBLIC ROAD? 41. DISTANCE FROM AND FRONTAGE ON ROAD 20 ' PHOTO MUST BE PROVIDED	
ON NATIONAL YES () 12. IS IT YES () NO (X) PART OF ESTAB. YES () 14. DISTRICT YES () NO (X) NAME OF ESTABLISHED DISTRICT 2. FURTHER DESCRIPTION OF IMPORTANT Lower story on house venee both levels flagstoned on rock piers were later unde sun porch on south and eas 3. HISTORY AND SIGNIFICANCE a rather extraordinary examples of the sun porch of the sun	26. LOCAL CONTACT PERSON OR ORGANIZATION (25(X)) NO() 27. OTHER SURVEYS IN WHICH INCLUDED (25(X)) NO() FEATURES Pred with flagstone on south and east; north. Rock work on east shows that expinned with flagstone. Resort style at sides.	39. ENDANGERED? BY WHAT? 40. VISIBLE FROM YES (X) PUBLIC ROAD? 41. DISTANCE FROM AND FRONTAGE ON ROAD 20 ' PHOTO MUST BE PROVIDED	
PART OF ESTAB. YES () NO (X) PART OF ESTAB. YES () NO (X) NAME OF ESTABLISHED DISTRICT POTENTIAL? PART OF ESTAB. YES () NO (X) NAME OF ESTABLISHED DISTRICT Lower story on house venee both levels flagstoned on rock piers were later unde sun porch on south and eas 3. HISTORY AND SIGNIFICANCE a rather extraordinary exa	26. LOCAL CONTACT PERSON OR ORGANIZATION (25(X)) NO() 27. OTHER SURVEYS IN WHICH INCLUDED (25(X)) NO() FEATURES Pred with flagstone on south and east; north. Rock work on east shows that expinned with flagstone. Resort style at sides.	39. ENDANGERED? BY WHAT? 40. VISIBLE FROM YES (X) PUBLIC ROAD? 41. DISTANCE FROM AND FRONTAGE ON ROAD 20 ' PHOTO MUST BE PROVIDED	
PART OF ESTAB. YES () NO (X) PART OF ESTAB. YES () NO (X) NAME OF ESTABLISHED DISTRICT POTENTIAL? PART OF ESTAB. YES () NO (X) NAME OF ESTABLISHED DISTRICT Lower story on house venee both levels flagstoned on rock piers were later unde sun porch on south and eas 3. HISTORY AND SIGNIFICANCE a rather extraordinary exa	26. LOCAL CONTACT PERSON OR ORGANIZATION (25(X)) NO() 27. OTHER SURVEYS IN WHICH INCLUDED (25(X)) NO() FEATURES Pred with flagstone on south and east; north. Rock work on east shows that expinned with flagstone. Resort style at sides.	39. ENDANGERED? BY WHAT? 40. VISIBLE FROM YES (X) PUBLIC ROAD? 41. DISTANCE FROM AND FRONTAGE ON ROAD 20 ' PHOTO MUST BE PROVIDED	
PART OF ESTAB. YES () NO (X) PART OF ESTAB. YES () NO (X) NAME OF ESTABLISHED DISTRICT POTENTIAL? PART OF ESTAB. YES () NO (X) NAME OF ESTABLISHED DISTRICT Lower story on house venee both levels flagstoned on rock piers were later unde sun porch on south and eas 3. HISTORY AND SIGNIFICANCE a rather extraordinary exa	26. LOCAL CONTACT PERSON OR ORGANIZATION (ES(X)) NO() 27. OTHER SURVEYS IN WHICH INCLUDED (ES(X)) NO() FEATURES Pred with flagstone on south and east; north. Rock work on east shows that repinned with flagstone. Resort style t sides. Imple of the regional skirt rock aesthe	39. ENDANGERED? BY WHAT? 40. VISIBLE FROM YES (X) PUBLIC ROAD? 41. DISTANCE FROM AND FRONTAGE ON ROAD 20 ' PHOTO MUST BE PROVIDED	C. CITIES TO CONTRACT TO
ON NATIONAL YES () 12. IS IT YES () 14. DISTRICT YES () HIST. DISTRICT? NO () 14. DISTRICT YES () HIST. DISTRICT? NAME OF ESTABLISHED DISTRICT Lower story on house venee both levels flagstoned on rock piers were later under sun porch on south and eas post-WWII.	26. LOCAL CONTACT PERSON OR ORGANIZATION (ES(X)) NO() 27. OTHER SURVEYS IN WHICH INCLUDED (PES(X)) NO() PEATURES Pred with flagstone on south and east; north. Rock work on east shows that rpinned with flagstone. Resort style It sides. Minute of the regional skirt rock aesthe	39. ENDANGERED? BY WHAT? 40. VISIBLE FROM YES (X) PUBLIC ROAD? 41. DISTANCE FROM AND FRONTAGE ON ROAD 20 ' PHOTO MUST BE PROVIDED	G. CITED TOTAL CO.
ON NATIONAL YES () 12. IS IT YES () 14. DISTRICT YES () HIST. DISTRICT? NO () NO (26. LOCAL CONTACT PERSON OR ORGANIZATION (ES(X)) NO() 27. OTHER SURVEYS IN WHICH INCLUDED (ES(X)) NO() FEATURES Pred with flagstone on south and east; north. Rock work on east shows that repinned with flagstone. Resort style t sides. Imple of the regional skirt rock aesthe	39. ENDANGERED? BY WHAT? 40. VISIBLE FROM YES (X) PUBLIC ROAD? 41. DISTANCE FROM AND FRONTAGE ON ROAD 20 ' PHOTO MUST BE PROVIDED	C. CITIES TO CONTRACT TO
ON NATIONAL YES () 12. IS IT YELIGIBLE? PART OF ESTAB. YES () 14. DISTRICT YEST () 15. DISTRICT YEST () 15. DISTRICT YEST () 16. DISTRICT YEST () 16. DISTRICT YEST () 16. DISTRICT PART OF ESTABLISHED DISTRICT POTENTIAL? 1. LOWER STORY ON HOUSE VENEE both levels flagstoned on rock piers were later under sun porch on south and east post—WWII.	26. LOCAL CONTACT PERSON OR ORGANIZATION (ES(X)) NO() 27. OTHER SURVEYS IN WHICH INCLUDED (PES(X)) NO() PEATURES Pred with flagstone on south and east; north. Rock work on east shows that rpinned with flagstone. Resort style It sides. Minute of the regional skirt rock aesthe	39. ENDANGERED? BY WHAT? 40. VISIBLE FROM YES(X) PUBLIC ROAD? 41. DISTANCE FROM AND FRONTAGE ON ROAD 20' PHOTO MUST BE PROVIDED 46. PREPARED BY	G. CITED TOTAL CO.
PART OF ESTAB. YES() HIST. DISTRICT? NO(X) PART OF ESTAB. YES() HIST. DISTRICT? NO(X) NAME OF ESTABLISHED DISTRICT POTENTIAL? POTENTIAL? LOWER STORY ON HOUSE VENEE both levels flagstoned on rock piers were later under sun porch on south and east post—WWII. NISTORY AND SIGNIFICANCE a rather extraordinary exapost—WWII.	26. LOCAL CONTACT PERSON OR ORGANIZATION (ES(X)) NO() 27. OTHER SURVEYS IN WHICH INCLUDED (PES(X)) NO() PEATURES Pred with flagstone on south and east; north. Rock work on east shows that rpinned with flagstone. Resort style It sides. Minute of the regional skirt rock aesthe	39. ENDANGERED? YES() BY WHAT? YES() 40. VISIBLE FROM YES(X) PUBLIC ROAD? NO() 41. DISTANCE FROM AND FRONTAGE ON ROAD 20' PHOTO MUST BE PROVIDED tic probably applied	O. CIRER RAMELY

	Sketch with or location	Dite Ivo.	
			1
Section	Township	Range	

	1	N	
Indicate part of section included in sketch map.	•		
W			 E
•			•








	4. PRESENT LOCAL NAME(S) OR DESIGNATION(S)	
. county Taney	5. OTHER NAME(\$)	<u> </u>
LOCATION OF COS		•
SPECIFIC LEGAL LOCATION TOWNSHIP RANGE SECTION	<pre>i6. THEMATIC CATEGORY tourism/resort</pre>	28. NO. OF STORIES 1 29. BASEMENT? YES (y)
IF CITY OR TOWN, STREET ADDRESS	IT. DATE(S) OR PERIOD	NO()
CITY OR TOWN IF RURAL, VICINITY ROCKAWAY Beach	18. STYLE OR DESIGN	concrete 31. WALL CONSTRUCTION
. DESCRIPTION OF LOCATION	19. ARCHITECT OR ENGINEER	frame 32. ROOF TYPE AND MATERIAL
<pre>Bldg. faces south; entra on east.</pre>	20. CONTRACTOR OR BUILDER	hip/asphalt
	21. ORIGINAL USE, IF APPARENT summer cabin	FRONT SIDE
	22. PRESENT USE residence	stucco/rock 35. PLAN SHAPErect
	23. OWNERSHIP PUBLIC ()	36. CHANGES ADDITION (X)
	PRIVATE(X)	NO. 42) ALTERED () MOVED ()
. COORDINATES UTM	IF KNOWN	37. CONDITION 4
LAT Long	25. OPEN TO PUBLIC? YES()	
SITE () STRUCT BUILDING (() OBJ	TURE() NO(X) RECT() 26. LOCAL CONTACT PERSON OR ORGANIZATION	· · · · · · · · · · · · · · · · · · ·
- 11 ·	YES (X)	BY WHAT? NO (X)
NO (X/)	VER (X)	40. VISIBLE FROM YES () PUBLIC ROAD ?
S. NAME OF ESTABLISHED DISTRICT	-	41. DISTANCE FROM AND FRONTAGE ON ROAD
	puth; raised cement block patio added neer on basement walls; braced eave	PHOTO MUST BE PROVIDED
3. HISTORY AND SIGNIFICANCE		
		<u> </u>
4. DESCRIPTION OF ENVIRONMENT AND	OUTBUILDINGS	
	OUTBUILDINGS with 2 rock retaining walls.	
east of bldg. terraced v		46. PREPARED BY

	Sketch map of location	Site No.	
		· <u>-</u>	
Section	Township	Range	

	 1		_
Indicate part of section included in sketch map.	-		
W			E






No. 39	4. PRESENT LOCAL NAME(S) OR DESIGNATION(S)	
COUNTY Taney Location of	5. OTHER NAME(S) Mrs. Call's Cottages	
SPECIFIC LEGAL LOCATION TOWNSHIP RANGE SECTION IF CITY OR TOWN, STREET ADDRESS	tourism/resort 17. DATE(\$) OR PERIOD C.1935	28. NO. OF STORIES 1 29. BASEMENT? YES() NO(X) 30. FOUNDATION MATERIAL
ROCKAWAY BEACH DESCRIPTION OF LOCATION Bldg. faces south entrance	18. STYLE OR DESIGN Vernacular 19. ARCHITECT OR ENGINEER	concrete 31. WALL CONSTRUCTION frame 32. ROOF TYPE AND MATERIAL gable/asphalt
west.	21. ORIGINAL USE, IF APPARENT SUMMER CABINS 22. PRESENT USE Vacant 23. OWNERSHIP PUBLIC() PRIVATE(X) 24. OWNER'S NAME AND ADDRESS IF KNOWN	33. NO. OF BAYS FRONT SIDE 34. WALL TREATMENT WOOD 35. PLAN SHAPE PROTE 36. CHANGES ADDITION() (EXPLAIN IN ALTERED() NO. 42) MOVED() 37. CONDITION
COORDINATES UTM LAT LONG SITE () STRUCTU	25. OPEN TO PUBLIC? YES() NO (y)	IMPERMAY 6
REGISTER ? NO (y) ELIGIBLE?	ES (xº) NO() 27, OTHER SURVEYS IN WHICH INCLUDED	39. ENDANGERED? BY WHAT? NO() neglect 40. VISIBLE FROM PUBLIC ROAD? 41. DISTANCE FROM AND FRONTAGE ON ROAD
	nd south hung with canvas shades. ch covered with flagstone veneer below	PHOTO MUST
Call family had former hote	l in Rockaway & resort property in Bra	nson.
cabins. Both are bordered	ntical design indicates this was on e o	steps lead from street
up to each bldg. Cobin to b. sources of information 44. con	NE is sesthetically similar, but differ t. the appearance of having been build later.	t LM-P
on site inspection ETURN THIS FORM WHEN COMPLETE	D TO: OFFICE OF HISTORIC PRESERVATION P.O. BOX 176	47. ORGANIZATION Kalen & Morrow 48. DATE 49. REVISION DATE(S)

			•
Section	Township	Range	
		ations. Also indicate houses and road f section included in sketch map. Incl	
		N .	
cate part of ion included in ch map.			
w			

Notes:

S







MISSOURI OFFICE OF HISTORIC PRESERVATION ARCHITECTURAL/HISTORIC INVENTORY SURVEY FORM TA-AS-011-214 4. PRESENT LOCAL NAME(S) OR DESIGNATION(S) I. NO. Keithley's Motel 2. COUNTY 5. OTHER NAME(S) LOCATION OF NEGATIVES COS IS. THEMATIC CATEGORY 6. SPECIFIC LEGAL LOCATION 28. NO. OF STORIES YES (X) TOWNSHIP_ _RANGE_ SECTION tourism/resort 29. BASEMENT? IF CITY OR TOWN, STREET ADDRESS NO (IT. DATE(S) OR PERIOD c.1970's 30. FOUNDATION MATERIAL concrete IF RURAL, VICINITY IS. STYLE OR DESIGN 7. CITY OR TOWN 31. WALL CONSTRUCTION vernacular frame 19. ARCHITECT OR ENGINEER 8. DESCRIPTION OF LOCATION 32, ROOF TYPE AND MATERIAL gable/asphalt 20. CONTRACTOR OR BUILDER Bldg. faces south 33. NO. OF BAYS FRONT SIDE 21. ORIGINAL USE, IF APPARENT PRESENT LOCAL NAME(S) commercial 34. WALL TREATMENT wood 22. PRESENT USE 35. PLAN SHAPE rect motel 36. CHANGES (EXPLAIN IN 23. OWNERSHIP PUBLIC (ADDITION (PRIVATE(X) ALTERED (NO. 42) MOVED (24. OWNER'S NAME AND ADDRESS IF KNOWN 37. CONDITION INTERIOR. UTM COORDINATES EXTERIOR __good LAT LONG 25. OPEN TO PUBLIC? YES() 36. PRESERVATION UNDERWAY ? YES (DESIGNATION(S) NO(X)NO (X) SITE () STRUCTURE (10. BUILDING (X) OBJECT (26. LOCAL CONTACT PERSON OR ORGANIZATION 39. ENDANGERED? YES (BY WHAT? 12. IS IT YES (X) NO (X) II. ON NATIONAL YES () REGISTER ? NO (27. OTHER SURVEYS IN WHICH INCLUDED 14. DISTRICT YES (X) POTENTIAL? NO() VISIBLE FROM PUBLIC ROAD ? YES (X) 13. PART OF ESTAB. YES () HIST. DISTRICT ? NO (X) NO (41. DISTANCE FROM AND 15. NAME OF ESTABLISHED DISTRICT FRONTAGE ON ROAD 51 42. FURTHER DESCRIPTION OF IMPORTANT FEATURES One of several plain commercial bldgs. constructed along Beach PHOTO Blvd. in last 25 years. MUST BE PROVIDED 43. HISTORY AND SIGNIFICANCE Bldg. replaced a former structure; these kinds of bldgs. built c.1965-89 are exceedingly utilitarian representing reduced tourism visions for a cold water lake. 44. DESCRIPTION OF ENVIRONMENT AND OUTBUILDINGS on corner lot facing the dance pavilion (flea mkt.) not occupying his inc bud. 46. PREPARED BY 45. SOURCES OF INFORMATION I.M-Pon site inspection 47. ORGANIZATION Kalen & Morrow RETURN THIS FORM WHEN COMPLETED TO: OFFICE OF HISTORIC PRESERVATION 48. DATE 49. REVISION DATE(S) P.O. BOX 176

Sketch map of location	Site No.	
		•
	· _	:
Township	Range	

	 · •	E

Notes:

Section .






Taney 5. OTHER NAME(\$)	. NO.	4. PRESENT LOCAL NAME(S) OR DESIGNATION(S) Island Park	TA- AS-011-21
DAVIDION SITE PRESENT USE AL LOCATION FARMAGE SCTION IF CITY ON TOWN, STREET ADDRESS TOWNSHIP ROCKAWAY FRACE STREET ADDRESS TO ADTEIST ON TOWNSHIP ROCKAWAY FRACE STREET ADDRESS TO ADTEIST ON TOWNSHIP ROCKAWAY FRACE STREET ADDRESS TO ADTEIST ON THE ROCKAWAY FRACE STREET ADDRESS TO ADTEIST ON THE ROCKAWAY FRACE STREET ADDRESS TO ADTEIST ON THE ROCKAWAY FRACE STREET ADDRESS TO ADDRESS	Z. COUNTY Tanev	S OTHER NAME (\$)	
SPECIFIC LEAR LOCATION STEET ADDRESS STORES STORE	LOCATION OF		
TOWNSHIP STREET ADDRESS IN 15 FORGER SUNSTITUTE ROCKARRY REACH North of Beach Blvd. No	COS		28. NO. OF STORIES
TOTO TOWN IF RURAL, VICINITY ROCKBARY REACH North of Peach Blvd. North of National Markettal. North of Peach Blvd. North of National Markettal. North of National Markettal. North of National Markettal. North of Peach Blvd. North of National Markettal. North of	TOWNSHIP RANGE SECTION	tourism/resort	29. BASEMENT? YES ()
STYLE OR DESCRIPTION OF LOCATION S. ENGLISHED			
ROCKBWAY REACH DESCRIPTION OF LOCATION North of Reach Blvd. 20. CONTRACTOR OR BUILDER 21. ORIGINAL USE, IF APPARENT PECCREATION 22. PRESENT USE PECCREATION 23. OWNERSHIP PUBLIC(?) PMINTE() 24. WALL TREATHENT 25. OWNERSHIP PUBLIC(?) PMINTE() 26. PERSENT USE PROOFT SIDE 27. OWNERSHIP PUBLIC(?) PMINTE() 28. OPEN TO PUBLIC P YES(X) NO (2) IN ALTERED ()			SO. POUNDATION MATERIAL
North of Beach Blvd. 20. CONTRACTOR OR BUILDER 21. ORIGINAL USE, IF APPARENT PECCRETION 22. PRESENT USE PRESENT		IO, STILL ON SESION	31. WALL CONSTRUCTION
North of Beach Plvd. 20. CONTRACTOR ON BUILDER 21. ORIGINAL USE, IF APPARENT		19. ARCHITECT OR ENGINEER	32 ROOF TYPE AND MATERIAL
21. ORIGINAL USE, IF APPARENT Tecreation 22. PRESENT USE PROTECT 23. OWNERSHIP PUBLIC(X) PRIVATE(X) 24. OWNERS NAME AND ADDRESS IF (X) SUILDING(Y) SUILDING(Y) SUILDING(Y) SUILDING(Y) OBJECT(X) ON NATIONAL VES (X) ELIGIBLE NO(Y) SUILDING(Y) ON NATIONAL VES (X) ELIGIBLE NO(Y) SUILDING(Y) ON NATIONAL VES (X) ELIGIBLE NO(Y) ON NATIONAL VES (X) SENSE YES (X) SUINDING(Y) ON NATIONAL VES (X) SUILDING(Y) ON NATIONAL VES (X) ELIGIBLE NO(Y) ON NATIONAL VES (X) SUILDING(Y) ON NATIONAL VES (X) SUINDING(Y) ON NO(Y) ON NO(Y) ON NO(Y) ON NO(Y) ON NO(Y	North of Reach F	20. CONTRACTOR OR BUILDER	SE ROOF THE ART MANAGEMENT
22. PRESENT USE	Not on of Leben 1		
22. PRESENT USE			
23. OWNERSHIP PUBLIC(X) PRIVATE(1) 24. OWNER'S NAME AND ADDRESS 12. OWNER'S NAME AND ADDRESS 12. OWNER'S NAME AND ADDRESS 12. OWNER'S NAME AND ADDRESS 13. CONDITION 13. CONDITION 15. CORDITION 15. OPEN TO PUBLIC? 26. LOCAL CONTACT PERSON OR ORGANIZATION 27. OTHER SURVEYS IN WHICH INCLUDED 28. LOCAL CONTACT PERSON OR ORGANIZATION 29. LOCAL CONTACT PERSON OR ORGANIZATION 29. PUBLIC ROLL 20. OPEN TO PUBLIC? 20. OPEN TO PUBLIC? 20. OPEN TO PUBLIC? 20. OPEN TO PUBLIC? 21. ON NATIONAL YES() 22. OPEN TO PUBLIC? 23. OPEN TO PUBLIC? 24. OWNER'S NAME AND ADDRESS 25. OPEN TO PUBLIC? 26. LOCAL CONTACT PERSON OR ORGANIZATION 26. LOCAL CONTACT PERSON OR ORGANIZATION 27. OTHER SURVEYS IN WHICH INCLUDED 28. PUBLIC ROAD? 39. ENLANGERED? 29. VES() 20. PUBLIC ROAD? 30. PUBLIC ROAD 29. VES() 20. OPEN TO PUBLIC? 29. OPEN TO PUBLIC? 29. OPEN TO PUBLIC? 20. OPEN TO PUBLIC? 20. OPEN TO PUBLIC? 21. ON NATIONAL YES() 22. OPEN TO PUBLIC? 22. OPEN TO PUBLIC? 23. OPEN TO PUBLIC? 24. OPEN TO PUBLIC ROAD 25. OPEN TO PUBLIC? 26. LOCAL CONTACT PERSON OR ORGANIZATION 26. LOCAL CONTACT PERSON OR ORGANIZATION 26. LOCAL CONTACT PERSON OR ORGANIZATION 27. OTHER SURVEYS IN WHICH INCLUDED 28. LOCAL CONTACT PERSON OR ORGANIZATION 29. EVARIZATION 29. VESC() 20. VESC () 21. ON TATION 21. ON TATION 22. OPEN TO PUBLIC? 23. OPEN TO PUBLIC? 24. OPEN TO PUBLIC? 25. OPEN TO PUBLIC? 26. LOCAL CONTACT PERSON OR ORGANIZATION 26. LOCAL CONTACT PERSON OR ORGANIZATION 26. LOCAL CONTACT PERSON OR ORGANIZATION 27. OTHER SURVEYS IN WHICH INCLUDED 28. CLOCAL CONTACT PERSON OR ORGANIZATION 29. VESC () 20. VESC () 21. ON TATION 21. ON TATION 22. OTHER TO PUBLIC? 23. OTHER TO PUBLIC? 24. OPEN TO PUBLIC? 25. OPEN TO PUBLIC? 26. LOCAL CONTACT PERSON OR ORGANIZATION 26. OPEN TO PUBLIC ROLL 26. OPEN TO PUBLIC ROLL 27. OTHER S			
PRIVATE ()			***************************************
24. OWNER'S NAME AND ADDRESS MOVED() 37. CONDITION MITERIOR EXEMPTION MOVED() 37. CONDITION MITERIOR EXEMPTION MITERIOR EXEMPTION MOVED() 37. CONDITION M			(EXPLAIN IN ALTERED /)
COORDINATES LAT LAT LAT LONG SITE (X) STRUCTURE () 25. OPEN TO PUBLIC? YES(X) NO(()) NORTHING () YES() NO(()) NORTHING () YES() NO(()) NORTHING () YES() NO(()) NORTHING () NO(()) NORTHING () NO(()) NORTHING () NO(()) NORTHING () NO(()) NORTHING () NO(()) NORTHING () NO(()) NORTHING () NO(()) NORTHING () NO(())			MOVED ()
Some of Earth State		IF KNOWN	
25. OPEN TO PUBLIC? YES(X) NO(Y) BUILDING(Y) OBJECT(Y) LONKATIONAL YES(X) NO(Y) REGISTER? NO(Y) APART OF ESTAB. YES(X) NO(Y) S. NAME OF ESTABLISHED DISTRICT AS A CONTACT PERSON OR ORGANIZATION NO(Y) S. NAME OF ESTABLISHED DISTRICT AS A CONTACT PERSON OR ORGANIZATION NO(Y) S. NAME OF ESTABLISHED DISTRICT AS A CONTACT PERSON OR ORGANIZATION NO(Y) S. NAME OF ESTABLISHED DISTRICT AS A CONTACT PERSON OR ORGANIZATION NO(Y) S. NAME OF ESTABLISHED DISTRICT AS A CONTACT PERSON OR ORGANIZATION NO(Y) AS A CONTACT PERSON OR ORGANIZATION NO(Y) AS A LISTORY AND SIGNIFICANCE REGISTER? NO(Y) AS A LISTORY AND SIGNIFICANCE REGISTER? NO(Y) AS A LISTORY AND SIGNIFICANCE REQUIRED REGISTER? NO(Y) AS A LISTORY AND SIGNIFICANCE REGISTER Y NO(Y) AS A LOCAL CONTACT PERSON OR ORGANIZATION NO(Y) AS LIGHT YES (NO(Y) AS LIGHT YES (NO(Y) BY WHAT? AS LICAL CONTACT PERSON OR ORGANIZATION NO(Y) AS LIGHT YES (NO(Y) BY WHAT? NO(Y) AS LICAL CONTACT PERSON OR ORGANIZATION NO(Y) AS LICAL CONTACT YES BY WHAT? AS LOCAL CONTACT YES AND THE SURVEYS IN WHICH INCLUDED AND PRO			
SINCE () SUILDING () SOLECT () SOLEC		•	INDERWAYS
O. NATIONAL YES() 12. IS IT YES(X) 14. DISTRICT YES(X) 14. DISTRICT YES(X) 16.	- · · · · · · · · · · · · · · · · · · ·	CIURE()	
REGISTER? NO(X) S. PART OF ESTAB. YES() 14. DISTRICT YES() POTENTIAL? NO(Y) S. PART OF ESTAB. YES() 14. DISTRICT YES() POTENTIAL? NO(Y) S. NAME OF ESTABLISHED DISTRICT A tongue of land that juts out in to the lake made docking for tourist boats convenient; pavilion was 25' X 40'. BE PROVIDED A3. HISTORY AND SIGNIFICANCE reputedly this is the first site in Rockaway Beach for recreational dancing in east Tageycomo—others were located at Cedar Park, CKH House Club, and Capt. Bill's pavilion beginning in 1926. 44. DESCRIPTION OF ENVIRONMENT AND OUTBUILDINGS except for the walkway leading from Beach Blvd., the site is surrounded by water, 45. SOURCES OF INFORMATION on site inspection			BY WHAT 2
A3. HISTORY AND SIGNIFICANCE reputedly this is the first site in Rockaway Beach for recreational dancing in east Taqeycomoothers were located at Cedar Park, CKH House Club, and Capt. Bill's pavilion beginning in 1926. 44. DESCRIPTION OF ENVIRONMENT AND OUTBUILDINGS except for the walkway leading from Beach Blvd., the site is surrounded by water, 45. SOURCES OF INFORMATION on site inspection	SECIOTED A SILCIDIE	2 ·	
41. DISTANCE FROM AND FRONTAGE ON ROAD 100 yds. 12. FURTHER DESCRIPTION OF IMPORTANT FEATURES a tongue of land that juts out in to the lake made docking for tourist boats convenient; pavilion was 25' X 40'. 13. HISTORY AND SIGNIFICANCE reputedly this is the first site in Rockaway Beach for recreational dancing in east Taqeycomoothers were located at Cedar Park, CKH House Club, and Capt. Bill's pavilion beginning in 1926. 14. DESCRIPTION OF ENVIRONMENT AND OUTSUILDINGS except for the walkway leading from Beach Blvd., the site is surrounded by water, 15. NAME OF ESTABLISHED DISTANCE FROM AND 100 yds. 16. PREPARED BY LM-P 100 yds. 17. ORGANIZATION K ALP P 100 yds.	3. PART OF ESTAB. YES () 14. DISTRICT HIST. DISTRICT? NO (V) POTENTIA	YES() L? MO(v)	A DOAD O
A2. FURTHER DESCRIPTION OF IMPORTANT FEATURES a tongue of land that juts out in to the lake made docking for tourist boats convenient; pavilion was 25' X 40'. BE PROVIDED A3. HISTORY AND SIGNIFICANCE reputedly this is the first site in Rockaway Beach for recreational dancing in east Tageycomoothers were located at Cedar Park, CKH House Club, and Capt. Bill's pavilion beginning in 1926. 44. DESCRIPTION OF ENVIRONMENT AND OUTBUILDINGS except for the walkway leading from Beach Blvd., the site is surrounded by water, 45. SOURCES OF INFORMATION on site inspection	-		41. DISTANCE FROM AND
a tongue of land that juts out in to the lake made docking for tourist boats convenient; pavilion was 25' X 40'. 43. HISTORY AND SIGNIFICANCE reputedly this is the first site in Rockaway Beach for recreational dancing in east Taqeycomo—others were located at Cedar Park, CKH House Club, and Capt. Bill's pavilion beginning in 1926. 44. DESCRIPTION OF ENVIRONMENT AND OUTBUILDINGS except for the walkway leading from Beach Blvd., the site is surrounded by water, 45. SOURCES OF INFORMATION on site inspection 46. PREPARED BY IM—P 47. ORGANIZATION AND PROPERTY.		-	FRONTAGE ON ROAD
a tongue of land that juts out in to the lake made docking for tourist boats convenient; pavilion was 25' X 40'. BE PROVIDED A3. HISTORY AND SIGNIFICANCE reputedly this is the first site in Rockaway Beach for recreational dancing in east Tageycomoothers were located at Cedar Park, CKH House Club, and Capt. Bill's pavilion beginning in 1926. 44. DESCRIPTION OF ENVIRONMENT AND OUTBUILDINGS except for the walkway leading from Beach Blvd., the site is surrounded by water, 45. SOURCES OF INFORMATION ON Site inspection	2. FURTHER DESCRIPTION OF IMPORTAN	IT FEATURES	
made docking for tourist boats convenient; pavilion was 25' X 40'. 43. HISTORY AND SIGNIFICANCE reputedly this is the first site in Rockaway Beach for recreational dancing in east Tageycomoothers were located at Cedar Park, CKH House Club, and Capt. Bill's pavilion beginning in 1926. 44. DESCRIPTION OF ENVIRONMENT AND OUTBUILDINGS except for the walkway leading from Beach Blvd., the site is surrounded by water, 45. SOURCES OF INFORMATION on site inspection	a tongue of land	l that juts out in to the lake	
43. HISTORY AND SIGNIFICANCE reputedly this is the first site in Rockaway Beach for recreational dancing in east Taqeycomoothers were located at Cedar Park, CKH House Club, and Capt. Bill's pavilion beginning in 1926. 44. DESCRIPTION OF ENVIRONMENT AND OUTBUILDINGS except for the walkway leading from Beach Blvd., the site is surrounded by water, 45. SOURCES OF INFORMATION on site inspection 46. PREPARED BY I.M-P 47. ORGANIZATION AREA MONTON	made docking for	tourist boats convenient;	MUST
reputedly this is the first site in Rockaway Beach for recreational dancing in east Taqeycomoothers were located at Cedar Park, CKH House Club, and Capt. Bill's pavilion beginning in 1926. 44. DESCRIPTION OF ENVIRONMENT AND OUTBUILDINGS except for the walkway leading from Beach Blvd., the site is surrounded by water, 45. SOURCES OF INFORMATION on site inspection 46. PREPARED BY LM-P 47. ORGANIZATION Kalen & Morrow	pavilion was 25 '	X 40'.	1
reputedly this is the first site in Rockaway Beach for recreational dancing in east Tageycomoothers were located at Cedar Park, CKH House Club, and Capt. Bill's pavilion beginning in 1926. 44. DESCRIPTION OF ENVIRONMENT AND OUTBUILDINGS except for the walkway leading from Beach Blvd., the site is surrounded by water, 45. SOURCES OF INFORMATION ON Site inspection 46. PREPARED BY I.MP 47. ORGANIZATION Kalen & Monrow			
reputedly this is the first site in Rockaway Beach for recreational dancing in east Taqeycomoothers were located at Cedar Park, CKH House Club, and Capt. Bill's pavilion beginning in 1926. 44. DESCRIPTION OF ENVIRONMENT AND OUTBUILDINGS except for the walkway leading from Beach Blvd., the site is surrounded by water, 45. SOURCES OF INFORMATION on site inspection 46. PREPARED BY I.M-P 47. ORGANIZATION Kalen & Morrow			
dancing in east Taqeycomoothers were located at Cedar Park, CKH House Club, and Capt. Bill's pavilion beginning in 1926. 44. DESCRIPTION OF ENVIRONMENT AND OUTBUILDINGS except for the walkway leading from Beach Blvd., the site is surrounded by water, 45. SOURCES OF INFORMATION on site inspection 46. PREPARED BY I.M-P A7. ORGANIZATION Kalen & Morrow	43. HISTORY AND SIGNIFICANCE		
dancing in east Taqeycomoothers were located at Cedar Park, CKH House Club, and Capt. Bill's pavilion beginning in 1926. 44. DESCRIPTION OF ENVIRONMENT AND OUTBUILDINGS except for the walkway leading from Beach Blvd., the site is surrounded by water, 45. SOURCES OF INFORMATION on site inspection 46. PREPARED BY I.M-P A7. ORGANIZATION Kalen & Morrow	reputedly this i	s the first site in Pockage Posch	for recreational
House Club, and Capt. Bill's pavilion beginning in 1926. 44. DESCRIPTION OF ENVIRONMENT AND OUTBUILDINGS except for the walkway leading from Beach Blvd., the site is surrounded by water. 45. SOURCES OF INFORMATION on site inspection 46. PREPARED BY I.M.—P 47. ORGANIZION Kalen & Morrow			
except for the walkway leading from Beach Blvd., the site is surrounded by water. 45. SOURCES OF INFORMATION on site inspection 46. PREPARED BY I.M.P. 47. ORGANIZATION Kalen & Morrow			
except for the walkway leading from Beach Blvd., the site is surrounded by water. 45. SOURCES OF INFORMATION on site inspection 46. PREPARED BY I.M.P. 47. ORGANIZATION Kalen & Morrow			
except for the walkway leading from Beach Blvd., the site is surrounded by water. 45. SOURCES OF INFORMATION on site inspection 46. PREPARED BY I.M-P 47. ORGANIZATION Kalen & Morrow	•		
except for the walkway leading from Beach Blvd., the site is surrounded by water. 45. SOURCES OF INFORMATION on site inspection 46. PREPARED BY I.M-P 47. ORGANIZATION Kalen & Morrow			
except for the walkway leading from Beach Blvd., the site is surrounded by water. 45. SOURCES OF INFORMATION on site inspection 46. PREPARED BY I.M-P 47. ORGANIZATION Kalen & Morrow	44. DESCRIPTION OF ENVIRONMENT AND	OUTBUILDINGS	
surrounded by water, 46. PREPARED BY I.M = P 47. ORGANIZATION Kalen & Morrow			the site is
on site inspection I_M_P 47. ORGANIZATION Kalen & Morrow		· · · · · · · · · · · · · · · · · · ·	
on site inspection I.M-P 47. ORGANIZATION Kalen & Morrow	48 COURCES OF INFORMATION		46. PREPARED BY
Kalen & Morrow			
	on site inspecti	on	

	Sketch map of location	Site No.	~~
Section	Township	Range	

		1	N .	
Indicate part of section included in sketch map.		-		
	w			E
			S	





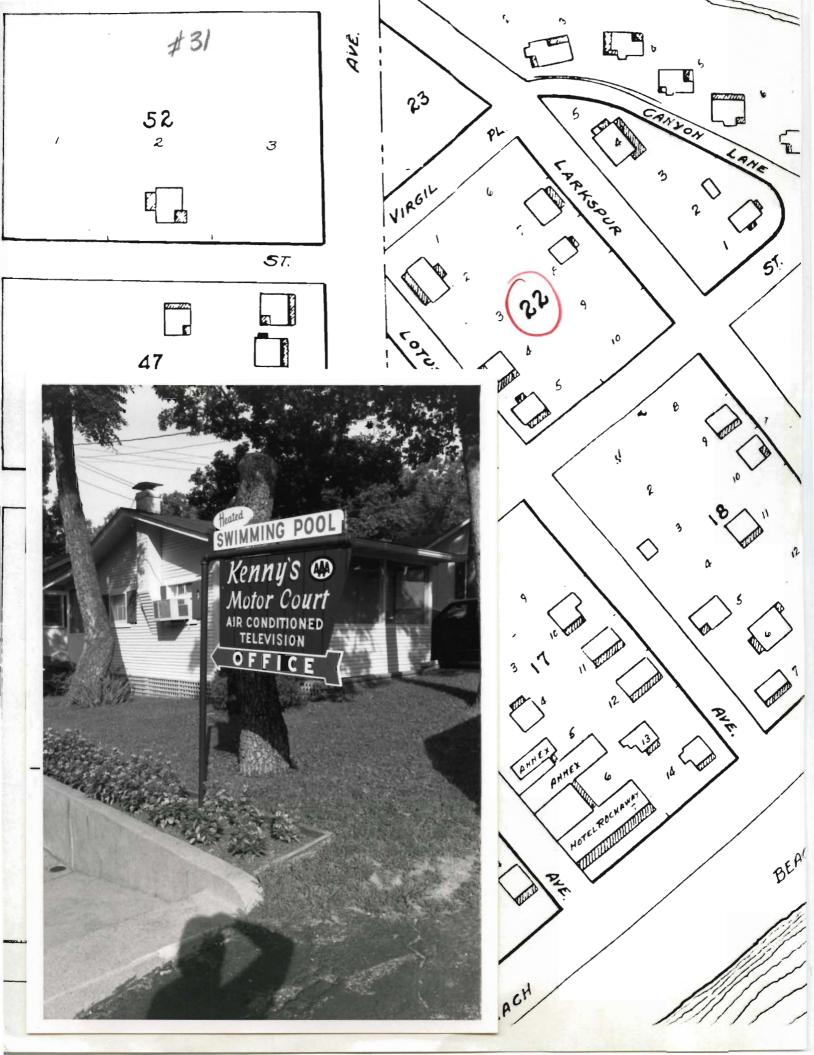




NO.	4. PRESENT LOCAL NAME(S) OR DESIGNATION(S)	TA - AS-011-211
31	Kenny's Motor Court	•
. COUNTY	5. OTHER NAME(S)	
. LOCATION OF	O THER WAME(3)	i
NEGATIVES COS	IS. THEMATIC CATEGORY	
. SPECIFIC LEGAL LOCATION TOWNSHIP RANGE SECTION	tourism/resort	28. NO. OF STORIES 29. BASEMENT? YES ()
IF CITY OR TOWN, STREET ADDRESS	IT. DATE(S) OR PERIOD	NO(X)
CITY OR TOWN IF RURAL, VICINITY	c.1930's	concrete
Rockaway Beach	vernacular	31. WALL CONSTRUCTION WOOD
DESCRIPTION OF LOCATION	19. ARCHITECT OR ENGINEER	32. ROOF TYPE AND MATERIAL
complex occupies block 21 ar	20. CONTRACTOR OR BUILDER	gable/asphalt 33. NO. OF DAYS
~~ ·	21. ORIGINAL USE, IF APPARENT	FRONT SIDE
	tourist cabins	34. WALL TREATMENT
	22. PRESENT USE tourist cabins	WOOD SHAPE
	23. OWNERSHIP PUBLIC ()	(FYPLAIN IN
	PRIVATE(X)	NO. 42) ALTERED () MOVED ()
	IF KNOWN	37. CONDITION * INTERIOR_excellent
COORDINATES UTM		EXTERIOR <u>excellent</u>
LONG	25. OPEN TO PUBLIC? YES()	36. PRESERVATION YES ()
. SITE () STRUCTUR $\mathbf{SUILDING}$ (\mathbf{X}) OBJEC		1 NO (A)
ON NATIONAL YES () 12. IS IT YES	s(X)	BY WHAT? NO(X)
	27. OTHER SURVEYS IN WHICH INCLUDED	40. VISIBLE FROM YES (X)
PART OF ESTAB. YES () HIST. DISTRICT YE POTENTIAL?	o(<u>)</u>	PUBLIC ROAD ? NO ()
NAME OF ESTABLISHED DISTRICT		41. DISTANCE FROM AND FRONTAGE ON ROAD
	· .	30
FURTHER DESCRIPTION OF IMPORTANT F	EATURES	РНОТО
one of region's best example cabins.	es of skirt rock aesthetic on stucco	MUST
	and the second s	
		PROVIDED
		Provides
. HISTORY AND SIGNIFICANCE		
perhaps the largest number (of motor court units under one managem	ment.
	motor courts along with Water's Edge	
		·
		1
6. DESCRIPTION OF ENVIRONMENT AND OU		10101
complex scattered over 2 cit	ty blocks-most bldgs. probably date fr	om 1940's.
·		
		46. PREPARED BY
5. Sources of Information		LM-P
on site inspection	TO: OFFICE OF HISTORIC PRESERVATION	LM-P 47. ORGANIZATION Kalen & Morrow

	Sketch map of location	Site No.	
		•	
Section	Township	Rance	

•		l		
Indicate part of section included in sketch map.		•		
W				E
·.	į			



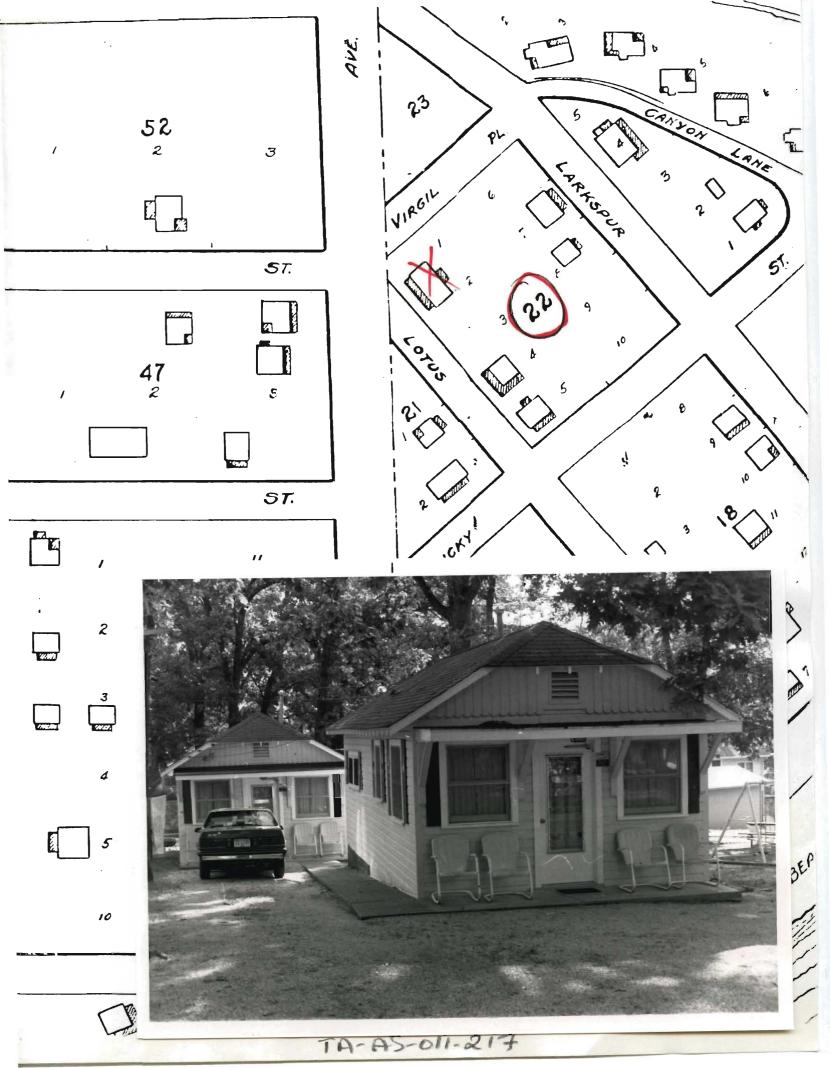
Heated SWIMMING POOL

Kenny's Motor Court


AIR CONDITIONED

TELEVISION

OFFICE





















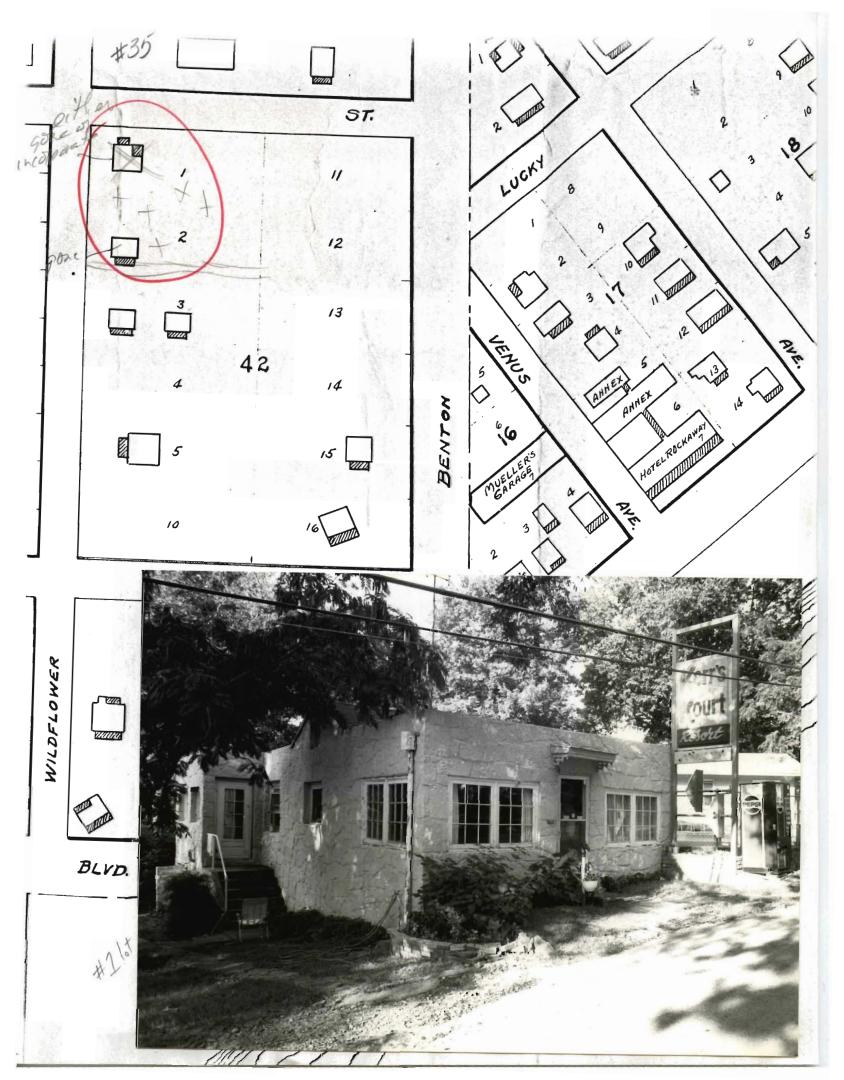


NO. 35	4. PRESENT LOCAL NAME(S) OR DESIGNATION(S) Kerr's Court		
. county Taney	5. OTHER NAME(\$)		:
LOCATION OF COS			
SPECIFIC LEGAL LOCATION TOWNSHIP RANGE SECTION _	16. THEMATIC CATEGORY tourism/resort	28. NO. OF STORIES 1 29. BASEMENT? YES ()	!
IF CITY OR TOWN, STREET ADDRESS	IT. DATE(S) OR PERIOD	NO(X)	
CITY OR TOWN IF RURAL, VICINITY	18. STYLE OR DESIGN Vernacular	concrete 31. WALL CONSTRUCTION	
Rockaway Beach DESCRIPTION OF LOCATION	19. ARCHITECT OR ENGINEER	frame	
	20. CONTRACTOR OR BUILDER	32. ROOF TYPE AND MATERIAL gable/asphalt	
at NW corner of block 42.		33. NO. OF BAYS FRONT SIDE	:
	21. ORIGINAL USE, IF APPARENT resort	34. WALL TREATMENT weatherboard	
	22. PRESENT USE resort	35. PLAN SHAPE rect	
	23. OWNERSHIP PUBLIC () PRIVATE (X)	36. CHANGES ADDITION()	
	24. OWNER'S NAME AND ADDRESS	NO. 42)	
. COORDINATES UTM	IF KNOWN	37. CONDITION INTERIOR	į
LAT		exterior_good	
LONG SITE () STRUCT	25. OPEN TO PUBLIC? YES() URE()	INICE DWAY O	
	26. LOCAL CONTACT PERSON OR ORGANIZATION YES ('X')	39. ENDANGERED? YES() BY WHAT? NO(V)	
REGISTER ? NO (X) ELIGIBLE ?	NO() 27. OTHER SURVEYS IN WHICH INCLUDED	Λ.	
HIST. DISTRICT? NO (X) HAST OF ESTAB. YES () 14. DISTRICT POTENTIAL?	YES(X) NO()	40. VISIBLE FROM YES (X) PUBLIC ROAD ? NO ()	
NAME OF ESTABLISHED DISTRICT		41. DISTANCE FROM AND FRONTAGE ON ROAD 30'	
cottage types.	FEATURES most entries; plain, small and neat	PHOTO MUST	
·		PROVIDED	
43. HISTORY AND SIGNIFICANCE	•		
44. DESCRIPTION OF ENVIRONMENT AND			
large complex of small cab inferior.	ins; former drive through on south side	e; walkways i h the	
45. SOURCES OF INFORMATION		46. PREPARED BY	
70. DOUNGED OF IIII OHIMAT TO II		I IM D	
on site inspection		LM-P 47. ORGANIZATION Kalen & Morrow	

Section	·	Township	Range	
Indicate the chief to dosing the site area with additional pages.	pographical features, such a dotted line. Note scale of m	s streams and elevations. All specifies and portion of section i	so indicate houses and road ncluded in sketch map, Ind	ls. Indicate the site location to lude drawings, photographs,
,		1	N .	
licate part of tion included in tch map.		-		
W			<u> </u>	
		·		

Sketch map of location

Notes:















MISSOURI OFFICE OF HISTORIC PRESERVATION ARCHITECTURAL/HISTORIC INVENTORY SURVEY FORM TA-AS-011-221 4. PRESENT LOCAL NAME(S) OR DESIGNATION(S) I. NO. š Mayse Court 14 2. COUNTY 5. OTHER NAME(S) Tanev 3. LOCATION OF Casey Court COS NEGATIVES tourism/resort 6. SPECIFIC LEGAL LOCATION 28. NO. OF STORIES _ RANGE SECTION TOWNSHIP_ 29. BASEMENT ? YES (No (X) IF CITY OR TOWN, STREET ADDRESS IT. DATE(S) OR PERIOD C1940's 30. FOUNDATION MATERIAL concrete 7. CITY OR TOWN IF RURAL, VICINITY IS. STYLE OR DESIGN 31. WALL CONSTRUCTION Rockaway Beach vernacular frame 19. ARCHITECT OR ENGINEER 8. DESCRIPTION OF LOCATION 32. ROOF TYPE AND MATERIAL Bldg. faces north 20. CONTRACTOR OR BUILDER gable/asphalt 33. NO. OF BAYS FRONT SIDE 21. ORIGINAL USE, IF APPARENT tourist court 34. WALL TREATMENT stucco / rock 22. PRESENT USE 35. PLAN SHAPE rect tourist court 23. OWNERSHIP PUBLIC() CHANGES ADDITION ((EXPLAIN IN PRIVATE(X) ALTERED (NO. 42) 24. OWNER'S NAME AND ADDRESS MOVED (NAME(S) IF KNOWN 37. CONDITION INTERIOR_ UTM COORDINATES EXTERIOR excellent LAT LONG 25. OPEN TO PUBLIC? YES(36. PRESERVATION UNDERWAY ? YES (NO (X) SITE () STRUCTURE (NO (X 10. BUILDING (X) OBJECT (26. LOCAL CONTACT PERSON OR ORGANIZATION 39. ENDANGERED? YES (BY WHAT ? YES (X) YES () 12, 15 IT II. ON NATIONAL NO (X REGISTER ? ELIGIBLE ? NO (X) NO (27. OTHER SURVEYS IN WHICH INCLUDED 14. DISTRICT YES (X) POTENTIAL? NO() YES (X VISIBLE FROM PUBLIC ROAD ? YES (X) YES () 13. PART OF ESTAB. HIST. DISTRICT ? NO (NO (41. DISTANCE FROM AND FRONTAGE ON ROAD IS. NAME OF ESTABLISHED DISTRICT 20' 42. FURTHER DESCRIPTION OF IMPORTANT FEATURES **PHOTO** stucco bungaloid with rock veneer skirt MUST BE PROVIDED 43. HISTORY AND SIGNIFICANCE bungaloid probably predates the cabins that have c1950 flagstone. 44. DESCRIPTION OF ENVIRONMENT AND OUTBUILDINGS located on block sloping to east. 46. PREPARED BY 45. SOURCES OF INFORMATION on site inspection 47. ORGANIZATION Kalen & Morrow RETURN THIS FORM WHEN COMPLETED TO: OFFICE OF HISTORIC PRESERVATION

P.O. BOX 176

48. DATE 49. REVISION DATE(S)

11-89

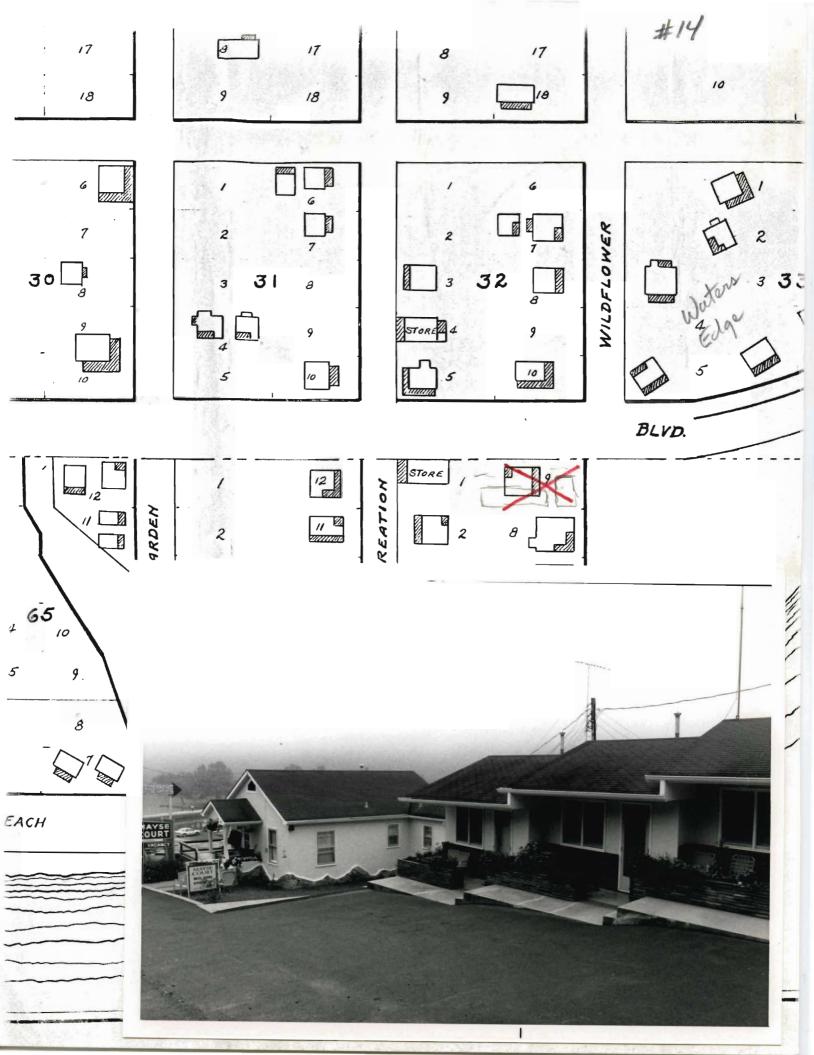
Sketch	map	of	location
--------	-----	----	----------

Site No.

·	N	
cate part of on included in ch map.		
w		·

Notes:

S













. NO. 34	4. PRESENT LOCAL NAME(S) OR DESIGNATION(S) Michel's Motor Lodge		.
Taney S. LOCATION OF NEGATIVES COS	5. OTHER NAME(\$)		
SPECIFIC LEGAL LOCATION TOWNSHIP RANGE SECTION IF CITY OR TOWN, STREET ADDRESS	16. THEMATIC CATEGORY tourism/resort 17. DATE(\$) OR PERIOD c.1940's	28. NO. OF STORIES 1 29. BASEMENT? YES () NO () 30. FOUNDATION MATERIAL	Z. COOR
ROCKAWAY Reach B. DESCRIPTION OF LOCATION historic complex in block with newer units in block 9. COORDINATES LAT		concrete 31. WALL CONSTRUCTION frame 32. ROOF TYPE AND MATERIAL gable/asphalt 33. NO. OF BAYS FRONT SIDE 34. WALL TREATMENT STUCCO 35. PLAN SHAPE rect 36. CHANGES ADDITION()	4. FRESENT LUCAL NAME(S) ON
REGISTER? NO (X) ELIGIBLE? 3. PART OF ESTAB. YES () H4. DISTRICT Y POTENTIAL? 5. NAME OF ESTABLISHED DISTRICT 42. FURTHER DESCRIPTION OF IMPORTANT Skirt rock aesthetic is proceed to the second of the secon	26. LOCAL CONTACT PERSON OR ORGANIZATION ES(X) NO() 27. OTHER SURVEYS IN WHICH INCLUDED FEATURES ominent throughout the court.	UNDERWAY? NO (X) 39. ENDANGERED? BY WHAT? 40. VISIBLE FROM YES (X) PUBLIC ROAD? 41. DISTANCE FROM AND FRONTAGE ON ROAD PHOTO MUST BE PROVIDED	
constructed many area bldg The c. 1940's comple≸ of c immigrated in 1880's to la	a shoe shine business at Capt. Bill's s abins are premier examples in the area nds opposite Rockaway Beach. Vern & E properties in the area including many	. Michel family Trnie Michel built	
44. DESCRIPTION OF ENVIRONMENT AND Drive enters from two stre	ets and passes through the complex; po	ol at SE corner of lot	
on site inspection	ED TO: OFFICE OF HISTORIC PRESERVATION	46. PREPARED BY LM-P 47. ORGANIZATION Kalen & Morrow	

	Sketch map c	. un	Site No.	
	१ १% म् ४			
Section	Township		Range	•

Indicate the chief topographical features, such as streams and elevations. Also indicate houses and roads. Indicate the site location by enclosing the site area with dotted line. Note scale of map and portion of section included in sketch map. Include drawings, photographs, etc. on additional pages.

	 	N		_
Indicate part of section included in sketch map.	•			
W				E
		•	<u> </u>	

Notes:

Michel serves Napoleon

TN News Service

Jonathan Michel, the founder of one of the largest families in the Tri-Lakes area, served as one of Napoleon's bodyguards for 14 years. None of the bodyguards was less than six feet and six inches tall. He was the great-great-grandfather of Berthold Jacob Michel, who emigrated to the United States in 1865. Generations between them included Jonathan Michel II and his son Rudolph Michel, who was four feet and 10 inches tall.

Two of Rudolph's brothers, Ferdinand and Solomon, ran away from home to Italy and never returned. After the boys left, their mother found that they had left a good pair of shoes behind, according to family history. She decided to send the shoes to them by wire. She hung the shoes on the telephone wire and a few days later, she found a pair of old ragged shoes on the wire in place of the good ones. She thought the boys got their shoes.

Berthold Jacob Michel of Switzerland, his wife Susan and three children first settled in Pittsburg, Pa. They moved to Illinois in 1868, and to Missouri in 1871, settling in St. Louis. By then, they has seven surviving children. In 1882, they moved to Barton County, then to Taney County in December, 1885 with five of their children.

They traded a blind mare for their homestead, and got two calves "to boot." The homestead at Hog Jaw Bend or McKinney Bend on the White River (now Lake Taneycomo) is still occupied by the Exie Michel family. Exie is the uncle of Edwin Michel, who is interviewed in a related story. Another uncle, Bill Michel, lives nearby.

Edward Benjamin Michel, Berthold and Susan's youngest child, was born in 1877 in St. Louis. Called "Edward, Edwin and Ed" in the family history, he attended the old Mt. Grove School. In 1905, he married Ethel Rebecca Pickett of Kirbyville. They lived on the homestead which he farmed, and in 1916

he became an ordained Baptist minister. Ed and Ethel had 12 children, including three sets of twins. Vernon and Ernest, born in 1911, were the second set of twins. Vernon was Edwin's father

Rockaway Beach was just across the lake from the Michel homestead, which can be reached from Long Beach road (Route T east of Branson). The Michel children crossed the river by boat and worked in Rockaway Beach, Ed said. Brothers Lee and Vern worked at Captain Bill's restaurant there. (Lee Michel is the longtime owner of Michel's Restaurant, for many years located in Branson. Several years ago, Lee and his wife Virginia moved the restaurant to its present location in Lakeview.)

In 1939, twins Ernie and Vern each made down-payments of five dollars on property which is now part of the resort, Ed said. There was one or two cabins on the land, he said. Then, the war came, and both did construction work for the government.

In 1940, Vern married Eleanore Louise Reese. Vern bought out Ernie's share of the land and cabins in Rockaway Beach and began building a resort.

Vern and Louise operated the resort during the tourism season. Vern worked with Ernie on construction during the offseason months. (Ernie's career as a builder and contractor resulted in the development of the Hiawatha Heights subdivision of Branson, as well as countless other projects. Lee Street and Michel Street in Branson are named for the family.)

Vern and Louise's four children, Sherry, Francie, Marilyn and Edwin, were graduated from Branson schools.

Editor's note: Michel family history is taken from "Jonathan Michel and Descendants" by Abby Michel Ruckman, who began researching in 1936 and completed it in 1970. The first printing was in October, 1978.

Michel family-four generations s

by Dawn Erickson TN Staff Writer

Few Tri-Lakes area families can claim a century of more of residency. The Michel family is an exception, and fourth-generation direct descendant Edwin "Ed" Michel of Rockaway Beach lives just across the river from his ancestors' first home.

Michel, 33, is Rockaway Beach's mayor. He is also president of its chamber of commerce, a position he first held at age 18. With his wife Pam, he owns and operates Michel's Motor Court in Rockaway Beach, which was built by his parents, the late Vernon Michel and Louise Michel Duvall. He also owns and operates Ozark-Wide Reservations, a tour and travel service headquartered in Branson.

"I've never worked for anyone else," he said. "Except I passed out flyers for a mini-golf course when I was about 11 or 12."

His business career began early. He was 14 years old when his father died in 1968, and he and his mother continued to operate the family resort in Rockaway Beach.

He was graduated from Branson High School in 1972, and from The School of the Ozarks with bachelor's degrees in business and mass media in 1975. At age 19, he married Pam Gibson of Branson.

Ed and Pam did, at one time, consider pursuing careers out of the Tri-Lakes area. Of the four children of Vern and Louise, he is the only one who lives in Taney County at present. Sherry Lemasters and Francie Dunham live in Los Angeles, Calif., and Marilyn Whetstone lives in Springtown, Texas.


"Pam and I made that decision (to stay here)," he said. "We both felt we wanted to stay here because of our families. There may be more money or a better living somewhere else, but our families are here."

Only a few months after Ed was graduated from high school, he was elected chamber of commerce president.

"I was president for five years - maybe it's because no one else wanted it, I really don't remem-

ber. But I was very involved with the motel and the community."

He is again serving as chamber of commerce president, as well as mayor, and he finds community leadership more complicated now than he did 15 years ago.



Ed Michel

"Rockaway Beach has changed. There are fewer business owners. The attitude is different, it's gotten tougher. The people in Rockaway, now, who are strong supporters were also strong supporters 15 'years ago. But now, they are more conservative in their ambitions. Others who are not as successful are less willing to become involved. That's what I have to overcome."

He expresses some frustration with civic organizations.

"The community spirit is lacking. People drag their feet, and talk instead of do."

Like many other people actively involved in many civic and business organizations, he has experienced some disappointments. "They (volunteers) are all 'gung ho' until they walk out of the room," he said.

One organization that he remains enthusiastic about is Pack 93 of the Cub Scouts. He serves as Cub Master.

"We (he credits Jack Purvis for its success) began the program with about 30 boys three years ago. There are 78 members now."

He is also currently a member of the Marketing Committee for the Branson/Lakes Area Chamber of Commerce, and the Branson/Hollister Rotary Club.

Most of his time, at present, is devoted to developing his business, Ozark-Wide Reservations. About 60 percent of the business involves organizing group tours to Branson and Eureka Springs, although tours to other areas are also part of the work. A reservations service for individuals is also offered. His organization publishes and distributes 425,000 Ozarks visitors' guides.

The business has grown from two full-time staff members to eight, and he expects to add eight or nine staff members during the coming tourism season.

Ed said the business receives about 50,000 enquiries by telephone each year, from its five inbound WATS lines.

Although several year problems
They are and open

And he Rockawa underway residents wants to t nate the "I town," he

Among sion into F project to Road Disthe prese projects.

Ed and of Taney (old; daug

Althoughas devel

said. "But are worth those peo else. "You ha

You have or in peop are meas

generations strong

id the

nerce muni-'id 15

> ver ten are 15 in ful t I

> > /iC

"The community spirit is lacking. People drag their feet, and talk instead of do."

Like many other people actively involved in many civic and business organizations, he has experienced some disappointments. "They (volunteers) are all 'gung ho' until they walk out of the room," he said.

One organization that he remains enthusiastic about is Pack 93 of the Cub Scouts. He serves as Cub Master.

"We (he credits Jack Purvis for its success) began the program with about 30 boys three years ago. There are 78 members now."

He is also currently a member of the Marketing Committee for the Branson/Lakes Area Chamber of Commerce, and the Branson/Hollister Rotary Club.

Most of his time, at present, is devoted to developing his business, Ozark-Wide Reservations. About 60 percent of the business involves organizing group tours to Branson and Eureka Springs, although tours to other areas are also part of the work. A reservations service for individuals is also offered. His organization publishes and distributes 425,000 Ozarks visitors' guides.

The business has grown from two full-time staff members to eight, and he expects to add eight or nine staff members during the coming tourism season.

Ed said the business receives about 50,000 enquiries by telephone each year, from its five inbound WATS lines.

Although the Rockaway Beach resort was sold several years ago to another party, due to financial problems it was returned to Ed and his wife Pam. They are embarking on their third season of owning and operating the 23-unit facility.

And he is continuing to fulfill his goals as mayor of Rockaway Beach. A \$2.1 million sewer project is underway – a massive undertaking for a town of 300 residents and a \$100,000 annual budget. He also wants to build the town's cash reserves, and eliminate the "petty squabbling that goes on in any small town," he said.

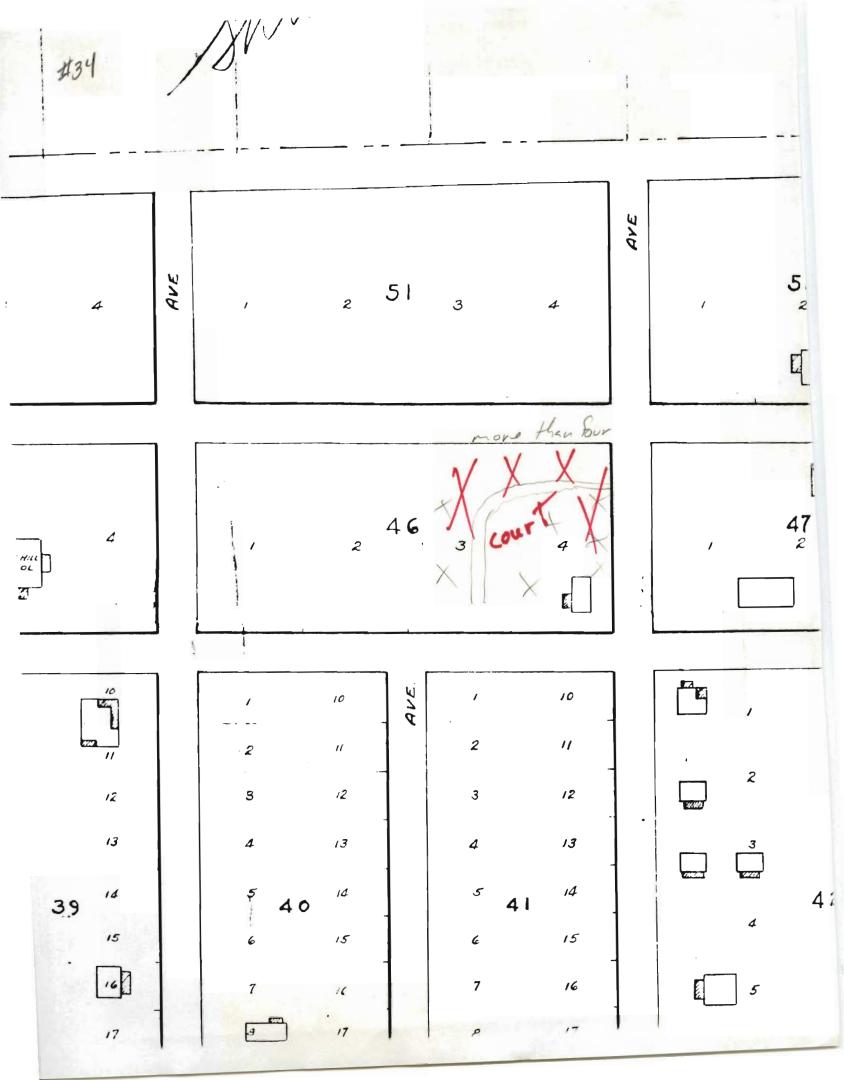
Among his future goals is bringing cable television into Rockaway Beach. He also is considering a project to eliminate the Rockaway Beach Special Road District while maintaining the city's share of the present tax for its own street maintenance projects.


Ed and Pam have also provided a fifth generation of Taney County natives. Their son Benji is 10 years old; daughter Alisha is seven.

Although Ed's career is still in its early stages, he has developed a philosophy of success.

"Most people measure success financially," he said. "But very few native-born Taney Countians are worth in excess of a million dollars. Most of those people have moved here from somewhere else.

"You have to put value back into the community. You have to measure success in time contributions, or in people who have become good friends. Those are measures of success."

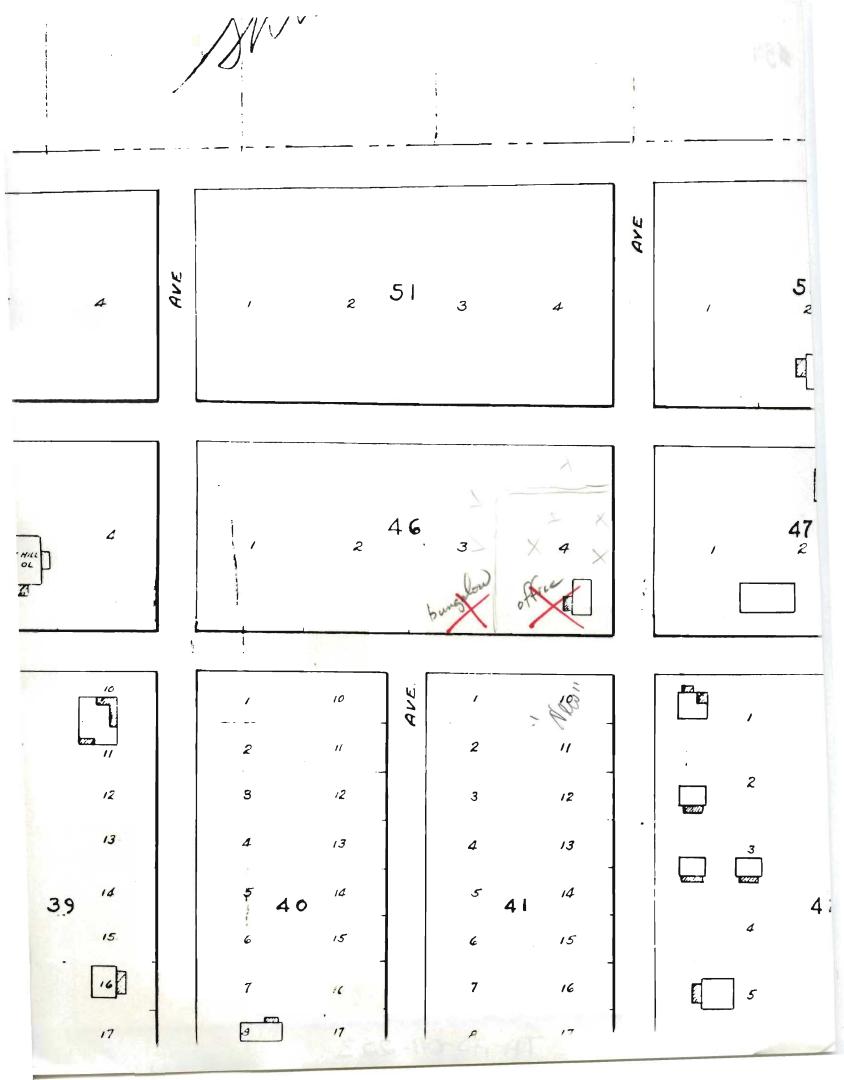






















Waters Edge Cottages 5. OTHER NAME(S)	
Dr. Knowles	·
IS. THEMATIC CATEGORY	28. NO. OF STORIES 1
tourism/resort 17. DATE(\$) OR PERIOD	29. BASEMENT? YES () NO (X)
1932	30. FOUNDATION MATERIAL
18. STYLE OR DESIGN	concrete 31. WALL CONSTRUCTION
19. ARCHITECT OR ENGINEER	frame
20. CONTRACTOR OR BUILDER	gable/asphalt
Dr.	33. NO. OF BAYS FRONT SIDE
resort	34. WALL TREATMENT
22. PRESENT USE	stucco 35. PLAN SHAPE square
23. OWNERSHIP PUBLIC () 36. CHANGES ADDITION ()
TA TA	NO. 42) ALTERED () MOVED ()
IF KNOWN	37. CONDITION * INTERIOR excellent
Norman Kearney	EXTERIOR <u>excellent</u>
25. OPEN TO PUBLIC? YES() 36. PRESERVATION YES ()
one ()	, NO(/
YES(X)	BY WHAT? NO()
NOT 7 27, OTHER SURVEYS IN WHICH INCLUDED	40. VISIBLE FROM YES (X)
P NO (^A)	PUBLIC ROAD? NO()
	41. DISTANCE FROM AND FRONTAGE ON ROAD
FEATURES	
is one of the most important group of	PHOTO
ntegrity of plan and appearance. This	
abin (see appendix #60).	BE
•	PROVIDED
	•
	. Kearney moved to area
	·
-	
OUTBUILDINGS	
ins faces island park.	
	46. PREPARED BY
	I M_P
TED TO: OFFICE OF HISTORIC PRESERVATION	47. ORGANIZATION Kalen & Morrow
	1932 18. STYLE OR DESIGN 19. ARCHITECT OR ENGINEER 20. CONTRACTOR OR BUILDER Dr. 21. ORIGINAL USE, IF APPARENT resort 22. PRESENT USE tourist cabins 23. OWNER'S NAME AND ADDRESS IF KNOWN Norman Kearney Rockaway Reach, MO 25. OPEN TO PUBLIC? YES(X) NO(1) YES(X) NO(1) YES(X) NO(1) YES(X) NO(1) FEATURES is one of the most important group of integrity of plan and appearance. This abin (see appendix #60). Springfieldians to invest in Rockaway of se cabins received remodeling in 1950's l complexes all together as one. OUTBUILDINGS ins faces island park.

	Skatcu wab or location	916 IAO	
Section	Township	Range	

Indicate the chief topographical features, such as streams and elevations. Also indicate houses and roads. Indicate the site location by enclosing the site area with dotted line. Note scale of map and portion of section included in sketch map. Include drawings, photographs, etc. on additional pages.

	 1	N .	_
Indicate part of section included in sketch map.			
W			
			E
-			
•			

Notes:





TROUT FISHERMEN, HUNTERS, and FAMILIES MAKE YOUR HEADQUARTERS AT

WATERS EDGE COTTAGES

We Cater To Fishermen . . .

CHOICE LAKEFRONT LOCATION, BATHING BEACH AT YOUR DOOR, MODERN HOUSEKEEPING COTTAGES
TELEVISION — AIR-CONDITIONED — VENTED HEAT Write today . . . ORVILLE & MADELEINE FERGUS
THE FERGUS FIVE Owners-Managers

Phone: LO 1-2261 Box 125-S ROCKAWAY BEACH, MO.

1961

