UNITED STATES DEPARTMENT OF THE INTERIOR NATIONAL PARK SERVICE

F	OR NPS USE ONLY	
F	IECEIVED	

NATIONAL REGISTER OF HISTORIC PLACES INVENTORY -- NOMINATION FORM

NVENTORY	NOMINATION	FORM DAT	E ENTERED	
SEE II	NSTRUCTIONS IN HOW T TYPE ALL ENTRIES (S
NAME	THE ALL LITTING	JOHN ELIZAT FEIDA	<u> </u>	
HISTORIC				
Arrow Rock				
AND/OR COMMON				
Arrow Rock				
LOCATION				
STREET & NUMBER				
CITY. TOWN		 _	NOT FOR PUBLICATION CONGRESSIONAL DISTR	NOT
Arrow Rock		VICINITY OF	004	1101
STATE		CODE	COUNTY	195 ^{COD€}
Missouri		07	Saline	195
CLASSIFICA	ATION			
CATEGORY	OWNERSHIP	STATUS	PRES	ENT USE
X_DISTRICT	PUBLIC	X_OCCUPIED	AGRICULTURE	X_MUSEUM
BUILDING(S)	PRIVATE	_UNOCCUPIED	COMMERCIAL	X_PARK
STRUCTURE	X_BOTH	WORK IN PROGRESS	EDUCATIONAL	X_PRIVATE RESIDEN
SITE	PUBLIC ACQUISITION	ACCESSIBLE	ENTERTAINMENT	_RELIGIOUS
OBJECT	IN PROCESS	X_YES: RESTRICTED	GOVERNMENT	SCIENTIFIC
	BEING CONSIDERED	YES. UNRESTRICTED	INDUSTRIAL	TRANSPORTATION
		NO	MILITARY	OTHER
OWNER OF	PROPERTY			
Multiple:		T III aan D	imaatam)	
Missouri Stat	te Park Board (Mr. Ja	ames L. Wilson, D	Trector)	
	, 1204 Jefferson Bui	lding		
CITY, TOWN			STATE	
Jefferson Cit	<u> </u>	VICINITY OF	Missouri	
LOCATION	OF LEGAL DESCR	IPTION		
COURTHOUSE.	0 11 · · O- ···t O- ···	uthouse.		
	TC Saline County Cou	T FUMBE		
STREET & NUMBER				
CITY, TOWN	, , , , , , , , , , , , , , , , , , ,		STATE	•
Marshall			Missour	L
REPRESEN'	TATION IN EXIST	ING SURVEYS		
TITLE				
Historic Sit	es Survey			
1964		Xeeneral	_STATECOUNTYLOCAL	
DEPOSITORY FOR			CONTECOCAL	
SURVEY RECORDS H	istoric Sites Survey			
CITY TOWN			D. C. AT 2024	0
Washington				

Form No. 10-300a (Rev. 10-74)

UNITED STATES DEPARTMENT OF THE INTERIOR NATIONAL PARK SERVICE

	FOR NPS USE ONLY	
	RECEIVED	
Ì	DATE ENTERED	

NATIONAL REGISTER OF HISTORIC PLACES INVENTORY -- NOMINATION FORM

	Arrow Rock				
CONTINUATION SHEET	Owners	ITEM NUMBER	4	PAGE	2

Mrs. David Eads, President, Friends of Arrow Rock, Inc., Arrow Rock, Missouri

EXCELLENT X_{GOOD}

__FAIR

CONDITION

__DETERIORATED __RUINS

_UNEXPOSED

CHECK ONE

CHECK ONE

_UNALTERED

XORIGINAL SITE
__MOVED DATE____

DESCRIBE THE PRESENT AND ORIGINAL (IF KNOWN) PHYSICAL APPEARANCE

Arrow Rock today has a small (81) and dwindling population. Most of its structures are either incorporated into Arrow Rock State Park or administered by the Friends of Arrow Rock, incorporated in 1959. Points of interest include: The Old Tavern built in 1834 by Judge Joseph Huston, one of the original town commissioners, who had been born in Philadelphia, and moved to Saline County in 1819. The Tavern (originally called the City Hotel) is a two-and-a-half story brick structure, to which Huston added about 1840 a store with a second-floor ballroom. The latter still retains its unusual stenciled wall decoration. The Tavern is operated by the Missouri Society of the Daughters of the American Revolution, and is furnished in Period antiques.

The Arrow Rock Academy Boarding House, a frame structure built about 1843 which housed a succession of girls' schools until long after the Civil War. Now the residence of the Park superintendent.

The Arrow Rock Jail. A small stone building with wrought iron door, built in 1871.

A wing of the George Caleb Bingham House, constructed by Missouri's artist of the frontier in 1837. Bingham sold the property in 1845.

The Dr. Matthew Walton Hall House, a one-and-a-half story brick house, constructed about 1845, and owned at an early date by one of the pioneer physicians of Saline County. Now used as headquarters for the Missouri Society, Daughters of the American Revolution.

The Arrow Rock Town Spring, in the valley below the town, near the former road leading from the river landing into the town.

Early Historic Quarry, in the southeast corner of the park.

The Old Court House, a two-room log structure, with woodwork and clapboarding dating from about 1830, which according to tradition served as the temporary Court House of Saline County, 1839-40.

Dr. Charles M. Bradford House. Original frame portion built between 1831-1841 by William G. Miller. Additions were made to the house by Dr. Bradford following his purchase of the property in 1841. Dr. Bradford, a graduate of the University of Pennsylvania came to Arrow Rock in 1840, where he married Miss Lavinia Pearson, a granddaughter of Dr. John Sappington. The house is now owned by Mr. and Mrs. William H. Miller, who operate an antique shop.

Dr. William Price House. Dr. Price, a native of Maryland, began the practice of medicine in Arrow Rock, September 24, 1835. He married Mary Ellen Sappington, a daughter of Dr. John Sappington. He built this handsome brick house about 1838. Part of the early and perhaps original wooden fence, of ornamental design, remains along the back yard. Now owned by Mr. and Mrs. F. C. Argubright.

UNITED STATES DEPARTMENT OF THE INTERIOR NATIONAL PARK SERVICE

	FOR NPS USE ONLY		 	
İ	RECEIVED			

DATE ENTERED

NATIONAL REGISTER OF HISTORIC PLACES INVENTORY -- NOMINATION FORM

Arrow Rock

CONTINUATION SHEET Description ITEM NUMBER 7 PAGE 2

The Arrow Rock Baptist Church, located near the Bingham House, is now used as a summer repertory theater called the Arrow Rock Lyceum. The theater opens on July 4th for an eight-week season annually.

Doctors' House, so called for the many physicians who resided there in the 19th and early 20th centuries, is now owned by Mr. and Mrs. Taylor Williams and in the tradition of the early dress-makers, now houses the firm of Page One Fashions, a custom dress-making establishment.

The Black Sheep Inn, located in an ante-bellum house on the outskirts of the village, is a fine restaurant, open daily except Tuesdays and caters to parties. Owned and operated by Mr. Taylor Williams and Mr. Jay Turley.

John P. Sites Sunshop and Home. Sites, a native of Virginia, who learned the trade of gunsmith at Boonville, moved to Arrow Rock in 1844 where he lived until his death in 1904. His rifles were popular throughout Central Missouri. His two-story brick shop adjoins his red brick home, both dating from 1866.

Arrow Rock Friendship Lodge No. 40, I.O.O.F. Hall. Built 1868, with lodge rooms on the second floor. The first floor was originally occupied by a newspaper office, where the Saline County Herald was published.

Arrow Rock Lodge No. 55, A.F. & A.M. This lodge was formed in 1842. In 1868 they constructed this brick building with their hall on the second floor, and the first floor rented for commercial purposes. The first floor is presently used by the Arrow Rock Craft Club, an organization which sells only hand-made articles and homemade jams and jellies and pickles as well as cakes, pies and bread.

The Cumberland Presbyterian Church. Built in 1857, now owned by the congregation of Zion Evangelical and Reformed Church of Arrow Rock.

PERIOD	PERIOD AREAS OF SIGNIFICANCE CHECK AND JUSTIFY BELOW							
PREHISTORIC	ARCHEOLOGY-PREHISTORIC	COMMUNITY PLANNING	LANDSCAPE ARCHITECTURE	RELIGION				
1400-1499	ARCHEOLOGY-HISTORIC	CONSERVATION	_LAW	SCIENCE				
1500-1599	AGRICULTURE	ECONOMICS	LITERATURE	SCULPTURE				
1600-1699	ARCHITECTURE	EDUCATION	MILITARY	_SOCIAL/HUMANITARIAN				
1700-1799	ART	ENGINEERING	MUSIC	THEATER				
<u>X</u> 1800-1899	COMMERCE	_XEXPLORATION/SETTLEMENT	PHILOSOPHY	TRANSPORTATION				
1900-	COMMUNICATIONS	INDUSTRY	POLITICS/GOVERNMENT	_OTHER (SPECIFY)				
		INVENTION						
SPECIFIC DAT	ES 1817-1860 (Period act	i of EUILDER/ARCH	HITECT N/A					

STATEMENT OF SIGNIFICANCE

Arrow Rock, the starting point for the traders from Old Franklin and Boon's Lick who opened the Santa Fe Trail, commemorates the beginning of the Santa Fe trade.

The Missouri River crossing at Arrow Rock figured prominently in the very early trail-breaking expeditions that opened the West. Traffic was so great that by 1817 a ferry crossed the river there. Two years later a road was laid out from the ferry to Cooper's Fort. This road was later incorporated into the post road from Arrow Rock to Fort Osage, and became the great thoroughfare of early traders.

Both of the pioneering Becknell expeditions in 1821 and 1822 were organized at Arrow Rock. Here other major caravans of the early 1820's, including the important one led by Captain William Becknell in 1821, assembled and prepared for the long journey to Santa Fe.

The rock cliff of Arrow Rock, remains of the old Ferry Road, and the Santa Fe Spring used by those who rendezvoused there in the early days of the Santa Fe Trail are preserved in Arrow Rock State Park. The park adjoins the town of Arrow Rock, which was associated with the later trail days. The town preserves many structures having historical and cultural association of later periods and presents a charming and almost unique picture of mid-19th century frontier village-town architecture and atmosphere of the Mississippi-Missouri valley region.

9 MAJOR BIBLIOGRAPH Duffus, R. L., The Santa I Hamilton, Jean Tyree, "Arr Ravensway, Charles Van, Ar Its Tavern, 1959. Mattison, Ray H., "Arrow F	Ye Trail, 1931 Yow Rock: Whe Trow Rock, The	re Wheels Stan Story of a To	own, Its People, and
10 GEOGRAPHICAL DATA ACREAGE OF NOMINATED PROPERTY			
ZONE EASTING NOR	g U.S.G.S. map contiguous wi join to form Arrow Rock Sta The boundary	oli5 5 (E I 5 5 (, labelled "Ar th those for A a single, cont te Historic Si shown is exac	row Rock, Missouri" and arrow Rock State Park and argous 260-acre area. Lte" and dated 1973, pinpoints the where it is drawn contiguous
LIST ALL STATES AND COUN	TIES FOR PROPERTION	S OVERLAPPING S	TATE OR COUNTY BOUNDARIES
STATE Missouri	CODE 07	county Saline	CODE 195
STATE Missouri	CODE 07	County Cooper	CODE 053
11 FORM PREPARED BY NAME / TITLE Stephen Lissandrello, His	storian, Landm	arks Boundary	Review Project
ORGANIZATION National Park Se Historic Sites Survey	rvice		DATE 9-8-76
STREET & NUMBER			TELEPHONE
1100 L Street, NW.		202/523-	-5464 STATE
Washington			D.C. 20240
12 STATE HISTORIC PRE THE EVALUATED	SERVATION SIGNIFICANCE OF T		
NATIONAL	STATE		LOCAL
As the designated State Historic Preserval hereby nominate this property for inclusion criteria and procedures set forth by the Na	on in the National Re		
FEDERAL REPRESENTATIVE SIGNATURE			
FEDERAL REPRESENTATIVE SIGNATURE TITLE			DATE
FOR NPS USE ONLY	12-	7	

((NATIONAL MATICALIA)

FEDERAL REPRESENTATIVE SIGNATURE	
TITLE	DATE
FOR NPS USE ONLY I HEREBY CERTIFY THAT THIS PROPER	TY INCLUDED IN THE NATIONAL REGISTER DATE 1/4/84
ATTEST: KEEPER OF THE NATIONAL REGISTER	DATE
MNATIONAL WICHTALE	UNAT TOTAL WEST OF

Links haland

LAMPALLAL,

Form No. 10-300a * (Rev. 10-74)

UNITED STATES DEPARTMENT OF THE INTERIOR NATIONAL PARK SERVICE

NATIONAL REGISTER OF HISTORIC PLACES INVENTORY -- NOMINATION FORM

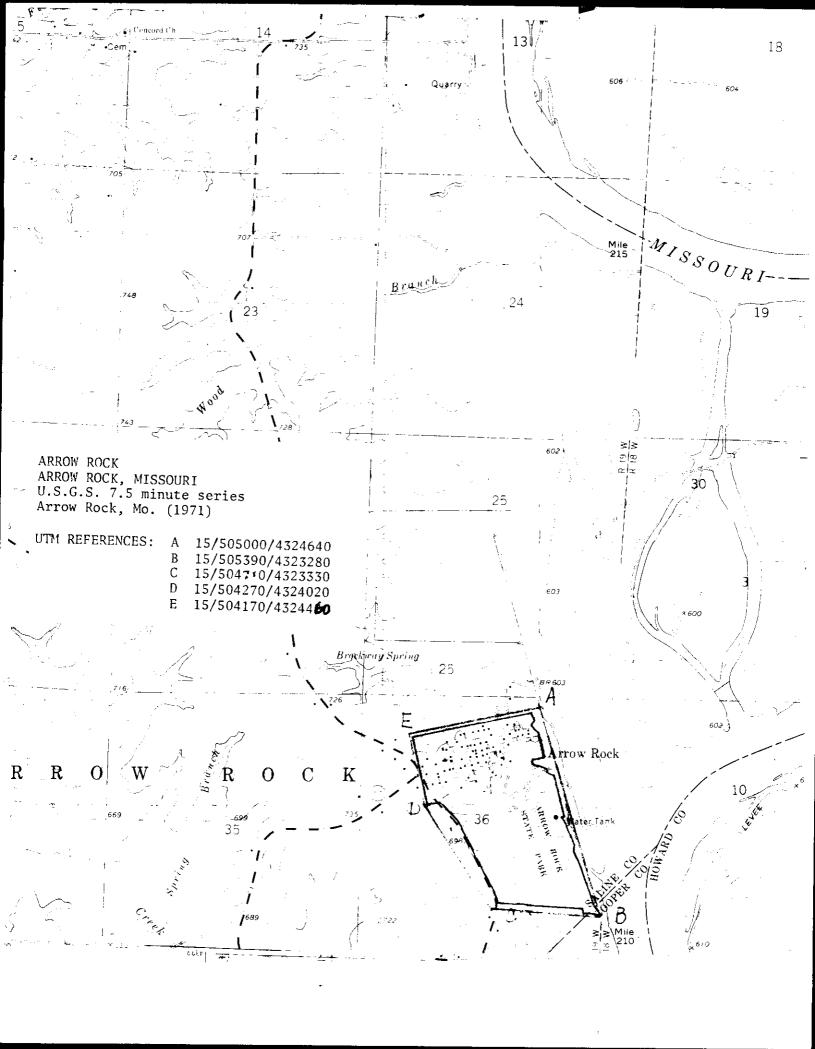
FOR NPS USE ONLY	_
RECEIVED	
DATE ENTERED	

Arrow Rock CONTINUATION SHEET Boundary

ITEM NUMBER 10

PAGE 2

with town of Arrow Rock boundaries as shown on the U.S.G.S. map. Some of the few generally unobtrusive features which do not contribute to the national significance of the landmark include: a water tower, rudimentary picnic facilities, and a few modern structures in the town of Arrow Rock.



Office of Historic Preservation, P.O. Box 176, Jefferson City, Missouri 65101

HISTORIC INVENT MAN 23 1980 4 Present Name(5) No. Dr. William Price Summer/ Country Home County Saline Hogge Homeplace Location of Negatives Albert Hogge Residence, "Magnolia Vale" Friends of Arrow Rock 16. Thematic Calegory Specific Location 28. No of Stories 1.6 miles SW on Hyway TT 29. Basement? Yes IX 17 Date(s) or Period from Jct 41 and TT., and PNO! partial under mile W of TT on dirt roa c 1855-57 30. Foundation Material cut stone 18 Style or Design it Aural, Township & Vicinity Federal/ Greek Revival 31. Wall Construction Arrow Rock we. brick, frame 19. Architect or Engineer Site Plan with North Arrow 32. Roof Type & Malerial 665 gable, asphalt sl 20. Contractor or Builder Dr. Willaim Price 33. No. of Bays Front 5 Side 21. Original Use, if apparent Branc residence 34. Wall Treatment 22 Present Use common bond clapbdar 35. Plan Shape residence Addition :X 23 Ownership Public !! 36. Changes-Private !! (Explain Altered i in #42) Moved 1 To 24. Owner's Name & Address. ARROW ROCK it known Mrs. Mary Hogge Condition fair Interior Arrow Rock. Cuordinales fair Exterior Lat 15/502680/4322510 Lunu 25. Open to Yes 38. Preservation Public? No.LI Underway? NOVE Site ! I Structure Object | 1 YesXI Building I.L 26. Local Contact Person or Organization 39. Endangered? By What? Fryends of Arrow Rock No I : On National 12 Is It Yes M Yes II Register? No IE Eligible? No II 27. Other Surveys in Which Included abandoned Yes II Part of Estab Yes! 14. District 40. Visible from Yesx Potent'1? Noi Hist Dist ? No II Public Road? No : 41. Distance from and 15 Name of Established District Frontage on Road 42. Further Description of Important Features Built on a similar scale and plan to the Price House in Arrow Rock, this counrty estate has had a Victorian 1 bay, 1 story porch added to it in 1910 and an ell of Photo frame construction which was moved there from the river bottoms in 1890-92. It is a breezeway type with double porches under a pent roof. The main brick house has returns at the roof line, a 5 light transom and side-43 History and Significance Selling his "in town" residence in 1857, the Dr. Willaim Price's moved to their new country estate.. The Hogges purchased the property in 1890-92, and it still remains in that family. Historically is exemplifies the standard of culture and wealth once flurishing in Arrow Rock; architecturally it remains a prime example of the Federal/Greek Revival era. Several outbuildings are associated with the property but are well to the rear (S) of the structure and deal with the farm. One building, a small smokehouse with a pyrmidal roof, sits to the E of the house. The road now comes to the rear of the residence, but when the residence was built the 45 Sources of Information vanRavenswaay, Arrow Rock 46. Prepared by L. Harper Interview with Mary Hogge, 6-79 47. Organization Friends of Arrow Rock Photo File, OHP 48 Date 49 Revision Daie(s)

6-79

lights, and stone headers at the windows and doors. Built as a typical "I" house, the building has ornately corbeled chimneys at each end. Most windows are 6 over 6 and retain, their original glass. There are matching mantels on the main level; wide woodwork and the wide plank floors are evidenced throughout the house. To reach the ell on the 2nd story level there is a door off of the main hall and one steps down into the ell. It should be noted that a log structure to the rear of the main brick block had to be removed to moved in the frame ell.

44. con't

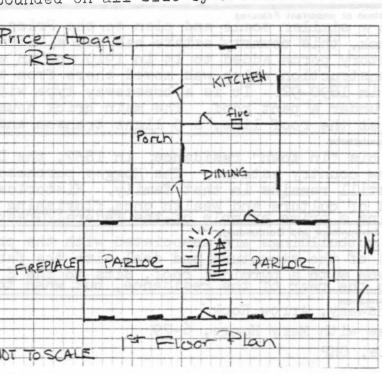
road ran in front of the building and it sat on a knoll overlooking the road and creek beyond.

6. con't

The house faces N and is bounded on all side by a fence. The UTM reference is the center point.

VERBAL BOUNDARY DESCRIPTION:

Beginning at the northeast corner of property at the intersection of two fences; thence south 113.5' along line parallel to and 44' from the primary (east) facade of the house to intersection of second fence; thence west along line of fence 163' to third fence; thence north along line of third fence 163' to fourth fence; thence east along line of fourth fence 113.5' to fourth fence; more or less.





Office of Historic Preservation, P.O. Box 176, Jefferson City, Missouri 65101 HISTORIC INVENTORY

' Nu 82	Present Name(s)					
2 County		Edwin Barger Residence				
Saline Location of Negatives	5 Other Name(s)					
Friends of Arrow Rock		Too March Change				
Within > 30 acre tract.	16. Thematic Category 2	28. No of Stories 1 29. Basement? Yes XI				
milesifrom the Jct of h	yways? Date(s) or Period	partial No L				
41 and TT, bordered on City of Town If Aural, Township & Vii		30. Foundation MaterialStone				
Arrow_Rock	Queen Anne Cottage type	31. Wall Construction frame				
d Site Plan with North Arrow	19. Architect or Engineer	32. Apol Type & Malerial				
	20. Contractor or Builder . EadS	gable, ashpalt sh.				
1 也是我们的一个一个一个	21. Original Use, if apparent	33. No. of Bays Front Side				
K	residence	34. Wail Treatment				
	22 Present Use residence	clapboard 35. Plan Shape irreg				
235	23 Ownership Public !!	36. Changes Addition X				
We W	Private H	(Explain Altered i i in #42) Moved i				
The April of the Mark	il known Mr. & Mrs. Edwin	37. Condition				
9 Coordinates UTM	Barger Arrow Rock, Mo	Interior good Exterior good				
Luny 15/504(440/4323 860	25. Open to Yes I I	38. Preservation Yes				
10 Site : Structu Building 1 ₁₂ Obje		Underway? No i 39. Endangered? Yes i i				
11 On National Yes I 1 12 Is It Y	esax c70 Richard Forry Rock	By What? No 😿				
	No 1 27 Other Surveys in Which Included	40. Visible from Yes X				
Hist Dist.? No 11 Potent'1?	ło + 1	Public Road? No ::				
15 Name of Established District		41. Distance from and Frontage on Road				
42. Further Description of Important Feature						
Originally having fishs	cale shingles in the gables, the					
	s been simplified, but retains feeling (see old Photo). Eastla	ake /				
qualities can be found	on the porch supports and frieze	Phalo				
	emoved), and on the interior t facade window with transom whi					
	panels about its border. Addi-					
43 History and Significance						
	perous farm complex the residence rawve family, who added the west					
boarded one of the loca	1 preachers. Significant as a p					
Queen Ann/Eastlake styl	e built in rural communities.					
44 Description of Environment and Outbuild	_ = -	mohogod the managet				
	present by 1946 when Barger's pun immediate proximity to the res					
a gable roofed garage to the SW, a gable roofed shed to the S, a pent roofed						
45 Sources of Information Interview with Mr. & Mrs	E. Barger. 6-79	46 Prepared by L. Harper				
Photo File, OHP		47. OrganizationFriends of				
		Arrow Rock 48. Date 49 Revision Date(s)				
		6-70				

itions include an ell to the rear (S) which has woodwork that matches the three front rooms. Electricity was added instead of the previous use of acetylene lighting. Another change is the addition of a bath in part of what was the central hall. An enclosed porch has been added to the SE side which has beaded siding on the interior walls and ceiling and a line of windows along the exterior wall. There is also a built in buffet in the SE corner of the dining room which has beaded siding used within it.

44. con't

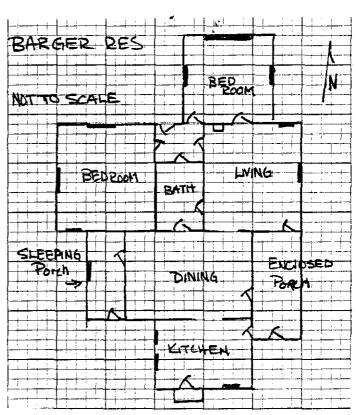
storage building to the SE, and what appears to be the oldest of the outbuildings, a gable roofed smoke house.

6. con't

N., E., & W. by a fence and on the S by a gravel drive. The UTM reference point is the center point.

VERBAL BOUNDARY DESCRIPTION:

Beginning at the northeast corner of property at the intersection of fence and east side of driveway; thence southeast 103' along line of fence to intersection of second fence; thence south west along line of second fence 103' to drive; thence northwest along drive 103' thence northeast along line of drive to point of beginning, containing .25 acre more or less.





		والنيس والأوران ويوبي والمجارية والمتناس ويواده فيالا
¹ % 83	4 Present Name(s)	
كالمستبر والمستبر وال	Elmer Green Property	
Saline	5 Other Namo(s)	
3 Location of Negatives	William Lamb Residence	
Friends of Arrow Rock		والمان والروايات والرواية فالمراوا والوايات المانية
6 Specific Location	15. Thematic Calegory	28. No of Stories 2
• • • • • • • • • • • • • • • • • • • •	the from 17 Date(s) or Period	29. Basement? Yes I i
Jct. of Hyways 41 and The residence is borde		30. Foundation Material
7 City or Town It Rural, Township & V		stone
Arrow Rock vicinity	Greek Revival	31. Wall Construction
a Site Plan with North Arrow	19. Architect or Engineer	timber frame
7226 4 1 1 1 1 1 1 1 1 1 1 1 1 1 1 1 1 1 1		32. Roof Type & Material
	Willaim Lamb	gable, ashpalt sh
	21. Original Use, if apparent	Front 3 Side 2
	residence	34. Waji Treatment
-C-K	22 Present Use	clapboard, shiplap
	residence	35. Plan Shape rec
	23 Ownership Public	c + 1 36. Changes - Addition ;
36	Private	e IX (Explain Altered i III Moved i III Mo
698	24. Owner's Name & Address, if known Mr. Elmer Green	37 Condition
	c/o 423 Field Crest	Interior and
9 Coordinates UTM	Pittsburg, Kansas 6676	
Luny 15/504005/4323960		s 11 38. Preservation Yes
10 Site : Struct	ure Li Public? No	Olx Underway? No
X	26. Local Contect Person or Organization Folends of Arrow Rock C70 Richard Forry	39 Endangered? Yes IX
		By What? No 12
	Yes i :	for sale
Hist. Dist.? No 11 Potent'1?	No ! :	40. Visible from Yes X Public Road? No ::
15 Name of Established District		41. Distance from and
•	ł	Frontage on Road
42. Further Description of Important Feature	sit astride the ridge of each	
coble and A projecti	ng 2 story, pedimented portic	
1 hav wide is flanked	by 1 story uncovered porches.	
	set off by pilasters and with	
lap. Four square colu	mns support the porches at ea	ich
level. The original or	nately carved balustrade of w	rood
	<u>olded concrete. Window surrou</u>	inds /
43 History and Significance	2 - 22 2 2 2 2 2 2 2 2 2 2 2 2 2 2 2 2	A service of the serv
Built by William Lamp	and sold by his heirs in 1872	, the property served
as a residence for a s	eries of Arrow Rock merchants	, T.C. Kalney, J.J.
	s. The building retains is a	renitectural investion,
exemplifying a fine Gr		
44 Description of Environment and Quibuilt	road with a front yard of bot	h soft and hard maples.
the residence has seve	road with a front yard of bot ral buildings associated with	it. a non-conforming
garage built of red cl	ar tiles with a gable roof to	the E and an original
gable roofed smoke hou	ay tiles with a gable roof to se with clapboarding to the r	ear (S). A well is to
45 Sources of information		46. Prepared by L. Harper
J. Hamilton, Arrow Rock	, Where Wheels Started West.	L
		of Arrow Rock
		OT WILD'S WOOD
		48. Cate 49 Revision Cate(s) 6-79

on the front (N) by Hyway TT, on the E., S., & W. by a fence. The drive is on the E between the residence and the fence. The UTM reference is the center point.

42. con't

are trabeated; the entrances, on both levels, have transoms and sidelights. A one story pent roofed porch extends across the W two bays on the rear. Some remodeling such as carpeting, lowered ceilings and some paneling has taken place on the interior, however, the mantel in the E room is still intact as well as most of the woodwork.

44 con t

the immediate E of the residence.

VERBAL BOUNDARY DESCRIPTION:

Beginning at the northwest corner of property at the intersection of the fence and Highway TT; thence northeast 93' along line of road 93' to driveway; thence southeast along line of drive 170.5' to fence; thence southwest along line of fence 93' to first fence; thence northwest to point of beginning, containing .36 acre more or less.



Office of Historic Preservation, P.O. Box 176, Jefferson City, Missouri 65101 HISTORIC INVENTORY

' 184	4 Preses	it Name(s)			
2 County	Art	t Ozias Residence			
Saline	5 Other	Namo(s)			
3 Location of Negatives		•			
Friends of Arrow Rock			_		
6 Specific Lucation		16. Thematic Calegory	-	No of Stories	1
Located 1 miles W of	$_{-}^{\circ}$ the		29.	Basement?	Yes !!
Jct of Hyways 41 and T	T on	17 Date(s) or Period	1		No I .
TT. Facing the Hyway t		c. 1840's (?)	_4	Foundation Mater	ıal
7 City or Town If Rural, Township & V	reinity !	is Style or Design Greek Revival		tone piers. Wall Construction	
Arrow Rock vicinity		19. Architect or Engineer	- 3''		
d Site Plan with North Arrow	1 \	13. Atciniect or engineer	72	timber fram	
?26	$\langle \cdot \rangle$	20. Contractor or Builder	-4	zable. wood	
		•		No. of Bays	3/1
The American	$\mathbb{N} \wedge \mathbb{I}$	21. Original Use, if apparent	1		d e
	AMOV	residence	34.	Wall Treatment	
- K	~ (VM T	22 Present Use		clapboard	
	- M		35.	Plan Shape L	
	"#Y	23 Ownership Public I !	36.	Changes:-	Addition : X
736	llew 🥕	Private XI	_]	(Explain in #42)	Altered L
698	<i>→\\</i>	24. Owner's Name & Address, if known name Amir Ogico	1		MOVEG !
	A) !/	Mr. Art Uzias	37.	Candition Interior good	
9 Continues UTM	1	16 E. Mission St.	ł	Exterior good	
Luny 15/504200/4324220	J-	Marshall. MO 65340	-		
	ure i ;	25. Open to Yes 11 Public? Nor U	38.	Preservation Underway?	Yes X No i
•••		X	20	Engangered?	Yes 🗀
- -	Yes IX	ze, Local Contact Person or Organization Rniends, of Arrow Rock C70 Richard Forry	33.	By What?	No ½
Hodizinia A6211 15 12 12		C/O RICHATU FORTY 27 Other Surveys in Which Included	-	•	^
10 7 011 01 00100	Yes⊼i No li		40.	Visible from Public Road?	Yes 🏋 No : :
15 Name of Established District			41.	Distance from and	
•	ł		1	Frontage on Road	
والمراوي والمراوية		ويربون والمهرون فالمساد معارضا والمساكمين المجار المسارا المعارب والمراج		ندور در برای است. ندور در برای است.	
42. Further Description of Important Feature			1	_	/-
Presently sitting on m	novine	g equipment the house has be	en.		
		nile a basement is being du			
The structure will be	repra	aced on its original location) II.	Photo	5
		6 x 8 sawn sill with 2 x 13 e siding was reworked o f re-			_
		the ell is on the NE corner	-		
		minal ell has a gable roof.	١,		
43 History and Significance	<u> </u>	miat eir has a gabre roor,			
•	l resi	idences, similar in style a	nd s	scale. set	ina
row along the human	This	is the only one remaining.	Re	eing capefu	ווע פון א
restored the huilding	ris s	a good example of preservat	inn	to a small	er
residence for the com			- 141 +		<u> </u>
		7 •			
44 Description of Environment and Outpuil	-	m	_		
There are no outbuildings. The residence faces S to the Hyway.					
					1
45 Sources of Information				Prepared by	
Interview with D. Desil	±=	r a a		. Harper	
¹ nterview with D. Perk	ins,	D - 77		Organization Fri	
			40	f Arrow Roc Cate 49 Revision	<u>k</u>
			6-		. nerelat
			1 -	. /	6

the property is bounded by a line running parallel to the building lines 20' from the building. The UTM reference is the center point The house is on the N side of the Hyway, facing S.

42 con't

An elaborate Square bay has been added to the E facade, probably dating to the 1890's by is Queen Ann/Eastlake styling. It has a flat roof and two windows facing E., and attenuated windows on the sides with panels below. Applied decoration includes an undulating motif at the dentil band, brackets, and a paneled frieze. Other window and door openings are trabeated; the entrance having a transom. There is a raking cornice at the eaves. Paint scrappings were sent to Pratt and Lambert and the original colors have been used again to restore the building, though not always in their original places.

VERBAL BOUNDARY DESCRIPTION:

Beginning at the southwest corner of the property, at a point 20 feet directly south of the southwest corner of the building; thence northeast along a line parallel to and 20 'from the primary (southeast) facade 59.5'; thence northwest along a line parallel to and 20' from the northwest facade 73'; thence southwest along a line parallel to and 20' from the northwest facade of the building 79.5'; thence southeast along a line parallel to and 20' from the southwest facade 73' thence northeast along a line parallel to and 20' from the primary (southeast) facade 20' to the point of beginning, containing .13 acres more or less.



Office of Historic Preservation, P.O. Box 176, Jefferson City, Missouri 65101 HISTORIC INVENTORY

11101011						
1 No	4 Pres	ent Name(s)				
85 2 County	P	at Murphy Residence				
Saline	5 Othe	r Namo(s)				
3 Location of Negatives	M	ethodist Parsonage				
Friends of Arrow Ro	ck	المراجع ا				
6 Specific Lucation	7	16. Thematic Category	28. No of Stories 12			
Located on Hyway 41	,		29. Basement? Yes X			
miles N. of Jct, 41		17 Date(s) or Period	partial No:			
on the W side of th			30. Foundation Material			
7 Gity or Town It Aural, Townsh	ip & Vicinity	18 Style or Design Vernacular	brick			
Arrow Rock vicinity		with classical affinities	31. Wall Construction			
a Site Plan with North Arrow		19. Architect or Engineer	frame 32. Roof Type & Material			
	27 Janaba	20. Contractor or Builder	gable, ashpalt sh.			
3 4 (1)	2. No. 1	•	33. No. of Bays			
了 5 10 11 11 11 11 11 11 11 11 11 11 11 11		21. Original Use, if apparent	Front Side			
		residence	34. Wall Treatment			
	1 Attow	22 Present Use	Viny siding			
TO CONTRACT		residence	35. Plan Shape			
K		23 Ownership Public + +	36. Changes Addition X			
	A State	Private XI	(Explain Altered L)			
735 36	Hew .	24. Owner's Name & Address,	in #42) Moved i			
Maller Con	3/1//	" knowns Pat Murphy	37. Condition			
9 Conttinules UTM		Arrow Rock, MO				
Luny 15/504150/4324	1250		Exterior good			
		25. Open to Yes I I Public? No Ki	38. Preservation Yes :- Underway? No :-			
BuildingXX	Structure I i		39. Engangered? Yes II			
	Yes IX	26 Local Contact Person or Organization Hriends of Arrow Rock C/O Richard Forry	By What? No X			
13 On National Yes () 12 Is It Hugister? No () Eligit		27. Other Surveys in Which Included	· •			
IJ Part of Estab Yes 11 14. Distr	ici Yes !!		40. Visible from Yes X			
	nt'1? No 🕕		Public Road? No ::			
15 Name of Established District			41. Distance from and			
	•		Frontage on Road			
42. Further Description of Important	<u>-</u>					
			\ \ \ \ \ \ \ \ \ \ \ \ \ \ \ \ \ \ \			
This building has b	een remo	deled and added on to (to the	•			
rear) through the y	ears but	never resulting in a major				
change to the bulld	ing. it	has a steep roof with wide	Photo			
plain Trieze, rakin	g cornic	e, and returns at the roof				
line. The central	iront ba	y projects and forms into a				
appear in the mayes	. Evausme	e of modillions or brackets t				
43 History and Significance		• /	•			
Important for its a	rchitect	ual qualities, it forms a vi	sually coherent unit			
with the Stith resi	dence to	the N. Historically the st	ructure served as			
the Methodist parso	nage for	a period of time.				
44 Description of Environment and Outbuildings						
	•	associated with the propert	w hut they do not			
There are four outbuildings associated with the property but they do not fall within the boundaries for the nomination. There is a metal						
storage shed to the SE, a frame gable roofed garage to the W, a frame utility						
45 Sources of Information 46 Prevalent by						
	Interview with Ms. Murphy, 5-79 46 Preparent by L. Harper					
	-		47. Organization Friends			
		,				
Of Arrow Rook 48. Date 49 Revision Date(s)						
		•	6-79			

The boundary is a line which parallels the building lines 20' from the building. The UTM reference is the center point.

42. con't

the rear where the ell joins the main block of the house. The entrance is inset into the central bay and has a transom and sidelights. This gives way to a central hall. There are two chimneys, on the interior walls of the central hall. The floor plan repeats on the 2nd floor. Most windows are 2 over 2.

44. con't

shed sits to the immediate S of the house, and a large gable roofed barn to the N.



Office of Historic Preservation, P.O. Box 176, Jefferson City, Missouri 65101

HISTORIC INVENTORY						
بسبب سببيسي والمستقل	4 Present Name(s)					
2 County Saline	Bob Stith Residence and Farm	C omplex				
Saline 3 Location of Negatives	5 Other Namo(s)					
Friends of Arrow Rock						
6 Specific Lucation Located .1 mile N of Jo	15. Thematic Calegory 古中	28. No of Stories $\frac{1}{2}$ 29. Basement? Yes X				
and TT on the W side of	41 217 Date(s) or Period	partial No:				
Property is bounded on 7 Gity or Town It Rural, Township & V		30 Foundation Material field stone & brick				
Arrow Rock vicinity	classical affinities	31. Wall Construction frame				
d Site Plan with North Arrow	19. Architect or Engineer	32. Roof Type & Material				
	20. Contractor or Builder	gable, asphalt sh.				
	21. Original Use, if apparent	Front 3 Side				
	residence	34. Wall Treatment claphoard				
KO	residence	35. Plan Shape 🔟				
	23 Ownership Public ! +	36. Changes Additionxix (Explain Altered 1.1				
36	24 Owner's Name & Address. il known Robert H. Stith	in #42) Moved :				
9 Cuordinates UTM	P.O. Box 9	Interior good				
Luny 15/504090/4324310	Arrow Rock, MO	Extenor good				
10 Site :) Structi	25. Open to Yes I I Public? No IX	38. Preservation Yes Underway? No i				
**************************************	28. Local Contact Person or Organization Friends, of Arrow Rock C70 Richard Forry	39. Endangered? Yes 日 By What? No 读				
	Yes XI C/O RIChard Forry No II 27 Other Surveys in Which Included	Α.				
15 7 511 51 55155	/es 1	40. Visible from Yes X Public Road? No : :				
15 Name of Established District		41. Distance from and Frontage on Road				
•						
42. Further Description of Important Feature Classical affinites such	s as trabeated window surrounds.					
returns, a wide plain fr	reize, and raking cornice at the					
	and sidelights at the door, em- Corner boards on the front facad	Photo				
are treated as pilasters	s. A raised front porch sits on					
	and has a frame ballustrade with ne central projecting bay forms a					
43 History and Significance	` `					
	sidence is important as a stylist					
for its visual coherence to the Murphy House. It is also important as one of the few remaining farm complexes situated close to the community.						
	_					
Sitting back away from the Hyway on a slight knoll, the residence has several						
farm outbuildings associ	lated with it. See map, 1, a 10'	x 12' smoke house				
ones 1 4-panel door, as	ole roof with asphalt shingles ov nd a raking cornice. The claphoa	rding is over wide				
Interview with Bob Stitl	1. 5 - 79	46. Prepared by L. Harper				
	·• J=1/	47. Organization Friends of Arrow Rock				
		OF THE OWN THOUSE				

NE by the Hyway, on the NW & SE by a fence and on the SW by a line running parallel to the Carriage house (SW facade) 20' from said wall. The UTM reference is the center point

42. con't

gabled wall dormer. This projecting bay is covered with shiplap rather than clapboarding. Inset into the bay is the entrance; the inset walls and ceiling have rectangular panels. On the SE facade a bay window has been added; it sits on stone piers with concrete block skirting. There are several pent roof additions to the rear. Interior chimneys sit at either side of the central hall. On the interior these chimneys serve both a fireplace and for a stove. Note the stove opening into the living room has a mantel. The central hall has a stair well leading to the 2nd story. The newel post is chamfered; the balusters are square. Parts of the interior have been modernized; ie panelling, but the original woodwork has been retained.

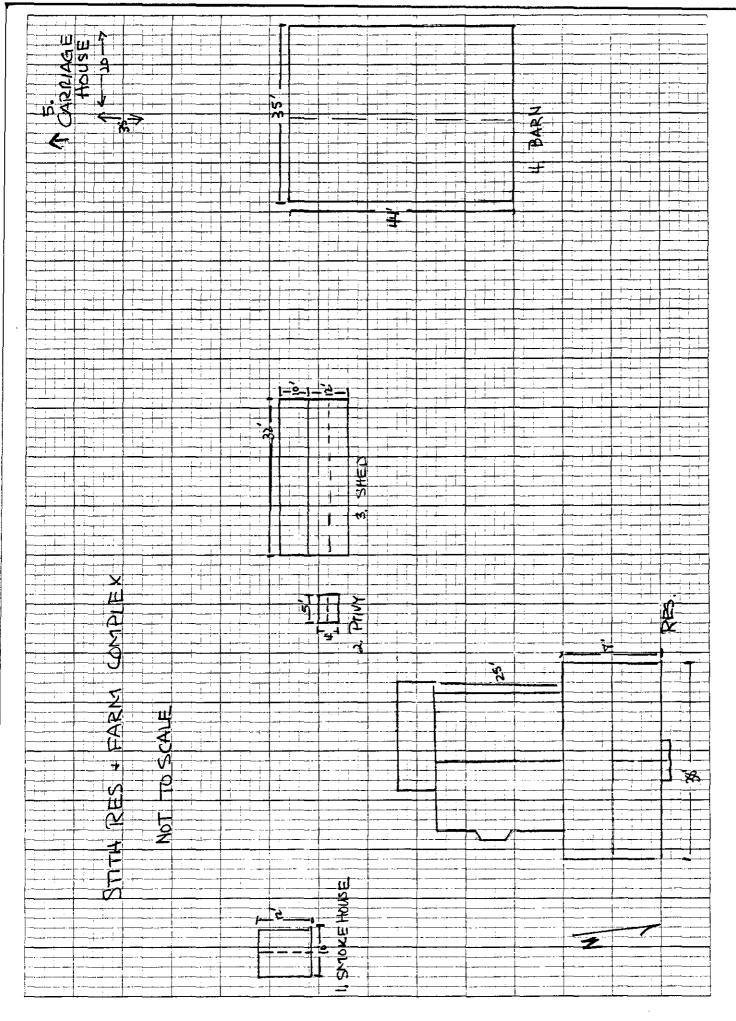
The 2nd story plan repeated the 1st.

44. con't

vertical boards. 2. a privy also of wide vertical boards has a gable roof with asphalt shingles. It measures 4 x 5. 3. a 32 x 12. gable roofed shed with a 32 x 10. addition sits on a poured concrete sill and has a corrugated metal roof. It is covered with board and batten. 4. A large barn covered with wide vertical boards sits on poured concrete and concrete piers. It has a gable roof covered with wood shingles and corrugated tin. The front facade has a large 6. double sliding doors. Cribs for oats storage is on the S; for corn on the N. There is a large loft with the hay fork still intact on the trooly. The building measures 35 x 44. 5. Carriage House is covered with wide board and batten. It is divided into 2 sections with several of the boards of the interior walls of pine measuring 1.6 to 1.9. End sliding doors measure 8; the building measures 20 x 35.

VERBAL BOUNDARY DESCRIPTION:

Beginning at the southeast corner of the property, at the intersection of driveway and Highway 41; thence northwest 80' along a line parallel to and 75' from the primary (southeast) facade; thence southwest along a line parallel to the northwest facade of the house 212'; thence southeast along a line parallel to the southwest facade of the house 80' thence northeast 212' along a line parallel to the southeast facade of house to point of beginning, containing .4 acres more or less.



087-21



Office of Historic Preservation, P.O. Box 176, Jefferson City, Missouri 65101 HISTORIC INVENTORY

HISTORIC HAVENTONT					
1 Nu	4 Pres	esent Name(S)			
86	Kei	enneth Eddy Home			
Saline		her Namo(s)			
3 Location of Negatives Friends of Arrow	Pla	antation House Antiques, Ever	green Estate		
	Rock				
6 Specific Location Located - 2 miles	s N of Ict	16. Thematic Category	28. No of Stories 2		
41 & TT on the W		17 Date(s) or Period	29. Basement? Yes X cellar under kittene		
	esidence is	c. 1858	30. Foundation Material		
		18 Style of Design	cut stone		
7 City or Town If Aural, To Arrow Rock Vicin	ity	Greek Revival/Italianate	31. Walt Construction		
d Site Plan with North Arrow		19. Architect or Engineer	frame		
	the state of the s	20. Contractor or Suitder	32. Roof Type & Material		
		J. ThompsonSr.	low hip. asphalt s		
	I MW GETTE	21. Original Use, il apparent	Front 3 Side		
0-	Altov F	residence	34. Wali Treatment		
		22 Present Use	grooved shiplap		
K		residence / antique shop	35. Plan Shape 🗓		
		23 Ownership Public !	36. Changes Addition :X		
36	Walter	Privatex 1	(Explain Altered I ! in #42) Moved I		
696		if known	37. Condition		
9 Cuordinales UTM		Kenneth & Patricia Eddy	Interior good		
Lai		P.O. Box 2 Arrow Rock, MO	Exterior <u>fair</u>		
Luny 15/504005/43		25. Open to YesXX Public? restricted No !	38. Preservation Yes Underway? No in		
10 Site : 1 Building sy	Structure (i		<u></u>		
	is it Yes Xi	26 Local Contact Person or Organization Friends, of Arrow Rock C70 Richard Forry	39. Endangered? Yes () By What? No i文		
Register? No 12	Eligible? No 13	27 Other Surveys in Which included	•		
, , , , , , , , , , , , , , , , , , , ,	. District Yes 11		40. Visible from YesXX		
Hist Dist.? No II	Potent'1? No tr		Public Road? No ::		
15 Name of Established Distric	4		41. Distance from and Frontage on Road		
	•				
42. Further Description of Impo	rtant Features				
Combining the Gr	eek Revival	qualities of trabeated windo	Jws		
		om and sidelights and Italian roof and the exterior covering			
		cated stone and quions in fra			
siding, the resi	dence has a	central projecting, pediment	ed		
bay and brakets	at the roof	line. There are two ornatel	\y		
corbelled chimne	ys to each	side of the central hall. Add	المنا		
43 History and Significance		7 m	- lie Tt		
The property was	bought by	J. Thompson Sr. shortly after	r nis marriage. It		
Is probable that	the nouse,	or a portion of it, was buil Widow Thompson" remarried but	t they continued to		
live in this res	idence(since	a 1878) During the 1960's t	the antebellum resid		
served as a fine	restaurant	e 1878). During the 1960's tand was called the "Black St	neep Inn"		
44 Description of Environment Sitting far back	and Outbuildings	oad the front lawn has scatte	ered hardwoods		
44 Description of Environment and Outbuildings Sitting far back from the road the front lawn has scattered hardwoods. Only on small, vertical board and batten, gable roofed outbuilding which					
sits directly to	the rear (SW) of the residence may be	original, to the com-		
sits directly to the rear (SW) of the residence may be original to the complex (may have served as a smoke house). Other buildings are outside the					
45 Sources of Information	wa masa	~~	46. Prepared by		
J. Hamilton. Arr	ow Rook! Wh	-79 here Wheels Started West 47 Organization Frie			
<u></u>			of Arrow Rock		
			48. Date 49 Revision Date(s)		

bounded on the NE by Hyway 41, on the NW by a fence, and on the SE & SW by a fence. The UTM reference is the center point.

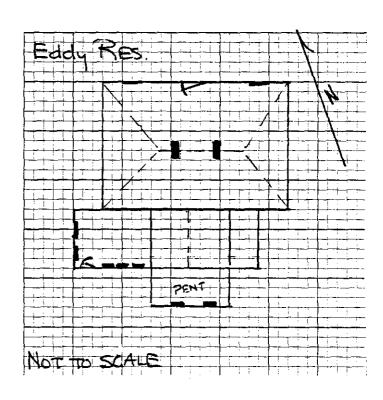
VERBAL BOUNDARY DESCRIPTION: Beginning at the northwest corner at the intersection of driveway and Highway 41, thence southeast along line of Highway 116' to line of large oak trees; thence southwest along line parallel to house 194' to driveway; thence northwest along line of drive 116'; thence northeast 194' along line of drive, containing .5 acre more or less.

42. con't

tions include a kitchen and dining room, utility room and bath, which were original buildings such as the slave quarters and summer kitchen that were moved up and attached to the original block of the residence. A one bay Victorian style front porch has been removed.

44. con't nomination boundary.







Office of Historic Preservation, P.O. Box 176, Jefferson City, Missouri 65101 HISTORIC INVENTORY

1	No. 07. 4 Present Name(s)						
Не			Henry Hogge Residence				į
7 County L		ner Namo(s)					
1	Location of Negatives	7 V:	an Winter House,	Blakely Hou	se	•	
Friends of Arrow Rock						_	
å	Specific Location Located 2 miles N o	f the	16. Thematic Category		28. No of Stories 29. Basement?	2 Yes X	•
	Jet of Hyways 41 & TT	on the	@7 Date(s) or Period		partial	No L	è
	E side of 41, the res	idence	1867	•	30. Foundation Mate		į
7	City or Town It Aural, Township &	Vicinity	18 Style or Design Federal/Greek Re	ri rol	field st		
_	Arrow Rock vicinity		<u> </u>		11. Wall Construction brick)n	
	Site Plan with North Arrow	\ \\\\\\\\\\\\\\\\\\\\\\\\\\\\\\\\\\\	19. Architect or Engineer	•	32. Roof Type & Ma	terial	
15		$M \sim 1$	20. Contractor or Builder .		gable, as		
Ć.		1 115	Mr. Van Winter		33. No. of Bays Front E	Side 2	
)		Altow	21. Original Use, il apparent	•	34. Wall Treatment	106 ~	7
		* M/ /	residence 22 Present Use			a	200
Ţ	K	7-1	residence	ł	Common hon 35. Plan Shape p	ec	Z
	Y DE MEET THE		23 Ownership	Public ()	36. Changes -	Addition 🏋	-
	235	76 W		Private !-!	(Explain in #42)	Altered () Moved (g
)	698	3 (3 13)	24. Owner's Name & Address.		37 Condition		
<u>.</u>	Coordinates UTM	<u> </u>	Mr. & Mrs. Henry Hogge		Interior good		
•	Lat	_	P.O. Box 12 Arrow Rock.	MO	Exterior g	ood	
	iuny 15/504090/432443		25. Open to Public?	Yes II	38. Preservation Underway?	Yes . No i	
10	=	octure i i Object i i	26. Local Contact Person or C		39. Endangered?	Yes	
11	On National Yest 1 12 is it	Yes&I	Friends of Arro	w Rock	By What?	No 1X	
	Register? No 🔀 Eligible?	Noil	27 Other Surveys in Which In				
13	Part of Estab Yes 11 14. District Hist Dist.? No 11 Potent'13	Yes	Historic Sites	Catalogue	40. Visible from Public Road?	YesXX No : :	
15	Name of Established District		1963	00.000	41. Distance from an		
	Traine or Calzonanias Diamet			:	Frontage on Roa	ત	
_		أعبسب					
42.	Further Description of Important Feat Large gabbe end chimn	ures evs w	thin the walls se	rve a marbl		/-	۰
	fireplace in the S ro	om and	a flue in the N	room. The			Ine
	building has stone li	ntels	and lug sills and	a two stor	Phato		2
	pedimented projecting	porcl	n, one bay wide. F	our square			arre
	columns support the p						151
	both levels have tran addition to the rear						
43	History and Significance	<u> </u>	<u> </u>	<u> </u>			
	Built by Van Winter i						
	this late date. It s						
	Mr. Urich, Mr. Watts,	and l	Philip Goetz, who	was a cobbl	er and had a	shop	
_	on the property. During the early 1940's Mrs. Blakely purchased the residence and attempted to convert it to a nursing home, unsuccessfully.						٦.
44	Description of Environment and Outb	uildings				i i	
	Sitting back from the						
	one outbuilding within sits to the rear of t	n its	nominati o n bounda	ry. A smal	1 prick smok	enouse and a	
 45	Sources of information	He Les	statilite. It has a	bauer eu	46. Prepared by	anu a	
-	J. Hamilton, Arrow Ro	ck. W	nere Wheels Stated	West.	L. Harper	1	
	Interview with Mr. & Mrs Hogge, 6-79						
	Photo file, OHP	-			of Arrow Ro	ck	
					48. Date 49 Revisi	on Date(s)	
			· ·	1	6-79	1	

is bounded by a drive to the NV, a picket fence and the NE facade of the smoke house on the NE, a fence on the SE and the hyway on the SW. The UTM reference is the center point.

42. cont covered structure which replaced the original 2 story ell to the rear. C. 1940 when Mrs. Blakely acquired the house, several changes were made: One fireplace mantel was replaced with marble from the Baltimore Hotel in K.C., closets flanking the fireplaces were removed and windows were put in, a door to the SE front room was added off the hall, put in hard wood floors, and added a bath and closet upstairs. In the SW gable end she added one window on each level. On the interior the woodwork is trabeated with 4 panel doors through out. Note the door of the central hall to the SW room has arched top panels. An octagonal newel post complements the walnut stairs in the central hall. At the windows, the sills are approx. 14 deep and have tile inset into them. The basement under the main block of the house repeats the 1st floor plan. The millwork is heavy throughout and is repeated upstairs with transoms over the interior doors.

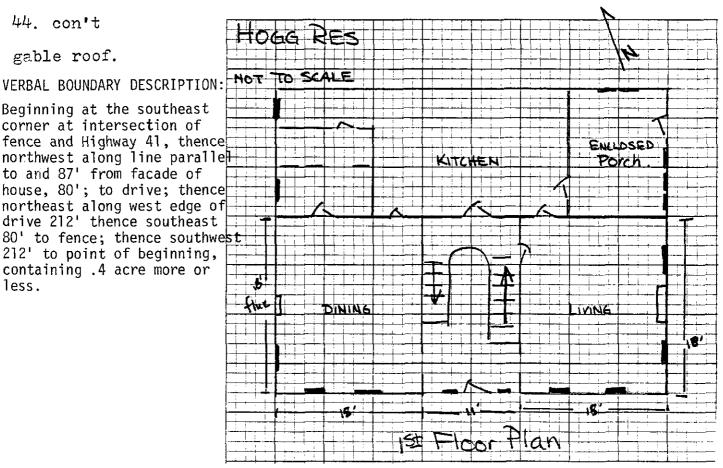
44. con't

gable roof.

Beginning at the southeast corner at intersection of fence and Highway 41, thence northwest along line paralle to and 87' from facade of

house, 80'; to drive; thence northeast along west edge of drive 212' thence southeast 80' to fence; thence southwest 212' to point of beginning, containing .4 acre more or

less.





Office of Historic Preservation, P.O. Box 176, Jefferson City, Missouri 65101

HISTORIC JAN 23 1980 Nu 89 88 Moseley Property County 5 Other Namo(s) Saline Location of Negatives Brockway Property Friends of Arrow Rock 16. Thematic Calegory Specific Location 28. No of Stories 2 5 Located on Hyway 41, .8 m. 29. Basement? Yes 🕮 N of Juct 41 and TT on the 17 Date(s) or Period No. partial W side of 41, the property 1910 30 Foundation Material concrete If Aural, Township & Vicinity 18 Sivie or Design Vernacular 31. Wall Construction Arrow Rock vicinity 19. Architect or Engineer Site Plan with North Arrow frame 32. Adol Type & Material 20. Contractor or Builder gable. shi asphalt Frank Brockway 33. No. of Bays Brockiewy Spring Front Side 21. Original Use, if apparent residence 34. Wall Treatment 22 Present Use clapboard 35. Plan Shape residence (empty 23 Ownership 16. Changes-Public 11 Addition : X Private 📳 (Explain Altered : in #42) Mound . 24. Owner's Name & Address. Condition Dorothy Kruger & Mary Kay aood nterior Coordinates good Exterior Nelson. Luny 15/503400/4324970 25. Open to Yes 38. Preservation Yes Public? No ∳I Underway? Structure Building | 1 Object [] 26. Local Contact Person or Organization Folends of Arrow Rook C70 Richard Forry 39. Endangered? Yes IX By What? No Li Yeşciye II On National 12 is it Yesli NoXX Eligible? No I I Register? 27. Other Surveys in Which Included empty - for sale 13 Part of Estab Yes 11 14. District Yesli 40. Visible from Yes X Hist Dist.? No FI Potent1? Nati **Public Road?** No : : Name of Established District 41. Distance from and Frontage on Road 42. Further Cescription of Important Features
Eclectic in 15s decomative motifs, the windows are trabeated and the porch is supported by 4 doric columns, the pediments on the 2nd story and on the porch have fishscale shingles, the porch balustrade has turned Photo balusters and rail and there is decorative vergeboard on each gable end and in the 2nd story pediment. porch runs across the 3 bay main facade and sits on 43 History and Significance Frank Brockway built this residence in 1910 and it serves as the only 2 story building of its type within the Multiple Resource Area. An example of the wealth, both agricultural and commerical, of the period. Realizing the change in transportation modes, the Brockways built a gas station in 44 Description of Environment and Outpuildings Sitting back from the road, the drive makes a U around the structure. There are no outbuildings. Farm buildings associated with the residence are across Hyway 41. 45 Sources of Information 46 Prepared by Mrs. Mary Kay Feuers, grand-daughter of F. Brockway, L. Harper 47 Organization Friends of Arrow Bock

48 Cate

6-79

49 Revision Date(S)

6. is bounded on the N., W., & S. by a fence and on the E by the hyway. A U shaped drive runs from the road, behind the house and back to the road. The UTM reference is the center point. The acreage of the nominated property is .4 acre.

42. con't

concrete piers. The porch has beaded narrow board ceiling and a heavily molded fascia with small brackets. A small window in the 2nd story pediment has a trabeated surround and is filled with stained glass. An interior chimney set to the N of the central hall is built of plain brick. the S facade there is a 1 story bay window set on concrete piers. boards at all corners are made to represent pilasters. Two flat roof additions to the rear appear to have been made immediately after the house was construted as the trim matches the main block of the house. On the interior, one enters into a central hall with stairs leading to the 2nd story. Decorative motifs on the square knewel post match those on the front door. The rail and balusters are turned. The stairs are enclosed and are embellished with a panel motif below the stringer. Millwork is richly stained, trabeated; windows are attenuated, reaching to 1' from the floor and most are 1 over 1 with their original glass. The kitchen has been modernized as well as some ceilings lowered. An enclosed porch on the rear has extensive use of beaded panelling. All doors are 5 panel with the panels running horizontally; all the original door hardware is intact.

43. cont

the early 1930's at the Jct of Hyways 41 & TT.

VERBAL BOUNDARY DESCRIPTION:

Beginning at the northwest corner of driveway at the intersection of driveway and Highway 41; thence southeast along line of road 116.5' to fence, thence southwest along line of fence 155'; thence northwest 116.5' to northwest edge of driveway; thence northeast along drive 155' to point of beginning, containing .4 acre more or less.



Office of Historic Preservation, P.O. Box 176, Jefferson City, Missouri 65101 HISTORIC INVENTORY JAN 23 198 JAN 23 1980

1 Nu 00	4 Present Name(s)					
39 2 County	Thompson Residence					
Saline	5 Other Namo(s)					
3 Location of Negatives	"Chestnut Hill"					
Friends of Arrow Pook	18. Thematic Calegory	28. No at Stories $\mathcal Z$				
Located on Hyway 41, 1	.3	29. Basement? Yes (x				
miles N of Jct 41 and T	$T \ \& $ 17 Date(s) or Period	nartial No (
.2 miles Afrom the Jct o	بروان والمراون والمراون والمناول المتنافلة المالي المراون والمراون والمناور والمراور والمراور والمراور والمراور	30. Foundation Material				
7 City or Town If Rural, Township & V	county 18 Siyle or Design originally - Greek Revival	Stone 31. Wall Construction				
Arrow Rock vicinity	19. Architect or Engineer	heavy timber				
a sing plan with home and the second	世	32. Roof Type & Material				
	20. Contractor or Builder Philip W Whompson	gable asphalt sh.				
	Philip W. Thompson 21. Original Use, if apparent	33. No. of Bays Front & Side				
742 26	residence	34. Wali Trealment				
726	22 Present Use	composition siding				
	residence	35. Plan Shape, L				
	23 Ownership Public !!	36. Changes Additionx (Explain AlteredX)				
To Arrow	Rrowl 24. Owner's Name & Address.	in #42) Moved i				
	if known	37 Condition				
9 Guardinales UTM	Nelle Thompson Arrow Rock, MO &	lurerior SOOG				
Lat Luny 15/502910/4325585		Exterior good				
10 Site: 1 Struct	Outsid?	38. Preservation Yes Underway? No in-				
Suilding, i Qb	ect 26. Local Contact Person or Organization	39. Engangered? Yes H				
11 On National Yes I 1 12 Is It Register? Nov: Eligible?	res Ki Enjends, of Arrow Rock No 1 27 Other Surveys in Which Included	By What? No ${}^{i}oldsymbol{\hat{X}}$				
	(es) :	40. Visible from Yes X				
Hist Dist.? No li Potent'l?	No I I	Public Road? No 🖂				
15 Name of Established District	1	41. Distance from and Frontage on Road				
.*						
42. Further Description of Important Feature		(-)				
	e had a two story central, pedi- s since been removed. A Victori					
	ing across the central 3 bays is					
now in its place. The c	himneys are set into the walls,	Phata				
	is visible and set flush with					
	w covered with siding the window					
43 History and Significance	red but the original 2 over 2 w	-119				
	Santa Fe trader from the early	days to the Civil War				
the residence is now oc	cupied by the 5th and 6th genera	ations of the family.				
	ded a Bi-centennial farm certifi					
1400 acre farm was an 1	826 New Madrid grant. See attac	ched sheet				
44 Description of Environment and Outbuild	_					
Only one Chestnut tree	remains from the grove in the fi	cont yard from which				
the residence drew its name. There are several outbuildings associated with						
the farm but they lie outside of the nomination boundary. Also outside of						
45 Sources of Information Interview with Nelle Thompson, 5-79 L. Harper						
Interview with Robert I		47. Organization Friends				
Illustrated Atlas, Map of Saline County, 1876 J. Hamilton, Arrow Rock, Where Wheels Started West Of Arrow Rock 48 Case 49 Revision Date(5)						
J. Hamilton, Arrow Rock	, Where Wheels Started West	48 Date 49 Revision Date(s)				

6-79

the residence is bordered by a fence 45' to the N., a fence 20' to the E., a drive 60' to the W., and hyway 41 on the S. The UTM reference is the center point.

42. con't

dows and the transom and sidelights of the two doors on the main facade are intact. The original two story ell to the NE has also been removed and replaced by a 1 story ell. The interior has not been carefully restored, the mantels no longer exist, except in one upstairs room (W). The original wide board floors do remain in the 2nd story; they sag quite visibly, due to the storage of wheat in these rooms (oral history). According to oral history the timbers for the structure were floated down the MO River to a point 1 mile E of the house.

Illustrated Atlas, 1876, shows Burrell Thompson Residence - with a story central pavilion + a story ell. Also shows numerous out buildings.

24. con't

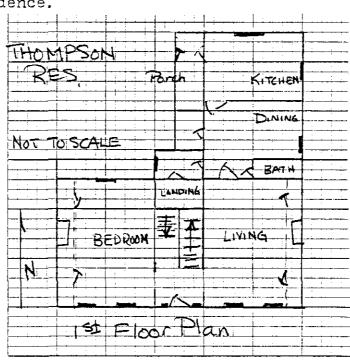
Mr. & Mrs. Robert Thompson, Arrow Rock, MO.

44. con't

the boundary are foundation stone for buildings now destroyed, which were the slave quarters.

A DAR marker is in the front yard to mark the Sante Fe trail, which reportedly ran to the N of the residence.

Within the boundaries there is only one outbuilding, a small board and batten smoke house on stone piers and having a pyramidal roof. It sits to the N of the residence.



Philip W. Thompson, b. 7-3-1790 - d. 1870

Veteran of War 1812, born in Kenturky, built 1st home in Old Franklin in 1813, purchased property in 1826

Dr. Burrel Lawless Thompson, b. 1835 - d. 1849
Graduated from the Medical Dept. of MO. University, St.
Louis, died following treating boat passengers of cholera
at the Arrow Rock Tavern.

Burrel L. Thompson, Jr., b. 2-15-1849 - d. 9-19-1916

Robert Lee Thompson, b. 2-17-1887 - d. 9-15-1944

Robert Burrel Thompson, b. 7-22-1920

Robert Franklin Thompson, b. 1946 & James Lee Thompson, b. 1951

VERBAL BOUNDARY DESCRIPTION:

Beginning at east corner of fence at intersection of fence and Highway 41, thence west along line of highway 113.5' to west edge of driveway; thence north 248' to fence; thence east 113.5' along line of fence to intersection of second fence; thence south 248' along line of second fence to point of beginnning; containing .6 acre more or less.



Office of Historic Preservation, P.O. Box 176, Jefferson City, Missouri 65101 HISTORIC INVENTORY


JAN 23 1980-

	4 Preser	it Name(s)		ادورین و درجین است در است خس ت	9
90 7 County	SŢ	oring			
Saline	5 Other	er Namo(s)			
Friends of Arrow Rock		•			I
6 Specific Location		16. Thematic Category	25	No of Stories	
Located to the S of the	par	<u> </u>	29	Basement?	Yes
road which connects 1st	3	17 Date(s) or Period Significant	<u></u>		No : .
3rd Sts, and within the		periodis 1800 to 1850	30	Foundation Material	
Arrow Rock vicinity	ICINITY	to Style of Design	31	Wall Construction	
d Sile Plan with North Arrow		19. Architect or Engineer 20. Contractor or Builder .		<u> </u>	
THE THE MAN TO ME	\			32. Roof Type & Material	
		50. Contractor or entires.	33.	No. of Bays	
		21. Original Use, if apparent	1_	Front Side	
Allow	v Roc	water source to Santa Fe	₫4.	Wall Treatment	
	\	22 Present Use Trail	25	Plan Shape	
	(\	23 Ownership Public 1-	4—		dition :
7 36. 小海道,wall	(LIST	Private I	100	(Explain A	Itered Lt
	1	24. Owner's Name & Address.			Moved i
1) > "ON". \ \ \ \ \ \ \ \ \ \ \ \ \ \ \ \ \ \ \	1.73,	Uknown State of Missouri Department of Natural Res		Condition	- 1
9 Coordinates UTM		Jefferson City, MO	υū	Extenor	
15/504860/4324080	ł	25. Open to Yes 17.C	38.	Preservation	Yes
10 Sue X Struct		Public? No 11	L	Underway?	No i
		26, Local Contact Person or Organization	39.	Endangered? By What?	Yes I i No i i
	Yes nr No II	c/o Rolland Forry Rock 27 Other Surveys in Which Included	-	Gy What:	
	Yes ! !	27 Other Surveya in Winds included	40.	Visible from	Yes 🏋
Hist Dist.? No FT Potent'1?	No 11		L	Public Road?	No i
15 Name of Established District	•		41.	Distance from and Frontage on Road	Í
•					
42. Further Description of Important Feature	es				
		a open pavilion measuring			
		ation and pyramidal, wood			1
		uncovered or with differen	u	Photo	1
types of access to the	SOLTI	ig over the years,	1	/ \	
				/	
43 History and Significance	· · · · · · · · · · · · · · · · · · ·		/		
	part	of the Historic Landmarks I	2ro	gram was rec	ozni zec
		n the Arrow Rock State Park			
the westward movement,	esp.	that of the Sante Fe Trail.	,	9	
					1
44 Description of Environment and Outbuild	dings				
It sits in a valley sur	round	led by woods and adjacent to	o a	park road.	į
			, -		
15 Sources of Information 1964 proclaimation for	Landr	narks status, Arrow Rock fil	16.	Prepared by L. Harpe	~
OHP, and state building				Organization	-
Richard Forry 5-79				iends of Arr	ow Rock
			48.	Date 49 Revision I	
			16	- 79	3

boundaries of the State Park. Centerpoint is the UTM reference.

VERBAL BOUNDARY DESCRIPTION:

Beginning at the northwest corner, at the intersection of the stone foundation and stone retaining wall; thence southeast along line of retaining wall 11.5'; thence southwest along foundationline 11.5'; thence northwest along foundation line 11.5' to point of beginning. Containing .003 acres more or less.



Office of Historic Preservation, P.O. Box 176, Jefferson City, Missouri 65101 HISTORIC INVENTORY Jan 23 1980

1 No	4 Pres	ent Name(5)			ر در المتنب	
91						
2 Caunty	5 Oint	a Mamdal	3 			
Saline 3 Location of Negatives	-					
Friends of Arrow Rock	2					
6 Specific Lucation	-	15. Thematic Calegory	- 1		No of Stones	
Located just to the I		C 17 Date(s) or Period		29.	Basement?	Yes I I
city limits along 1st		pre 1870's	ł	જા	Foundation M.	
Should it be extended 1 City of Town If Rural, Township	1	18 Style or Design		.	stone ni	
Arrow Rock vicinity	***************************************	saddlebag		_	Wall Construc	tion
d Site Plan with North Arraw		19. Architect or Engineer				ber frame
251	,, 1	20. Contractor or Builder			Acoi Type & Pacific No.	
	1/ 1	20. Contractor or compar	ł	_	No of Bays	<u>u 511.</u>
O	4/11	21. Original Use, if apparent			Frant 3	Side
N DA-STEERS	1 1	residence		_	Wall Treatment	
TO THE MENT OF THE A	Now Ru	22 Present Use				pboarding
	1 7	residence- empty				rec
		23 Ownership	Private Na	JQ.	Changes:	Addition 🔀 Altered 🖂
	1 11 11:	24. Owner's Name & Address.			in #42}	Mavedii
36	Livery.	il known		37	Condition	
9 Coordinates UTM //		black heir proper	ry [<u>eteriatir</u> Daa n
Lat Luny 15/504865/4324610		25. Open to	V44 1/4	29		rooc
	ructure (i	25. Open to Public?	Yes ⊬t	Jb.	Preservation Underway?	Yes No 📉
	Object []	26. Local Contact Person or Organi.	zation	39.	Engangered?	Yes 01
II On National Yes II 12 Is it	Yes K	26 Local Contact Person or Organi Fniends of Arrow Roc C70 Richard Forry	ck1		By What? abandon	:: oN ha
Register? No ki Eligible		27 Other Surveys in Which included				
Hist Dist.? No !! 14. District			1	4Q.	Visible from Public Road?	Yes No 💢
15 Name of Established District				41. Distance from and Frontage on Road		
id leading of Caracterium Courts						
المراجي والمراج والمراج والمراجع	ارسين وسنوا				<u> برير سنتين سن بيل کتنب</u>	
42. Further Description of Important Fea		pag form with a dentra	-1	1	_	/-
		some evidence of an				
on the NE corner how	ever no	othing remains present	tly.		90.01	/
The original 6-6 wind	dows ar	re still intact. Wide	vertica	7	Phot	
sheathing is evident	under	the clapboarding.	, , , , , ,	_		
43 History and Significance				_		
	ditions	s, both interior and	exterior.	. +	the resid	ence is
restorable. It is a	prime	example of the standa	ard form	01	f housing	used in
this area: and a rar	e exami	ple of one which retai	ins its a	ero	chitectur	al integ
rity + with out + new s	iding,	and asphalt roof, et black, it could pos	g. Since	<u>}</u>	the last.	resident.
44 Description of Environment and Out	SLO GL	formation to their cu	THURG IN	Δ1 Δ1	CLOM BOCK	GRT TH-
There are no o utbuildings. Another residence is immediately to the S of						
the structure. A we	ll is	between the two build:	ings.			
45 Sources of Information				48.	Prepared by	
Interview with Henrietta Rich, 6-79			Ļ		L. Harpe	
			47. - ^ f	Organization P	riends !	
					f Arrow R	
						141011

sits on the W. side of the street, should it be extended. Its boundary is formed by a line which runs parallel to the building lines, 20' from the building. The centerpoint is the UTM reference point.

